## **Heritage at Risk Priority Sites**

Contents	Page
Introduction	2
East Midlands	3
East of England	16
London	27
North East	41
North West	53
South East	64
South West	77
West Midlands	88
Yorkshire and the Humber	100

#### Introduction

#### What are priority Heritage at Risk Sites?

Priority Heritage at Risk sites are those sites that English Heritage has identified for additional support to save them for the future. We will be working with owners, developers, trusts and local authorities to find the right solution for these sites with the aim of getting them repaired and back into sustainable use where possible, so they can be removed from the Heritage at Risk Register.

Solutions will vary from site to site, possibly with more than one option and so the support that English Heritage will provide is site and option dependent. The different kinds of support could include one or more activities such as expert local advice, partnership working with local authorities, updated information on the significance of the site to aid understanding, and grant aid.

For further information or to discuss a site on the priority list contact the relevant English Heritage office.

East Midlands

Tel: 01604 735400 Email: eastmidlands@english-heritage.org.uk

East of England

Tel: 01223 582700 Email: eastofengland@english-heritage.org.uk

London

Tel: 020 7973 3000 Email: london@english-heritage.org.uk

North East

Tel: 0191 269 1200 Email: northeast@english-heritage.org.uk

North West

Tel: 0161 242 1400 Email: northwest@english-heritage.org.uk

South East

Tel: 01483 252000 Email: southeast@english-heritage.org.uk

South West

Tel: 0117 975 0700 Email: southwest@english-heritage.org.uk

West Midlands

Tel: 0121 625 6820 Email: westmidlands@english-heritage.org.uk


Yorkshire and the Humber

Tel: 01904 601901 Email: vorkshire@english-heritage.org.uk

#### East Midlands Heritage at Risk Priority Sites 2012

- Boston Conservation Area, Lincolnshire
- Chester House, Higham Road, Irchester, Wellingborough, Northamptonshire
- Former maltings of Bass Industrial Estate, Mareham Lane, Sleaford, North Kesteven, Lincolnshire
- Harlaxton Manor, Harlaxton (Registered Park and Garden), South Kesteven, Lincolnshire
- Derwent Valley Mills World Heritage Site: North Mill, Bridge Foot, Belper and Darley Abbey Mills (Long Mill, West Mill, North Mill, Engine House, Boiler House, preparation building, cottage, workshop and cart sheds), Old Lane, Derby
- Scraptoft Hall, Church Hill, Scraptoft, Harborough, Leicestershire
- Snibston Colliery, Ashby Road, North West Leicestershire
- The Crescent, Buxton, High Peak, Derbyshire
- Tuxford Conservation Area, Bassetlaw, Nottinghamshire
- Worksop Priory gatehouse, Cheapside, Worksop, Bassetlaw, Nottinghamshire

### **Boston Conservation Area, Lincolnshire, East Midlands**



Name of priority site	Boston Conservation Area, Lincolnshire, East Midlands
Name of site(s) as published on the HAR Register Search for this site on the online Heritage at Risk Register	Boston
Link to NHLE summary	N/A
Does a development/planning brief exist for the site?	N/A
Is the site eligible to receive EH grant aid?	Yes
If yes, for what type of work/project?	The Partnership Scheme in Conservation Areas for Boston (partly funded by EH) provides grants for the repair and restoration of commercial premises in the heart of the town centre conservation area.  Individual highly graded buildings at risk are
Original use	eligible for grants.  Multi-use town centre
Last known use	Multi-use town centre
Potential future uses	Multi-use town centre
Date that the site has been vacant since  If in use/part use, please state	N/A
Which areas of the site are known to be of concern?	The Market Place
Is the site for sale?	N/A
Lead contact at the local planning authority	Name: Liz Bates Number: 01529 461499 Email address: liz.bates@lincsheritage.org Local Authority: Boston Borough Council

# Chester House, Higham Road, Irchester, Wellingborough, Northamptonshire, East Midlands



Name of priority site	Chester House, Higham Road, Irchester, Wellingborough, Northamptonshire, East Midlands
Name of site(s) as published on the HAR Register	Chester House,
Search for this site on the online Heritage at Risk	Higham Road,
Register	Irchester
Link to NHLE summary	http://list.english-
	heritage.org.uk/resultsingle.aspx?uid=1371729
Does a development/planning brief exist for the site?	No; options appraisals are underway
Is the site eligible to receive EH grant aid?	Repairs to fire damage covered by insurance, so EH funding is not necessary.
Original use	Farmhouse
Last known use	Farmhouse, dwelling
Potential future uses	Various mixed-use options are being assessed by the owners, Northamptonshire County Council, including:  Residential Offices Community/ interpretative Archive centre A stage 1 bid for a comprehensive Heritage Lottery Fund regeneration project has now been submitted.
Date that the site has been vacant since If in use/part use, please state	2008
Which areas of the site are known to be of	Main house (suffered a fire )
concern?	<ul> <li>Outbuildings (general dilapidation)</li> </ul>
Is the site for sale?	No – site is in public ownership to secure repairs and maximise educational and community benefits.
Lead contact at the local planning authority	Name: Alex Stephenson Number: 01933 231925 Email address: AStevenson@wellingborough.gov.uk Local Authority: Borough of Wellingborough

# Former maltings of Bass Industrial Estate, Mareham Lane, Sleaford, North Kesteven, Lincolnshire, East Midlands



Name of priority site	Former maltings of Bass Industrial Estate,
Traine of priority one	Mareham Lane, Sleaford, North Kesteven,
	Lincolnshire, East Midlands
Name of site(s) as published on the HAR Register	Former maltings of
Search for this site on the online Heritage at Risk	Bass Industrial Estate,
Register	Mareham Lane, Sleaford
Link to NHLE summary	http://list.english-
Link to Will Summary	heritage.org.uk/resultsingle.aspx?uid=1062154
	Tierrage:org.uivresunsingle:aspx:uid=1002104
Does a development/planning brief exist for the	Yes, adopted Supplementary Planning
site?	Document.
If yes, when was this produced	Bootimont
in you, whom was time produced	April 2006
Is the site eligible to receive EH grant aid?	Yes
If yes, for what type of work/project?	Repair
Original use	Maltings for the Bass Brewery
Last known use	Mushroom farm
Potential future uses	Planning Permission has been granted for a
	mixed use development to include:
	Residential
	Office
	Medical
	Retail
	Car parking
Date that the site has been vacant since	1957
If in use/part use, please state	1337
Which areas of the site are known to be of	All buildings on the site.
concern?	7 th buildings on the site.
Is the site for sale?	No, acquired previously for development of an
is the site for sale.	agreed scheme.
Contact details for the agent	Name:
	Number:
	Email address:
Lead contact at the local planning authority	Name: Phillip Rowson
,	Number: 01529 414155
	Email address: Phillip_Rowson@n-
	kesteven.gov.uk
	2.1.3.1.92.1.2
	Local Authority: North Kesteven District Council
	Local Authority: North Kesteven District Council

### Harlaxton Manor, Harlaxton (Registered Park and Garden), South Kesteven, Lincolnshire



Name of priority site	Harlaxton Manor, Harlaxton (Registered Park and Garden), South Kesteven, Lincolnshire, East Midlands	
Name of site(s) as published on the HAR Register	Harlaxton Manor, Harlaxton	
Search for this site on the online Heritage at Risk		
Register		
Link to NHLE summary	http://list.english-	
	heritage.org.uk/resultsingle.aspx?uid=1000982	
Does a development/planning brief exist for the site?	N/A	
Is the site eligible to receive EH grant aid? If yes, for what type of work/project?	Yes. Urgently-needed repairs to listed structures with no beneficial use within the Registered Park and Garden. There is one current EH grant-aided project: repairs to the Lion Terrace. Other structures require urgent attention and cultivation damage to wider parkland has been identified.	
Original use	Park and gardens of mid C19 country house	
Last known use	Currently in use as grounds of educational institution (Harlaxton College)	
Potential future uses	Continued use as part of educational institution with managed public access	
Date that the site has been vacant since	Continually in use	
If in use/part use, please state		
Which areas of the site are known to be of concern?	<ul> <li>Baroque terrace fountain and statues 25m SE of Harlaxton Manor (known as Lion Terrace)</li> <li>Ornamental garden steps 50m SW of Harlaxton Manor</li> <li>Railway tunnel attached to Harlaxton Manor</li> <li>Walls, steps and gazebos SW of forecourt at Harlaxton Manor</li> <li>Forecourt gateway and screen at Harlaxton Manor</li> <li>Garden loggia, steps and trough 90m S of Harlaxton Manor</li> <li>Cultivation threats have been identified in the wider registered parkland.</li> </ul>	
Is the site for sale?	No; ongoing repairs are being managed by present owners, Harlaxton College	
Lead contact at the local planning authority	Name: Ian Wright Number: 01476 406080 Email address: planning@southkesteven.gov.uk Local Authority: South Kesteven District Council	

#### **Derwent Valley Mills World Heritage Site:**

North Mill, Bridge Foot, Belper and Darley Abbey Mills (Long Mill, West Mill, North Mill, Engine House, Boiler House, preparation building, cottage, workshop and cart sheds), Old Lane, Derby









Name of	t prio	rity	site
---------	--------	------	------

Derwent Valley Mills World Heritage Site: North Mill, Bridge Foot, Belper and Darley Abbey Mills (Long Mill, West Mill, North Mill, Engine House, Boiler House, preparation building, cottage, workshop and cart sheds), Old Lane, Derby, East Midlands
North Mill.

## Name of site(s) as published on the HAR Register and link to NHLE summary

Belper <a href="http://list.english-">http://list.english-</a>

Bridge Foot,

Search for these sites on the online Heritage at Risk Register

heritage.org.uk/resultsingle.aspx?uid=1186846

Darley Abbey Mills (South Complex) Long Mill and West Mill, Old Lane, Derby http://list.english-

heritage.org.uk/resultsingle.aspx?uid=1279399

Darley Abbey Mills (North Complex) North Mill, Engine House, Boiler House, Old Lane, Darley Abbey, Derby http://list.english-


heritage.org.uk/resultsingle.aspx?uid=1067808

Darley Abbey Mills (North Complex) preparation building, cottage, workshop & cart sheds, Old Lane, Darley Abbey, Derby

	http://list.english-
	heritage.org.uk/resultsingle.aspx?uid=1067809
Does a development/planning brief exist for the site?	North Mill: No, but previous options appraisals have been undertaken
If yes, when was this produced	Darley Abbey Mills: Yes – Derby City Council commissioned a Regeneration Strategy (September 2010).
Is the site eligible to receive EH grant aid?	North Mill: Available information does not indicate a conservation deficit, hence unlikely to be eligible
If yes, for what type of work/project?	for EH grant
	Darley Abbey Mills: Yes. A project development grant has been offered. Urgent temporary repairs to roofs of North Mill, Mill Managers House and preparation building (proto-fireproof building). Various other high level works to other mill buildings may be eligible, depending upon ability to meet criteria in each case.
Original use	North Mill: Textile Mill.
	Darley Abbey Mills: multi-phase cotton textile factory
Last known use	North Mill: Currently in partial use as museum and commercial offices.
	Darley Abbey Mills: Darley Abbey Mills (south complex): textile factory (north complex): currently a mix of light industrial & office use with part vacancy (preparation building, cottage, workshop): currently a mix of light industrial, office, commercial use with part vacancy
Potential future uses	North Mill: Current use as a museum and offices likely to continue. Alternative uses would require thorough exploration in terms of their economic viability and impact on the special interest of the building. Potential uses for the wider site, including the Grade II listed East Mill, were examined as part of an Economic Development Plan commissioned by the Derwent Valley Mills World Heritage Site Partnership.
	Darley Abbey Mills: some uses may continue. Alternative uses would require thorough exploration in terms of their economic viability and impact on the special interest of the buildings. Potential uses for the wider site were examined as part of the Darley Abbey Mills Regeneration Strategy and as part of an Economic Development Plan commissioned by the Derwent Valley Mills World Heritage Site Partnership.
Date that the site has been vacant since	North Mill: In partial use. Attic storey is vacant and has been since approximately 2000.
If in use/part use, please state	Darley Abbey Mills (south complex): vacant (north Complex); continuing in partial use;

	preparation building, cottage, workshop, cart sheds: continuing in partial use.
Which areas of the site are known to be of concern?	North Mill: Roof is of particular concern, currently the subject of emergency repairs being monitored by the local planning authority and English Heritage.  Darley Abbey Mills: there are areas of concern throughout the whole site, including:  • roofs  • brickwork to buildings, particularly at high level  • timberwork (fenestration, doors)
Is the site for sale?	No
Lead contact at the local planning authority	North Mill:
	Name: Mrs Rachael Coates
	Number: 01773 841585
	Email address: rachael.coates@ambervalley.gov.uk
	Local Authority: Amber Valley Borough Council
	Darley Abbey Mills:
	Name: Mr Chris Pook
	Number: 01332 641623
	Email Address: Chris.Pook@derby.gov.uk
	Local Authority: Derby City Council

### Scraptoft Hall, Church Hill, Scraptoft, Harborough, Leicestershire, East Midlands



Name of priority site	Scraptoft Hall, Church Hill, Scraptoft, Harborough,
	Leicestershire, East Midlands
Name of site(s) as published on the HAR	Scraptoft Hall,
Register	Church Hill,
Search for this site on the online Heritage at Risk	Scraptoft
Register	
Link to NHLE summary	http://list.english-
•	heritage.org.uk/resultsingle.aspx?uid=1061724
Does a development/planning brief exist for the	No – planning permission granted for a 'retirement
site?	village'
Is the site eligible to receive EH grant aid?	Yes, for urgent repairs to the Hall if there is a
io the one original to receive an grant and	conservation deficit.
If yes, for what type of work/project?	conscivation denoit.
ii yes, for what type of worksproject:	Various depending upon type of work and urgency.
Original use	Country house
Last known use	University Admin centre
Potential future uses	
Potential future uses	Various, including:
	Residential
	<ul> <li>Institutional</li> </ul>
	Commercial
	Community
Date that the site has been vacant since	2007
If in use/part use, please state	
Which areas of the site are known to be of	Vacant site has been subject of repeated trespass,
concern?	vandalism, theft and arson. Main threat continues
	to be from arson and theft. Deterioration also
	visible to gutters/ rainwater runoff and windows;
	possibly also to roof.
	Stable block (listed grade II) has had slate roof
	stolen.
	Outbuildings in general disrepair.
	Grade II* gates and decorative iron screen are very
	vulnerable.
Is the site for sale?	No. Present owner understood to be seeking a
	development partner.
Lead contact at the local planning authority	Name: Emma Harrison
Load contact at the local planning additionty	Number: 01858 828 282
	Email address: e.harrison@harborough.gov.uk
	Email address. E.hamson@harborough.gov.uk
	Local Authority: Harborough District Council

### Snibston Colliery, Ashby Road, North West Leicestershire, East Midlands



Name of priority site	Snibston Colliery, Ashby Road, North West
	Leicestershire, East Midlands
Name of site(s) as published on the HAR	Snibston Colliery,
Register	Ashby Road
Search for this site on the online Heritage at Risk	
Register	
Link to NHLE summary	http://list.english-
	heritage.org.uk/resultsingle.aspx?uid=1018472
Does a development/planning brief exist for the	No – not applicable for conservation of this
site?	scheduled site. There is, however, a Conservation
	Plan for the site which includes a detailed condition
If yes, when was this produced	survey as the basis for a major repair project. This
	was completed in March 2009.
Is the site eligible to receive EH grant aid?	Yes - and EH have signalled willingness to
	consider favourably a grant application for £50K in
If yes, for what type of work/project?	conjunction with the indication from HLF to provide
	£4.2M. Leicestershire CC has been considering for
	some time whether to proceed with the formalities
	required to unlock this project, but ultimately
	declined to apply. However, LCC have committed
	funds for urgently necessary repairs over the next
	two years.
Original use	Coal mining
Last known use	Museum and education focused on coal-mining
Potential future uses	Museum and education
Date that the site has been vacant since	In use, but parts of the site are inaccessible due to
If in use/part use, please state	Health and Safety issues arising from the poor
, , , ,	condition of the buildings and structures
Which areas of the site are known to be of	Buildings
concern?	Other industrial structures e.g. headstocks
	and tub tracks
	Machinery, equipment and the extensive
	mining-related contents and collections
	within buildings
Is the site for sale?	No - site in public ownership to secure repairs and
is the site for sale?	maximise educational and community benefits.
	maximise educational and community benefits.
Lead contact at the local planning authority	Name: Carolyn Abel (Principal Curator)
Lead contact at the local planning authority	Number: 0116 305 3468
	Email address: carolyn.abel@leics.gov.uk
	Local Authority: Leicestershire County Council

### The Crescent, Buxton, High Peak, Derbyshire, East Midlands




Name of priority site	The Crescent, Buxton, High Peak, Derbyshire, East Mids
Name of site(s) as published on the HAR	The Crescent, Buxton
Register	
Search for this site on the online Heritage at	
Risk Register	
Link to NHLE summary	http://list.english-
	heritage.org.uk/resultsingle.aspx?uid=1257876
Does a development/planning brief exist	Yes. Planning permission and listed building consent
for the site?	granted for Buxton Crescent and Spa scheme
	Originally produced 1992. Updated December 2000.
Is the site eligible to receive EH grant	The site is in receipt of English Heritage grant aid under
aid?	the HBMDL scheme - £500,000 has been offered and
	accepted.
If yes, for what type of work/project?	The enabling contract works have now started on site and
	these will include the comprehensive repair of the Pump
	Room, with significant grant assistance from EH. Works to
	repair and convert the Crescent complex will start in late
	2013. This work forms part of a major project for which
	substantial HLF funding has been secured to achieve the
	repair and conversion of the complex to a 5* luxury spa
	hotel.
Original use	Originally constructed as a complex of lodging houses for
	those taking the waters in Georgian Buxton, with
Leathrawa	associated baths and treatment rooms and pump room.
Last known use	Hotel, offices and public library.
Potential future uses	The future use of the whole complex as a 5* spa hotel with
Date that the site has been vacant since	associated treatment facilities has been agreed.
	Natural Baths – 1972; The Crescent – 1992;
If in use/part use, please state	The Pump Room – 1996.
Which areas of the site are known to be	The whole site is of concern pending commencement of
of concern?	the repairs as all buildings are currently vacant. The site
or concern:	consists of:
	Natural Baths;
	The Crescent;
	· · · · · · · · · · · · · · · · · · ·
Is the site for sale?	The Pump Room.  No. Development Agreements are in place.
Lead contact at the local planning	Name: Mr Richard Tuffrey
authority	Number: 0845 129 7777 ext 3653
authority	Email address: Richard.Tuffrey@highpeak.gov.uk
	Local Authority: High Peak Borough Council.
13	Local Additionty. High Feak Dolough Council.

## Tuxford Conservation Area, Bassetlaw, Nottinghamshire, East Midlands



Name of priority site	Tuxford Conservation Area, Bassetlaw,
	Nottinghamshire, East Midlands
Name of site(s) as published on the HAR Register	Tuxford
Search for this site on the online Heritage at Risk	
Register	
Link to NHLE summary	N/A
Does a development/planning brief exist for the site?	N/A
Is the site eligible to receive EH grant aid?	Yes
If yes, for what type of work/project?	The Partnership Scheme in Conservation Areas for Tuxford (partly funded by EH) provides grant assistance to those wishing to repair and restore historic buildings in the conservation area.
Original use	Multi-use town centre.
Last known use	Multi-use town centre.
Potential future uses	Multi-use town centre.
Date that the site has been vacant since	N/A
If in use/part use, please state	
Which areas of the site are known to be of concern?	Target buildings have been identified but the principal concern is The Newcastle Arms Hotel – a large C18 grade II listed coaching Inn which currently lies vacant and boarded up at the main crossroads in the town.
Is the site for sale?	N/A
Lead contact at the local planning authority	Name: Simon Britt
	Number: 01909533533
	Email address: Simon.Britt@bassetlaw.gov.uk
	Local Authority: Bassetlaw District Council

# Worksop Priory gatehouse, Cheapside, Worksop, Bassetlaw, Nottinghamshire, East Midlands




Name of priority site	Worksop Priory gatehouse, Cheapside, Worksop,
Traine or priority one	Bassetlaw, Nottinghamshire, East Midlands
Name of site(s) as published on the HAR	Worksop Priory gatehouse,
Register	Cheapside,
Search for this site on the online Heritage at Risk	Worksop
Register	Workedp
Link to NHLE summary	http://list.english-
·	heritage.org.uk/resultsingle.aspx?uid=1045028
Does a development/planning brief exist for	No
the site?	
Is the site eligible to receive EH grant aid?	The site is eligible and a grant application has been
	offered under the RGPOW scheme.
If yes, for what type of work/project?	The grant will cover repairs to the highly significant
	medieval masonry found in the chapel and to
	address inadequate drainage around the building
	which is causing long term deterioration.
Original use	Constructed as a gatehouse to the Priory and
	incorporates a medieval chapel.
Last known use	Chapel (active place of worship) and dance studio.
Potential future uses	<ul> <li>The current use of the chapel as a place of</li> </ul>
	worship will continue;
	<ul> <li>Other areas could be suitable for a variety of</li> </ul>
	uses, to be explored as part of a forthcoming
	options appraisal.
Date that the site has been vacant since	In part use
If in use/part use, please state	
Which areas of the site are known to be of	The Gatehouse
concern?	<ul> <li>The integrated chapel</li> </ul>
	<ul> <li>Associated public realm could be improved.</li> </ul>
	<ul> <li>The Cellarium wall of the priory</li> </ul>
Is the site for sale?	No. A Trust has been established with a view to
	securing sustainable future use and management of
	the Priory Gatehouse.
Lead contact at the local planning authority	Name: Mr Simon Britt
	Number: 01909 533427
	Email address: Simon.Britt@bassetlaw.gov.uk
	Local Authority: Bassetlaw District Council

#### East of England Heritage at Risk Priority Sites 2012

- Chantry Chapel and Mausoleum, Thorndon Park, Brentwood, Essex
- Church of St Mary, Ickworth Park, Suffolk
- Church of St Mary the Virgin (Old Parish Church), Clophill, Bedfordshire
- Elstow Manor House (Remains of), Elstow, Bedford
- Knebworth House, Knebworth, Hertfordshire
- Langham Airfield Dome Trainer, Langham, Norfolk
- Remains of Augustinian Priory Gatehouse, Pentney, Norfolk
- St George's Theatre, St George's Plain, Great Yarmouth, Norfolk
- St Osyth's Priory, St Osyth, Tendring, Essex
- Tilty Mill, Tilty, Essex

# Chantry Chapel and Mausoleum, Thorndon Park, Brentwood, Essex, East of England



Name of priority site	Chantry Chapel and Mausoleum, Thorndon Park,
	Brentwood, Essex, East of England
Name of site(s) as published on the HAR Register	Chantry Chapel and Mausoleum,
Search for this site on the online Heritage at Risk	Thorndon Park,
Register	Brentwood
Link to NHLE summary	http://list.english-
•	heritage.org.uk/resultsingle.aspx?uid=1293260
	X : 1 : 1 : 1 : 1 : 1 : 1 : 1 : 1 : 1 :
Does a development/planning brief exist for the	Yes, in that the chapel will be a Cemetery chapel
site?	in connection with the new use of its land as an
	RC Cemetery.
If yes, when was this produced	Droft Development Appreciations of
	Draft Development Appraisal and proposed
	business plan received with EH grant application
le the cite climible to receive Ell grant cid?	in June 2009.
Is the site eligible to receive EH grant aid?	It is receiving grant
If yes, for what type of work/project?	Project development and urgent repairs
Original use	Chapel/Mausoleum
Last known use	As above
Potential future uses	As above
Date that the site has been vacant since	Not known – the feasibility study of March 2008
	notes that the building has been redundant for a
	number of years. Essex County Council's BAR
	Register of 1995 records the chapel as not in
If in use/part use, please state	use.
Which areas of the site are known to be of concern?	The chapel
Is the site for sale?	No
io the for suici	
Lead contact at the local planning authority	Number: 01227 312620
	Email address: planning@brentwood.gov.uk
	Local Authority: Brentwood Borough Council

### Church of St Mary, Ickworth Park, Suffolk, East of England



Name of priority site	Church of St Mary, Ickworth Park, Suffolk, East of
	England
Name of site(s) as published on the HAR	Church of St Mary,
Register	Ickworth Park,
Search for this site on the online Heritage at	
Risk Register	
Link to NHLE summary	http://list.english-
	heritage.org.uk/resultsingle.aspx?uid=1187001
Does a development/planning brief exist for	Development brief being prepared by Ickworth Church
the site?	Conservation Trust (ICCT)
	Registered Charity No 1116545
Is the site eligible to receive EH grant aid?	Yes
If yes, for what type of work/project?	Research/interpretation of church, churchyard
	and surrounding historic landscape (deserted
	medieval village)
	Conservation of historic fabric of church
Original use	Parish church for former village of Ickworth, survived
	as isolated church when park was formed in C18 by
	Brown. Parochial activities moved to Horringer and
	Westley. Mausoleum of Hervey family.
Last known use	Consecrated but not in parochial use, private chapel.
	Hervey mausoleum in continuing use. Ickworth House
Detential future uses	and park owned by National Trust.
Potential future uses	Family chapel and mausoleum
	Interpretation
	Potential performance and exhibition space
Date that the site has been vacant since	Remains in use as family chapel and mausoleum.
If in use/part use, please state	
Which areas of the site are known to be of	Roof covering and roof structure-water
concern?	penetration.
	Wall structures and tower affected by water
	penetration; salt migration affecting plaster,
	wall paintings, stained glass and memorials.
	Joinery, fabrics and furnishings.
	Churchyard overgrown, monuments damaged.
	Crypt water penetration.
Is the site for sale?	No
Lead contact at the local planning authority	Name: Christine Leveson
	Number: 01284 757356
	Email address: chris.leveson@stedsbc.gov.uk
40	Local Authority: St Edmundsbury DC

# Church of St Mary the Virgin (Old Parish Church), Clophill, Bedfordshire, East of England



Name of priority site	Church of St Mary the Virgin (Old Parish Church),
	Clophill, Bedfordshire, East of England
Name of site(s) as published on the HAR	Church of St Mary the Virgin
Register	(Old Parish Church),
Search for this site on the online Heritage at Risk	Clophill
Register	
Link to NHLE summary	http://list.english-
	heritage.org.uk/resultsingle.aspx?uid=1113735
Does a development/planning brief exist for the	Not as such, but there is a scheme for repairs
site?	and re-roofing which has Scheduled Monument
	Consent.
Is the site eligible to receive EH grant aid?	Yes. Grant has been offered for urgent
<b>3</b>	conservation of the building.
	g.
Original use	Church
Last known use	Mortuary chapel until mid-1950s
Potential future uses	The current proposals are to repair and
	consolidate the upstanding remains. A longer
	term scheme may involve reinstating doors and
	windows and re-roofing the building.
	g v v v v
Date that the site has been vacant since	N/A
If in use/part use, please state	
Which areas of the site are known to be of	All areas of the ruins and graveyard
concern?	• Tower
	Wall tops and windows
	vvaii tops and windows
Is the site for sale?	No
is the site for sale:	140
Lead contact at the local planning authority	Name: Richard Ellis
Lead Contact at the local planning authority	Number:0300 300 4423
	Email address:
	Richard.ellis@centralbedfordshire.gov.uk
	Local Authority: Central Bedfordshire Council

### Elstow Manor House, Bedfordshire, East of England



Name of priority site	Elstow Manor House, Bedfordshire, East of
rume of priority site	England
Name of site(s) as published on the HAR Register	Elstow Manor House, (Remains of), Elstow
Search for this site on the online Heritage at Risk	Listow Marior Flouse, (Normalins or), Listow
Register	
Link to NHLE summary	http://list.english-
	heritage.org.uk/resultsingle.aspx?uid=1005405
	inomage.org.anviceditolingie.acpx.aid=1000100
Does a development/planning brief exist for the	Yes, Planning Permission pursuant to
site?	development brief granted to Elstow Parish
Site:	Council for new hall within part of the site.
If you when was this produced	Council for flew flair within part of the site.
If yes, when was this produced	June 2005
le the cite climible to receive FII mont cid?	
Is the site eligible to receive EH grant aid?	Yes
Maria Canada (Canada Canada Ca	
If yes, for what type of work/project?	<ul> <li>Conservation of upstanding remains</li> </ul>
	Site management
	<ul> <li>Interpretation</li> </ul>
Original use	Pre-dissolution convent, subsequently manor
	house.
Last known use	Vacant – roofless upstanding scheduled
	monument.
Potential future uses	Parish hall
Date that the site has been vacant since	Pre-1900
If in use/part use, please state	
Which areas of the site are known to be of	Wall tops - ongoing water penetration
concern?	Clunch masonry in porch and mullion and
	transom windows in very poor condition
	• •
	Integrity of the pilasters, niche and
	doorway of the porch
Is the site for sale?	No
Lead contact at the local planning authority	Name: Ian Johnson
	Number: 01234 221953 (ext 2953)
	Email address: ian.johnson@bedford.gov.uk
	Local Authority: Bedford Borough Council

### Knebworth House, Knebworth, Hertfordshire, East of England



Name of priority site	Knebworth House, Knebworth, Hertfordshire, East
	of England
Name of site(s) as published on the HAR Register	Knebworth House, Knebworth, Hertfordshire
Search for this site on the online Heritage at Risk Register	
Link to NHLE summary	http://list.english-
	heritage.org.uk/resultsingle.aspx?uid=1102767
Does a development/planning brief exist for the site?	No
If yes, when was this produced (please provide	
month and year)?	
Is the site eligible to receive EH grant aid?	Building is eligible for English Heritage grants. An
	application is currently under consideration for
If yes, for what type of work/project?	repairs to the central west façade. A previous
	phase of repairs received a grant in 1999.
	Current application will include repairs to render
	and upper level detailing. Repairs to main roof
	covering and repairs to the structure and cladding
	of two pinnacles. Monitoring, recording and a final
	report. Estimated costs: £240,000.
Original use (if known, if not known, please state	Residential
first known use)	Residential
Last known use	Residential
Potential future uses	Residential
	Commercial Visitor attraction/events
	Commercial conference uses
Date that the site has been vacant since (month and	Occupied residential and open to public
year)	
If in use/part use, please state	
Which areas of the site are known to be of concern?	Central west façade
Is the site for sale?	No
Lead contact at the local planning authority	Name: Liz Marten
, , , , , , , , , , , , , , , , , , ,	
	Number: 01462 474000
	Email address: Liz.Marten@north-herts.gov.uk
	Email addition. Elz.ivialton enorth horto.gov.dk
	Local Authority: North Hertfordshire District Council
	Local Additionty. Notiti i lettiordatille Diatrict Council

## Langham Airfield Dome Trainer, Langham, Norfolk, East of England



Name of priority site	Langham Airfield Dome Trainer, Langham,
	Norfolk, East of England
Name of site(s) as published on the HAR Register	Langham Airfield Dome Trainer,
Search for this site on the online Heritage at Risk	Langham
Register	
Link to NHLE summary	http://list.english-
	heritage.org.uk/resultsingle.aspx?uid=1003173
Does a development/planning brief exist for the site?	Yes. Draft proposal for stage 1 HLF application successful March 2011.
Site?	successiui March 2011.
If you when was this produced	Stage 2 application due to be made by and of
If yes, when was this produced	Stage 2 application due to be made by end of 2012.
Is the site eligible to receive EH grant aid?	Yes. Grant offered March 2004 for fabric repair of
	concrete shell, repair of internal lining and
	partitions, security measures, and recording.
Original use	RAF training in AA Gunnery.
Last known use	Unused since WW2.
Potential future uses	Heritana diantan and descriptions
Potential future uses	Heritage display and demonstrations
	Education visits
	Friends Activities
Date that the site has been vacant since	Since 1952 when adjacent airfield closed.
If in use/part use, please state	
Which areas of the site are known to be of	Concern relates to the continuing degradation of
concern?	the fabric of the concrete shell.
Is the site for sale?	No. Currently owned by Norfolk Historic Buildings
	Preservation Trust.
Lead contact at the local planning authority	Name: Philip Godwin
	Number: 01263 516131
	Email address: phil.godwin@north-norfolk.gov.uk
	Local Authority: North Norfolk District Council
	Local / tathonty. North Norton District Council

## Remains of Augustinian Priory Gatehouse, Pentney, Norfolk, East of England




Name of male alteration	Democratic of Assessed Colors
Name of priority site	Remains of Augustinian Priory Gatehouse,
	Pentney, Norfolk, East of England
Name of site(s) as published on the HAR Register	Remains of Augustinian Priory,
Search for this site on the online Heritage at Risk	Pentney
Register	
Links to NHLE summary	http://list.english-
•	heritage.org.uk/resultsingle.aspx?uid=1342419
	http://list.english-
	heritage.org.uk/resultsingle.aspx?uid=1019666
	Tierrage.org.aivresuitsingie.aspx:aia=1010000
Door a day clanment/planning brief exist for the	No
Does a development/planning brief exist for the	INU
site?	No.
Is the site eligible to receive EH grant aid?	Yes
If yes, for what type of work/project?	Secular grant for renovation / recording /
	archaeology / investigation
Original use	Priory Gatehouse
Last known use	Farm house and outbuildings
	3
Potential future uses	Conversion – possible tourism or leisure use
Totolital latare adds	Position position tourion of foldare dec
Date that the site has been vacant since	Since reformation – in grounds of an occupied
Date that the site has been vacant since	
If in weathers were placed at the	property
If in use/part use, please state	D (1)
Which areas of the site are known to be of	Roofless ruin with structural issues –
concern?	architectural detail is vulnerable to loss
Is the site for sale?	No
Lead contact at the local planning authority	Name: Pam Lynn
	Email address: Pam.lynn@west-norfolk.gov.uk
	Linaii addiess. i am.iyime west-nonoik.gov.dk
	Local Authority: Paraugh of Kinga Lynn and West
	Local Authority: Borough of Kings Lynn and West
	Norfolk

# St George's Theatre, St George's Plain, Great Yarmouth, Norfolk, East of England



Name of priority site	St George's Theatre, St George's Plain, Great
	Yarmouth, Norfolk, East of England
Name of site(s) as published on the HAR Register	St George's Theatre,
Search for this site on the online Heritage at Risk	St George's Plain,
Register	Great Yarmouth
Link to NHLE summary	http://list.english-
·	heritage.org.uk/resultsingle.aspx?uid=1245919
Does a development/planning brief exist for the	Not as such, but the theatre is currently being
site?	converted into a multi-purpose arts venue and a
	brief was prepared for this as part of the Sea-
	Change funding application (October 2008).
Is the site eligible to receive EH grant aid?	Yes, and the project has been allocated
	£250,000 of EH funding for essential repairs
If yes, for what type of work/project?	including
	<ul> <li>Replacement Lead Roof</li> </ul>
	Brickwork Repairs
	Stonework Repairs
	Joinery Repairs
	Structural Repairs to the Cupola
Original use	Chapel
Last known use	Theatre
Potential future uses	Currently undergoing conversion to multi-purpose
	arts venue, with capacity for 300 seats
	(traditional proscenium theatre, theatre in the
	round, open exhibition space etc)
Date that the site has been vacant since	
If in use/part use, please state	2006
Which areas of the site are known to be of	Cupola
concern?	Roof
	External Brickwork
	External Stonework
	Gallery Structure
Is the site for sale?	No
Lead contact at th local planning authority	Name: Darren Barker (Conservation Officer)
	Number: 01493 846195
	Email address: darren@great-yarmouth.gov.uk
	Local Authority: Great Yarmouth Borough
	Council

## St Osyth's Priory, St Osyth, Tendring, Essex, East of England



Name of priority site	St Osyth's Priory, St Osyth, Tendring, Essex, East of England
Name of site(s) as published on the HAR Register Search for this site on the online Heritage at Risk	St Osyth's Priory, St Osyth
Register	
Link to NHLE summary	http://list.english- heritage.org.uk/resultsingle.aspx?uid=1146545
Does a development/planning brief exist for the site?	No
Is the site eligible to receive EH grant aid?	It is receiving grant for project development and repairs.
If yes, for what type of work/project?	
Original use	Monastery, transformed into a great house in the 16 <sup>th</sup> century, with associated offices, estate buildings etc.
Last known use	Residential in part
Potential future uses	Principally residential, but some scope for other uses.
Date that the site has been vacant since	Partly used as houses, partly vacant.
If in use/part use, please state	
Which areas of the site are known to be of concern?	The Priory requires through-going cyclical repair. Some parts are severely decayed.
Is the site for sale?	No
Lead contact at the local planning authority	Name: Phil Hornby
	Number: 01255 686170
	Email address: phornby@tendringdc.gov.uk
	Local Authority: Tendring District Council

## Tilty Mill, Tilty, Essex, East of England



Name of priority site	Tilty Mill, Tilty, Essex, East of England
Name of site(s) as published on the HAR Register	Tilty Mill,
Search for this site on the online Heritage at Risk	Tilty
Register	
Link to NHLE summary	http://list.english-
	heritage.org.uk/resultsingle.aspx?uid=1112221
Does a development/planning brief exist for the	No
site?	V
Is the site eligible to receive EH grant aid?	Yes, subject to market valuation
If you for what type of work/project?	Ecceptial building tabric and atrustural repairs
If yes, for what type of work/project?	Essential building fabric and structural repairs
Original use	Watermill Agricultural building
Original use	Watermin Agricultural building
Last known use	Watermill last in use c.1950
	Traterniii laet iir aee erreee
Potential future uses	Restored watermill
Date that the site has been vacant since	1950s
If in use/part use, please state	
Which areas of the site are known to be of	Some structural failures
concern?	<ul> <li>Roof and general repairs</li> </ul>
Is the site for sale?	No
Lead contact at the local planning authority	Name: Barbara Bosworth
Lead Contact at the local planning authority	INAITIC. DAIDAIA DOSWOILII
	Number: 01799 510462
	Email address: bbosworth@uttlesford.gov.uk
	Local Authority: Uttlesford District Council

#### **London Heritage at Risk Priority Sites 2012**

- Abney Park Cemetery, Hackney
- Crossways, 134 Church Road, Hanwell, Ealing
- Finsbury Health Centre, Pine Street, Islington
- Gunnersbury Park (including the west and east stables, the large and small mansions and other structures), Hounslow
- Hanwell flight of locks and brick boundary wall of St Bernard's Hospital, Ealing
- Kensal Green (All Souls) Cemetery (including the Anglican Chapel, a number of monuments and other structures), Kensington and Chelsea
- Manor Farm barn, High Street, Harmondsworth, Hillingdon
- Tide Mill (known as the House Mill), Three Mill Lane, Newham
- Whitechapel High Street and Stepney Green Conservation Areas (High Street 2012), Tower Hamlets
- 94 Piccadilly, Westminster

## Abney Park Cemetery, Hackney, London



Name of priority site	Abnov Bark Cometery Hackney Landen
Name of priority site	Abrasy Park Cemetery, Hackney, London
Name of site(s) as published on the HAR Register	Abney Park Cemetery
Search for this site on the online Heritage at Risk	
Register	
Link to NHLE summary	http://list.english-
	heritage.org.uk/resultsingle.aspx?uid=1000789
Does a development/planning brief exist for the site?	No
Is the site eligible to receive EH grant aid?	Yes
If yes, for what type of work/project?	<ul> <li>Conservation Management Plan for monuments and landscape</li> <li>Survey/condition report of listed buildings</li> <li>Repair and reuse</li> </ul>
Original use	Non-conformist garden cemetery and educational arboretum
Last known use	One of Hackney's green space parks
Potential future uses	N/A – currently in use
Date that the site has been vacant since	Not vacant
If in use/part use, please state	In use as a nature reserve, green space/park with education programmes and some courtesy burials.
Which areas of the site are known to be of concern?	<ul> <li>Mortuary Chapel listed at grade II</li> <li>Condition of the Registered Park and Garden grade II</li> <li>Listed monuments</li> </ul>
Is the site for sale?	No
Lead contact at the local planning authority	Name: Rodney Keg Manager – Urban Design Conservation and Sustainability Number: 020 8356 7739 Email address: planning@hackney.gov.uk Local Authority: London Borough of Hackney

## Crossways, 134 Church Road, Hanwell, Ealing W7, London



Name of priority site	Crossways, 134 Church Road, Hanwell, Ealing W7, London
Name of site(s) as published on the HAR Register Search for this site on the online Heritage at Risk Register	Crossways, 134 Church Road, Hanwell W7
Link to NHLE summary	http://list.english- heritage.org.uk/resultsingle.aspx?uid=1358740
Does a development/planning brief exist for the site?	No
Is the site eligible to receive EH grant aid?	Yes
If yes, for what type of work/project?	An HBMDL Grant has been authorised to underwrite the costs of serving a Repairs Notice on the owner (legal costs, valuation, condition survey, QS report, structural engineers report)
Original use	Residential
Last known use	Residential
Potential future uses	Residential
Date that the site has been vacant since  If in use/part use, please state	May, 2003
Which areas of the site are known to be of concern?	The overall condition of the building is very poor and deteriorating. The spine wall through the building is vulnerable and requires further urgent works to prop the building. There is extensive damp, wet rot, ceilings and floors have failed, roof requires full repair, windows broken/missing. A full condition survey has been carried out and the results of this are anticipated shortly.
Is the site for sale?	No
Lead contact at the local planning authority	Name: Rosemarie Wakelin Number: 0208 825 5000 Email address: WakelinR@ealing.gov.uk Local Authority: LB Ealing

### Finsbury Health Centre, Pine Street, Islington EC1, London



Name of priority site	Final word Locath Control Ding Ctroat Jolington
Name of priority site	Finsbury Health Centre, Pine Street, Islington
	EC1, London
Name of site(s) as published on the HAR Register	Finsbury Health Centre,
Search for this site on the online Heritage at Risk	Pine Street EC1
Register	
Link to NHLE summary	http://list.english-
	heritage.org.uk/resultsingle.aspx?uid=1297993
Does a development/planning brief exist for the site?	No
Is the site eligible to receive EH grant aid?	Yes
is the site eligible to receive Lit grant alu!	163
If yes, for what type of work/project?	Condition survey/development brief
ii yes, for what type or work/project:	
	Urgent repairs
Original use	Health clinic
Last known use	Health clinic
Potential future uses	Health Clinic
	Office
Date that the site have been vacant since	N/A - In use
Which areas of the site are known to be of	Roofs require permanent repairs
concern?	Windows need replacement
	Tiles to outer walls delaminating
	Rainwater goods need upgrading
Is the site for sale?	No
Lead contact at the local planning authority	Name: Luciana Grave
planting definition	Number: 020 7527 2389
	114111001. 020 1021 2000
	Email address: luciana.grave@islington.gov.uk
	Local Authority: LB Islington

#### **Gunnersbury Park, Hounslow, London**



#### Name of priority site

Name of site(s) as published on the HAR Register and link to NHLE summary

Search for these sites on the online Heritage at Risk Register

Gunnersbury Park (including the west and east stables, the large and small mansions and other structures), Hounslow, London

Gunnersbury Park http://list.english-

heritage.org.uk/resultsingle.aspx?uid=1000808

Archway near east entrance lodge, Gunnersbury Avenue, Gunnersbury Park W3 http://list.english-

heritage.org.uk/resultsingle.aspx?uid=1080332

Boundary wall at Gunnersbury Park, Gunnersbury Avenue, Gunnersbury Park W3 http://list.english-

heritage.org.uk/resultsingle.aspx?uid=1322060

East lodge to Gunnersbury Park, Gunnersbury Avenue, Gunnersbury Park W3 http://list.english-

heritage.org.uk/resultsingle.aspx?uid=1080334

East stables in Gunnersbury Park, Gunnersbury Avenue, Gunnersbury Park W3 http://list.english-

heritage.org.uk/resultsingle.aspx?uid=1358316

Gothic Boathouse, Gunnersbury Avenue, Gunnersbury Park W3 http://list.english-

heritage.org.uk/resultsingle.aspx?uid=1189588

Gothic ruins in Gunnersbury Park, Gunnersbury Avenue, Gunnersbury Park W3 <a href="http://list.english-heritage.org.uk/resultsingle.aspx?uid=1080335">http://list.english-heritage.org.uk/resultsingle.aspx?uid=1080335</a>

	1
	North Lodge, Gunnersbury Avenue, Gunnersbury Park W3 <a href="http://list.english-heritage.org.uk/resultsingle.aspx?uid=1294205">http://list.english-heritage.org.uk/resultsingle.aspx?uid=1294205</a>
	The Large Mansion, Gunnersbury Park House, Gunnersbury Avenue, Gunnersbury Park W3 <a href="http://list.english-heritage.org.uk/resultsingle.aspx?uid=1358312">http://list.english-heritage.org.uk/resultsingle.aspx?uid=1358312</a>
	The Small Mansion, Gunnersbury House, Gunnersbury Avenue, Gunnersbury Park W3 <a href="http://list.english-heritage.org.uk/resultsingle.aspx?uid=1080330">http://list.english-heritage.org.uk/resultsingle.aspx?uid=1080330</a>
	West Lodge and arch, Gunnersbury Avenue, Gunnersbury Park W3 <a href="http://list.english-heritage.org.uk/resultsingle.aspx?uid=1389619">http://list.english-heritage.org.uk/resultsingle.aspx?uid=1389619</a>
	West stable block in Gunnersbury Park, Gunnersbury Avenue, Gunnersbury Park W3 <a href="http://list.english-heritage.org.uk/resultsingle.aspx?uid=1096950">http://list.english-heritage.org.uk/resultsingle.aspx?uid=1096950</a>
Does a development/planning brief exist for the site?	Conservation Management Plan compiled in June 2008 by Chris Blandford Associates
Is the site eligible to receive EH grant aid?	Yes
If yes, for what type of work/project?	<ul> <li>Condition surveys – grant taken up in 2011 for survey of 18 different listed buildings and structures on site</li> <li>Masterplan for site</li> <li>Repairs to individual buildings – grant work commenced in April 2012 for essential repairs to Large Mansion, Small Mansion, West Lodge, North Lodge, East Lodge and adjacent archway. Expected completion autumn 2012</li> </ul>
Original use	Two stately homes and associated pleasure
Last known use	gardens/grounds and structures  As existing – public park with local museum. All buildings on HAR either vacant or have had no formal use – exception being the stables, which was used for grounds maintenance.
Potential future uses	Park to remain as public park – HLF     Parks For People Stage 1 bid passed in     June 2012 for restoration and     reinstatement of the historic parkland     area close to the mansions. Bid includes     reuse of the Orangery and Temple for     events/catering/educational use.

	<ul> <li>Museum in Large Mansion - HLF Heritage Grant Stage 1 bid passed in July 2012 for refurbishment/repairs and reuse as museum with flexibility for additional use for functions.</li> <li>Options for other buildings being explored as part of Masterplan for entire park. Future uses for Orangery and Temple secured through Parks For People scheme (as above). North Lodge to be repaired with EH grant assistance and to be used by community groups working within the park. West Lodge to be repaired with EH grant assistance – want to promote full refurbishment and reintroduction of residential use by Hounslow Council. Marketing strategy for Small Mansion and Stables seeks to establish possible uses and users.</li> </ul>
Date that the site has been vacant since	Some buildings partly in use. Others have not
	been formally used since the estate was taken
If in use/part use, please state	into public ownership.
Which areas of the site are known to be of	Condition of the buildings – particularly
concern?	those on the Heritage at Risk Register and are subject to recent EH grant offer
	for urgent repairs
	Securing new and appropriate uses for
	the buildings – bearing in mind their
	public ownership, location within a public
	park with limited access and minimal curtilage land for parking or private
	gardens
Is the site for sale?	Yes – formal marketing has commenced (end
	June 2012) looking for potential leaseholders for
	the Small Mansion and Stables blocks. The
	marketing procedure runs over a 3 or 4 month period – EH to be involved throughout.
Contact details	Name: Bridget Gregory (Ealing Project Manager)
	Number: 020 8825 9681
	Email address: GregoryB@ealing.gov.uk
Lead contact at the local planning authority	Name: Maggie Urquhart
	Number: 020 8583 4941
	Email address:
	maggie.urghart@hounslow.gov.uk
	Local Authority: Hounslow

# Hanwell flight of locks and brick boundary wall of St Bernard's Hospital, Ealing, London





Name of priority site	Hanwell flight of locks and brick boundary wall of
Name of cita(s) as published on the HAR Register.	St Bernard's Hospital, Ealing, London  Hanwell flight of locks and brick boundary wall of
Name of site(s) as published on the HAR Register	, ,
Search for this site on the online Heritage at Risk Register	St Bernard's Hospital, Ealing
	http://ligt.ongligh
Link to NHLE summary	http://list.english-
	heritage.org.uk/resultsingle.aspx?uid=1001963
Does a development/planning brief exist for the	Draft master plan in preparation for St Bernard's
site?	Hospital site (includes the Wall section of SAM).
Is the site eligible to receive EH grant aid?	Yes: English Heritage funding of £7,000 for a 3
	year management agreement has enabled British
If yes, for what type of work/project?	Waterways to organise 5 activity days with the
	local community and Ealing Rangers, in this first
	year. A total of 61 volunteers have worked for a
	total of 311 hours, with an average of 12
	volunteers at each session, on improvements
	and conservation works at the locks and side
	ponds. They have made the site safe, improved
	paths and created some natural habitat. These
	volunteers are establishing themselves as
	'Friends of Hanwell Flight'. This will benefit the
	long term sustainable management of the site as
	eventually they will undertake the regular
	vegetation maintenance themselves.
Original use	Flight of locks and brick boundary wall
Last known use	Flight of locks and brick boundary wall
Potential future uses	Working canal
Totalitati fataro acco	Amenity
Data that the alterna have a second alterna	Leisure
Date that the site has been vacant since	Working canal
If in use/part use, please state	Boundary Wall between canal and
	hospital
	Amenity
	Leisure
Which areas of the site are known to be of	Flight of locks
concern?	Side Ponds
	Boundary Wall
Is the site for sale?	No
Lead contact at the local planning authority	Name: Rosemarie Wakelin
Louis contact at the local planning authority	Principal Conservation Officer
	Number: 020 8825 6600
	Email address: WakelinR@ealing.gov.uk
	Local Authority: Ealing Council

# Kensal Green (All Souls) Cemetery (including the Anglican Chapel, a number of monuments and other structures), Kensington and Chelsea



Name of priority site	Kensal Green (All Souls) Cemetery (including the
	Anglican Chapel, a number of monuments and
	other structures), Kensington and Chelsea, London
	London
Name of site(s) as published on the HAR Register	Kensal Green (All Souls) Cemetery
and link to NHLE summary	http://list.english-
Search for these sites on the online Heritage at Risk	heritage.org.uk/resultsingle.aspx?uid=1000817
Register	Boundary wall
	to Kensal Green Cemetery,
	Harrow Road W10
	http://list.english-
	heritage.org.uk/resultsingle.aspx?uid=1191000
	Monuments
	at Kensal Green Cemetery,
	Harrow Road
	http://list.english-
	heritage.org.uk/resultsingle.aspx?uid=1358178 (In the 2012 register, this comprises 32 individual
	entries)
	,
	The Anglican Chapel,
	Harrow Road, Kensal Green Cemetery W10
	http://list.english-
	heritage.org.uk/resultsingle.aspx?uid=1190995
	The Neath Colonia de
	The North Colonnade, Harrow Road,
	Kensal Green Cemetery W10
	http://list.english-
	heritage.org.uk/resultsingle.aspx?uid=1080629
Does a development/planning brief exist for the	Management Plan for the Cemetery.
site?	March 2004 (more of a 'how to survey your
	monument' document).

Is the site eligible to receive EH grant aid?	Yes
If yes, for what type of work/project?	<ul> <li>Condition surveys of listed tombs and monuments.</li> <li>Repair works/conservation of listed tombs and monuments.</li> <li>Ditto listed buildings and structures.</li> <li>Conservation Management Plan for the cemetery – to look at repairs and maintenance of tombs and management of the grade I Registered Park and Garden</li> </ul>
Original use	Cemetery
Last known use	Still operating as a cemetery
Potential future uses	<ul> <li>Will continue as a working cemetery, although could look to promote greater public use by promotion of wildlife, educational use</li> <li>Scope for the Anglican Chapel to be used for education, functions etc. if repaired. Currently discussing the possibility of a feasibility study to look at future uses</li> </ul>
Which areas of the site are known to be of concern?	<ul> <li>Grade II listed boundary wall to Harrow Road partially collapsed and partially dismantled where at risk of further collapse. In need of substantial rebuilding. Works due to commence in September 2012 with the benefit of EH grant funding.</li> <li>Grade I listed Anglican Chapel, not currently used – in need of repair.</li> <li>Grade II listed Northern Colonnade interior in poor condition. One bay currently under repair, with the benefit of EH grant funding.</li> <li>The 32 listed monuments now included in the Heritage at Risk Register. There are also many unlisted monuments that are in a poor state of repair.</li> <li>Management of the grade I Registered Park and Garden – particularly in respect to the design and location of new memorials and burials, management of waste materials, maintenance of key routes through the site</li> </ul>
Is the site for sale?	No
Lead contact at the local planning authority	Name: Mark Butler  Number: 0207 361 3000  Email address: Mark.Butler@rbkc.gov.uk  Local Authority: Royal Borough of Kensington & Chelsea.

#### Manor Farm barn, High Street, Harmondsworth, Hillingdon, London



Name of priority site	Manor Farm barn, High Street, Harmondsworth,
	Hillingdon, London
Name of site(s) as published on the HAR Register	Manor Farm barn,
Search for this site on the online Heritage at Risk	High Street,
Register	Harmondsworth
Link to NHLE summary	http://list.english-
	heritage.org.uk/resultsingle.aspx?uid=1194332
Does a development/planning brief exist for the site?	No
Is the site eligible to receive EH grant aid?	The property is now in English Heritage ownership.
Original use	Agricultural Barn
Last known use	Storage
Potential future uses	Heritage site
Date that the site has been vacant since (month	The barn has not been in continuous use for
and year)	many years, but is now open to the public by
	English Heritage on the second and fourth
If in use/part use, please state	Sundays of the month between April and October.
Which areas of the site are known to be of	Slipped tiles on roof
concern?	<ul> <li>Timber frame repairs needed</li> </ul>
	<ul> <li>Exterior weatherboarding needs repair and/or re-fixing</li> </ul>
Is the site for sale?	No
Lead contact at the local planning authority	Name: Sarah Harper
	Number: 01895 558206
	Email address: SHarper2@Hillingdon.gov.uk
	Local Authority: LB Hillingdon

### Tide Mill (known as the House Mill), Three Mill Lane, Newham E3, London



Name of priority site	Tide Mill (known as the House Mill), Three Mill Lane,
	Newham E3, London
Name of site(s) as published on the HAR	Tide Mill (known as the House Mill),
Register	Three Mill Lane E3
Search for this site on the online Heritage at Risk	
Register	
Link to NHLE summary	http://list.english-
	heritage.org.uk/resultsingle.aspx?uid=1080970
Does a development/planning brief exist for	Options Appraisal produced (June 2010). The site is
the site?	also within the area covered by Three Mills Land Use
	and Design Brief produced for London Thames
	Gateway Development Corporation (LTGDC).
Is the site eligible to receive EH grant aid?	Yes – Grade I listed and included on the HAR
	Register
If yes, for what type of work/project?	<ul> <li>EH Grant towards preparation of Options</li> </ul>
	Appraisal – grant paid
	<ul> <li>EH Grants towards preparation of</li> </ul>
	Conservation Management Plan and
	Archaeological Report – completed.
	<ul> <li>HLF Grant – working towards Stage 2 bid</li> </ul>
	application but match funding efforts have
	been unsuccessful to date, despite strenuous
	efforts. Several funding bodies are currently
	considering requests for funding.
Original use	Tide powered mill
Last known use	Current use – Museum, office, cafe
Potential future uses	Enhanced museum (restored machinery,
	interpretation, alternative power) - working
	towards full use of House Mill as Museum.
	<ul> <li>Enhanced café and other facilities – important</li> </ul>
	in helping to make the mill financially viable.
Date that the site have been vacant since	In use but underused due to fire/access issues and
	lack of facilities. Much of mill building is effectively
If in use/part use, please state	empty due to removal of machinery/wheels.
Which areas of the site are known to be of	Mill wheels – in pieces
concern?	Interior of House Mill. Underused, primarily
	due to access/fire rating issues etc.
Is the site for sale?	No
Lead contact at the local planning authority	Name: Ben Hull (Conservation Officer)
Lead contact at the local planning authority	Number: 020 3373 9574
	Email address:ben.hull@newham.gov.uk
	Local Authority: London Borough of Newham
	Local Authority. London Borough of Newhall

### Whitechapel High Street and Stepney Green Conservation Areas (High Street 2012), Tower Hamlets, London





Name of priority site	Whitechapel High Street and Stepney Green
Tham of priority one	Conservation Areas (High Street 2012), Tower
	Hamlets, London
Name of site(s) as published on the HAR	Whitechapel High Street
Register	Stepney Green
Search for these sites on the online Heritage at	Cloping Groom
Risk Register	
Link to NHLE summary	N/A
Does a development/planning brief exist for	High Street 2012 is a strategic initiative supported by
the site?	English Heritage, LDA (Design for London, Transport
	for London), London Borough of Tower Hamlets,
	London Borough of Newham
Is the site eligible to receive EH grant aid?	Whitechapel High Street PSiCA is within the
	Whitechapel High Street Conservation Area. Works
	complete.
	Mile End Terrace PSiCA is within the Stepney Green
	Conservation Area. Works complete.
If yes, for what type of work/project?	Restoration and enhancement of original features to
	targeted groups of buildings.
Original use	N/A
Last known use	N/A
Potential future uses	N/A – buildings are in use
Date that the site have been vacant since	N/A
Which areas of the site are known to be of	Poor condition of conservation area/listed
concern?	buildings.
	Removal of original features such as shop
	fronts, shop front corbels and upper floor
	windows and installation of inappropriate
	replacements.
	<ul> <li>Installation of inappropriate shop front fascia</li> </ul>
	signs.
	<ul> <li>Inappropriate render, painting of upper floors.</li> </ul>
Is the site for sale?	N/A
Lead contact at the local planning authority	Name: Ben Pearce
	Number: 020 7364 0462
	Email address:ben.pearce@towerhamlets.gov.uk
	Local Authority: London Borough of Newham

#### 94 Piccadilly, Westminster W1, London



Name of priority site	94 Piccadilly, Westminster W1, London
Name of site(s) as published on the HAR Register Search for this site on the online Heritage at Risk Register	94 Piccadilly W1
Link to NHLE summary	http://list.english- heritage.org.uk/resultsingle.aspx?uid=1226748
Does a development/planning brief exist for the site?	No
Is the site eligible to receive EH grant aid?	No
Original use	Town Mansion
Last known use	The Naval and Military Club
Potential future uses	<ul> <li>Private house</li> <li>Private members club</li> <li>Hotel</li> <li>Leisure/entertainment</li> <li>Cultural/institutional</li> </ul>
Date that the site has been vacant since  If in use/part use, please state	1999
Which areas of the site are known to be of concern?	Water ingress on western side has now been prevented.
Is the site for sale?	No
Lead contact at the local planning authority	Name: Matthew Pendleton
	Number: 020 7641 5971 Email address:mpendelton@westminster.gov.uk Local Authority: Westminster City Council

#### North East Heritage at Risk Priority Sites 2012

- Bowes Railway Incline, Birtley, Gateshead
- Greenhouse east of Felton Park with potting shed, Felton Park, Felton, Northumberland
- Harperley Working Camp, WWII POW Camp at Craigside, Wolsingham, County Durham
- Kirkleatham Hall Stables and Landscape (Kirkleatham Hall Stables, Bastion and haha wall north of Kirkleatham Hall Stables, Bastion north west of Kirkleatham Hall Stables), Redcar, Tees Valley
- Monastic cell and medieval tower, Coquet Island, Hauxley, Northumberland
- Prebends' Bridge, Durham and Framwellgate, Durham, County Durham
- Ravensworth Castle, Lamesley (Ravensworth Castle and Nash House), Gateshead
- Sockburn Hall and Church (Sockburn Hall, and the Church of All Saints) Sockburn Lane, Sockburn, Darlington
- Small multivallatehillfort and tower mill on Shackleton Beacon Hill, Heighington, Darlington
- Ushaw College, Esh (Chapel of St Michael at College of St Cuthbert, Former Junior SeminaryChapel of St. Aloysius and Bounds Wall), County Durham

### Bowes Railway (Bowes Incline, Birtley, Gateshead and Track, Wagon Shop and associated sheds and structures, Washington), Tyne & Wear, North East



Name of priority site	Bowes Railway (Bowes Incline, Birtley, Gateshead and Track, Wagon Shop and associated sheds and structures, Washington), Tyne & Wear, North East
Name of site(s) as published on the HAR Register Search for this site on the online Heritage at Risk Register	Bowes Railway Incline, Birtley Track, Wagon Shop and associated sheds and structures, Bowes Railway, Washington
Link to NHLE summary	http://list.english- heritage.org.uk/resultsingle.aspx?uid=1003723
Does a development/planning brief exist for the site?	No
Is the site eligible to receive EH grant aid?	Yes (has received several in recent years, including two current cases)
If yes, for what type of work/project?	<ul> <li>Project Development</li> <li>Repairs</li> <li>Capacity-building</li> </ul>
Original use	Standard-gauge rope-hauled railway designed to transport coal.
Last known use	Volunteer-run visitor attraction and museum (current)
Potential future uses	<ul> <li>Remain as a visitor attraction as a preserved railway – it is the world's only operational standard-gauge rope-hauled railway system</li> <li>Remain as a centre for volunteer activity</li> <li>Light industrial units</li> </ul>
Date that the site have been vacant since	The railway ceased core operations in 1974 but the line and associated buildings have been maintained by the Bowes Railway Co.Ltd (a registered charity), largely through LPA funding.
Which areas of the site are known to be of concern?	<ul> <li>Track bed – overgrown with vegetation and suffering from loss of fabric</li> <li>Hauler houses – loss of historic fabric and suffering from vandalism</li> <li>Workshops/locomotive sheds – most need significant structural repairs and also suffer from vandalism</li> </ul>
Is the site for sale?	No
Lead contact at the local planning authority	Name: Mike Lowe Number: 0191-5612546 Email address: mike.lowe@sunderland.gov.uk Local Authority: Sunderland City Council (although the railway also covers Gateshead Metropolitan BC)

# Greenhouse east of FeltonPark with potting shed, FeltonPark, Felton, Northumberland, North East



Name of priority site	Greenhouse east of Felton Park with potting shed, Felton Park, Felton, Northumberland, North East
Name of site(s) as published on the HAR Register Search for this site on the online Heritage at Risk Register	Greenhouse east of Felton Park with potting shed, Felton Park, Felton
Link to NHLE summary	http://list.english- heritage.org.uk/resultsingle.aspx?uid=1154561
Does a development/planning brief exist for the site?	No
Is the site eligible to receive EH grant aid?	Yes (subject of a current grant)
If yes, for what type of work/project?	<ul><li>Project Development</li><li>Repairs</li></ul>
Original use	Greenhouse and Potting Shed
Last known use	Greenhouse and Potting Shed
Potential future uses	<ul> <li>Horticulture</li> <li>Some consideration given to using the potting shed as a holiday let but this is unlikely</li> </ul>
Date that the site have been vacant since	Part of the greenhouse was used by a local florist until circa 2004; however, both it and the potting shed have been out of use since then.
Which areas of the site are known to be of concern?	<ul> <li>The potting shed requires limited masonry repairs.</li> <li>The greenhouse requires a limited amount of replacement glazing, repairs to the metalwork and some attention to the masonry.</li> <li>Works to tackle these issues commenced in 2012 and are due to be completed in 2013.</li> </ul>
Is the site for sale?	No
Lead contact at the local planning authority	Name: Sara Rushton Number: 01670 534058 Email address: sara.rushton@northumberland.gov.uk Local Authority: Northumberland County Council

# Harperley Working Camp, WWII POW Camp at Craigside, Wolsingham, County Durham, North East



Name of priority site	Harperley Working Camp, WWII POW Camp at
Name of priority site	Craigside, Wolsingham, County Durham, North East
Name of site(s) as published on the HAR Register	Harperley Working Camp,
Search for this site on the online Heritage at Risk	WWII POW Camp at Craigside,
Register	Wolsingham
Link to NHLE summary	http://list.english-
,	heritage.org.uk/resultsingle.aspx?uid=1020730
Does a development/planning brief exist for the	No
site?	
Is the site eligible to receive EH grant aid?	Yes (subject of a current grant)
	Project Development
If yes, for what type of work/project?	Repairs
Original use	World War II Prisoner of War camp
Last known use	Part of the site was used as a garden centre, with an
	associated tea room.
Potential future uses	Visitor attraction
	<ul> <li>Limited development in specified areas</li> </ul>
	<ul> <li>Study/Archive Centre to hold POW records</li> </ul>
Date that the site have been vacant since	Disbanded as a POW camp in 1948.
If in use/part use, please state	The garden centre/tea room operation ceased in
	December 2007.
Which areas of the site are known to be of	<ul> <li>49 huts (two of which are of particular interest).</li> </ul>
concern?	The huts were only designed to last around 15
	years and were constructed with non-
	conventional materials, so there is much
	concern over the structural stability of the
	buildings.
	One of the huts contains wall paintings created
	by the prisoners and these items require
In the offer for and O	extremely careful conservation.
Is the site for sale?	Yes – no agent being used; the owner is handling the
Contact details for the agent	sale directly. Name: Mr James McLeod
Contact details for the agent	Number: 01388-527824
Lead contact at the local planning authority	Name: Sandra Robertson
Lead contact at the local planning authority	Number: 0191-3834015
	Email address: sandra.robertson@durham.gov.uk
	Local Authority: Durham County Council

# Kirkleatham Hall Stables and Landscape (Kirkleatham Hall Stables, Bastion and ha-ha wall north of Kirkleatham Hall Stables, Bastion north west of Kirkleatham Hall Stables), Redcar, Tees Valley, North East



Name of priority site	Kirkleatham Hall Stables and Landscape (Kirkleatham Hall Stables, Bastion and ha-ha wall north of Kirkleatham Hall Stables, Bastion north west of Kirkleatham Hall Stables), Redcar, Tees Valley, North East
Name of site(s) as published on the HAR	Kirkleatham Hall Stables,
Register and link to NHLE summary	Kirkleatham,
	Redcar
Search for these sites on the online Heritage at Risk	http://list.english-
Register	heritage.org.uk/resultsingle.aspx?uid=1160085
	Bastion and ha-ha wall
	north of Kirkleatham Hall Stables,
	Kirkleatham, Redcar
	http://list.english-
	heritage.org.uk/resultsingle.aspx?uid=1329608
	Bastion north west of
	Kirkleatham Hall Stables,
	Kirkleatham, Redcar
	http://list.english-
	heritage.org.uk/resultsingle.aspx?uid=1160124
Does a development/planning brief exist for the site?	No

Is the site eligible to receive EH grant aid?	Yes (subject of a current grant)
If yes, for what type of work/project?	<ul><li>Project Development</li><li>Repairs</li></ul>
Original use	All of the buildings and structures were associated with Kirkleatham Hall. The stables were used for equine breeding and horse-racing duties, with the garden features all incidental to the main Hall.
Last known use	As per the original use.
Potential future uses	<ul> <li>An Options Appraisal report produced in May 2011 has raised a number of potential uses for the stables; covering a range of residential, civic, commercial and leisure possibilities. These options are still being considered.</li> <li>The garden features will remain incidental to the landscape.</li> </ul>
Date that the site have been vacant since	Kirkleatham Hall was demolished in 1954 and the associated stables and garden features have not been in significant use ever since.
Which areas of the site are known to be of concern?	The stables and garden features all require significant structural repairs.
Is the site for sale?	No
Lead contact at the local planning authority	Name: Stewart Ramsdale
	Number: 01287-612349
	Email address: stewart.ramsdale@redcar-cleveland.gov.uk
	Local Authority: Redcar & Cleveland Borough Council

# Monastic cell and medieval tower, CoquetIsland, Hauxley, Northumberland, North East




Name of site(s) as published on the HAR Register Search for this site on the online Heritage at Risk Register Link to NHLE summary  Does a development/planning brief exist for the site? Is the site eligible to receive EH grant aid? If yes, for what type of work/project?  Original use  C7 monastic cell, with later addition of a medieval tower.  Last known use  The remains of the cell and tower were incorporated into C19 buildings associated with the lighthouse erected on the island. Coquet Island is an extremely important wild bird reserve and is overseen by RSPB wardens.  Potential future uses  Date that the site have been vacant since  Hauxley, Northumberland, North East Monastic cell and medieval tower, Coquet Island, Hauxley  No  Test subject of a current grant) Repairs  C7 monastic cell, with later addition of a medieval tower.  The remains of the cell and tower were incorporated into C19 buildings associated with the lighthouse erected on the island. Coquet Island is an extremely important wild bird reserve and is overseen by RSPB wardens.  To remain as currently employed – the importance of the site as a reserve for wild birds means that there is little scope to introduce new uses.  The monastic cell was dissolved in the C16 but the lighthouse has been in operation since 1841 (although it is now automatic, with no keeper	Name of priority site	Monastic cell and medieval tower, Coquet Island,
Register Search for this site on the online Heritage at Risk Register Link to NHLE summary  Does a development/planning brief exist for the site? Is the site eligible to receive EH grant aid? If yes, for what type of work/project?  Original use  C7 monastic cell, with later addition of a medieval tower.  Last known use  The remains of the cell and tower were incorporated into C19 buildings associated with the lighthouse erected on the island. Coquet Island is an extremely important wild bird reserve and is overseen by RSPB wardens.  Potential future uses  To remain as currently employed – the importance of the site as a reserve for wild birds means that there is little scope to introduce new uses.  Date that the site have been vacant since  The monastic cell was dissolved in the C16 but the lighthouse has been in operation since 1841		Hauxley, Northumberland, North East
Search for this site on the online Heritage at Risk Register	Name of site(s) as published on the HAR	Monastic cell and medieval tower,
Link to NHLE summary  http://list.english-heritage.org.uk/resultsingle.aspx?uid=1371130  Does a development/planning brief exist for the site?  Is the site eligible to receive EH grant aid? If yes, for what type of work/project?  Original use  C7 monastic cell, with later addition of a medieval tower.  Last known use  The remains of the cell and tower were incorporated into C19 buildings associated with the lighthouse erected on the island. Coquet Island is an extremely important wild bird reserve and is overseen by RSPB wardens.  Potential future uses  To remain as currently employed – the importance of the site as a reserve for wild birds means that there is little scope to introduce new uses.  Date that the site have been vacant since  The monastic cell was dissolved in the C16 but the lighthouse has been in operation since 1841	Register	Coquet Island,
Link to NHLE summary  http://list.english-heritage.org.uk/resultsingle.aspx?uid=1371130  Does a development/planning brief exist for the site?  Is the site eligible to receive EH grant aid? If yes, for what type of work/project?  Original use  C7 monastic cell, with later addition of a medieval tower.  Last known use  The remains of the cell and tower were incorporated into C19 buildings associated with the lighthouse erected on the island. Coquet Island is an extremely important wild bird reserve and is overseen by RSPB wardens.  Potential future uses  To remain as currently employed – the importance of the site as a reserve for wild birds means that there is little scope to introduce new uses.  Date that the site have been vacant since  The monastic cell was dissolved in the C16 but the lighthouse has been in operation since 1841		Hauxley
Does a development/planning brief exist for the site?  Is the site eligible to receive EH grant aid? If yes, for what type of work/project?  Original use  C7 monastic cell, with later addition of a medieval tower.  Last known use  The remains of the cell and tower were incorporated into C19 buildings associated with the lighthouse erected on the island. Coquet Island is an extremely important wild bird reserve and is overseen by RSPB wardens.  Potential future uses  To remain as currently employed – the importance of the site as a reserve for wild birds means that there is little scope to introduce new uses.  The monastic cell was dissolved in the C16 but the lighthouse has been in operation since 1841		,
Does a development/planning brief exist for the site?  Is the site eligible to receive EH grant aid? If yes, for what type of work/project?  Original use  C7 monastic cell, with later addition of a medieval tower.  Last known use  The remains of the cell and tower were incorporated into C19 buildings associated with the lighthouse erected on the island. Coquet Island is an extremely important wild bird reserve and is overseen by RSPB wardens.  Potential future uses  To remain as currently employed – the importance of the site as a reserve for wild birds means that there is little scope to introduce new uses.  The monastic cell was dissolved in the C16 but the lighthouse has been in operation since 1841	Link to NHLE summary	
Is the site eligible to receive EH grant aid? If yes, for what type of work/project?  Original use  C7 monastic cell, with later addition of a medieval tower.  The remains of the cell and tower were incorporated into C19 buildings associated with the lighthouse erected on the island. Coquet Island is an extremely important wild bird reserve and is overseen by RSPB wardens.  Potential future uses  To remain as currently employed – the importance of the site as a reserve for wild birds means that there is little scope to introduce new uses.  The monastic cell was dissolved in the C16 but the lighthouse has been in operation since 1841		heritage.org.uk/resultsingle.aspx?uid=1371130
Is the site eligible to receive EH grant aid? If yes, for what type of work/project?  Original use  C7 monastic cell, with later addition of a medieval tower.  The remains of the cell and tower were incorporated into C19 buildings associated with the lighthouse erected on the island. Coquet Island is an extremely important wild bird reserve and is overseen by RSPB wardens.  Potential future uses  To remain as currently employed – the importance of the site as a reserve for wild birds means that there is little scope to introduce new uses.  The monastic cell was dissolved in the C16 but the lighthouse has been in operation since 1841		
Is the site eligible to receive EH grant aid? If yes, for what type of work/project?  Original use  C7 monastic cell, with later addition of a medieval tower.  Last known use  The remains of the cell and tower were incorporated into C19 buildings associated with the lighthouse erected on the island. Coquet Island is an extremely important wild bird reserve and is overseen by RSPB wardens.  Potential future uses  To remain as currently employed – the importance of the site as a reserve for wild birds means that there is little scope to introduce new uses.  Date that the site have been vacant since  The monastic cell was dissolved in the C16 but the lighthouse has been in operation since 1841		No
If yes, for what type of work/project?RepairsOriginal useC7 monastic cell, with later addition of a medieval tower.Last known useThe remains of the cell and tower were incorporated into C19 buildings associated with the lighthouse erected on the island. Coquet Island is an extremely important wild bird reserve and is overseen by RSPB wardens.Potential future usesTo remain as currently employed – the importance of the site as a reserve for wild birds means that there is little scope to introduce new uses.Date that the site have been vacant sinceThe monastic cell was dissolved in the C16 but the lighthouse has been in operation since 1841		
C7 monastic cell, with later addition of a medieval tower.  Last known use  The remains of the cell and tower were incorporated into C19 buildings associated with the lighthouse erected on the island. Coquet Island is an extremely important wild bird reserve and is overseen by RSPB wardens.  Potential future uses  To remain as currently employed – the importance of the site as a reserve for wild birds means that there is little scope to introduce new uses.  Date that the site have been vacant since  The monastic cell was dissolved in the C16 but the lighthouse has been in operation since 1841		Yes (subject of a current grant)
tower.  Last known use  The remains of the cell and tower were incorporated into C19 buildings associated with the lighthouse erected on the island. Coquet Island is an extremely important wild bird reserve and is overseen by RSPB wardens.  Potential future uses  To remain as currently employed – the importance of the site as a reserve for wild birds means that there is little scope to introduce new uses.  Date that the site have been vacant since  The monastic cell was dissolved in the C16 but the lighthouse has been in operation since 1841	If yes, for what type of work/project?	
Last known use  The remains of the cell and tower were incorporated into C19 buildings associated with the lighthouse erected on the island. Coquet Island is an extremely important wild bird reserve and is overseen by RSPB wardens.  Potential future uses  To remain as currently employed – the importance of the site as a reserve for wild birds means that there is little scope to introduce new uses.  Date that the site have been vacant since  The monastic cell was dissolved in the C16 but the lighthouse has been in operation since 1841	Original use	C7 monastic cell, with later addition of a medieval
incorporated into C19 buildings associated with the lighthouse erected on the island. Coquet Island is an extremely important wild bird reserve and is overseen by RSPB wardens.  Potential future uses  To remain as currently employed – the importance of the site as a reserve for wild birds means that there is little scope to introduce new uses.  Date that the site have been vacant since  The monastic cell was dissolved in the C16 but the lighthouse has been in operation since 1841		
lighthouse erected on the island. Coquet Island is an extremely important wild bird reserve and is overseen by RSPB wardens.  Potential future uses  To remain as currently employed – the importance of the site as a reserve for wild birds means that there is little scope to introduce new uses.  Date that the site have been vacant since  The monastic cell was dissolved in the C16 but the lighthouse has been in operation since 1841	Last known use	The remains of the cell and tower were
Potential future uses  To remain as currently employed – the importance of the site as a reserve for wild birds means that there is little scope to introduce new uses.  Date that the site have been vacant since  The monastic cell was dissolved in the C16 but the lighthouse has been in operation since 1841		incorporated into C19 buildings associated with the
Potential future uses  To remain as currently employed – the importance of the site as a reserve for wild birds means that there is little scope to introduce new uses.  Date that the site have been vacant since  The monastic cell was dissolved in the C16 but the lighthouse has been in operation since 1841		lighthouse erected on the island. Coquet Island is
Potential future uses  To remain as currently employed – the importance of the site as a reserve for wild birds means that there is little scope to introduce new uses.  Date that the site have been vacant since  The monastic cell was dissolved in the C16 but the lighthouse has been in operation since 1841		an extremely important wild bird reserve and is
of the site as a reserve for wild birds means that there is little scope to introduce new uses.  Date that the site have been vacant since  The monastic cell was dissolved in the C16 but the lighthouse has been in operation since 1841		overseen by RSPB wardens.
there is little scope to introduce new uses.  Date that the site have been vacant since  The monastic cell was dissolved in the C16 but the lighthouse has been in operation since 1841	Potential future uses	To remain as currently employed – the importance
Date that the site have been vacant since  The monastic cell was dissolved in the C16 but the lighthouse has been in operation since 1841		of the site as a reserve for wild birds means that
lighthouse has been in operation since 1841		there is little scope to introduce new uses.
	Date that the site have been vacant since	The monastic cell was dissolved in the C16 but the
(although it is now automatic, with no keeper		lighthouse has been in operation since 1841
(Same agents of the company of the c		(although it is now automatic, with no keeper
present). RSPB wardens patrol the site.		present). RSPB wardens patrol the site.
Which areas of the site are known to be of The monastic cell and medieval tower require	Which areas of the site are known to be of	The monastic cell and medieval tower require
concern? stonework repointing, wall-top consolidation and	concern?	stonework repointing, wall-top consolidation and
repairs to the rood and windows. Works to tackle		
these issues commenced in 2011 and will be		
completed in Autumn 2012.		
Is the site for sale?		No
Lead contact at the local planning authority Name: Sara Rushton	Lead contact at the local planning authority	Name: Sara Rushton
Number: 01670 534058		Number: 01670 534058
Email address:		Email address:
sara.rushton@northumberland.gov.uk		sara.rushton@northumberland.gov.uk
Local Authority: Northumberland County Council		

# Prebends' Bridge, Durham and Framwellgate, Durham, County Durham, North East



Name of priority site	Prebends' Bridge, Durham and Framwellgate,
	Durham, County Durham, North East
Name of site(s) as published on the HAR Register	Prebends' Bridge,
Search for this site on the online Heritage at Risk	Durham and Framwellgate,
Register	Durham
Link to NHLE summary	http://list.english-
	heritage.org.uk/resultsingle.aspx?uid=1121354
Does a development/planning brief exist for the site?	No
Is the site eligible to receive EH grant aid?	Yes (subject of a current grant)
If yes, for what type of work/project?	Project Development
	Repairs
Original use	Bridge across the River Wear built for the Dean
	and Chapter of Durham Cathedral
Last known use	Bridge
Potential future uses	Bridge
Date that the site have been vacant since	The bridge was closed to vehicular traffic in June
	2011 due to structural concerns but remains
	open to pedestrians.
Which areas of the site are known to be of	The stonework of the arches is suffering from
concern?	severe erosion. There is a need to address this
	issue as well as tackling the root cause of the
	unexpectedly excessive level of erosion.
Is the site for sale?	No
is the site for sale?	INU
Lead contact at the local planning authority	Name: Sandra Robertson
Lead contact at the local planning authority	Name. Candia Nobellotti
	Number: 0191-3834015
	Email address:
	sandra.robertson@durham.gov.uk
	J
	Local Authority: Durham County Council

#### Ravensworth Castle, Lamesley (Ravensworth Castle and Nash House), Gateshead, North East



Name of priority site	Ravensworth Castle, Lamesley (Ravensworth Castle
	and Nash House), Gateshead, North East
Name of site(s) as published on the HAR	Ravensworth Castle (Nash House),
Register	Lamesley
Search for this site on the online Heritage at Risk	
Register	
Link to NHLE summary	http://list.english-
	heritage.org.uk/resultsingle.aspx?uid=1025151
	http://list.english-
	heritage.org.uk/resultsingle.aspx?uid=1025190
Does a development/planning brief exist for the	Yes
site?	162
If yes, when was this produced	2009
Is the site eligible to receive EH grant aid?	Yes (subject of a current grant)
If yes, for what type of work/project?	Project Development
in yes, for what type or work/project:	· · · · · · · · · · · · · · · · · · ·
Original	Repairs  Fortified home of several North East landed families.
Original use	
	The Nash House was built in 1808 for Sir Thomas Liddell.
Lasthagungung	
Last known use	Girls' School in early C20.
Potential future uses	Consolidation of the castle and Nash House
	as ruins.
	Partial redevelopment of certain areas of the
Data that the alte have been second alone	site (possible holiday let).
Date that the site have been vacant since	The school closed around 1920 and there was a
If in weathers were placed at the	major demolition of the castle in 1952 followed in
If in use/part use, please state	1953 by the demolition of all of the Nash House
	apart from one tower. The site has largely remained vacant since this activity.
Which areas of the site are known to be of	,
concern?	<ul> <li>The remaining tower of the Nash House requires consolidation.</li> </ul>
CONCENTS	
	Consolidation is also required to the  madicular costle towers, wells and ice bound
Is the site for sale?	medieval castle towers, walls and ice house.
Lead contact at the local planning authority	No Name: Clare Lacy
Lead Contact at the local planning authority	Number: 0191-4333510
	Email address: clarelacy@gateshead.gov.uk Local Authority: Gateshead Metropolitan Borough
	Council
	Council

### Sockburn Hall and Church (Sockburn Hall, and the Church of All Saints) Sockburn Lane, Sockburn, Darlington, North East



Name of priority site	Sockburn Hall and Church (Sockburn Hall, and the
Tame of priority one	Church of All Saints) Sockburn Lane, Sockburn,
	Darlington, North East
Name of site(s) as published on the HAR	Sockburn Hall,
Register	Sockburn Lane, Sockburn
Search for this site on the online Heritage at Risk	
Register	Church of All Saints,
	Sockburn Lane, Sockburn
Link to NHLE summary	http://list.english-
	heritage.org.uk/resultsingle.aspx?uid=1116156
	http://list.english-
	heritage.org.uk/resultsingle.aspx?uid=1185947
Does a development/planning brief exist for the site?	No
Is the site eligible to receive EH grant aid?	Yes (subject of a current grant)
If yes, for what type of work/project?	Project Development (Hall)
	Repairs (Hall and Church)
Original use	The Hall was a country seat of the Blackett family. All
	Saints Church was a Place of Worship from the C13
	onwards.
Last known use	The Hall was let out from 1877-1920 for residential
	use. Part of the site remains in occupation. All
	Saints remained as a Place of Worship until 1838 but
	is now ruinous.
Potential future uses	Residential (Hall)
	Education Centre (Hall)
	Small hotel (Hall)
	Consolidation as a ruin (All Saints)
Date that the site have been vacant since	All Saints Church was abandoned in 1838 and has
(month and year)	not been used subsequently. The Hall was sold in
	1920 and there has been limited occupancy of the
If in use/part use, please state	site since then.
Which areas of the site are known to be of	The Hall has rotten floor and roof members,
concern?	along with general structural issues.
	Although there have been recent phases of
	urgent repairs, the walls of All Saints Church
la tha aita fan agla0	require further consolidation.
Is the site for sale?	No Nome: Heather Crimehou
Lead contact at the local planning authority	Name: Heather Grimshaw
	Number: 01325-388604
	Email address:heather.grimshaw@darlington.gov.uk
	Local Authority: Darlington Borough Council

# Small multivallate hillfort and tower mill on Shackleton Beacon Hill, Heighington, Darlington

Name of priority site (as it should appear on the priority list, plus region/locality)	Small multivallate hillfort and tower mill on Shackleton Beacon Hill, Heighington, Darlington,
,, p	North East
Name of site(s) as published on the HAR Register	The site at Shackleton Beacon Hill is merely the
Search for this site on the online Heritage at Risk Register	primary site amongst a group of scheduled
	earthworks that will be batched and tackled as part
	of an overall project during 2012/13. Other sites include (with Monument Numbers):
	include (with Monument Numbers).
	Round barrow on Upsall Moor (also known as
	Mount Pleasant) 31997 1018658
	Remains of the Stockton and Darlington Railway
	DU108/d 1002315
	Remains of Roman dam DU59/a 1005582
	The Castles (camp) DU13 1002357  Motte and bailey castle 400m south east of
	Bishopton, Darlington 20970
Link to NHLE summary	http://list.english-
•	heritage.org.uk/resultsingle.aspx?uid=1016867
Doos a dovolonment/planning brief eviet for the cite?	No
Does a development/planning brief exist for the site?	NO
If yes, when was this produced (please provide	
month and year)?	
Is the site eligible to receive EH grant aid?	Yes
If yes, for what type of work/project?	Court also repose
in yes, for what type or work/project?	<ul><li>Scrub clearance</li><li>Removal of saplings</li></ul>
Original use (if known, if not known, please state	Defence
first known use)	
Last known use	Agricultural
Potential future uses	Return to agriculture
Date that the site has been vacant since (month and	N/A
year)	14/1
If in use/part use, please state	
Which areas of the site are known to be of concern?	The site at Shackleton Beacon Hill is at increasing
	risk from unchecked tree and scrub growth and is at
	"high risk". All of the other sites listed above are not
	I vet at "high risk" hut are declining in condition and
	yet at "high risk" but are declining in condition and
<b>l</b>	yet at "high risk" but are declining in condition and need remedial action to prevent further deterioration.
Is the site for sale?	need remedial action to prevent further
	need remedial action to prevent further deterioration.  No
Contact details for the agent	need remedial action to prevent further deterioration.  No  N/A
	need remedial action to prevent further deterioration.  No  N/A  Name: Timothy Crawshaw
Contact details for the agent	need remedial action to prevent further deterioration.  No  N/A

# Ushaw College, Esh (Chapel of St Michael at College of St Cuthbert, Former Junior Seminary Chapel of St Aloysius and Bounds Wall), County Durham, North East



Name of multiplication	Habarra Oallana Fab (Obarral at Ot Michael at Oallana at Ot	
Name of priority site	Ushaw College, Esh (Chapel of St Michael at College of St	
	Cuthbert, Former Junior Seminary Chapel of St Aloysius	
Name of site/s) so multiplied on the	and Bounds Wall), County Durham, North East	
Name of site(s) as published on the	Chapel of St Michael	
HAR Register and link to NHLE	at College of St Cuthbert, Ushaw, Esh	
summary	http://list.english-	
Search for these sites on the online Heritage at Risk Register	heritage.org.uk/resultsingle.aspx?uid=1299435	
Heritage at Kisk Kegister	Former Junior Seminary Chapel	
	of St Aloysius, Ushaw College, Ushaw, Esh	
	http://list.english-	
	heritage.org.uk/resultsingle.aspx?uid=1299434	
	Bounds Wall,	
	Ushaw College, Ushaw, Esh	
	http://list.english-	
	heritage.org.uk/resultsingle.aspx?uid=1185962	
Does a development/planning brief	No	
exist for the site?		
Is the site eligible to receive EH grant	Yes (subject of two current grants)	
aid?	Project Development	
If yes, for what type of work/project?	Repairs	
	Capacity building	
Original use	Catholic seminary	
Last known use	Catholic seminary	
Potential future uses	The seminary has just closed so the future is still the subject	
	of much discussion between relevant partners. However,	
	there is potential for the site to remain in an educational use.	
Date that the site have been vacant	The seminary closed in July 2011. However, there is still	
since	some residual activity going on and the site remains partially	
	occupied.	
Which areas of the site are known to	<ul> <li>Bounds Wall – requires structural works and repair</li> </ul>	
be of concern?	Chapel of St.Michael at the College of St.Cuthbert –	
	requires repairs to masonry and moisture damage to	
	the reredos and high-relief carving on the altar	
	<ul> <li>Former Junior Seminary Chapel of St. Aloysius –</li> </ul>	
	repairs required to the interior and glazing	
	Junior House (Grade II) – requires urgent repairs	
	and is at serious risk of significant damage.	
Is the site for sale?	No	
Lead contact at the local planning	Name: Stuart Timmis	
authority	Number: 0191-3871919	
,	Email address: stuart.timmis@durham.gov.uk	
	Local Authority: Durham County Council	

#### North West Heritage at Risk Priority Sites 2012

- Castle Hill motte and ditch system, Oldcastle, Cheshire
- Central General Service Hangar, South Road, Hooton, Ellesmere Port, Cheshire
- Church of St James, St James's Place, Liverpool, Merseyside
- Flaybrick Memorial Gardens, Wirral, Merseyside
- Police and Fire Station, London Road, Manchester
- Ribchester Roman fort (Bremetennacum), Ribchester, Ribble Valley, Lancashire
- Shieling settlement close to the mouth of Scale Beck, Loweswater, Allerdale, Cumbria
- The Winter Gardens, Adelaide Street, Blackpool
- Whitesyke and Bentyfield Lead Mines, Alston Moor, Eden, Cumbria
- Wycliffe Congregational Chapel, Wellington Road North, Heaton Norris, Stockport

#### Castle Hill motte and ditch system, Oldcastle, Cheshire, North West

Name of priority site	Castle Hill motte and ditch system, Oldcastle, Cheshire, North West
Name of site(s) as published on the HAR Register Search for this site on the online Heritage at Risk Register	Castle Hill motte and ditch system, Oldcastle, Oldcastle
Link to NHLE summary	http://list.english- heritage.org.uk/resultsingle.aspx?uid=1012124
Does a development/planning brief exist for the site?	Yes
Is the site eligible to receive EH grant aid?	Yes
If yes, for what type of work/project?	Management Agreement for tree removal and badger re-location
Original use	Defensive system
Last known use	Agriculture and unmanaged woodland
Potential future uses	Agricultural     Low-impact sustainable tourism
Date that the site has been vacant since	In agricultural use
If in use/part use, please state	
Which areas of the site are known to be of concern?	<ul> <li>Motte area – tree clearance and badger re-location</li> <li>Moat area – scrub clearance</li> </ul>
Is the site for sale?	No
Lead contact at the local planning authority	Name: Jill Collens
	Number: 01244 603204
	Email address: jill.collens@cheshireeast.gov.uk
	Local Authority: Cheshire West and Chester Council/Cheshire East

# Central General Service Hangar, South Road, Hooton, Ellesmere Port, Cheshire, North West



Name of priority site	Central General Service Hangar, South Road,
Name of priority site	Hooton, Ellesmere Port, Cheshire, North West
Name of site(s) as published on the HAR Register	Central General Service Hangar,
Search for this site on the online Heritage at Risk	South Road, Hooton,
Register	Ellesmere Port
Link to NHLE summary	http://list.english-
LIIK to NALE Sullillary	heritage.org.uk/resultsingle.aspx?uid=1075378
	<u>liemage.org.uwresuitsingle.aspx?ulu=1075576</u>
Does a development/planning brief exist for the	No
site?	
Is the site eligible to receive EH grant aid?	Yes
is the cite of grant and i	
If yes, for what type of work/project?	Development proposals
	Repairs
	Professional fees
Original use	Aircraft hangers
Last known use	Storage
Potential future uses	Storage
Totalian ratar a acco	Visitor/Heritage Centre
	Leisure facility
	Retail
	Office
Date that the site has been vacant since	In use as a storage facility
Date that the site has been vacant since	In use as a storage facility
If in use/part use, please state	
Which areas of the site are known to be of	Roof
concern?	Structure
Is the site for sale?	No
Lead contact at the local planning authority	Name: Marie Farrow
	Number:01244 973160
	Email address:
	marie.farrow@cheshirewestandchester.gov.uk
	Local Authority: Cheshire West and Chester
	Council
55	

#### Church of St James, St James's Place, Liverpool, Merseyside, North West



Name of priority site	Church of St James, St James's Place, Liverpool,
	Merseyside, North West
Name of site(s) as published on the HAR Register	Church of St James,
Search for this site on the online Heritage at Risk	St James's Place,
Register	Liverpool
Link to NHLE summary	http://list.english-
	heritage.org.uk/resultsingle.aspx?uid=1209882
Does a development/planning brief exist for the site?	No
Is the site eligible to receive EH grant aid?	Yes
If yes, for what type of work/project?	<ul><li>Development proposals</li><li>Professional fees</li><li>Repairs</li></ul>
Original use	Religious
Last known use	Religious
Potential future uses	<ul><li>Religious</li><li>Community uses</li><li>Office</li><li>Residential</li></ul>
Date that the site has been vacant since	Currently in use as a place of worship
If in use/part use, please state	
Which areas of the site are known to be of	• Roof
concern?	Gutters and downpipes
Is the site for sale?	No
Lead contact at the local planning authority	Name: Steve Corbett
	Number: 0151 233 5623
	Email address: Steve.Corbett@liverpool.gov.uk
	Local Authority: Liverpool City Council

### Flaybrick Memorial Gardens, Wirral, Merseyside, North West



Name of priority site	Flaybrick Memorial Gardens, Wirral, Merseyside, North West
Name of site(s) as published on the HAR Register	Flaybrick Memorial Gardens
Search for this site on the online Heritage at Risk	
Register	
Link to NHLE summary	http://list.english-
	heritage.org.uk/resultsingle.aspx?uid=1001564
Does a development/planning brief exist for the site?	No
Is the site eligible to receive EH grant aid?	Yes
If yes, for what type of work/project?	<ul> <li>Conservation Management Plan</li> <li>Building repairs</li> <li>Specialist reports</li> <li>Professional fees</li> </ul>
Original use	Cemetery
Last known use	Park
Potential future uses	Park
Date that the site has been vacant since	Still in use as a park
If in use/part use, please state	
Which areas of the site are known to be of concern?	<ul><li>Park buildings</li><li>Level of ground maintenance</li></ul>
Is the site for sale?	No
Lead contact at the local planning authority	Name: Mike Garbutt
	Number: 0151 606 2084
	Email address: MikeGarbutt@wirral.gov.uk Local Authority: Wirral

### Police and Fire Station, London Road, Manchester, North West



Name of maleults alto	Delice and Fire Otation Landon Dead
Name of priority site	Police and Fire Station, London Road,
	Manchester, North West
Name of site(s) as published on the HAR Register	Police and Fire Station,
Search for this site on the online Heritage at Risk	London Road,
Register	Manchester
Link to NHLE summary	http://list.english-
•	heritage.org.uk/resultsingle.aspx?uid=1197918
Does a development/planning brief exist for the site?	No
Is the site eligible to receive EH grant aid?	Yes
	Project Development
If yes, for what type of work/project?	Specialist Reports
,	Professional fees
	Urgent works
	Repairs
Original use	Fire station, including Police station, Coroner's
	Court, Gas Meter testing station, and bank.
Last known use	Storage
Potential future uses	Hotel
	Flats
	Offices
	Training facility
	Conference facility
Date that the site has been vacant since	Fire station decommissioned 1986, most other
Date that the Site has been vacant since	functions ceased in 1987. Coroner's Court
If in use/part use, please state	continued until 1998.
ii iii use/pait use, piease state	Continued until 1990.
	Continues in use as a storage facility.
Which areas of the site are known to be of	Roof
concern?	
CONCERN:	External cladding
	Structural frame
Is the site for sale?	No
Lead contact at the local planning authority	Name: Dave Roscoe
	Number: 0161 234 4567
	Email address: d.roscoe@manchester.gov.uk
	Local Authority: Manchester City Council

### Ribchester Roman fort (Bremetennacum), Ribchester, Ribble Valley, Lancashire, North West

Name of priority site	Ribchester Roman fort (Bremetennacum), Ribchester, Ribble Valley, Lancashire, North West
Name of site(s) as published on the HAR Register	Ribchester Roman fort (Bremetennacum),
Search for this site on the online Heritage at Risk	Ribchester
Register	
Link to NHLE summary	http://list.english- heritage.org.uk/resultsingle.aspx?uid=1005110
Does a development/planning brief exist for the site?	No
Is the site eligible to receive EH grant aid?	Yes
	Management Agreement for burial
If yes, for what type of work/project?	strategy
	Advocacy grant
Original use	Military
Last known use	Cemetery (part of site)
Potential future uses	Wildflower meadow
	Low-impact sustainable visitor attraction
Date that the site has been vacant since (month and year)	N/A
If in use/part use, please state	
Which areas of the site are known to be of concern?	Former burial area
Is the site for sale?	No
Lead contact at the local planning authority	Name: Peter Iles
	Number: 0177 2531550
	Email address: peter.iles@lancashire.gov.uk
	Local Authority: Lancashire County Council

# Shieling settlement close to the mouth of Scale Beck, Loweswater, Allerdale, Cumbria, North West

Name of priority site	Shieling settlement close to the mouth of Scale Beck, Loweswater, Allerdale, Cumbria, North West
Name of site(s) as published on the HAR Register Search for this site on the online Heritage at Risk Register	Shieling settlement close to the mouth of Scale Beck, Loweswater, Allerdale
Link to NHLE summary	http://list.english- heritage.org.uk/resultsingle.aspx?uid=1014735
Does a development/planning brief exist for the site?	No
Is the site eligible to receive EH grant aid?	Yes
If yes, for what type of work/project?	Management Agreement
Original use	Shieling
Potential future uses	Low-impact sustainable visitor attraction
Date that the site has been vacant since  If in use/part use, please state	c. 1500
Which areas of the site are known to be of concern?	River bank and general area
Is the site for sale?	No
Lead contact at the local planning authority	Name: John Hodgson
	Number: 01539 792615
	Email address: John.Hodgson@lakedistrict.gov.uk
	Local Authority: Lake District National Park Authority

#### The Winter Gardens, Adelaide Street, Blackpool, North West



Name of priority site	The Winter Gardens, Adelaide Street, Blackpool,
	North West
Name of site(s) as published on the HAR Register	The Winter Gardens,
Search for this site on the online Heritage at Risk	Adelaide Street,
Register	Blackpool
Link to NHLE summary	http://list.english-
	heritage.org.uk/resultsingle.aspx?uid=1072007
Does a development/planning brief exist for the site?	Yes
If yes, when was this produced	2011
Is the site eligible to receive EH grant aid?	Yes
If yes, for what type of work/project?	Urgent repairs
Original use	Entertainment complex
Last known use	Entertainment complex
Potential future uses	Leisure
	Hotel
	Conference facility
Date that the site has been vacant since	Remains in use
If in use/part use, please state	
Which areas of the site are known to be of	Structural frame
concern?	Cladding
Is the site for sale?	No
Lead contact at the local planning authority	Name: Carl Carrington
	Number: 01253 476332
	Email address: carl.carrington@blackpool.gov.uk
	Local Authority: Blackpool Council

### Whitesyke and Bentyfield Lead Mines, Alston Moor, Eden, Cumbria, North West



Name of priority site	Whitesyke and Bentyfield Lead Mines, Alston
Name of priority site	Moor, Eden, Cumbria, North West
Name of site(s) as published on the HAR Register	Whitesyke and Bentyfield Lead Mines,
Search for this site on the online Heritage at Risk	Alston Moor
Register	
Link to NHLE summary	http://list.english-
	heritage.org.uk/resultsingle.aspx?uid=1015832
Does a development/planning brief exist for the	No
site?	
Is the site eligible to receive EH grant aid?	Yes
If yes, for what type of work/project?	Repairs
Original use	Lead Mines
Last known use	Lead Mines
Potential future uses	Low-impact visitor attraction
Date that the site has been vacant since	1920s
	10200
If in use/part use, please state	
ii iii doo, part doo, picado dato	
Which areas of the site are known to be of	Lead processing structures
concern?	Lead processing structures
Is the site for sale?	No
is the site for saic:	
Lead contact at the local planning authority	Name: Duty Officer, Planning dept.
	Number: 01768 817817
	1100011011
	Email address:
	planning.services@eden.gov.uk
	planning.scrviocs@cach.gov.ak
	Local Authority: Eden District Council
	Local Admonty. Lucii District Couricii

# Wycliffe Congregational Chapel, Wellington Road North, Heaton Norris, Stockport, North West



Name of priority site	Wycliffe Congregational Chapel, Wellington Road
	North, Heaton Norris, Stockport, North West
Name of site(s) as published on the HAR Register	Wycliffe Congregational Chapel,
Search for this site on the online Heritage at Risk	Wellington Road North,
Register	Heaton Norris
Link to NHLE summary	http://list.english-
	heritage.org.uk/resultsingle.aspx?uid=1309408
Does a development/planning brief exist for the site?	There is no Development Brief
Is the site eligible to receive EH grant aid?	Yes
If yes, for what type of work/project?	<ul> <li>Project Development</li> </ul>
	<ul> <li>Specialist reports</li> </ul>
	<ul> <li>Professional fees</li> </ul>
	<ul> <li>Urgent works</li> </ul>
	<ul> <li>Repairs</li> </ul>
Original use	Religious
Last known use	Community and leisure and religious
Potential future uses	<ul> <li>Place of Worship</li> </ul>
	Community
	Retail
	Residential
Date that the site has been vacant since	Currently temporarily vacant since 2012
If in use/part use, please state	
Which areas of the site are known to be of	Roof
concern?	<ul> <li>Gutters and downpipes</li> </ul>
	Structure
	<ul><li>Interior</li></ul>
Is the site for sale?	No
Lead contact at the local planning authority	Name: Crispin Edwards
	Number: 0161 474 2620
	Email address:
	crispin.edwards@stockport.gov.uk
	Local Authority: Stockport M.B.C.


#### South East Heritage at Risk Priority Sites 2012

- Brookwood Cemetery, Brookwood, Woking, Surrey
- Castle Goring, Arundel Road, Worthing, West Sussex
- Hammerhead Crane, Thetis Road, West Cowes, Cowes, Isle of Wight
- RAF Bicester: World War II airfield, Laughton, Cherwell, Oxfordshire
- Roman Catholic Church of St Augustine of England with Cloisters attached, St Augustine's Road, Ramsgate, Thanet, Kent
- Sheerness Dockyard (incl.The Boat Store (No. 78), Former Medway Ports Authority Offices (Dockyard House), Coach Houses (Naval Terrace), 1-15 (consec) Regency Close, Former Royal Dockyard Church and attached wall and railings, Former Working Mast House, 26 Jetty Road), Sheerness, Kent
- Stowe Landscape Garden (incl. The Palladian Bridge, Temple of Friendship, The East Boycott Pavilion and The Queens Temple), Stowe, Buckinghamshire
- The Belvedere, Waldershare Park, Shepherdswell with Coldred, Dover, Kent
- The chapel at the former King Edward VII Hospital, Easebourne, Chichester, West Sussex
- The Western Heights fortifications, Castle Hill, Dover, Kent

#### **Brookwood Cemetery, Brookwood, Woking, Surrey, South East**

Name of priority site	Brookwood Cemetery, Brookwood, Woking,
	Surrey, South East
Name of site(s) as published on the HAR Register	Brookwood Cemetery,
Search for this site on the online Heritage at Risk	Brookwood
Register	
Link to NHLE summary	http://list.english-
	heritage.org.uk/resultsingle.aspx?uid=1001265
Does a development/planning brief exist for the site?	No
Is the site eligible to receive EH grant aid?	Yes - £100k offered 2010
If yes, for what type of work/project?	Conservation management plan
y say sa say say say say say say say say	Repairs
Original use	As now
	7.011011
Last known use	
Potential future uses	As now
Date that the site has been vacant since	N/A
If in use/part use, please state	
Which areas of the site are known to be of	The neglect and lack of general management of
concern?	some areas (e.g. problems with ground water)
	plus specific monuments (not all yet identified)
Is the site for sale?	No
Lood contact at the local planning systemists	Name: Peter Welvaert
Lead contact at the local planning authority	iname. Peter weivaert
	Number: 04402 742045
	Number: 01483 743045
	Fracil address, notes well-sart@walder, results
	Email address: peter.welvaert@woking.gov.uk
	Local Authority Making Pagesak Course!
	Local Authority: Woking Borough Council

#### Castle Goring, Arundel Road, Worthing, West Sussex, South East



Name of priority site	Castle Goring, Arundel Road, Worthing, West Sussex, South East
Name of site(s) as published on the HAR Register Search for this site on the online Heritage at Risk Register Link to NHLE summary	Castle Goring, Arundel Road, Worthing, Worthing  http://list.english- heritage.org.uk/resultsingle.aspx?uid=1025839
Does a development/planning brief exist for the site?	No, but a feasibility study was commissioned in about 2008
Is the site eligible to receive EH grant aid?	Yes
If yes, for what type of work/project?	<ul> <li>Condition survey</li> <li>Repairs</li> <li>Supporting statutory action (Urgent Works Notice)</li> </ul>
Original use	House
Last known use	As above
Potential future uses	<ul><li>House/flats</li><li>Small institution</li><li>Offices</li></ul>
Date that the site has been vacant since  If in use/part use, please state	Not yet vacant, but with minimal occupation
Which areas of the site are known to be of concern?	<ul><li>Roof</li><li>Stonework</li><li>Dome</li></ul>
Is the site for sale?	No
Lead contact at the local planning authority	Name: Richard Small Number: 01903 221363 Email address: Richard.small@worthing.gov.uk Local Authority: Worthing Borough Council And Name: David Boyson Number: 01730 811747 Email add: david.Boyson@southdowns.gov.uk Local Authority: South Downs National Park Authority

# Hammerhead Crane, Thetis Road, West Cowes, Cowes, Isle of Wight, South East



Name of priority site	Hammerhead Crane, Thetis Road, West Cowes,
	Cowes, Isle of Wight, South East
Name of site(s) as published on the HAR Register	Hammerhead crane,
Search for this site on the online Heritage at Risk	Thetis Road,
Register	West Cowes, Cowes
Link to NHLE summary	http://list.english-
	heritage.org.uk/resultsingle.aspx?uid=1390949
Does a development/planning brief exist for the site?	No
Is the site eligible to receive EH grant aid?	Yes – £76k offered 2010 – not yet accepted
If yes, for what type of work/project?	Planning brief
	Condition survey
	Urgent Works Notice
	Repairs
Original use	Shipbuilding
Last known use	As above
Potential future uses	Educational resource (e.g. engineering)
Date that the site has been vacant since	Since 2006
If in use/part use, please state	
Which areas of the site are known to be of	Whole structure
concern?	N.
Is the site for sale?	No
Lead contact at the local planning authority	Name: Lee Byrne
	Number: 01983 823552
	Email address: lee.byrne@IOWC.gov.uk
	Local Authority: Isle of Wight Council

### RAF Bicester: World War II airfield, Laughton, Cherwell, Oxfordshire, South East



Name of priority site	RAF Bicester: World War II airfield, Laughton,
	Cherwell, Oxfordshire, South East
Name of site(s) as published on the HAR	RAF Bicester: World War II airfield, Laughton
Register	
Search for this site on the online Heritage at Risk	
Register	
Link to NHLE summary	http://list.english-
	heritage.org.uk/resultsingle.aspx?uid=1021455
Does a development/planning brief exist for	Yes – published 07/12/2009
the site?	
Is the site eligible to receive EH grant aid?	Yes
If yes, for what type of work/project?	<ul> <li>Potentially HBMDL for works to Bomb stores.</li> </ul>
	Conservation Management Plan
Original use	Military Airfield
Last known use	Military Airfield
Potential future uses	Aviation
	Light industrial/workshop
	Storage
	Cultural
	Sporting     Community
	• Community
	The large size of the site suggests that a range of
	uses would be appropriate.
Date that the site has been vacant since	Most of site has been vacant since June 2004. One
	building (113) is used by Windrushers Gliding Club.
If in use/part use, please state	Very limited low key use on other parts of the site.
Which areas of the site are known to be of	All the statutorily listed buildings within the Technical
concern?	Site and on the Flying Field are identified as being 'at
	risk' in English Heritage's 'Biennial Conservation
	Report on the Government Historic Estate', with the
	exception of Building 113 (in use by the Windrushers
	Gliding Club). Twelve of these buildings are
	identified as Category A - 'Immediate risk of further,
	rapid deterioration or loss of fabric; no solution
	agreed'; the other six buildings are identified as
	Category C – 'slow decay; no solution agreed'.
	Scheduled bomb stores are on HAR register
Is the site for sale?	Yes. Marketing Agents - BNP Paribas Real Estate
	Contact name:Simon Rogers
	Number: +44(0)207 338 4065
	Email address: simon.rogers@bnpparibas.com
	OR
	Name: Alexa Baden-Powell

	Number: +44(0)207 338 4157
	Email address: Alexa.baden-
	powell@bnpparibas.com
Lead contact at the local planning authority	Name: Linda Rand
	Number: 01295 221846
	Email address: Linda.Rand@Cherwell-DC.gov.uk
	Local Authority: Cherwell District Council

# Roman Catholic Church of St Augustine of England with Cloisters attached, St Augustine's Road, Ramsgate, Thanet, Kent, South East



Name of priority site	Roman Catholic Church of St Augustine of
	England with Cloisters attached, St Augustine's
	Road, Ramsgate, Thanet, Kent, South East
Name of site(s) as published on the HAR Register	RC Church of St Augustine
Search for this site on the online Heritage at Risk	of England with Cloisters attached,
Register	St Augustine's Road, Ramsgate
Link to NHLE summary	http://list.english-
•	heritage.org.uk/resultsingle.aspx?uid=1281779
Does a development/planning brief exist for the	Not currently. Possible Conservation
site?	Management plan to be undertaken in 2013.
Is the site eligible to receive EH grant aid?	Yes
If yes, for what type of work/project?	<ul> <li>Religious Places of Worship Grant scheme 2010 &amp; 2011 – urgent repairs to roofs including rainwater goods (Church)</li> <li>Capacity Building Grant: Conservation Management Plan for all associated buildings including those owned by the Landmark Trust as well as the Southwark Diocese.</li> </ul>
Original use	Monastery: Church with cloisters, chapels, sacristy and ancillary accommodation.
Last known use	The church is still used, the other buildings are vacant.
Potential future uses	<ul> <li>The church itself is still used as a parish church.</li> <li>Unknown potential uses for remaining buildings at present.</li> </ul>
Date that the site has been vacant since	The church remains in use; other buildings
	became vacant in 2010 when the monks
If in use/part use, please state	departed.
Which areas of the site are known to be of concern?	The Church of St Augustine (see above)
Is the site for sale?	No
Lead contact at the local planning authority	Name: Nick Dermott (Conservation Officer) Number: 01843 577000 Email address: nick.dermott@thanet.gov.uk Local Authority: Thanet District Council

#### **Sheerness Dockyard**

(incl.The Boat Store (No.78), Former Medway Ports Authority Offices (Dockyard House), Coach Houses (Naval Terrace), 1-15 (consec) Regency Close, Former Royal Dockyard Church and attached wall and railings, Former Working Mast House, 26 Jetty Road),
Sheerness, Kent, South East



Former Royal Dockyard Church

Name of priority site	Sheerness Dockyard (incl.The Boat Store
	(No.78), Former Medway Ports Authority
	Offices (Dockyard House), Coach Houses (Naval
	Terrace), 1-15 (consec) Regency Close, Former
	Royal Dockyard Church and attached wall and
	railings, Former Working Mast House, 26 Jetty
	Road), Sheerness, Kent, South East
Name of site(s) as published on the HAR Register	The Boat Store (No. 78),
and link to NHLE summary	Sheerness Dockyard,
·	Sheerness
Search for these sites on the online Heritage at Risk	http://list.english-
Register	heritage.org.uk/resultsingle.aspx?uid=1273160
	Former Medway Ports
	Authority Offices (Dockyard House),
	Sheerness Docks, Sheerness
	http://list.english-
	heritage.org.uk/resultsingle.aspx?uid=1258883
	Coach Houses,
	Naval Terrace, Sheerness Docks,
	Sheerness
	http://list.english-
	heritage.org.uk/resultsingle.aspx?uid=1258879
	1-15 (consec) Regency Close,
	Sheerness Docks,
	Sheerness
	http://list.english-
	heritage.org.uk/resultsingle.aspx?uid=1258881
	Former Royal Dockyard Church
	and attached wall and railings,
	Sheerness Dockyard, Sheerness

	http://list.english- heritage.org.uk/resultsingle.aspx?uid=1273239
	Former Working Mast House, 26 Jetty Road, Sheerness Dockyard, Sheerness <a href="http://list.english-">http://list.english-</a> heritage.org.uk/resultsingle.aspx?uid=1244509
Does a development/planning brief exist for the site?	<ul> <li>Feasibility Study for the Former Royal         Dockyard Church was carried out (2011 –</li></ul>
If yes, when was this produced	work done.
Is the site eligible to receive EH grant aid?	Yes
If yes, for what type of work/project?	<ul> <li>Former Royal Dockyard Church – grant towards Compulsory Purchase Order legal fees</li> <li>Former Royal Dockyard Church – grant towards production of a feasibility study</li> </ul>
Original use	Dockyard
Last known use	
Last known use	Dockyard (partial use, historic buildings are at risk)
Potential future uses	risk)  • Former Royal Dockyard Church – possible future arts centre • Remaining dockyard buildings – future
	risk)  • Former Royal Dockyard Church – possible future arts centre
Potential future uses  Date that the site has been vacant since	risk)  • Former Royal Dockyard Church – possible future arts centre • Remaining dockyard buildings – future uses uncertain  Unknown
Potential future uses  Date that the site has been vacant since  If in use/part use, please state	risk)  • Former Royal Dockyard Church – possible future arts centre • Remaining dockyard buildings – future uses uncertain  Unknown  Some parts still in use.
Potential future uses  Date that the site has been vacant since	risk)  • Former Royal Dockyard Church — possible future arts centre • Remaining dockyard buildings — future uses uncertain  Unknown  Some parts still in use. • All areas of the historic dockyard are of
Potential future uses  Date that the site has been vacant since  If in use/part use, please state  Which areas of the site are known to be of	risk)  • Former Royal Dockyard Church – possible future arts centre • Remaining dockyard buildings – future uses uncertain  Unknown  Some parts still in use.
Potential future uses  Date that the site has been vacant since  If in use/part use, please state  Which areas of the site are known to be of concern?	risk)  • Former Royal Dockyard Church — possible future arts centre • Remaining dockyard buildings — future uses uncertain  Unknown  Some parts still in use. • All areas of the historic dockyard are of great concern
Potential future uses  Date that the site has been vacant since  If in use/part use, please state  Which areas of the site are known to be of concern?  Is the site for sale?	risk)  • Former Royal Dockyard Church — possible future arts centre • Remaining dockyard buildings — future uses uncertain  Unknown  Some parts still in use. • All areas of the historic dockyard are of great concern  No
Potential future uses  Date that the site has been vacant since  If in use/part use, please state  Which areas of the site are known to be of concern?  Is the site for sale?	risk)  • Former Royal Dockyard Church — possible future arts centre • Remaining dockyard buildings — future uses uncertain  Unknown  Some parts still in use. • All areas of the historic dockyard are of great concern  No  Name: Peter Bell (Design & Conservation)

#### Stowe Landscape Garden (incl. The Palladian Bridge, Temple of Friendship, The East Boycott Pavilion and The Queens Temple), Stowe, Buckinghamshire, South East



Name of priority site	Stowe Landscape Garden (incl. The Palladian Bridge, Temple	
-	of Friendship, The East Boycott Pavilion and The Queens	
	Temple), Stowe, Buckinghamshire, South East	
Name of site(s) as published on the	The Palladian Bridge,	
HAR Register	Stowe Landscape Garden, Stowe	
	http://list.english-	
Search for these sites on the online	heritage.org.uk/resultsingle.aspx?uid=1289750	
Heritage at Risk Register		
	Temple of Friendship,	
	Stowe Landscape Garden, Stowe	
	http://list.english-	
	heritage.org.uk/resultsingle.aspx?uid=1211947  The East Boycott Pavilion,	
	Stowe Landscape Garden, Stowe	
	http://list.english-	
	heritage.org.uk/resultsingle.aspx?uid=1289656	
	The Queens Temple,	
	Stowe Landscape Garden, Stowe	
	http://list.english-	
	heritage.org.uk/resultsingle.aspx?uid=1211938	
Does a development/planning brief	Owned by the National Trust - Management Conservation	
exist for the site?	Plan	
Is the site eligible to receive EH grant	Yes – in NT grant-aid programme	
aid?	Repairs/Urgent Works	
If yes, for what type of work/project?	3-1	
Original use	Follies and Structures constructed to enhance a designed	
	landscape	
Last known use	Unknown	
Date that the site has been vacant	N/A	
since	Accommodation for staff	
If in use/part use, please state		
Which areas of the site are known to	- Temple of Friendship-Judged Very bad condition May 2010	
be of concern?	- The East Boycott Pavilion – Subject of SMC February 2011	
	for removal of cupola and Urgent repairs to dome	
Is the site for sale?	No	
Lead contact at the local planning	Name: Mrs S Pilcher / Claire Pudney	
authority	Number: 01296 585413	
	Email address: spilcher@aylesburyvaledc.gov.uk	
	Local Authority: Aylesbury Vale District Council	
	1 = 2 = 2. Tanienty Fry 1000 ary Tane Diotrict Courion	

# The Belvedere, Waldershare Park, Shepherdswell with Coldred, Dover, Kent, South East



Name of priority site	The Belvedere, Waldershare Park,
Name of priority site	Shepherdswell with Coldred, Dover, Kent, South
	East
Name of site(s) as published on the HAR Register	The Belvedere,
Search for this site on the online Heritage at Risk	Waldershare Park,
Register	Shepherdswell with Coldred
Link to NHLE summary	http://list.english-
Link to Will Summary	heritage.org.uk/resultsingle.aspx?uid=1051607
	inchage.org.divresuitsingic.aspx: did=1001007
Does a development/planning brief exist for the	No
site?	No
Is the site eligible to receive EH grant aid?	Yes
and one engine to receive an grant and	
If yes, for what type of work/project?	Possible complete re-roofing
	HBMDL grant given in 2010 towards
	temporary scaffold roof
	Possible feasibility study
Original use	Garden folly or belvedere
Original use	Carden folly of betvedere
Last known use	As above
Potential future uses	Residential
	<ul> <li>Boutique hotel/holiday let</li> </ul>
Date that the site has been vacant since	It is unlikely that it was ever occupied.
If in use/part use, please state	
Which areas of the site are known to be of	• Walls
concern?	• Roof
	All internal structure
Is the site for sale?	No
Lead contact at the local planning authority	Name: Clive Alexander
2000 Contact at the local planning authority	Number: 01304 872480
	Email address:Clive.Alexander@dover.gov.uk
	Local Authority: Dover District Council
	Local Authority. Dover District Courton

### The chapel at the former King Edward VII Hospital, Easebourne, Chichester, West Sussex, South East



The chapel at the former King Edward VII Hospital, Easebourne, Chichester, West Sussex South East  The chapel at the former King Edward VII Hospital, Easebourne, Chichester, West Sussex South East
South East
lame of site(s) as published on the HAR Register The chapel at the former
search for this site on the online Heritage at Risk King Edward VII Hospital,
<u>Register</u> Easebourne, Chichester
ink to NHLE summary <a href="http://list.english-">http://list.english-</a>
heritage.org.uk/resultsingle.aspx?uid=1232485
Does a development/planning brief exist for the Detailed applications
ite?
f yes, when was this produced 2011
2011
s the site eligible to receive EH grant aid?  Yes – but only in context of separately identified
conservation deficit
To be informed by above, but including repair
Original use Chapel
ast known use As above
otential future uses  • Restaurant
Shop
Oate that the site has been vacant since 2003
in use/part use, please state
Vhich areas of the site are known to be of • Roof
oncern?  • Plasterwork
T laddiwork
• Fixtures
s the site for sale?
ead contact at the local planning authority  Name: Pat (Patricia) Aird
Number: 01730 811759
Local Authority: South Downs National Park

#### The Western Heights fortifications, Castle Hill, Dover, Kent, South East



Name of priority site	The Western Heights fortifications, Castle Hill, Dover, Kent, South East
Name of site(s) as published on the HAR Register Search for this site on the online Heritage at Risk Register	The Western Heights fortifications, Castle Hill, Dover
Link to NHLE summary	http://list.english- heritage.org.uk/resultsingle.aspx?uid=1020298
Does a development/planning brief exist for the site?	A study has been commissioned by Dover District Council 'Built Heritage Conservation Framework Study' 2011
Is the site eligible to receive EH grant aid?	Yes in parts
If yes, for what type of work/project?	Capacity Grant for above study 2011
Original use	Military Fortification
Last known use	Some parts are still occupied
Potential future uses	Parts of the site only: for Heritage visitors
Date that the site has been vacant since	Parts of the site are still occupied. Other parts of the site vacant from the nineteenth
If in use/part use, please state	century and a substantial amount from the 1960's.
Which areas of the site are known to be of concern?	<ul> <li>Drop Redoubt</li> <li>North Centre Bastion</li> <li>and other significant parts</li> </ul>
Is the site for sale?	No
Lead contact at the local planning authority	Name: Clive Alexander (Conservation Officer)
	Number: 01304 872480
	Email address: clive.alexander@dover.gov.uk
	Local Authority: Dover District Council

#### South West Heritage at Risk Priority Sites 2012

- Academy Theatre and Great Western Hotel (Palace Theatre), Union Street, Stonehouse, Plymouth
- Birnbeck Pier, Weston-Super-Mare, North Somerset
- Carriage Works, 104 Stokes Croft, Bristol
- Cloth finishing works at Tone Mills, north range, Langford Budville, Somerset
- Former Saxon church to west of Priory House, Leonard Stanley, Stroud, Gloucestershire
- Grenville Battery 550yds (500m) SSW of Maker Farm, Maker-with-Rame, Cornwall
- Guns Mill Barn, Littledean, Gloucestershire
- Medieval moated site and Romano-British settlement at White Walls Wood, Easton Grey, Wiltshire
- The Mechanics Institute, Emlyn Square, Swindon
- Torbay Cinema, Torbay Road, Paignton, Torbay

#### Academy Theatre and Great Western Hotel (Palace Theatre), Union Street, Stonehouse, Plymouth, South West



Name of priority site	Academy Theatre and Great Western Hotel (Palace Theatre), Union Street, Stonehouse, Plymouth, South West
Name of site(s) as published on the HAR Register	Academy Theatre and Great Western
Search for this site on the online Heritage at Risk	Hotel (Palace Theatre), Union Street,
Register	Stonehouse, Plymouth
Link to NHLE summary	http://list.english-
	heritage.org.uk/resultsingle.aspx?uid=1386483
Does a development/planning brief exist for the site?	No
Is the site eligible to receive EH grant aid?	Yes
If yes, for what type of work/project?	Development and Repair
Original use (if known, if not known, please state first known use)	Theatre
Last known use	Night Club
Potential future uses	<ul> <li>Theatre, Performance space.</li> <li>Conference venue with associated hotel/residential</li> </ul>
Date that the site has been vacant since	2006
If in use/part use, please state	
Which areas of the site are known to be of concern?	All
Is the site for sale?	No
Lead contact at the local planning authority	Name: Peter Ford
	Number: 01752 304561
	Email address: peter.ford@plymouth.gov.uk
	Local Authority: Plymouth City Council

#### Birnbeck Pier, Weston-Super-Mare, North Somerset, South West



Name of priority site	Birnbeck Pier, Weston-Super-Mare, North
	Somerset, South West
Name of site(s) as published on the HAR Register	Birnbeck Pier,
Search for this site on the online Heritage at Risk	Weston Super Mare Grade II* with Grade II
Register	associated listed structures in Birnbeck
	Conservation Area. All are in Poor or Very bad
	condition.
Link to NHLE summary	http://list.english-
	heritage.org.uk/resultsingle.aspx?uid=1129718
Does a development/planning brief exist for the	No
site?	
Is the site eligible to receive EH grant aid?	Yes
Karan familia (kurana afaran 17 - 19	Dan ala Warda (a Olmastan ( 18)
If yes, for what type of work/project?	Repair Works to Structure of Pier. Being
	monitored on a regular basis by English Heritage
	structural engineer.
Original use	Pier for Leisure Activities
Last known use	Pier for Leisure Activities/RNLI Station
Last Rilowii use	Tier for Leisure Activities/Kiver Station
Potential future uses	RNLI Station and enhanced Life Boat
	Station
	Visitor attraction
	Educational/Interpretation
Date that the site has been vacant since	Part Vacant/Part used by RNLI as Life Boat
	Station.
Which areas of the site are known to be of	Pier Structure itself and some of the associated
concern?	building structures are in poor condition
	-
Is the site for sale?	No
Lead contact at the local planning authority	Name: Rachel Lewis
	Number: 01934 426465
	Email address: Rachel.lewis@n-somerset.gov.uk
	Local Authority: North Somerset

#### Carriage Works, 104 Stokes Croft, Bristol, South West



Name of priority site	Carriage Works, 104 Stokes Croft, Bristol, South
	West
Name of site(s) as published on the HAR Register	Carriage Works,
Search for this site on the online Heritage at Risk	104 Stokes Croft,
Register	Bristol Grade II* listed building in Stokes Croft
	Conservation Area. Both at Risk.
Link to NHLE summary	http://list.english-
,	heritage.org.uk/resultsingle.aspx?uid=1025273
Does a development/planning brief exist for the	Not known
site?	
Is the site eligible to receive EH grant aid?	No
Original use	Carriage Works
Last known use	Unknown
Potential future uses	Commercial/Residential
Potential future uses	Commercial/Residential
Date that the site has been vacant since	1977
Date that the Site has been vacant since	1911
If in use/part use, please state	
Which areas of the site are known to be of	The building is a shell, completely gutted
concern?	internally and has no roof.
Is the site for sale?	No
is the site for sale?	INO
Lead contact at the local planning authority	Name: Jane Reichel, Principal Project Officer
2000 00:1100 to the following dutilotity	Trains. sans resistor, i insepar i rejest officer
	Number: 0117 922 4032
	Email address: jan.reichel@bristol.gov.uk
	Local Authority: Bristol City Council

### Cloth finishing works at Tone Mills, north range, Langford Budville, Somerset, South West



Name of priority site	Cloth finishing works at Tone Mills, north range,
Name of priority site	Langford Budville, Somerset, South West
Name of site(s) as published on the HAR Register	Cloth finishing works at Tone Mills,
Search for this site on the online Heritage at Risk	north range,
Register	Langford Budville
Link to NHLE summary	http://list.english-
Ellik to Will Summary	heritage.org.uk/resultsingle.aspx?uid=1381210
Does a development/planning brief exist for the	No
site?	NO
Is the site eligible to receive EH grant aid?	Yes
If yes, for what type of work/project?	<ul> <li>Urgent works</li> </ul>
	<ul> <li>Building repairs</li> </ul>
Original use	Wet finishing of cloth
Last known use	Wet finishing of cloth
Potential future uses	<ul> <li>Wet finishing of cloth</li> </ul>
	Commercial uses
	<ul> <li>Partial use as museum/educational/visitor</li> </ul>
	attraction
Date that the site has been vacant since	Main use for textile production ceased by 2000.
	Small part of site is in low level use by car
	mechanics
If in use/part use, please state	
Which areas of the site are known to be of	All areas of the site
concern?	
Is the site for sale?	No
Lead contact at the local planning authority	Name: Di Hartnell
	Number: 01823 356492
	114111501. 01020 000 102
	Email address: d.hartnell@tauntondeane.gov.uk
	Local Authority: Taunton Deane

### Former Saxon church to west of Priory House, Leonard Stanley, Stroud, Gloucestershire, South West



Name of priority site	Former Saxon church to west of Priory House,
Name of priority site	Leonard Stanley, Stroud, Gloucestershire, South
	West
Name of site(s) as published on the HAR Register	Former Saxon church to west of
Search for this site on the online Heritage at Risk	Priory House,
Register	Leonard Stanley
	http://list.english-
Link to NHLE summary	heritage.org.uk/resultsingle.aspx?uid=1171503
	nemage.org.uk/resultsingle.aspx?ulu=11/1505
Dece a development/planning brief eviet for the	No
Does a development/planning brief exist for the site?	NO
Is the site eligible to receive EH grant aid?	Yes
is the site eligible to receive En grant alu:	165
If yes, for what type of work/project?	Condition Surveyo
in yes, for what type or work/project:	Condition Surveys     Pageir
Outsingly	Repair Saxon Monastic Church
Original use	Saxon Monastic Church
Last known use	Darn throubing and workshop for form
Last known use	Barn, threshing and workshop for farm
Potential future uses	- Ctorogo
Fotential future uses	<ul><li>Storage</li><li>Barn</li></ul>
	Workshop
Date that the site has been vacant since	February 2011 since one of the walls collapsed
If in weathers were placed at the	
If in use/part use, please state Which areas of the site are known to be of	All walls are waisted as a store of
	All walls are voided and weak
concern?	One wall has collapsed
Is the site for sale?	No
is the site for sale?	No
Lead contact at the local planning authority	Name: Kate Russell
Lead Contact at the local planning authority	INAITIE. NAIE NUSSEII
	Number: 01453 754142
	NUITIDGI. U 1400 / 04 142
	Email address:kate.russell@stroud.gov.uk
	Lindii addi 655. kate. i d556ii @ 5ti Odd. g0V. dk
	Local Authority: Stroud District Council
	Local Admonty. Otrodu District Couriell

### Grenville Battery 550yds (500m) SSW of Maker Farm, Maker-with-Rame, Cornwall, South West



Copyright: Simon Ryan/Grenville Battery Trust

Name of priority site	Grenville Battery 550yds (500m) SSW of Maker
	Farm, Maker-with-Rame, Cornwall, South West
Name of site(s) as published on the HAR Register	Grenville Battery 550yds (500m) SSW of Maker
Search for this site on the online Heritage at Risk	Farm, Maker-with-Rame
Register	
Link to NHLE summary	http://list.english-
	heritage.org.uk/resultsingle.aspx?uid=1003114
Does a development/planning brief exist for the	No
site?	
Is the site eligible to receive EH grant aid?	Yes
	Development brief/conservation
If yes, for what type of work/project?	management plan
, 5-5, 1-6	Repairs
Original use	Military
Original use	Willitary
Lastlmann	NAPO
Last known use	Military
Potential future uses	Theatre/creative
	Leisure/educational
Date that the site has been vacant since	1947
If in use/part use, please state	
Which areas of the site are known to be of	Caponiers, musket galleries, accommodation
concern?	blocks, roofs, magazines, parade, gun
	emplacements, (largely whole of fort)
Is the site for sale?	No
Lead contact at the local planning authority	Name: David Moore, Senior Conservation Officer
, ,	·
	Number: 01579 341461
	Email address: dmoore@cornwall.gov.uk
	Local Authority: Cornwall Council
	200ai / Idai olity i Ooli i i i ali

#### Guns Mill Barn, Littledean, Gloucestershire, South West



Name of priority site	Guns Mill Barn, Littledean, Gloucestershire,
	South West
Name of site(s) as published on the HAR Register	Guns Mill Barn,
Search for this site on the online Heritage at Risk	Littledean
Register	
Link to NHLE summary	http://list.english-
	heritage.org.uk/resultsingle.aspx?uid=1186479
Does a development/planning brief exist for the site?	No
Is the site eligible to receive EH grant aid?	Yes
If yes, for what type of work/project?	<ul> <li>Development</li> </ul>
	Repair
Original use	Charcoal fired blast furnace
Last known use	Residential
Potential future uses	Residential
	Office
	Meeting rooms
	Visitor centre
	Visitor centre
Date that the site has been vacant since	Late 20 <sup>th</sup> century, exact date not known
Date that the one has been vacant onless	Late 25 Contary, exact date not known
If in use/part use, please state	
Which areas of the site are known to be of	Timber superstructure
concern?	Stone wall on NE side
	Former water wheel pit
Is the site for sale?	No
ום נווכ סונכ וטו סמוכי	INU
Lead contact at the local planning authority	No Conservation Officer in post
Lead contact at the local planning authority	No Conservation Officer in post
	Local Authority: Forget of Doop District Council
	Local Authority: Forest of Dean District Council

### Medieval moated site and Romano-British settlement at White Walls Wood, Easton Grey, Wiltshire, South West



Name of priority site	Medieval moated site and Romano-British settlement at White Walls Wood, Easton Grey, Wiltshire, South West
Name of site(s) as published on the HAR Register Search for this site on the online Heritage at Risk Register	Medieval moated site and Romano-British settlement at White Walls Wood, Easton Grey
Link to NHLE summary	http://list.english- heritage.org.uk/resultsingle.aspx?uid=1013354
Does a development/planning brief exist for the site?	No
Is the site eligible to receive EH grant aid?	Yes. Grant offer made this year and repair work to commence.
If yes, for what type of work/project?	Repair of damage and interpretation
Original use	Romano British settlement (field monument)
Potential future uses	Public access and enjoyment
Which areas of the site are known to be of concern?	At the river bank, where 4x4 vehicles have caused major erosion crossing the river
Date that the site has been vacant since	N/A
If in use/part use, please state	
Is the site for sale?	No
Lead contact at the local planning authority	Name: Melanie Pomeroy-Kellinger
	Number: 01249 705511
	Local Authority: Wiltshire Council

#### The Mechanics Institute, Emlyn Square, Swindon, South West



Name of priority site	The Mechanics Institute, Emlyn Square, Swindon,
	South West
Name of site(s) as published on the HAR	The Mechanics Institute,
Register	Emlyn Square,
Search for this site on the online Heritage at	Swindon
Risk Register	
Link to NHLE summary	http://list.english-
	heritage.org.uk/resultsingle.aspx?uid=1198947
Does a development/planning brief exist for	Not quite, but there is "Swindon Central Area Action
the site?	Plan" which is an Adopted Development Plan.
	Feb 2009.
Is the site eligible to receive EH grant aid?	Yes, subject to need/funds available etc.
	<ul> <li>Project development work that would support</li> </ul>
If yes, for what type of work/project?	finding long term viable use and repair of
	building.
	<ul> <li>Urgent repairs to building fabric.</li> </ul>
Original use	Mechanics Institute
Last known use	Social club for British Rail Staff Association.
Potential future uses	A number have been explored including residential,
	hotel, community uses but none have produced a
	viable solution. There is no obvious solution and
	detailed work on this has been carried out by Simon
	Cartlidge, Architect for English Heritage and Princes
	Regeneration Trust for Swindon Borough Council.
Date that the site has been vacant since	1986
If in use/part use, please state	
Which areas of the site are known to be of	All of the site, but Swindon Borough Council carried
concern?	out works to make safe the north end of the building
	under a Dangerous Structures Order in 2010. As a
	result the majority of the historic north roof was
	removed from the north building (only trusses survive)
	and a temporary roof is in place and scaffold propping.
	The ceiling in the reading room in the south building is
	vulnerable, as it is collapsing. It is possible that parts of
Is the site for sale	building are contaminated by asbestos.  No
Lead contact at the local planning authority	Name: David Dewart
Lead contact at the local planning authority	Number: 01793 466445
	Email address: DDewart@Swindon.gov.uk
	Local Authority: Swindon Borough Council
	Local Authority. Swindon borough Council

#### Torbay Cinema, Torbay Road, Paignton, Torbay, South West



Name of priority site	Torbay Cinema, Torbay Road, Paignton, Torbay,
Name of priority site	South West
Name of site(s) as published on the HAR Register	Torbay Cinema,
Search for this site on the online Heritage at Risk	
Register	Torbay Road,
	Paignton
Link to NHLE summary	http://list.english-
	heritage.org.uk/resultsingle.aspx?uid=1208209
Deep a development/planning brief eviet for the	Ne
Does a development/planning brief exist for the site?	No
Is the site eligible to receive EH grant aid?	Yes
is the site engible to receive Lit grant aid:	165
If yes, for what type of work/project?	Repair
li yes, for what type or work project:	Repair
Original use	Cinema
ongmar doo	
Last known use	Cinema
Potential future uses	Cinema
Date that the site has been vacant since	September 1999
	'
If in use/part use, please state	
Which areas of the site are known to be of	All
concern?	
Is the site for sale?	No
Lead contact at the local planning authority	Name: Tony Garratt
	Number: 01803 207789
	Email address: tony.garratt@torbay.gov.uk
	Local Authority: Torbay Council

#### West Midlands Heritage at Risk Priority Sites 2012

- Former Ditherington Flax Mill (including the attached former malt kiln, Apprentice House, Flax dressing building, and the Stove House and Dye House), Spring Gardens, Ditherington, Shrewsbury, West Midlands
- Grand Hotel, Colmore Row, Birmingham
- Longton Town Centre Conservation Area, Longton, Stoke-on-Trent
- Ludlow town walls, Ludlow, Shropshire
- Middleport Pottery, Middleport, Stoke-on-Trent
- Newman Brothers Coffin Furniture Works, 13-15 Fleet Street, Hockley, Birmingham
- Snailbeach New Smeltmill and Candle House, Snailbeach Lead Mine, Worthen with Shelve, Shropshire
- Snodhill Castle and scheduled area, Snodhill, Peterchurch, Herefordshire
- The Old Rectory, Lower Brailes, Stratford on Avon, Warwickshire
- Toll House, Clopton Bridge, Stratford upon Avon, Warwickshire

Former Ditherington Flax Mill (including the attached former malt kiln, Apprentice House, Flax dressing building and the Stove House and Dye House), Spring Gardens, Ditherington, Shrewsbury, West Midlands



Name of priority site	Former Ditherington Flax Mill (including the
Name of priority site	attached former malt kiln, Apprentice House, Flax
	dressing building and the Stove House and Dye
	House), Spring Gardens, Ditherington,
	Shrewsbury, West Midlands
	ornewsbury, west whatands
Name of site(s) as published on the HAR Register	Former Ditherington Flax Mill
and link to NHLE summary	and attached former malt kiln,
·	Spring Gardens, Ditherington, Shrewsbury
Search for these sites on the online Heritage at Risk	http://list.english-
Register	heritage.org.uk/resultsingle.aspx?uid=1270576
	Apprentice House of former
	Ditherington Flax Mill, Spring Gardens,
	Ditherington, Shrewsbury
	http://list.english-
	heritage.org.uk/resultsingle.aspx?uid=1254855
	Flax dressing building at former
	Ditherington Flax Mill (The Cross Mill),
	Spring Gardens, Ditherington, Shrewsbury
	http://list.english-
	heritage.org.uk/resultsingle.aspx?uid=1270577
	Stove House and Dye House at
	former Ditherington Flax Mill,
	Spring Gardens, Ditherington, Shrewsbury
	http://list.english-
	heritage.org.uk/resultsingle.aspx?uid=1270566
Does a development/planning brief exist for the	Outline Planning Consent for the Heritage Site
site?	(that owned by EH) together with Adjacent land
	(part owned by EH part by Shropshire Council)
If yes, when was this produced	was secured in November 2011.

	Detailed Planning and Listed Building Consent was also secured in November 2011 for the Main Mill, Cross Mill, Kiln, and Warehouse.
Is the site eligible to receive EH grant aid?	Yes
If yes, for what type of work/project?	Structural and fabric repairs to all the buildings
Original use	1797-1886 Flax Mill
Last known use	1897 to 1939 – Maltings 1939 to 1945 - Military Barracks 1987 – Maltings 1985 to present – redundant and empty. 2005 – acquired by EH
Potential future uses	<ul> <li>Community Arts/Heritage Project</li> <li>Offices - commercial</li> <li>Residential</li> <li>Commercial</li> <li>Local Authority offices</li> </ul>
Date that the site have been vacant since	1985
Which areas of the site are known to be of concern?	All the buildings
Is the site for sale?	No – English Heritage own freehold
Lead contact at the local planning authority	Name: Richard Lawrence  Number: 01743 252549  Email address: Richard.lawrence@shropshire.gov.uk
	Local Authority: Shropshire Council

#### **Grand Hotel, Colmore Row, Birmingham, West Midlands**



Name of priority site	Grand Hotel, Colmore Row, Birmingham, West
	Midlands
Name of site(s) as published on the HAR Register	Grand Hotel,
Search for this site on the online Heritage at Risk	Colmore Row,
Register	Birmingham
Link to NHLE summary	http://list.english-
	heritage.org.uk/resultsingle.aspx?uid=1391246
Does a development/planning brief exist for the	No but proposals for re-use for a mixed
site?	development of shops, offices and a hotel are
	currently in preparation
Is the site eligible to receive EH grant aid?	Possibly, depends upon property valuation
-	compared to repair costs
If yes, for what type of work/project?	<ul> <li>repairs to roofs &amp; rainwater goods</li> </ul>
	<ul> <li>structural repairs</li> </ul>
	<ul> <li>stonework repairs</li> </ul>
	window repairs
Original use	Hotel, shops and offices
Last known use	Hotel, shops and offices
Potential future uses	hotel
	• shops
	• offices
	<ul> <li>restaurant</li> </ul>
	leisure uses
Date that the site have been vacant since	2002
If in use/part use, please state	Some of the shops are still in use, some of the
•	first floor remains in use as offices, the hotel is
	vacant
Which areas of the site are known to be of	Stonework to front and side elevations is very
concern?	poor
Is the site for sale?	No
Lead contact at the local planning authority	Name: Steven King
	Number: 0121 464 7793
	Email address:
	steven.m.king@birmingham.gov.uk
	Local Authority: Birmingham City Council

### Longton Town Centre Conservation Area, Longton, Stoke-on-Trent, West Midlands



Name of priority site	Longton Town Centre Conservation Area,
Name of site(s) as published on the HAR Register	Longton, Stoke-on-Trent, West Midlands Longton Town Centre, Longton
Search for this site on the online Heritage at Risk	Longton Town Centre, Longton
Register	
Link to NHLE summary	N/A
Does a development/planning brief exist for the site?	A masterplan for Longton is being produced and went to public consultation; produced towards the end of 2010.
Is the site eligible to receive EH grant aid?	Yes. Longton Town Centre Conservation Area is
	currently subject to a Conservation Area
If yes, for what type of work/project?	Partnership Scheme in its second year of three.
	English Heritage is contributing £100,000 per
	year for each of three years. After this scheme finishes Townscape Heritage Initiative may be an
	option for the future.
	option to the latare.
Original use	The conservation area contains a mix of retail, commercial, industrial and museum uses
Last known use	N/A
Potential future uses	N/A
Date that the site have been vacant since	In general the conservation area is a busy town centre with its industrial hinterland. Selected
If in use/part use, please state	vacant properties are a concern and some of
	these are listed below.
Which areas of the site are known to be of	Key vacant properties are 19, 21-33 and 51
concern?	Market Street.
Is the site for sale?	N/A
Lead contact at the local planning authority	Name: Ben Williscroft
,	
	Number: 01782 233851
	Email address: Ben Williscroft@stoke.gov.uk
	Local Authority: Stoke on Trent City Council

#### Ludlow town walls, Ludlow, Shropshire, West Midlands



Name of priority site	Ludlow town walls, Ludlow, Shropshire, West Midlands
Name of site(s) as published on the HAR Register Search for this site on the online Heritage at Risk	Ludlow town walls, Ludlow
Register Link to NHLE summary	http://list.english- heritage.org.uk/resultsingle.aspx?uid=1219038
Does a development/planning brief exist for the site?	No, but the walls are currently part of an HLF bid for repair and interpretation as part of Ludlow's heritage offer.
Is the site eligible to receive EH grant aid?	Yes
If yes, for what type of work/project?	<ul><li>Repair and consolidation of the fabric</li><li>Vegetation management</li></ul>
Original use	Defence and enclosure of the town
Last known use	The walk around parts of the walls has long been part of Ludlow's attraction to tourists; other areas of wall retain private gardens.
Potential future uses	Heritage attraction
Date that the site have been vacant since	N/A
If in use/part use, please state	The walk around parts of the walls has long been part of Ludlow's attraction to tourists; other areas of wall retain private gardens.
Which areas of the site are known to be of concern?	<ul> <li>Structural fabric of the walls</li> <li>Area around Dinham gate</li> <li>Area around Mill Gate</li> </ul>
Lead contact at the local planning authority	Name: Colin Richards
	Number: 01743 255662
	Email address: colin.richards@shropshire.gov.uk
	Local Authority: Shropshire Council

#### Middleport Pottery, Middleport, Stoke-on-Trent, West Midlands



Name of priority site	Middleport Pottery, Middleport, Stoke-on-Trent,
	West Midlands
Name of site(s) as published on the HAR Register	Middleport Pottery,
Search for this site on the online Heritage at Risk	Middleport,
Register	Stoke on Trent
Link to NHLE summary	http://list.english-
	heritage.org.uk/resultsingle.aspx?uid=1297939
Dono a development/alemain a brief eviet for the	No but suppose house mandinged as quitting
Does a development/planning brief exist for the	No but owners have produced an outline
site?	schedule of uses with agreement of EH and the LPA.
Is the site eligible to receive EH grant aid?	Yes
	_ "
If yes, for what type of work/project?	Re-roofing
	Fabric consolidation
	Dry rot eradication
	Repairs to unique historic machinery
	which is part of the fabric
Original use	Purpose built pottery still in use as originally
	designed
Last known use	Pottery works
Potential future uses	Will continue as a working pottery using
	much of the original machinery. Surplus
	floorspace will be let as small business
Date that the alter have been second almost	workshops
Date that the site have been vacant since	Still in use as a pottery
Which areas of the site are known to be of	Roofs
concern?	<ul> <li>Ground floor front range has dry rot</li> </ul>
Is the site for sale?	No, it was acquired by the Prince's Regeneration
	Trust in 2011 with EH involvement
Lead contact at the local planning authority	Name: Jane Corfield
	Number: 01782 232154
	Email address: jane.corfield@stoke.gov.uk
	Local Authority: City of Stoke on Trent

#### Newman Brothers Coffin Furniture Works, 13-15 Fleet Street, Hockley, Birmingham, West Midlands



Name of priority site	Newman Brothers Coffin Furniture Works, 13-15 Fleet Street, Hockley, Birmingham, West Midlands
Name of site(s) as published on the HAR Register Search for this site on the online Heritage at Risk Register	Newman Brothers Coffin Furniture Works, 13-15 Fleet Street, Hockley, Birmingham
Link to NHLE summary	http://list.english- heritage.org.uk/resultsingle.aspx?uid=1380231
Does a development/planning brief exist for the site?	An options appraisal was been carried out and updated in 2010
Is the site eligible to receive EH grant aid?	Yes, a grant has been offered
If yes, for what type of work/project?	<ul> <li>Project development</li> <li>Window repairs</li> <li>Re-roofing and rainwater goods</li> <li>Re-pointing brickwork</li> <li>Stonework repairs</li> </ul>
Original use	Coffin furniture works
Last known use	Coffin furniture works
Potential future uses	<ul><li>heritage interpretation</li><li>small business uses</li><li>offices</li></ul>
Date that the site have been vacant since	2003
Which areas of the site are known to be of concern?	<ul><li>windows</li><li>roof</li><li>walling</li></ul>
Is the site for sale?	No
Lead contact at the local planning authority	Name: Steven King Number: 0121 464 7793  Email address: steven.m.king@birmingham.gov.uk  Local Authority: Birmingham City Council

# Snailbeach New Smeltmill and Candle House, Snailbeach Lead Mine, Worthen with Shelve, Shropshire, West Midlands



Name of priority site	Snailbeach New Smeltmill and Candle House, Snailbeach	
	Lead Mine, Worthen with Shelve, Shropshire, West Midlands	
Name of site(s) as published on the	Snailbeach New Smeltmill,	
HAR Register	Worthen with Shelve	
Search for these sites on the online		
Heritage at Risk Register	Candle House,	
	Snailbeach Lead Mine,	
	Worthen with Shelve	
Link to NHLE summary	http://list.english-	
-	heritage.org.uk/resultsingle.aspx?uid=1017764	
	http://list.english-	
	heritage.org.uk/resultsingle.aspx?uid=1014866	
Does a development/planning brief	No, but a management plan is currently in production	
exist for the site?		
Is the site eligible to receive EH grant	Yes	
aid?		
If yes, for what type of work/project?	Consolidation and repair of upstanding masonry	
	remains	
	Management of invasive vegetation	
Original use	Lead mine and associated processing of lead ores	
Last known use	Barites mining and processing and reworking of spoil heaps	
Potential future uses	Heritage attraction	
	Wildlife conservation	
	Educational uses	
Date that the site have been vacant	1980	
since	Parts of the site are now part of a heritage attraction operated	
If in use/part use, please state	in partnership by Shropshire Council and the Shropshire	
ii iii use/part use, piease state	Mines Trust Ltd	
Which areas of the site are known to		
be of concern?	Candle house  Dailtie and a second the second are decessing the second at the second are decessing the second at the second	
be of concern?	Building remains around the main ore dressing floors	
	Reservoir	
Is the site for sale?	No Calle Birth of	
Lead contact at the local planning	Name: Colin Richards	
authority	Number: 01743 255662	
	Email address: colin.richards@shropshire.gov.uk	
	Local Authority: Shropshire Council	

### Snodhill Castle and scheduled area, Snodhill, Peterchurch, Herefordshire, West Midlands



Name of priority site (as published on the priority	Snodhill Castle and scheduled area, Snodhill,
list plus region)	Peterchurch, Herefordshire, West Midlands
Name of site(s) as published on the HAR Register	Snodhill Castle, Snodhill, Peterchurch,
Search for these sites on the online Heritage at Risk	Herefordshire
<u>Register</u>	
	Shell keep castle and associated fishponds at
	Snodhill, Peterchurch, Herefordshire
Link to NHLE summary	Snodhill castle: http://list.english-
	heritage.org.uk/resultsingle.aspx?uid=1172756
	Shell keep castle: <a href="http://list.english-">http://list.english-</a>
	heritage.org.uk/resultsingle.aspx?uid=1015168
Does a development/planning brief exist for the	No, not applicable, the site is without beneficial
site?	use.
Is the site eligible to receive EH grant aid?	Yes
	For project development and capital works
If yes, for what type of work/project?	including repairs to upstanding masonry and
	vegetation control.
Original use (if known, if not known, please state	Castle
first known use)	
Last known use	Castle, rough grazing
Potential future uses	Preserved site
Date that the site have been vacant since (month	N/A
and year)	
Which areas of the site are known to be of	Upstanding masonry remains are structurally
concern?	unstable, undermining and the collapse of trees
	are issues, vegetation across the site is
	uncontrolled and is damaging the upstanding
	remains, burrowing animals are putting
	upstanding and buried remains at risk.
Is the site for sale?	No
Lead contact at the local planning authority	Neil Rimmington,
	Countryside Adviser (Archaeology)
	Herefordshire Council
	01432 260351
	nrimmington@herefordshire.gov.uk

### The Old Rectory, Lower Brailes, Stratford on Avon, Warwickshire, West Midlands



Name of mulanity aits	The Old Destant Laws Brailes Ctrafferd on
Name of priority site	The Old Rectory, Lower Brailes, Stratford on
	Avon, Warwickshire, West Midlands
Name of site(s) as published on the HAR Register	The Old Rectory Farmhouse,
Search for this site on the online Heritage at Risk	Friars Lane,
Register	Lower Brailes, Brailes
Link to NHLE summary	http://list.english-
	heritage.org.uk/resultsingle.aspx?uid=1024377
Does a development/planning brief exist for the	No, although it does have an old Conservation
site?	Plan which is being revised as a part of the grant
	aided works.
	1993
Is the site eligible to receive EH grant aid?	Yes: currently in receipt of a Stage 1 grant to
is the one original to receive an grant and	prepare a scheme for its full repair.
	propare a continue for no fair repair.
Original use	Residential
Original use	Residential
Last known use	Residential
Last Kilowii ase	Residential
Potential future uses	Residential
1 Oteritial ruture uses	Residential
Date that the site have been vacant since	c. 1995
Date that the site have been vacant since	6. 1333
Which areas of the site are known to be of	The main house which is under a scaffolding roof
concern?	The main house which is under a scanolaing roof
Is the site for sale?	No
is the site for sale:	INO
Lead contact at the local planning authority	Name: Allen Firth
Lead Contact at the local planning authority	INAITIC. AIICH FILH
	Number: 01789 267 575
	Nullibel. 01/09 20/ 3/3
	Frank address, allow firth @stratfand da say de
	Email address: allen.firth@stratford-dc.gov.uk
	Local Authority Ctratford on Aven District Covers
	Local Authority: Stratford on Avon District Council

#### Toll House, Stratford upon Avon, Warwickshire, West Midlands



Name of priority site	Toll House, Stratford upon Avon, Warwickshire,
nume or priority one	West Midlands
Name of site(s) as published on the HAR	Toll House, Clopton Bridge, Stratford upon Avon,
Register	Warwickshire
Search for this site on the online Heritage at Risk	
Register	
Link to NHLE summary	http://list.english-
	heritage.org.uk/resultsingle.aspx?uid=1204167
Does a development/planning brief exist for the	No but an options appraisal is due to be
site?	produced in 2012/13
If you when wee this produced (places provide	
If yes, when was this produced (please provide	
month and year)? Is the site eligible to receive EH grant aid?	Yes
is the site eligible to receive Lit grant aid:	165
If yes, for what type of work/project?	For project development and fabric repairs.
Original use (if known, if not known, please state	Toll house
first known use)	
Last known use	Office
Potential future uses	Holiday accommodation, small office, tourism
Date that the site have been vacant since (month	Over 10 years
and year)	
If in use/part use, please state	
Which areas of the site are known to be of	Stonework, external joinery, roof coverings and
concern?	rainwater goods.
Is the site for sale?	No
	N 0 0 1 5 1 1 0
Lead contact at the local planning authority	Name: Susan Steele, Estates Surveyor
	Number: 01789 260672
	Email address: susan.steele@stratford-
	dc.gov.uk Local Authority: Stratford upon Avon District
	Council
	Courion

#### Yorkshire and the Humber Heritage at Risk Priority Sites 2012

- Barden Church, Barden, Yorkshire Dales National Park
- Battle of Towton, Lead / Saxton with Scarthingwell / Towton, Selby, North Yorkshire
- Birdsall Estate (incl.16 scheduled monuments at risk), Birdsall Wold, Ryedale, North Yorkshire
- First Leeds White Cloth Hall, 98-101 (consec) Kirkgate, Leeds, West Yorkshire
- Haworth Conservation Area, Bradford, West Yorkshire
- Keld Heads lead smeltmill and mine complex, Wensley, Richmondshire, North Yorkshire
- Kirklees Park Farm buildings (incl. Double aisled barn to north west of Kirklees Priory Gatehouse, Home Farm (Building No. 6), Kirklees Priory Gatehouse, L-shaped Aisled Barn, and the Malthouse) Brighouse, Calderdale, West Yorkshire
- Leah's Yard, 20-22 Cambridge Street, Sheffield, South Yorkshire
- Grassington Moor (multi-period lead mines and processing works and 20th century barytes mill), Grassington, Yorkshire Dales National Park
- Whortlon Castle (gatehouse and ruins of undercroft), Castle Bank, Whorlton, North York Moors National Park

#### Barden Church, Barden, Yorkshire Dales National Park, Yorkshire and the Humber



Name of priority site	Barden Church, Barden, Yorkshire Dales National Park, Yorkshire and the Humber
Name of cita(s) as nublished on the UAD Desister	Barden Church,
Name of site(s) as published on the HAR Register Search for this site on the online Heritage at Risk	,
Register	B6160, Barden, Craven
Link to NHLE summary	http://list.english-
	heritage.org.uk/resultsingle.aspx?uid=1131761
Does a development/planning brief exist for the site?	Yes – Options Appraisal produced June 2011.
Is the site eligible to receive EH grant aid?	Yes. Project development grant offered in 2011.
If yes, for what type of work/project?	Conversion of derelict building to function space  • Project development
	Eligible repairs
	<ul> <li>Repairs to associated buildings which form part of wider Scheduled Monument</li> </ul>
Original use	Chapel
Potential future uses	Function space to support adjacent restaurant business
Date that the site has been vacant since	
If in use/part use, please state	
Which areas of the site are known to be of concern?	The church, roof and windows
Is the site for sale?	No
Lead contact at the local planning authority	Name: Robert White
	Number:01969 652300
	Email address:
	robert.white@yorkshiredales.org.uk
	Tobert.writte & yorksriii edales.org.uk
	Local Authority: Yorkshire Dales National Park Authority

### Battle of Towton, Lead / Saxton with Scarthingwell / Towton, Selby, North Yorkshire, Yorkshire and the Humber



Name of priority site	Battle of Towton, Lead / Saxton with
Name of priority site	Scarthingwell / Towton, Selby, North Yorkshire,
	Yorkshire and the Humber
Name of site(s) as published on the HAR Register	
Search for this site on the online Heritage at Risk	Battle of Towton, Lead /
Register	Saxton with Scarthingwell / Towton
Link to NHLE summary	http://list.english-
Link to Will Summary	heritage.org.uk/resultsingle.aspx?uid=1000040
Does a development/planning brief exist for the	No
site?	NO
Is the site eligible to receive EH grant aid?	Yes
If yes, for what type of work/project?	S17 Management Agreement
	<ul> <li>To keep land in arable/pasture use</li> </ul>
	<ul> <li>To provide hard standing for coaches to</li> </ul>
	park
Original use	Agricultural use: arable and pasture
Last known use	Agricultural use: arable and pasture
Potential future uses	Agricultural use: arable and pasture
Date that the site has been vacant since	N/A
If in use/part use, please state	
Which areas of the site are known to be of	<ul> <li>Periphery development of Towton Village</li> </ul>
concern?	Unauthorised metal detecting
	Arable Cultivation
Is the site for sale?	No
Lead contact at the local planning authority	Name: Richard Sumpter
	·
	Number: 01757 296061
	Email address: risumpter@selby.gov.uk
	Local Authority: Selby District Council

### Birdsall Estate (incl. 16 scheduled monuments at risk), Birdsall Wold, Ryedale, North Yorkshire. Yorkshire and the Humber





Copyright of Linda Smith at NYCC

#### Name of priority site

### Name of site(s) as published on the HAR Register and link to NHLE

Search for these sites on the online Heritage at Risk Register Birdsall Estate (incl. 16 scheduled monuments at risk), Birdsall Wold, Ryedale, North Yorkshire, Yorkshire and the Humber

16 different sites included under Birdsall Estate:

Two round barrows 1/2 mile (800m) north east of Duggleby High Barn

http://list.english-heritage.org.uk/resultsingle.aspx?uid=1004165

Round barrows on Wharram Percy Wold http://list.english-heritage.org.uk/resultsingle.aspx?uid=1004127

Aldro earthworks: a linear boundary, two cross-dykes and nine round barrows on Birdsall Wold (images above) http://list.english-heritage.org.uk/resultsingle.aspx?uid=1007500

A bowl barrow on Birdsall Wold, between Birdsall Dale and Vessey Pasture Dale

http://list.english-heritage.org.uk/resultsingle.aspx?uid=1007443

A bowl barrow on Birdsall Wold, between Birdsall Dale and Vessey Pasture Dale

http://list.english-heritage.org.uk/resultsingle.aspx?uid=1007442

Two bowl barrows on Birdsall Wold, between Birdsall Dale and Vessey Pasture Dale

http://list.english-heritage.org.uk/resultsingle.aspx?uid=1007441

A bowl barrow on Birdsall Wold, between Birdsall Dale and Vessey Pasture Dale

http://list.english-heritage.org.uk/resultsingle.aspx?uid=1007439

Two bowl barrows on Birdsall Wold, 850m east of Aldro Farm <a href="http://list.english-heritage.org.uk/resultsingle.aspx?uid=1007403">http://list.english-heritage.org.uk/resultsingle.aspx?uid=1007403</a>

A bowl barrow on Birdsall Wold, 750m east of Aldro Farm <a href="http://list.english-heritage.org.uk/resultsingle.aspx?uid=1007468">http://list.english-heritage.org.uk/resultsingle.aspx?uid=1007468</a>

A bowl barrow on Birdsall Wold, 580m east of Aldro Farm http://list.english-heritage.org.uk/resultsingle.aspx?uid=1007514

	A hour borrow on Directly Wold 405m and of Aldra Form
	A bowl barrow on Birdsall Wold, 425m east of Aldro Farm <a href="http://list.english-heritage.org.uk/resultsingle.aspx?uid=1007512">http://list.english-heritage.org.uk/resultsingle.aspx?uid=1007512</a>
	A bowl barrow on Birdsall Wold, 475m north west of Vessey
	Pasture Farm, incorporating part of a linear boundary
	http://list.english-heritage.org.uk/resultsingle.aspx?uid=1007575
	Three bowl barrows on Birdsall Wold, 400m north west of
	Vessey Pasture Farm
	http://list.english-heritage.org.uk/resultsingle.aspx?uid=1007574
	A bowl barrow on Birdsall Wold, 250m north west of Vessey
	Pasture Farm
	http://list.english-heritage.org.uk/resultsingle.aspx?uid=1007571
	A bowl barrow on Birdsall Wold, 300m north east of Vessey
	Pasture Farm
	http://list.english-heritage.org.uk/resultsingle.aspx?uid=1007570
	A bowl barrow on Birdsall Wold, 250m south east of Vessey
	Pasture Farm http://list.english-heritage.org.uk/resultsingle.aspx?uid=1007569
	Tittp://iist.origiish horitage.org.uivresuitsingle.aspx: uia=1007005
Does a development/planning brief exist for the site?	No
Is the site eligible to receive EH	The Birdsall Estate has over 50 Scheduled Monuments on its
grant aid?	land. In 2007 a Higher Level Stewardship agreement addressed
	the management of most of these sites but 16 remain on the
If yes, for what type of	Heritage at Risk Register.
work/project?	To address the remaining sites we are discussing with the Estate undertaking a wider estate management plan.
	A brief has been produced in conjunction with the Estate.
Original use	N/A - Archaeological sites on agricultural land
	ŭ ŭ
Last known use	N/A - Archaeological sites on agricultural land
Potential future uses	Agricultural land/Amenity land
Date that the site has been vacant	N/A
since	
If in use/part use, please state	
Which areas of the site are known	Monuments under cultivation
to be of concern?	Monuments suffering from arable clipping
Is the site for sale?	No
Lead contact at the local planning	Name: Emma Woodland
authority	Email address: emma.woodland@ryedale.gov.uk
	Local Authority: Ryedale District Council
	Name: Linda Smith
	Number: 01609 533578
	Email address: Linda.Smith@northyorks.gov.uk
	Local Authority: North Yorkshire County Council

### First Leeds White Cloth Hall, 98-101 (consec) Kirkgate, Leeds, West Yorkshire, Yorkshire and the Humber



Name of priority site	First Leeds White Cloth Hall, 98-101 (consec)
	Kirkgate, Leeds, West Yorkshire, Yorkshire and
	the Humber
Name of site(s) as published on the HAR Register	First Leeds White Cloth Hall,
Search for this site on the online Heritage at Risk	98-101 (consec) Kirkgate,
Register	Leeds
Link to NHLE summary	http://list.english-
	heritage.org.uk/resultsingle.aspx?uid=1375042
Does a development/planning brief exist for the site?	Yes for Kirkgate, not for the building itself
If yes, when was this produced	Circa 2010
Is the site eligible to receive EH grant aid?	Yes. English Heritage in discussions with owner
If yes, for what type of work/project?	and LCC re grant-aid for development funding and for initial conservation and stabilization works.
	<ul> <li>Project development</li> </ul>
	Repair
	Survey work
Original use	Sale of cloth
Last known use	Light industrial
Potential future uses	Part of retail development
Date that the site has been vacant since	One wing, 2005, rest 1990s
If in use/part use, please state	
Which areas of the site are known to be of	Whole site: derelict
concern?	
Is the site for sale?	No
Lead contact at the local planning authority	Name: Phil Ward
	Number:0113 247 8146
	Email address: phil.ward@leeds.gov.uk
	Local Authority: Leeds City Council

#### Haworth Conservation Area, Bradford, West Yorkshire, Yorkshire and the Humber





Name of priority site	Haworth Conservation Area, Bradford, West Yorkshire, Yorkshire and the Humber
Name of site(s) as published on the HAR Register	Haworth, Keighley
Search for this site on the online Heritage at Risk Register	
Link to NHLE summary	N/A
Does a development/planning brief exist for the site?	Conservation Area Appraisal
Is the site eligible to receive EH grant aid?	Yes
If yes, for what type of work/project?	S77 Project development and repair to prominent buildings in the CA; repairs to the Old School Room
Original use	Shops and residential
Last known use	Still in use: Shops and residential
Potential future uses	Shops     Residential     Amenity use
Date that the site has been vacant since  If in use/part use, please state	N/A
Which areas of the site are known to be of concern?	<ul><li>Shop fronts</li><li>Streetscape</li><li>Old School Room</li></ul>
Is the site for sale?	N/A
Lead contact at the local planning authority	Name: Jon Ackroyd
	Number: 01274 434551
	Email address: jon.ackroyd@bradford.gov.uk Local Authority: Bradford Metropolitan Borough Council

### Keld Heads lead smeltmill and mine complex, Wensley, Richmondshire, North Yorkshire, Yorkshire and the Humber



Name of priority site	Keld Heads lead smeltmill and mine complex,
I value of priority site	Wensley, Richmondshire, North Yorkshire,
Name of allertal an analysis to the D. C.	Yorkshire and the Humber
Name of site(s) as published on the HAR Register	Keld Heads lead smeltmill
Search for this site on the online Heritage at Risk	and mine complex,
Register	Preston-under-Scar, Wensley
Link to NHLE summary	http://list.english-
	heritage.org.uk/resultsingle.aspx?uid=1014763
Does a development/planning brief exist for the site?	Yes – Options Appraisal completed in 2011
Is the site eligible to receive EH grant aid?	Yes
If yes, for what type of work/project?	Development grant
	Repair of individual structures
	Conversion of the Engine House to
	residential use
	Consolidation of the Peat Store for
	potential new use
Original use	Lead Smelt Mine and Processing Plant
Last known use	As above
Potential future uses	Some of the remaining structures have the
Fotential future uses	potential to be converted to domestic
	accommodation
Date that the site has been vacant since	Late 19 <sup>th</sup> century.
If in use/part use, please state	Some of the site is used for light industry
Which areas of the site are known to be of	Engine House
concern?	Peat Store
	Flue system
	<ul> <li>Condenser Unit/wheel pit</li> </ul>
	Stable Block/mine office
	Mine Wheel pit
Is the site for sale?	No
Lead contact at the local planning authority	Name: Ann Smith
	Number: 01748 829100
	Email address:
	Local Authority: Richmondshire District Council
	Local Admonty. Monimondanine District Council

Kirklees Park Farm buildings (incl. Double aisled barn to north west of Kirklees Priory Gatehouse, Home Farm (Building No. 6), Kirklees Priory Gatehouse, L-shaped Aisled Barn, and the Malthouse) Brighouse, Calderdale, West Yorkshire, Yorkshire and the Humber











Name of priority site	Kirklees Park Farm buildings (incl. Double aisled barn to north west of Kirklees Priory Gatehouse, Home Farm (Building No. 6),Kirklees Priory Gatehouse, L-shaped Aisled Barn, and the Malthouse) Brighouse, Calderdale, West Yorkshire, Yorkshire and the Humber
Name of site(s) as published on the HAR Register and link to NHLE summary	Double aisled barn to north west of Kirklees Priory Gatehouse,
Search for these sites on the online Heritage at	Kirklees Park, Brighouse
Risk Register	http://list.english- heritage.org.uk/resultsingle.aspx?uid=1133848
	Home Farm Building No. 6, Kirklees Park, Brighouse http://list.english- heritage.org.uk/resultsingle.aspx?uid=1133805
	Kirklees Priory Gatehouse,
	Kirklees Park, Brighouse
	http://list.english-
	heritage.org.uk/resultsingle.aspx?uid=1133809
	L-shaped Aisled Barn, Kirklees Park, Brighouse <a href="http://list.english-">http://list.english-</a> heritage.org.uk/resultsingle.aspx?uid=1133808

	Malthouse,
	Kirklees Park, Brighouse
	http://list.english-
	heritage.org.uk/resultsingle.aspx?uid=1133809
Does a development/planning brief exist for	No
the site? Is the site eligible to receive EH grant aid?	Yes
is the site engible to receive En grant aid?	165
If yes, for what type of work/project?	Eligible for Historic Buildings Monuments and
, a y = 0, 101 man sype or more projects	Designed Landscapes grant for:
	Survey work
	Development/planning brief
	Repair
	· Kopan
Original use	Farm buildings
Last known use	Partially still used as farm buildings and residential
Potential future uses	To be discussed and agreed
Date that the site have been seen at since	Double the decision
Date that the site have been vacant since	Partially in use
If in use/part use, please state	
Which areas of the site are known to be of	4 of the 5 buildings are seriously deteriorating. Grant
concern?	has been offered (2012) for emergency repairs to the
	Gatehouse.
	Catoriouso.
Is the site for sale?	Yes
Contact details for the agent	Name: Mr T Scarfield
	Number: 01226 299221
	Email address: suc@wilbys not
	Email address: sue@wilbys.net
Lead contact at the local planning authority	Name: Lauren Clarkson
aunionity	
	Number: 01422 392268
	Email address: Lauren.clarkson@calderdale.gov.uk
	Local Authority: Calderdale Metropolitan Borough
	Council
	Oddion

### Leah's Yard, 20-22 Cambridge Street, Sheffield, South Yorkshire, Yorkshire and the Humber



Name of priority site	Leah's Yard, 20-22 Cambridge Street, Sheffield,
. ,	South Yorkshire, Yorkshire and the Humber
Name of site(s) as published on the HAR Register	Leah's Yard,
Search for this site on the online Heritage at Risk	20-22 Cambridge Street,
Register	Sheffield
Link to NHLE summary	http://list.english-
	heritage.org.uk/resultsingle.aspx?uid=1247012
Does a development/planning brief exist for the site?	Yes
If yes, when was this produced	2009
Is the site eligible to receive EH grant aid?	Yes
If yes, for what type of work/project?	Eligible for Historic Buildings Monuments and
	Designed Landscapes grant for repairs.
Original use	Cutlery works
Last known use	Cutlery works
Potential future uses	A3 Retail
	Bar/restaurant
	Residential
Date that the site has been vacant since	Circa 1990
If the constraint was related	
If in use/part use, please state Which areas of the site are known to be of	,
	• roof
concern?	brickwork
	internal floors
Is the site for sale?	No – Compulsory purchase
Lead contact at the local planning authority	Name: Ronald Rees
	Number: 0114 273 4268
	Email address: Ronald.rees@sheffield.gov.uk
	Local Authority: Sheffield City Council

# Grassington Moor (multi-period lead mines and processing works and 20th century barytes mill), Grassington, Yorkshire Dales National Park, Yorkshire and the Humber



Grassington Moor (multi-period lead mines and
processing works and 20th century
barytes mill), Grassington, Yorkshire
Dales National Park, Yorkshire and the
Humber
Multi-period lead mines and processing works
and 20th century barytes mill on Grassington
Moor, Grassington, Craven
meen, endeemigren, endren
Lead cupola, flue and chimney, Grassington,
Craven
http://list.english-
heritage.org.uk/resultsingle.aspx?uid=1018333
No. Management Plan currently being produced
with Yorkshire Dales National Park Authority.
Yes
Repair of key structures is being grant aided at
present with Yorkshire Dales National Park
Authority.
Lead mines and processing works, and barytes
mill
As above
Consolidated ruin
1960s.
Now a ruin
No
Nome of Delegat White
Name: Robert White
Number:01969 652300
Nullibel.01909 002300
Email address:
robert.white@yorkshiredales.org.uk
Tobert.Willia & yorkariii caalca.org.ak
Local Authority: Yorkshire Dales National Park
Authority

### Whortlon Castle (gatehouse and ruins of undercroft), Castle Bank, Whorlton, North York Moors National Park, Yorkshire and the Humber



B1	14/1 (1 0 (1 / (1 1 1 1 1 1 1 1 1 1
Name of priority site	Whortlon Castle (gatehouse and ruins of undercroft),
	Castle Bank, Whorlton, North York Moors
	National Park, Yorkshire and the Humber
Name of site(s) as published on the HAR	Ruins of Whorlton Castle Undercroft,
Register	Castle Bank, Whorlton,
Search for these sites on the online Heritage at	Hambleton
Risk Register	
	Whorlton Castle Gatehouse,
	Castle Bank, Whorlton,
	Hambleton
Link to NHLE summary	http://list.english-
	heritage.org.uk/resultsingle.aspx?uid=1189310
	Tiontagororgiantroodinamigroraopxirana 1100010
	http://list.english-
	heritage.org.uk/resultsingle.aspx?uid=1007641
Does a development/planning brief exist for	Yes – Conservation Plan for whole site completed May
the site?	2005, Options Appraisal for Gatehouse completed July
the site!	2011.
Is the site eligible to receive EH grant aid?	Yes. Development grant offered 11/12 to the Vivat
is the site eligible to receive En grant aid?	Trust
If you for what type of worldone lost?	Trust
If yes, for what type of work/project?	Danain
	Repair
Original use	Defended castle/manor house
Last known use	As above
Potential future uses	Gatehouse converted to holiday let.
	Rest of castle a consolidated ruin.
Date that the site has been vacant since	N/A
(month and year)	
If in use/part use, please state	
Which areas of the site are known to be of	Gatehouse
concern?	
Is the site for sale?	No
Lead contact at the local planning authority	Name: Edward Freedman
,	Number:01439 770657
	Email address: e.freedman@northyorkmoors-
	npa.gov.uk
	Local Authority: North York Moors National Park
	Authority
	Additionly

If you require an alternative accessible version of this document (for instance in audio, Braille or large print) please contact our Customer

Services Department: Telephone: 0870 333 1181

Fax: 01793 414926

Textphone: 0800 015 0516

E-mail: <u>customers@english-heritage.org.uk</u>