Heritage at **Risk**



East of England Register 2021

Contents

Key to the entriesVIEntries on the Register by local planning authorityVIIIBedford (UA)ICambridgeshire2Cambridge2East Cambridgeshire2Fenland4Huntingdonshire5South Cambridgeshire8Central Bedfordshire (UA)12Essex14Braintree14Brentwood15Chelmsford16Colchester17Epping Forest18Harlow20Maldon20Tendring21Uttlesford25Hertfordshire26Dacorum26East Hertfordshire27North Hertfordshire29St Albans31Stevenage31Three Rivers32Watford32Woelwyn Hatfield32Norfolk33Broadland38Great Yarmouth39	The Register	111
Key to the entriesVIEntries on the Register by local planning authorityVIIIBedford (UA)ICambridgeshire2Cambridge2East Cambridgeshire2Fenland4Huntingdonshire5South Cambridgeshire8Central Bedfordshire (UA)12Essex14Braintree14Brentwood15Chelmsford16Colchester17Epping Forest18Harlow20Maldon20Tendring21Uttlesford25Hertfordshire26Dacorum26East Hertfordshire27North Hertfordshire29St Albans31Stevenage31Three Rivers32Watford32Welwyn Hatfield32Luton (UA)32Norfolk33Broadland38Great Yarmouth39	Content and criteria	III
Entries on the Register by local planning authority Bedford (UA) I <i>Cambridgeshire</i> 2 Cambridge 2 East Cambridgeshire 2 Fenland 4 Huntingdonshire 5 South Cambridgeshire 8 Central Bedfordshire (UA) I2 <i>Essex</i> I4 Braintree 14 Brentwood 15 Chelmsford 16 Colchester 17 Epping Forest 18 Harlow 20 Maldon 20 Tendring 21 Uttlesford 25 <i>Hertfordshire</i> 26 Broxbourne 26 Dacorum 26 East Hertfordshire 27 North Hertfordshire 29 St Albans 31 Stevenage 31 Three Rivers 32 Watford 32 Welwyn Hatfield 32 Luton (UA) 32 <i>Norfolk</i> 33 Broadland 38 Great Yarmouth 39	Key statistics	V
Entries on the Register by local planning authority Bedford (UA) I <i>Cambridgeshire</i> 2 Cambridge 2 East Cambridgeshire 2 Fenland 4 Huntingdonshire 5 South Cambridgeshire 8 Central Bedfordshire (UA) I2 <i>Essex</i> I4 Braintree 14 Brentwood 15 Chelmsford 16 Colchester 17 Epping Forest 18 Harlow 20 Maldon 20 Tendring 21 Uttlesford 25 <i>Hertfordshire</i> 26 Broxbourne 26 Dacorum 26 East Hertfordshire 27 North Hertfordshire 29 St Albans 31 Stevenage 31 Three Rivers 32 Watford 32 Welwyn Hatfield 32 Luton (UA) 32 <i>Norfolk</i> 33 Broadland 38 Great Yarmouth 39	Key to the entries	VI
Cambridgeshire2Cambridge2East Cambridgeshire2Fenland4Huntingdonshire5South Cambridgeshire8Central Bedfordshire (UA)12Essex14Braintree14Brentwood15Chelmsford16Colchester17Epping Forest18Harlow20Maldon20Tendring21Uttlesford25Hertfordshire26Broxbourne26Dacorum26East Hertfordshire27North Hertfordshire29St Albans31Stevenage31Three Rivers32Watford32Welwyn Hatfield32Luton (UA)32Norfolk33Brockland33Broadland38Great Yarmouth39		VIII
Cambridge 2 East Cambridgeshire 2 Fenland 4 Huntingdonshire 5 South Cambridgeshire 8 Central Bedfordshire (UA) 12 <i>Essex</i> 14 Braintree 14 Brentwood 15 Chelmsford 16 Colchester 17 Epping Forest 18 Harlow 20 Maldon 20 Tendring 21 Uttlesford 25 <i>Hertfordshire</i> 26 Broxbourne 26 Dacorum 26 East Hertfordshire 27 North Hertfordshire 29 St Albans 31 Stevenage 31 Three Rivers 32 Watford 32 Watford 32 Norfolk 33 Brockland 33 Broadland 38 Great Yarmouth 39	Bedford (UA)	I
Cambridge 2 East Cambridgeshire 2 Fenland 4 Huntingdonshire 5 South Cambridgeshire 8 Central Bedfordshire (UA) 12 <i>Essex</i> 14 Braintree 14 Brentwood 15 Chelmsford 16 Colchester 17 Epping Forest 18 Harlow 20 Maldon 20 Tendring 21 Uttlesford 25 <i>Hertfordshire</i> 26 Broxbourne 26 Dacorum 26 East Hertfordshire 27 North Hertfordshire 29 St Albans 31 Stevenage 31 Three Rivers 32 Watford 32 Watford 32 Norfolk 33 Brockland 33 Broadland 38 Great Yarmouth 39	Cambridgeshire	2
Fenland4Huntingdonshire5South Cambridgeshire8Central Bedfordshire (UA)12Essex14Braintree14Brentwood15Chelmsford16Colchester17Epping Forest18Harlow20Maldon20Tendring21Uttlesford25Hertfordshire26Broxbourne26Dacorum26East Hertfordshire27North Hertfordshire29St Albans31Stevenage31Three Rivers32Watford32Watford32Norfolk33Brockland33Broadland38Great Yarmouth39		2
Huntingdonshire5 South Cambridgeshire8Central Bedfordshire (UA)12Essex14Braintree14Brentwood15Chelmsford16Colchester17Epping Forest18Harlow20Maldon20Tendring21Uttlesford25Hertfordshire26Broxbourne26Dacorum26East Hertfordshire27North Hertfordshire29St Albans31Stevenage31Three Rivers32Watford32Watford32Norfolk33Brockland33Broadland38Great Yarmouth39	East Cambridgeshire	2
South Cambridgeshire8Central Bedfordshire (UA)12Essex14Braintree14Brentwood15Chelmsford16Colchester17Epping Forest18Harlow20Maldon20Tendring21Uttlesford25Hertfordshire26Broxbourne26Dacorum26East Hertfordshire27North Hertfordshire29St Albans31Stevenage31Three Rivers32Watford32Welwyn Hatfield32Luton (UA)32Norfolk33Broadland38Great Yarmouth39		
Central Bedfordshire (UA)12Essex14Braintree14Brentwood15Chelmsford16Colchester17Epping Forest18Harlow20Maldon20Tendring21Uttlesford25Hertfordshire26Broxbourne26Dacorum26East Hertfordshire27North Hertfordshire29St Albans31Stevenage31Three Rivers32Watford32Welwyn Hatfield32Norfolk33Broadland38Great Yarmouth39	8	
Essex 4 Braintree 4 Brentwood 5 Chelmsford 6 Colchester 7 Epping Forest 8 Harlow 20 Maldon 20 Tendring 21 Uttlesford 25 <i>Hertfordshire</i> 26 Broxbourne 26 Dacorum 26 East Hertfordshire 27 North Hertfordshire 29 St Albans 31 Stevenage 31 Three Rivers 32 Watford 32 Welwyn Hatfield 32 Luton (UA) 32 <i>Norfolk</i> 33 Broadland 33 Broadland 38 Great Yarmouth 39	-	
Braintree14Brentwood15Chelmsford16Colchester17Epping Forest18Harlow20Maldon20Tendring21Uttlesford25Hertfordshire26Broxbourne26Dacorum26East Hertfordshire27North Hertfordshire29St Albans31Stevenage31Three Rivers32Watford32Welwyn Hatfield32Luton (UA)32Norfolk33Broadland38Great Yarmouth39	Central Bedfordshire (UA)	12
Brentwood 15 Chelmsford 16 Colchester 17 Epping Forest 18 Harlow 20 Maldon 20 Tendring 21 Uttlesford 25 <i>Hertfordshire</i> 26 Broxbourne 26 East Hertfordshire 27 North Hertfordshire 29 St Albans 31 Stevenage 31 Three Rivers 32 Watford 32 Watford 32 Welwyn Hatfield 32 Luton (UA) 32 <i>Norfolk</i> 33 Broadland 33 Great Yarmouth 39	Essex	14
Chelmsford16Colchester17Epping Forest18Harlow20Maldon20Tendring21Uttlesford25Hertfordshire26Broxbourne26Dacorum26East Hertfordshire27North Hertfordshire29St Albans31Stevenage31Three Rivers32Watford32Watford32Watford32Norfolk33Broadland38Great Yarmouth39	Braintree	14
Colchester17Epping Forest18Harlow20Maldon20Tendring21Uttlesford25Hertfordshire26Broxbourne26Dacorum26East Hertfordshire27North Hertfordshire29St Albans31Stevenage31Three Rivers32Watford32Welwyn Hatfield32Norfolk33Broadland38Great Yarmouth39	Brentwood	15
Epping Forest18Harlow20Maldon20Tendring21Uttlesford25Hertfordshire26Broxbourne26Dacorum26East Hertfordshire27North Hertfordshire29St Albans31Stevenage31Three Rivers32Watford32Welwyn Hatfield32Luton (UA)32Norfolk33Breckland33Great Yarmouth39	Chelmsford	16
Harlow 20 Maldon 20 Tendring 21 Uttlesford 25 <i>Hertfordshire</i> 26 Broxbourne 26 Dacorum 26 East Hertfordshire 27 North Hertfordshire 29 St Albans 31 Stevenage 31 Three Rivers 32 Watford 32 Welwyn Hatfield 32 Luton (UA) 32 <i>Norfolk</i> 33 Breckland 33 Broadland 38 Great Yarmouth 39		
Maldon20Tendring21Uttlesford25Hertfordshire26Broxbourne26Dacorum26East Hertfordshire27North Hertfordshire29St Albans31Stevenage31Three Rivers32Watford32Welwyn Hatfield32Luton (UA)32Norfolk33Breckland33Great Yarmouth39		
Tendring21Uttlesford25Hertfordshire26Broxbourne26Dacorum26East Hertfordshire27North Hertfordshire29St Albans31Stevenage31Three Rivers32Watford32Welwyn Hatfield32Luton (UA)32Norfolk33Breckland33Great Yarmouth39		
Uttlesford25Hertfordshire26Broxbourne26Dacorum26East Hertfordshire27North Hertfordshire29St Albans31Stevenage31Three Rivers32Watford32Welwyn Hatfield32Luton (UA)32Norfolk33Breckland33Great Yarmouth39		
Hertfordshire26Broxbourne26Dacorum26East Hertfordshire27North Hertfordshire29St Albans31Stevenage31Three Rivers32Watford32Welwyn Hatfield32Luton (UA)32Norfolk33Breckland33Broadland38Great Yarmouth39		
Broxbourne26Dacorum26East Hertfordshire27North Hertfordshire29St Albans31Stevenage31Three Rivers32Watford32Welwyn Hatfield32Luton (UA)32Norfolk33Breckland33Broadland38Great Yarmouth39		
Dacorum26East Hertfordshire27North Hertfordshire29St Albans31Stevenage31Three Rivers32Watford32Welwyn Hatfield32Luton (UA)32Norfolk33Breckland33Broadland38Great Yarmouth39		
East Hertfordshire27North Hertfordshire29St Albans31Stevenage31Three Rivers32Watford32Welwyn Hatfield32Luton (UA)32Norfolk33Breckland33Broadland38Great Yarmouth39	_	
North Hertfordshire29St Albans31Stevenage31Three Rivers32Watford32Welwyn Hatfield32Luton (UA)32Norfolk33Breckland33Broadland38Great Yarmouth39		
St Albans31Stevenage31Three Rivers32Watford32Welwyn Hatfield32Luton (UA)32Norfolk33Breckland33Broadland38Great Yarmouth39		
Three Rivers32Watford32Welwyn Hatfield32Luton (UA)32Norfolk33Breckland33Broadland38Great Yarmouth39		
Watford32Welwyn Hatfield32Luton (UA)32Norfolk33Breckland33Broadland38Great Yarmouth39	Stevenage	31
Welwyn Hatfield32Luton (UA)32Norfolk33Breckland33Broadland38Great Yarmouth39	Three Rivers	32
Luton (UA) 32 Norfolk 33 Breckland 33 Broadland 38 Great Yarmouth 39		
Norfolk 33 Breckland 33 Broadland 38 Great Yarmouth 39	Welwyn Hatfield	32
Breckland 33 Broadland 38 Great Yarmouth 39	Luton (UA)	32
Broadland 38 Great Yarmouth 39	Norfolk	33
Great Yarmouth 39	Breckland	33
8 /	King's Lynn and West Norfolk	41
Norfolk Broads (NP) 46 North Norfolk 46		
North Norfolk 46 Norwich 50		
South Norfolk 52		
Peterborough, City of (UA) 55		

Southend-on-Sea (UA)			
Suffolk	60		
Babergh	60		
West Suffolk	60		
Mid Suffolk	63		
East Suffolk	67		
Thurrock (UA)	72		

THE REGISTER

The Heritage at Risk Register includes historic buildings and sites at risk of being lost through neglect, decay or deterioration.

It includes all types of designated heritage assets, including Conservation Areas, which are designated and assessed by Local Planning Authorities.

The aim of the Register is to focus attention on those places in greatest need. Historic England, in partnership with others, is able to help tackle heritage at risk. We work with owners, friends groups, developers and other stakeholders to find imaginative solutions for historic places and sites at risk across England.

More information about our role, the advice and funding available, and useful <u>publications</u> and <u>guidance</u> is available on our <u>website</u>.

Criteria for inclusion on the Register

RISK ASSESSMENTS

Heritage assets included on the Register are assessed according to the nature of the site. The risk assessment methodologies outlined below are based on factors which can threaten the different types of heritage assets and lead to them becoming at risk.

BUILDINGS AND STRUCTURES

To be considered for inclusion on the Register, buildings or structures must be:

- listed on the National Heritage List for England; and
- in secular (non-worship) use. And either:
- a grade I or II* listed building, or
- a grade II listed building in London, or
- a structural scheduled monument with upstanding remains.

Buildings or structures are assessed on the basis of condition and, where applicable, occupancy (or use) reflecting the fact that a building which is occupied is generally less vulnerable than one that is not.

Occupancy (or use) is assessed as 'vacant', 'partoccupied', 'occupied', 'not applicable', or occasionally, 'unknown'. Many structures fall into the 'not applicable' category, for example: ruins, walls, gates, headstones or boundary stones.

Condition is assessed as 'very bad', 'poor', 'fair' or 'good'. The condition of buildings or structures on the Register is typically very bad or poor, but can be fair or, very occasionally, good. This reflects the fact that some buildings or structures are vulnerable because they are empty, underused or face redundancy without a new use to secure their future. Assessing vulnerability in the case of buildings in fair condition necessarily involves judgement and discretion. A few buildings remain on the Register in good condition, having been repaired or mothballed, but still awaiting a new use or occupancy.

Buildings or structures are removed from the Register when they are fully repaired/consolidated, and their future secured either through occupation and use, or through the adoption of appropriate management.

PLACES OF WORSHIP

To be considered for inclusion on the Register, places of worship must be listed grade I, grade II* or grade II on the National Heritage List for England, and be used as a public place of worship at least six times a year.

Places of worship are assessed on the basis of condition only. If a place of worship is in very bad or poor condition, it is added to the Register. This includes places of worship which are generally in fair or good condition but have major problems with one key element, like the tower.

Once on the Register, places of worship can move through the condition categories (e.g. from very bad to poor, to fair, even good) as repairs are implemented and the condition improves, until they are fully repaired and can be removed from the Register. This means that there are some places of worship in good condition on the Register but with outstanding issues still to be resolved at the time when they were assessed.

ARCHAEOLOGY

To be considered for inclusion on the Register, archaeological sites must be listed as scheduled monuments and included on the National Heritage List for England.

Archaeology assessments cover scheduled earthworks and buried archaeology.

The risk assessment is based on their condition and vulnerability, the trend in their condition, and their likely future vulnerability. A site's condition is expressed in terms of the scale and severity of adverse effects on it, ranging from 'extensive significant problems' to 'minor localised problems'.

Archaeological entries are removed from the Register once sufficient progress has been made to address the identified issues, and a significant reduction in the level of risk has been demonstrated.

PARKS AND GARDENS

To be considered for inclusion on the Register, parks and gardens must be listed as grade I, grade II* or grade II and included on the National Heritage List for England. Parks and gardens are assessed in terms of condition and vulnerability. Steps being taken by owners to address problems are also taken into consideration.

Parks and gardens assessed as being at risk are typically affected by development and neglect. They have frequently been altered by development or are faced with major change. The original function of these landscapes has often changed and divided ownership leads to the loss of their cohesive historic design.

Park and garden entries are removed from the Register once steps have been taken to address issues and positive progress is being made.

BATTLEFIELDS

To be considered for inclusion on the Register, battlefields must be listed and included on the National Heritage List for England. Battlefields deemed to be at risk of loss of cultural significance are included on the Register.

The principal risks and threats are:

- development pressure e.g. encroachment of buildings;
- pressures of particular use within the site e.g. arable cultivation;
- damage e.g. unregulated metal detecting.

Battlefields are removed from the Register either when damaging activities cease/are managed, or when threats recede due to effective planning.

WRECK SITES

To be considered for inclusion on the Register, wrecks must be listed and included on the National Heritage List for England. Wreck sites are assessed based on their current condition, vulnerability and the way they are being managed.

Wrecks are vulnerable to both environmental and human impacts. Risks that contribute to inclusion on the Register range from unauthorised access to erosion and fishing damage. The monitoring process ensures that the significance of the site is identified and maintained. In spite of the inherent difficulties in caring for this type of site, careful management must be maintained.

Wrecks are removed from the Register once an appropriate management and monitoring regime is operational.

CONSERVATION AREAS

Once a year Historic England asks every local authority in England to consider the state of its conservation areas and fill in (and update as appropriate) risk assessment questionnaires for those that cause concern, or are believed to no longer be at risk.

Conservation areas that are deteriorating, or are in very bad or poor condition and not expected to change significantly in the next three years, are defined as being at risk.

The approach taken to assess conservation areas at risk has been refined since the first survey in 2008/2009. An overall category for condition, vulnerability and trend is included for each conservation area on the Heritage at Risk Register. Conservation areas identified as at risk in 2009, but not reassessed since using the revised methodology, are included on the Register but with limited information.

Conservation areas are removed from the Register once plans have been put in place to address the issues that led to the conservation area being at risk, and once positive progress is being made.

THE EFFECT OF COVID-19 ON THE COLLECTION AND COLLATION OF THE STATISTICS USED FOR THE 2021 REGISTERS

As with last year, the collection of this year's data has been affected by Covid-19. Depending on the region, site visits were either not possible or very limited for both our staff and our local authority colleagues throughout the year. Although the usual level of on-site checking of entries on, additions to and removals from the Register was not possible for a second year, deskbased assessments and updates were carried out.

Key Heritage at Risk Statistics for the East of England 2021

BUILDINGS AND STRUCTURES

- Of the 22,514 grade I and II* listed buildings (excluding places of worship) in England, 772 (3.4%) are on the Register. Of the 3,430 listed secular buildings in the East of England 77 (2.2%) are on the Register.
- In addition to this, of the 1,762 scheduled monuments in the East of England, 36 (2.0%) are on the Register assessed as structural scheduled monuments (ie using the buildings or structures methodology).
- 5 building or structure entries (including structural scheduled monuments) have been removed from the previous East of England Register (2020) for positive reasons and 10 have been added.

PLACES OF WORSHIP

- Of the 14,785 listed places of worship in England, 923 (6.2%) are on the Register. Of the 2,338 listed places of worship in the East of England 123 (5.3%), are on the Register.
- 5 places of worship entries have been removed from previous East of England Register (2020) for positive reasons and 12 have been added.

ARCHAEOLOGY

- Of the 19,923 scheduled monuments in England, 2,001 (10.0%) are on the Register assessed as archaeology. Of the 1,762 scheduled monuments in the East of England, 112 (6.4%) are on the Register assessed as archaeological.
- 4 archaeology entries have been removed from the previous East of England Register (2020) for positive reasons, and 2 have been added.

PARKS AND GARDENS

 Of the 1,696 registered parks and gardens in England 104 (6.1%) are on the Register. Of the 223 registered parks and gardens in the East of England, 10 (4.5%) are on the Register. No park and garden entries have been removed for positive reasons and 2 have been added to the previous East of England Register (2020).

BATTLEFIELDS

• Of the 47 registered battlefields in England, 3 (6.4%) are on the Register. The one registered battlefield in the East of England is not on the Register.

WRECK SITES

 Of the 54 protected wreck sites around England's coast, 4 (7.4%) are on the Register. Of the 4 on the Register, one is in the Thames Estuary.

CONSERVATION AREAS

- There are 491 conservation areas on the Register. Of these, 49 are in the East of England.
- No conservation areas have been removed for positive reasons or added to the previous East of England Register (2020)

HISTORIC ENGLAND FUNDING

- £1.56 million in grant was spent on 30 entries (including conservation areas) on the East of England Register during 2020/21.
- In addition, £0.50 million of Covid-19 pandemic recovery funding was spent on one entry.

Risk assessments of heritage assets are based on the nature of the site. Buildings and structures include structural scheduled monuments and listed buildings (excluding listed places of worship); archaeology assessments include earthworks and buried archaeology. Please note that some sites may have more than one entry under different risk assessment methodologies, for example if a site has more than one listing for its different elements or if it consists of both buried and structural remains.

2020 HAR data as at 12am 12 June 2020 2021 HAR data as at 12 am 19 July 2021

Key to the entries

The Register includes the following risk assessment types:

- Building or structure (grade I and II* listed buildings, grade II listed buildings in London and structural scheduled monuments)
- Place of worship
 - (grade I, II* and II listed buildings)
- Archaeology
 - (scheduled monuments earthworks and buried archaeology)
- Park and garden
 (Registered parks and gardens)
- Battlefield
 - (Registered battlefields)
- Wreck site
 - (Protected wreck sites)
- Conservation area
 - (Conservation areas)

Details are given here for all risk assessment types even if entries are not present in the Regional Register.

ORDER

Entries are grouped and ordered alphabetically, first by County (dark grey bands) or Unitary Authority (light grey bands), and then by Local Planning Authority (National Park/Unitary Authority/District or Borough).

A blank band denotes the end of a county and the beginning of a unitary authority.

Sites that straddle more than one local planning authority are included under the lead authority.

Within each planning authority, entries are grouped by risk assessment type in the following order:

- Buildings or structures
- Places of worship
- Archaeology
- Parks and gardens
- Battlefields
- Wreck sites
- Conservation areas

Within each risk assessment type, entries are ordered alphabetically by parish, locality and street/site name (except for conservation areas and protected wreck sites which are ordered by site name only).

LISTING

The principal listing type is noted for each entry and includes:

- Listed Building (LB) grade I or II*
- Listed Place of Worship grade I, II* or II
- Scheduled Monument (SM)
- Registered Park and Garden (RPG) grade I, II* or II
- Registered Battlefield (RB)
- Protected Wreck Site (PWS)
- Conservation Area (CA)

Other listing types that apply to a given site, including location within a World Heritage Site (WHS), are also noted.

If an entry is a dual list entry (both listed and scheduled), 'and' rather than a comma is used (eg 'Scheduled Monument and Listed Building grade I'). If a scheduled monument entry is a dual list entry with a number of listed buildings, each is separated by a semicolon.

The National Heritage List Entry Number is included for all entries (except conservation areas). If a site has dual list entries, all relevant List Entry Numbers are noted.

CONDITION

For buildings (including places of worship), condition is graded as: 'very bad', 'poor', 'fair' and 'good'.

For sites that cover areas (scheduled monuments – archaeology assessments, parks and gardens, battlefields and wreck sites) one overall condition category is recorded. The category may relate only to the part of the site or monument that is at risk and not the whole site:

- extensive significant problems
- generally unsatisfactory with major localised problems
- generally satisfactory but with significant localised problems
- generally satisfactory but with minor localised problems
- optimal
- unknown (noted for a number of scheduled monuments that are below-ground and where their condition cannot be established)

For conservation areas, condition is categorised as: 'very bad', 'poor', 'fair' and 'optimal'.

If a site has suffered from heritage crime it is noted in the summary. Heritage crime is defined as any offence which harms the heritage asset or its setting and includes arson, graffiti, lead theft and vandalism.

OCCUPANCY/USE

For buildings (excluding places of worship) that can be occupied or have a use, the main vulnerability is vacancy or under-use. Occupancy (or use) is noted as follows:

- vacant
- part occupied
- occupied
- unknown
- not applicable

VULNERABILITY

Principal vulnerability is noted for archaeology assessments and may relate only to the part of the site that is at risk, and include:

- animal burrowing
- arable ploughing
- coastal erosion
- collapse
- deterioration in need of management
- scrub/tree growth
- visitor erosion

For parks and gardens, battlefields, wreck sites and conservation areas, vulnerability is noted as high, medium or low.

PRIORITY CATEGORY

Priority for action is assessed on a scale of A to F, where 'A' is the highest priority for a site which is deteriorating rapidly with no solution to secure its future, and 'F' is the lowest priority.

For buildings and structures and places of worship the following priority categories are used as an indication of trend and as a means of prioritising action:

- A Immediate risk of further rapid deterioration or loss of fabric; no solution agreed
- B Immediate risk of further rapid deterioration or loss of fabric; solution agreed but not yet implemented
- C Slow decay; no solution agreed
- D Slow decay; solution agreed but not yet implemented
- E Under repair or in fair to good repair, but no user identified; or under threat of vacancy with no obvious new user (applicable only to buildings capable of beneficial use)
- F Repair scheme in progress and (where applicable) end use or user identified; or functionally redundant buildings with new use agreed but not yet implemented

For battlefields and wreck sites the following priority categories are used as a means of prioritising action:

- A No action/strategy identified or agreed (where trend is declining or unknown)
- B Action/strategy agreed but not yet implemented (where trend is declining or unknown)
- C No action/strategy identified or agreed (where trend is stable or improving)
- D Action/strategy agreed but not yet implemented (where trend is stable or improving)
- E Monitoring as appropriate (any trend)
- F Action implemented/strategy underway/scheme in progress (any trend)

Previous year priority categories are given in brackets, otherwise 'New entry' is noted.

'New entry – re-assessed' indicates an existing site on the Register that has been re-assessed using a different risk assessment methodology and is included on this year's Register under the new assessment type.

TREND

Trend for archaeology entries, parks and gardens, battlefields and wreck sites may relate only to the part of the site that is at risk and is categorised as:

- declining
- stable
- improving
- unknown

For conservation areas trend is categorised as:

- deteriorating
- deteriorating significantly
- no significant change
- improving
- improving significantly
- unknown

OWNERSHIP

A principal ownership category is given for each entry, and if sites are in divided ownership, a 'multiple' ownership category is noted.

CONTACT

This is the member of the Historic England local team who acts as a first point of contact for the case, and to whom enquiries should be addressed.

For conservation areas, the contact is the conservation/planning officer at the relevant local planning authority (indicated by 'LPA').

We are not in any sense agents for the owners of the sites included, but we will endeavour to put people in touch with them where appropriate.

- CA Conservation Area
- HE Historic England
- HLF Heritage Lottery Fund
- LB Listed Building
- LPA Local Planning Authority
- NP National Park
- PWS Protected Wreck Site
- RB Registered Battlefield
- RPG Registered Park and Garden
- SM Scheduled Monument
- UA Unitary Authority
- WHS World Heritage Site

Entries on the Register by local planning authority

	Building and structure entries	Place of worship entries	Archaeology entries	Park and garden entries	Battlefield entries	Wreck site entries	Conservation area entries
BEDFORD (UA)		1	1	1			
Bedford (UA)	0	3	5	0	0	0	1
CAMBRIDGESHIRE				1			
Cambridge	I	I	0	0	0	0	0
East Cambridgeshire	0	I	7	0	0	0	I
Fenland	I	2	5	0	0	0	5
Huntingdonshire	2	8	3	0	0	0	0
South Cambridgeshire		6	3	0	0	0	5
CENTRAL BEDFORDSHIRE (UA)			1			
Central Bedfordshire (UA)	I	8	4		0	0	0
ESSEX		1	1	1			
Braintree	I	I	I	0	0	0	2
Brentwood	2	I	0	<u> </u>	0	0	0
Chelmsford	0	2	0	I	0	0	I
Colchester	3	I	3	0	0	0	1
Epping Forest	4	I	2	0	0	0	4
Harlow	0	0		0	0	0	0
Maldon	4	0	2	0	0	0	1
Rochford	0	0	0	0	0	0	0
Tendring	9	2	4	0	0	0	5
Uttlesford	3	2	2	I	0	0	0
HERTFORDSHIRE							
Broxbourne	0	0	0	0	0	0	2
Dacorum	I	I	0	0	0	0	0
East Hertfordshire	3	I	3	I	0	0	0
East Hertfordshire / Epping Forest [†]	0	0	0	I	0	0	0
North Hertfordshire	5	4	4	0	0	0	0
St Albans	I	0	0	0	0	0	0
Stevenage	0	0	0	0	0	0	3
Three Rivers	I	0	0	0	0	0	0
Watford	I	0	0	0	0	0	0
Welwyn Hatfield	I	0	0	0	0	0	0
LUTON (UA)			1				
Luton (UA)	0	0	0	0	0	0	2
NORFOLK		1		1			
Breckland	9	2	4	0	0	0	2
Broadland	2		1	0		0	0
Great Yarmouth	3		0	0	0	0	3
King's Lynn and West Norfolk	5		3	0	0	0	I
Norfolk Broads (NP)	I	0	0	0	0	0	1
North Norfolk	6		3		0	0	2
Norwich	9			0	0	0	1
South Norfolk	2		5	0		0	0
PETERBOROUGH, CITY OF							
Peterborough, City of (UA)	4	7	16	0	0	0	0
LINCOLNSHIRE		· · · ·					
Peterborough, City of (UA) / South Kesteven ¹	0	0	I	0	0	0	0
SOUTHEND-ON-SEA (UA)							
Southend-on-Sea (UA)		0	0	0	0	0	
		Ŭ	0				
SUFFOLK							
SUFFOLK Babergh		1	3	0	0	0	0
SUFFOLK Babergh West Suffolk		3	3		0	0	0

Building and structure entries	Place of worship entries	Archaeology entries	Park and garden entries	Battlefield entries	Wreck site entries	Conservation area entries
10	8	I	I	0	0	0
10	8	7		0	0	I
2	0	1	1	0	0	1
113	123	112	10	0	0	49
	structure entries 10 10 2	structure worship entries 10 8 10 8 10 8 2 0	structure entries worship entries entries 10 8 1 10 8 7 2 0 1	structure entriesworship entriesentriesgarden entries1081110871108712011	structure entriesworship entriesentriesgarden entriesentries10811010871020110	structure entriesworship entriesentriesgarden entriesentriesentries10811001087100201100

[†] Sites that cross local planning authority boundaries

BEDFORD (UA)					
	SITE NAME: Church of St Martin, Clapham Road, Bedford		Church, 1888-9 by JA Chatwin of Birmingham, in Gothic style. A large urban church of yellow brick with red brick		
	DESIGNATION:	Listed Place of Worship grade II, CA	arcades; shallow	ppings to gable. Four bay nave and transepts; Lady Chapel; polygonal apse ry. North vestry and ancillary rooms;	
	CONDITION:	Poor	church hall to sou	uth. Crack stitch repairs for the North	
	PRIORITY CATEGORY:	B (A)	February 2021. R	hancel and Lady Chapel completed in lepairs to the vestry to be reviewed in the	
	OWNER TYPE:	Religious organisation	quinquennial insp	ection in June following tree removal.	
	LIST ENTRY NUMBER:	1390539	Contact: Trudi H	lughes 01223 582739	
D Historic England					
	SITE NAME:	Church Road, Keysoe, aisl		of church dates from C12 with the north orch added in C14. North chapel, tower cone is falling from the tower; possible	
	DESIGNATION:	Listed Place of Worship grade I	structural instabil tower and spire i	ity. Lengthy inspection and 'first aid' on n 2018 led to a substantial amount of	
	CONDITION:	Poor	loose render and	a dangerous gargoyle head was removed apet. Investigations - one part funded by	
	PRIORITY CATEGORY:	B (A)	the National Chu	irches Trust - and limited works carried	
	OWNER TYPE:	Religious organisation	out. Urgent Wor south chancel wa	ks required to the tower parapet and II.	
	LIST ENTRY NUMBER:	4778	Contact: Trudi H	lughes 01223 582739	
) Historic England					
	SITE NAME:	Parish Church of St Denys, Church Road, Church End, Colmworth	Parish church early CI5. Chancel of cobblestone but coursed freestone everywhere else. Chancel, north v nave, south porch and west tower with broach spire		
	DESIGNATION:	Listed Place of Worship grade I		rrounding countryside. Nave roof d comprehensively in spite of repeated	
A MAR	CONDITION:	Very bad	patching. Tarpaul	lins temporarily preventing leaks. Roof eplacement to protect late medieval	
	PRIORITY CATEGORY:	A (B)	carvings which ar	e part of mediaeval support structure.	
	OWNER TYPE:	Religious organisation		and loose especially on north and east aybe elsewhere. Vestry roof leaks. Parish	
	LIST ENTRY NUMBER:	1114867	reviewing funding		
∋ Historic England			Contact: Trudi H	lughes 01223 582739	
SITE NAME:	Manor Farm Iron	Age univallate hillfort and medieva	I moated enclosur	e, Bolnhurst and Keysoe	
DESIGNATION:	Scheduled Monur	ment, LB grade II	LIST ENTRY NUMBER:	1012066	
CONDITION:	Extensive significa	ant problems	TREND:	Declining	
PRINCIPAL VULNERABILITY:	Arable ploughing		NEW ENTRY?:	No	
OWNER TYPE:	Private		CONTACT:	David Kenny 01223 582760	
SITE NAME:	Settlement site n	orth of Chapel End Farm, Cardingt	on		
DESIGNATION:	Scheduled Monur		LIST ENTRY NUMBER:	1005390	
CONDITION:	Extensive significa		TREND:	Declining	
PRINCIPAL VULNERABILITY:	Arable ploughing		NEW ENTRY?:	No	
	1 0 8				
OWNER TYPE:	Private		CONTACT:	David Kenny 01223 582760	

SHELV TE.	Tail's wood hermitage and moated site., Fillton En	lest	
DESIGNATION:	Scheduled Monument	LIST ENTRY NUMBER:	1012057
CONDITION:	Generally unsatisfactory with major localised problems	TREND:	Declining
PRINCIPAL VULNERABILITY:	Scrub/tree growth	NEW ENTRY ?:	No
OWNER TYPE:	Private	CONTACT:	Will Fletcher 01223 582710

PRIORITY CATEGORIES

Immediate risk of further rapid deterioration or loss of fabric; no А

- B Immediate risk of further rapid deterioration or loss of fabric; solution agreed.
 C Slow decay; no solution agreed.

 D Slow decay; solution agreed but F not yet implemented.
 E Under repair or in fair to good repair, but no user identified; or under threat of vacancy with no obvious new user (applicable only to buildings capable of beneficial use) use).

Repair scheme in progress and (where applicable) end use or user identified; or functionally redundant buildings with new use agreed but not yet implemented.

NOTE Last year's priority category is shown in brackets (otherwise, New Entry is noted).

- Conservation Area Listed Building Local Planning Authority National Park Registered Park and Garden Scheduled Monument
- CA Conservation Area LB Listed Building LPA Local Planning Authon NP National Park RPG Registered Park and 0 SM Scheduled Monumen UA Unitary Authority WHS World Heritage Site

HERITAGE AT RISK 2021 / EAST OF ENGLAND / BEDFORD (UA) / CAMBRIDGE / EAST CAMBRIDGESHIRE

SITE NAME:	Bury Hill Camp: a motte and bailey castle with three fishponds, Thurleigh				
DESIGNATION:	Scheduled Monument, LB grade II, part in CA	LIST ENTRY NUMBER:	1009155		
CONDITION:	Extensive significant problems	TREND:	Declining		
PRINCIPAL VULNERABILITY:	Arable ploughing	NEW ENTRY?:	No		
OWNER TYPE:	Private	David Kenny 01223 582760			
SITE NAME:	Palaceyard Wood medieval moated enclosure and earthworks, Great Barford / "Wyboston	associated enclosu	res, woodland bank and cultivation		
DESIGNATION:	Scheduled Monument	LIST ENTRY NUMBER:	1010948		
CONDITION:	Generally satisfactory but with significant localised problems	TREND:	Stable		
PRINCIPAL VULNERABILITY:	Scrub/tree growth	NEW ENTRY?:	No		
OWNER TYPE:	Private	CONTACT:	David Kenny 01223 582760		
SITE NAME:	Bedford				
DESIGNATION:	Conservation Area, 104 LBs, 2 RPGs, 4 SMs	NEW ENTRY?:	No		
CONDITION:	Poor	TREND:	Deteriorating		
VULNERABILITY:	High	CONTACT:	Jack Watkins (LPA) 01234 718563		

CAMBRIDGESHIRE

CAMBRIDGE

	SITE NAME:	Old Cheddar's Lane pumping station	The pumping station was built in 1894 to house two Hathorn Davey steam engines and pumps to pump the
	DESIGNATION:	Scheduled Monument, 2 CAs	town's sewage to the treatment works two miles away. Household rubbish was burned as boiler fuel to raise the
	CONDITION:	Fair	steam to drive the engines. The site ran under steam, gas and electricity before closing in 1968. It is now the
	OCCUPANCY:	Occupied/in use	Cambridge Museum of Technology, In 2016 the National
	PRIORITY CATEGORY:	C (C)	Lottery Heritage Fund awarded a grant towards the further development of the Museum. Historic England grant aided
	OWNER TYPE:	Charity (heritage)	the first stage of internal repairs and funded a report to investigate the condition of further elements.
© Historic England	LIST ENTRY NUMBER:	1006896	Contact: Trudi Hughes 01223 582739

SITE NAME: DESIGNATION: CONDITION: PRIORITY CATEGOR OWNER TYPE:	SITE NAME:	Church of St Andrew the Less, Newmarket Road, Cambridge	Abbey church of early CI3 date consisting of chancel and nave. Rubble with some dressed stone. Built by Barnwell
	DESIGNATION:	Listed Place of Worship grade II, 2 CAs	Priory on original Augustinian site. The church was restored 1854-6; the vestry and organ-chamber added in the late C19. Walls, roof and churchyard in very poor
	CONDITION:	Very bad	condition. Discussions taking place with Diocese about reuse of building by congregation associated with Christ
	PRIORITY CATEGORY:	A (A)	Church. Project has been delayed. Additional funding to be
	OWNER TYPE:	Religious organisation	sought for repairs.
	LIST ENTRY NUMBER:	1126143	Contact: Domenico D'Alessandro 01223 582742

© Historic England

EAST CAMBRIDGESHIRE

Des co Pri ov	SITE NAME:	Church of St Andrew, High Street, Soham	Minster church dating from 1180-90, of cruciform plan. Extended in C15 by one bay to the west when the tall four-
	DESIGNATION:	Listed Place of Worship grade I, CA	stage west tower was built. Constructed of limestone, rubble and pebble stone with flint. Clunch and limestone internally. Restoration in Ketton stone. C15 nave roof.
	CONDITION:	Very bad	Wall paintings. The tower has been cordoned off due to loose masonry. The church suffers extensively from damp.
	PRIORITY CATEGORY:	A (A)	National Lottery Heritage Fund grant awarded towards
	OWNER TYPE:	Religious organisation	drainage work completed in 2019 as first stage of a larger repair project but a recent grant bid failed. Parish reviewing
	LIST ENTRY NUMBER:	1126450	work and grant sources.
			Contact: Trudi Hughes 01223 582739

© Historic England

PRIORITY CATEGORIES

- A Immediate risk of further rapid deterioration or loss of fabric; no
- solution agreed. Immediate risk of further rapid deterioration or loss of fabric; solution agreed but not yet В implemented.
- C Slow decay; no solution agreed.
- D Slow decay; solution agreed but F not yet implemented.
 E Under repair or in fair to good repair, but no user identified; or under threat of vacancy with no obvious new user (applicable only to buildings capable of beneficial use) use).

Repair scheme in progress and (where applicable) end use or user identified; or functionally redundant buildings with new use agreed but not yet implemented.

NOTE Last year's priority category is shown in brackets (otherwise, New Entry is noted).

- CA LB LPA NP RPG SM
- Conservation Area Listed Building Local Planning Authority National Park Registered Park and Garden Scheduled Monument
- UA Unitary Authority WHS World Heritage Site

HERITAGE AT RISK 2021 / EAST OF ENGLAND / EAST CAMBRIDGESHIRE

SITE NAME:	All Saints' Church, remains of, Ashley		
DESIGNATION:	Scheduled Monument, LB grade II	LIST ENTRY NUMBER:	1006898
CONDITION:	Generally unsatisfactory with major localised problems	TREND:	Declining
PRINCIPAL VULNERABILITY:	Vandalism	NEW ENTRY?:	No
OWNER TYPE:	Mixed, multiple owners	CONTACT:	David Kenny 01223 582760
SITE NAME:	Long barrow at Foulmire Fen, 140m north west	of the junction of Bac	k and Small Fen Drove, Haddenham
DESIGNATION:	Scheduled Monument	LIST ENTRY NUMBER:	1019983
CONDITION:	Extensive significant problems	TREND:	Declining
PRINCIPAL VULNERABILITY:	Arable ploughing	NEW ENTRY ?:	No
OWNER TYPE:	Commercial company	CONTACT:	David Kenny 01223 582760
SITE NAME:	Long barrow at South Fen, 90m south west of th	ne west end of Ryman	moor Long Turning, Sutton
DESIGNATION:	Scheduled Monument	LIST ENTRY NUMBER:	1019988
CONDITION:	Extensive significant problems	TREND:	Declining
PRINCIPAL VULNERABILITY:	Arable ploughing	NEW ENTRY?:	No
OWNER TYPE:	Private	CONTACT:	David Kenny 01223 582760
SITE NAME:	Long barrow at South Fen, 180m south east of E	Setween Ditches Drov	ve, Sutton
DESIGNATION:	Scheduled Monument	LIST ENTRY NUMBER:	1009994
CONDITION:	Extensive significant problems	TREND:	Declining
PRINCIPAL VULNERABILITY:	Arable ploughing	NEW ENTRY ?:	No
OWNER TYPE:	Private	CONTACT:	David Kenny 01223 582760
SITE NAME:	Round barrow 690m SSW of Stocking Drove Fa	rm, Sutton	
DESIGNATION:	Scheduled Monument	LIST ENTRY NUMBER:	1019987
CONDITION:	Extensive significant problems	TREND:	Declining
PRINCIPAL VULNERABILITY:	Arable ploughing	NEW ENTRY?:	No
OWNER TYPE:	Commercial company	CONTACT:	David Kenny 01223 582760
SITE NAME:	Long barrow 650m NNW of Lythel's Farm, Swa	ffham Bulbeck	
DESIGNATION:	Scheduled Monument	LIST ENTRY NUMBER:	1020843
CONDITION:	Extensive significant problems	TREND:	Declining
PRINCIPAL VULNERABILITY:	Arable ploughing	NEW ENTRY ?:	No
OWNER TYPE:	Commercial company, multiple owners	CONTACT:	David Kenny 01223 582760
SITE NAME:	Long barrow 410m south east of Partridge Hall	Farm, Swaffham Prior	
DESIGNATION:	Scheduled Monument	LIST ENTRY NUMBER:	1020842
CONDITION:	Extensive significant problems	TREND:	Declining
PRINCIPAL VULNERABILITY:	Arable ploughing	NEW ENTRY ?:	No
OWNER TYPE:	Commercial company, multiple owners	CONTACT:	David Kenny 01223 582760
SITE NAME:	Soham		
DESIGNATION:	Conservation Area, 38 LBs	NEW ENTRY ?:	No
CONDITION:	Poor	TREND:	Deteriorating significantly

PRIORITY CATEGORIES

Immediate risk of further rapid deterioration or loss of fabric; no А

Immediate risk of further rapid deterioration or loss of fabric; solution agreed but not yet В

implemented. C Slow decay; no solution agreed.

 D Slow decay; solution agreed but F not yet implemented.
 E Under repair or in fair to good repair, but no user identified; or under threat of vacancy with no obvious new user (applicable only to buildings capable of beneficial use) use).

Repair scheme in progress and (where applicable) end use or user identified; or functionally redundant buildings with new use agreed but not yet implemented.

NOTE Last year's priority category is shown in brackets (otherwise, New Entry is noted).

- CA Conservation Area LB Listed Building LPA Local Planning Authon NP National Park RPG Registered Park and 0 SM Scheduled Monumen UA Unitary Authority WHS World Heritage Site Conservation Area Listed Building Local Planning Authority National Park Registered Park and Garden Scheduled Monument

HERITAGE AT RISK 2021 / EAST OF ENGLAND / FENLAND

FENLAND

	SITE NAME:	The Museum, Museum Square, Wisbech	One of the first purpose-designed museums in England, 1846-7, and an important feature in Wisbech. Neoclassical
	DESIGNATION:	Listed Building grade II*, CA	style, with gault brickwork and slate roofs. The original display cases, bookcases, and decoration survive. Roof
	CONDITION:	Very bad	repairs to roofs, windows and rainwater goods, Repair Grant awarded by Historic England in 2020 and full repair
	OCCUPANCY:	Occupied/in use	scheme to be completed in late 2021.
	PRIORITY CATEGORY:	F (B)	
and the second sec	OWNER TYPE:	Charity (heritage)	
© Historic England	LIST ENTRY NUMBER:	1126669	Contact: Domenico D'Alessandro 01223 582742

Historic	



	SITE NAME:	Church of St James, Church Lane, Newton-in-the-Isle	Parish church with C13 nave arcade, but mainly C14 with C15 and C19 alterations. Rubblestone with brick repairs
	DESIGNATION:	Listed Place of Worship grade II*	and plaster rendered. The internal building environment is extremely damp due to water penetration through the
	CONDITION:	Poor	external envelop, impervious cementitious render, concrete floors and defective rainwater management
m A	PRIORITY CATEGORY:	C (New entry)	system. Cracks to the tower staircase masonry and steps.
l u	OWNER TYPE:	Religious organisation	The congregation are considering the next steps.
	LIST ENTRY NUMBER:	1125956	Contact: Domenico D'Alessandro 01223 582742

© Historic England

	SITE NAME:	Parish Church of St Peter and Paul, Wisbech	Parish church. Built of limestone with Barnack dressings, limestone and pebble rubble, originally plastered. Visible
	DESIGNATION:	Listed Place of Worship grade I, CA	remains of C12 church at west end and in north aisle. Chancel rebuilt in C14 and nave enlarged. Extensive restoration 1885-6 by Mr Bassett-Smith. Issues include
	CONDITION:	Very bad	dangerous turret stair and pinnacle which overhangs pul footpath; roof coverings over north and south aisles coming to the end of their serviceable life; and
	PRIORITY CATEGORY:	F (F)	
T I	OWNER TYPE:	Religious organisation	groundwater drainage issues. Parish received a National Lottery Heritage Fund grant towards repairs. Work on site
	LIST ENTRY NUMBER:	1229992	with anticipated completion by Summer 2022.
© Nicholas Warns Architects			Contact: Trudi Hughes 01223 582739

STE NAME:Bowl barrow 250m south of Honey Farm, ManeaDESIGNATION:Scheduled MonumentUIST ENTRY NUMBER:1020393CONDITION:Extensive significant problemsTREND:DecliningPRINCIPAL VULNERABILITY:Arable ploughingNEW ENTRY?:NoOWNER TYPE:Mixed, multiple ownersCONTACT:David Kenny 01223 582760SITE NAME:Bowl barrow 580m east of Mount Pleasant Bridge.JUST ENTRY NUMBER:1020394DESIGNATION:Scheduled MonumentLIST ENTRY NUMBER:1020394CONDITION:Extensive significant problemsTREND:DecliningPRINCIPAL VULNERABILITY:Arable ploughingNEW ENTRY?:NoOWNER TYPE:Religious organisationCONTACT:David Kenny 01223 582760SITE NAME:Bowl barrow 600m west of Honey Hill Farm, ManeaStensive Significant problemsStensive Significant problemsSITE NAME:Bowl barrow 600m west of Honey Hill Farm, ManeaContact:David Kenny 01223 582760				
CONDITION:Extensive significant problemsTREND:DecliningPRINCIPAL VULNERABILITY:Arable ploughingNEW ENTRY?:NoOWNER TYPE:Mixed, multiple ownersCONTACT:David Kenny 01223 582760SITE NAME:Bowl barrow 580m east of Mount Pleasant Bridge, ManeaDESIGNATION:Scheduled MonumentLIST ENTRY NUMBER:1020394CONDITION:Extensive significant problemsTREND:DecliningPRINCIPAL VULNERABILITY:Arable ploughingNEW ENTRY?:NoOWNER TYPE:Religious organisationCONTACT:David Kenny 01223 582760	SITE NAME:	Bowl barrow 250m south of Honey Farm, Manea		
PRINCIPAL VULNERABILITY:Arable ploughingNEW ENTRY?:NoOWNER TYPE:Mixed, multiple ownersCONTACT:David Kenny 01223 582760SITE NAME:Bowl barrow 580m east of Mount Pleasant Bridge, JusticeJust ENTRY NUMBER:Jo20394DESIGNATION:Scheduled MonumentLIST ENTRY NUMBER:Jo20394CONDITION:Extensive significant problemsTREND:DecliningPRINCIPAL VULNERABILITY:Arable ploughingNEW ENTRY?:NoOWNER TYPE:Religious organisationCONTACT:David Kenny 01223 582760	DESIGNATION:	Scheduled Monument	LIST ENTRY NUMBER:	1020393
OWNER TYPE:Mixed, multiple ownersCONTACT:David Kenny 01223 582760SITE NAME:Bowl barrow 580m east of Mount Pleasant Bridge, ManeaDESIGNATION:Scheduled MonumentLIST ENTRY NUMBER:CONDITION:Extensive significant problemsTREND:DecliningPRINCIPAL VULNERABILITY:Arable ploughingNEW ENTRY?:NoOWNER TYPE:Religious organisationCONTACT:David Kenny 01223 582760	CONDITION:	Extensive significant problems	TREND:	Declining
SITE NAME:Bowl barrow 580m east of Mount Pleasant Bridge.DESIGNATION:Scheduled MonumentLIST ENTRY NUMBER:CONDITION:Extensive significant problemsTREND:DecliningPRINCIPAL VULNERABILITY:Arable ploughingNEW ENTRY?:NoOWNER TYPE:Religious organisationCONTACT:David Kenny 01223 582760	PRINCIPAL VULNERABILITY:	Arable ploughing	NEW ENTRY?:	No
DESIGNATION: Scheduled Monument LIST ENTRY NUMBER: 1020394 CONDITION: Extensive significant problems TREND: Declining PRINCIPAL VULNERABILITY: Arable ploughing NEW ENTRY?: No OWNER TYPE: Religious organisation CONTACT: David Kenny 01223 582760	OWNER TYPE:	Mixed, multiple owners	CONTACT:	David Kenny 01223 582760
CONDITION: Extensive significant problems TREND: Declining PRINCIPAL VULNERABILITY: Arable ploughing NEW ENTRY?: No OWNER TYPE: Religious organisation CONTACT: David Kenny 01223 582760	SITE NAME:	Bowl barrow 580m east of Mount Pleasant Bridge, Manea		
PRINCIPAL VULNERABILITY: Arable ploughing NEW ENTRY?: No OWNER TYPE: Religious organisation CONTACT: David Kenny 01223 582760	DESIGNATION:	Scheduled Monument	LIST ENTRY NUMBER:	1020394
OWNER TYPE: Religious organisation CONTACT: David Kenny 01223 582760	CONDITION:	Extensive significant problems	TREND:	Declining
<i>,</i>	PRINCIPAL VULNERABILITY:	Arable ploughing	NEW ENTRY?:	No
SITE NAME: Bowl barrow 600m west of Honey Hill Farm, Manea	OWNER TYPE:	Religious organisation	CONTACT:	David Kenny 01223 582760
	SITE NAME:	Bowl barrow 600m west of Honey Hill Farm, Mane	ea	

DESIGNATION:	Scheduled Monument	LIST ENTRY NUMBER:	1011718
CONDITION:	Extensive significant problems	TREND:	Declining
PRINCIPAL VULNERABILITY:	Arable ploughing	NEW ENTRY?:	No
OWNER TYPE:	Religious organisation	CONTACT:	David Kenny 01223 582760

PRIORITY CATEGORIES

Immediate risk of further rapid deterioration or loss of fabric; no А

- Immediate risk of further rapid deterioration or loss of fabric; solution agreed but not yet В
- implemented. C Slow decay; no solution agreed.

 D Slow decay; solution agreed but F not yet implemented.
 E Under repair or in fair to good repair, but no user identified; or under threat of vacancy with no obvious new user (applicable only to buildings capable of beneficial use) use).

Repair scheme in progress and (where applicable) end use or user identified; or functionally redundant buildings with new use agreed but not yet implemented.

NOTE Last year's priority category is shown in brackets (otherwise, New Entry is noted).

- CA Conservation Area LB Listed Building LPA Local Planning Authon NP National Park RPG Registered Park and 0 SM Scheduled Monumen UA Unitary Authority WHS World Heritage Site Conservation Area Listed Building Local Planning Authority National Park Registered Park and Garden Scheduled Monument

HERITAGE AT RISK 2021 / EAST OF ENGLAND / FENLAND / HUNTINGDONSHIRE

SITE NAME:	Neolithic enclosures at Grey's Farm, Horseley F	en, Manea	
DESIGNATION:	Scheduled Monument	LIST ENTRY NUMBER:	1009993
CONDITION:	Generally unsatisfactory with major localised problems	TREND:	Declining
PRINCIPAL VULNERABILITY:	Arable ploughing	NEW ENTRY?:	No
OWNER TYPE:	Mixed, multiple owners	CONTACT:	David Kenny 01223 582760
SITE NAME:	Bowl barrow 500m south of Bunting's Farm, Wh	ittlesey	
DESIGNATION:	Scheduled Monument	LIST ENTRY NUMBER:	1020847
CONDITION:	Extensive significant problems	TREND:	Declining
PRINCIPAL VULNERABILITY:	Arable ploughing	NEW ENTRY?:	No
OWNER TYPE:	Commercial company	CONTACT:	David Kenny 01223 582760
SITE NAME:	Bowthorpe, Wisbech		
DESIGNATION:	Conservation Area, 5 LBs	NEW ENTRY?:	No
CONDITION:	Poor	TREND:	Deteriorating
VULNERABILITY:	Low	CONTACT:	Katie McAndrew (LPA)
SITE NAME:	Chatteris		
DESIGNATION:	Conservation Area, 101 LBs	NEW ENTRY?:	No
CONDITION:	Very bad	TREND:	Improving
VULNERABILITY:	Low	CONTACT:	Katie McAndrew (LPA)
SITE NAME:	March		
DESIGNATION:	Conservation Area, 27 LBs	NEW ENTRY?:	No
CONDITION:	Poor	TREND:	Deteriorating
VULNERABILITY:	Low	CONTACT:	Katie McAndrew (LPA)
SITE NAME:	Whittlesey		
DESIGNATION:	Conservation Area, 63 LBs, SM	NEW ENTRY?:	No
CONDITION:	Poor	TREND:	No significant change
VULNERABILITY:	Low	CONTACT:	Katie McAndrew (LPA)
SITE NAME:	Wisbech		
DESIGNATION:	Conservation Area, 231 LBs, RPG grade I	NEW ENTRY?:	No
CONDITION:	Very bad	TREND:	Deteriorating
/ULNERABILITY:	Low	CONTACT:	Katie McAndrew (LPA)

HUNTINGDONSHIRE



	SITE NAME:	Great Gransden Windmill, Great Gransden	Constructed c1612, Great Gransden is one of the oldest surviving windmills in England. In 2017 the owner,
2	DESIGNATION:	Scheduled Monument and Listed Building grade II*	Cambridgeshire County Council, completed major scheme of structural repairs to the buck and trestle with Historic England Repair Grants for Heritage at Risk. A second phase
	CONDITION:	Poor	of grant-aided work, to reinstate the stocks and sails, with much community involvement has been delayed by Covid
	OCCUPANCY:	Vacant/not in use	but may complete by the end of 2022.
	PRIORITY CATEGORY:	E (E)	
ж - 4	OWNER TYPE:	Local authority	
	LIST ENTRY NUMBER:	1006820 and 1211279	Contact: Trudi Hughes 01223 582739

© Historic England

- А
- Immediate risk of further rapid deterioration or loss of fabric; no solution agreed. Immediate risk of further rapid deterioration or loss of fabric; solution agreed but not yet implemented В implemented.
- C Slow decay; no solution agreed.

 D Slow decay; solution agreed but F not yet implemented.
 E Under repair or in fair to good repair, but no user identified; or under threat of vacancy with no obvious new user (applicable only to buildings capable of beneficial use) use).

Repair scheme in progress and (where applicable) end use or user identified; or functionally redundant buildings with new use agreed but not yet implemented.

NOTE Last year's priority category is shown in brackets (otherwise, New Entry is noted).

- Conservation Area Listed Building Local Planning Authority National Park Registered Park and Garden Scheduled Monument
- CA Conservation Area LB Listed Building LPA Local Planning Authon NP National Park RPG Registered Park and 0 SM Scheduled Monumen UA Unitary Authority WHS World Heritage Site

HERITAGE AT RISK 2021 / EAST OF ENGLAND / HUNTINGDONSHIRE

PRIORITY CATEGORY:

LIST ENTRY NUMBER:

OWNER TYPE:

C (New entry)

1330505

Religious organisation

	SITE NAME:	St Andrew's Church, Church End, Wood Walton	Redundant church now in the care of the Friends of Friendless Churches. C13 south arcade of nave, C14 to
N A	DESIGNATION:	Listed Building grade II*	CI5 west tower, CI4 chancel and CI6 north arcade. Much rebuilt 1856-9. Coursed limestone rubble, limestone
	CONDITION:	Poor	dressings and a plain tile roof. High-level repairs and installation of new rainwater goods and drainage have beer
E FFTTTO	OCCUPANCY:	N/A	completed between 2013 and 2019. Structural movement
	PRIORITY CATEGORY:	C (C)	being monitored. Active Local Friends group. The charity is seeking funding for repairs to the interior of the church.
	OWNER TYPE:	Charity (heritage)	
© Historic England	LIST ENTRY NUMBER:	1130123	Contact: Domenico D'Alessandro 01223 582742
ered band	SITE NAME:	Church of St Andrew, High Street, Abbots Ripton	Parish church. C13 nave and south arcade, C15 chancel and north arcade and late C15 west tower. The rainwater
	DESIGNATION:	Listed Place of Worship grade I, CA	goods are in poor condition and the church suffers from structural movement. The congregations are considering the next steps.
AND DESCRIPTION	CONDITION:	Poor	·

© Historic England

	SITE NAME:	Church of St Mary, High Street, Huntingdon	Large parish church of C12 or earlier origin, with a well- documented rebuilding of the early C17. Late C14 west
	DESIGNATION:	Listed Place of Worship grade I, CA	tower, partly rebuilt on the north side after its partial collapse in 1607. Emergency repairs to the tower roof, funded by Historic England under the Heritage at Risk
	CONDITION:	Poor	grant, completed in 2020. Poor rainwater management system and water ingress through south aisle roof. Congregation considering the next steps.
	PRIORITY CATEGORY:	C (F)	
	OWNER TYPE:	Religious organisation	
	LIST ENTRY NUMBER:	1161910	Contact: Domenico D'Alessandro 01223 582742

© Historic England

SITE NAME: Parish Church of All Saints, All Saints is a charming church situated in the hearth of the countryside. C12 chancel arch and nave, mid C13 chancel, Morborne north aisle c.1240, south transept and south aisle c.1250-DESIGNATION: Listed Place of Worship grade I 60. CI6 west tower and north porch. Structural movement affecting the south transept, the tower and generally the CONDITION: Very bad whole church is a matter for concern. The roofs, except the Tower roof, are covered in Collyweston and are in PRIORITY CATEGORY: B (B) poor condition. The rainwater goods and drainage are in a OWNER TYPE: Religious organisation poor state. The congregation are seeking funding for major repairs. LIST ENTRY NUMBER: 1222032 Contact: Domenico D'Alessandro 01223 582742

© Historic England



	SITE NAME:	Church of All Saints, High Street, Offord Cluny and Offord D'Arcy	Medieval church at centre of this large village, sited on the road between St Neots and Godmanchester. C13 arcades and chancel arch; altered in C15 and C16. Chancel dated
	DESIGNATION:	Listed Place of Worship grade II*, CA	1726. C19 south porch. C15 century tower of Barnack with pebblestone, which can be seen on other parts of the church. The building has been the subject of heritage crime.
	CONDITION:	Poor	Drainage repairs have been competed in 2019. Additional funding to be sought for additional major repairs and
	PRIORITY CATEGORY:	B (B)	reordering.
	OWNER TYPE:	Religious organisation	
	LIST ENTRY NUMBER:	1130281	Contact: Domenico D'Alessandro 01223 582742

© Historic England

PRIORITY CATEGORIES

- Immediate risk of further rapid deterioration or loss of fabric; no А
- solution agreed. Immediate risk of further rapid deterioration or loss of fabric; В solution agreed but not yet implemented.
- C Slow decay; no solution agreed.
- Slow decay; solution agreed but F not yet implemented.

D

Е

Under repair or in fair to good repair, but no user identified; or under threat of vacancy with no obvious new user (applicable only to buildings capable of beneficial use).

Repair scheme in progress and (where applicable) end use or user identified; or functionally redundant buildings with new use agreed but not yet implemented.

NOTE Last year's priority category is shown in brackets (otherwise, New Entry is noted).

Contact: Domenico D'Alessandro 01223 582742

- CA
- Conservation Area Listed Building Local Planning Authority National Park LB LPA
- NP RPG
 - Registered Park and Garden Scheduled Monument
- SM
- UA WHS Unitary Authority World Heritage Site

HERITAGE AT RISK 2021 / EAST OF ENGLAND / HUNTINGDONSHIRE

	SITE NAME:	Parish Church of St Swithin, Brington Road, Old Weston	North doorway c.1200, nave arcades late C13, chancel rebuilt c.1300, mid C14 north and south aisles, south porch
	DESIGNATION:	Listed Place of Worship grade II*	and clerestory added, late C14 west tower. East wall of chancel and western walls of north aisle rebuilt in C15.
	CONDITION:	Poor	Walls of coursed Weldon and Ketton rubble limestone and dressed stone with some brick repairs. Live structural
	PRIORITY CATEGORY:	B (B)	movement in window and buttress on north side of
	OWNER TYPE:	Religious organisation	chancel; structural movement in south aisle which contains wall paintings. Ongoing public consultations to discuss the
	LIST ENTRY NUMBER:	1130116	future of the building.
			Contact: Domenico D'Alessandro 01223 582742

© Historic England

	SITE NAME:	Church of St Thomas, Herne Road, Ramsey	Known as Pondersbridge church. Parish church built in 1869 by subscription. Nave with polygonal east end, bell	
	DESIGNATION:	Listed Place of Worship grade II	turret. Gault brick, slate roof, red brick detailing. Early English fenestration. High-level general mortar failure in	
AMERICA	CONDITION:	Poor	brickwork. Plant growth taking hold in porch and on rainwater goods. Internally, evidence of damp in patches	
	PRIORITY CATEGORY:	C (C)	and cracking over arches and under cills and in floor,	
I MAN	OWNER TYPE:	Religious organisation	indicative of structural movement due to ground shrinka Investigation required to assess whether movement is	
	LIST ENTRY NUMBER:	1330457	ongoing or historic. The congregation to appoint conservation-accredited structural Engineer.	
© Historic England			Contact: Domenico D'Alessandro 01223 582742	
Å	SITE NAME:	Parish Church of St John the Baptist, Church Lane, Sibson-	Nave and chancel early to mid C12; extended by Teulon in 1848-49 at which time the north and south aisles were	

	SITE NAME:	Parish Church of St John the Baptist, Church Lane, Sibson- cum-Stibbington	Nave and chancel early to mid C12; extended by Teulon in 1848-49 at which time the north and south aisles were added along with the vestry, organ chamber, south porch
	DESIGNATION:	Listed Place of Worship grade II*, CA	and timber bellcote. West tower demolished. The church is suffering from a complex range of issues with excess rising and falling dampness; valley gutters and cast iron
	CONDITION:	Very bad	rainwater goods leaking; signs of salt migration on exterior stonework; fitted carpet on solid floors concealing salt
	PRIORITY CATEGORY:	A (A)	migration and dampness. Historic Places of Worship
	OWNER TYPE:	Religious organisation	Diocesan Support Officer and Historic England advising.
© Historic England	LIST ENTRY NUMBER:	1274862	Contact: Trudi Hughes 01223 582739

	SITE NAME:	Parish Church of St Remigus, Old Great North Road, Water Newton	Situated on the bank of the river Nene and close to the Roman site of Durobrivae, the church comprises a C13 chancel, south aisle and lengthened nave. Early C14 century
	DESIGNATION:	Listed Place of Worship grade II*, CA	west tower and nave clerestory. Altered in late C14 and C15. Restored 1887. Felt on south aisle roof coming to the end if its service life. Maintenance required to Collyweston
	CONDITION:	Poor	slates on chancel. Roof repairs are underway with Histo England Covid 19 funding. Further repairs necessary after
	PRIORITY CATEGORY:	F(C)	this phase of work.
State Barris	OWNER TYPE:	Religious organisation	
© Tony Capon (St Remigius Water Newton PCC)	LIST ENTRY NUMBER:	1237953	Contact: Trudi Hughes 01223 582739

SITE NAME:Buckden Palace, BuckdenDESIGNATION:Scheduled Monument, 3 LBs, CALIST ENTRY NUMBER:1006855CONDITION:Generally satisfactory but with significant localised problemsTREND:DecliningPRINCIPAL VULNERABILITY:Deterioration - in need of managementNEW ENTRY?:NoOWNER TYPE:PrivateCONTACT:Will Fletcher 01223 582710SITE NAME:Monk's Hole barrow, 630m NNE of Monk's WoodWill Fletcher 01223 582710DESIGNATION:Scheduled MonumentLIST ENTRY NUMBER:1015007CONDITION:Scheduled MonumentIST ENTRY NUMBER:1015007CONDITION:Extensive significant problemsTREND:Declining					
CONDITION:Generally satisfactory but with significant localised problemsTREND:DecliningPRINCIPAL VULNERABILITY:Deterioration - in need of managementNEW ENTRY:NoOWNER TYPE:PrivateCONTACT:Will Fletcher 01223 582710SITE NAME:Monk's Hole barrow, 630m NNE of Monk's Wood Farm, SawtryScheduled MonumentLIST ENTRY NUMBER:1015007	SITE NAME:	Buckden Palace, Buckden			
CONDITION: problems problems problems problems problems PRINCIPAL VULNERABILITY: Deterioration - in need of management NEW ENTRY?: No OWNER TYPE: Private CONTACT: Will Fletcher 01223 582710 SITE NAME: Monk's Hole barrow, 630m NNE of Monk's Wood Farm, Sawtry Designation: DESIGNATION: Scheduled Monument LIST ENTRY NUMBER: 1015007	DESIGNATION:	Scheduled Monument, 3 LBs, CA	LIST ENTRY NUMBER:	1006855	
OWNER TYPE: Private CONTACT: Will Fletcher 01223 582710 SITE NAME: Monk's Hole barrow, 630m NNE of Monk's Wood Farm, Sawtry LIST ENTRY NUMBER: 1015007	CONDITION:		TREND:	Declining	
SITE NAME: Monk's Hole barrow, 630m NNE of Monk's Wood Farm, Sawtry DESIGNATION: Scheduled Monument LIST ENTRY NUMBER: 1015007	PRINCIPAL VULNERABILITY:	Deterioration - in need of management	NEW ENTRY?:	No	
DESIGNATION: Scheduled Monument LIST ENTRY NUMBER: 1015007	OWNER TYPE:	Private	CONTACT:	Will Fletcher 01223 582710	
	SITE NAME:	Monk's Hole barrow, 630m NNE of Monk's Wood Farm, Sawtry			
CONDITION: Extensive significant problems TREND: Declining	DESIGNATION:	Scheduled Monument	LIST ENTRY NUMBER:	1015007	
	CONDITION:	Extensive significant problems	TREND:	Declining	
PRINCIPAL VULNERABILITY: Arable ploughing NEW ENTRY?: No	PRINCIPAL VULNERABILITY:	Arable ploughing	NEW ENTRY?:	No	
	OWNER TYPE:	Mixed, multiple owners	CONTACT:	David Kenny 01223 582760	

PRIORITY CATEGORIES

Immediate risk of further rapid deterioration or loss of fabric; no А

Immediate risk of further rapid deterioration or loss of fabric; solution agreed but not yet В implemented.

C Slow decay; no solution agreed.

use).

D Slow decay; solution agreed but F not yet implemented.
 E Under repair or in fair to good repair, but no user identified; or under threat of vacancy with no obvious new user (applicable only to buildings capable of beneficial use)

Repair scheme in progress and (where applicable) end use or user identified; or functionally redundant buildings with new use agreed but not yet implemented.

NOTE Last year's priority category is shown in brackets (otherwise, New Entry is noted).

- CA LB
- LPA NP RPG SM
- Conservation Area Listed Building Local Planning Authority National Park Registered Park and Garden Scheduled Monument
- UA Unitary Authority WHS World Heritage Site

HERITAGE AT RISK 2021 / EAST OF ENGLAND / HUNTINGDONSHIRE / SOUTH CAMBRIDGESHIRE

SITE NAME:	Moated site in Toseland Wood, Toseland				
DESIGNATION:	Scheduled Monument	LIST ENTRY NUMBER:	1017881		
CONDITION:	Generally satisfactory but with significant localised problems	TREND:	Declining		
PRINCIPAL VULNERABILITY:	Animal burrowing - moderate	NEW ENTRY ?:	No		
OWNER TYPE:	Commercial company	CONTACT:	David Kenny 01223 582760		

SOUTH CAMBRIDGESHIRE

	SITE NAME:	Bourn Mill, Caxton end, Bourn	Post Mill, early C17 restored in 1874, 1933, 1961 and
	DESIGNATION:	Listed Building grade I, SM	1984. Timber-framed and weatherboarded with gabled roof. Opening up investigations carried out in early 2020
	CONDITION:	Poor	revealed a problem with the condition of the trestle. In August 2020 Historic England awarded a Heritage at Risk
	OCCUPANCY:	Occupied/in use	grant for project development and emergency propping.
	PRIORITY CATEGORY:	B (New entry)	
	OWNER TYPE:	Charity (heritage)	
	LIST ENTRY NUMBER:	1162375	Contact: Domenico D'Alessandro 01223 582742

© Historic England

	SITE NAME:	Church of St Peter, High Street, Coton	C12 nave and chancel, early and late C14 south aisle, C15 north aisle, C14 west tower. Pebble and fieldstone,
	DESIGNATION:	Listed Place of Worship grade I, CA	dressed and carved limestone ashlar, clunch as inner wa and originally to door and window openings. The rainwa goods and drainage are generally in poor condition; the
	CONDITION:	Poor	interior of the church is extremely damp. The soft clunch masonry is decaying at low level on the chancel south wall,
	PRIORITY CATEGORY:	D (C)	where the choir platform collapsed. In 2020 Historic
	OWNER TYPE:	Religious organisation	England awarded a Covid-19 Emergency Heritage at Risk grant for small urgent repairs due to be completed in 2021.
	LIST ENTRY NUMBER:	1127774	Contact: Domenico D'Alessandro 01223 582742

© Historic England

E	
Là	

SITE NAME:	Church of All Saints, Church Lane, Croydon	C13 and C14 north and south aisles; C14-C15 west tower, Chancel 1687 remodelled in 1867. Built of fieldstone, brick,
DESIGNATION:	Listed Place of Worship grade II*	clunch rubble and dressed clunch. Tiled roofs. Ongoing structural movement in almost all areas of the church
CONDITION:	Very bad	including in relatively recent repair work. Tower buttresses are cracking; at least two C15 windows on the south side
PRIORITY CATEGORY:	A (A)	of the church are at risk of collapse; recent structural
OWNER TYPE:	Religious organisation	movement in the chancel floor. In 2020 Historic England awarded a Covid-19 Emergency Heritage at Risk grant for
LIST ENTRY NUMBER:	63333	small urgent repairs due to be completed in 2021.

1687 remodelled in 1867. Built of fieldstone, brick, bble and dressed clunch. Tiled roofs. Ongoing movement in almost all areas of the church in relatively recent repair work. Tower buttresses ing; at least two C15 windows on the south side urch are at risk of collapse; recent structural nt in the chancel floor. In 2020 Historic England a Covid-19 Emergency Heritage at Risk grant for ent repairs due to be completed in 2021. Contact: Domenico D'Alessandro 01223 582742

© Historic England



Parish church. Late C13 West wall of nave and lower SITE NAME: Parish Church of St Mary, Church Street, Fen Drayton courses of chancel and possibly the lower stage of the tower. Tower rebuilt c.1330; chancel, nave and south aisle Listed Place of Worship grade C15. Roofs replaced in restoration of 1855. Barnack DESIGNATION: II*, CA limestone, limestone and pebble rubble. Slate roofs. Nave parapet gutters unstable and in an advanced state of CONDITION: Very bad deterioration. Other structural defects. Above and below ground drainage around entire building is defective. In 2020 PRIORITY CATEGORY: A(A)Historic England awarded a Covid-19 Emergency Heritage OWNER TYPE: Religious organisation at Risk grant for minor urgent repairs and project development work. LIST ENTRY NUMBER: 1127229

© Historic England

Contact: Domenico D'Alessandro 01223 582742

PRIORITY CATEGORIES

- Immediate risk of further rapid deterioration or loss of fabric; no А
- solution agreed. Immediate risk of further rapid В deterioration or loss of fabric; solution agreed but not yet implemented.
- C Slow decay; no solution agreed.
- Slow decay; solution agreed but F not yet implemented.

D

Е

Under repair or in fair to good repair, but no user identified; or under threat of vacancy with no obvious new user (applicable only to buildings capable of beneficial use)

Repair scheme in progress and (where applicable) end use or user identified; or functionally redundant buildings with new use agreed but not yet implemented.

NOTE Last year's priority category is shown in brackets (otherwise, New Entry is noted).

- CA
- LB I PA
- NP
- Conservation Area Listed Building Local Planning Authority National Park RPG
 - Registered Park and Garden Scheduled Monument
- SM
- UÁ UA Unitary Authority WHS World Heritage Site

HERITAGE AT RISK 2021 / EAST OF ENGLAND / SOUTH CAMBRIDGESHIRE



Parish Church of CI3 origin extensively rebuilt in CI4-CI5. Church of St Mary the Virgin, Carrstone and fieldstone with clunch and limestone Church Street, Gamlingay dressings. West tower, nave with transeptal chapels and Listed Place of Worship grade I, north and south aisles, north and south porches, chancel. DESIGNATION: CA West tower CI3 origin rebuilt in CI4-CI5. South slope of nave; transept, porch and south aisle roofs have temporary Very bad coverings which are now failing. There is now rot in the PRIORITY CATEGORY: B (A) south aisle timbers. Following an unsuccessful National Lottery Heritage Fund bid and post Covid, the Parish are OWNER TYPE: Private, multiple owners working up a detailed plan to address very urgent roof works. LIST ENTRY NUMBER: 1330908 Contact: Trudi Hughes 01223 582739

© Historic England



OWNER TYPE:	SITE NAME:	Church of All Saints and St Andrew, Church Lane, Kingston	The church was substantially rebuilt in 1488 following a fire and the materials of C13 church reset or incorporated.
	DESIGNATION:	Listed Place of Worship grade I, CA	Fieldstone and clunch rubble with limestone and clunch dressings. Tiled roofs. Much of the interior wall surface except in the tower retains painting of the CI3-CI6 or
	CONDITION:	Fair	early C17. The south aisle roof is in poor condition. An area of the Nave lath and plaster celling failed in 2017. A
	PRIORITY CATEGORY:	D (D)	temporary protective ceiling has been installed allowing
	OWNER TYPE:	Religious organisation	continue use of the church whilst seeking funding for urgent repairs.
	LIST ENTRY NUMBER:	1127592	Contact: Domenico D'Alessandro 01223 582742

© Historic England

	SITE NAME:	Church of St Giles, Potton Road, Tadlow	Parish church. CI3 nave and chancel; CI4 west tower. Restored c1860 under supervision of W Butterfield.
	DESIGNATION:	Listed Place of Worship grade II*	Fieldstone, clunch rubble with limestone and clunch dressing. Plain tiled roof. West tower of three stages.
	CONDITION: Poor	Poor	Crack to second stage of tower on east face. Some displacement and cracking to buttress on north wall
	PRIORITY CATEGORY:	B (B)	adjacent to infilled north door. Further crack to north side
	OWNER TYPE:	Religious organisation	of east gable. Extensive ivy growth reported; deterioration continues. Transfer to a charitable Trust being negotiated
	LIST ENTRY NUMBER:	1317879	and managed.
			Contact: Domenico D'Alessandro 01223 582742

© Historic England

STE NAME:Settlement site west of Town's End Farm, Barton / CombertonDESIGNATION:Scheduled MonumentUST ENTRY NUMBER:1006879CONDITION:Generally unsatisfactory with major localised problemsTREND:DecliningPRINCIPAL VULNERABILITY:Arable ploughingNEW ENTRY?:NoOWNER TYPE:Commercial company, multiple ownersCONTACT:David Kenny 01223 582760STE NAME:John O'Gaunt's House: a motte castle and moated stratersof Haygate Farm, Bassingbourn cum KneesworthDESIGNATION:Scheduled MonumentUST ENTRY NUMBER:1010865CONDITION:Extensive significant problemsTREND:DecliningPRINCIPAL VULNERABILITY:Arable ploughingNEW ENTRY?:NoOWNER TYPE:Commercial companyCONTACT:David Kenny 01223 582760STE NAME:Henge 220m ESE of Herring's House, Great WilbrackIST ENTRY NUMBER:1011716CONDITION:Scheduled MonumentUST ENTRY NUMBER:1011716Stensive significant problemsCONTACT:David Kenny 01223 582760STE NAME:Henge 220m ESE of Herring's House, Great WilbrackIST ENTRY NUMBER:1011716CONDITION:Scheduled MonumentUST ENTRY NUMBER:1011716CONDITION:Extensive significant problemsTREND:DecliningPRINCIPAL VULNERABILITY:Arable ploughingNEW ENTRY:NoCONDITION:Extensive significant problemsTREND:DecliningPRINCIPAL VULNERABILITY:Arable ploughingNEW ENTRY:No				
CONDITION:Generally unsatisfactory with major localised problemsTREND:DecliningPRINCIPAL VULNERABILITY:Arable ploughingNEW ENTRY:NoOWNER TYPE:Commercial company, multiple ownersCONTACT:David Kenny 01223 582760SITE NAME:John O'Gaunt's House: a motte castle and moated subscriptionStentry:NameDESIGNATION:Scheduled MonumentLIST ENTRY NUMBER:1010865CONDITION:Extensive significant problemsTREND:DecliningPRINCIPAL VULNERABILITY:Arable ploughingNEW ENTRY:NoOWNER TYPE:Commercial companyNEW ENTRY:NoDESIGNATION:Extensive significant problemsTREND:DecliningPRINCIPAL VULNERABILITY:Arable ploughingNEW ENTRY:NoOWNER TYPE:Commercial companyCONTACT:David Kenny 01223 582760SITE NAME:Henge 220m ESE of Herring's House, Great WilbrahamDecliningDESIGNATION:Scheduled MonumentLIST ENTRY NUMBER:1011716CONDITION:Extensive significant problemsTREND:DecliningPRINCIPAL VULNERABILITY:Arable ploughingNEW ENTRY:NoStre NAME:Henge 220m ESE of Herring's House, Great WilbrahamDecliningDESIGNATION:Scheduled MonumentLIST ENTRY NUMBER:1011716CONDITION:Extensive significant problemsTREND:DecliningPRINCIPAL VULNERABILITY:Arable ploughingNEW ENTRY:No	SITE NAME:	Settlement site west of Town's End Farm, Barton /	Comberton	
CONDITION: problem's	DESIGNATION:	Scheduled Monument	LIST ENTRY NUMBER:	1006879
OWNER TYPE:Commercial company, multiple ownersCONTACT:David Kenny 01223 582760SITE NAME:John O'Gaunt's House: a motte castle and moated site soft north east of Haygate Farm, Bassingbourn cum KneesworthDESIGNATION:Scheduled MonumentLIST ENTRY NUMBER:1010865CONDITION:Extensive significant problemsTREND:DecliningPRINCIPAL VULNERABILITY:Arable ploughingNEW ENTRY?:NoOWNER TYPE:Commercial companyCONTACT:David Kenny 01223 582760SITE NAME:Henge 220m ESE of Herring's House, Great WilbrahmJohn Contact:101716DESIGNATION:Scheduled MonumentLIST ENTRY NUMBER:1011716CONDITION:Extensive significant problemsTREND:DecliningPRINCIPAL VULNERABILITY:Arable ploughingNEW ENTRY?:NoDESIGNATION:Scheduled MonumentLIST ENTRY NUMBER:1011716CONDITION:Extensive significant problemsTREND:DecliningPRINCIPAL VULNERABILITY:Arable ploughingNEW ENTRY?:No	CONDITION:		TREND:	Declining
SITE NAME:John O'Gaunt's House: a motte castle and moated site 300m north east of Haygate Farm, Bassingbourn cum KneesworthDESIGNATION:Scheduled MonumentLIST ENTRY NUMBER:1010865CONDITION:Extensive significant problemsTREND:DecliningPRINCIPAL VULNERABILITY:Arable ploughingNEW ENTRY?:NoOWNER TYPE:Commercial companyCONTACT:David Kenny 01223 582760SITE NAME:Henge 220m ESE of Herring's House, Great WilbrameUIST ENTRY NUMBER:1011716DESIGNATION:Scheduled MonumentLIST ENTRY NUMBER:1011716CONDITION:Extensive significant problemsTREND:DecliningPRINCIPAL VULNERABILITY:Arable ploughingNEW ENTRY?:No	PRINCIPAL VULNERABILITY:	Arable ploughing	NEW ENTRY?:	No
Interval L.KneesworthList entry number:Interval List entry number:DESIGNATION:Scheduled MonumentList ENTRY NUMBER:1010865CONDITION:Extensive significant problemsTREND:DecliningPRINCIPAL VULNERABILITY:Arable ploughingNEW ENTRY?:NoOWNER TYPE:Commercial companyCONTACT:David Kenny 01223 582760SITE NAME:Henge 220m ESE of Herring's House, Great WilbrahamDESIGNATION:Scheduled MonumentList ENTRY NUMBER:1011716CONDITION:Extensive significant problemsTREND:DecliningPRINCIPAL VULNERABILITY:Arable ploughingNEW ENTRY?:No	OWNER TYPE:	Commercial company, multiple owners	CONTACT:	David Kenny 01223 582760
CONDITION:Extensive significant problemsTREND:DecliningPRINCIPAL VULINERABILITY:Arable ploughingNEW ENTRY?:NoOWNER TYPE:Commercial companyCONTACT:David Kenny 01223 582760SITE NAME:Henge 220m ESE of Herring's House, Great WilbrahrIst ENTRY NUMBER:1011716DESIGNATION:Scheduled MonumentIst ENTRY NUMBER:1011716CONDITION:Extensive significant problemsTREND:DecliningPRINCIPAL VULINERABILITY:Arable ploughingNEW ENTRY?:No	SITE NAME:		site 300m north ea	st of Haygate Farm, Bassingbourn cum
PRINCIPAL VULNERABILITY:Arable ploughingNEW ENTRY?:NoOWNER TYPE:Commercial companyCONTACT:David Kenny 01223 582760SITE NAME:Henge 220m ESE of Herring's House, Great WilbrahamDESIGNATION:Scheduled MonumentLIST ENTRY NUMBER:CONDITION:Extensive significant problemsTREND:DecliningPRINCIPAL VULNERABILITY:Arable ploughingNEW ENTRY?:No	DESIGNATION:	Scheduled Monument	LIST ENTRY NUMBER:	1010865
NameNumber plotginingNoOWNER TYPE:Commercial companyCONTACT:David Kenny 01223 582760SITE NAME:Henge 220m ESE of Herring's House, Great WilbrahamDESIGNATION:Scheduled MonumentLIST ENTRY NUMBER:1011716CONDITION:Extensive significant problemsTREND:DecliningPRINCIPAL VULNERABILITY:Arable ploughingNEW ENTRY?:No	CONDITION:	Extensive significant problems	TREND:	Declining
SITE NAME: Henge 220m ESE of Herring's House, Great Wilbraham DESIGNATION: Scheduled Monument LIST ENTRY NUMBER: 1011716 CONDITION: Extensive significant problems TREND: Declining PRINCIPAL VULNERABILITY: Arable ploughing NEW ENTRY: No	PRINCIPAL VULNERABILITY:	Arable ploughing	NEW ENTRY?:	No
DESIGNATION:Scheduled MonumentLIST ENTRY NUMBER:1011716CONDITION:Extensive significant problemsTREND:DecliningPRINCIPAL VULNERABILITY:Arable ploughingNEW ENTRY?:No	OWNER TYPE:	Commercial company	CONTACT:	David Kenny 01223 582760
CONDITION:Extensive significant problemsTREND:DecliningPRINCIPAL VULNERABILITY:Arable ploughingNEW ENTRY?:No	SITE NAME:	Henge 220m ESE of Herring's House, Great Wilbra	ham	
PRINCIPAL VULNERABILITY: Arable ploughing NEW ENTRY: No	DESIGNATION:	Scheduled Monument	LIST ENTRY NUMBER:	1011716
	CONDITION:	Extensive significant problems	TREND:	Declining
OWNER TYPE: Commercial company, multiple owners CONTACT: David Kenny 01223 582760	PRINCIPAL VULNERABILITY:	Arable ploughing	NEW ENTRY?:	No
	OWNER TYPE:	Commercial company, multiple owners	CONTACT:	David Kenny 01223 582760

PRIORITY CATEGORIES

Immediate risk of further rapid deterioration or loss of fabric; no А

solution agreed. Immediate risk of further rapid deterioration or loss of fabric; В solution agreed but not yet implemented.

C Slow decay; no solution agreed.

Slow decay; solution agreed but F not yet implemented.

D

Е

Under repair or in fair to good repair, but no user identified; or under threat of vacancy with no obvious new user (applicable only to buildings capable of beneficial use).

Repair scheme in progress and (where applicable) end use or user identified; or functionally redundant buildings with new use agreed but not yet implemented.

NOTE Last year's priority category is shown in brackets (otherwise, New Entry is noted).

ABBREVIATIONS

- Conservation Area Listed Building Local Planning Authority National Park CA
- LB LPA
- NP
- RPG
- Registered Park and Garden Scheduled Monument SM

UA WHS

Unitary Authority World Heritage Site

HERITAGE AT RISK 2021 / EAST OF ENGLAND / SOUTH CAMBRIDGESHIRE

SITE NAME:	Roman villa 1000yds (910m) north east of Ashwell	village, Guilden Mo	orden
DESIGNATION:	Scheduled Monument	LIST ENTRY NUMBER:	1006876
CONDITION:	Extensive significant problems	TREND:	Declining
PRINCIPAL VULNERABILITY:	Arable ploughing	NEW ENTRY?:	No
OWNER TYPE:	NER TYPE: Private, multiple owners		David Kenny 01223 582760
SITE NAME:	Roman villa site south of Rose Villa, Ickleton		
DESIGNATION:	Scheduled Monument	LIST ENTRY NUMBER:	1006872
CONDITION:	Generally unsatisfactory with major localised problems	TREND:	Declining
PRINCIPAL VULNERABILITY:	Arable ploughing	NEW ENTRY ?:	No
OWNER TYPE:	Mixed, multiple owners	CONTACT:	David Kenny 01223 582760
SITE NAME:	Bowl barrow 205m SSE of Lodge Cottage, Melbou	rn	
DESIGNATION:	Scheduled Monument	LIST ENTRY NUMBER:	1011720
CONDITION:	Extensive significant problems	TREND:	Declining
PRINCIPAL VULNERABILITY:	Arable ploughing	NEW ENTRY?:	No
OWNER TYPE:	Private	CONTACT:	David Kenny 01223 582760
SITE NAME:	Bowl barrow, known as Grinnel Hill, 260m SSE of	Lodge Cottage, Me	lbourn
DESIGNATION:	Scheduled Monument	LIST ENTRY NUMBER:	1011719
CONDITION:	Generally satisfactory but with significant localised problems	TREND:	Declining
PRINCIPAL VULNERABILITY:	Animal burrowing - extensive	NEW ENTRY?:	No
OWNER TYPE:	VNER TYPE: Private C		David Kenny 01223 582760
SITE NAME:	Five bowl barrows 790m north west of Chain Hou	ise, part of the Ove	r round barrow cemetery, Over
DESIGNATION:	Scheduled Monument	LIST ENTRY NUMBER:	1019874
CONDITION:	Extensive significant problems	TREND:	Declining
PRINCIPAL VULNERABILITY:	Arable ploughing	NEW ENTRY?:	No
OWNER TYPE:	Commercial company, multiple owners	CONTACT:	David Kenny 01223 582760
SITE NAME:	Three bowl barrows 380m south of Brownshill Sta Over	unch House, part c	of the Over round barrow cemetery,
DESIGNATION:	Scheduled Monument	LIST ENTRY NUMBER:	1019130
CONDITION:	Extensive significant problems	TREND:	Declining
PRINCIPAL VULNERABILITY:	Arable ploughing	NEW ENTRY?:	No
OWNER TYPE:	Commercial company, multiple owners	CONTACT:	David Kenny 01223 582760
SITE NAME:	Borough Hill: a large multivallate hillfort, Sawston		
DESIGNATION:	Scheduled Monument	LIST ENTRY NUMBER:	1009396
CONDITION:	Extensive significant problems	TREND:	Declining
PRINCIPAL VULNERABILITY:	Arable ploughing	NEW ENTRY?:	No
OWNER TYPE:	Commercial company, multiple owners	CONTACT:	David Kenny 01223 582760

PRIORITY CATEGORIES

Immediate risk of further rapid deterioration or loss of fabric; no А

- Immediate risk of further rapid deterioration or loss of fabric; solution agreed but not yet В
- implemented. C Slow decay; no solution agreed.

 D Slow decay; solution agreed but F not yet implemented.
 E Under repair or in fair to good repair, but no user identified; or under threat of vacancy with no obvious new user (applicable only to buildings capable of beneficial use) use).

Repair scheme in progress and (where applicable) end use or user identified; or functionally redundant buildings with new use agreed but not yet implemented.

NOTE Last year's priority category is shown in brackets (otherwise, New Entry is noted).

- CA Conservation Area LB Listed Building LPA Local Planning Authon NP National Park RPG Registered Park and 0 SM Scheduled Monumen UA Unitary Authority WHS World Heritage Site Conservation Area Listed Building Local Planning Authority National Park Registered Park and Garden Scheduled Monument

HERITAGE AT RISK 2021 / EAST OF ENGLAND / SOUTH CAMBRIDGESHIRE

SITE NAME:	Arrington Bridge Romano-British site, Shingay cum	Wendy / Whaddo	n	
DESIGNATION:	Scheduled Monument	LIST ENTRY NUMBER:	1006874	
CONDITION:	Generally unsatisfactory with major localised TREND: Declining problems		Declining	
PRINCIPAL VULNERABILITY:	Arable ploughing	NEW ENTRY?:	No	
OWNER TYPE:	Mixed, multiple owners	CONTACT:	David Kenny 01223 582760	
SITE NAME:	Wandlebury Camp: a multivallate hillfort, earlier ur formal garden remains, Stapleford	nivallate hillfort, Iro	n Age cemetery and 17th century	
DESIGNATION:	Scheduled Monument, 3 LBs	LIST ENTRY NUMBER:	1009395	
CONDITION:	Generally satisfactory but with significant localised problems	TREND:	Declining	
PRINCIPAL VULNERABILITY:	Scrub/tree growth	NEW ENTRY?:	No	
OWNER TYPE:	Mixed, multiple owners	CONTACT:	David Kenny 01223 582760	
SITE NAME:	Roman settlement south of Chronicle Hills, Whittl	esford / Thriplow a	nd Heathfield	
DESIGNATION:	Scheduled Monument	LIST ENTRY NUMBER:	1006794	
CONDITION:	Generally satisfactory but with significant localised problems	TREND:	Declining	
PRINCIPAL VULNERABILITY:	Arable ploughing	NEW ENTRY?:	No	
OWNER TYPE:	ER TYPE: Commercial company		David Kenny 01223 582760	
SITE NAME:	Duxford Airfield, Duxford/Whittlesford			
DESIGNATION:	Conservation Area, 35 LBs	NEW ENTRY?:	No	
CONDITION:	Very bad	TREND:	Improving	
VULNERABILITY:	Medium	CONTACT:	Celia Wignall (LPA) 01954 712907	
SITE NAME:	Fulbourn Hospital			
DESIGNATION:	Conservation Area	NEW ENTRY?:	No	
CONDITION:	Fair	TREND:	Deteriorating	
VULNERABILITY:	Medium	CONTACT:	Celia Wignall (LPA) 01954 712907	
SITE NAME:	Papworth Everard			
DESIGNATION:	Conservation Area, 6 LBs, SM	NEW ENTRY?:	No	
CONDITION:	Poor	TREND:	Deteriorating	
VULNERABILITY:	Medium	CONTACT:	Celia Wignall (LPA) 01954 712907	
SITE NAME:	Sawston			
DESIGNATION:	Conservation Area, 36 LBs, part in RPG grade II	NEW ENTRY?:	No	
CONDITION:	Very bad	TREND:	Deteriorating	
VULNERABILITY:	Low	CONTACT:	Celia Wignall (LPA) 01954 712907	
SITE NAME:	Waterbeach			
DESIGNATION:	Conservation Area, 14 LBs, part in SM	NEW ENTRY?:	No	
CONDITION:	Fair	TREND:	Deteriorating	
			U	

PRIORITY CATEGORIES

Immediate risk of further rapid deterioration or loss of fabric; no А

B Immediate risk of further rapid deterioration or loss of fabric; solution agreed.
 C Slow decay; no solution agreed.

 D Slow decay; solution agreed but F not yet implemented.
 E Under repair or in fair to good repair, but no user identified; or under threat of vacancy with no obvious new user (applicable only to buildings capable of beneficial use) use).

Repair scheme in progress and (where applicable) end use or user identified; or functionally redundant buildings with new use agreed but not yet implemented.

NOTE Last year's priority category is shown in brackets (otherwise, New Entry is noted).

- CA Conservation Area LB Listed Building LPA Local Planning Authon NP National Park RPG Registered Park and 0 SM Scheduled Monumen UA Unitary Authority WHS World Heritage Site Conservation Area Listed Building Local Planning Authority National Park Registered Park and Garden Scheduled Monument

SITE NAME:

DESIGNATION:

CONDITION:

OWNER TYPE:

PRIORITY CATEGORY:

LIST ENTRY NUMBER:

CENTRAL BEDFORDSHIRE (UA)



C18 house on site of Priory guesthouse with C13 medieval undercroft and some pre-Georgian cellars. The undercroft, SITE NAME: Priory House (Council Offices), High Street south, Dunstable built in Totternhoe stone, is subject to complex structural DESIGNATION Listed Building grade II*, CA movement and dampness issues. Excess surface water remains a significant agent of decay undermining the CONDITION: Very bad Totternhoe stone foundations and front wall causing OCCUPANCY: further instability. Historic England High Street Heritage Occupied/in use Action Grant awarded and Priory House will be repaired as PRIORITY CATEGORY: B (B) part of this scheme. OWNER TYPE: Local authority LIST ENTRY NUMBER: 1114593 Contact: Trudi Hughes 01223 582739

© Historic England



		5
SITE NAME:	Church of St Peter and All Saints, Battlesden	Medieval church of C13 origin with later additions and alterations. Rubble walls with later brick to both C18
DESIGNATION:	Listed Place of Worship grade I, RPG grade II	tower and modern parapets. Internal damp; black mould on walls which were only re-limewashed some four years ago. Various possible causes of damp can be identified.
CONDITION:	Very bad	The tower has received quite a lot of cementitious patch repairs, which is not a good combination with the soft
PRIORITY CATEGORY:	C (D)	clunch stone used for construction. The church does suffer
OWNER TYPE:	Religious organisation	from widespread damp and potential solutions and grants need to be explored.
LIST ENTRY NUMBER:	3 979	Contact: Trudi Hughes 01223 582739

Parish Church of St Edmund or

St James, Park Lane, Blunham Listed Place of Worship grade I,

CA

Very bad

1321759

A (New entry)

Religious organisation

© Historic England



© Historic England

			-
	SITE NAME:	Church of All Saints, Eyeworth	Parish church. CI4 with CI5 and CI9 additions; nave and
	DESIGNATION:	Listed Place of Worship grade I	aisle reworked C20. Repairs, involving renewal of nave roof and masonry repairs, funded by a National Lottery
	CONDITION:	Poor	Heritage Fund and Historic England Repair Grants for Places of Worship grant completed 2013. Nave roof
	PRIORITY CATEGORY:	A (A)	recovered in Zinc. The condition of the chancel masonry
	OWNER TYPE:	Religious organisation	on the south side remains a serious concern. Given the funding situation, a specification will be produced and
	LIST ENTRY NUMBER:	1137817	funding situation, a specification will be produced and grants sought for a package of works which makes the stonework safe.
			Stonework sale.

most urgent.

© Historic England

	SITE NAME:	Church of All Saints, The Grove, Houghton Conquest	Parish church, C14 with some late C19 restoration, particularly to chancel, by Sir GG Scott. Coursed ironstone
	DESIGNATION:	Listed Place of Worship grade I	rubble with ashlar dressings, mostly of Totternhoe stone. The building has been the subject of heritage crime. New
	CONDITION:	Very bad	three-ply felt roofing installed as short to medium term expedient repair. A plan to deal with priority masonry
	PRIORITY CATEGORY:	C (A)	works and then the longer term future of the roofs will be
	OWNER TYPE:	Religious organisation	developed.
	LIST ENTRY NUMBER:	39 9	Contact: Trudi Hughes 01223 582739

© Historic England

PRIORITY CATEGORIES

Immediate risk of further rapid deterioration or loss of fabric; no

- solution agreed. Immediate risk of further rapid В deterioration or loss of fabric; solution agreed but not yet implemented.
- С Slow decay; no solution agreed.

Slow decay; solution agreed but F not yet implemented.

D

Е

Under repair or in fair to good repair, but no user identified; or under threat of vacancy with no obvious new user (applicable only to buildings capable of beneficial use)

Repair scheme in progress and (where applicable) end use or user identified; or functionally redundant buildings with new use agreed but not yet implemented.

NOTE Last year's priority category is shown in brackets (otherwise, New Entry is noted).

Parish Church. C12 to C16, with C19 work. Coursed

dressings. Mainly ironstone and some limestone. John

South porch roof repaired through an Historic England

Contact: Trudi Hughes 01223 582739

Contact: Trudi Hughes 01223 582739

rubble with ashlar dressings, mainly ironstone with some limestone. Chancel rebuilt C13, Coursed rubble with ashlar

Donne, preacher and metaphysical poet was the Rector of Blunham 1621-31. High level masonry in poor condition,

Covid 19 emergency grant. Replacing South aisle lead roof

and related masonry work to the clerestory parapets are

- Conservation Area Listed Building CA
- LB I PA
- Local Planning Authority National Park NP
- Registered Park and Garden Scheduled Monument RPG
- SM
- ÍΙΑ Unitary Authority World Heritage Site ŴĤS

HERITAGE AT RISK 2021 / EAST OF ENGLAND / CENTRAL BEDFORDSHIRE (UA) SITE NAME:

DESIGNATION:

CONDITION:

OWNER TYPE:

PRIORITY CATEGORY:

LIST ENTRY NUMBER:



Parish church dating to C12 and half rebuilt 1875-6 by Sir Arthur Blomfield. Stonework of coursed ironstone with ashlar dressings and clay tile roofs. The clunch corner stones are decaying as well as the tracery to the south aisle chapel and vestry, render panels failing. High-level masonry problems and tower in need of repointing. The churchyard walls have been repaired. Interim protective works the tower, transept and porch roofs, rainwater goods and elsewhere were carried out from October 2019. Major repairs to the tower and transept will now go ahead after preliminary work.

© Historic England

land			Contact: Trudi Hughes 01223 582739
	SITE NAME:	Parish Church of St Leonard, Church End, Old Warden	Parish church, originally part of the endowment of Warden Abbey, C12 origins, predominantly C13, with C14, C15
	DESIGNATION:	Listed Place of Worship grade I, CA	and C16 details, reworked mid and late C19. Mainly of brown cobblestones with limestone dressings, later work in red brick and coursed limestone. Interior: C16, C17 and
	CONDITION:	Very bad	C18 carved woodwork, mainly Flemish and English, collected by Robert Henley 3rd Lord Ongley, installed
	PRIORITY CATEGORY:	A (A)	1841. All the roofs except the Chancel roof covering, are in
	OWNER TYPE:	Religious organisation	a poor state. A merlon on the south side of the Tower collapsed. Dampness is putting the interior fittings at risk.
	LIST ENTRY NUMBER:	1274774	Parish Architect reviewing priorities.
land			Contact: Trudi Hughes 01223 582739

Church of St Mary the Virgin,

Listed Place of Worship grade

Church Road, Meppershall

Religious organisation

II*, CA

B (B)

Very bad

1312589

Parish church. CI4 and CI5 details, but extensively SITE NAME Parish Church of St Margaret, reworked 1879-80 by Burton and Wood. Coursed Higham Gobion, Shillington ironstone and cobblestones, with ashlar dressings. Gabled DESIGNATION: Listed Place of Worship grade II* clay tile roofs. Chancel, nave, narrow north aisle, west tower. The chancel has two-stage buttresses to angles and CONDITION: Very bad to north and south walls. Comprehensive cracking in nave PRIORITY CATEGORY: and chancel internally; evidence of past structural repairs A (A) externally. Awaiting Engineer's report to inform future OWNER TYPE: Religious organisation discussions. Revised plan of action to be agreed following receipt of new quinquennial inspection report. LIST ENTRY NUMBER: 1113758

Contact: Trudi Hughes 01223 582739

© Historic England

© Historic Engla

SITE NAME: Church of St Peter, Church Lane, Wrestlingworth, Wrestlingworth and Cockayne Hatley Hatley Parish church. Cl2 origins, with additions Cl3, Cl4, Cl5 and Cl9. Rubble walls, m and ironstone with some fragments of Cl Ashlar dressings, mostly of clunch. Slate r	ixture of cobbles 12 masonry. oofs. Chancel,
DESIGNATION: Listed Place of Worship grade I, CA	r found not to be an
CONDITION: Very bad 2019. South aisle damaged by leaks when firestorm. Repairs started in May 2021. R	temporary refit
PRIORITY CATEGORY: F (D) turret will begin summer 2021. Other pri	orities from 2017
toric England OWNER TYPE: Religious organisation QI report may be addressed.	
LIST ENTRY NUMBER: 1321637 Contact: Trudi Hughes 01223 582739	

SITE NAME:	A ringwork and bailey castle, ring ditch and enclosures east of Brookland Farm, Biggleswade		
DESIGNATION:	Scheduled Monument	LIST ENTRY NUMBER:	1010115
CONDITION:	Generally unsatisfactory with major localised problems	TREND:	Declining
PRINCIPAL VULNERABILITY:	Metal detecting - unlicensed	NEW ENTRY?:	No
OWNER TYPE:	Commercial company	CONTACT:	David Kenny 01223 582760

PRIORITY CATEGORIES

Immediate risk of further rapid deterioration or loss of fabric; no

D

Е

- solution agreed. Immediate risk of further rapid В deterioration or loss of fabric; solution agreed but not yet implemented.
- C Slow decay; no solution agreed.

Slow decay; solution agreed but F not yet implemented.

Under repair or in fair to good repair, but no user identified; or under threat of vacancy with no obvious new user (applicable only to buildings capable of beneficial use)

Repair scheme in progress and (where applicable) end use or user identified; or functionally redundant buildings with new use agreed but not yet implemented.

NOTE Last year's priority category is shown in brackets (otherwise, New Entry is noted).

ABBREVIATIONS

WHS

- Conservation Area Listed Building CA
- LB I PA
 - Local Planning Authority National Park
- NP
- RPG Registered Park and Garden Scheduled Monument SM
- UÁ
 - Unitary Authority World Heritage Site

HERITAGE AT RISK 2021 / EAST OF ENGLAND / CENTRAL BEDFORDSHIRE (UA) / BRAINTREE

OWNER TYPE:

SITE NAME:

LIST ENTRY NUMBER:

SITE NAME:	Ringwork at The Round House, Brogborough Park Farm, Brogborough			
DESIGNATION:	Scheduled Monument, LB grade II		LIST ENTRY NUMBER:	1013016
CONDITION:	Generally unsatisfactory with major localised problems		TREND:	Declining
PRINCIPAL VULNERABILITY:	Visitor erosion -	limited/localised	NEW ENTRY?:	No
OWNER TYPE:	Commercial com	npany	CONTACT:	Will Fletcher 01223 582710
SITE NAME:	Moated site at Iv	y Hall, Cranfield		
DESIGNATION:	Scheduled Monu	ment	LIST ENTRY NUMBER:	1009592
CONDITION:	Generally unsatisfactory with major localised problems		TREND:	Declining
PRINCIPAL VULNERABILITY:	Arable ploughing		NEW ENTRY?:	No
OWNER TYPE:	Private		CONTACT:	David Kenny 01223 582760
SITE NAME:	Totternhoe Castle: a motte and bailey castle, medieval quarries and cultivation terraces, To			ultivation terraces, Totternhoe
DESIGNATION:	Scheduled Monu	ment	LIST ENTRY NUMBER:	1020772
CONDITION:	Generally satisfac problems	Generally satisfactory but with significant localised problems		Declining
PRINCIPAL VULNERABILITY:	Visitor erosion -	extensive	NEW ENTRY?:	No
OWNER TYPE:	Local authority		CONTACT:	David Kenny 01223 582760
N AN	SITE NAME:	lckwell Bury, Northill / Old Warden	A landscape park comprising late C17 walled garde late C18/early C19 pleasure grounds, parkland and woodland surrounding the former Ickwell Bury Ma destroyed in 1937 and subsequently rebuilt attache C17 stable block. The site was divided across mult ownerships following sale of the estate in 1924. Th resulting differential management affects legibility o overall landscape design and condition of individual	
The State	DESIGNATION:	Registered Park and Garden grade II, 9 LBs, SM, 3 CAs		
Pro-	CONDITION:	Generally unsatisfactory with major localised problems		
	VULNERABILITY:	Medium	landscape feature	es, such as the 2-kilometre-long vista
	TREND:	Declining	extending north west from the house. The site requ holistic strategy and coordinated management.	
© Historic England	NEW ENTRY?:	Yes		

ESSEX

BRAINTREE

Codham Mill and Mill House,

Mixed, multiple owners

1000577

A timber-framed water mill with an integral dwelling nill building is ry and nilling the site is s, machinery ontinuing monitoring.

Contact: Christopher Laine 07780 545 979

© Historic England

			thought to date to the mid-late C18. The mill bui
	DESIGNATION:	Listed Building grade II*	little altered, and retains its water wheel, primary secondary gearing and the great majority of its m
	CONDITION:	Poor	machinery. The water management system on the also unaltered making this ensemble of buildings,
	OCCUPANCY: PRIORITY CATEGORY:	Vacant/not in use	and watercourses an extremely rare survival. Co
		C (C)	concern over condition of mill. Local Authority n
OWNER TYPE:	Private		
	LIST ENTRY NUMBER:	1123325	Contact: Sheila Stones 01223 582716

PRIORITY CATEGORIES

- Immediate risk of further rapid deterioration or loss of fabric; no А
- solution agreed. Immediate risk of further rapid deterioration or loss of fabric; В solution agreed but not yet implemented.
- C Slow decay; no solution agreed.

D

Е

Slow decay; solution agreed but F not yet implemented. Under repair or in fair to good repair, but no user identified; or under threat of vacancy with no obvious new user (applicable only to buildings capable of beneficial use) use).

Repair scheme in progress and (where applicable) end use or user identified; or functionally redundant buildings with new use agreed but not yet implemented.

NOTE Last year's priority category is shown in brackets (otherwise, New Entry is noted).

- CA LB
- LPA NP RPG SM
- Conservation Area Listed Building Local Planning Authority National Park

 - Registered Park and Garden Scheduled Monument
- UA WHS Unitary Authority World Heritage Site

HERITAGE AT RISK 2021 / EAST OF ENGLAND / BRAINTREE / BRENTWOOD

	SITE NAME:	Parish Church of St Mary Magdalene, High Street, Wethersfield	Mainly C12 to early C15 altered in C18, restored in C19. Flint and pebble rubble with dressings of limestone and clunch, roofed with red clay tiles, felt and lead. The nave is
	DESIGNATION:	Listed Place of Worship grade I, CA	covered with felt roofing which is beyond its design life and showing extensive signs of leakage. There is a complete late C15 camber beam roof immediately below with extensive
	CONDITION:	Poor	evidence of water ingress. North aisle roof is also leaking onto medieval wall fabric and monuments.
	PRIORITY CATEGORY:	C (C)	onto medieval wai labre and monuments.
	OWNER TYPE:	Religious organisation	
) Historic England	LIST ENTRY NUMBER:	1337860	Contact: Trudi Hughes 01223 582739

SITE NAME: Silver End DESIGNATION: Conservation Area, 22 LBs CONDITION: Poor TREND: No significant change				
CONDITION: Extensive significant problems TREND: Declining PRINCIPAL VULNERABILITY: Arable ploughing NEW ENTRYP: No OWNER TYPE: Private, multiple owners CONTACT: David Kenny 01223 582760 SITE NAME: Sible Hedingham South (Swan Street), Sible Hedingham Declining DESIGNATION: Conservation Area, 46 LBs NEW ENTRYP: No CONDITION: Poor TREND: No significant change VULNERABILITY: High CONTACT: Emma Goodings (LPA) 01376 55252 SITE NAME: Silver End NEW ENTRYP: No DESIGNATION: Conservation Area, 22 LBs NEW ENTRYP: No CONDITION: Poor TREND: No significant change	SITE NAME:	Circular cropmark at Ferriers Farm, 190m	south west of Hill Farm, Bu	ures Hamlet
PRINCIPAL VULNERABILITY: Arable ploughing NEW ENTRY?: No OWNER TYPE: Private, multiple owners CONTACT: David Kenny 01223 582760 SITE NAME: Sible Hedingham South (Swan Street), Sible Hedingham David Kenny 01223 582760 SITE NAME: Conservation Area, 46 LBs NEW ENTRY?: No CONDITION: Poor TREND: No significant change VULNERABILITY: High CONTACT: Emma Goodings (LPA) 01376 55252 SITE NAME: Silver End Image: Contact: Emma Goodings (LPA) 01376 55252 SITE NAME: Conservation Area, 22 LBs NEW ENTRY?: No CONDITION: Poor TREND: No significant change	DESIGNATION:	Scheduled Monument	LIST ENTRY NUMBER:	1010501
OWNER TYPE:Private, multiple ownersCONTACT:David Kenny 01223 582760Sitte NAME:Sible Hedingham South (Swan Street), Sible HedinghamNEW ENTRY?:NoDESIGNATION:Conservation Area, 46 LBsNEW ENTRY?:NoCONDITION:PoorTREND:No significant changeVULNERABILITY:HighCONTACT:Emma Goodings (LPA) 01376 55252Sitte NAME:Silver EndSilver EndDESIGNATION:Conservation Area, 22 LBsNEW ENTRY?:NoCONDITION:PoorTREND:No significant change	CONDITION:	Extensive significant problems	TREND:	Declining
Site NAME: Sible Hedingham South (Swan Street), Sible Hedingham DESIGNATION: Conservation Area, 46 LBs NEW ENTRY?: No CONDITION: Poor TREND: No significant change VULNERABILITY: High CONTACT: Emma Goodings (LPA) 01376 55252 SITE NAME: Silver End NEW ENTRY?: No DESIGNATION: Conservation Area, 22 LBs NEW ENTRY?: No CONDITION: Poor TREND: No significant change	PRINCIPAL VULNERABILITY:	Arable ploughing	NEW ENTRY ?:	No
DESIGNATION: Conservation Area, 46 LBs NEW ENTRY?: No CONDITION: Poor TREND: No significant change VULNERABILITY: High CONTACT: Emma Goodings (LPA) 01376 55252 SITE NAME: Silver End NEW ENTRY?: No DESIGNATION: Conservation Area, 22 LBs NEW ENTRY?: No CONDITION: Poor TREND: No significant change	OWNER TYPE:	Private, multiple owners	CONTACT:	David Kenny 01223 582760
CONDITION:PoorTREND:No significant changeVULNERABILITY:HighCONTACT:Emma Goodings (LPA) 01376 55252SITE NAME:Silver EndVULNERABILITY:NoDESIGNATION:Conservation Area, 22 LBsNEW ENTRY:NoCONDITION:PoorTREND:No significant change	SITE NAME:	Sible Hedingham South (Swan Street), Sible	e Hedingham	
VULNERABILITY: High CONTACT: Emma Goodings (LPA) 01376 55252 SITE NAME: Silver End DESIGNATION: Conservation Area, 22 LBs NEW ENTRY?: No CONDITION: Poor TREND: No significant change	DESIGNATION:	Conservation Area, 46 LBs	NEW ENTRY ?:	No
SITE NAME: Silver End Designation: Conservation Area, 22 LBs CONDITION: Poor TREND: No significant change	CONDITION:	Poor	TREND:	No significant change
DESIGNATION: Conservation Area, 22 LBs NEW ENTRY: No CONDITION: Poor TREND: No significant change	VULNERABILITY: High		CONTACT:	Emma Goodings (LPA) 01376 552525
CONDITION: Poor TREND: No significant change	SITE NAME:	Silver End		
	DESIGNATION:	Conservation Area, 22 LBs	NEW ENTRY ?:	No
VULNERABILITY: High CONTACT: Emma Goodings (LPA) 01376 55252	CONDITION:	Poor	TREND:	No significant change
	VULNERABILITY:	High	CONTACT:	Emma Goodings (LPA) 01376 552525

BRENTWOOD

© I

	SITE NAME:	Chantry Chapel and Mausoleum, Thorndon Park	Mid C19 private Roman Catholic chapel and mausoleum of the Petre family with a polychrome Gothic Revival interior.
	DESIGNATION:	Listed Building grade II*, RPG grade II*, CA	Designed by William Wardell and located south west of Thorndon Hall (now flats). Historic England Repair Grants for Heritage at Risk grants were offered towards three
NEXT AND ADDRESS	CONDITION:	Poor	phases of external repairs to the masonry and roofs, but an extensive programme of window repair and internal
	OCCUPANCY:	Vacant/not in use	conservation is still needed. The Historic Chapels Trust
	PRIORITY CATEGORY:	C (C)	now own the building and plan to return it to use in connection with the opening of the adjoining burial ground.
terest	OWNER TYPE:	Private	
	LIST ENTRY NUMBER:	1293260	Contact: Trudi Hughes 01223 582739



Ruined remains of Augustinian priory, founded c1150, SITE NAME: Thoby Priory ruins, Thoby Lane, Mountnessing comprising south wall of presbytery and south nave arcade. The buried archaeological remains secured as part of a Scheduled Monument and Listed housing scheme. Opportunities for improved monument DESIGNATION: Building grade II management. No progress on repair of wall. CONDITION: Poor OCCUPANCY: Part occupied/part in use PRIORITY CATEGORY: A (A) OWNER TYPE: Private LIST ENTRY NUMBER: 1005560 and 1293183 Contact: Jess Tipper 01223 582769

© Historic England

© Historic England

PRIORITY CATEGORIES

- Immediate risk of further rapid deterioration or loss of fabric; no А
- solution agreed. Immediate risk of further rapid deterioration or loss of fabric; В solution agreed but not yet implemented.
- C Slow decay; no solution agreed.
- Slow decay; solution agreed but F not yet implemented.

D

Е

Under repair or in fair to good repair, but no user identified; or under threat of vacancy with no obvious new user (applicable only to buildings capable of beneficial use).

Repair scheme in progress and (where applicable) end use or user identified; or functionally redundant buildings with new use agreed but not yet implemented.

NOTE Last year's priority category is shown in brackets (otherwise, New Entry is noted).

- CA
- LB LPA
- Conservation Area Listed Building Local Planning Authority National Park NP RPG
- Registered Park and Garden Scheduled Monument SM
- UA Unitary Authority WHS World Heritage Site

HERITAGE AT RISK 2021 / EAST OF ENGLAND / BRENTWOOD / CHELMSFORD

	SITE NAME:	Church of St Paul, Mores Lane, Brentwood	Parish church 1878, by EC Lee. Flint walls with stone dressings. Leaking iron gutters on stone stringcourses
1	DESIGNATION:	Listed Place of Worship grade II	starting to cause failure in stone. Evidence of active leakage. Much Bath stone in evidence, some of which appears to be
	CONDITION:	Poor	of poor quality and particularly susceptible to decay due to excess moisture. In 2016 the Parish succeeded in obtaining
	PRIORITY CATEGORY:	C (C)	a Listed Places of Worship Roof Repairs Grant for re-
	OWNER TYPE:	Religious organisation	roofing but much decaying stonework remains. Parish considering potential sources for future grants.
	LIST ENTRY NUMBER:	1207545	Contact: Trudi Hughes 01223 582739

© Historic England

	SITE NAME:	Warley Place	The evocative remains of the significant wild and natural
	DESIGNATION:	Registered Park and Garden grade II, LB grade II, 2 CAs	garden created between 1875 and 1934 by the famed horticulturalist Ellen Willmott. Following Willmott's death, the house was demolished and the gardens fell into
	CONDITION:	Extensive significant problems	dereliction. The site remains in single private ownership with the core leased since 1977 by the Essex Wildlife Trust
	VULNERABILITY:	High	and managed as a nature reserve with the help of a
	TREND:	Declining	dedicated group of volunteers. A Conservation Management Plan exists and requires implementation, with
-	NEW ENTRY?:	Yes	numerous ruinous structures surviving from Willmott's garden needing urgent repairs to save them being lost.
	OWNER TYPE:	Private	
	LIST ENTRY NUMBER:	1000746	Contact: Christopher Laine 07780 545 979

CHELMSFORD

© Historic England

man	SITE NAME:	Church of St Andrew, Church Road, Boreham	Late CII or CI2 tower, CI4 clerestory and south aisle; CI5 north aisle and S porch. S chancel chapel rebuilt in
1	DESIGNATION:	Listed Place of Worship grade I, CA	C19. Restored by Chancellor, 1868-1912; further work by Nutt 1924. Inspection November 2020 revealed loss of bearings and rots in C15 N aisle roof and detachment of
	CONDITION:	Very bad	parts of lath and plaster ceiling. Access to N aisle prohibited for safety; scaffolding installed. Parish working
and the second	PRIORITY CATEGORY:	A (New entry)	on securing urgent funding for repairs and reordering which
	OWNER TYPE:	Religious organisation	will include an application to the National Lottery Heritage Fund.
	LIST ENTRY NUMBER:	1122215	Contact: Trudi Hughes 01223 582739

Church of St Michael, The

Listed Place of Worship grade

Street, Roxwell

Religious organisation

Danbury Park, Danbury /

Registered Park and Garden

grade II, 2 LBs, SM, part in CA

Generally unsatisfactory with

major localised problems

Mixed, multiple owners

II*, CA

A (A)

Very bad

1235784

Sandon

High

No

Declining

1000739

© Agreed in email reply from A Wood dated 19-01-2021

SITE NAME:

DESIGNATION:

CONDITION

OWNER TYPE:

TREND:

NEW ENTRY?:

OWNER TYPE:

LIST ENTRY NUMBER:

PRIORITY CATEGORY:

LIST ENTRY NUMBER:

St Michael's Roxwell is a medieval church of probable C14 date but much restored in C19. Flint rubble with stone dressings, tiled roofs, timber porch and bell turret, shingled spire. The roof tiling has loosened and tiles are slipping. Evidence of continuing internal leakage. Roofs investigated and priority areas established. Parish working on a phased programme of repair and wider engagement, envisaging a National Lottery Heritage Fund bid late in 2021.

Contact: Trudi Hughes 01223 582739

Mid C19 gardens created for the Bishops of Rochester, focussed on the early C19 Danbury Palace and set with a CI6-CI8 landscape park developed by the Mildmay, Fytche and Round families from an earlier medieval deer park. The site is divided between multiple owners, resulting in differential management, obstructed views and fragmentation of the designed landscape. Numerous features, such as the icehouse, ha-ha, lakes, and Lime Avenue are deteriorating. An historic landscape survey exists, but a shared vision and strategy for improved management across the whole site is required.

Contact: Christopher Laine 07780 545 979

PRIORITY CATEGORIES

- Immediate risk of further rapid deterioration or loss of fabric; no
- solution agreed. Immediate risk of further rapid В deterioration or loss of fabric; solution agreed but not yet implemented.
- C Slow decay; no solution agreed.
- Slow decay; solution agreed but F not yet implemented. D Е Under repair or in fair to good
 - repair, but no user identified; or under threat of vacancy with no obvious new user (applicable only to buildings capable of beneficial use)
- Repair scheme in progress and (where applicable) end use or user identified; or functionally redundant buildings with new use agreed but not yet implemented.
- NOTE Last year's priority category is shown in brackets (otherwise, New Entry is noted).

ABBREVIATIONS

- Conservation Area Listed Building CA LB
- LPA
- Local Planning Authority National Park NP
- RPG
- Registered Park and Garden Scheduled Monument SM
- UA Unitary Authority World Heritage Site WHS

The state	SITE NAME:
	DESIGNATION:
	CONDITION:
n n.	VULNERABILITY:
- Control of the second s	

© Historic England

© Historic England

HERITAGE AT RISK 2021 / EAST OF ENGLAND / CHELMSFORD / COLCHESTER

SITE NAME:	West End		
DESIGNATION:	Conservation Area, 3 LBs	NEW ENTRY?:	No
CONDITION:	Very bad	TREND:	No significant change
VULNERABILITY:	Low	CONTACT:	Michael Hurst (LPA) 01245 606739

COLCHESTER

	SITE NAME:	Ruins of Church of St Mary, North of Birch Hall, Birch	Small Norman church dated to C12. No longer used for worship. Now a roofless ruin with some structural
	DESIGNATION:	Scheduled Monument and Listed Building grade II*	problems. Principally, the unconsolidated flint rubble walling is at risk. There is currently no public access to the site. A Conservation Management Plan has been
A HOLD	CONDITION:	Very bad	completed, but no repair scheme has been agreed.
The second	OCCUPANCY:	N/A	
	PRIORITY CATEGORY:	C (C)	
	OWNER TYPE:	Private	
© Historic England	LIST ENTRY NUMBER:	1002144 and 1110898	Contact: David Kenny 01223 582760



Municipal Water Tower Monumental water tower, C19, decommissioned in the SITE NAME: "Jumbo", Balkerne Passage, Colchester 1980s. Redundant building and local landmark. A feasibility study has been undertaken by the Colchester and North East Essex Building Preservation Trust, and they have DESIGNATION: Listed Building grade II*, CA developed a project with the aim of securing repair and future publicly beneficial use. A condition survey has been completed in 2021 with Historic England Repair Grants for CONDITION: Very bad OCCUPANCY: Vacant/not in use Heritage at Risk. PRIORITY CATEGORY: C (C) OWNER TYPE: Commercial company LIST ENTRY NUMBER: 1123669 Contact: Domenico D'Alessandro 01223 582742

© Essex County Council

	LIST ERVICE THOMBER.	1125007	Contact. Domenico D Alessandro 01223 302/42
	SITE NAME:	Barn south of Marks Tey Hall, Hall Chase, Barn south of Marks Tey Hall, A12, Marks Tey	A timber-framed barn of three bays with brick nogging infill and a clay tiled roof. Internally a crown post roof is in complete condition and two shuttered windows survive
	DESIGNATION:	Listed Building grade II*	with the sliders in situ. The original purpose of the building is uncertain but the first floor was fitted out and used as a
	CONDITION:	Poor	granary at an early date. The building is now in a poor state of repair. Rotten timbers, missing tiles, concrete rendering
	OCCUPANCY:	Vacant/not in use	and lack of rainwater goods contribute to its condition.
	PRIORITY CATEGORY:	C (C)	The building has been sheeted, propped and mothballed. Discussions with owner and the Local Authority are
	OWNER TYPE:	Private	ongoing.
	LIST ENTRY NUMBER:	1224577	Contact: Sheila Stones 01223 582716



THE ADDRESS OF THE AD	SITE NAME:	Church of St Peter, North Hill, Colchester	C15 church, re-modelled C17 and with C19 alterations. Stone rubble with brick west tower of 1758, the upper two
	DESIGNATION:	Listed Place of Worship grade II*, CA	stages of which have rusticated quoins. The high-level stonework is in fair condition. Perimeter gutters are undersized and below ground drainage is inadequate.
	CONDITION:	Very bad	Movement in north porch. Plaster fall internally due to damp ingress. Nave and chancel roofs in need of very
	PRIORITY CATEGORY:	B (B)	urgent repair. The congregation launched a major
	OWNER TYPE:	Religious organisation	regeneration project in 2019 to address repairs and greater use. Working on reprioritising scheme.
	LIST ENTRY NUMBER:	1123570	Contact: Trudi Hughes 01223 582739

© Historic England

PRIORITY

© Historic England

CATEGORIES		
ate risk of further rapid	D	S

Е

- Immediate risk of further rapid deterioration or loss of fabric; no А
- solution agreed. Immediate risk of further rapid deterioration or loss of fabric; В solution agreed but not yet implemented.
- C Slow decay; no solution agreed.
- Slow decay; solution agreed but $\ \ F$ not yet implemented.
- Under repair or in fair to good repair, but no user identified; or under threat of vacancy with no obvious new user (applicable only to buildings capable of beneficial use).

Repair scheme in progress and (where applicable) end use or user identified; or functionally redundant buildings with new use agreed but not yet implemented.

NOTE Last year's priority category is shown in brackets (otherwise, New Entry is noted).

- CA
- Conservation Area Listed Building Local Planning Authority National Park LB LPA
- NP
- RPG
- Registered Park and Garden Scheduled Monument SM
- UA Unitary Authority WHS World Heritage Site

HERITAGE AT RISK 2021 / EAST OF ENGLAND / COLCHESTER / EPPING FOREST

SITE NAME:	Tudor blockhouse 300m south of Mersea Stone, East Mersea		
DESIGNATION:	Scheduled Monument	LIST ENTRY NUMBER:	1013832
CONDITION:	Extensive significant problems	TREND:	Declining
PRINCIPAL VULNERABILITY:	Coastal erosion	NEW ENTRY?:	Yes
OWNER TYPE:	Local authority	CONTACT:	Jess Tipper 01223 582769
SITE NAME:	Roman villa 450m south of Warren's Farm, Grea	it Tey	
DESIGNATION:	Scheduled Monument	LIST ENTRY NUMBER:	1013516
CONDITION:	Extensive significant problems	TREND:	Declining
PRINCIPAL VULNERABILITY:	Arable ploughing	NEW ENTRY ?:	No
OWNER TYPE:	Commercial company	CONTACT:	David Kenny 01223 582760
SITE NAME:	Remains of St Mary the Virgin's Church, Virley		
DESIGNATION:	Scheduled Monument, LB grade II	LIST ENTRY NUMBER:	1019880
CONDITION:	Generally unsatisfactory with major localised problems	TREND:	Declining
PRINCIPAL VULNERABILITY:	Deterioration - in need of management	NEW ENTRY?:	No
OWNER TYPE:	Religious organisation	CONTACT:	David Kenny 01223 582760
SITE NAME:	Birch		
DESIGNATION:	Conservation Area, 6 LBs	NEW ENTRY?:	No
CONDITION:	Very bad	TREND:	Deteriorating
VULNERABILITY:	High	CONTACT:	Simon Cairns (LPA) 01206 508650

EPPING FOREST



SITE NAME:	Essex Redoubt at Ongar Radio Station, Bobbingworth / North Weald Bassett	Late C19 redoubt consisting of early concrete structures and associated earthworks. Buildings at risk from failure of concrete and vandalism. Discussions with the owners and
DESIGNATION:	Scheduled Monument	Local Planning Authority have centred on proposals to commission a Conservation Management Plan for beneficial
CONDITION:	Poor	re-use of the site as an outdoor activity centre in the context of local development proposals. These discussions
OCCUPANCY:	Vacant/not in use	have stalled and there has been no further progress.
PRIORITY CATEGORY:	C (C)	
OWNER TYPE:	Commercial company	
LIST ENTRY NUMBER:	1018456	Contact: Jess Tipper 01223 582769





© Epping Forest District Council

1	SITE NAME:	Littlebury Farmhouse, Romford Road, Stanford Rivers	rd Timber-framed house of c1540 and earlier. A lean-to roof is not watertight and is in poor condition. The timber fram is protected by ply sheeting. The building remains unoccupied and although gutters have been cleared and vegetation cut back its condition continues to deteriorate. Discussions with owner and the Local Planning Authority are ongoing.
	DESIGNATION:	Listed Building grade II*	unoccupied and although gutters have been cleared and
- Shine	CONDITION:	Poor	
	OCCUPANCY:	Vacant/not in use	ι,
	PRIORITY CATEGORY:	C (C)	
	OWNER TYPE:	Private	
	LIST ENTRY NUMBER:	1306771	Contact: Sheila Stones 01223 582716

PRIORITY CATEGORIES

- Immediate risk of further rapid deterioration or loss of fabric; no А
- Immediate risk of further rapid deterioration or loss of fabric; solution agreed but not yet В implemented.
- C Slow decay; no solution agreed.

 D Slow decay: solution agreed but F not yet implemented.
 E Under repair or in fair to good repair, but no user identified; or under threat of vacancy with no obvious new user (applicable only to buildings capable of beneficial use) use).

Repair scheme in progress and (where applicable) end use or user identified; or functionally redundant buildings with new use agreed but not yet implemented.

NOTE Last year's priority category is shown in brackets (otherwise, New Entry is noted).

- CA LB LPA NP RPG SM
- Conservation Area Listed Building Local Planning Authority National Park Registered Park and Garden Scheduled Monument
- UA Unitary Authority WHS World Heritage Site

HERITAGE AT RISK 2021 / EAST OF ENGLAND / EPPING FOREST

Historic England	SITE NAME:	Grand Magazine, Waltham Abbey Royal Gunpowder Mills, Waltham Abbey	C19 rectangular, barrel-vaulted brick structure with a smaller barrel-vaulted west 'transept'. Masonry has collapsed and there is extensive vegetation growth.
	DESIGNATION:	Scheduled Monument, 2 LBs, part in CA	Cracking is evident throughout the structure, with flattening to the head of the vault and extensive moisture ingress. A programme of tree clearance around the
	CONDITION:	Poor	structure has been completed and repair proposals should be addressed once the future management of the site is
	OCCUPANCY:	Vacant/not in use	clarified.
	PRIORITY CATEGORY:	D (D)	
	OWNER TYPE:	Charity (heritage)	
	LIST ENTRY NUMBER:	1016618	Contact: David Kenny 01223 582760



© His

Royal Gun Waltham A	Quinan Stove, Waltham Abbey Royal Gunpowder Mills, Waltham Abbey	A technologically innovative building of 1935. Eighteen bays in length with steel hooped frames and longitudinal purlins. There is extensive evidence of steelwork corrosion and the	
	DESIGNATION:	Scheduled Monument, 2 LBs, part in CA	roof and windows are deteriorating. Historic England Heritage at Risk Grant accepted in July 2018 and a project development phase to identify a suitable conservation
	CONDITION:	Very bad	strategy was successfully completed in 2019. Trials for repairs completed. Further more detailed evaluation
-R-	OCCUPANCY:	Vacant/not in use	required to establish most appropriate and viable
PRIORITY CATEGORY: OWNER TYPE: LIST ENTRY NUMBER:	PRIORITY CATEGORY:	B (B)	conservation option.
	Charity (heritage)		
	1016618	Contact: David Kenny 01223 582760	



-	SITE NAME:	Willingale Road, Fyfield re-used Roman materials, but displaying pr	Parish church dated to C12. Central tower incorporating re-used Roman materials, but displaying problems with
	DESIGNATION:	Listed Place of Worship grade II*	eroded quoins and open joints.
	CONDITION:	Poor	
	PRIORITY CATEGORY:	A (A)	
AL.	OWNER TYPE:	Religious organisation	
	LIST ENTRY NUMBER:	1337250	Contact: Trudi Hughes 01223 582739

© Historic England

© Historic England

SITE NAME:	A London mobilisation centre known as the North	Weald Redoubt, E	Bobbingworth / North Weald Bassett
DESIGNATION:	Scheduled Monument	LIST ENTRY NUMBER:	1018456
CONDITION:	Extensive significant problems	TREND:	Declining
PRINCIPAL VULNERABILITY:	Vandalism	NEW ENTRY?:	No
OWNER TYPE:	Commercial company, multiple owners	CONTACT:	Jess Tipper 01223 582769
SITE NAME:	Waltham Abbey Royal Gunpowder Factory, Walth	am Abbey	
DESIGNATION:	Scheduled Monument, 2 LBs, part in CA	LIST ENTRY NUMBER:	1016618
CONDITION:	Generally satisfactory but with significant localised problems	TREND:	Declining
PRINCIPAL VULNERABILITY:	Development requiring planning permission	NEW ENTRY ?:	No
OWNER TYPE:	Other not for profit group	CONTACT:	David Kenny 01223 582760
SITE NAME:	Lower Sheering, Sheering		
DESIGNATION:	Conservation Area, 4 LBs	NEW ENTRY?:	No
CONDITION:	Very bad	TREND:	Deteriorating
VULNERABILITY:	High	CONTACT:	Maria Kitts (LPA) 01992 564358

PRIORITY CATEGORIES

Immediate risk of further rapid deterioration or loss of fabric; no А

- Immediate risk of further rapid deterioration or loss of fabric; solution agreed but not yet В
- implemented. C Slow decay; no solution agreed.

 D Slow decay; solution agreed but F not yet implemented.
 E Under repair or in fair to good repair, but no user identified; or under threat of vacancy with no obvious new user (applicable only to buildings capable of beneficial use) use).

Repair scheme in progress and (where applicable) end use or user identified; or functionally redundant buildings with new use agreed but not yet implemented.

NOTE Last year's priority category is shown in brackets (otherwise, New Entry is noted).

- CA Conservation Area LB Listed Building LPA Local Planning Authon NP National Park RPG Registered Park and 0 SM Scheduled Monumen UA Unitary Authority WHS World Heritage Site
 - Conservation Area Listed Building Local Planning Authority National Park Registered Park and Garden Scheduled Monument

HERITAGE AT RISK 2021 / EAST OF ENGLAND / EPPING FOREST / HARLOW / MALDON

SITE NAME:	Nazeing and South Roydon, Nazeing / Roydon		
DESIGNATION:	Conservation Area, 49 LBs, SM	NEW ENTRY?:	No
CONDITION:	Optimal	TREND:	Deteriorating
VULNERABILITY:	High	CONTACT:	Maria Kitts (LPA) 01992 564358
SITE NAME:	Royal Gunpowder Factory, Waltham Abbey, V	Valtham Abbey	
DESIGNATION:	Conservation Area, 21 LBs, part in SM	NEW ENTRY?:	No
CONDITION:	Poor	TREND:	Deteriorating
VULNERABILITY:	Medium	CONTACT:	Maria Kitts (LPA) 01992 564358
SITE NAME:	Waltham Abbey		
DESIGNATION:	Conservation Area, 49 LBs, SM	NEW ENTRY ?:	No
CONDITION:	Very bad	TREND:	No significant change
VULNERABILITY:	Medium	CONTACT:	Maria Kitts (LPA) 01992 564358
HARLOW			
SITE NAME:	Roman villa 500m north east of Harlowbury		
DESIGNATION:	Scheduled Monument	LIST ENTRY NUMBER:	1014738
CONDITION:	Extensive significant problems	TREND:	Declining
PRINCIPAL VULNERABILITY:	Arable ploughing	NEW ENTRY ?:	No
OWNER TYPE:	Mixed, multiple owners	CONTACT:	David Kenny 01223 582760

MALDON

	SITE NAME:	Creeksea Place, Ferry Road, Creeksea, Burnham-on-Crouch	Former Elizabethan courtyard house completed 1569, South range demolished 1740; east range rebuilt in C19.
	DESIGNATION:	Listed Building grade II*	Fine original garden walls and gateways. The house suffered from major structural problems and was extensively
	CONDITION:	Poor	propped. Historic England Repair Grant for Heritage at Risk awarded 2019. Final phase of urgent repairs and
	OCCUPANCY:	Part occupied/part in use	conservation work completed to CI6 range, now
	PRIORITY CATEGORY:	F (F)	complete. Condition of adjoining structures needs a careful review as roofs are in a poor condition.
	OWNER TYPE:	Private	·
	LIST ENTRY NUMBER:	1123776	Contact: Trudi Hughes 01223 582739

© Historic England



Twenty-four surviving buildings of a World War I Royal SITE NAME: Former Stow Maries Airfield, Flying Corps airfield; the largest known surviving group of this kind, now owned by a Trust, who maintain a collection Flambirds Farm, Stow Maries, Cold Norton of flying (replica) WWI aircraft and operate the site as a DESIGNATION: Listed Building grade II*, CA museum, visitor attraction, and operational private aerodrome. Urgent repairs are in progress or have been CONDITION: Very bad completed to some of the buildings, mainly with grants OCCUPANCY: from Historic England, but a long term plan is needed for Part occupied/part in use the funding of future repairs and the use of all the buildings. PRIORITY CATEGORY: B (B) OWNER TYPE: Charity (heritage) LIST ENTRY NUMBER: Contact: Domenico D'Alessandro 01223 582742 1406155

© Historic England

PRIORITY CATEGORIES

Immediate risk of further rapid deterioration or loss of fabric; no А

D

Е

- solution agreed. Immediate risk of further rapid deterioration or loss of fabric; в solution agreed but not yet implemented.
- C Slow decay; no solution agreed.
- Slow decay; solution agreed but F not yet implemented.
- Under repair or in fair to good repair, but no user identified; or under threat of vacancy with no obvious new user (applicable only to buildings capable of beneficial use).

Repair scheme in progress and (where applicable) end use or user identified; or functionally redundant buildings with new use agreed but not yet implemented.

NOTE Last year's priority category is shown in brackets (otherwise, New Entry is noted).

ABBREVIATIONS

- CA
- LB LPA
- Conservation Area Listed Building Local Planning Authority National Park NP RPG
 - Registered Park and Garden Scheduled Monument
- SM
- UA Unitary Authority WHS World Heritage Site

20

HERITAGE AT RISK 2021 / EAST OF ENGLAND / MALDON / TENDRING



SITE NAME:	Plume Library, including Tower of Former Church of St Peter, High Street, Maldon	Late C17 library built on the site of the church of St Peter now retaining only the West tower. The old church was granted to the Premonstratensian Canons in 1180. In 1690
DESIGNATION:	Listed Building grade I, CA	Thomas Plume built the two-storey brick and timber library building which occupies the footprint of the nave to
CONDITION:	Poor	house his book collection of over 8,000 rare and important C16 and C17 texts. Under repair; work to be complete by
OCCUPANCY:	Occupied/in use	end July 2021.
PRIORITY CATEGORY:	F (A)	
OWNER TYPE:	Local authority	
LIST ENTRY NUMBER:	1256632	Contact: Trudi Hughes 01223 582739

SITE NAME: Wickham Bishops timber trestle The last surviving timber trestle railway bridge in England. It comprises two adjoining viaducts, one crossing the River railway viaduct, Wickham Blackwater, the second the Wickham Mill leat. The Bishops structures were part of the Braintree to Maldon branch DESIGNATION: Scheduled Monument line, built to carry freight and passengers inland from the port at Maldon. The line was operational between 1848 CONDITION: Very bad and 1966 although it closed to passenger traffic in 1964. Although there were extensive repairs in the 1990's, many OCCUPANCY: Vacant/not in use timbers are suffering from rot and decay caused by damp, PRIORITY CATEGORY: C (C) lack of maintenance and heavy tree growth across, and through, much of the monument. OWNER TYPE: Local authority © Historic England LIST ENTRY NUMBER: 1002126 Contact: David Kenny 01223 582760

SITE NAME:	Mill Mound: a bowl barrow 300m south west of	Beckingham Hall, Tol	leshunt Major
DESIGNATION:	Scheduled Monument	LIST ENTRY NUMBER:	1009449
CONDITION:	Generally satisfactory but with minor localised problems	TREND:	Declining
PRINCIPAL VULNERABILITY:	Arable ploughing	NEW ENTRY?:	No
OWNER TYPE:	Mixed, multiple owners	CONTACT:	David Kenny 01223 582760
SITE NAME:	Woodham Walter Hall: an early C16 house and	its associated garden	earthworks, Woodham Walter
DESIGNATION:	Scheduled Monument, LB grade II	LIST ENTRY NUMBER:	1021442
CONDITION:	Generally unsatisfactory with major localised problems	TREND:	Declining
PRINCIPAL VULNERABILITY:	Scrub/tree growth	NEW ENTRY?:	No
OWNER TYPE:	Mixed, multiple owners	CONTACT:	David Kenny 01223 582760
SITE NAME:	Stow Maries World War One Aerodrome, Off H Purleigh	lackmans Lane to rea	ar of Flambirds Farm, Cold Norton /
DESIGNATION:	Conservation Area, LB grade II*	NEW ENTRY?:	No
CONDITION:	Very bad	TREND:	Improving
VULNERABILITY:	Low	CONTACT:	Tim Howson (LPA) 01621 875725

TENDRING

Historic England	SITE NAME:	Martello Tower "D", 450 metres SSW of Clubhouse, Clacton Golf Course, Clacton on Sea	One of 29 Martello towers originally built along the east coast 1808-12, against the threat of French invasion. Owned by Tendring District Council, but access is difficult because site sits partly within a private golf course. The
	DESIGNATION:	Scheduled Monument and Listed Building grade II	forward battery was lost in the 1980s during construction o new sea defences. No internal access currently possible bu the monument suffers from water ingress and loss of
	CONDITION:	Poor	render. Historic England funded a feasibility study in 2015-6 to help Tendring District Council identify beneficial use and
	OCCUPANCY:	Vacant/not in use	repair costs, and options are being reviewed.
	PRIORITY CATEGORY:	C (C)	
	OWNER TYPE:	Private	
	LIST ENTRY NUMBER:	1016553 and 1111524	Contact: Jess Tipper 01223 582769

PRIORITY CATEGORIES

©Н

- Immediate risk of further rapid deterioration or loss of fabric; no А
- solution agreed. Immediate risk of further rapid deterioration or loss of fabric; В solution agreed but not yet implemented.
- C Slow decay; no solution agreed.
- Slow decay; solution agreed but F not yet implemented.

D

Е

- Under repair or in fair to good repair, but no user identified; or under threat of vacancy with no obvious new user (applicable only to buildings capable of beneficial use).
- Repair scheme in progress and (where applicable) end use or user identified; or functionally redundant buildings with new use agreed but not yet implemented.
- NOTE Last year's priority category is shown in brackets (otherwise, New Entry is noted).

ABBREVIATIONS

- CA LB
- LPA
- Conservation Area Listed Building Local Planning Authority National Park NP
- RPG
- Registered Park and Garden Scheduled Monument SM
- UA WHS
 - Unitary Authority World Heritage Site

	SITE NAME:	Martello Tower "E", 300 metres south west of junction of Marine Parade West and Wash Lane, Clacton on Sea	One of 29 Martello towers originally built along the east coast 1808-12, against the threat of French invasion. The forward battery was destroyed in1819. The tower contains a large water tank, inserted after 1935 when the tower became incorporated into a holiday camp. Suffers from
	DESIGNATION:	Scheduled Monument and Listed Building grade II	water ingress and loss of render. In March 2020, Tendring District Council received Historic England Repair Grants
	CONDITION:	Poor	for Heritage at Risk for urgent repairs to make the building safe and water-tight. Options for reuse are currently being
	OCCUPANCY:	Vacant/not in use	reviewed.
	PRIORITY CATEGORY:	C (C)	
Historic England	OWNER TYPE:	Local authority	
	LIST ENTRY NUMBER:	1016554 and 1337150	Contact: Jess Tipper 01223 582769
	SITE NAME:	Spring Valley Mill, Spring Valley Lane, Ardleigh	C18 watermill, white weatherboarding over painted brick base. Beam engine of c1873 now gone but mill machinery
	DESIGNATION:	Listed Building grade II*	intact. Mill disused since1930s. Roofs leaking and building splitting apart. Front wall bulging and some of the
	CONDITION:	Very bad	weatherboarding is missing. These defects put the structure
	OCCUPANCY:	Vacant/not in use	and the machinery inside at serious risk. Investigation and urgent works to 'mothball' the building, with Historic
	PRIORITY CATEGORY:	B (B)	England Repair Grants for Heritage at Risk, have been carried out. Final report to be reviewed with owner, his
	OWNER TYPE:	Private	advisers and the Local Planning Authority as appropriate to
Historic England	LIST ENTRY NUMBER:	1112053	determine a viable way forward. Contact: Domenico D'Alessandro 01223 582742
	SITE NAME:	Martello Tower "K", Kirby Road, Walton on the Naze, Frinton and Walton	One of 29 Martello towers originally built along the east coast 1808-12, against the threat of French invasion. Some internal alteration and problems arising from water ingress.
	DESIGNATION:	Scheduled Monument and Listed Building grade II	Pre-application discussions for domestic conversion commenced May 2014. Structural investigations have been undertaken and the principles of proposed domestic
	CONDITION:	Poor	conversion have been agreed with Historic England. A scheme for domestic conversion has been discussed with
	OCCUPANCY:	Vacant/not in use	Historic England but has yet to be agreed and
	PRIORITY CATEGORY:	C (C)	implemented.
Historic England	OWNER TYPE:	Private	
	LIST ENTRY NUMBER:	1016787 and 1111504	Contact: Jess Tipper 01223 582769
	SITE NAME:	Redoubt, Main Road, Harwich	Redoubt.1808-1810. Brick and granite. Circular plan form with internal courtyard and brick vaulted chambers.
	DESIGNATION:	Listed Building grade II*, SM	Designed as bomb-proof fortification with effective artillery
	CONDITION:	Poor	power to withstand lengthy siege. Upper level contains batteries for ten 24-pounder guns. Dry moat revetment in
	OCCUPANCY:	Part occupied/part in use	brick. Suffering effects of excess water ingress, significant
100	PRIORITY CATEGORY:	B (B)	loss of pointing to inner and outer moat walls; tar / cement render causing loss of brick facings. Some
	OWNER TYPE:	Charity (heritage)	casemates excessively damp in areas putting at risk collections. Harwich Society investigating and working up a
	LIST ENTRY NUMBER:	879 6	repair and conservation strategy.
Copyright of HE			Contact: Trudi Hughes 01223 582739
	SITE NAME:	Beacon Hill Fort, Harwich	Ruined coastal artillery fortification of late C19; refortified
	DESIGNATION:	Scheduled Monument, part in CA	during the two World Wars. Fabric at risk from failure of concrete, water ingress and vandalism. Monument is in split ownership. Historic England continues to liaise with
			Tandming District Coursell private overname and interested
Te P	CONDITION:	Poor	Tendring District Council, private owners and interested
100 400 1	CONDITION: OCCUPANCY:	Poor N/A	third parties over potential new uses. New private owner in 2018 and vegetation clearance begun.

© Historic England

PRIORITY CATEGORIES

- Immediate risk of further rapid deterioration or loss of fabric; no А
- Immediate risk of further rapid deterioration or loss of fabric; solution agreed but not yet В implemented.
- C Slow decay; no solution agreed.

PRIORITY CATEGORY:

LIST ENTRY NUMBER:

OWNER TYPE:

D

Е

Slow decay: solution agreed but F not yet implemented. Under repair or in fair to good repair, but no user identified; or under threat of vacancy with no obvious new user (applicable only to buildings capable of beneficial use) use).

C (C)

1018958

Mixed, multiple owners

- Repair scheme in progress and (where applicable) end use or user identified; or functionally redundant buildings with new use agreed but not yet implemented.
- NOTE Last year's priority category is shown in brackets (otherwise, New Entry is noted).

Contact: Jess Tipper 01223 582769

- CA LB LPA NP RPG SM
- Conservation Area Listed Building Local Planning Authority National Park Registered Park and Garden Scheduled Monument
- UA Unitary Authority WHS World Heritage Site

HERITAGE AT RISK 2021 / EAST OF ENGLAND / TENDRING

HERITAGE AT RISK 2021 / EAST O	F ENGLAND / TENDRI I	NG	
	SITE NAME:	Electric Palace Cinema, King's Quay Street, Harwich	Cinema of 1911. Architect: Harold Ridley Hooper of Ipswich. A rare survival from the early days of purpose-
	DESIGNATION:	Listed Building grade II*, CA	built cinema retaining many of its original features, which was restored and re-opened in 1972 by the Harwich
	CONDITION:	Very bad	Electric Palace Trust. National Lottery Heritage Fund and Historic England grant aided major high level repairs and
	OCCUPANCY:	Vacant/not in use	access now completed. Further proposals have been
	PRIORITY CATEGORY:	F (F)	developed for urgent floor repairs in auditorium which the Trust will implement in late 2021, after receiving further
	OWNER TYPE:	Charity (heritage)	support from Historic England with a Repair Grant for Heritage at Risk.
© Historic England	LIST ENTRY NUMBER:	1204934	Contact: Trudi Hughes 01223 582739
			Contact. Trudi Hughes 01225 502757
	SITE NAME:	St Osyth's Priory, St. Osyth	Remains of an Augustinian priory founded before 1127 and
	designation:	Scheduled Monument and Listed Buildings - 3 grade I; 3 grade II*; 6 grade II, 6 LBs, part in RPG grade II, CA	post-Dissolution mansion incorporating monastic remains. The site comprises a number of buildings including the main house, a gatehouse, Darcy Tower (remains scaffolded) and various standing remains, most in need of major repairs. The 'ruined range' was repaired by Historic England in
Destaurant and a second	CONDITION:	Poor	2013-15. In 2016 planning permission for conversion and enabling development was agreed. Repairs to the Baliff's
1. 9 M	OCCUPANCY:	Part occupied/part in use	Cottage and adjoining range were completed summer
	PRIORITY CATEGORY:	F (F)	2017. Ongoing discussions with the owners and the St Osyth Priory and Parish Trust.
© Historic England	OWNER TYPE:	Private	
	LIST ENTRY NUMBER:	1002193 and 1337158; 1337159; 1111495; 1308972; 1337160; 1166310; 1111468; 1111496; 1111460; 1111462; 1111466; 1111467	Contact: Jess Tipper 01223 582769
	SITE NAME:	Thorrington Tide Mill and	Thorrington Tide Mill stands sentinel in the Essex salt
1		attached Dam Wall to north West, Mill Lane, Thorrington	marshes between the end of Alresford Creek and the Mills pond, now filled by the Tenpenny brook. There has been a
	DESIGNATION:	Listed Building grade II*	mill on this site for many centuries, the current structure dates from 1831. It formerly worked in conjunction with a
	CONDITION:	Poor	companion windmill which blew down in 1869. In 1974 the mill was acquired by Essex County Council from the then
	OCCUPANCY:	Vacant/not in use	owner. The County Council restored the mill to working
	PRIORITY CATEGORY:	C (New entry)	order in 1990, and opened it to the public in 1993. There is evidence of rot in the wheel pit and leakage of water close
	OWNER TYPE:	Private, multiple owners	by.
© Historic England	LIST ENTRY NUMBER:	1265152	Contact: Trudi Hughes 01223 582739
	SITE NAME:	Church of All Saints, Church Road, Brightlingsea	C13 Chancel, North and South Chapels; In C15 the South Arcade was rebuilt and the aisle remodelled. C15 West Tower was built to west of church and the Nave was
	DESIGNATION:	Listed Place of Worship grade I, CA	lengthened to join it. Circa 1518 South Vestry. c1520 eastern extension to North Chapel became the Lady
1 The A	CONDITION:	Very bad	Chapel. c1530-40 the North Aisle was reconstructed up to the west bay. Early C16 South Porch. c1814 the roofs and
	PRIORITY CATEGORY:	A (A)	clerestory collapsed. C19 and C20 restorations. Flint rubble walls with loose high level masonry. Tower parapet
	OWNER TYPE:	Religious organisation	at risk of loss.
© Historic England	LIST ENTRY NUMBER:	1337182	Contact: Trudi Hughes 01223 582739
	SITE NAME:	Church of St Michael, The Street, Frinton and Walton	A substantial late medieval church of flint and stone rubble, much restored in the C19. The building suffers from
DAX.	DESIGNATION:	Listed Place of Worship grade II*, CA	subsidence at the east end of the chancel, resulting in substantial cracks in the walls and at the junction of the chancel roof and the east gable. Structural movement
	CONDITION:	Poor	continues, with previously repaired areas cracking again. Monitoring, soil investigation and analysis have been carried
	PRIORITY CATEGORY:	A (A)	out for repair options to be considered by the PCC.
	OWNER TYPE:	Religious organisation	
LIST ENTRY NUMBER: 500		1111500	Contact: Trudi Hughes 01223 582739
© Historic England			

PRIORITY CATEGORIES

- Immediate risk of further rapid deterioration or loss of fabric; no А
- B Immediate risk of further rapid deterioration or loss of fabric; solution agreed.
 C Slow decay; no solution agreed.

- D Slow decay; solution agreed but F not yet implemented.
 E Under repair or in fair to good repair, but no user identified; or under threat of vacancy with no obvious new user (applicable only to buildings capable of beneficial use) use).
 - Repair scheme in progress and (where applicable) end use or user identified; or functionally redundant buildings with new use agreed but not yet implemented.
- NOTE Last year's priority category is shown in brackets (otherwise, New Entry is noted).

- CA LB LPA NP RPG SM UA WHS

 - Conservation Area Listed Building Local Planning Authority National Park Registered Park and Garden Scheduled Monument
 - - Unitary Authority World Heritage Site

HERITAGE AT RISK 2021 / EAST OF ENGLAND / TENDRING

SITE NAME:	Crop mark site south of Ardleigh, Ardleigh		
DESIGNATION:	Scheduled Monument	LIST ENTRY NUMBER:	1002146
CONDITION:	Generally unsatisfactory with major localised problems	TREND:	Declining
PRINCIPAL VULNERABILITY:	Arable ploughing	NEW ENTRY?:	No
OWNER TYPE:	Mixed, multiple owners	CONTACT:	David Kenny 01223 582760
SITE NAME:	The Dovercourt lighthouses and causeway, Harwich	l	
DESIGNATION:	Scheduled Monument	LIST ENTRY NUMBER:	1017200
CONDITION:	Generally unsatisfactory with major localised problems	TREND:	Declining
PRINCIPAL VULNERABILITY:	Other	NEW ENTRY?:	No
OWNER TYPE:	Local authority	CONTACT:	Jess Tipper 01223 582769
ITE NAME:	The Harwich Treadwheel Crane, Harwich		
DESIGNATION:	Scheduled Monument, LB grade II*, CA	LIST ENTRY NUMBER:	1017202
CONDITION:	Extensive significant problems	TREND:	Declining
PRINCIPAL VULNERABILITY:	Other	NEW ENTRY?:	No
OWNER TYPE:	Local authority	CONTACT:	Trudi Hughes 01223 582739
SITE NAME:	Beacon Hill Fort: a late 19th and 20th century coast	al artillery fortifica	tion, Harwich
DESIGNATION:	Scheduled Monument, part in CA	LIST ENTRY NUMBER:	1018958
CONDITION:	Extensive significant problems	TREND:	Declining
PRINCIPAL VULNERABILITY:	Deterioration - in need of management	NEW ENTRY?:	No
OWNER TYPE:	Mixed, multiple owners	CONTACT:	Jess Tipper 01223 582769
SITE NAME:	Clacton Seafront, Clacton-on-Sea		
DESIGNATION:	Conservation Area, 6 LBs, RPG grade II, SM	NEW ENTRY?:	No
CONDITION:	Very bad	TREND:	Improving
VULNERABILITY:	Medium	CONTACT:	William Fuller (LPA) 01255 686188
SITE NAME:	Dovercourt, Harwich		
DESIGNATION:	Conservation Area, 6 LBs, part in SM	NEW ENTRY ?:	No
CONDITION:	Very bad	TREND:	Deteriorating significantly
VULNERABILITY:	Medium	CONTACT:	William Fuller (LPA) 01255 686188
SITE NAME:	St Osyth, St. Osyth		
DESIGNATION:	Conservation Area, 59 LBs, part in RPG grade II, SM	NEW ENTRY?:	No
CONDITION:	Poor	TREND:	Deteriorating
VULNERABILITY:	Medium	CONTACT:	William Fuller (LPA) 01255 686188
SITE NAME:	Thorpe-le-Soken		
DESIGNATION:	Conservation Area, 24 LBs, part in RPG grade II	NEW ENTRY?:	No
CONDITION:	Fair	TREND:	Deteriorating
VULNERABILITY:	High	CONTACT:	William Fuller (LPA) 01255 686188
SITE NAME:	Thorpe-le-Soken Station and Maltings, Thorpe-le-So	ken	
DESIGNATION:	Conservation Area, LB grade II	NEW ENTRY?:	No
		70.51.15	
CONDITION:	Very bad	TREND:	Deteriorating significantly

PRIORITY CATEGORIES

Immediate risk of further rapid deterioration or loss of fabric; no А

B Immediate risk of further rapid deterioration or loss of fabric; solution agreed.
 C Slow decay; no solution agreed.

 D Slow decay; solution agreed but F not yet implemented.
 E Under repair or in fair to good repair, but no user identified; or under threat of vacancy with no obvious new user (applicable only to buildings capable of beneficial use) use).

Repair scheme in progress and (where applicable) end use or user identified; or functionally redundant buildings with new use agreed but not yet implemented.

NOTE Last year's priority category is shown in brackets (otherwise, New Entry is noted).

ABBREVIATIONS

CA Conservation Area LB Listed Building LPA Local Planning Authon NP National Park RPG Registered Park and 0 SM Scheduled Monumen UA Unitary Authority WHS World Heritage Site

- Conservation Area Listed Building Local Planning Authority National Park Registered Park and Garden Scheduled Monument

SITE NAME:

DESIGNATION:

CONDITION:

OCCUPANCY:

OWNER TYPE:

SITE NAME:

DESIGNATION:

CONDITION:

OCCUPANCY:

OWNER TYPE:

PRIORITY CATEGORY:

LIST ENTRY NUMBER:

Windmill, Thaxted

Vacant/not in use

Charity (heritage)

Very bad

1112153

B (B)

Listed Building grade II*, CA

UTTLESFORD

© Historic England

© Historic England



Stone Hall dates back to the CI4 originally used as a SITE NAME Stone Hall, Little Canfield religious retreat together with gardens and woods DESIGNATION: Listed Building grade II* extending to 25 acres. The Countess of Warwick developed the garden and pleasure ground in the late C19. CONDITION: Poor There is surviving ornamental planting as well the remains OCCUPANCY: Vacant/not in use of a grotto at the former rockery area to the south of the Hall. Overall structural movement affecting the whole PRIORITY CATEGORY: A (A) property is a matter for concern. Roofs are leaking locally and rainwater goods are in a poor state. The Local Planning OWNER TYPE: Private Authority and Historic England to discuss next steps with LIST ENTRY NUMBER: 1334091 the owner.

Contact: Domenico D'Alessandro 01223 582742

Red brick tower windmill built in 1804 for John Webb. A full survey with budget costs for repairs has recently been carried out. Extensive damp internally from eroded brickwork, open joints, causing widespread mould on internal walls, deflection in one of the main floor beams with decaying ends housed in the brickwork. The Trust have installed temporary propping and are working to raise funds for an urgent first phase of work to restore structural integrity and excess moisture leakage through the walls. Historic England Repair Grants for Heritage at Risk offered and investigations underway.

Contact: Trudi Hughes 01223 582739

Watermill, early C18. Milling machinery intact. Evidence of Tilty Mill, Tilty major structural failure which is endangering interior Listed Building grade II* features. The Local Authority served an Urgent Works Notice in 2018 to make the building wind and watertight. Very bad This has now been complied with, however a Vacant/not in use comprehensive programme of repairs is needed. Discussions continue between Historic England and the PRIORITY CATEGORY: A (A) Local Authority in relation to the preparation of a full schedule of repairs and service of a Repairs Notice. Private LIST ENTRY NUMBER: 1112221 Contact: Robert Parkinson

© Historic England



Church of St Mary the Virgin, Church with probable C12 origins. Largely demolished and SITE NAME: The Street, Manuden rebuilt in the 1860s. Constructed from flint rubble with stone dressings and a tile roof. Shingled spire showing signs of loss and curling of shingles; north transept (vestry) roof tiles are slipping. The latter are over a CI5 roof structure Listed Place of Worship grade DESIGNATION: II*, CA with plastered ceiling and there is mould growth on the CONDITION Poor western part of the ceiling, which is indicative of a leaking roof. Patch repairs secured. Tiles slipping elsewhere. The PRIORITY CATEGORY: A (A) parish are reconsidering priorities and how to progress the OWNER TYPE: Religious organisation project. LIST ENTRY NUMBER: 1233999 Contact: Trudi Hughes 01223 582739

© Historic England



SITE NAME:	Church of St Mary the Virgin, Church End, Stebbing	An unusually well preserved C14 church, with some later work including the three-bay stone rood screen, built in
DESIGNATION:	Listed Place of Worship grade I, CA	imitation of the C14 original by Woodyer in 1884. Settlement in many areas of the nave and aisle flooring, due to continuing leaks of a post WWII under floor heating
CONDITION:	Poor	system. In some areas this is becoming a health and safety issue. It's also primarily responsible for the salt migration
PRIORITY CATEGORY:	A (A)	and decay of medieval fabric. C16 series of painted texts in
OWNER TYPE:	Religious organisation	the north aisle in urgent need of consolidation. Major project being developed.
LIST ENTRY NUMBER:	2777	Contact: Trudi Hughes 01223 582739

© Historic England

PRIORITY CATEGORIES

- Immediate risk of further rapid deterioration or loss of fabric; no
- solution agreed. Immediate risk of further rapid deterioration or loss of fabric; solution agreed but not yet implemented.
- Slow decay; no solution agreed. С
- Slow decay; solution agreed but F not yet implemented.

D

Е

Under repair or in fair to good repair, but no user identified; or under threat of vacancy with no obvious new user (applicable only to buildings capable of beneficial use)

Repair scheme in progress and (where applicable) end use or user identified; or functionally redundant buildings with new use agreed but not yet implemented.

NOTE Last year's priority category is shown in brackets (otherwise. New Entry is noted).

ABBREVIATIONS

- Conservation Area Listed Building
- LB I PA
- Local Planning Authority National Park NP
- Registered Park and Garden Scheduled Monument RPG
- SM ΪA

Unitary Authority World Heritage Site WHS

HERITAGE AT RISK 2021 / EAST OF ENGLAND / UTTLESFORD / BROXBOURNE / DACORUM

SITE NAME:	Romano-Celtic temple 400m south of Dell's Farm, Great Chesterford				
DESIGNATION:	Scheduled Monu	ment	LIST ENTRY NUMBER:	1017453	
CONDITION:	Generally satisfac problems	tory but with significant localised	TREND:	Declining	
PRINCIPAL VULNERABILITY:	Arable ploughing		NEW ENTRY?:	No	
OWNER TYPE:	Commercial com	ipany	CONTACT:	David Kenny 01223 582760	
SITE NAME:	Site of Waltham	Hall, Takeley			
DESIGNATION:	Scheduled Monu	Scheduled Monument		1002161	
CONDITION:	Extensive significant problems		TREND:	Declining	
PRINCIPAL VULNERABILITY:	Arable ploughing		NEW ENTRY?:	No	
OWNER TYPE:	Commercial company		CONTACT:	David Kenny 01223 582760	
the second	SITE NAME:	Easton Lodge, Little Easton	Edwardian garde	ens designed by Harold Peto c1902,	
	DESIGNATION:	Registered Park and Garden grade II, 3 LBs	fire damaged and service buildings	ate C17/early C18 grove. The house was d finally demolished in 1950. Converted and infill development remain. Built	
	CONDITION:	Generally satisfactory but with significant localised problems	structures within the garden have deteriorated. Own split between private owners of houses and an invest company. The garden continues to open to public in		
	VULNERABILITY:	High	limited manner u	under the direction of The Gardens of	
	TREND:	Stable		eservation Trust. The majority landowne onservation Management Plan, and the	
	NEW ENTRY?:	No		ing restoration of the Italian Garden.	
© Historic England	OWNER TYPE:	Private, multiple owners			
	LIST ENTRY NUMBER:	1001484	Contact: Christo	opher Laine 07780 545 979	

HERTFORDSHIRE

BROXBOURNE

BIGUE							
SITE NAME:	Churchgate	Churchgate					
DESIGNATION:	Conservation Area, 23 LBs	NEW ENTRY ?:	No				
CONDITION:	Poor	TREND:	No significant change				
VULNERABILITY:	High	CONTACT:	Colin Haigh (LPA) 01992 785555 ext: 5951				
SITE NAME:	Wormley						
DESIGNATION:	Conservation Area, 12 LBs	NEW ENTRY ?:	No				
CONDITION:	Very bad	TREND:	No significant change				

DACORUM



SITE NAME:	The Grotto, the Tomb, and the Tunnel at Ashridge Management College (100 metres to south of the Chapel), Little Gaddesden	A gard execut (who l of Brid
DESIGNATION:	Listed Building grade II*, RPG grade II*	which is corr tunnel
CONDITION:	Poor	
OCCUPANCY:	N/A	
PRIORITY CATEGORY:	A (A)	
OWNER TYPE:	Educational (independent)	
LIST ENTRY NUMBER:	1174274	Conta

den feature, known also as "The Souterrain", ited c1813-1821 by Wyatville to a design by Repton laid out the garden). The "tomb" is that of the Duke dgewater's favourite horse, and adjoins the Tunnel, is lined with flint on a structural iron grid. The latter roding, causing the flints to fall out, and making the unsafe, and forcing its closure

© Historic England

LIST ENTRY NUMBER:

Е

use).

Contact: Lynette Fawkes 01223 582751

PRIORITY CATEGORIES

- Immediate risk of further rapid deterioration or loss of fabric; no А
- solution agreed. Immediate risk of further rapid deterioration or loss of fabric; в solution agreed but not yet implemented.
- C Slow decay; no solution agreed.
- D Slow decay; solution agreed but F not yet implemented. Under repair or in fair to good repair, but no user identified; or under threat of vacancy with no obvious new user (applicable only to buildings capable of beneficial

Repair scheme in progress and (where applicable) end use or user identified; or functionally redundant buildings with new use agreed but not yet implemented.

NOTE Last year's priority category is shown in brackets (otherwise, New Entry is noted).

ABBREVIATIONS

- CA LB
- LPA
- Conservation Area Listed Building Local Planning Authority National Park NP RPG
- Registered Park and Garden Scheduled Monument SM

UA Unitary Authority WHS World Heritage Site

HERITAGE AT RISK 2021 / EAST OF ENGLAND / DACORUM / EAST HERTFORDSHIRE

	SITE NAME:	Church of St Leonard, High Street, Flamstead	Tower is early C12; nave arcades, aisles and part of chancel early C13; clerestory, nave roof, upper stage of tower,
	DESIGNATION:	Listed Place of Worship grade I, CA	spirelet, north and south porches C15. The chancel was repaired c1860 for University College Oxford; restoration c1902-5 by EF Cobb; further restoration in 1974. The
	CONDITION:	Very bad	capital roof and structural repair projects began in September 2020 and is expected to complete in autumn
	PRIORITY CATEGORY:	F (E)	2021. Funded with support from the National Lottery
	OWNER TYPE:	Religious organisation	Heritage Fund, and an additional Covid 19 emergency grant from Historic England towards maintenance. Work likely
	LIST ENTRY NUMBER:	1172799	to complete in autumn 2021.
			Contact: Trudi Hughes 01223 582739

© Historic England

EAS

EAST HERTFORDSHIRE			
	SITE NAME:	Johnston Monument at Gilston Parish Church at south west Corner of Churchyard, Gilston Lane, Gilston	Monument. 1923, Carved stone crucifixion group. Christ carved in relief on tapering cross with slightly tapered arms. In fine letter cutting on cubic base-block an inscription in memory of Geoffrey Stewart Johnston killed in Flanders
	DESIGNATION:	Listed Building grade I	1915. An outstanding monumental group with distinctive relief figure-carving and fine letter cutting. Part of a group
	CONDITION:	Poor	with the medieval parish church. The top of the cross has separated from the base and is currently lying separately
Aleria Gales	OCCUPANCY:	N/A	within the graveyard.
C LA KARSS	PRIORITY CATEGORY:	C (New entry)	
© East Hertfordshire District Council	OWNER TYPE:	Religious organisation	
	LIST ENTRY NUMBER:	1101277	Contact: Lynette Fawkes 01223 582751
	SITE NAME:	Remains of old church tower of St Mary and All Saints Church, Thundridge	Ruinous C15 west tower belonging to the C11 to C12 church of St Mary and All Saints. Flint rubble with some dressings; a Romanesque doorway has been reset within
	DESIGNATION:	Listed Building grade II*, SM	the blocking of the chancel arch. The church was demolished in 1853; only the tower remains substantially
- R.A.	CONDITION:	Poor	above ground. The site suffers from decay, vandalism and anti-social behaviour but blocking of the tower has reduced
	OCCUPANCY:	N/A	incidence of vandalism. In redundancy process. Discussions
	PRIORITY CATEGORY:	C (D)	have commenced to establish a trust to manage the site locally.
	OWNER TYPE:	Religious organisation	,
© Historic England	LIST ENTRY NUMBER:	1077953	Contact: Jess Tipper 01223 582769
Sen 2	SITE NAME:	Remains of St Mary and All Saints, Old Church Lane, Thundridge	The church was demolished in 1853; only the separately listed three-stage tower (see separate entry for remains of old church tower) remains substantially above ground
218 B.	DESIGNATION:	Scheduled Monument, LB grade II*, part in RPG grade II*	within the scheduled churchyard and adjacent manorial moated site. The rest of the church (demolished to foundation level) and the churchyard wall are scheduled,
	CONDITION:	Very bad	with much of the churchyard wall now lost. Buried archaeological remains are also considered to be at risk
	OCCUPANCY:	N/A	from vandalism and anti-social behaviour. Discussions
	PRIORITY CATEGORY:	C (C)	regarding local management commenced spring 2019.
© Historic England	OWNER TYPE:	Religious organisation	
	LIST ENTRY NUMBER:	1012268	Contact: Jess Tipper 01223 582769
	SITE NAME:	Church of St Mary, The Street, Furneux Pelham	Parish church. Large C15 building, except for mid-C13 chancel and early C16 south chapel. North and south aisles
	DESIGNATION:	Listed Place of Worship grade II*, CA	of chapel with arcades of three bays. Two storey south porch. West tower of three stages with embattled parapet and spike. Chancel had C13 lancets and piscina and sedilia.
	CONDITION:	Very bad	Good C15 tie beam roofs to nave and aisles, and south chapel with traceried spandrels and carved angels. The
	PRIORITY CATEGORY:	A (A)	church has been the victim of heritage crime and are trying
	OWNER TYPE:	Religious organisation	to raise funds for repairs. The parish are fundraising for the roof repairs.

© Historic England

PRIORITY CATEGORIES

- A Immediate risk of further rapid deterioration or loss of fabric; no
- Immediate risk of further rapid deterioration or loss of fabric; solution agreed but not yet В implemented.
- C Slow decay; no solution agreed.

1307889

LIST ENTRY NUMBER:

D

Е

- Slow decay: solution agreed but F not yet implemented. Under repair or in fair to good repair, but no user identified; or under threat of vacancy with no obvious new user (applicable only to buildings capable of beneficial use) use).
 - Repair scheme in progress and (where applicable) end use or user identified; or functionally redundant buildings with new use agreed but not yet implemented.
- NOTE Last year's priority category is shown in brackets (otherwise, New Entry is noted).

Contact: Trudi Hughes 01223 582739

- CA LB LPA NP RPG SM
- Conservation Area Listed Building Local Planning Authority National Park Registered Park and Garden Scheduled Monument
- UA Unitary Authority WHS World Heritage Site

HERITAGE AT RISK 2021 / EAST OF ENGLAND / EAST HERTFORDSHIRE

SITE NAME:	Roman site nea	ar railway station, Braughing / Stand	don	
DESIGNATION:	Scheduled Mor	nument, part in CA	LIST ENTRY NUMBER:	1005249
CONDITION:	Extensive signif	icant problems	TREND:	Declining
PRINCIPAL VULNERABILITY:	Natural erosion	n - extensive	NEW ENTRY ?:	No
OWNER TYPE:	Mixed, multiple	eowners	CONTACT:	David Kenny 01223 582760
SITE NAME:	Baroque garde	n in Grotto Wood, Hertingfordbu	ry	
DESIGNATION:	Scheduled Mor	nument	LIST ENTRY NUMBER:	1020293
CONDITION:	Generally satisf problems	actory but with significant localised	TREND:	Declining
PRINCIPAL VULNERABILITY:	Scrub/tree gro	wth	NEW ENTRY?:	No
OWNER TYPE:	Commercial co	ompany	CONTACT:	David Kenny 01223 582760
SITE NAME:		y moated enclosure and associated aveyard, Thundridge	remains of Thundri	dgebury House, St Mary and All Saints'
DESIGNATION:	Scheduled Mor grade II*	nument, LB grade II*, part in RPG	LIST ENTRY NUMBER:	1012268
CONDITION:	Generally satisf problems	actory but with significant localised	TREND:	Declining
PRINCIPAL VULNERABILITY:	Deterioration -	in need of management	NEW ENTRY?:	No
OWNER TYPE:	Mixed, multiple	eowners	CONTACT:	Jess Tipper 01223 582769
	SITE NAME:	Panshanger, Hertford / Hertingfordbury	for early C19 co	Indscape park laid out by Humphry Repto untry house (demolished mid C20),
and the second second		Registered Park and Garden		ram valley and earlier CI8 landscape by

© Historic England

	SITE N.
	DESIG
	COND
Contraction of the	VULNE
	TREND
a Uistania Fardan d	

	Hertingfordbury for early C19 country h	C18-early C19 landscape park laid out by Humphry Repton for early C19 country house (demolished mid C20),	
DESIGNATION: Registered Park and Garden Lancel grade II*, 6 LBs extract	utilising the Mimram valley and earlier C18 landscape by Lancelot 'Capability' Brown at Cole Green. Phased minera extraction since the 1990s has impacted landscape		
	CONDITION:	Generally satisfactory but with significant localised problems	character, key views and the condition of landscape features including gardens, water bodies and woodland. A
VULNERABILITY: High	High	Heritage Management Plan is informing continued restoration of historic character and features alongside	
	TREND:	Improving	development of the site as a country park and nature reserve. Much of the site is now open to the public.
	NEW ENTRY?:	No	
	OWNER TYPE:	Mixed, multiple owners	
	LIST ENTRY NUMBER:	1000916	Contact: Christopher Laine 07780 545 979

HERTFORDSHIRE / ESSEX

EAST HERTFORDSHIRE / EPPING FOREST



© Historic England

RDSHIRE /	EPPING FOREST		
Stanstead Abbots Charles Bridgemain country house set grounds designed ownership with the course until recent multiple key feature Bridgeman's formaground shrubberie ground shrubberi	Early C18 landscape park retaining features designed by Charles Bridgeman c1720, and focussed on a C18 and later		
	DESIGNATION:		country house set within early C20 Edwardian pleasure grounds designed by Lord Hunsdon. The site is in divided ownership with the majority of the parkland in use as a golf
	CONDITION:	Extensive significant problems	course until recently. Built structures are unoccupied and multiple key features are in very poor condition, including
	VULNERABILITY:	High	Bridgeman's formal water bodies, the arboretum, pleasure
	TREND:	Declining	ground shrubberies, the C18 walled garden, the avenue along the C19 Roydon drive, and the C19 and early C20
	NEW ENTRY?:	No	entrance lodges.
	OWNER TYPE:	Mixed, multiple owners	
	LIST ENTRY NUMBER:	1001705	Contact: Christopher Laine 07780 545 979

PRIORITY CATEGORIES

Immediate risk of further rapid deterioration or loss of fabric; no А

- Immediate risk of further rapid deterioration or loss of fabric; solution agreed but not yet В implemented.
- C Slow decay; no solution agreed.

 D Slow decay; solution agreed but F not yet implemented.
 E Under repair or in fair to good repair, but no user identified; or under threat of vacancy with no obvious new user (applicable only to buildings capable of beneficial use) use).

Repair scheme in progress and (where applicable) end use or user identified; or functionally redundant buildings with new use agreed but not yet implemented.

NOTE Last year's priority category is shown in brackets (otherwise, New Entry is noted).

ABBREVIATIONS

- CA LB LPA NP RPG SM
- Conservation Area Listed Building Local Planning Authority National Park Registered Park and Garden Scheduled Monument
- UA Unitary Authority WHS World Heritage Site

28

HERTFORDSHIRE

NORTH HERTFORDSHIRE

	SITE NAME:	North Hertfordshire Masonic Lodge (the Cloisters), Barrington Road	Built in 1906-7 as a residential school of ethics and psychology based on Arts and Crafts principles. Architect WH Cowlishaw, a follower of William Morris. Highly
	DESIGNATION:	Listed Building grade II*, CA	idiosyncratic design incorporating a philosophical approa to materials with both traditional and progressive theme
	CONDITION:	Very bad	but now costly to maintain. Currently the North Hertfordshire Masonic Lodge, but with much of the
	OCCUPANCY:	Occupied/in use	building unused. Problems of internal and external
	PRIORITY CATEGORY:	A (A)	deterioration due to rainwater penetration. The owners are currently exploring sources of funding for repairs.
	OWNER TYPE:	Private	
gland	LIST ENTRY NUMBER:	1102019	Contact: Domenico D'Alessandro 01223 582742



	SITE NAME:	Ruins of Church of St Etheldreda, Chesfield, Graveley	Former C14 church of St Etheldreda, part demolished in 1750. Now a roofless ruin in a private garden.
5	DESIGNATION:	Scheduled Monument and Listed Building grade II*	Unconsolidated flint rubble. Wall facing is being lost. A building survey was undertaken in 2017, fabric subject to slow deterioration.
and a	CONDITION:	Poor	
	OCCUPANCY:	N/A	
	PRIORITY CATEGORY:	C (C)	
8/	OWNER TYPE:	Private	
	LIST ENTRY NUMBER:	1003542 and 1102564	Contact: Jess Tipper 01223 582769

© Historic England

© Historic Engla



Knebworth House comprises the remains of a C16 SITE NAME: Knebworth House, Knebworth courtyard house with a C19 Gothic style remodelling in Listed Building grade II*, RPG grade II*, CA cement render, now extensively deteriorated. Despite a DESIGNATION: continuing campaign of repairs with grants from Historic England, much work remains to be done. The most recent CONDITION: Poor projects were the 'Watchman's Tower' range completed in OCCUPANCY: 2019 and the north-west turret completed in 2021. Occupied/in use PRIORITY CATEGORY A (B) OWNER TYPE: Charity (heritage) LIST ENTRY NUMBER: 1102767 Contact: Domenico D'Alessandro 01223 582742

© Historic England



Ruined remains of a small C14 two-cell church with SITE NAME: Minsden Chapel, Whitwell bellcote. Built of flint rubble with stone dressings, plastered Road, Langley externally. Probably a ruin by end of C17. Church was Scheduled Monument and Listed dedicated to St Nicholas. Inspection showed loss of DESIGNATION: Building grade II voussoirs from openings and general erosion of fabric which requires consolidation. The church has now been CONDITION Poor declared redundant and is in private hands. Historic OCCUPANCY: N/A England are discussing the management of the site with the new owner. PRIORITY CATEGORY: D (D) OWNER TYPE: Private

© Historic England



	LIST ENTRY NUMBER:	1003543 and 1347462	Contact: Jess Tipper 01223 582769
	SITE NAME:	West Barn at Rectory Farm, Shillington Road, Pirton	Tithe barn built late C15 or early C16. The building is now vacant and in need of major repairs. Other buildings on site
	DESIGNATION:	Listed Building grade II*, CA	have been converted into houses. Sympathetic proposals for repair and partial conversion have been agreed but
	CONDITION:	Poor	have yet to be implemented. Barn letting in water. Owner has carried out temporary repairs to keep the weather out.
	OCCUPANCY:	Vacant/not in use	Discussions regarding conversion proposals ongoing.
	PRIORITY CATEGORY:	C (C)	
ALE .	OWNER TYPE:	Private	
	LIST ENTRY NUMBER:	1175545	Contact: Lynette Fawkes 01223 582751

PRIORITY CATEGORIES

© Historic England

- Immediate risk of further rapid deterioration or loss of fabric; no
- solution agreed. Immediate risk of further rapid В
- deterioration or loss of fabric; solution agreed but not yet implemented.
- С Slow decay; no solution agreed.
- Slow decay; solution agreed but F not yet implemented. Under repair or in fair to good

D

Е

use)

repair, but no user identified; or under threat of vacancy with no obvious new user (applicable only to buildings capable of beneficial

Repair scheme in progress and (where applicable) end use or user identified; or functionally redundant buildings with new use agreed but not yet implemented.

NOTE Last year's priority category is shown in brackets (otherwise, New Entry is noted).

- Conservation Area Listed Building CA
- LB I PA
- Local Planning Authority National Park NP
- RPG
- Registered Park and Garden Scheduled Monument SM
- ÍΙΑ Unitary Authority World Heritage Site WHS
- 29

HERITAGE AT RISK 2021 / EAST OF ENGLAND / NORTH HERTFORDSHIRE

	SITE NAME:	Church of St Mary, Church Street, Baldock	CI4 and CI5 alterations and additions. Some CI9
	DESIGNATION:	Listed Place of Worship grade I, CA	restoration. Tower spire C19. Tower, with nave and chancel, north and south aisles and porches. Nave and south aisle roofs are leaking. Some flint facework on south
Sector 1 a A	CONDITION: Poor	Poor	aisle and to south porch is loose. National Lottery Herita Fund Grants for Places of Worship grant for the south ai
	PRIORITY CATEGORY:	B (B)	roof awarded in 2014. Parish looking at various sources of
	OWNER TYPE:	Religious organisation	funding and prioritising their project accordingly.
	LIST ENTRY NUMBER:	3476	Contact: Trudi Hughes 01223 582739
IP			

© Barker & Associates LLI



SITE NAME:	Church of St Mary, Mill Lane, Ashwell	C14 church (completed 1381). C15 north porch and aisle windows. Ashwell stone and flint rubble with red brick.
DESIGNATION:	Listed Place of Worship grade I, CA	Low pitched slate roofs behind parapets. West tower is of four stages and has deeply projecting, stepped-angle buttresses. Contains nationally important medieval graffiti
CONDITION:	Very bad	co-eval with tower. Primary issue is the dramatic decay to the clunch stone on the tower, and the north aisle roof
PRIORITY CATEGORY:	A (A)	covering is nearing the end of its life. Parish working on
OWNER TYPE:	Religious organisation	project development with an Historic England Cv-19 grant to shape and scope refreshed National Lottery Heritage
LIST ENTRY NUMBER:	1102715	Fund bid.

© Historic England



Contact: Trudi Hughes 01223 582739 Parish Church, some of nave walling possibly C12. Chancel rebuilt or lengthened early C13; S aisle & W tower c1340 Church of St Vincent, SITE NAME: Caldecote Road, Newnham or earlier. 1420-40 repairs by John of Wheathampstead, Listed Place of Worship grade Abbot of St. Albans, probably including E window, stair DESIGNATION: II*, CA turret and S porch. Renovated 1881. Clunch rubble masonry with dressed stone visible on stair turret. Cement CONDITION: Poor rendered with incised lines to imitate ashlar. Roof not PRIORITY CATEGORY: C (New entry) visible, tiles on S porch. Nave: 3 bays. Wall paintings possibly at risk due to dampness from drains, walls OWNER TYPE: Religious organisation harbouring dampness; Meeting with Architect and Parish in July 2021 planned. LIST ENTRY NUMBER: 1347335 ntact· Tri udi Hughes 01223 582739

© Historic England



		Contact: Trudi Hughes 01223 582739
SITE NAME:	Church of St John the Baptist, Melbourn Street, Royston	Originally church of Augustinian Priory, founded second half C12, converted to parish church post-Dissolution. C nave and aisles, C16 west tower, C19 chancel and east of south aisle. Nave re-profed early C16, C15, canved st
DESIGNATION:	Listed Place of Worship grade I, CA	nave and aisles, C16 west tower, C19 chancel and east end of south aisle. Nave re-roofed early C16. C15 carved stone figures of St Thomas Becket and Madonna and Child. Richly
CONDITION:	Very bad	carved C15 wood pulpit and lectern. C18 and C19 wall monuments, including carved monument 1732 and
PRIORITY CATEGORY:	RITY CATEGORY: F (F) monumen	monument of 1834 with marble open book. Major fire in
OWNER TYPE:	Religious organisation	December 2018. Tower and part of the nave damaged. Under repair: work delayed by Covid-19. Due to finish end
LIST ENTRY NUMBER:	1295575	July 2021.
		Contact: Trudi Hughes 01223 582739

© Historic England

SITE NAME:	Romano-British small town and late Iron Age settle	ement at Baldock	
DESIGNATION:	Scheduled Monument, part in CA	LIST ENTRY NUMBER:	1016305
CONDITION:	Generally unsatisfactory with major localised problems	TREND:	Declining
PRINCIPAL VULNERABILITY:	Arable ploughing	NEW ENTRY?:	No
OWNER TYPE:	Mixed, multiple owners	CONTACT:	David Kenny 01223 582760
SITE NAME:	Slight univallate hillfort on Wilbury Hill, Ickleford		
SITE NAME: DESIGNATION:	Slight univallate hillfort on Wilbury Hill, Ickleford Scheduled Monument	LIST ENTRY NUMBER:	1016410
	5	LIST ENTRY NUMBER: TREND:	1016410 Stable
DESIGNATION:	Scheduled Monument Generally satisfactory but with significant localised		

PRIORITY CATEGORIES

Immediate risk of further rapid deterioration or loss of fabric; no А

solution agreed. Immediate risk of further rapid deterioration or loss of fabric; В solution agreed but not yet implemented.

C Slow decay; no solution agreed.

Slow decay; solution agreed but F not yet implemented. D Under repair or in fair to good repair, but no user identified; or under threat of vacancy with no obvious new user (applicable only to buildings capable of beneficial use).

Е

Repair scheme in progress and (where applicable) end use or user identified; or functionally redundant buildings with new use agreed but not yet implemented.

NOTE Last year's priority category is shown in brackets (otherwise, New Entry is noted).

ABBREVIATIONS

CA LB

- LPA
- Conservation Area Listed Building Local Planning Authority National Park NP
- RPG
- Registered Park and Garden Scheduled Monument SM
- UA Unitary Authority WHS World Heritage Site

HERITAGE AT RISK 2021 / EAST OF ENGLAND / NORTH HERTFORDSHIRE / ST ALBANS / STEVENAGE

SITE NAME:	Royston Cave, Royston		
DESIGNATION:	Scheduled Monument, CA	LIST ENTRY NUMBER:	1015594
CONDITION:	Generally satisfactory but with significant localised problems	TREND:	Declining
PRINCIPAL VULNERABILITY:	Flooding - External causes	NEW ENTRY?:	No
OWNER TYPE:	Local authority	CONTACT:	Jess Tipper 01223 582769
SITE NAME:	Wymondley Priory, barn, moat, associated earthwo Wymondley	orks, enclosures, pl	atforms, hollow-way and conduit head,
DESIGNATION:	Scheduled Monument, 5 LBs	LIST ENTRY NUMBER:	1013338
CONDITION:	Generally satisfactory but with significant localised problems	TREND:	Stable
PRINCIPAL VULNERABILITY:	Development requiring planning permission	NEW ENTRY?:	No

ST ALBANS

ST ALDAINS			
© Historic England	SITE NAME:	The Benedictine Priory of St Mary (Sopwell Priory) and the post-medieval mansions known as Sopwell House or Lee Hall	Remains of post-Dissolution mansion on site of medieval priory. A major programme of repair works to the ruins has been carried out, with only a final phase of consolidation now required in order to take the site off the
	DESIGNATION:	Scheduled Monument, LB grade II, part in CA	register. This last phase has yet to be programmed.
	CONDITION:	Poor	
	OCCUPANCY:	N/A	
	PRIORITY CATEGORY:	D (F)	
	OWNER TYPE:	Local authority	
	LIST ENTRY NUMBER:	1019137	Contact: Jess Tipper 01223 582769

STEVENAGE

SITE NAME:	Broadwater, South east of Stevenage area		
DESIGNATION:	Conservation Area	NEW ENTRY?:	No
CONDITION:	Poor	TREND:	Deteriorating
VULNERABILITY:	Medium	CONTACT:	Caroline Danby (LPA) 01438 242823
SITE NAME:	Rectory Lane and St Nicholas		
DESIGNATION:	Conservation Area, 9 LBs	NEW ENTRY?:	No
CONDITION:	Fair	TREND:	Deteriorating
VULNERABILITY:	High	CONTACT:	Caroline Danby (LPA) 01438 242823
SITE NAME:	Town Square		
DESIGNATION:	Conservation Area, 2 LBs	NEW ENTRY?:	No
CONDITION:	Poor	TREND:	Deteriorating
VULNERABILITY:	Medium	CONTACT:	Caroline Danby (LPA) 01438 242823

PRIORITY CATEGORIES

- implemented. C Slow decay; no solution agreed.

 A Immediate risk of further rapid deterioration or loss of fabric; no solution agreed.
 B Immediate risk of further rapid deterioration or loss of fabric; solution agreed but not yet implemented.
 C Slow decay: no solution agreed. use).

Repair scheme in progress and (where applicable) end use or user identified; or functionally redundant buildings with new use agreed but not yet implemented.

NOTE Last year's priority category is shown in brackets (otherwise, New Entry is noted).

- CA Conservation Area LB Listed Building LPA Local Planning Authon NP National Park RPG Registered Park and 0 SM Scheduled Monumen UA Unitary Authority WHS World Heritage Site

 - Conservation Area Listed Building Local Planning Authority National Park Registered Park and Garden Scheduled Monument

THREE RIVERS

	SITE NAME:	Langleybury House, Langleybury, Abbots Langley	Country house c1725. Formerly in use as part of a school but vacant since 1996. Proposals for the repair of the house of t
	DESIGNATION:	Listed Building grade II*	have yet to be implemented, and while use of the buildings for filming helps ensure their protection, the
	CONDITION:	Fair	implementation of a comprehensive scheme remains desirable.
	OCCUPANCY:	Part occupied/part in use	
	PRIORITY CATEGORY:	C (C)	
	OWNER TYPE:	Commercial company	
© Historic England	LIST ENTRY NUMBER:	1173157	Contact: Lynette Fawkes 01223 582751

WATFORD

	SITE NAME:	Little Cassiobury and former stable block, Hempstead Road	Late C17 house built as dower house to Cassiobury. Last occupied as offices, the building has been empty for many
	DESIGNATION:	Listed Building grade II*, CA	years. Various repairs have been carried out over this period. Lease taken from Hertfordshire County Council by
	CONDITION:	Poor	Watford Borough Council, who accepted a Historic England Repair Grants for Heritage at Risk grant in 2016 to
	OCCUPANCY:	Vacant/not in use	prepare a condition survey and Conservation Manageme
	PRIORITY CATEGORY:	C (C)	Plan, now completed. Discussions ongoing about the future use of the building.
	OWNER TYPE:	Local authority	
© Historic England	LIST ENTRY NUMBER:	1175392	Contact: Robert Parkinson

WELWYN HATFIELD

III

©۲

	SITE NAME:	Paine Bridge at Brocket Hall, Marford Road, Lemsford, Hatfield	Classical bridge, built of stone to designs of James Paine in 1772. Stonework facing has failed on all four bridge abutments and exposed the brick core.
	DESIGNATION:	Listed Building grade II*, RPG grade II	
D Historic England	CONDITION:	Poor	
	OCCUPANCY:	N/A	
	PRIORITY CATEGORY:	C (C)	
	OWNER TYPE:	Commercial company	
	LIST ENTRY NUMBER:	1173560	Contact: Lynette Fawkes 01223 582751

LUTON (UA)

SITE NAME:	High Town Road		
DESIGNATION:	Conservation Area, 4 LBs	NEW ENTRY ?:	No
CONDITION:	Very bad	TREND:	Improving significantly
VULNERABILITY:	Low	CONTACT:	Gemma Davies (LPA) 01582 546548
SITE NAME:	Plaiters Lea, Town Centre		
	Thatter's Lea, Town Centre		
DESIGNATION:	Conservation Area, 9 LBs	NEW ENTRY?:	No
DESIGNATION: CONDITION:		NEW ENTRY?: TREND:	No Improving significantly

PRIORITY CATEGORIES

- C Slow decay; no solution agreed.

 A Immediate risk of further rapid deterioration or loss of fabric; no solution agreed.
 B Immediate risk of further rapid deterioration or loss of fabric; solution agreed but not yet implemented.
 C Slow decay: no solution agreed. use).

Repair scheme in progress and (where applicable) end use or user identified; or functionally redundant buildings with new use agreed but not yet implemented.

NOTE Last year's priority category is shown in brackets (otherwise, New Entry is noted).

- CA Conservation Area LB Listed Building LPA Local Planning Authon NP National Park RPG Registered Park and 0 SM Scheduled Monumen UA Unitary Authority WHS World Heritage Site

 - Conservation Area Listed Building Local Planning Authority National Park Registered Park and Garden Scheduled Monument

NORFOLK

BRECKLAND

The second secon	SITE NAME:	Guntons Farmhouse, Reymerston Road, Garvestone, "Garvestone	Timber-framed manor house, late C16. General lack of repairs leading to areas of decay, particularly long-standing decay in rear stair tower. Ongoing discussion with owners
1. An and L	DESIGNATION:	Listed Building grade II*	abou't repair strategy but solution still to be agreed and implemented.
	CONDITION:	Poor	
	OCCUPANCY:	Occupied/in use	
	PRIORITY CATEGORY:	C (C)	
	OWNER TYPE: Private		
	LIST ENTRY NUMBER:	1342566	Contact: David Eve 01223 582721

© Historic England

© Historic England



A A	SITE NAME:	Shadwell Court and clock tower, Brettenham	Country house c1720 with substantial C19 additions and large C19 stables attached. The house and stables have
	DESIGNATION:	Listed Building grade I, RPG grade II	been unoccupied for many years. The house was affected by severe dry rot outbreaks set off by leaks in the roof but extensive roof repairs have been undertaken and the main
	CONDITION:	Poor	building is now stabilising. The attached stable yard is in poor condition and in need to urgent repair.
	OCCUPANCY:	Vacant/not in use	poor condition and in need to digent repair.
	PRIORITY CATEGORY:	C (C)	
	OWNER TYPE:	Commercial company	
	LIST ENTRY NUMBER:	1076940	Contact: David Eve 01223 582721



	SITE NAME:	Dereham Maltings, Norwich Road, East Dereham, Dereham	Large complex of C19 maltings, disused and vacant. Proposal to build houses on part of land and bring maltings
	DESIGNATION:	Listed Building grade II*	back into use. Initial works carried out to maltings and permission granted for fuller program of repairs and
	CONDITION:	NDITION: Poor	refurbishment.
	OCCUPANCY:	Vacant/not in use	
	PRIORITY CATEGORY:	E (E)	
	OWNER TYPE:	Private	
	LIST ENTRY NUMBER:	1246348	Contact: David Eve 01223 582721

© Andrew Gayton



SITE NAME:

DESIGNATION:

CONDITION.

OCCUPANCY:

© Historic England



PRIORITY CATEGORY:	B (B)	
OWNER TYPE:	Religious organisation	
LIST ENTRY NUMBER:	1004007	Contact: David Kenny 01223 582760
SITE NAME:	Windmill, Green Lane, Old Buckenham	A brick tower mill of 1818, now with reinstated cap and sails. Described in the Statutory List as being the largest
DESIGNATION:	Listed Building grade II*, CA	diameter mill in England, driving five pairs of millstones with machinery that includes an unusually large crown wheel.
CONDITION:	Poor	There is extensive cracking and bulging of the brickwork, leakage in the cap and deterioration of timber in the
OCCUPANCY:	Occupied/in use	crosstrees, the fantail and its frame. A phased programme
PRIORITY CATEGORY:	B (B)	of repair has been completed with assistance from Historic England Repair Grants for Heritage at Risk
OWNER TYPE:	Other not for profit group	

structural stability.

Contact: Trudi Hughes 01223 582739

A C14 church tower, now a ruin. In 1734 the eastern face

chancel. A vertical crack in the west face of the tower runs the full height of the structure giving rise to concern for its

of the tower collapsed and the building was abandoned.

monument, with no upstanding remains of the nave or

Only part of the tower survives as a free-standing

PRIORITY CATEGORIES

© Historic England

- Immediate risk of further rapid deterioration or loss of fabric; no А
- solution agreed. Immediate risk of further rapid deterioration or loss of fabric; В solution agreed but not yet implemented.
- C Slow decay; no solution agreed.
- Slow decay; solution agreed but F not yet implemented. D Under repair or in fair to good repair, but no user identified; or under threat of vacancy with no Е obvious new user (applicable only to buildings capable of beneficial

LIST ENTRY NUMBER:

use).

Repair scheme in progress and (where applicable) end use or user identified; or functionally redundant buildings with new use agreed but not yet implemented.

Other not for profit group

1342467

Tower of All Saints' Church,

Scheduled Monument, LB grade

Garboldisham

Vacant/not in use

II, CA

Poor

NOTE Last year's priority category is shown in brackets (otherwise, New Entry is noted).

ABB	REVIATI	ONS
	-	

- CA LB
- LPA
- Conservation Area Listed Building Local Planning Authority National Park
- NP RPG
- Registered Park and Garden Scheduled Monument SM
- UA WHS Unitary Authority World Heritage Site

CONDITION:

OCCUPANCY:

OWNER TYPE:

SITE NAME:

DESIGNATION:

CONDITION:

OCCUPANCY:

OWNER TYPE:

SITE NAME:

DESIGNATION:

CONDITION:

OWNER TYPE-

D

Е

PRIORITY CATEGORY:

LIST ENTRY NUMBER:

PRIORITY CATEGORY:

LIST ENTRY NUMBER:

PRIORITY CATEGORY:



Ruins of St Andrew's Church, Ruinous CI4 church of flint with ashlar dressings; significant architectural details survive throughout. The remains form a significant monument in the local landscape but are in a Scheduled Monument, LB grade dangerous condition with loose masonry and are cordoned off. Negotiations are ongoing regarding securing grant assistance in order to implement urgent repairs.

© Historic England



	LIST ENTRY NUMBER:	1004012	Contact: David Kenny 01223 582760
	SITE NAME:	Church of All Saints, Stanford	CI2 and later medieval church, now closed. Leased to the
	DESIGNATION:	Listed Building grade I	Ministry of Defence and in battlefield training area. Chancel arch in danger of collapse and propped by structural
	CONDITION:	Very bad	scaffold. Masonry is falling from the tower. Diocese of Norwich and the Ministry of Defence are in discussion with
	OCCUPANCY:	Vacant/not in use	Historic England about the scope of essential repair work
-	PRIORITY CATEGORY:	A (A)	and future management of the building.
	OWNER TYPE:	Religious organisation	
	LIST ENTRY NUMBER:	1172174	Contact: David Eve 01223 582721

Roudham and Larling

Religious organisation

Church of Peter. Thetford

Listed Building grade II*, CA

Church of St Peter and St Paul,

Listed Place of Worship grade I

Church Street, Carbrooke

Religious organisation

Poor

B (B)

Poor

F (A)

1305276

Occupied/in use

Local authority

1219326

Ш

Very bad

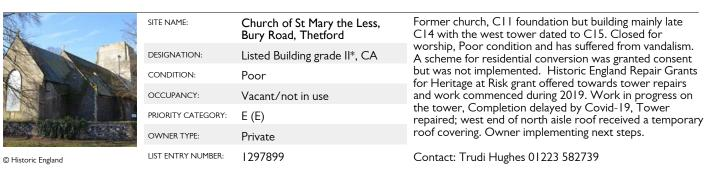
N/A

A (A)

© Historic England

© Historic England

Ĩ.



Former parish church of CI4 origins, now redundant, owned by Thetford Town Council and let for community use. Walls of flint and flushwork with distinctive chequerwork in the tower buttresses. The north aisle roof is leaking. There is noticeable structural movement in the south buttresses of the nave and one of the attached boundary walls is unstable. The project development stage of a Historic England Repair Grants for Heritage at Risk grant has been completed, and holding repairs under that grant will be carried out pending fund-raising for the main work.

Contact: Trudi Hughes 01223 582739

Late C13 and C15, on site of Knights Hospitallers settlement. Flint with ashlar quoins. Early C15 four-stage tower with diagonal buttresses. C13 chancel, C15 hammerbeam roof to nave. Cracking at high level on tower and flint losses from parapet. Belfry and silence chamber floors may require extensive repair or replacement. Dampness internally, especially on south wall, due to failing rainwater gutters and rainwater disposal arrangements. In 2020 Historic England awarded a Covid-19 Emergency Heritage at Risk grant for small urgent repairs due to be completed in 2021.

Contact: Domenico D'Alessandro 01223 582742

© Historic England Archive

- Immediate risk of further rapid deterioration or loss of fabric; no
- solution agreed. Immediate risk of further rapid deterioration or loss of fabric; solution agreed but not yet implemented.
- Slow decay; no solution agreed. С
- Slow decay; solution agreed but F not yet implemented. Under repair or in fair to good
- repair, but no user identified; or under threat of vacancy with no obvious new user (applicable only to buildings capable of beneficial use)

Repair scheme in progress and (where applicable) end use or user identified; or functionally redundant buildings with new use agreed but not yet implemented.

NOTE Last year's priority category is shown in brackets (otherwise. New Entry is noted).

- Conservation Area Listed Building
- LB I PA
- Local Planning Authority National Park NP
- Registered Park and Garden Scheduled Monument RPG
- SM ΪA
- Unitary Authority World Heritage Site ŴĤS

HERITAGE AT RISK 2021 / EAST OF ENGLAND / BRECKLAND

10,00	SITE NAME:	Church of St Mary, Church Road, Elsing	Parish church. Built by Sir Hugh Hastings between 1330 and 1347 replacing an earlier church of which a small
C 6 4	DESIGNATION:	Listed Place of Worship grade I	fragment of walling survives in west wall of nave. West tower, exceptionally wide aisleless nave with north and
Mad -	CONDITION:	Poor	south porches. High level masonry, roofs and rainwater goods failing. Work to south side was completed in 2014.
ACALA	PRIORITY CATEGORY:	C (C)	The church applied for a National Lottery Heritage Fund
mi m l ni	OWNER TYPE:	Religious organisation	Grants for Places of Worship grant in 2017 for the north side windows and drains, but was unsuccessful.
	LIST ENTRY NUMBER:	1342548	Contact: Domenico D'Alessandro 01223 582742

© Historic England

	SITE NAME:	Church of St Andrew, Fairstead Lane, Little Cressingham	Parish church. The C15 tower is partially demolished and the two westernmost bays of the nave and south aisle are
1	DESIGNATION:	Listed Place of Worship grade I	roofless. The present entrance is to the west in the brick wall dividing the roofed church in use from the ruin. A
DELE	CONDITION:	Poor	corrugated roof covers the south aisle, while the nave is roofed in plain tile. Roof is leaking with damp penetration
	PRIORITY CATEGORY:	B (A)	in aisles. Vegetation growth on the building is also an issue.
	OWNER TYPE:	Religious organisation	In 2020 Historic England awarded a Covid-19 Emergency Heritage at Risk grant for project development work.
	LIST ENTRY NUMBER:	1077227	Contact: Domenico D'Alessandro 01223 582742

© Historic England

	SITE NAME:	Church of St Peter, Merton	C12 and C14 parish church in parkland. Surviving round
	DESIGNATION:	Listed Place of Worship grade I	tower to the west. Surviving mid C14 screen; C15 nave roof and early C17 box pews internally. The south aisle
A ANT	CONDITION:	Very bad	roof was re-covered in 2014 and the south nave roof is currently covered with plastic sheeting. The building has
1 1 1 N	PRIORITY CATEGORY:	A (F)	been a victim of heritage crime. National Lottery Heritage
	OWNER TYPE:	Religious organisation	Fund grant aided repairs completed in 2021. Additional urgent repairs required; the congregation are considering
	LIST ENTRY NUMBER:	1172419	the next steps.

© Historic England

10 S (

SITE NAME:	Church of St Mary, Holt Road, North Elmham	Parish church, medieval and later. Flint with ashlar some brick dressings. West tower, aisled nave with
DESIGNATION:	Listed Place of Worship grade I, CA	porch and chancel with flanking chapels. The south roof structure is in poor condition and has been pr up. There is an area of algal growth over most of t
CONDITION:	Poor	aisle north wall at low level as well as around t the nave columns. The nave roof south slope
PRIORITY CATEGORY:	B (B)	few locations. Historic England offered a grant for u
OWNER TYPE:	Religious organisation	repairs to the south transept which have been com in 2021.
LIST ENTRY NUMBER:	1306186	Contact: Domenico D'Alessandro 01223 582742

rish church, medieval and later. Flint with ashlar and me brick dressings. West tower, aisled nave with south rch and chancel with flanking chapels. The south transept of structure is in poor condition and has been propped There is an area of algal growth over most of the north e north wall at low level as well as around the base of nave columns. The nave roof south slope is leaking in a v locations. Historic England offered a grant for urgent pairs to the south transept which have been completed 2021.

Contact: Domenico D'Alessandro 01223 582742

© Anastasia Moskvina



SITE NAME:	Church of St Nicholas, The Street, North Lopham	Early C14 nave and chancel; mid C14 south aisle and porch; C19 north vestry and porch. Concrete plain tiles on
DESIGNATION:	Listed Place of Worship grade I, CA	nave and chancel roofs; north vestry roof in slate. Walls are flint with limestone dressings. Loose masonry at top of the tower; structural repairs required to chancel east wall.
CONDITION:	Very bad	Failing rainwater systems causing excessive dampness, some structural movement and progressive deterioration
PRIORITY CATEGORY:	B (A)	to windows. Historic England Covid-19 grant awarded
OWNER TYPE:	Religious organisation	2021 to scope repairs.
LIST ENTRY NUMBER:	1077430	Contact: Trudi Hughes 01223 582739

© Nicholas Warns Architects

PRIORITY CATEGORIES

- Immediate risk of further rapid deterioration or loss of fabric; no А
- solution agreed. Immediate risk of further rapid deterioration or loss of fabric; В solution agreed but not yet implemented.
- C Slow decay; no solution agreed.
- Slow decay; solution agreed but F not yet implemented.

D

Е

Under repair or in fair to good repair, but no user identified; or under threat of vacancy with no obvious new user (applicable only to buildings capable of beneficial use).

Repair scheme in progress and (where applicable) end use or user identified; or functionally redundant buildings with new use agreed but not yet implemented.

NOTE Last year's priority category is shown in brackets (otherwise, New Entry is noted).

- Conservation Area Listed Building Local Planning Authority National Park CA
- LB LPA
- NP RPG
 - Registered Park and Garden Scheduled Monument
- SM
- UA WHS Unitary Authority World Heritage Site

HERITAGE AT RISK 2021 / EAST OF ENGLAND / BRECKLAND

	SITE NAME:	Church of St Mary, Mattishall Lane, North Tuddenham	Unusually large parish church, medieval and later, with medieval rood screen with polychrome decoration and
	DESIGNATION:	Listed Place of Worship grade I	painted figures; stained glass (medieval, but salvaged from elsewhere in the C19), and C19 polychrome decoration to the interior generally. Rainwater penetration and poor ground drainage are causing damp conditions which threaten these historic features. Progressive deterioration and cracking are also occurring to the facework and buttresses of the tower. Historic England offered a Repair Grant for urgent repairs to the Tower which are due to be completed in 2022.
	CONDITION:	Very bad	
	PRIORITY CATEGORY:	F (A)	
	OWNER TYPE:	Religious organisation	
	LIST ENTRY NUMBER:	1169192	
Historic England			Contact: Domenico D'Alessandro 01223 582742

© Historic England

Service of the servic



SITE NAME:	Church of All Saints, Church Lane, Old Buckenham	Church with C12 origins and round tower partly rebuilt in C14 and restored in 1858. Widespread loss of pointing to
DESIGNATION:	Listed Place of Worship grade I, CA	brickwork of tower upper stage and some fall of flint rubble from stage below. North slope of thatched nave roof shows thinning and some sagging plus quite shallow
CONDITION:	Poor	oversailing detail at eaves. Tower repairs completed but leakage at junction of chancel and nave roofs. Thatch on
PRIORITY CATEGORY:	F (F)	south nave slope now slipping and is in need of
OWNER TYPE:	Religious organisation	replacement. Important Medieval fabric at risk internally. The National Lottery Heritage Fund awarded a grant in
LIST ENTRY NUMBER:	1342465	2019.
		Contact: Trudi Hughes 01223 582739

© Historic England

100 M	SITE NAME:	Church of St Peter, Church Road, Shropham	Parish church featuring mid C13 nave, north aisle and chancel; remodelled in C15. C15 west tower restored 1867. Flint with ashlar dressings and slated roofs. North nave roof heavily tingled (a form of temporary repair) and may require replacement in near future. Beetle attack in timbers. Slow decline with monitoring ongoing. The congregation are seeking grant funding for the repairs.
1 1	DESIGNATION:	Listed Place of Worship grade I	
	CONDITION:	Poor	
	PRIORITY CATEGORY:	C (C)	
	OWNER TYPE:	Religious organisation	
	LIST ENTRY NUMBER:	1077578	Contact: Domenico D'Alessandro 01223 582742

© Historic England

CONDITION: PRIORITY CAT OWNER TYPE:	SITE NAME:	Church of St Mary, Sporle with Palgrave	Parish church, medieval and later. Flint with ashlar and some brick dressings. C13 to C14 west tower with angle
	DESIGNATION:	Listed Place of Worship grade I	buttresses and a rectangular stair projection to south east. Remains of a C15 parclose screen and a late medieval
	CONDITION:	Poor	cyclical wall painting in south aisle. The building has been subject to heritage crime. The south aisle has been re-
	PRIORITY CATEGORY:	C (F)	roofed but there remain concerns regarding the condition
	OWNER TYPE:	Religious organisation	of the walls and the very important wall paintings. The building and wall paintings are being monitored.
	LIST ENTRY NUMBER:	1169820	Contact: Trudi Hughes 01223 582739

© Nicholas Warns Architects



SITE NAME:	Church of St Andrew, Tottington	Parish church dating to I 360, restored 1885-6 by EP Willis. Rendered flint with ashlar quoins and tiled and pantiled
DESIGNATION:	Listed Place of Worship grade II*	roofs. West tower of four stages. The condition of high- level stonework on the tower is of concern and the chance
CONDITION:	Fair	ceiling is at risk of collapse. This is one of a number of battlefield churches under review by Historic England, the
PRIORITY CATEGORY:	C (C)	Diocese of Norwich and the Ministry of Defence.
OWNER TYPE:	Religious organisation	
LIST ENTRY NUMBER:	1342814	Contact: David Eve 01223 582721

© Historic England

PRIORITY CATEGORIES

- Immediate risk of further rapid deterioration or loss of fabric; no А
- Immediate risk of further rapid deterioration or loss of fabric; solution agreed but not yet В implemented.
- C Slow decay; no solution agreed.
- D Slow decay; solution agreed but F not yet implemented.
 E Under repair or in fair to good repair, but no user identified; or under threat of vacancy with no obvious new user (applicable only to buildings capable of beneficial use) use).

Repair scheme in progress and (where applicable) end use or user identified; or functionally redundant buildings with new use agreed but not yet implemented.

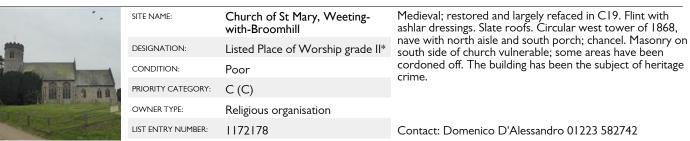
NOTE Last year's priority category is shown in brackets (otherwise, New Entry is noted).

ABBREVIATIONS

- CA LB
- LPA NP RPG SM
- Conservation Area Listed Building Local Planning Authority National Park Registered Park and Garden Scheduled Monument
- UA Unitary Authority WHS World Heritage Site

36

HERITAGE AT RISK 2021 / EAST OF ENGLAND / BRECKLAND



© Ely Diocese

SITE NAME:	Tumulus west of Leader's Spinney, Banham		
DESIGNATION:	Scheduled Monument	LIST ENTRY NUMBER:	1003161
CONDITION:	Extensive significant problems	TREND:	Declining
PRINCIPAL VULNERABILITY:	Arable ploughing	NEW ENTRY?:	No
OWNER TYPE:	Commercial company	CONTACT:	David Kenny 01223 582760
SITE NAME:	Roman villa west of Woodrising Wood, Cranwort	h	
DESIGNATION:	Scheduled Monument	LIST ENTRY NUMBER:	1003930
CONDITION:	Generally satisfactory but with significant localised problems	TREND:	Declining
PRINCIPAL VULNERABILITY:	Arable ploughing	NEW ENTRY?:	No
OWNER TYPE:	Mixed, multiple owners	CONTACT:	David Kenny 01223 582760
SITE NAME:	Leylands Farm Romano-British site, Hockwold, Ho	ckwold cum Wilto	n / Weeting-with-Broomhill
DESIGNATION:	Scheduled Monument	LIST ENTRY NUMBER:	1003621
CONDITION:	Generally unsatisfactory with major localised problems	TREND:	Declining
PRINCIPAL VULNERABILITY:	Arable ploughing	NEW ENTRY?:	No
OWNER TYPE:	Mixed, multiple owners	CONTACT:	David Kenny 01223 582760
SITE NAME:	Ruins of St Lawrence's Church, Wretham		
DESIGNATION:	Scheduled Monument, LB grade II	LIST ENTRY NUMBER:	1004015
CONDITION:	Extensive significant problems	TREND:	Declining
PRINCIPAL VULNERABILITY:	Collapse	NEW ENTRY?:	Yes
OWNER TYPE:	Private	CONTACT:	James Albone 01223 582781
SITE NAME:	Dereham, Dereham / Scarning		
DESIGNATION:	Conservation Area, 97 LBs	NEW ENTRY?:	No
CONDITION:	Poor	TREND:	Deteriorating
VULNERABILITY:	Medium	CONTACT:	Andrew Gayton (LPA) 01362 65625
SITE NAME:	Thetford		
DESIGNATION:	Conservation Area, 173 LBs, 9 SMs	NEW ENTRY ?:	No
	, ,		
CONDITION:	Poor	TREND:	Deteriorating significantly

PRIORITY CATEGORIES

Immediate risk of further rapid deterioration or loss of fabric; no А

D

Е

- solution agreed. Immediate risk of further rapid deterioration or loss of fabric; В solution agreed but not yet implemented.
- C Slow decay; no solution agreed.

Slow decay; solution agreed but F not yet implemented.

Under repair or in fair to good repair, but no user identified; or under threat of vacancy with no obvious new user (applicable only to buildings capable of beneficial use).

Repair scheme in progress and (where applicable) end use or user identified; or functionally redundant buildings with new use agreed but not yet implemented.

NOTE Last year's priority category is shown in brackets (otherwise, New Entry is noted).

ABBREVIATIONS

CA

- LB LPA
- Conservation Area Listed Building Local Planning Authority National Park NP RPG
- Registered Park and Garden Scheduled Monument SM

UA WHS Unitary Authority World Heritage Site

HERITAGE AT RISK 2021 / EAST OF ENGLAND / BROADLAND

BROADLAND

©

	SITE NAME:	Burgh Mill, The Street, Burgh and Tuttington	Three-storey C18 watermill on the River Bure. Milling has ceased and the vacant building is in disrepair. Internal
	DESIGNATION:	Listed Building grade II*, CA	structural propping in place. Owner completed substantial first phase of repairs to weatherboarding and temporary
	CONDITION:	Very bad	repairs to rainwater disposal arrangements in 2015. Lo Planning Authority and Historic England discussing next
	OCCUPANCY:	Vacant/not in use	steps with owner.
	PRIORITY CATEGORY:	A (A)	
	OWNER TYPE:	Private	
© Historic England	LIST ENTRY NUMBER:	1250712	Contact: Domenico D'Alessandro 01223 582742

© Historic England	SITE NAME:	Drayton Lodge, Drayton High Road, Drayton	Ruinous hunting lodge constructed early C15, reputedly by Sir John Fastolft. Built of soft brick, the monument is in
	DESIGNATION:	Scheduled Monument and Listed Building grade II*	need of structural repairs, repointing, and repairs to wall tops.
	CONDITION:	Poor	
	OCCUPANCY:	N/A	
	PRIORITY CATEGORY:	B (B)	
	OWNER TYPE:	Commercial company	
	LIST ENTRY NUMBER:	1003999 and 1306023	Contact: James Albone 01223 582781

DESIGNATION: Listed Place of Worship grade I CONDITION: Fair PRIORITY CATEGORY: F (F) OWNER TYRE: Palizieue exemption		SITE NAME:	Church of All Saints, Beighton, Church Hill, Beighton	Church dated as C14-C15 but possibly earlier. Medieval scissor-braced and thatched nave roof is in poor condition.
PRIORITY CATEGORY: F (F) WINER TYRE: Palizious exemplication PRIORITY CATEGORY: F (F) PRIORITY F (F) PRIOR		DESIGNATION:	Listed Place of Worship grade I	
PRIORITY CATEGORY: F (F) towards the repair work. Work to the wall painting, funded by Historic England's Covid 19 emergency grant, are		CONDITION:	Fair	Heritage Fund awarded a Grants for Places of Worship i
		PRIORITY CATEGORY:	F (F)	towards the repair work. Work to the wall painting, funded
underway.		OWNER TYPE:	Religious organisation	by Historic England's Covid 19 emergency grant, are underway.
LIST ENTRY NUMBER: 1051445 Contact: Trudi Hughes 01223 582739		LIST ENTRY NUMBER:	1051445	Contact: Trudi Hughes 01223 582739

© Historic England

	SITE NAME:	Parish Church of St Agnes, Church Lane, Cawston	Large medieval church built on iron trade wealth, largely C15. Tower funded by the Earl of Suffolk. Hammer beam
	DESIGNATION:	Listed Place of Worship grade I, CA	roof, medieval polychrome decoration on nave and south transept roof structure, and more of the decorative scheme on the rood screen which includes figurative
	CONDITION:	Very bad	painted panels of high quality (by Flemish painters) and c international importance. Widespread ingress of damp c
	PRIORITY CATEGORY:	F (F)	to defective ground and rainwater drainage. leaking roofs
	OWNER TYPE:	Religious organisation	and windows. A programme of repairs has been completed assisted by funding from the National Heritage Lottery
	LIST ENTRY NUMBER:	1263465	Fund.
© Historic England			Contact: Trudi Hughes 01223 582739

SITE NAME:	Roman settlement at Brampton, Brampton / Buxton with Lammas		
DESIGNATION:	Scheduled Monument	LIST ENTRY NUMBER:	1003698
CONDITION:	Extensive significant problems	TREND:	Declining
PRINCIPAL VULNERABILITY:	Arable ploughing	NEW ENTRY?:	No
OWNER TYPE:	Private, multiple owners	CONTACT:	David Kenny 01223 582760

PRIORITY CATEGORIES

- C Slow decay; no solution agreed.

 A Immediate risk of further rapid deterioration or loss of fabric; no solution agreed.
 B Immediate risk of further rapid deterioration or loss of fabric; solution agreed but not yet implemented.
 C Slow decay: no solution agreed. use).

Repair scheme in progress and (where applicable) end use or user identified; or functionally redundant buildings with new use agreed but not yet implemented.

NOTE Last year's priority category is shown in brackets (otherwise, New Entry is noted).

- CA Conservation Area LB Listed Building LPA Local Planning Authon NP National Park RPG Registered Park and 0 SM Scheduled Monumen UA Unitary Authority WHS World Heritage Site Conservation Area Listed Building Local Planning Authority National Park Registered Park and Garden Scheduled Monument

GREAT YARMOUTH



SITE NAME:	Great Yarmouth town walls, Great Yarmouth	Medieval town walls, just over a mile long with elev surviving towers. Work started in 1276 and took n
DESIGNATION:	Scheduled Monument, LB grade II, 3 CAs	than a century to complete. Some of the masonry condition; other sections of upstanding town walls by the Borough Council, and areas in multiple sepa
CONDITION:	Very bad	ownership, are at risk from loss, particularly at high The Borough Council has secured a Historic Englar
OCCUPANCY:	Vacant/not in use	Repair Grants for Heritage at Risk to support a pha
PRIORITY CATEGORY:	F (B)	programme of repairs starting in 2018 and finishing spring 2024. Work is on site.
OWNER TYPE:	Mixed, multiple owners	
LIST ENTRY NUMBER:	1003782	Contact: Domenico D'Alessandro 01223 582742

ieval town walls, just over a mile long with eleven ving towers. Work started in 1276 and took more a century to complete. Some of the masonry is in fair lition; other sections of upstanding town walls owned e Borough Council, and areas in multiple separate ership, are at risk from loss, particularly at high level. Borough Council has secured a Historic England ir Grants for Heritage at Risk to support a phased ramme of repairs starting in 2018 and finishing in g 2024. Work is on site.

© Historic England

© Historic England



No and No.	SITE NAME:	Medieval vaults under, 50-56, Howard Street South, Great Yarmouth	C12 and C14 vaulted undercroft of possible medieval merchant's house. Water penetration, condensation and the poor condition of existing shoring mean that the
and and a	DESIGNATION:	Scheduled Monument, part in CA	structure is at risk of failure.
	CONDITION:	Poor	
	OCCUPANCY:	N/A	
	PRIORITY CATEGORY:	A (A)	
	OWNER TYPE:	Private, multiple owners	
	LIST ENTRY NUMBER:	1003935	Contact: James Albone 01223 582781



SITE NAME: DESIGNATION: CONDITION: CONDITION: OCCUPANCY: PRIORITY CATEGORY: OWNER TYPE:	The Winter Gardens, Marine Parade, Great Yarmouth	Cast iron seaside winter gardens, situated on the seafront within the conservation area. Cruciform plan, with lantern	
	DESIGNATION:	Listed Building grade II*, CA	over crossing. Cast iron components corroding due to excess moisture leaking into structure. Borough Council
	CONDITION:	Poor	exploring proposals for reinstating winter gardens funct and possible funding.
	OCCUPANCY:	Vacant/not in use	
	PRIORITY CATEGORY:	C (C)	
	OWNER TYPE:	Local authority	
4	LIST ENTRY NUMBER:	1271608	Contact: David Eve 01223 582721

© Historic England



Parish church founded in 1101 in association with adjacent SITE NAME: Church of St Nicholas, Church Benedictine priory. Considered by Pevsner to be the Plain, Great Yarmouth Listed Place of Worship grade DESIGNATION: II*, CA CONDITION: Poor PRIORITY CATEGORY: A (A) OWNER TYPE: Religious organisation are considering next steps. LIST ENTRY NUMBER: 1096813

© Historic England



SITE NAME:	St Peters Church including presbytery, Lowestoft Road, Great Yarmouth
DESIGNATION:	Listed Place of Worship grade II*
CONDITION:	Very bad
PRIORITY CATEGORY:	F (A)
OWNER TYPE:	Religious organisation
LIST ENTRY NUMBER:	1246581

largest parish church in England. Base of tower early C12, remainder C13; restored in C19. Extensively fire-damaged in World War II and rebuilt. Urgent repairs completed July 2013. Further urgent repairs are needed including to the central tower and the north transept buttress stonework; various other high-level stonework repairs are required. A Listed Places of Worship Roof Repairs Grant was awarded in 2016. Further work remains to be done and the parish

Contact: Domenico D'Alessandro 01223 582742

Roman Catholic church, 1938-9 by Eric Gill. Nave, red brick, pan tile roof. Cruciform plan. Transepts and chancel, all aisled under continuous roofs. Tripartite windows with glazing bars set within stilted pointed arches. Arcades are stilted pointed arches. Gabled narthex at west end with one window. Gabled north porch with 3 glazed arcades and an incised brick carving of St Peter the Fisherman by Anthony Foster to Gill's designs. Windows and rainwater goods are in poor condition. Urgent repairs funded by Historic England under the Heritage Stimulus Fund are due to be completed in late 2021.

Contact: Domenico D'Alessandro 01223 582742

PRIORITY CATEGORIES

© Historic England

Immediate risk of further rapid deterioration or loss of fabric; no

D

Е

use)

- solution agreed. Immediate risk of further rapid В deterioration or loss of fabric; solution agreed but not yet implemented.
- С Slow decay; no solution agreed.
- Slow decay; solution agreed but $\ \ F$ not yet implemented.
- Under repair or in fair to good repair, but no user identified; or under threat of vacancy with no obvious new user (applicable only to buildings capable of beneficial

Repair scheme in progress and (where applicable) end use or user identified; or functionally redundant buildings with new use agreed but not yet implemented.

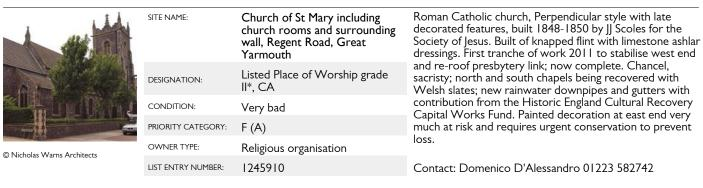
NOTE Last year's priority category is shown in brackets (otherwise. New Entry is noted).

ABBREVIATIONS

- Conservation Area Listed Building LB
- I PA
- Local Planning Authority National Park NP
- Registered Park and Garden Scheduled Monument RPG
- SM
- ΪA Unitary Authority World Heritage Site WHS

39

HERITAGE AT RISK 2021 / EAST OF ENGLAND / GREAT YARMOUTH



DESIGN CONDI PRIORIT OWNER LIST EN	SITE NAME:	Church of St Mary, Black Street, Martham	West tower late CI4, nave and aisles mid CI5, chancel 1456-69 by Robert Everard. Chancel demolished and
	DESIGNATION:	Listed Place of Worship grade I, CA	rebuilt 1855-61 by Philip Boyce and remainder of churc restored. The nave has defective roofing and rainwater goods. A National Lottery Heritage Fund Grants for Pl of Worship grant was accepted 2017, with repair work include re-covering of nave roof, repairing clerestories a
	CONDITION:	Fair	
	PRIORITY CATEGORY:	F (F)	renewal of rainwater goods. Work completed. Occasional
	OWNER TYPE:	Religious organisation	leak in south aisle roof.
	LIST ENTRY NUMBER:	5235	Contact: Trudi Hughes 01223 582739
Architects			

© Nicholas Warns Architects

	SITE NAME:	Church of St Mary, Stokesby Road, Mautby	An early C14 parish church, known as Thrigby church. Restored 1896. Flint with ashlar dressings and brick repairs.
	DESIGNATION:	Listed Place of Worship grade II*	Plain tiles to nave and slate to chancel. Structural movement affecting the chancel is a matter for concern.
	CONDITION:	Poor	The base of the Tower has been fenced off amid concerns of stonework falling off the south belfry opening. The
PI	PRIORITY CATEGORY:	A (A)	mullion is missing and the tracery stonework is precarious.
ATUM	OWNER TYPE:	Religious organisation	The Chancel roof covering is failing, high-level mortar joints are open, flintwork and buttresses are locally poor.
LIEBE	LIST ENTRY NUMBER:	1152375	Contact: Domenico D'Alessandro 01223 582742

© Historic England

ALC I	SITE NAME:	Church of St Peter and St Paul, Repps with Bastwick	Parish church. CI2 west tower with late CI3 belfry; CI4 nave; CI5 chancel demolished and replaced CI8. Whole
	DESIGNATION:	Listed Place of Worship grade II*	church restored C19. Flint with brick and ashlar dressings and brick chancel. Three stage tower, the lower two stages
	CONDITION:	Very bad	circular and pierced by one lancet window to west. Ne for urgent repairs to rainwater goods, roofs and tower
JIZ I MANY	PRIORITY CATEGORY:	A (A)	identified in Quinquennial Inspection report of 2016 and
	OWNER TYPE:	Religious organisation	supplementary report of 2017. High level stonework to tower is failing, presenting safety issues. An application in
	LIST ENTRY NUMBER:	1051024	2017 for a National Lottery Heritage Fund grant was
			unsuccessiui.

© Historic England



		Contact: Domenico D'Alessandro 01223 582742
SITE NAME:	Church of St Peter and St Paul, Church Road, Burgh Castle, Great Yarmouth	Parish church. Late CII west tower and CI3 nave; chancel re-modelled in CI5. North aisle 1847. Flint construction with ashlar dressings and some brick. Slate roofs. Urgent
DESIGNATION:	Listed Place of Worship grade II*	structural work still required to tower, south aisle roof and chancel gable. Some repairs have been completed, but
CONDITION:	Very bad	further major repairs necessary.
PRIORITY CATEGORY:	A (A)	
OWNER TYPE:	Religious organisation	
LIST ENTRY NUMBER:	1051008	Contact: Trudi Hughes 01223 582739

© Nicholas Warns Architects

PRIORITY CATEGORIES

- Immediate risk of further rapid deterioration or loss of fabric; no А
- solution agreed. Immediate risk of further rapid deterioration or loss of fabric; В solution agreed but not yet implemented.
- С Slow decay; no solution agreed.
- Slow decay; solution agreed but F not yet implemented.

D

Е

Under repair or in fair to good repair, but no user identified; or under threat of vacancy with no obvious new user (applicable only to buildings capable of beneficial use)

Repair scheme in progress and (where applicable) end use or user identified; or functionally redundant buildings with new use agreed but not yet implemented.

NOTE Last year's priority category is shown in brackets (otherwise, New Entry is noted).

- CA
- LB LPA
- NP
- Conservation Area Listed Building Local Planning Authority National Park RPG
- Registered Park and Garden Scheduled Monument SM
- UA WHS Unitary Authority World Heritage Site

HERITAGE AT RISK 2021 / EAST OF ENGLAND / GREAT YARMOUTH / KING'S LYNN AND WEST NORFOLK

SITE NAME:	King Street		
DESIGNATION:	Conservation Area, 43 LBs, part in SM	NEW ENTRY ?:	No
CONDITION:	Poor	TREND:	Deteriorating
VULNERABILITY:	High	CONTACT:	Darren Barker 07760166373
SITE NAME:	Market Place, Rows and North Quay		
DESIGNATION:	Conservation Area, 44 LBs, part in SM	NEW ENTRY?:	No
CONDITION:	Poor	TREND:	Improving
VULNERABILITY:	Medium	CONTACT:	Darren Barker 07760166373
SITE NAME:	Seafront		
DESIGNATION:	Conservation Area, 14 LBs, part in RPG grade II	NEW ENTRY ?:	No
DESIGNATION: CONDITION:	Conservation Area, 14 LBs, part in RPG grade II Poor	NEW ENTRY?: TREND:	No Deteriorating
	1 0		

KING'S LYNN AND WEST NORFOLK

	SITE NAME:	Hanse House, St Margaret's Lane, King's Lynn, Hanse House, south Quay, King's Lynn, Hanse House, St Margaret's Place, King's Lynn	Warehouses set around courtyard built for the Hanseatic League c1475 and later extended, with eastern end replaced by elegant C18 townhouse. Formerly County Council offices, disused for a period before permission granted for part conversion to residential use along with
	DESIGNATION:	Listed Building grade I, CA	cafe, bar, indoor market and function rooms, but the scheme has been only partly implemented. The courtyard
	CONDITION:	Poor	roofs are in poor condition with failing tiles, extensive plant growth and signs of water ingress at attic level.
	OCCUPANCY:	Occupied/in use	
© Historic England	PRIORITY CATEGORY:	C (C)	
O Filotoria England	OWNER TYPE:	Commercial company	
	LIST ENTRY NUMBER:	1195393	Contact: David Eve 01223 582721

	SITE NAME:	Medieval Merchant's House, 7,9, King Street	Late CI4 hall house, altered CI5 and CI8. L-plan, with hall range in the rear wing to north of courtyard. Yellow brick
	DESIGNATION:	Listed Building grade II*, CA	with stone dressings, tiled and slate roofs. The interior of no 9 is very damp except for front range. Slates missing
	CONDITION:	Very bad	from roof and defective rainwater disposal arrangements; axial beam with no end bearing. Local Planning Authority
	OCCUPANCY: PRIORITY CATEGORY:	Vacant/not in use	are taking the lead.
		A (A)	
	OWNER TYPE:	Private	
© Historic England	LIST ENTRY NUMBER:	29 3	Contact: Domenico D'Alessandro 01223 582742

		SITE NAME:	Denver Hall, Ely Road, Denver	House with original and unusual C16 features; some C18
		DESIGNATION:	Listed Building grade II*	and C20 alterations. In need of repair and improvement. Roof is in very poor condition. Historic England Covid-19
		CONDITION:	Poor	grant awarded for further detailed survey work to confirm condition, identify and prioritise repairs. Owner to liaise
	OCCUPANCY:	Occupied/in use	with Historic England and Local Authority over next ste	
	PRIORITY CATEGORY:	A (A)		
		OWNER TYPE:	Private	
		LIST ENTRY NUMBER:	1342309	Contact: Trudi Hughes 01223 582739

© Historic England

の「「「「「「「「」」」

PRIORITY CATEGORIES

- C Slow decay; no solution agreed.

 A Immediate risk of further rapid deterioration or loss of fabric; no solution agreed.
 B Immediate risk of further rapid deterioration or loss of fabric; solution agreed but not yet implemented.
 C Slow decay: no solution agreed. use).

Repair scheme in progress and (where applicable) end use or user identified; or functionally redundant buildings with new use agreed but not yet implemented.

NOTE Last year's priority category is shown in brackets (otherwise, New Entry is noted).

- CA LB LPA NP RPG SM
- Conservation Area Listed Building Local Planning Authority National Park Registered Park and Garden Scheduled Monument
- UA Unitary Authority WHS World Heritage Site

			E.	-	
100			9	A	
	and I	Charles			1
all a	1	1			
			-		
	12.00		No.	127	-
	and the second	NG 197	adol al		

	SITE NAME:	Chapel of St Andrew, Barret Ringstead, Old Hunstanton	Former chapel, C13 and C14. Roofless and overgrown; in need of consolidation, repair and control of burrowing
	DESIGNATION:	Scheduled Monument and Listed Building grade II*	animals. Historic England is working with local partners to develop a strategy for repair. Condition continuing to deteriorate.
	CONDITION:	Poor	
	OCCUPANCY:	Vacant/not in use	
	PRIORITY CATEGORY:	C (C)	
	OWNER TYPE:	Religious organisation	
	LIST ENTRY NUMBER:	1003986 and 1077919	Contact: James Albone 01223 582781

© Historic England

© Historic England



SITE NAME: Ruins of Church of St Edmund, Ruined church, C12 and C14. The church represents the Egmere Road, Egmere, South Creake / Walsingham only above-ground remains of the surrounding deserted medieval village. It is in need of consolidation due to loose flints. Scheduled Monument and Listed DESIGNATION: Building grade II* CONDITION: Poor OCCUPANCY: N/A PRIORITY CATEGORY: C (C) OWNER TYPE: Private LIST ENTRY NUMBER: 1018173 and 1039409 Contact: David Kenny 01223 582760

	SITE NAME:	Church of St Peter, St Peter's Road, King's Lynn	The church has its origins in the Norman period, but was substantially rebuilt during the C13. It features a medieval	
ic England			Contact: Domenico D'Alessandro 01223 582742	
	LIST ENTRY NUMBER:	1211336	congregation considering next steps.	
	OWNER TYPE:	Religious organisation	and Roman cement to west end and west towers: however a significant amount of masonry remains at risk. The	
	PRIORITY CATEGORY:	C (C)	for alterations and repairs to decaying high level masonry	
M	CONDITION:	Fair	crenellated surround. A National Lottery Heritage Fund Grants for Places of Worship grant was accepted in 2016	
	DESIGNATION:	Listed Place of Worship grade I, CA	continuously since. Limestone construction, featuring twin west towers, nave, aisles, transepts with crossing tower, aisled chancel. West front with central arched door under	
up .	SITE NAME:	Church of St Margaret, Saturday Market Place, King's Lynn	Benedictine priory founded 1095, now parish church known as King's Lynn Minster. Rebuilt during C13, altered	

lly the
42
e 72

© Historic England

© Historic



SITE NAME:	Church of St Mary, Bell Street, Feltwell	Medieval church at centre of the village. Altered in 1860 by F Preedy to provide Lady Chapel and large north aisle. Fine
DESIGNATION:	Listed Place of Worship grade I	French stained glass by Didron & Dudinot added in chancel. C15 century bench ends in nave. The glazing in the
CONDITION:	Poor	south aisle windows is loose; the masonry to window W5 is loose and may have to be rebuilt. The walling is eroding
PRIORITY CATEGORY:	B (B)	and buttresses show evidence of moisture ingress, as well
OWNER TYPE:	Religious organisation	as signs of movement at west end. PCC and Friend's group seeking funding.
LIST ENTRY NUMBER:	1077715	Contact: Domenico D'Alessandro 01223 582742

© Historic England

PRIORITY CATEGORIES

- Immediate risk of further rapid deterioration or loss of fabric; no А
- solution agreed. Immediate risk of further rapid deterioration or loss of fabric; В solution agreed but not yet implemented.
- C Slow decay; no solution agreed.
- Slow decay; solution agreed but F not yet implemented.

D

Е

Under repair or in fair to good repair, but no user identified; or under threat of vacancy with no obvious new user (applicable only to buildings capable of beneficial use).

Repair scheme in progress and (where applicable) end use or user identified; or functionally redundant buildings with new use agreed but not yet implemented.

NOTE Last year's priority category is shown in brackets (otherwise, New Entry is noted).

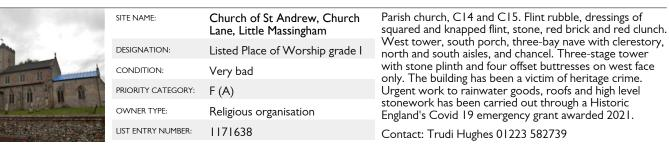
- CA
- LB LPA
- Conservation Area Listed Building Local Planning Authority National Park NP RPG
- Registered Park and Garden Scheduled Monument SM
- UA Unitary Authority WHS World Heritage Site

-	SITE NAME:	Church of St Lawrence, Church Lane, Harpley, Harpley	chancel, CI5 rebuilt nave and north aisle, south porch.	
PARTICIPALITY &	DESIGNATION:	Listed Place of Worship grade I	Rubble flint with knapped and squared flint and freestone dressings. The building has been a victim of heritage crime.	
ALA	CONDITION:	Poor	The first phase of repairs is due to be completed in 2021.	
	PRIORITY CATEGORY:	B (B)		
2-10-1	OWNER TYPE:	Religious organisation		
*- 5 P	LIST ENTRY NUMBER:	1077655	Contact: Domenico D'Alessandro 01223 582742	

© Historic England

SITE NAME: Church of All Saints, Church Road, Hilgay Brick west tower of 1794, remainder of carstone with ashlar dressings. Late C14 south aisle, nave and chance Slate roofs. Two-stage tower supported by angle			
Slate roots. I wo-stage tower supported by angle		Road, Hilgay ashlar dressings. Late C14 south aisle, na	ive and chancel.
DESIGNATION: Listed Place of Worship grade II* buttresses to first stage, where belfry is set back at stri		SIGNATION: Listed Place of Worship grade II*	by angle set back at string
CONDITION: Poor course. Three-light timber west window. Roundels to north and south. Arched belfry windows with timber to			
PRIORITY CATEGORY: C (C) screen. Rain and damp penetration to south vestry roc		ORITY CATEGORY: C (C) screen. Rain and damp penetration to sc	outh vestry roof;
OWNER TYPE: Religious organisation rot in internal timber lintel; movement crack in vestry of Below ground drainage suspect. Evidence of damp with		VNER I YPE: Religious organisation Below ground drainage suspect. Evidence	e of damp with
LIST ENTRY NUMBER: 1077719 instances of salt-affected plaster. The congregation hav commenced with vestry repairs.		r ENTRY NUMBER: 1077719 instances of salt-affected plaster. The co commenced with vestry repairs.	ngregation have
Contact: Domenico D'Alessandro 01223 582742			3 582742

© Historic England



© Ruth & Peter Blackman

	SITE NAME:	Church of All Saints, The Green, North Runcton	Rebuilt in 1713, after collapse of the medieval church, by Henry Bell, architect of the Customs House King's Lynn.
	DESIGNATION:	Listed Place of Worship grade I	Baroque style exterior and interior, the latter with distinctive plasterwork, panelling, and large-scale paintings
	CONDITION:	Very bad	of Christ and the Apostles by Giotto Lamponi of Florence. Failing C19 external cementitious render, defective roof
	PRIORITY CATEGORY:	A (A)	coverings and drainage causing internal damage. A Repair
	OWNER TYPE:	Religious organisation	Grant from Historic England grant will address urgent works. In 2020 Historic England awarded a Covid-19
	LIST ENTRY NUMBER:	1342408	Emergency Heritage at Risk grant for project development work.

© Historic England



SITE NAME:	Church of St Clement, Wisbech Road, Outwell	Parish church. C13 west tower:. Nave and S aisles remodelled C15. Chancel C15; rebuilt in 1853. North
DESIGNATION:	Listed Place of Worship grade I	transept chapel 1527; church restored 1887. Of Barnack and Ragstone with brick north transept. Nave roof of
CONDITION:	Very bad	alternating hammer beams and tie beams, the former with carved angels. Tie beams drop onto wall posts with carved
PRIORITY CATEGORY:	A (A)	braces Roof is at imminent risk of loss due to extensive
OWNER TYPE:	Religious organisation	action by wood-boring insects and this puts at risk the interior as well as a late medieval roof of high quality
LIST ENTRY NUMBER:	1171520	known provenance. Funding required for major repairs.
		Contact: Domenico D'Alessandro 01223 582742

© Historic England

PRIORITY CATEGORIES

- Immediate risk of further rapid deterioration or loss of fabric; no А
- solution agreed. Immediate risk of further rapid deterioration or loss of fabric; В solution agreed but not yet implemented.
- C Slow decay; no solution agreed.
- Slow decay; solution agreed but F not yet implemented.

D

Е

Under repair or in fair to good repair, but no user identified; or under threat of vacancy with no obvious new user (applicable only to buildings capable of beneficial use)

Repair scheme in progress and (where applicable) end use or user identified; or functionally redundant buildings with new use agreed but not yet implemented.

NOTE Last year's priority category is shown in brackets (otherwise, New Entry is noted).

Contact: Domenico D'Alessandro 01223 582742

- Conservation Area Listed Building CA
- LB LPA
- Local Planning Authority National Park NP
- RPG Registered Park and Garden Scheduled Monument
- SM
- UA WHS Unitary Authority World Heritage Site

	SITE NAME:	Church of All Saints, Church Road, Tilney All Saints	Parish church. Late C12 nave and chancel, late C13 and C14 west tower, spire 1428. Nave and chancel aisles
	DESIGNATION:	Listed Place of Worship grade I	remodelled C15. Battlements added 1523-1525. Barna stone, partly rendered. 4-stage tower. Angle buttresse
	CONDITION:	Poor	develop out of polygonal corner turrets which terminate above crenellated parapet in crocketed pinnacles. South
	PRIORITY CATEGORY:	B (B)	aisle parapets loose and partly unstable; walls extremely
	OWNER TYPE:	Religious organisation	deformed due to historic structural movement. The building has been the subject of heritage crime.
	LIST ENTRY NUMBER:	1264202	Contact: Domenico D'Alessandro 01223 582742

© Historic England



1	SITE NAME:	Church of All Saints, Church Road, Walsoken	Parish church featuring possibly the largest Norman church nave in East Anglia. The Nave roof is made of hammer
	DESIGNATION:	Listed Place of Worship grade I	beams on arched braces which drop on wall post to corbels. The wall posts have canopied niches containing
	CONDITION:	Poor	painted figures of Kings and Prophets. Painted angels terminate the hammer beams. Overall, the nave lead roof
	PRIORITY CATEGORY:	B (B)	covering is leaking in several locations; there are extensive
	OWNER TYPE:	Religious organisation	areas of water staining and the C15 roof is in danger. Funding required for major repairs. Project currently on
	LIST ENTRY NUMBER:	1171765	hold with PCC in discussion with National Lottery Heritage

© Historic England

Contact: Domenico D'Alessandro 01223 582742

SITE NAME: Church of St Peter and St Paul, Parish church	n. Late CI3, CI4, restored 1900-02.
Church Road, Watlington Carrstone, sc	ome brick, and ashlar quoins. The Chancel
DESIGNATION: Listed Place of Worship grade I rainwater good	oof covering is in poor condition. The ods are generally in poor condition. Carrstone
CONDITION: Poor masonry deca Historic Engla	aying due to 'hard' cement pointing. In 2020 and awarded a Covid-19 Emergency Heritage
PRIORITY CATEGORY: F (B) at Risk grant	for urgent roof repairs due to be completed in
OWNER TYPE: Religious organisation 2021.	
LIST ENTRY NUMBER: 1077890 Contact: Dor	menico D'Alessandro 01223 582742

© Historic England

1-	SITE NAME:	Church of All Saints, Church Green, West Acre	Parish church, medieval and later. Formerly a dependency of West Acre Priory, it was restored in c1638 by Sir
	DESIGNATION:	Listed Place of Worship grade I	Edward Barkham; it is an example of early Gothic Revival restoration. Rainwater penetration and poor ground
	CONDITION:	Poor	drainage are causing damp conditions which threaten this outstandingly important building. Progressive deterioration
	PRIORITY CATEGORY:	A (New entry)	in the Vestry, which is extremely damp. The congregation
	OWNER TYPE:	Religious organisation	are seeking grant funding for urgent repairs.
	LIST ENTRY NUMBER:	1342409	Contact: Domenico D'Alessandro 01223 582742

© Historic England



SITE NAME:Church of St Mary, School Road, West WaltonLarge part of the sat with carve on the wDESIGNATION:Listed Place of Worship grade IWith carve on the wCONDITION:Very badExtensive moveme and mass applicationPRIORITY CATEGORY:B (B)application grant was errorsiderOWNER TYPE:Religious organisationgrant was errorsiderLIST ENTRY NUMBER:1077676emergen				
DESIGNATION: Listed Place of Worship grade I on the w CONDITION: Very bad Extensive PRIORITY CATEGORY: B (B) and masc OWNER TYPE: Religious organisation grant was LIST ENTRY NUMBER: 1077676 consideri	SITE NAME:		of the sa	
PRIORITY CATEGORY: B (B) and masc application OWNER TYPE: Religious organisation grant wasc consideri LIST ENTRY NUMBER: 1077676 consideri	DESIGNATION:	Listed Place of Worship grade I		
PRIORITY CATEGORY: B (B) and mass application OWNER TYPE: Religious organisation application grant was consideri LIST ENTRY NUMBER: 1077676 consideri	CONDITION:	Very bad		
OWNER TYPE: Religious organisation grant was LIST ENTRY NUMBER: 1077676 consideri	PRIORITY CATEGORY:	B (B)	and mase	
	OWNER TYPE:	Religious organisation		
	LIST ENTRY NUMBER:	1077676		

arish church, early C13 with a separate bell tower ame date, Interior has a C15 hammerbeam roof ved figures, and medieval polychrome decoration walls of the clerestory and the arcade piers. e ground settlement and active structural ent, with leaning piers, distortion in the arcades, sonry about to detach from the walls. An ion in 2017 for a National Lottery Heritage Fund as unsuccessful and the congregation are ring to re-apply. Historic England offered a grant for emergency repairs in June 2019. Work underway.

© Historic England

Contact: Trudi Hughes 01223 582739

PRIORITY CATEGORIES

Immediate risk of further rapid deterioration or loss of fabric; no А

- solution agreed. Immediate risk of further rapid deterioration or loss of fabric; В solution agreed but not yet implemented.
- C Slow decay; no solution agreed.
- Slow decay; solution agreed but F not yet implemented.

D

Е

Under repair or in fair to good repair, but no user identified; or under threat of vacancy with no obvious new user (applicable only to buildings capable of beneficial use).

Repair scheme in progress and (where applicable) end use or user identified; or functionally redundant buildings with new use agreed but not yet implemented.

NOTE Last year's priority category is shown in brackets (otherwise, New Entry is noted).

- CA
- LB LPA
- Conservation Area Listed Building Local Planning Authority National Park NP
- RPG
- Registered Park and Garden Scheduled Monument SM
- UA Unitary Authority WHS World Heritage Site

AC AL	SITE NAME:	Church of St Germans, Wiggenhall St. Germans	Church built between CI3 and CI6. Carved pew ends c1500 are of great historical importance. The church
2	DESIGNATION:	Listed Place of Worship grade I	contains a font donated in 1851 and also the font from the nearby ruined Wiggenhall St Peter's church. Stonework,
	CONDITION:	Very bad	render, roofs and rainwater goods are in very poor condition. The building has been a victim of heritage crime.
	PRIORITY CATEGORY:	A (A)	Some temporary repairs completed. Major repair scheme being worked up with Architect and Historic Church
	OWNER TYPE:	Religious organisation	being worked up with Architect and Historic Church Buildings Fabric Support Officer.
AL.	LIST ENTRY NUMBER:	1077892	Contact: Domenico D'Alessandro 01223 582742

© Historic England

1

	SITE NAME:	Church of St Mary Magdalen, Church Road, Wiggenhall St. Mary Magdalen	C13 west tower of carrstone and limestone ashlar; early C14 belfry. Nave and aisles early C15; Chancel with C15 alterations. Predominantly brick with some rubble stone
	DESIGNATION:	Listed Place of Worship grade I	and lead roofs. Tower walls deteriorating largely due to previous cementitious pointing and render repairs causing
	CONDITION:	Poor	mortar to fall away leaving deeply recessed and eroded joints or pockets of eroded stonework that undercut the
	PRIORITY CATEGORY:	C (C)	adjacent masonry particularly on the south side of the
	OWNER TYPE:	Religious organisation	silence chamber and on the adjacent buttress. Similar erosion elsewhere. Extensive cracking. Beetle attack. Some
	LIST ENTRY NUMBER:	1077896	windows in need of repair.
oric England			Contact: Domenico D'Alessandro 01223 582742

© Histor ng

SITE NAME:	Moated site and associated earthwork enclosures	90m south east of	Denver Hall, Denver
DESIGNATION:	Scheduled Monument	LIST ENTRY NUMBER:	1016486
CONDITION:	Generally unsatisfactory with major localised problems	TREND:	Declining
PRINCIPAL VULNERABILITY:	Development requiring planning permission	NEW ENTRY?:	No
OWNER TYPE:	Private	CONTACT:	David Kenny 01223 582760
SITE NAME:	Remains of St Andrew's Church, East Walton		
DESIGNATION:	Scheduled Monument, LB grade II	LIST ENTRY NUMBER:	1019836
CONDITION:	Generally unsatisfactory with major localised problems	TREND:	Declining
PRINCIPAL VULNERABILITY:	Collapse	NEW ENTRY?:	No
OWNER TYPE:	Private	CONTACT:	David Kenny 01223 582760
SITE NAME:	Romano-British villa 400m west of White House, Fr	ring	
DESIGNATION:	Scheduled Monument	LIST ENTRY NUMBER:	1020861
CONDITION:	Extensive significant problems	TREND:	Declining
PRINCIPAL VULNERABILITY:	Arable ploughing	NEW ENTRY?:	No
OWNER TYPE:	Private	CONTACT:	David Kenny 01223 582760
SITE NAME:	King's Lynn		
DESIGNATION:	Conservation Area, 281 LBs, part in RPG grade II, 9 SMs	NEW ENTRY?:	No
CONDITION:	Poor	TREND:	Deteriorating
VULNERABILITY:	High	CONTACT:	Pamela Lynn (LPA) 01553 616235

PRIORITY CATEGORIES

Immediate risk of further rapid deterioration or loss of fabric; no А

- Immediate risk of further rapid deterioration or loss of fabric; solution agreed but not yet В implemented.
- C Slow decay; no solution agreed.

 D Slow decay; solution agreed but F not yet implemented.
 E Under repair or in fair to good repair, but no user identified; or under threat of vacancy with no obvious new user (applicable only to buildings capable of beneficial use) use).

Repair scheme in progress and (where applicable) end use or user identified; or functionally redundant buildings with new use agreed but not yet implemented.

NOTE Last year's priority category is shown in brackets (otherwise, New Entry is noted).

- CA Conservation Area LB Listed Building LPA Local Planning Authon NP National Park RPG Registered Park and 0 SM Scheduled Monumen UA Unitary Authority WHS World Heritage Site
 - Conservation Area Listed Building Local Planning Authority National Park Registered Park and Garden Scheduled Monument

NORFOLK BROADS (NP)		
	SITE NAME:	Wisemans Mill (also known as Oby Mill), Ashby with Oby, Great Yarmouth	Drainage windpump dating from 1753 and its associated but later engine house. Now disused and vacant but containing original equipment. Previous owner gained
	DESIGNATION:	Listed Building grade II*	planning permission for wider use of the site and listed building consent for the repair of the mill but these
	CONDITION:	Poor	permissions expired in spring 2021. The temporary roof covering on the mill is not properly fixed and windows are
A CAR	OCCUPANCY:	Vacant/not in use	missing. The building needs to be made wind and wate
	PRIORITY CATEGORY:	A (New entry)	tight to prevent further deterioration.
	OWNER TYPE:	Unknown	
© Broads Authority	LIST ENTRY NUMBER:	1051014	Contact: David Eve 01223 582721

SITE NAME:	Halvergate Marshes, Halvergate, Halvergate / Mautl Herringby / Thurlton / West Caister / Acle / Beltor Fritton and St. Olaves / Haddiscoe, Broadland	by / Norton Subcc 1 with Browston /	ourse / Reedham / Stokesby with Burgh Castle / Fleggburgh / Freethorpe /
DESIGNATION:	Conservation Area, 28 LBs, SM	NEW ENTRY?:	No
CONDITION:	Very bad	TREND:	Improving
VULNERABILITY:	Low	CONTACT:	Ben Hogg (LPA) 01603 756074

NORTH NORFOLK

With the second secon	SITE NAME:	Ruins of Broomholm Priory, Abbey Street, Bacton	Bromholm was founded in 1113 as a Cluniac community. The priory rose from a provincial monastery to a national
	Designation:	Scheduled Monument and Listed Buildings - I grade I; I grade II*, LB grade II, part in CA	pilgrimage site due to its acquisition of what was claimed to be a fragment of the True Cross. Works underway, started in 2018, with funding from Historic England to conserve the gatehouse, north transept and parts of the chapterhouse
	CONDITION:	Poor	and dormatory.
	OCCUPANCY:	Part occupied/part in use	
	PRIORITY CATEGORY:	E (E)	
	OWNER TYPE:	Private	
	LIST ENTRY NUMBER:	1003974 and 1373815; 1049146	Contact: James Albone 01223 582781

	SITE NAME:	Fakenham gas works, Hempton Road, Fakenham	The gas works produced town gas from 1825 until 1965 and is now the only remaining town gas works of its kind in
	DESIGNATION:	Scheduled Monument, part in CA	England. Acquired by a charity in 1983 and repaired, it was opened as a museum in 1989. Damp and ground movement are causing structural weakness to key industria
	CONDITION:	Poor	buildings and machinery. Corrosion of metalwork and metal components. Issues surrounding the condition and
	OCCUPANCY:	Occupied/in use	structural integrity of retort housing and adjacent chimney.
Contraction of the	PRIORITY CATEGORY:	B (B)	Condition survey undertaken in January 2016 to inform future programme of repairs and consolidation. Historic
	OWNER TYPE:	Charity (heritage)	England are liaising with the Trustees.
Historic England	LIST ENTRY NUMBER:	1003908	Contact: James Albone 01223 582781
	SITE NAME:	Vineries in Walled Kitchen Garden, Holkham Hall Park, Holkham	Vineries of 1718 by Samuel Wyatt. Gault brick with Coade stone embellishments. Slate roof. Large lean-to glasshouse on south side; principal facade on the north comprising two



SITE NAME:	Vineries in Walled Kitchen Garden, Holkham Hall Park, Holkham	Vineries of stone em
DESIGNATION:	Listed Building grade II*, RPG grade I	storeys o pitch and and timb
CONDITION:	Very bad	collapsed completi
OCCUPANCY:	Vacant/not in use	completi
PRIORITY CATEGORY:	B (B)	
OWNER TYPE:	Private	
LIST ENTRY NUMBER:	1049485	Contact:

of seven bays. The roof slates are laid at too slack a d the gutters are inadequate, causing water ingress per rot. Part of the roof to the vineries has d due to structural failure. Work on site. Planned ion July/Aug 2021.

Trudi Hughes 01223 582739

PRIORITY CATEGORIES

© Holkham Estate

- Immediate risk of further rapid deterioration or loss of fabric; no А
- solution agreed. Immediate risk of further rapid deterioration or loss of fabric; В solution agreed but not yet implemented.
- C Slow decay; no solution agreed.
- Slow decay; solution agreed but F not yet implemented.

D

Е

Under repair or in fair to good repair, but no user identified; or under threat of vacancy with no obvious new user (applicable only to buildings capable of beneficial use).

Repair scheme in progress and (where applicable) end use or user identified; or functionally redundant buildings with new use agreed but not yet implemented.

NOTE Last year's priority category is shown in brackets (otherwise, New Entry is noted).

- CA LB
- LPA
- Conservation Area Listed Building Local Planning Authority National Park
- NP RPG Registered Park and Garden Scheduled Monument
- SM
- UA Unitary Authority WHS World Heritage Site

HERITAGE AT RISK 2021 / EAST OF ENGLAND / NORTH NORFOLK

	SITE NAME:	Melton Constable Hall, Melton Constable Park, Melton Constable	Country house 1664-1670, enlarged to east in 1810. Service and stable range to north. South and west of the hall are formal C19 terraces, now grassed over. The hall is
	DESIGNATION:	Listed Building grade I, RPG grade II*, CA	on slightly elevated ground overlooking parkland and a lake to the south. The hall is presently not used and is in need of repair, although some work has been undertaken to the
	CONDITION:	Poor	east wing and main building. Historic England in discussion with the owner and North Norfolk District Council about
	OCCUPANCY:	Part occupied/part in use	further repairs.
	PRIORITY CATEGORY:	C (C)	
© Historic England	OWNER TYPE:	Private	
	LIST ENTRY NUMBER:	1153044	Contact: David Eve 01223 582721
	SITE NAME:	Site of Manorial Complex, Hall Farm, Waxham, Sea Palling	C16 gatehouse and precinct wall. Major structural repair to the gatehouse necessary due to lack of maintenance. Some flint facing falling away. Destructive ivy growth. Several damaged copings. Repairs to the precinct wall also necessary. A Historic England Repair Grants for Heritage a Risk grant was awarded in 2017. Further work needed.
Constant of the second	DESIGNATION:	Scheduled Monument, 3 LBs	
	CONDITION:	Very bad	
	OCCUPANCY:	N/A	hisk grant was awarded in 2017. Further work needed.
	PRIORITY CATEGORY:	F (F)	
	OWNER TYPE:	Private	
© Norfolk County Council	LIST ENTRY NUMBER:	1013418	Contact: James Albone 01223 582781
	SITE NAME:	Sutton Mill, New Road, Sutton	Tower mill of 1789. Restored in 1976-85 and formerly part
	DESIGNATION:	Listed Building grade II*	of a museum. The mill's cap became unstable and has been removed for repair. Owner currently undertaking repairs
	CONDITION:	Poor	prior to reinstating the cap and conversion of mill granary for residential use.
	OCCUPANCY:	Vacant/not in use	
	PRIORITY CATEGORY:	D (C)	
	OWNER TYPE:	Private	
	LIST ENTRY NUMBER:	1049326	Contact: David Eve 01223 582721

© Historic England

N AND	SITE NAME:	Church of All Saints, Gresham	Parish church largely CI4 with CI5 century windows; early
AX	DESIGNATION:	Listed Place of Worship grade II*	C14 chancel and a round west tower. Restored 1886-7. Long and short work on south western corner of south
	CONDITION:	Very bad	aisle. Rainwater goods and surface water drains in very poor condition. Secondary structural issues resulting from
A LINE A JEATED	PRIORITY CATEGORY:	F (F)	poor drainage have been identified. National Lottery Heritage Fund grant offered in 2019 with works due to be
Jan Barris	OWNER TYPE:	Religious organisation	Heritage Fund grant offered in 2019 with works due to be completed in 2021.
	LIST ENTRY NUMBER:	1305530	Contact: Domenico D'Alessandro 01223 582742
and the second se			

© Chris Hunter



	SITE NAME:	Church of St Martin, The Street, Hindringham	Parish church. C14 with some later Perpendicular details. Flint with stone dressings and slated roofs. West tower,
-	DESIGNATION:	Listed Place of Worship grade I, CA	nave with north and south aisles and clerestory, south porch, chancel with north chapel. Overall, the cracks to the tower south east stair turret and east wall are considered
	CONDITION:	Fair	to be of structural significance. Lack of positive drainage to the north side of the church. The congregation are
1 9	PRIORITY CATEGORY:	B (B)	exploring funding options.
	OWNER TYPE:	Religious organisation	
and the	LIST ENTRY NUMBER:	1049373	Contact: Domenico D'Alessandro 01223 582742

© Historic England

PRIORITY CATEGORIES

- Immediate risk of further rapid deterioration or loss of fabric; no А
- Immediate risk of further rapid deterioration or loss of fabric; solution agreed but not yet В implemented.
- C Slow decay; no solution agreed.

 D Slow decay; solution agreed but F not yet implemented.
 E Under repair or in fair to good repair, but no user lidentified; or under threat of vacancy with no obvious new user (applicable only to buildings capable of beneficial use) use).

Repair scheme in progress and (where applicable) end use or user identified; or functionally redundant buildings with new use agreed but not yet implemented.

NOTE Last year's priority category is shown in brackets (otherwise, New Entry is noted).

- CA Conservation Area LB Listed Building LPA Local Planning Authon NP National Park RPG Registered Park and 0 SM Scheduled Monumen UA Unitary Authority WHS World Heritage Site
 - Conservation Area Listed Building Local Planning Authority National Park Registered Park and Garden Scheduled Monument

HERITAGE AT RISK 2021 / EAST OF ENGLAND / NORTH NORFOLK

SITE NAME:	Church of All Saints, Honing	Remotely located CI4 church with exceptionally complete
DESIGNATION:	Listed Place of Worship grade I	coeval scheme of wall paintings with some evidence of detachment. Conservator has advised that urgent
CONDITION:	Very bad	consolidation is required prior to any works being undertaken. The congregation are working with their
PRIORITY CATEGORY:	A (A)	Architect and Wall PaintIngs Conservator on a scheme to
OWNER TYPE:	Religious organisation	conserve wall paintings and bring about a benign set of equilibrium conditions for the wall paintings. Historic
LIST ENTRY NUMBER:	1169968	England Covid 19 grant awarded in 2021 for repairing the porch roof.

Contact: Trudi Hughes 01223 582739

© Historic England

*	SITE NAME:	Church of All Saints, The Street, Kettlestone	The church dates from the CI4 to CI5 with a distinctive west tower of that period (a compressed octagon on
	DESIGNATION:	Listed Place of Worship grade II*	plan). The roof, roof structure, and walls of the tower at high level are in poor condition, as are the rainwater goods
F II	CONDITION:	Very bad	and ground drainage to the rest of the church, resulting in widespread leakage and damp conditions internally. A
	PRIORITY CATEGORY:	B (B)	National Lottery Heritage Fund Grants for Places of
	OWNER TYPE:	Religious organisation	Worship grant was awarded in 2017. The project completed the development stage but was unsuccessful in
	LIST ENTRY NUMBER:	1049261	gaining a grant for the repairs. The parish are working on phasing the project.
			Contact: Trudi Hughes 01223 582739

© Historic England

14

SITE NAME:	Church of St Giles, Church Road, Swafield	Known as Bradfield church. Parish church C14, with west tower of late C15. Flint with ashlar quoins and slate roofs.
DESIGNATION:	Listed Place of Worship grade II*	Nave and chancel. Nave aisles removed and church partly rebuilt 1786. Four-stage tower with string courses between
CONDITION:	Very bad	floors. Serious problems with water penetration in tower; nave stonework poor. Chancel arch has unusual wall
PRIORITY CATEGORY:	A (A)	painting of Christ displaying his wounds. An application in
OWNER TYPE:	Religious organisation	2017 to the National Lottery Heritage Fund Grants for Places of Worship grant scheme was unsuccessful.
LIST ENTRY NUMBER:	1306217	Contact: Domenico D'Alessandro 01223 582742
	DESIGNATION: CONDITION: PRIORITY CATEGORY: OWNER TYPE:	Road, SwafieldDESIGNATION:Listed Place of Worship grade II*CONDITION:Very badPRIORITY CATEGORY:A (A)OWNER TYPE:Religious organisation

© Diocese of Norwich

SITE NAME:	Church of St Mary, Church Lane, Tunstead	Parish church. C14 and later. Flint and stone; lead and copper roofs. West tower, nave, south porch, north and
 DESIGNATION:	Listed Place of Worship grade I	south aisle, chancel. Embattled CI4 4- stage tower; Church was largely complete prior to Black Death and work
 CONDITION:	Poor	recommenced in 1371 in Perpendicular style. Complete with fifteenth century rood screen. The church is suffering
PRIORITY CATEGORY:	C (C)	from excess dampness caused by faulty drainage systems;
OWNER TYPE:	Religious organisation	there are structural cracks in west face of tower at high level. Detaching plaster internally and medieval rood screen
LIST ENTRY NUMBER:	1152357	potentially at risk due to excess dampness.
		Contact: Domenico D'Alessandro 01223 582742

© Diocese of Norwich



SITE NAME:	Church of St Nicholas, Church Plain, Wells-Next-the-Sea	Large parish church located within the town. Originally of C15 date but burnt down in 1879 and rebuilt. The building
DESIGNATION:	Listed Place of Worship grade II*, CA	is well maintained and used for both worship and community activities. A detailed inspection of the tower revealed that the parapet is loose and suffering from the
CONDITION:	Poor	effects of decaying and expanding iron cramps. There are also loose areas of face work and cracks which require
PRIORITY CATEGORY:	B (B)	attention. The turret stair is cracking. South aisle roof is in
OWNER TYPE:	Religious organisation	poor condition. National Lottery Heritage Fund stage one grant offer received March 2020.
LIST ENTRY NUMBER:	1230479	Contact: Trudi Hughes 01223 582739

© Historic England

PRIORITY	CATEGORIES
	CALEGOLIES

- Immediate risk of further rapid deterioration or loss of fabric; no А
- Immediate risk of further rapid deterioration or loss of fabric; solution agreed but not yet В implemented.
- C Slow decay; no solution agreed.
- D Slow decay; solution agreed but F not yet implemented.
 E Under repair or in fair to good repair, but no user identified; or under threat of vacancy with no obvious new user (applicable only to buildings capable of beneficial use) use).

Repair scheme in progress and (where applicable) end use or user identified; or functionally redundant buildings with new use agreed but not yet implemented.

NOTE Last year's priority category is shown in brackets (otherwise, New Entry is noted).

- CA LB LPA NP RPG SM
- Conservation Area Listed Building Local Planning Authority National Park Registered Park and Garden Scheduled Monument
- UA Unitary Authority WHS World Heritage Site

HERITAGE AT RISK 2021 / EAST OF ENGLAND / NORTH NORFOLK

SITE NAME:	Gatehouse at ma	Gatehouse at manor house, East Barsham, Barsham		
DESIGNATION:	Scheduled Monument, LB grade I, CA		LIST ENTRY NUMBER:	1003997
CONDITION:	Generally unsatisfactory with major localised problems		TREND:	Declining
PRINCIPAL VULNERABILITY:	Deterioration - ir	n need of management	NEW ENTRY?:	No
OWNER TYPE:	Private		CONTACT:	David Kenny 01223 582760
SITE NAME:	RAF Neatishead	Type 84 radar modulator buildin	g and four radar plin	ths, Neatishead
DESIGNATION:	Scheduled Monur	ment	LIST ENTRY NUMBER:	1021408
CONDITION:	Generally unsatis problems	factory with major localised	TREND:	Declining
PRINCIPAL VULNERABILITY:	Deterioration - ir	n need of management	NEW ENTRY?:	No
OWNER TYPE:	Mixed, multiple o	owners	CONTACT:	David Kenny 01223 582760
site name:	Remains of a medieval ringwork castle known as Crabb's Castle, 680m north east of Crabb's Castle Far Wighton		n north east of Crabb's Castle Farm,	
DESIGNATION:	Scheduled Monument		LIST ENTRY NUMBER:	1018175
CONDITION:	Extensive significant problems		TREND:	Declining
PRINCIPAL VULNERABILITY:	Arable ploughing		NEW ENTRY?:	No
OWNER TYPE:	Commercial com	ipany	CONTACT:	David Kenny 01223 582760
	SITE NAME:	Wolterton Hall, Erpingham / Itteringham / Wickmere	between Thoma	nd woodland designed as collaboration s Ripley, Charles Bridgeman and Horatio
	DESIGNATION:	Registered Park and Garden grade II*, 13 LBs, SM, CA	mid-C19 gardens	nding an early C18 Palladian mansion wit s laid out by William Sawrey Gilpin. Some are in arable use and other parts are in
	CONDITION:	Generally unsatisfactory with major localised problems	pasture. There has been loss of definition of lake ma Built structures are in very poor condition, with the House in the kitchen garden in a particularly vulnera	
	VULNERABILITY:	High	state. The site is	in single private ownership and a Parklan
	TREND:	Improving	and restoration.	n is now informing ongoing maintenance
	NEW ENTRY ?:	No		
© Historic England				
© Historic England	OWNER TYPE:	Private		
© Historic England	OWNER TYPE: LIST ENTRY NUMBER:	Private 1001022	Contact: Christo	pher Laine 07780 545 979
© Historic England			Contact: Christo	pher Laine 07780 545 979
-	LIST ENTRY NUMBER: Happisburgh		Contact: Christo	pher Laine 07780 545 979 No

VULNERABILITY:	Medium	CONTACT:	Paul Rhymes (LPA) 01263 516367
SITE NAME:	Melton Constable Park, Melton Constable / Swanto	on Novers / Hindo	veston
DESIGNATION:	Conservation Area, 19 LBs, part in RPG grade II*	NEW ENTRY ?:	No
CONDITION:	Very bad	TREND:	Deteriorating
VULNERABILITY:	Medium	CONTACT:	Paul Rhymes (LPA) 01263 516367

PRIORITY CATEGORIES

Immediate risk of further rapid deterioration or loss of fabric; no А

- Immediate risk of further rapid deterioration or loss of fabric; solution agreed but not yet В
- implemented. C Slow decay; no solution agreed.

 D Slow decay: solution agreed but F not yet implemented.
 E Under repair or in fair to good repair, but no user identified; or under threat of vacancy with no obvious new user (applicable only to buildings capable of beneficial use) use).

Repair scheme in progress and (where applicable) end use or user identified; or functionally redundant buildings with new use agreed but not yet implemented.

NOTE Last year's priority category is shown in brackets (otherwise, New Entry is noted).

- CA Conservation Area LB Listed Building LPA Local Planning Authon NP National Park RPG Registered Park and 0 SM Scheduled Monumen UA Unitary Authority WHS World Heritage Site
 - Conservation Area Listed Building Local Planning Authority National Park Registered Park and Garden Scheduled Monument

HERITAGE AT RISK 2021 / EAST OF ENGLAND / NORWICH

LIST ENTRY NUMBER:

1206720

NORWICH

C

	SITE NAME:	6, 9 and 10, Ninham's Court, Norwich	A substantial C17 house constructed of painted flint rubble with brick dressings. A medieval undercroft is beneath part
	DESIGNATION:	Listed Building grade II*, CA	of it. Proposals for repair and refurbishment as a residence are under discussion. Some holding repairs to the roof
	CONDITION:	Poor	have been carried out.
	OCCUPANCY:	Vacant/not in use	
	PRIORITY CATEGORY:	C (C)	
	OWNER TYPE:	Local authority	
© Historic England	LIST ENTRY NUMBER:	1051924	Contact: David Eve 01223 582721
*	SITE NAME:	28 and 30, Elm Hill	A mainly CI7 building with handsome early-CI9 brick-
	DESIGNATION:	Listed Building grade II*, CA	effect tile cladding. The cellars beneath include C17 range leading to an extensive late-medieval vaulted undercroft.
	CONDITION:	Poor	The building is partly in use as shops, offices and accommodation but structural movement in the C17 rear
	OCCUPANCY:	Part occupied/part in use	wall and decay of floor structure above the cellars has left
	PRIORITY CATEGORY:	D (D)	part disused. Discussions are ongoing with the City Council and a local building preservation trust concerning repairs
	OWNER TYPE:	Local authority	and adaptation to bring it back into use.

© Historic England

SITE NAME: DESIGNATION: CONDITION: CONDITION: CONDITION: PRIORITY CATEGORY: OWNER TYPE: LIST ENTRY NUMBER:	SITE NAME:	65, Pottergate, Norwich	A small CI7 house altered and partly rebuilt with a modern
	DESIGNATION:	Listed Building grade II*, CA	gable wall. The cellar giving access to a large C15 vaulted undercroft, partly under the house and partly under the
	Very bad	adjacent driveway. Extensive water ingress to the undercroft has caused severe decay of the historic	
	OCCUPANCY:	Part occupied/part in use	masonry. Improvements to drainage have not resolved the
	C (C)	issue and a temporary supporting system has been installed. Periodic monitoring and discussions with the	
	OWNER TYPE:	Commercial company	owners are ongoing.
	LIST ENTRY NUMBER:	1051938	Contact: David Eve 01223 582721

© Historic England

SITE NAME: Church of St Mar Oak Street		Church of St Martin at Oak, Oak Street	Former C15 parish church now redundant and used as music Academy. Flint with stone and brick dressings.
XIA ST	DESIGNATION:	Listed Building grade I, CA	Pantiles on nave, slate on chancel. West tower, nave and chancel. South aisle and porch. Truncated unbuttressed
	CONDITION:	Poor	tower. Defects include parapets in poor condition, localised areas of loose masonry, poor rainwater goods,
Wharts	OCCUPANCY:	Occupied/in use	active leaks to south aisle and north porch roofs. Norwich
	PRIORITY CATEGORY:	D (D)	Historic Churches Trust are seeking grant funding for project development phase.
	OWNER TYPE:	Charity (heritage)	
	LIST ENTRY NUMBER:	1051925	Contact: Domenico D'Alessandro 01223 582742

© Historic England



D

Е

use).

SITE NAME:	St Margaret's Church, St Benedict's Street	Former p hosting ai
DESIGNATION:	Listed Building grade I, CA	Flint with and conse
CONDITION:	Very bad	including to rainwa
OCCUPANCY:	Part occupied/part in use	England a
PRIORITY CATEGORY:	B (B)	developm
OWNER TYPE:	Charity (heritage)	
LIST ENTRY NUMBER:	1051898	Contact:

parish church, now a well-used public space art exhibitions throughout the year. CI4 and CI5. h stone and brick dressings. Extensive urgent repair servation works required to protect the fabric roof repairs, masonry repairs and improvements ater management system. In early 2021 Historic awarded a Heritage at Risk grant for project ment due to be completed in early 2022.

Domenico D'Alessandro 01223 582742

PRIORITY CATEGORIES

- Immediate risk of further rapid deterioration or loss of fabric; no А
- solution agreed. Immediate risk of further rapid deterioration or loss of fabric; В solution agreed but not yet implemented.
- C Slow decay; no solution agreed.
- Slow decay; solution agreed but F not yet implemented.

Under repair or in fair to good repair, but no user identified; or under threat of vacancy with no obvious new user (applicable only to buildings capable of beneficial

Repair scheme in progress and (where applicable) end use or user identified; or functionally redundant buildings with new use agreed but not yet implemented.

NOTE Last year's priority category is shown in brackets (otherwise, New Entry is noted).

Contact: David Eve 01223 582721

- CA
- LB LPA
- Conservation Area Listed Building Local Planning Authority National Park NP
- RPG Registered Park and Garden Scheduled Monument
- SM
- UA Unitary Authority WHS World Heritage Site

HERITAGE AT RISK 2021	/ FAST (
HENITAGE AT NISK 2021	/ EAST	OI EINGLAIND	

A	SITE NAME:	Bishop Salmon's Porch, Norwich	Early C14 porch to former Hall of Old Bishop's Palace. Two storeys, of Caen stone. Facing stonework, window
	DESIGNATION:	Scheduled Monument and Listed Building grade II*, CA	reveals and buttresses all decaying with periodic losses of stone. The roof covering comprises rubble set on cement and allows excess moisture to enter the medieval vaults
	CONDITION:	Very bad	below. The owners have implemented a scheme of gutter clearance and minor maintenance but the roof requires a
	OCCUPANCY:	N/A	more comprehensive solution to limit the rate of erosion
	PRIORITY CATEGORY:	A (A)	of important medieval stonework/deterioration of the fabric.
	OWNER TYPE:	Religious organisation	
© Historic England	LIST ENTRY NUMBER:	1004030 and 1051329	Contact: James Albone 01223 582781
MARC .	SITE NAME:	Church of St Michael Coslany, Norwich	Redundant church closed in 1971 and now in the care of the Norwich Historic Churches Trust. Especially noted for
	DESIGNATION:	Listed Building grade I, CA	the quality and extent of is flint flushwork. The chancel root structure is in a very poor condition. Historic England
	CONDITION:	Very bad	project development grant offered in 2021 to support
	OCCUPANCY:	Occupied/in use	environmental investigations to inform repair and management strategy.
	PRIORITY CATEGORY:	A (New entry)	
	OWNER TYPE:	Charity (heritage)	
Historic England	LIST ENTRY NUMBER:	1372474	Contact: Domenico D'Alessandro 01223 582742
	SITE NAME:	Bethel Hospital, Bethel Street, Norwich	Former hospital of the early C18, partly converted to residential use with new uses agreed for other parts but
	DESIGNATION:	Listed Building grade II*, CA	not fully implemented. The CI9 wing is in poor condition and needing substantial repairs, parts of the earlier core are
	CONDITION:	Poor	unoccupied and one area also in need of repair. A
	OCCUPANCY:	Part occupied/part in use	Conservation Management Plan and full condition survey have been prepared. Consent granted for residential
	PRIORITY CATEGORY:	A (A)	conversion of the C19 wing but not implemented.
8	OWNER TYPE:	Commercial company, multiple owners	
Norwich City Council	LIST ENTRY NUMBER:	1051362	Contact: David Eve 01223 582721
Terrenter	SITE NAME:	St Mary the Less, Queen Street, Norwich	Former parish church with C13 origins, currently used as an historical studies centre but not easily accessible. The
	DESIGNATION:	Listed Building grade I, CA	building is thought to be in need of repair, especially the roof. Norwich City Council staff are liaising with owner.
	CONDITION:	Poor	,
	OCCUPANCY:	Part occupied/part in use	
	PRIORITY CATEGORY:	C (C)	
	OWNER TYPE:	Private	
© Norwich City Council	LIST ENTRY NUMBER:	1051918	Contact: David Eve 01223 582721
SITE NAME:	Bishop Salmon's p	porch	
DESIGNATION:	Scheduled Monur CA	nent and Listed Building grade II*,	LIST ENTRY NUMBER: 1004030 and 1051329

CONDITION:	Generally unsatisfactory with major localised problems	TREND:	Declining
PRINCIPAL VULNERABILITY:	Natural erosion - moderate	NEW ENTRY?:	No
OWNER TYPE:	Religious organisation	CONTACT:	James Albone 01223 582781

PRIORITY CATEGORIES

Immediate risk of further rapid deterioration or loss of fabric; no А

- B Immediate risk of further rapid deterioration or loss of fabric; solution agreed.
 C Slow decay; no solution agreed.

 D Slow decay; solution agreed but F not yet implemented.
 E Under repair or in fair to good repair, but no user identified; or under threat of vacancy with no obvious new user (applicable only to buildings capable of beneficial use) use).

Repair scheme in progress and (where applicable) end use or user identified; or functionally redundant buildings with new use agreed but not yet implemented.

NOTE Last year's priority category is shown in brackets (otherwise, New Entry is noted).

- CA Conservation Area LB Listed Building LPA Local Planning Authon NP National Park RPG Registered Park and 0 SM Scheduled Monumen UA Unitary Authority WHS World Heritage Site Conservation Area Listed Building Local Planning Authority National Park Registered Park and Garden Scheduled Monument

HERITAGE AT RISK 2021 / EAST OF ENGLAND / NORWICH / SOUTH NORFOLK

SITE NAME:

DESIGNATION:

CONDITION:

OWNER TYPE:

PRIORITY CATEGORY:

LIST ENTRY NUMBER:

SITE NAME:	Mile Cross		
DESIGNATION:	Conservation Area, 2 LBs, part in RPG grade II	NEW ENTRY?:	No
CONDITION:	Poor	TREND:	Deteriorating
VULNERABILITY:	Low	CONTACT:	Ben Webster (LPA) 01603 212518

SOUTH NORFOLK

	SITE NAME:	Church of St Wandregelius, Caistor St. Edmund and Bixley	Parish church no longer in use. Early C14 tower, remainder of the building dates from 1868. The church was badly
	DESIGNATION:	Listed Building grade II*	damaged by a fire in 2004 which destroyed the roof and interior. A CI6 memorial in the chancel was removed for
	CONDITION:	Very bad	safe storage. A scheme for repair and reuse as a house has been approved but not implemented.
	OCCUPANCY:	Vacant/not in use	been approved bat not implemented.
	PRIORITY CATEGORY:	B (B)	
	OWNER TYPE:	Religious organisation	
© Historic England	LIST ENTRY NUMBER:	1050487	Contact: David Eve 01223 582721

SITE NAME:	County Library, Church Street, Wymondham	Chapel founded 1174; re-fenestrated late C14 and re- roofed in the late C15. Used as a school post-Reformation
DESIGNATION:	Listed Building grade I, CA	Restored in 1873 and opened as public hall, latterly a county branch library but now disused. Architectural
CONDITION:	Poor	Heritage Fund are grant aiding detailed project development. Ongoing discussions with Historic England
OCCUPANCY:	Vacant/not in use	over repair and use as community arts venue.
PRIORITY CATEGORY:	C (C)	
OWNER TYPE:	Charity (non-heritage)	
 LIST ENTRY NUMBER:	1297495	Contact: David Eve 01223 582721

© Historic England



© Historic England



	SITE NAME:	Church of St Andrew, Church Road, Deopham	Parish church built in imitation of St. Andrew's Hingham. Late C14 completed at west in early C16. South porch		
	DESIGNATION:	Listed Place of Worship grade I	roof leaking; all buttresses in south aisle bulging; loose fl facework; south aisle east window: mullions are in poor		
	CONDITION:	Very bad	condition. The congregation are working on a National Lottery Heritage Fund grant bid.		
	PRIORITY CATEGORY:	A (A)	Lottery Heritage Fund grant bid.		
	OWNER TYPE:	Religious organisation			
	LIST ENTRY NUMBER:	1373039	Contact: Domenico D'Alessandro 01223 582742		

ongoing.

© Historic England

Church of St Nicholas, School

Listed Place of Worship grade I

Road, Bracon Ash

Religious organisation

Poor

A (B)

1050695

PRIORITY CATEGORIES

Immediate risk of further rapid deterioration or loss of fabric; no А

D

Е

use).

- solution agreed. Immediate risk of further rapid deterioration or loss of fabric; В solution agreed but not yet implemented.
- C Slow decay; no solution agreed.
- Slow decay; solution agreed but F not yet implemented.

Under repair or in fair to good repair, but no user identified; or under threat of vacancy with no obvious new user (applicable only to buildings capable of beneficial

Repair scheme in progress and (where applicable) end use or user identified; or functionally redundant buildings with new use agreed but not yet implemented.

NOTE Last year's priority category is shown in brackets (otherwise, New Entry is noted).

ABBREVIATIONS

Medieval parish church restored in C19. Comprises nave,

south aisle, north porch, late CI3 chancel, and mid CI8

gutters and downpipes causing severe deterioration on chancel north wall, also placing at risk the remains of a very

significant CI6 terracotta monument, similar in style and

design to those in Oxborough church, commissioned by the Bedingfield family. An application to the National Lottery Heritage Fund has been unsuccessful. Discussions

Contact: Domenico D'Alessandro 01223 582742

mausoleum on northern side of chancel. Failing rainwater

- CA
- LB LPA
- Conservation Area Listed Building Local Planning Authority National Park NP RPG
- Registered Park and Garden Scheduled Monument SM
- UA Unitary Authority WHS World Heritage Site

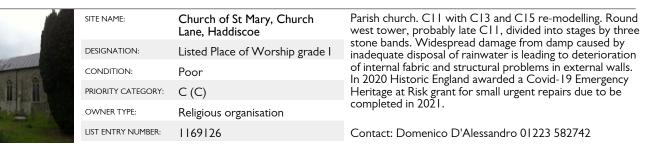
HERITAGE AT RISK 2021 / EAST OF ENGLAND / SOUTH NORFOLK

	SITE NAME:	Church of St Peter, Church Road, Forncett, Forncett	Parish church. CII, CI4 and CI5. Saxon round west tower with circular openings halfway up and near top. Tall
	DESIGNATION:	Listed Place of Worship grade I, CA	nave with clerestory and north and south aisles, with Perpendicular windows. Nave and Chancel roofs are in urgent need of re-slating. The rainwater goods appear to
	CONDITION:	Poor	be undersized and gullies are in a poor state. There is a area of subsided floor tiles towards the east end of the
	PRIORITY CATEGORY:	B (B)	north aisle, adjacent to a CI5 alabaster monument
	OWNER TYPE:	Religious organisation	requiring conservation. In 2020 Historic England awarded a Covid-19 Emergency Heritage at Risk grant for project
	LIST ENTRY NUMBER:	1152619	development work.
© Historic England			Contact: Domenico D'Alessandro 01223 582742



SITE NAME:	Church of St Mary, Low Road, Forncett	C13 and C15 church, tower with Saxon fabric, chancel of 1869. Declared redundant in 1985 and fell into very poor
DESIGNATION:	Listed Place of Worship grade I, CA	condition throughout, but has subsequently been returned to use for worship and community activities, winning a Historic England Angel Award in 2015. Two phases of
CONDITION:	Very bad	important work completed to the nave, chancel, tower and north porch with assistance from the National Lottery
PRIORITY CATEGORY:	F (F)	Heritage Fund.
OWNER TYPE:	Religious organisation	
LIST ENTRY NUMBER:	1304627	Contact: Trudi Hughes 01223 582739

© Historic England



© Historic England

	SITE NAME:	Church of St Mary, Ipswich Road, Long Stratton	Parish church. Medieval and later comprising C12 round tower with C15 top. Walls are flint with limestone
1 m	DESIGNATION:	Listed Place of Worship grade I, CA	dressings. Most of the roofs, rainwater disposal system and some of the walls and windows are in poor condition and in need of urgent repairs. The congregation are exploring
	CONDITION:	Poor	funding options.
- Baultin	PRIORITY CATEGORY:	A (New entry)	
	OWNER TYPE:	Religious organisation	
	LIST ENTRY NUMBER:	1304232	Contact: Trudi Hughes 01223 582739

© Diocese of Norwich



SITE NAME:	Church of St Botolph, Chapel Lane, Morley	Parish church dating to the C15, restored and re-roofed in the 1960s. Constructed from flint with ashlar and brick
DESIGNATION:	Listed Place of Worship grade II*	dressings. Pantile roof. Although re-roofed in the 1960s, there are a number of slipped tiles on the south slope and
CONDITION:	Poor	heavy moss to the north, alongside blocked gutters. The rainwater goods are in a poor condition throughout.
PRIORITY CATEGORY:	C (C)	Pigeons in the tower may also be causing damage.
OWNER TYPE:	Religious organisation	
LIST ENTRY NUMBER:	1373064	Contact: Domenico D'Alessandro 01223 582742

© Historic England

PRIORITY CATEGORIES

- Immediate risk of further rapid deterioration or loss of fabric; no А
- solution agreed. Immediate risk of further rapid deterioration or loss of fabric; В solution agreed but not yet implemented.
- C Slow decay; no solution agreed.
- Slow decay; solution agreed but F not yet implemented.

D

Е

Under repair or in fair to good repair, but no user identified; or under threat of vacancy with no obvious new user (applicable only to buildings capable of beneficial use).

Repair scheme in progress and (where applicable) end use or user identified; or functionally redundant buildings with new use agreed but not yet implemented.

NOTE Last year's priority category is shown in brackets (otherwise, New Entry is noted).

- CA
- LB LPA
- Conservation Area Listed Building Local Planning Authority National Park NP RPG
 - Registered Park and Garden Scheduled Monument
- SM
- UA WHS Unitary Authority World Heritage Site

HERITAGE AT RISK 2021 / EAST OF ENGLAND / SOUTH NORFOLK

	SITE NAME:	Church of All Saints, Church Lane, Wicklewood	Parish church, largely medieval. Structural movement affecting the whole church is a matter for concern. The
:	DESIGNATION:	Listed Place of Worship grade I	congregation are considering the next steps.
	CONDITION:	Poor	
	PRIORITY CATEGORY:	A (New entry)	
	OWNER TYPE:	Religious organisation	
	LIST ENTRY NUMBER:	1152202	Contact: Domenico D'Alessandro 01223 582742

© Historic England

-•) 1

1

SITE NAME:	Long barrow and round barrows on Broome Heath, Broome / Ditchingham		
DESIGNATION:	Scheduled Monument	LIST ENTRY NUMBER:	1004002
CONDITION:	Generally satisfactory but with significant localised problems		Declining
PRINCIPAL VULNERABILITY:	Levelling	NEW ENTRY?:	No
OWNER TYPE:	Mixed, multiple owners	CONTACT:	David Kenny 01223 582760
SITE NAME:	Sites discovered by air photography at Markshall, C	Caistor St. Edmund	and Bixley
DESIGNATION:	Scheduled Monument	LIST ENTRY NUMBER:	1002887
CONDITION:	Generally unsatisfactory with major localised problems	TREND:	Declining
PRINCIPAL VULNERABILITY:	Arable ploughing	NEW ENTRY?:	No
OWNER TYPE:	Mixed, multiple owners	CONTACT:	David Kenny 01223 582760
SITE NAME:	Arminghall, sites discovered by air photographs, Tr	owse with Newtor	n / Caistor St. Edmund and Bixley
DESIGNATION:	Scheduled Monument	LIST ENTRY NUMBER:	1003620
CONDITION:	Extensive significant problems	TREND:	Declining
PRINCIPAL VULNERABILITY:	Arable ploughing	NEW ENTRY?:	No
OWNER TYPE:	Mixed, multiple owners	CONTACT:	David Kenny 01223 582760
SITE NAME:	Romano-Celtic temple 590m south east of St Jame	s's Church, Wickle	wood
DESIGNATION:	Scheduled Monument	LIST ENTRY NUMBER:	1020862
CONDITION:	Extensive significant problems	TREND:	Declining
PRINCIPAL VULNERABILITY:	Arable ploughing	NEW ENTRY?:	No
OWNER TYPE:	Commercial company	CONTACT:	David Kenny 01223 582760
SITE NAME:	Moot Hill, Wymondham		
DESIGNATION:	Scheduled Monument	LIST ENTRY NUMBER:	1003993
CONDITION:	Extensive significant problems	TREND:	Declining
PRINCIPAL VULNERABILITY:	Other	NEW ENTRY?:	No
OWNER TYPE:	Private	CONTACT:	James Albone 01223 582781

PRIORITY CATEGORIES

Immediate risk of further rapid deterioration or loss of fabric; no А

- Immediate risk of further rapid deterioration or loss of fabric; solution agreed but not yet В implemented. C Slow decay; no solution agreed.

 D Slow decay; solution agreed but F not yet implemented.
 E Under repair or in fair to good repair, but no user identified; or under threat of vacancy with no obvious new user (applicable only to buildings capable of beneficial use) use).

Repair scheme in progress and (where applicable) end use or user identified; or functionally redundant buildings with new use agreed but not yet implemented.

NOTE Last year's priority category is shown in brackets (otherwise, New Entry is noted).

- CA Conservation Area LB Listed Building LPA Local Planning Authon NP National Park RPG Registered Park and 0 SM Scheduled Monumen UA Unitary Authority WHS World Heritage Site
 - Conservation Area Listed Building Local Planning Authority National Park Registered Park and Garden Scheduled Monument

PETERBOROUGH CITY OF (LIA)

PETERBOROUGH, CITY	OF (UA)		
	SITE NAME:	Peterborough Cathedral precinct wall, Peterborough	Parts of the medieval precinct wall of the Cathedral are vulnerable to water penetration and stone decay, and in
	DESIGNATION:	Scheduled Monument and Listed Buildings - 10 grade I, 4 LBs, part in RPG grade II, CA	some places have suffered from later stone and brick re- facings. Repair to those parts of the precinct wall within t control of the Dean and Chapter are being progressed b other parts still remain in poor condition.
	CONDITION:	Poor	
	OCCUPANCY:	N/A	
VER STOR	PRIORITY CATEGORY:	A (A)	
© Historic England	OWNER TYPE:	Religious organisation	
	LIST ENTRY NUMBER:	1003264 and 1126932; 1331514; 1161429; 1161668; 1331517; 1331494; 1126930; 1126937; 1126939; 1161737	Contact: Will Fletcher 01223 582710
	SITE NAME:	Laurel Court, 22, Precincts, Peterborough	An early C18 house adjacent to the remains of the cloister at Peterborough Cathedral. The building is suffering from
	DESIGNATION:	Listed Building grade I, RPG grade II, CA	structural problems and failure of its modern flat roof covering. The building is occupied and maintained, but need of comprehensive structural and other repairs. R repairs carried out during winter 2018-9. Discussions continue.
	CONDITION:	Poor	
	OCCUPANCY:	Part occupied/part in use	
	PRIORITY CATEGORY:	C (C)	
Q L literaria Facdurad	OWNER TYPE:	Religious organisation	
© Historic England	LIST ENTRY NUMBER:	1310019	Contact: Sheila Stones 01223 582716
1	SITE NAME:	Barn at Wothorpe Farmhouse near Wothorpe Towers, Wothorpe	C17 stables. Repairs have been ongoing for some time. The adjoining barn and granary have been repaired and are occupied.
	DESIGNATION:	Listed Building grade II*	
	CONDITION:	Fair	
	OCCUPANCY:	Occupied/in use	
	PRIORITY CATEGORY:	F (F)	
	OWNER TYPE:	Charity (heritage)	
© Historic England	LIST ENTRY NUMBER:	2745	Contact: Sheila Stones 01223 582716
* *	SITE NAME:	Wothorpe Farmhouse near Wothorpe Towers, Wothorpe	C17 farmhouse. Repairs have been ongoing.
	DESIGNATION:	Listed Building grade II*	
THE THE THE	CONDITION:	Fair	
	OCCUPANCY:	Vacant/not in use	

© Historic England

F (F) PRIORITY CATEGORY: OWNER TYPE: Private LIST ENTRY NUMBER: Contact: Will Fletcher 01223 582710 1265974

PRIORITY CATEGORIES

- Immediate risk of further rapid deterioration or loss of fabric; no А
- Immediate risk of further rapid deterioration or loss of fabric; solution agreed but not yet В implemented.
- C Slow decay; no solution agreed.
- D Slow decay; solution agreed but F not yet implemented.
 E Under repair or in fair to good repair, but no user identified; or under threat of vacancy with no obvious new user (applicable only to buildings capable of beneficial use) use).

Repair scheme in progress and (where applicable) end use or user identified; or functionally redundant buildings with new use agreed but not yet implemented.

NOTE Last year's priority category is shown in brackets (otherwise, New Entry is noted).

- CA LB LPA NP RPG SM
- Conservation Area Listed Building Local Planning Authority National Park Registered Park and Garden Scheduled Monument
- UA Unitary Authority WHS World Heritage Site
- 55

HERITAGE AT RISK 2021 / EAST OF ENGLAND / PETERBOROUGH, CITY OF (UA)

	SITE NAME:	Church of St Peter and All Souls, Geneva Street, Peterborough	Parish church with attached presbytery of the late 1890s, designed by Leonard Stokes in a free decorated Gothic style. Nave and chancel, North and South aisles, North
	DESIGNATION:	Listed Place of Worship grade II, CA	transept, North West porch and a bellcote on the East gable. St Peter and All Saints is suffering from severe structural movement. Temporary external buttresses have
	CONDITION:	Poor	been installed to stabilise the fabric. Permanent repair works required. In 2020 Historic England awarded a
	PRIORITY CATEGORY:	B (A)	Covid-19 Emergency Heritage at Risk grant for project
- (OWNER TYPE:	Religious organisation	development work.
D Historic England	LIST ENTRY NUMBER:	1331490	Contact: Domenico D'Alessandro 01223 582742

بر موال	SITE NAME:	Church of St Augustine, Oundle Road, Peterborough	Parish church, the oldest part of which features Anglo- Saxon masonry on the west side of the Tower, with a small
	DESIGNATION:	Listed Place of Worship grade I	double-splayed window. Rest of tower and church restored in 1844, 1884 and 1896. Three-light window of
	CONDITION:	Poor	c1300 in the South transept. C14 South arcade with octagonal piers. C13 font. Most of the roofs are in a poor
PAS.	PRIORITY CATEGORY:	A (A)	condition with water penetrating inside the building.
WE -	OWNER TYPE:	Religious organisation	Structural movement affecting the east of the church is a matter for concern. Funding required for major repairs.
	LIST ENTRY NUMBER:	1126964	Contact: Domenico D'Alessandro 01223 582742

© Historic England

©



	SITE NAME:	Church of St Stephen, Main Road, Etton	Located at the end of Etton village to the north of Peterborough on the edge of the Fen, Etton church is of
	DESIGNATION:	Listed Place of Worship grade I, CA	limestone with a fine broach spire. Largely dating from the C13 the building has been the subject of heritage crime. North aisle roof repaired as it was leaking badly. Grant
	CONDITION:	Poor	fundraising ongoing for the other roofs.
	PRIORITY CATEGORY:	A (A)	
	OWNER TYPE:	Religious organisation	
	LIST ENTRY NUMBER:	1126818	Contact: Trudi Hughes 01223 582739

© Peter Rogan Associates Ltd

	SITE NAME:	Church of St Peter, High Street, Maxey	Set on slightly rising ground to one end of the village, the church is constructed of coursed stone and ashlar under
Star Warman	DESIGNATION:	Listed Place of Worship grade I	metal and slated roofs. CI2 tower with early CI5 top; CI2 nave with CI5 clerestory. CI3 aisles and CI2 tower arch.
	CONDITION:	Very bad	Significant moisture ingress around the tower arch doubtless due to defective roof coverings and flashings
	PRIORITY CATEGORY:	A (A)	above. Rafter feet in very poor condition. Ongoing
	OWNER TYPE:	Religious organisation	dampness in the north aisle including salt-affected plaster at west end of nave. South aisle roof leaking in places. More
	LIST ENTRY NUMBER:	1331592	significant rainwater penetration seen recently. Part of the interior is roped off.

© Historic England

	SITE NAME:	Church of St Bartholomew, Guntons Road, Newborough	A small fenland church completed in 1830, on land drained from the C17 onwards. Gothic yellow brick with slate	
	DESIGNATION:	Listed Place of Worship grade II	roofs. Nave, short chancel tower and south porch. The building has suffered from structural movement, possibly	
	CONDITION:	Poor	due to ground shrinkage over time. The floor structure is deflecting and inadequate drainage is likely contributing.	
	PRIORITY CATEGORY:	C (New entry)	Engineering investigations are needed.	
	OWNER TYPE:	Religious organisation		
10-01	LIST ENTRY NUMBER:	1317315	Contact: Trudi Hughes 01223 582739	

© Email 27th of May 2021

PRIORITY CATEGORIES

Immediate risk of further rapid deterioration or loss of fabric; no А

- Immediate risk of further rapid deterioration or loss of fabric; solution agreed but not yet В implemented.
- C Slow decay; no solution agreed.
- D Slow decay; solution agreed but F not yet implemented.
 E Under repair or in fair to good repair, but no user identified; or under threat of vacancy with no obvious new user (applicable only to buildings capable of beneficial use) use).

Repair scheme in progress and (where applicable) end use or user identified; or functionally redundant buildings with new use agreed but not yet implemented.

NOTE Last year's priority category is shown in brackets (otherwise, New Entry is noted).

Contact: Trudi Hughes 01223 582739

- CA LB LB LPA NP RPG SM
- Conservation Area Listed Building Local Planning Authority National Park Registered Park and Garden Scheduled Monument
- UA Unitary Authority WHS World Heritage Site

HERITAGE AT RISK 2021 / EAST OF ENGLAND / PETERBOROUGH, CITY OF (UA)

See 1	SITE NAME:	Church of St Andrew, Church Street, Northborough	Late CI2 nave; west end with four thin buttresses with gabled belicote. Parapet with dog tooth frieze and moulded
	DESIGNATION:	Listed Place of Worship grade I, CA	coping, C13 aisles. Chancel contains two windows with reticulated tracery. Very large south chantry chapel commissioned by Geoffrey or Henry Delamore. Mrs
EX-	CONDITION:	Very bad	Oliver Cromwell reputed to be buried beneath. Cromwell's daughter married a Claypole. Splendid CI 6
	PRIORITY CATEGORY:	A (A)	funerary monument. Chancel roof covering leaking; south
	OWNER TYPE:	Religious organisation	chapel floor and elsewhere: much algal growth indicative of excessively high moisture retention. External drainage
	LIST ENTRY NUMBER:	1126693	probably faulty. Recent meeting with Parish to discuss.
nd			Contact: Trudi Hughes 01223 582739

© Historic England



		C C
SITE NAME:	Church of St Pega, Chestnut Close, Peakirk	Parish church. Pega belonged to one of the great noble families of Mercia and sister of St Guthlac, founder of
Designation:	Listed Place of Worship grade I, CA	Crowland Abbey. Pega lived as an Anchoress at Peakirk, a village constructed largely from limestone but situated on the edge of the fens. The church contains traces of CI I
CONDITION:	Very bad	work but dates principally from CI2, comprising a nave, chancel, north and south aisles; chapel and a south porch.
PRIORITY CATEGORY:	С (В)	Contains a fine and extensive set of CI4 wall paintings.
OWNER TYPE:	Religious organisation	Condition much improved following roof works, but the wall paintings remain vulnerable to damage.
LIST ENTRY NUMBER:	1221288	Contact: Trudi Hughes 01223 582739

© Historic England

SITE NAME: Four bowl barrows 690m and 550m ESE of The Willows, Borough Fen DESIGNATION: Scheduled Monument LIST ENTRY NUMBER: 1021314 CONDITION: Extensive significant problems TREND: Declining PRINCIPAL VULNERABILITY: Arable ploughing NEW ENTRY?: No OWNER TYPE: Local authority, multiple owners CONTACT: David Kenny 01223 582 SITE NAME: Roman house north of Castor Mills, Castor Declining DESIGNATION: Scheduled Monument LIST ENTRY NUMBER: 1004673 CONDITION: Extensive significant problems TREND: Declining PRINCIPAL VULNERABILITY: Arable ploughing NEW ENTRY? No OCONDITION: Extensive significant problems TREND: Declining PRINCIPAL VULNERABILITY: Arable ploughing NEW ENTRY? No OWNER TYPE: Other not for profit group CONTACT: David Kenny 01223 582 SITE NAME: Bowl barrow 550m south east of Hill Farm, Eye David Kenny 01223 582 SITE NAME: Bowl barrow 550m south east of Hill Farm, Eye Declining DESIGNATION: Scheduled Monument LIST ENTRY NUMBER:					
CONDITION: Generally unsatisfactory with major localised problems TREND: Declining PRINCIPAL VULNERABILITY: Natural erosion - moderate NEW ENTRYP: No OWNER TYPE: Religious organisation CONTACT: David Kenny 01223 582 SITE NAME: Four bowl barrows 690m and 550m ESE of The Willows, Borough Fen Declining DESIGNATION: Scheduled Monument LIST ENTRY NUMBER: 1021314 CONDITION: Extensive significant problems TREND: Declining PRINCIPAL VULNERABILITY: Arable ploughing NEW ENTRYP: No OWNER TYPE: Local authority, multiple owners CONTACT: David Kenny 01223 582 SITE NAME: Roman house north of Castor Mills, Castor Declining DESIGNATION: Scheduled Monument LIST ENTRY NUMBER: 1004673 CONDITION: Extensive significant problems TREND: Declining SITE NAME: Roman house north of Castor Mills, Castor Declining DESIGNATION: Scheduled Monument LIST ENTRY NUMBER: 1004673 CONDITION: Extensive significant problems TREND: Declining PRINCIPAL VULNERABILITY:	SITE NAME:	Fletton churchyard cross			
CONDITION:problemsProblemsIndex.DecliningPRINCIPAL VULNERABILITY:Natural erosion - moderateNEW ENTRY?:NoOWNER TYPE:Religious organisationCONTACT:David Kenny 01223 582SITE NAME:Four bowl barrows 690m and 550m ESE of The Willows, Borough FenDESIGNATION:Scheduled MonumentLIST ENTRY NUMBER:1021314CONDITION:Extensive significant problemsTREND:DecliningPRINCIPAL VULNERABILITY:Arable ploughingNEW ENTRY?:NoOWNER TYPE:Local authority, multiple ownersCONTACT:David Kenny 01223 582SITE NAME:Roman house north of Castor Mills, CastorDecliningDESIGNATION:Scheduled MonumentLIST ENTRY NUMBER:1004673CONDITION:Extensive significant problemsTREND:DecliningPESIGNATION:Scheduled MonumentLIST ENTRY NUMBER:1004673CONDITION:Extensive significant problemsTREND:DecliningPRINCIPAL VULNERABILITY:Arable ploughingNEW ENTRY?:NoOWNER TYPE:Other not for profit groupCONTACT:David Kenny 01223 582SITE NAME:Bowl barrow \$50m south east of Hill Farm, EyeDecliningDESIGNATION:Scheduled MonumentLIST ENTRY NUMBER:1021304CONDITION:Extensive significant problemsTREND:DecliningPRINCIPAL VULNERABILITY:Arable ploughingNEW ENTRY?:NoOWNER TYPE:Other not for profit groupCONTACT:David Kenny 01223 582 <td>DESIGNATION:</td> <td>Scheduled Monument, LB grade II</td> <td>LIST ENTRY NUMBER:</td> <td>1006839</td>	DESIGNATION:	Scheduled Monument, LB grade II	LIST ENTRY NUMBER:	1006839	
OWNER TYPE:Religious organisationCONTACT:David Kenny 01223 582SITE NAME:Four bowl barrows 690m and 550m ESE of The Willows, Borough FenDESIGNATION:Scheduled MonumentLIST ENTRY NUMBER:1021314CONDITION:Extensive significant problemsTREND:DecliningPRINCIPAL VULNERABILITY:Arable ploughingNEW ENTRY:NoOWNER TYPE:Local authority, multiple ownersCONTACT:David Kenny 01223 582SITE NAME:Roman house north of Castor Mills, CastorDecliningDESIGNATION:Scheduled MonumentLIST ENTRY NUMBER:1004673CONDITION:Extensive significant problemsTREND:DecliningPRINCIPAL VULNERABILITY:Arable ploughingNEW ENTRY:NoOWNER TYPE:Other not for profit groupCONTACT:David Kenny 01223 582SITE NAME:Bowl barrow 550m south east of Hill Farm, EyeDavid Kenny 01223 582SITE NAME:Bowl barrow 550m south east of Hill Farm, EyeDavid Kenny 01223 582DESIGNATION:Scheduled MonumentLIST ENTRY NUMBER:1021304CONDITION:Extensive significant problemsTREND:David Kenny 01223 582SITE NAME:Bowl barrow 550m south east of Hill Farm, EyeDavid Kenny 01223 582DESIGNATION:Scheduled MonumentLIST ENTRY NUMBER:1021304CONDITION:Extensive significant problemsTREND:DecliningPRINCIPAL VULNERABILITY:Arable ploughingNEW ENTRY:NoPRINCIPAL VULNERABILITY:Arable ploughingNE	CONDITION:		TREND:	Declining	
SITE NAME:Four bowl barrows 690m and 550m ESE of The Willows, Borough FenDESIGNATION:Scheduled MonumentLIST ENTRY NUMBER:1021314CONDITION:Extensive significant problemsTREND:DecliningPRINCIPAL VULNERABILITY:Arable ploughingNEW ENTRY?:NoOWNER TYPE:Local authority, multiple ownersCONTACT:David Kenny 01223 582SITE NAME:Roman house north of Castor Mills, CastorJourd Kenny 01223 582SITE NAME:Scheduled MonumentLIST ENTRY NUMBER:1004673CONDITION:Extensive significant problemsTREND:DecliningPRINCIPAL VULNERABILITY:Arable ploughingNEW ENTRY?:NoOWNER TYPE:Other not for profit groupCONTACT:David Kenny 01223 582SITE NAME:Bowl barrow 550m south east of Hill Farm, EyeDavid Kenny 01223 582DESIGNATION:Scheduled MonumentLIST ENTRY NUMBER:1021304CONDITION:Extensive significant problemsTREND:DecliningPRINCIPAL VULNERABILITY:Arable ploughingNEW ENTRY?:NoDESIGNATION:Scheduled MonumentLIST ENTRY NUMBER:1021304CONDITION:Extensive significant problemsTREND:DecliningPESIGNATION:Scheduled MonumentLIST ENTRY NUMBER:1021304CONDITION:Extensive significant problemsTREND:DecliningPRINCIPAL VULNERABILITY:Arable ploughingNEW ENTRY?:NoPRINCIPAL VULNERABILITY:Arable ploughingNEW ENTRY?:No </td <td>PRINCIPAL VULNERABILITY:</td> <td>Natural erosion - moderate</td> <td>NEW ENTRY?:</td> <td>No</td>	PRINCIPAL VULNERABILITY:	Natural erosion - moderate	NEW ENTRY?:	No	
DESIGNATION:Scheduled MonumentLIST ENTRY NUMBER:1021314CONDITION:Extensive significant problemsTREND:DecliningPRINCIPAL VULNERABILITY:Arable ploughingNEW ENTRY?:NoOWNER TYPE:Local authority, multiple ownersCONTACT:David Kenny 01223 582SITE NAME:Roman house north of Castor Mills, CastorDecliningDESIGNATION:Scheduled MonumentLIST ENTRY NUMBER:1004673CONDITION:Extensive significant problemsTREND:DecliningPRINCIPAL VULNERABILITY:Arable ploughingNEW ENTRY?:NoOWNER TYPE:Other not for profit groupCONTACT:David Kenny 01223 582SITE NAME:Bowl barrow 550m south east of Hill Farm, EyeDavid Kenny 01223 582DESIGNATION:Scheduled MonumentLIST ENTRY NUMBER:1021304CONDITION:Extensive significant problemsTREND:DecliningSITE NAME:Bowl barrow 550m south east of Hill Farm, EyeDeclining1021304DESIGNATION:Scheduled MonumentLIST ENTRY NUMBER:1021304CONDITION:Extensive significant problemsTREND:DecliningPRINCIPAL VULNERABILITY:Arable ploughingNEW ENTRY:No	OWNER TYPE:	Religious organisation	CONTACT:	David Kenny 01223 582760	
CONDITION:Extensive significant problemsTREND:DecliningPRINCIPAL VULNERABILITY:Arable ploughingNEW ENTRY?:NoOWNER TYPE:Local authority, multiple ownersCONTACT:David Kenny 01223 582SITE NAME:Roman house north of Castor Mills, CastorDeslignation:1004673DESIGNATION:Scheduled MonumentLIST ENTRY NUMBER:1004673CONDITION:Extensive significant problemsTREND:DecliningPRINCIPAL VULNERABILITY:Arable ploughingNEW ENTRY?:NoOwner TYPE:Other not for profit groupCONTACT:David Kenny 01223 582SITE NAME:Bowl barrow 550m south east of Hill Farm, EyeDavid Kenny 01223 582SITE NAME:Scheduled MonumentLIST ENTRY NUMBER:1021304CONDITION:Extensive significant problemsISTE NAME:David Kenny 01223 582SITE NAME:Bowl barrow 550m south east of Hill Farm, EyeIO21304DESIGNATION:Scheduled MonumentLIST ENTRY NUMBER:1021304CONDITION:Extensive significant problemsTREND:DecliningPRINCIPAL VULNERABILITY:Arable ploughingNEW ENTRY?:No	SITE NAME:	Four bowl barrows 690m and 550m ESE of The Wi	llows, Borough Fei	n	
PRINCIPAL VULNERABILITY:Arable ploughingNEW ENTRY?:NoOWNER TYPE:Local authority, multiple ownersCONTACT:David Kenny 01223 582SITE NAME:Roman house north of Castor Mills, CastorDESIGNATION:Scheduled MonumentLIST ENTRY NUMBER:1004673CONDITION:Extensive significant problemsTREND:DecliningPRINCIPAL VULNERABILITY:Arable ploughingNEW ENTRY?:NoOWNER TYPE:Other not for profit groupCONTACT:David Kenny 01223 582SITE NAME:Bowl barrow 550m south east of Hill Farm, EyeJourd Kenny 01223 582DESIGNATION:Scheduled MonumentLIST ENTRY NUMBER:1021304CONDITION:Extensive significant problemsTREND:DecliningPRINCIPAL VULNERABILITY:Arable ploughingNEW ENTRY?:NoPRINCIPAL VULNERABILITY:Arable ploughingNEW ENTRY?:No	DESIGNATION:	Scheduled Monument	LIST ENTRY NUMBER:	1021314	
OWNER TYPE:Local authority, multiple ownersCONTACT:David Kenny 01223 582SITE NAME:Roman house north of Castor Mills, CastorDESIGNATION:Scheduled MonumentLIST ENTRY NUMBER:1004673CONDITION:Extensive significant problemsTREND:DecliningPRINCIPAL VULNERABILITY:Arable ploughingNEW ENTRY?:NoOWNER TYPE:Other not for profit groupCONTACT:David Kenny 01223 582SITE NAME:Bowl barrow 550m south east of Hill Farm, EyeJoarid Kenny 01223 582DESIGNATION:Scheduled MonumentLIST ENTRY NUMBER:1021304CONDITION:Extensive significant problemsTREND:DecliningPRINCIPAL VULNERABILITY:Arable ploughingNEW ENTRY?:No	CONDITION:	Extensive significant problems	TREND:	Declining	
SITE NAME:Roman house north of Castor Mills, CastorDESIGNATION:Scheduled MonumentLIST ENTRY NUMBER:1004673CONDITION:Extensive significant problemsTREND:DecliningPRINCIPAL VULNERABILITY:Arable ploughingNew ENTRY?:NoOWNER TYPE:Other not for profit groupCONTACT:David Kenny 01223 582SITE NAME:Bowl barrow 550m south east of Hill Farm, EyeIo21304DESIGNATION:Scheduled MonumentLIST ENTRY NUMBER:1021304CONDITION:Extensive significant problemsTREND:DecliningPRINCIPAL VULNERABILITY:Arable ploughingNEW ENTRY?:No	PRINCIPAL VULNERABILITY:	Arable ploughing	NEW ENTRY?:	No	
DESIGNATION:Scheduled MonumentLIST ENTRY NUMBER:1004673CONDITION:Extensive significant problemsTREND:DecliningPRINCIPAL VULNERABILITY:Arable ploughingNEW ENTRY?:NoOWNER TYPE:Other not for profit groupCONTACT:David Kenny 01223 582SITE NAME:Bowl barrow 550m south east of Hill Farm, EyeJost ENTRY NUMBER:1021304DESIGNATION:Scheduled MonumentLIST ENTRY NUMBER:1021304CONDITION:Extensive significant problemsTREND:DecliningPRINCIPAL VULNERABILITY:Arable ploughingNEW ENTRY?:No			CONTACT:	David Kenny 01223 582760	
CONDITION:Extensive significant problemsTREND:DecliningPRINCIPAL VULNERABILITY:Arable ploughingNEW ENTRY?:NoOWNER TYPE:Other not for profit groupCONTACT:David Kenny 01223 582SITE NAME:Bowl barrow 550m south east of Hill Farm, EyeVDESIGNATION:Scheduled MonumentLIST ENTRY NUMBER:1021304CONDITION:Extensive significant problemsTREND:DecliningPRINCIPAL VULNERABILITY:Arable ploughingNEW ENTRY?:No	SITE NAME:	Roman house north of Castor Mills, Castor			
PRINCIPAL VULNERABILITY: Arable ploughing NEW ENTRY?: No OWNER TYPE: Other not for profit group CONTACT: David Kenny 01223 582 SITE NAME: Bowl barrow 550m south east of Hill Farm, Eye Extensive significant problems IJST ENTRY NUMBER: 1021304 CONDITION: Extensive significant problems TREND: Declining PRINCIPAL VULNERABILITY: Arable ploughing NEW ENTRY?: No	DESIGNATION:	Scheduled Monument	LIST ENTRY NUMBER:	1004673	
OWNER TYPE:Other not for profit groupCONTACT:David Kenny 01223 582SITE NAME:Bowl barrow 550m south east of Hill Farm, EyeDESIGNATION:Scheduled MonumentLIST ENTRY NUMBER:1021304CONDITION:Extensive significant problemsTREND:DecliningPRINCIPAL VULNERABILITY:Arable ploughingNEW ENTRY?:No	CONDITION:	Extensive significant problems	TREND:	Declining	
SITE NAME: Bowl barrow 550m south east of Hill Farm, Eye DESIGNATION: Scheduled Monument LIST ENTRY NUMBER: 1021304 CONDITION: Extensive significant problems TREND: Declining PRINCIPAL VULNERABILITY: Arable ploughing NEW ENTRY?: No	PRINCIPAL VULNERABILITY:	Arable ploughing	NEW ENTRY?:	No	
DESIGNATION:Scheduled MonumentLIST ENTRY NUMBER:1021304CONDITION:Extensive significant problemsTREND:DecliningPRINCIPAL VULNERABILITY:Arable ploughingNEW ENTRY?:No	OWNER TYPE:	Other not for profit group	CONTACT:	David Kenny 01223 582760	
CONDITION: Extensive significant problems TREND: Declining PRINCIPAL VULNERABILITY: Arable ploughing NEW ENTRY?: No	SITE NAME:	Bowl barrow 550m south east of Hill Farm, Eye			
PRINCIPAL VULNERABILITY: Arable ploughing NEW ENTRY?: No	DESIGNATION:	Scheduled Monument	LIST ENTRY NUMBER:	1021304	
	CONDITION:	Extensive significant problems	TREND:	Declining	
OWNER TYPE: Private CONTACT: David Kenny 01223 582	PRINCIPAL VULNERABILITY:	Arable ploughing	NEW ENTRY?:	No	
	OWNER TYPE:	Private	CONTACT:	David Kenny 01223 582760	
SITE NAME: Bowl barrow 570m north east of Slipe Farm, Eye	SITE NAME:	Bowl barrow 570m north east of Slipe Farm, Eye			
DESIGNATION: Scheduled Monument LIST ENTRY NUMBER: 1021303	DESIGNATION:	Scheduled Monument	LIST ENTRY NUMBER:	1021303	
CONDITION: Extensive significant problems TREND: Declining	CONDITION:	Extensive significant problems	TREND:	Declining	
PRINCIPAL VULNERABILITY: Arable ploughing NEW ENTRY: No	PRINCIPAL VULNERABILITY:	Arable ploughing	NEW ENTRY?:	No	
	OWNER TYPE:	Private	CONTACT:	David Kenny 01223 582760	

PRIORITY CATEGORIES

Immediate risk of further rapid deterioration or loss of fabric; no А

Immediate risk of further rapid deterioration or loss of fabric; solution agreed but not yet В implemented.

C Slow decay; no solution agreed.

 D Slow decay; solution agreed but F not yet implemented.
 E Under repair or in fair to good repair, but no user lidentified; or under threat of vacancy with no obvious new user (applicable only to buildings capable of beneficial use) use).

Repair scheme in progress and (where applicable) end use or user identified; or functionally redundant buildings with new use agreed but not yet implemented.

NOTE Last year's priority category is shown in brackets (otherwise, New Entry is noted).

- CA Conservation Area LB Listed Building LPA Local Planning Authon NP National Park RPG Registered Park and 0 SM Scheduled Monumen UA Unitary Authority WHS World Heritage Site Conservation Area Listed Building Local Planning Authority National Park Registered Park and Garden Scheduled Monument

HERITAGE AT RISK 2021 / EAST OF ENGLAND / PETERBOROUGH, CITY OF (UA)

ILINITAGE AT NIJN 2021 / EAS	TOF ENGLAND / FETERBOROUGH, CITTOF (DA)				
SITE NAME:	Site revealed by aerial photography east of Lolha	ım Hall, Maxey			
DESIGNATION:	Scheduled Monument	LIST ENTRY NUMBER:	1006827		
CONDITION:	Extensive significant problems	TREND:	Declining		
PRINCIPAL VULNERABILITY:	Arable ploughing	NEW ENTRY?:	No		
OWNER TYPE:	Mixed, multiple owners	CONTACT:	David Kenny 01223 582760		
SITE NAME:	Three bowl barrows 390m north west of The Fi	rs, Newborough			
DESIGNATION:	Scheduled Monument	LIST ENTRY NUMBER:	1021317		
CONDITION:	Extensive significant problems	TREND:	Declining		
PRINCIPAL VULNERABILITY:	Arable ploughing	NEW ENTRY?:	No		
OWNER TYPE:	Private	CONTACT:	David Kenny 01223 582760		
SITE NAME:	Three bowl barrows and a ring ditch 590m and	500m north west of T	he Four Winds, Newborough		
DESIGNATION:	Scheduled Monument	LIST ENTRY NUMBER:	1021318		
CONDITION:	Extensive significant problems	TREND:	Declining		
PRINCIPAL VULNERABILITY:	Arable ploughing	NEW ENTRY?:	No		
OWNER TYPE:	Private	CONTACT:	David Kenny 01223 582760		
SITE NAME:	A Bronze Age post alignment and timber platfor systems and settlement to either side of the Nor	m at Flag Fen and asso rthey Road., Thorney	ociated Bronze Age and later field		
DESIGNATION:	Scheduled Monument	LIST ENTRY NUMBER:	1406460		
CONDITION:	Generally unsatisfactory with major localised problems	TREND:	Declining		
PRINCIPAL VULNERABILITY: Drainage/dewatering		NEW ENTRY?:	No		
OWNER TYPE:	Mixed, multiple owners	CONTACT:	Will Fletcher 01223 582710		
SITE NAME: Bowl barrow 225m north east of Prior's Fen Farm, Thorney					
DESIGNATION:	Scheduled Monument	LIST ENTRY NUMBER:	1021311		
CONDITION:	Extensive significant problems	TREND:	Declining		
PRINCIPAL VULNERABILITY:	Arable ploughing	NEW ENTRY?:	No		
OWNER TYPE: Commercial company CONTACT: D		David Kenny 01223 582760			
SITE NAME:	Bowl barrow 430m north east of Prior's Fen Far	m, Thorney			
DESIGNATION:	Scheduled Monument	LIST ENTRY NUMBER:	1021310		
CONDITION:	Extensive significant problems	TREND:	Declining		
PRINCIPAL VULNERABILITY:	Arable ploughing	NEW ENTRY?:	No		
OWNER TYPE:					
SITE NAME:	Bowl barrow 490m west of Gores Farm, Thorney				
DESIGNATION:	Scheduled Monument	LIST ENTRY NUMBER:	1021307		
CONDITION:	Extensive significant problems	TREND:	Declining		
PRINCIPAL VULNERABILITY:	Arable ploughing	NEW ENTRY?:	No		
OWNER TYPE:	Commercial company	CONTACT:	David Kenny 01223 582760		
SITE NAME:	Bowl barrow 730m WSW of Gores Farm, Thor	ney			
DESIGNATION:	Scheduled Monument	LIST ENTRY NUMBER:	1021308		
CONDITION:	Extensive significant problems	TREND:	Declining		
PRINCIPAL VULNERABILITY:	Arable ploughing	NEW ENTRY?:	No		

PRIORITY CATEGORIES

Immediate risk of further rapid deterioration or loss of fabric; no А

Immediate risk of further rapid deterioration or loss of fabric; solution agreed but not yet В

implemented. C Slow decay; no solution agreed.

D Slow decay; solution agreed but F not yet implemented.
 E Under repair or in fair to good repair, but no user identified; or under threat of vacancy with no obvious new user (applicable only to buildings capable of beneficial use)

use).

Repair scheme in progress and (where applicable) end use or user identified; or functionally redundant buildings with new use agreed but not yet implemented.

NOTE Last year's priority category is shown in brackets (otherwise, New Entry is noted).

- CA Conservation Area LB Listed Building LPA Local Planning Authon NP National Park RPG Registered Park and 0 SM Scheduled Monumen UA Unitary Authority WHS World Heritage Site
 - Conservation Area Listed Building Local Planning Authority National Park Registered Park and Garden Scheduled Monument

HERITAGE AT RISK 2021 / EAST OF ENGLAND / PETERBOROUGH, CITY OF (UA) / SOUTHEND-ON-SEA (UA)

SITE NAME.Gow barrow 780 meats of Bar Pasture Farm, TheorySITE NAME (2) (2) (3) (3) (3) (3) (3) (3) (3) (3) (3) (3		· · ,	. ,			
CONDITION:Extensive significant problemsTREND:DecliningPRINCIPAL VULNERABILITY:Arable ploughingNEW ENTRY:NoOWNER TYPE:Commercial companyCONTACT:David Kenny 01223 582760SITE NAME:Boxl barrow 880m south west of Singlecote CottageThorneyDESIGNATION:Scheduled MonumentLIST ENTRY NUMBER:1021312CONDITION:Extensive significant problemsTREND:DecliningPRINCIPAL VULNERABILITY:Arable ploughingNEW ENTRY:NoOWNER TYPE:PrivateContact:David Kenny 01223 582760SITE NAME:Two bowl barrows 940m south east of Bar Pasture:NoDESIGNATION:Scheduled MonumentLIST ENTRY NUMBER:1021313SITE NAME:Scheduled MonumentLIST ENTRY NUMBER:1021313DESIGNATION:Scheduled MonumentLIST ENTRY NUMBER:1021313CONDITION:Extensive significant problemsTREND:DecliningPRINCIPAL VULNERABILITY:Arable ploughingNEW ENTRY:No	SITE NAME:	Bowl barrow 780m east of Bar Pasture Farm, Thorney				
PRINCIPAL VULNERABILITY:Arable ploughingNEW ENTRY:NoOWNER TYPE:Commercial companyCONTACT:David Kenny 01223 582760SITE NAME:Bowl barrow 880m south west of Singlecote Cottage - Thorney1021312DESIGNATION:Scheduled MonumentLIST ENTRY NUMBER:1021312CONDITION:Extensive significant problemsTREND:DecliningPRINCIPAL VULNERABILITY:Arable ploughingNEW ENTRY:NoOWNER TYPE:PrivateCONTACT:David Kenny 01223 582760SITE NAME:Two bowl barrows 940m south east of Bar PastureNoDESIGNATION:Scheduled MonumentLIST ENTRY NUMBER:1021313SITE NAME:Two bowl barrows 940m south east of Bar PastureJourd Kenny 01223 582760SITE NAME:Scheduled MonumentLIST ENTRY NUMBER:1021313CONDITION:Extensive significant problemsTREND:1021313CONDITION:Extensive significant problemsTREND:DecliningPRINCIPAL VULNERABILITY:Arable ploughingNEW ENTRY:No	DESIGNATION:	Scheduled Monument	LIST ENTRY NUMBER:	1021309		
OWNER TYPE:Commercial companyCONTACT:David Kenny 01223 582760SITE NAME:Bowl barrow 880m south west of Singlecote Cota	CONDITION:	Extensive significant problems	TREND:	Declining		
SITE NAME:Bowl barrow 880m south west of Singlecote CottageThorneyDESIGNATION:Scheduled MonumentLIST ENTRY NUMBER:1021312CONDITION:Extensive significant problemsTREND:DecliningPRINCIPAL VULNERABILITY:Arable ploughingNEW ENTRY:NoOWNER TYPE:PrivateCONTACT:David Kenny 01223 582760SITE NAME:Two bowl barrows 940m south east of Bar PastureJo21313DESIGNATION:Scheduled MonumentLIST ENTRY NUMBER:1021313CONDITION:Extensive significant problemsTREND:DecliningDESIGNATION:Scheduled MonumentLIST ENTRY NUMBER:1021313CONDITION:Extensive significant problemsTREND:DecliningPRINCIPAL VULNERABILITY:Arable ploughingNEW ENTRY:No	PRINCIPAL VULNERABILITY:	Arable ploughing	NEW ENTRY?:	No		
DESIGNATION:Scheduled MonumentLIST ENTRY NUMBER:1021312CONDITION:Extensive significant problemsTREND:DecliningPRINCIPAL VULNERABILITY:Arable ploughingNEW ENTRY?:NoOWNER TYPE:PrivateCONTACT:David Kenny 01223 582760SITE NAME:Two bowl barrows 940m south east of Bar PastureJourna 1000 (Secondard Secondard	OWNER TYPE:	Commercial company	CONTACT:	David Kenny 01223 582760		
CONDITION:Extensive significant problemsTREND:DecliningPRINCIPAL VULNERABILITY:Arabe ploughingNEW ENTRY:NoOWNER TYPE:PrivateCONTACT:David Kenny 01223 582760SITE NAME:Two bowl barrows 940m south east of Bar Pastuer - ThorneySoledian david for the south f	SITE NAME:	Bowl barrow 880m south west of Singlecote Cottag	ge, Thorney			
PRINCIPAL VULNERABILITY:Arable ploughingNEW ENTRY?:NoOWNER TYPE:PrivateCONTACT:David Kenny 01223 582760SITE NAME:Two bowl barrows 940m south east of Bar PastureDavid Kenny 01223 582760DESIGNATION:Scheduled MonumentLIST ENTRY NUMBER:1021313CONDITION:Extensive significant problemsTREND:DecliningPRINCIPAL VULNERABILITY:Arable ploughingNEW ENTRY?:No	DESIGNATION:	Scheduled Monument	LIST ENTRY NUMBER:	1021312		
OWNER TYPE:PrivateCONTACT:David Kenny 01223 582760SITE NAME:Two bowl barrows 940m south east of Bar Pasture Farm, ThorneyDESIGNATION:Scheduled MonumentLIST ENTRY NUMBER:1021313CONDITION:Extensive significant problemsTREND:DecliningPRINCIPAL VULNERABILITY:Arable ploughingNEW ENTRY:No	CONDITION:	Extensive significant problems	TREND:	Declining		
SITE NAME: Two bowl barrows 940m south east of Bar Pasture Farm, Thorney DESIGNATION: Scheduled Monument LIST ENTRY NUMBER: 1021313 CONDITION: Extensive significant problems TREND: Declining PRINCIPAL VULNERABILITY: Arable ploughing NEW ENTRY?: No	PRINCIPAL VULNERABILITY:	Arable ploughing	NEW ENTRY?:	No		
DESIGNATION:Scheduled MonumentLIST ENTRY NUMBER:1021313CONDITION:Extensive significant problemsTREND:DecliningPRINCIPAL VULNERABILITY:Arable ploughingNEW ENTRY:No	OWNER TYPE:	Private	CONTACT:	David Kenny 01223 582760		
CONDITION:Extensive significant problemsTREND:DecliningPRINCIPAL VULNERABILITY:Arable ploughingNEW ENTRY:No	SITE NAME:	Two bowl barrows 940m south east of Bar Pasture	Farm, Thorney			
PRINCIPAL VULNERABILITY: Arable ploughing NEW ENTRY?: No	DESIGNATION: Scheduled Monument		LIST ENTRY NUMBER:	1021313		
	CONDITION: Extensive significant problems		TREND:	Declining		
OWNER TYPE: Private CONTACT: David Kenny 01223 582760	PRINCIPAL VULNERABILITY:	Arable ploughing	NEW ENTRY?:	No		
	OWNER TYPE:	Private	CONTACT:	David Kenny 01223 582760		

LINCOLNSHIRE

PETERBOROUGH, CITY OF (UA) / SOUTH KESTEVEN

SITE NAME:	Settlement site east of Uffington and Barnack Station, Bainton / Barnack / Uffington				
DESIGNATION:	Scheduled Monument	LIST ENTRY NUMBER:	1006792		
CONDITION:	Extensive significant problems	TREND:	Declining		
PRINCIPAL VULNERABILITY:	Arable ploughing	NEW ENTRY?:	No		
OWNER TYPE:	Mixed, multiple owners	CONTACT:	David Kenny 01223 582760		

SOUTHEND-ON-SEA (UA)

	SITE NAME:	Manor House, Suttons Road, South Shoebury	House, 1681. Currently vacant, last used as residential quarters. Re-use of the building is complicated by its
	DESIGNATION:	Listed Building grade II*	location within a military site. A serious dry rot problem was treated 1998 to 2003 but has caused considerable
	CONDITION:	Poor	damage to the interior. The building has been vacant for many years. Rigid application of three-year break clause in
	OCCUPANCY:	Vacant/not in use	all long leases granted by Ministry of Defence has seriously worsened potential for reuse by charitable trusts. Ongoing
	PRIORITY CATEGORY:	A (A)	worsened potential for reuse by charitable trusts. Ongoing water ingress due to defective rainwater goods.
and the second	OWNER TYPE:	Government or agency	
© Historic England	LIST ENTRY NUMBER:	1306855	Contact: Sheila Stones 01223 582716

SITE NAME:	Crowstone, Westcliff-on-sea				
DESIGNATION:	Conservation Area	NEW ENTRY?:	No		
CONDITION:	Very bad	TREND:	Deteriorating significantly		
VULNERABILITY:	Low	CONTACT:	Abbie Greenwood (LPA) 01702 215004		

PRIORITY CATEGORIES

Immediate risk of further rapid deterioration or loss of fabric; no А

- solution agreed. Immediate risk of further rapid deterioration or loss of fabric; В solution agreed but not yet implemented.
- C Slow decay; no solution agreed.

 D Slow decay; solution agreed but F not yet implemented.
 E Under repair or in fair to good repair, but no user identified; or under threat of vacancy with no obvious new user (applicable only to buildings capable of beneficial use) use).

Repair scheme in progress and (where applicable) end use or user identified; or functionally redundant buildings with new use agreed but not yet implemented.

NOTE Last year's priority category is shown in brackets (otherwise, New Entry is noted).

ABBREVIATIONS

- CA LB
- LPA NP RPG SM
- Conservation Area Listed Building Local Planning Authority National Park Registered Park and Garden Scheduled Monument
- UA Unitary Authority WHS World Heritage Site

59

HERITAGE AT RISK 2021 / EAST OF ENGLAND / BABERGH / WEST SUFFOLK

SUFFOLK

BABERGH

0.1			
	SITE NAME:	Barn north east of Bentley Hall, Bentley Hall Road, Bentley	Barn built C15, timber-framed and brick nogging. It is redundant and is only suitable for a very low-key use. It is
and the town the	DESIGNATION:	Listed Building grade II*	structurally unstable and water is penetrating the walls in places, accelerating decay of its structure. Urgent Works
-	CONDITION:	Very bad	Notice served and some repairs implemented. Fully detailed and costed schedule of repairs has been prepared.
and the second	OCCUPANCY:	Vacant/not in use	Historic England and the Local Planning Authority are currently engaged in pre-application discussions with the
LY - The	PRIORITY CATEGORY:	D (D)	currently engaged in pre-application discussions with the owner to secure a long term use for the barn.
	OWNER TYPE:	Private	
ngland	LIST ENTRY NUMBER:	1351965	Contact: Lynette Fawkes 01223 582751

© Historic Eng



SITE NAME:	Church of St Mary, Fish Pond Hill, Harkstead
DESIGNATION:	Listed Place of Worship grade II*
CONDITION:	Poor
PRIORITY CATEGORY:	F (F)
OWNER TYPE:	Religious organisation
LIST ENTRY NUMBER:	1286085

Parish church of C12 origin. C14 south arcade and west tower, CI5 chancel and south porch. Victorian rebuilding of roofs of chancel and north chapel. Random flint, rubble and septaria, red brick crenellations to tower, stone dressings, stone and flint flushwork to buttresses, carved stone panels to plinth of tower. Decay of masonry, particularly tower septaria. Roofs failing. Programme of repairs completed, assisted by funding from the National Heritage Lottery Fund.

Contact: Trudi Hughes 01223 582739

© Historic England

SITE NAME:	Roman villa north east of Rodbridge House, Long M	lelford	
DESIGNATION:	Scheduled Monument	LIST ENTRY NUMBER:	1005969
CONDITION:	Extensive significant problems	TREND:	Declining
PRINCIPAL VULNERABILITY:	Arable ploughing	NEW ENTRY?:	No
OWNER TYPE:	Commercial company	CONTACT:	David Kenny 01223 582760
SITE NAME:	Wissington ring ditch cluster, Nayland-with-Wissing	gton	
DESIGNATION:	Scheduled Monument	LIST ENTRY NUMBER:	1003758
CONDITION:	Extensive significant problems	TREND:	Declining
PRINCIPAL VULNERABILITY:	Arable ploughing	NEW ENTRY?:	No
OWNER TYPE:	Commercial company	CONTACT:	David Kenny 01223 582760
SITE NAME:	Wood Hall moated site, Sudbury		
DESIGNATION:	Scheduled Monument	LIST ENTRY NUMBER:	1005997
CONDITION:	Generally unsatisfactory with major localised problems	TREND:	Improving
PRINCIPAL VULNERABILITY:	Scrub/tree growth	NEW ENTRY?:	No
OWNER TYPE:	Local authority	CONTACT:	David Kenny 01223 582760

WEST SUFFOLK

4	_			
1	m	m	-	
the		1		E
	1.R	II	il.	I
	-		THE R	

	SITE NAME:	Moreton Hall, Bury St. Edmunds	Robert Adam house of 1773. High-level repairs and
	DESIGNATION:	Listed Building grade II*	repairs to the decorative external features are needed. Historic England is in discussion with the school and the
	CONDITION:	Poor	Local Planning Authority about how the repair works might be achieved.
	OCCUPANCY:	Occupied/in use	be achieved.
	PRIORITY CATEGORY:	C (C)	
	OWNER TYPE:	Educational (independent)	
	LIST ENTRY NUMBER:	1022597	Contact: Clare Campbell 01223 582738

© Historic England

PRIORITY CATEGORIES

Immediate risk of further rapid deterioration or loss of fabric; no А

Е

- solution agreed. Immediate risk of further rapid deterioration or loss of fabric; В solution agreed but not yet implemented.
- C Slow decay; no solution agreed.
- D Slow decay; solution agreed but F not yet implemented.
 - Under repair or in fair to good repair, but no user identified; or under threat of vacancy with no obvious new user (applicable only to buildings capable of beneficial use).

Repair scheme in progress and (where applicable) end use or user identified; or functionally redundant buildings with new use agreed but not yet implemented.

NOTE Last year's priority category is shown in brackets (otherwise, New Entry is noted).

- Conservation Area Listed Building Local Planning Authority National Park CA LB
- LPA
- NP RPG Registered Park and Garden Scheduled Monument
- SM
- UA Unitary Authority WHS World Heritage Site

	SITE NAME:	Stoke College, Stoke-by-Clare	Originally a Benedictine convent, converted to a college
	DESIGNATION:	Listed Building grade II*, CA	and then a mansion after the Dissolution. Repairs required to the roof and other areas of the building. Discussions
South Barris	CONDITION:	Fair	ongoing.
THE ROOM	OCCUPANCY:	Occupied/in use	
	PRIORITY CATEGORY:	C (C)	
	OWNER TYPE:	Private	
	LIST ENTRY NUMBER:	1265211	Contact: Lynette Fawkes 01223 582751
England			

© Historic England

© Historic England



	SITE NAME:	The Umbrello, Great Saxham Hall, Chevington Road, Great Saxham, The Saxhams	Early C19 Coade stone folly. Very poor condition with no roof and water ingress rusting iron core. Following discussions with Historic England and the Local Planning
	DESIGNATION:	Listed Building grade II*	Authority, consent has been granted for the repair of the structure and its relocation on a new site on the estate.
	CONDITION:	Very bad	The consent sets out a timeframe in which the works must be undertaken.
	OCCUPANCY:	N/A	
	PRIORITY CATEGORY:	B (B)	
	OWNER TYPE:	Private	
	LIST ENTRY NUMBER:	1031410	Contact: Lynette Fawkes 01223 582751



SITE NAME:	Street, Bury St. Edmunds 1863); east end remodelled	Parish church dated to 1841, by William Ranger (c1800- 1863); east end remodelled 1875 by J Drayton Wyatt.
DESIGNATION:	Listed Place of Worship grade II*, CA	White brick with red brick to the interior of the high entrance porch within the base of the tower. Early English style nave and chancel, north and south aisles, west tower
	with spire and entry. Water penetration from nave roof and gutters. Major repairs funded by the National Lotter	
PRIORITY CATEGORY:	C (F)	Heritage Fund Grants for Places of Worship have been
OWNER TYPE:	Religious organisation	completed in 2020. Additional repair works are still required.
LIST ENTRY NUMBER:	1135148	Contact: Domenico D'Alessandro 01223 582742

© Historic England

	SITE NAME:	Church of St Mary, Cavendish	Church dating from the C14, prominently situated in the
	DESIGNATION:	Listed Place of Worship grade I, CA	Cavendish Conservation Area at the east end of the green. Unusual features include the vaulted parvise and external arched timber bell cage and flagpole combined, which sits
	CONDITION:	Poor	on the tower parapet. There is some deterioration of masonry on the tower. The flagpole has begun to lean,
	PRIORITY CATEGORY:	C (C)	possibly because the plated joint at low level is becoming
	OWNER TYPE:	Religious organisation	ineffective.
	LIST ENTRY NUMBER:	1031774	Contact: Trudi Hughes 01223 582739

© Historic England



D

Е

use).

© Nicholas Warns Architects

SITE NAME:	Church of St Mary, Church Road, Market Weston	Largely C 1888-9.1
DESIGNATION:	Listed Place of Worship grade II*	construct dressings
CONDITION:	Very bad	Roof cov porch an
PRIORITY CATEGORY:	A (A)	tie bars d
OWNER TYPE:	Religious organisation	roof repa supporte
LIST ENTRY NUMBER:	1283638	blowing of sources of
		sources c

C14, restored 1846-7 by Cottingham and again in Nave, chancel, south porch and west tower ted mainly in flint rubble with plain freestone is. Hammerbeam nave roof structure, possibly C17. verings of plain tiles, with parapets. C15 south nd five-stage tower. Nave roof truss has failed; the do not appear to have arrested movement. Major pairs required. Window in chancel has been ed and blocked to stop the stained glass from out and structural collapse. Architect investigating of grants with the congregation.

Contact: Trudi Hughes 01223 582739

PRIORITY CATEGORIES

Immediate risk of further rapid deterioration or loss of fabric; no А

- solution agreed. Immediate risk of further rapid deterioration or loss of fabric; В solution agreed but not yet implemented.
- C Slow decay; no solution agreed.
- Slow decay; solution agreed but F not yet implemented.

Under repair or in fair to good repair, but no user identified; or under threat of vacancy with no obvious new user (applicable only to buildings capable of beneficial

Repair scheme in progress and (where applicable) end use or user identified; or functionally redundant buildings with new use agreed but not yet implemented.

NOTE Last year's priority category is shown in brackets (otherwise, New Entry is noted).

- CA
- LB LPA
- Conservation Area Listed Building Local Planning Authority National Park
- NP RPG Registered Park and Garden Scheduled Monument
- SM
- UA Unitary Authority WHS World Heritage Site

SITE NAME:	Round barrows, Risby Poor's Heath East, Flempt	on / Lackford / Risby	
DESIGNATION:	Scheduled Monument	LIST ENTRY NUMBER:	1006038
CONDITION:	Generally unsatisfactory with major localised problems	TREND:	Declining
PRINCIPAL VULNERABILITY:	Arable ploughing	NEW ENTRY ?:	No
DWNER TYPE:	Mixed, multiple owners	CONTACT:	David Kenny 01223 582760
SITE NAME:	Sites north west and south east of Fornham All S	Saints, Fornham All Sa	aints / Hengrave
DESIGNATION:	Scheduled Monument, 2 CAs	LIST ENTRY NUMBER:	1006018
CONDITION:	Generally unsatisfactory with major localised problems	TREND:	Declining
PRINCIPAL VULNERABILITY:	Arable ploughing	NEW ENTRY ?:	No
OWNER TYPE:	Mixed, multiple owners	CONTACT:	David Kenny 01223 582760
SITE NAME:	Three bowl barrows 750m south west of Pin Far	m, Gazeley	
DESIGNATION:	Scheduled Monument	LIST ENTRY NUMBER:	1018103
CONDITION:	Extensive significant problems	TREND:	Declining
PRINCIPAL VULNERABILITY:	Arable ploughing	NEW ENTRY?:	No
OWNER TYPE:	Commercial company	CONTACT:	David Kenny 01223 582760
ITE NAME:	Two bowl barrows 150m south east of Warrent	ill Farm, Herringswel	I
esignation:	Scheduled Monument	LIST ENTRY NUMBER:	1018674
ONDITION:	Extensive significant problems	TREND:	Declining
RINCIPAL VULNERABILITY:	Arable ploughing	NEW ENTRY ?:	No
OWNER TYPE:	Commercial company	CONTACT:	David Kenny 01223 582760
ITE NAME:	Roman settlement south of Ixworth, Pakenham		
DESIGNATION:	Scheduled Monument, part in CA	LIST ENTRY NUMBER:	1006019
CONDITION:	Extensive significant problems	TREND:	Declining
RINCIPAL VULNERABILITY:	Metal detecting - unlicensed	NEW ENTRY ?:	No
DWNER TYPE:	Private, multiple owners	CONTACT:	David Kenny 01223 582760
ITE NAME:	East Low Hill tumulus, Rushbrooke with Rougha	m	
DESIGNATION:	Scheduled Monument	LIST ENTRY NUMBER:	1002974
CONDITION:	Generally unsatisfactory with major localised problems	TREND:	Declining
PRINCIPAL VULNERABILITY:	Subsidence	NEW ENTRY ?:	No
DWNER TYPE:	Private	CONTACT:	David Kenny 01223 582760
ITE NAME:	Mildenhall Roman site, West Row		
DESIGNATION:	Scheduled Monument	LIST ENTRY NUMBER:	1006037
CONDITION:	Extensive significant problems	TREND:	Declining
PRINCIPAL VULNERABILITY:	Arable ploughing	NEW ENTRY?:	No
OWNER TYPE:	Mixed, multiple owners	CONTACT:	David Kenny 01223 582760
ITE NAME:	Haverhill Hamlet Road, Haverhill		
DESIGNATION:	Conservation Area, 12 LBs	NEW ENTRY?:	No
CONDITION:	Poor	TREND:	Deteriorating
			Claire Johnson (LPA) 01284 757339

PRIORITY CATEGORIES

Immediate risk of further rapid deterioration or loss of fabric; no А

B Immediate risk of further rapid deterioration or loss of fabric; solution agreed.
 C Slow decay; no solution agreed.

 D Slow decay; solution agreed but F not yet implemented.
 E Under repair or in fair to good repair, but no user identified; or under threat of vacancy with no obvious new user (applicable only to buildings capable of beneficial use) use).

Repair scheme in progress and (where applicable) end use or user identified; or functionally redundant buildings with new use agreed but not yet implemented.

NOTE Last year's priority category is shown in brackets (otherwise, New Entry is noted).

- CA Conservation Area LB Listed Building LPA Local Planning Authon NP National Park RPG Registered Park and 0 SM Scheduled Monumen UA Unitary Authority WHS World Heritage Site
 - Conservation Area Listed Building Local Planning Authority National Park Registered Park and Garden Scheduled Monument

HERITAGE AT RISK 2021 / EAST OF ENGLAND / WEST SUFFOLK / MID SUFFOLK

SITE NAME:	Haverhill Queen Street, Haverhill		
DESIGNATION:	Conservation Area, 9 LBs	NEW ENTRY?:	No
CONDITION:	Fair	TREND:	Deteriorating
VULNERABILITY:	Medium	CONTACT:	Claire Johnson (LPA) 01284 757339
SITE NAME:	Newmarket, Newmarket / Snailwell		
DESIGNATION:	Conservation Area, 109 LBs	NEW ENTRY?:	No
CONDITION:	Very bad	TREND:	Deteriorating significantly

Poor

C (C)

Private

1231085

LIST ENTRY NUMBER:

Vacant/not in use

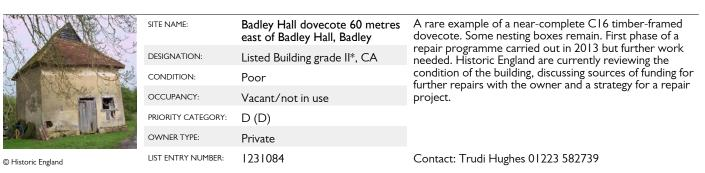
MID SUFFOLK



A very well built and unusually complete C15 or early C16 Badley Hall barn 100 metres timber-framed barn on a flint rubble plinth. Timber frame south east of Badley Hall, Badley in need of repair. Historic England are currently reviewing Listed Building grade II*, SM, CA the condition prior to further discussion with the owner and Local Authority about options for the building.

Contact: Trudi Hughes 01223 582739

© Historic England



	SITE NAME:	Grand Stairs and Grotto, 50 metres west of Shrubland Hall, Barham	Staircase leading from The Balcony Garden to the Lower Panel Garden designed c1850 by Sir Charles Barry and modelled on the gardens at Villa D'Este, Tivoli, Italy. At the
	DESIGNATION:	Listed Building grade II*, RPG grade I	bottom of the fourth flight, they divide into two geometric flights under which a grotto has been formed. Known colloquially as "The 100 Steps". Vegetation is overtaking the
	CONDITION:	Poor	steps and the ornate detail and the Grotto is damaged. Condition is deteriorating. Historic England is actively
	OCCUPANCY:	N/A	working with the owner and the Local Authority and
	PRIORITY CATEGORY:	A (New entry)	discussions are ongoing.
	OWNER TYPE:	Private, multiple owners	
	LIST ENTRY NUMBER:	1279509	Contact: Lynette Fawkes 01223 582751

© Historic England

PRIORITY CATEGORIES

Immediate risk of further rapid deterioration or loss of fabric; no А

D

Е

- solution agreed. Immediate risk of further rapid В deterioration or loss of fabric; solution agreed but not yet implemented.
- С Slow decay; no solution agreed.

Slow decay; solution agreed but F not yet implemented.

Under repair or in fair to good repair, but no user identified; or under threat of vacancy with no obvious new user (applicable only to buildings capable of beneficial use)

Repair scheme in progress and (where applicable) end use or user identified; or functionally redundant buildings with new use agreed but not yet implemented.

NOTE Last year's priority category is shown in brackets (otherwise, New Entry is noted).

ABBREVIATIONS

- CA
- LB I PA
- Conservation Area Listed Building Local Planning Authority National Park NP
- RPG
- Registered Park and Garden Scheduled Monument SM
- ŬA

WHS

Unitary Authority World Heritage Site

and the second second	SITE NAME:	Shrubland Hall, including	Country House built in three phases; 1770 by James Paine,
	0.2.00.2	attached Screen Walling on east Side, and Terraces and Balustrading on south and west Sides, Barham	1830 by Gandy Deering and 1830 by Sir Charles Barry who added the Italianate elements of the design. Building is suffering from water ingress, internal and external damage to decorative plasterwork and stonework and rampant
and the second s	DESIGNATION:	Listed Building grade II*, RPG grade I	black mould as well as fungal growth. Ceilings have large areas of lathe and plaster damage. Decorative stonework on the balustrades have been severely eroded. The
7 ME	CONDITION:	Very bad	condition of the building and decorative elements is deteriorating. Historic England is actively working with the
4	OCCUPANCY:	Part occupied/part in use	owner and discussions are ongoing
© Historic England	PRIORITY CATEGORY:	A (New entry)	
	OWNER TYPE:	Private	
	LIST ENTRY NUMBER:	1033252	Contact: Lynette Fawkes 01223 582751
	SITE NAME:	Upper Gun Terrace, 10 metres west of Shrubland Hall, Barham	Part of the extensive gardens at Shrubland Hall designed by Sir Charles Barry. The terrace extends almost across the whole width of the west front of Shrubland Hall. Contains a
1810181	DESIGNATION:	Listed Building grade II*, RPG grade I	cannon captured in 1855. Gravel paths overrun with vegetation and decorative urns in a poor condition - some
	CONDITION:	Poor	missing. Roots of vegetation are wedded between the masonry to the southern end of the terrace. Condition is
	OCCUPANCY:	N/A	declining. Historic England is actively working with the
	PRIORITY CATEGORY:	A (New entry)	owner and the Local Authority and discussions are ongoing.
	OWNER TYPE:	Private, multiple owners	0 0
© Historic England	LIST ENTRY NUMBER:	1207906	Contact: Lynette Fawkes 01223 582751
	SITE NAME:	Poplar Farmhouse, Brome and Oakley	Two-storey farmhouse, timber framed and plastered with a thatched roof. Main range built cl 400 with late Cl 6 cross-
	DESIGNATION:	Listed Building grade II*	wing, forming T-shape plan. Rare single-ended Wealden form, and very rare combination of queen posts and king
	CONDITION:	Very bad	posts to roof. Part of roof structure, some walls and parts of the interior destroyed by accidental fire in April 2016.
THE T	OCCUPANCY:	Vacant/not in use	Consent for a programme of repair, with demolition of
E -	PRIORITY CATEGORY:	D (D)	some less historically significant and badly damaged parts o the building has been granted but this has not yet been
	OWNER TYPE:	Private	implemented.
© Historic England	LIST ENTRY NUMBER:	1284932	Contact: David Eve 01223 582721
	SITE NAME:	Grand Stairs and Grotto 50 metres west of Shrubland Hall, Coddenham	Staircase leading from the Balcony Garden to the Lower Panel garden designed in 1850 by Sir Charles Barry and modelled on the gardens at Villa D'Este, Tivoli, Italy. At the
	DESIGNATION:	Listed Building grade II*, RPG grade I	bottom of the fourth flight, they divide into two geometric flights under which a Grotto has been formed. Known colloquially as 'The 100 Steps'. Vegetation is overtaking the
	CONDITION:	Poor	steps and the ornate detail and the Grotto is damaged.
	OCCUPANCY:	N/A	Condition is deteriorating. Historic England is actively working with the owner and the Local Authority and
	PRIORITY CATEGORY:	C (New entry)	discussions are ongoing.

© Historic England Archive

SITE NAME:	Grand Stairs and Grotto 50 metres west of Shrubland Hall, Coddenham	
DESIGNATION:	Listed Building grade II*, RPG grade I	
CONDITION:	Poor	
OCCUPANCY:	N/A	
PRIORITY CATEGORY:	C (New entry)	
OWNER TYPE:	Commercial company	
LIST ENTRY NUMBER:	1033241	

Contact: Lynette Fawkes 01223 582751

PRIORITY CATEGORIES

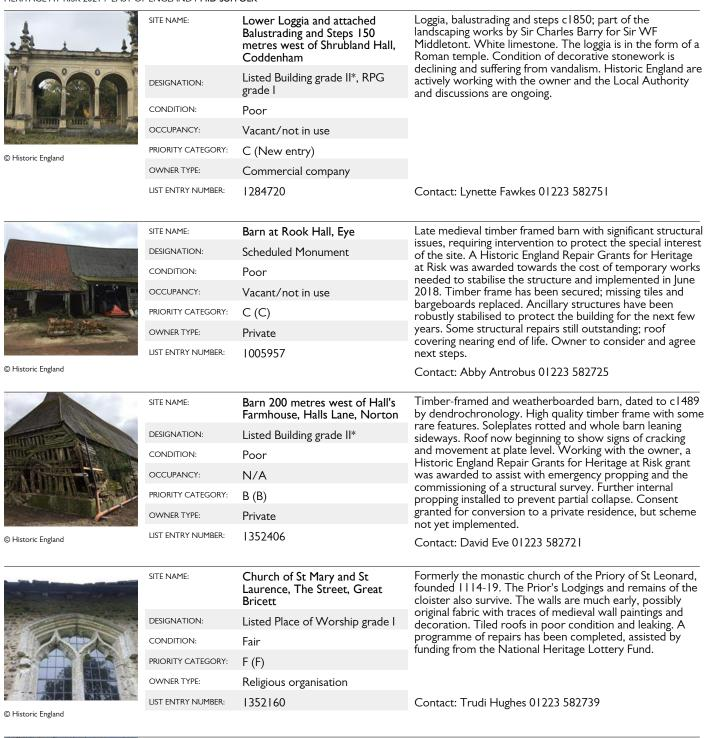
- Immediate risk of further rapid deterioration or loss of fabric; no А
- Immediate risk of further rapid deterioration or loss of fabric; solution agreed but not yet В
- implemented. C Slow decay; no solution agreed.

 D Slow decay; solution agreed but F not yet implemented.
 E Under repair or in fair to good repair, but no user identified; or under threat of vacancy with no obvious new user (applicable only to buildings capable of beneficial use) use).

Repair scheme in progress and (where applicable) end use or user identified; or functionally redundant buildings with new use agreed but not yet implemented.

NOTE Last year's priority category is shown in brackets (otherwise, New Entry is noted).

- CA Conservation Area LB Listed Building LPA Local Planning Authon NP National Park RPG Registered Park and 0 SM Scheduled Monumen UA Unitary Authority WHS World Heritage Site Conservation Area Listed Building Local Planning Authority National Park Registered Park and Garden Scheduled Monument



A A	SITE NAME:	Church of St Mary, The Street, Horham	Medieval parish church. Core of the nave probably dates from C12 and contains C12 doorways. The chancel was
A	DESIGNATION:	Listed Place of Worship grade II*	largely rebuilt 1879-8. Beneath all the belfry lights is square flushwork. The nave seating includes C15 benches with
	CONDITION:	Poor	poppyhead ends, enriched with buttressing and fleurons. The principal issue is damp, particularly on the external
	PRIORITY CATEGORY:	C (C)	walls of the nave.
P 4	OWNER TYPE:	Religious organisation	
en voa	LIST ENTRY NUMBER:	1032540	Contact: Trudi Hughes 01223 582739

© Historic England

PRIORITY CATEGORIES

- Immediate risk of further rapid deterioration or loss of fabric; no
- solution agreed. Immediate risk of further rapid deterioration or loss of fabric: solution agreed but not yet implemented.
- Slow decay; no solution agreed. С
- Slow decay; solution agreed but F not yet implemented.

D

Е

Under repair or in fair to good repair, but no user identified; or under threat of vacancy with no obvious new user (applicable only to buildings capable of beneficial use)

Repair scheme in progress and (where applicable) end use or user identified; or functionally redundant buildings with new use agreed but not yet implemented.

NOTE Last year's priority category is shown in brackets (otherwise. New Entry is noted).

- Conservation Area Listed Building
- LB I PA
- Local Planning Authority National Park NP
- Registered Park and Garden Scheduled Monument RPG
- SM
- ΪA Unitary Authority World Heritage Site WHS

	SITE NAME:	Church of St Mary, Hall Lane, Nettlestead	Church of C12 origins including nave walls and windows, one with distinctive Saxon-style carving. Similar reused
	DESIGNATION:	Listed Place of Worship grade I	fragments built into tower. Unrestored interior (except for chancel) with important medieval details including font,
	CONDITION:	Poor	piscina and pew bench ends with elaborate carvings. Progressive corrosion of roof fixings is resulting in loss and
	PRIORITY CATEGORY:	A (A)	slippage of roof tiles, recently on a large scale, posing risk
	OWNER TYPE:	Religious organisation	to the interior. Damp conditions reported, caused by cementitious render and ineffective drainage arrangements
	LIST ENTRY NUMBER:	1263028	A grant from the Taylor Review Pilot was received in 2019 for holding repairs.
Historic England			Contact: Trudi Hughes 01223 582739
Vienace.	SITE NAME:	Church of St Andrew, Church Road, Redlingfield	Parish church dating back to C14. Chancel rebuilt c1800. Formerly the church to Redlingfield Nunnery. The stump c
	DESIGNATION:	Listed Place of Worship grade II*	the tower is of red brick with diaper work in dark header bricks and above is a timber framed belfry probably CI6
	CONDITION:	Poor	date. Much medieval pointing externally. Some cementitious plaster internally, Harbouring damp. Excess
	PRIORITY CATEGORY:	C (C)	moisture in and under the walls has caused pew platforms
	OWNER TYPE:	Religious organisation	on the south side of the church to sink. A Minor Repair Grant from the Taylor Review Pilot was received in 2019
	LIST ENTRY NUMBER:	1032497	to help repair stonework, windows, holes in the masonry and flint stonewall, and rainwater goods.
Historic England			Contact: Trudi Hughes 01223 582739
A	SITE NAME:	Church of All Saints, Church Street, Stradbroke	Medieval parish church, considerably restored 1871-2 and 1879. Nave, chancel, north and south asles both with
	DESIGNATION:	Listed Place of Worship grade II*, CA	chancel chapels; west tower, north and south porches, north vestry. Flint rubble, mostly faced in knapped flint. Slated roof to nave and chancel; aisle and chapel roofs
11 Cala	CONDITION:	Very bad	leaded. Fine C15 tower in four stages with crenellated parapet. Urgent repairs required to chapel and aisle roofs,
ENT MANY	PRIORITY CATEGORY:	A (A)	parapets, walls (including plaster), floors, rainwater goods,
	OWNER TYPE:	Religious organisation	drains and two windows. A Minor Repair Grant from the Taylor Review Pilot was received in 2019 to help with the
	LIST ENTRY NUMBER:	1032854	repair of rainwater goods.
Historic England			Contact: Trudi Hughes 01223 582739
	SITE NAME:	Church of All Saints, Church Lane, Stuston	Church with Cl2 to Cl3 round flint tower with octagonal Cl4 belfry stage. Chancel and porch rebuilt in Cl5.
	DESIGNATION:	Listed Place of Worship grade II*	Restored and large north vestry added in 1860-2. Tower repaired and windows altered in 1877. Walls of random
	CONDITION:	Very bad	flint with limestone dressings; roofs of Staffordshire blue plain tiles. Structural movement and cracking to tower,
	PRIORITY CATEGORY:	F (F)	with masonry falls; tower is cordoned off. Poor rainwater
	OWNER TYPE:	Religious organisation	disposal arrangements have led to structural movement in the chancel. A National Lottery Heritage Fund Grants for
an marked	LIST ENTRY NUMBER:	1032794	Places of Worship grant was awarded in 2017 and repair work started mid- 2019.
Ruth & Peter Blackman			Contact: Trudi Hughes 01223 582739
the the	SITE NAME:	Church of St Margaret, Little Green, Thrandeston	Medieval parish church dating from C15 apart from the C13 chancel, which was re-fenestrated in C15. The church
			was fully restored c1870-80. Short gabled north porch has



		-
SITE NAME:	Church of St Margaret, Little Green, Thrandeston	Medieval parish church dating from C15 apart from the C13 chancel, which was re-fenestrated in C15. The church
DESIGNATION:	Listed Place of Worship grade I, CA	was fully restored c1870-80. Short gabled north porch has a C19 outer arch. There is damp throughout the interior of the church, which is particularly bad around the pews at
CONDITION:	Poor	low level. A Minor Repair Grant from the Taylor Review Pilot was received in 2019 to help with repairs to the roof
PRIORITY CATEGORY:	B (C)	and rainwater goods. In 2020 Historic England awarded a
OWNER TYPE:	Religious organisation	Covid-19 Emergency Heritage at Risk grant for small urgent repairs due to be commence in 2021.
LIST ENTRY NUMBER:	1032763	Contact: Domenico D'Alessandro 01223 582742

© Historic England

PRIORITY CATEGORIES

Immediate risk of further rapid deterioration or loss of fabric; no А

- B Immediate risk of further rapid deterioration or loss of fabric; solution agreed.
 C Slow decay; no solution agreed.

- D Slow decay; solution agreed but F not yet implemented.
 E Under repair or in fair to good repair, but no user identified; or under threat of vacancy with no obvious new user (applicable only to buildings capable of beneficial use) use).

Repair scheme in progress and (where applicable) end use or user identified; or functionally redundant buildings with new use agreed but not yet implemented.

NOTE Last year's priority category is shown in brackets (otherwise, New Entry is noted).

- CA Conservation Area LB Listed Building LPA Local Planning Authon NP National Park RPG Registered Park and 0 SM Scheduled Monumen UA Unitary Authority WHS World Heritage Site

 - Conservation Area Listed Building Local Planning Authority National Park Registered Park and Garden Scheduled Monument

HERITAGE AT RISK 2021 / EAST OF ENGLAND / MID SUFFOLK / EAST SUFFOLK

centre of the village. 19 by EL Blackburne
re appears to be novement at the east
s of the Chancel; out of glazing
s on the south side
ter goods. South aisle pair Grant from the
19 to help with

© Historic England

Contact: Domenico D'Alessandro 01223 582742

SITE NAME:	Baylham Roman site, Coddenham Scheduled Monument			
DESIGNATION:			LIST ENTRY NUMBER:	1006033
CONDITION:	Extensive significa	Extensive significant problems		Declining
PRINCIPAL VULNERABILITY:	Metal detecting -	unlicensed	NEW ENTRY?:	No
OWNER TYPE:	Private, multiple	owners	CONTACT:	David Kenny 01223 582760
Se Me	SITE NAME:	Shrubland Hall, Barham / Coddenham / Hemingstone	Extensive mid-C19 Italianate garden by Charles Barry so C17 park, for which Humphry Repton prepared a Red Book in 1789 and William Woods advised in 1808. The is in divided ownership following sale in 2009, with subsequent erection of internal boundary fences. Management of the Old Hall landscape is relatively stab but the built garden features and planting around the mansion have deteriorated significantly. Historic England	
	DESIGNATION:	Registered Park and Garden grade I, 22 LBs, part in CA		
X The	CONDITION:	Generally unsatisfactory with major localised problems		len features and planting around the
	VULNERABILITY:	High	working with the	owners and the Local Authority to
	TREND:	Declining		es to repair key features, improve the site, and safeguard its future.
© Historic England	NEW ENTRY?:	No	-	-
	OWNER TYPE:	Private, multiple owners		
	LIST ENTRY NUMBER:	1000155	Contact: Christo	pher Laine 07780 545 979

EAST SUFFOLK

	SITE NAME:	Whaley's, St James' Road, "All Saints and St. Nicholas	Former farmhouse, mid to late C16. Two storeys and attics. Timber framed and rendered, with thatched roof,
	DESIGNATION:	Listed Building grade II*	internal chimney stack and cross-entry. The thatched roof is in a very poor condition and partially covered by
	CONDITION:	Poor	tarpaulin. Several rafters and a purlin have failed. The external render is deteriorating and damp is becoming an
	OCCUPANCY:	Occupied/in use	issue. Highly decorative plaster ceilings and fireplaces could
A. States	PRIORITY CATEGORY:	A (A)	be at risk from damp and water ingress.
CROWN .	OWNER TYPE:	Private	
	LIST ENTRY NUMBER:	1032000	Contact: Lynette Fawkes 01223 582751

© Historic England

© Historic England



D

Е

internation of the second second

SITE NAME:	Martello Tower "Z", south east of Buckanay Farm, Alderton	M al
DESIGNATION:	Scheduled Monument and Listed Building grade II	ea M sc
CONDITION:	Poor	N ha
OCCUPANCY:	N/A	Fu
PRIORITY CATEGORY:	A (A)	ar
OWNER TYPE:	Private	
LIST ENTRY NUMBER:	1006014 and 1030773	С

1artello Tower Z forms part of a chain of Martello towers long the south and east coast of England dating from the arly C19. The tower has been unused since the Second Vorld War. Whilst generally robust and structurally ound, a 2014 condition survey undertaken as part of the National Lottery Heritage Fund 'Touching the Tide' Project as indicated the need for repairs to prevent water ingress. urther discussions with the owner are needed to consider ny urgent conservation works to the tower.

Contact: James Albone 01223 582781

PRIORITY CATEGORIES

- Immediate risk of further rapid deterioration or loss of fabric; no А
- solution agreed. Immediate risk of further rapid deterioration or loss of fabric; в solution agreed but not yet implemented.
- C Slow decay; no solution agreed.
- Slow decay; solution agreed but F not yet implemented.

Under repair or in fair to good repair, but no user identified; or under threat of vacancy with no obvious new user (applicable only to buildings capable of beneficial use).

Repair scheme in progress and (where applicable) end use or user identified; or functionally redundant buildings with new use agreed but not yet implemented.

NOTE Last year's priority category is shown in brackets (otherwise, New Entry is noted).

ABBREVIATIONS

- CA LB
- LPA
- Conservation Area Listed Building Local Planning Authority National Park NP RPG
 - Registered Park and Garden Scheduled Monument
- SM

UA Unitary Authority WHS World Heritage Site

HERITAGE AT RISK 2021 / EAST C	of England / East Su	IFFOLK	
	SITE NAME:	Bungay Castle, Bungay	Medieval castle built by Roger Bigod. Problems with the
	DESIGNATION:	Scheduled Monument and Listed Building grade I, CA	southern C13 tower to the gatehouse have been addressed and urgent repairs completed. Discussions ongoing over further repairs and conservation work to the
	CONDITION:	Fair	keep, northern gatehouse tower, and curtain and bailey walls. Conservation statement and condition survey
	OCCUPANCY:	N/A	currently being prepared to inform next steps.
	PRIORITY CATEGORY:	B (B)	
	OWNER TYPE:	Charity (heritage)	
© Historic England	LIST ENTRY NUMBER:	1006060 and 1034404	Contact: James Albone 01223 582781
	SITE NAME:	Martello tower on golf course adjoining Woodbridge Haven, Felixstowe	Martello Tower T on Felixstowe Golf Course forms part of a chain of Martello towers along the south and east coast of England dating from the early C19 as part of the
3 A	DESIGNATION:	Scheduled Monument, LB grade II	defences against possible Napoleonic invasion. Roof and walls in very poor condition with water penetration. Historic England in discussion with the owner over repairs
	CONDITION:	Poor	and interpretation.
	OCCUPANCY:	Part occupied/part in use	
The second second	PRIORITY CATEGORY:	D (D)	
© Historic England	OWNER TYPE:	Commercial company	
	LIST ENTRY NUMBER:	1006036	Contact: Trudi Hughes 01223 582739
	SITE NAME:	Friston Post Mill, Mill Road, Friston	One of the tallest post mills in the country. Built 1812 and operational until 1956. Restored in 1976; temporary
Jane Th	DESIGNATION:	Listed Building grade II*	supports added 2004; post out of alignment, trestle fractured and now in need of comprehensive and
	CONDITION:	Very bad	permanent repair. Historic England awaiting condition
	OCCUPANCY:	N/A	survey and reports believed to have been commissioned l the owner in order to progress a discussion on repairs.
	PRIORITY CATEGORY:	A (A)	The associated Mill House is also in a very poor condition the roof is only partially intact and has been temporarily
	OWNER TYPE:	Private	repaired, but allows water penetration. Discussions to be
) Historic England	LIST ENTRY NUMBER:	1215741	resumed with the Local Planning Authority. Contact: Trudi Hughes 01223 582739
	SITE NAME:	Glevering Hall Orangery, Easton Road, Hacheston	Orangery built in classical style c1835. Architect Decimus Burton. Glass missing, especially from the dome, and
	DESIGNATION:	Listed Building grade II*	rusting iron cramps are forcing apart the stonework. Discussions regarding repair works ongoing.
TTT THE REAL	CONDITION:	Very bad	
	OCCUPANCY:	N/A	
	PRIORITY CATEGORY:	A (A)	
	OWNER TYPE:	Private	
) Historic England	LIST ENTRY NUMBER:	1377281	Contact: Lynette Fawkes 01223 582751
	SITE NAME:	The Long Shop, Main Street, Leiston	The Long Shop, built in 1853 for the manufacture of portable steam engines, is now a museum. Red brick with
EUM C C	DESIGNATION:	Listed Building grade II*, CA	yellow brick dressings; pan tiled roof with three louvered ventilators at ridge level. Two storeys, nine bays long and
	CONDITION:	Poor	three bays wide. Pan tiled roof is in need of re-covering; 1970s glazed roof lights leak and require replacing;
			i vi os siazed i ooi ligitus leak alid requile replacitig,

ed roof lights leak and require repla rainwater disposal arrangements requires overhaul and repair. A National Lottery Heritage Fund grant has been awarded. Historic England Repair Grants for Heritage at Risk grant offered in 2018 as part of funding package. Still seeking funding for delivery stage.

Contact: Trudi Hughes 01223 582739

PRIORITY CATEGORIES

© Historic England

- Immediate risk of further rapid deterioration or loss of fabric; no А
- Immediate risk of further rapid deterioration or loss of fabric; solution agreed but not yet В implemented.
- C Slow decay; no solution agreed.
- D Slow decay; solution agreed but F not yet implemented.

Occupied/in use

Charity (heritage)

C (C)

1287610

OCCUPANCY:

OWNER TYPE:

Е

PRIORITY CATEGORY:

LIST ENTRY NUMBER:

Under repair or in fair to good repair, but no user identified; or under threat of vacancy with no obvious new user (applicable only to buildings capable of beneficial use).

Repair scheme in progress and (where applicable) end use or user identified; or functionally redundant buildings with new use agreed but not yet implemented.

NOTE Last year's priority category is shown in brackets (otherwise, New Entry is noted).

- CA
- LB LPA
- Conservation Area Listed Building Local Planning Authority National Park
- NP RPG Registered Park and Garden Scheduled Monument
- SM
- UA Unitary Authority WHS World Heritage Site

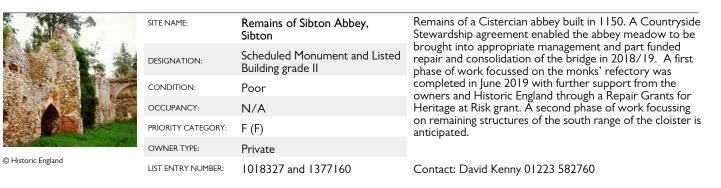


See -	SITE NAME:	Mettingham Castle, Mettingham	Substantial remains of a medieval castle and college of
1	DESIGNATION:	Scheduled Monument, LB grade II	canons. The site is in various ownerships. Repairs completed with grants from Historic England in 2009 to the keep and part of curtain wall, and in 2018 to a freestanding
	CONDITION:	Poor	structure within the walls. However, further repairs to the gatehouse and the rest of the curtain wall are still urgently
	OCCUPANCY:	N/A	needed.
	PRIORITY CATEGORY:	B (B)	
	OWNER TYPE:	Private	
	LIST ENTRY NUMBER:	1006055	Contact: Will Fletcher 01223 582710

© Historic England

	SITE NAME:	Moat Farmhouse, Shadingfield, Shadingfield	C16 farmhouse with C19 alterations and brick wing to rear. Good quality timber frame, finely moulded beams and
	DESIGNATION:	Listed Building grade II*, SM	internal joists. Scheduled moated site. Under tarpaulin a scaffolded.
	CONDITION:	Poor	
	OCCUPANCY:	Part occupied/part in use	
1	PRIORITY CATEGORY:	C (C)	
	OWNER TYPE:	Private	
	LIST ENTRY NUMBER:	1032132	Contact: Lynette Fawkes 01223 582751

© Waveney District Council



	SITE NAME:	Church of St Andrew, The Street, Alderton	Parish church with ruinous west tower. Chancel rebuilt in 1862 and the nave restored in 1864. The condition of the
	DESIGNATION:	Listed Place of Worship grade II	drainage and guttering is unclear; however, there is significant evidence of damp within the church interior. The
	CONDITION:	Poor	ruinous tower is blocked off from the nave and is overgrown by trees and shrubs. Slow decay continues; no
	PRIORITY CATEGORY:	C (C)	solution yet agreed for either the church or the ruinous
	OWNER TYPE:	Religious organisation	tower. Ivy growth partially killed off; some work appears to have been completed. Review required.
	LIST ENTRY NUMBER:	1377186	Contact: Trudi Hughes 01223 582739

© Historic England

1

-		SITE NAME:	Church of St John the Baptist, Low Street, Badingham	Parish church, medieval and later. It contains a very fine late C15 carved octagonal font, the faces of the bowl depicting
1		DESIGNATION:	Listed Place of Worship grade I	the Seven Sacraments and the Baptism of Christ. Nave hammerbean roof is in very poor condition. The
1	1 Stat	CONDITION:	Very bad	congregation are seeking grant funding for the repairs.
	Lest the state	PRIORITY CATEGORY:	A (New entry)	
		OWNER TYPE:	Religious organisation	
	Long Contraction	LIST ENTRY NUMBER:	1030808	Contact: Domenico D'Alessandro 01223 582742

© Birdsall, Swash & Blackman Ltd

PRIORITY CATEGORIES

Immediate risk of further rapid deterioration or loss of fabric; no А

- solution agreed. Immediate risk of further rapid deterioration or loss of fabric; в solution agreed but not yet implemented.
- C Slow decay; no solution agreed.
- Slow decay; solution agreed but F not yet implemented.

D

Е

Under repair or in fair to good repair, but no user identified; or under threat of vacancy with no obvious new user (applicable only to buildings capable of beneficial use).

Repair scheme in progress and (where applicable) end use or user identified; or functionally redundant buildings with new use agreed but not yet implemented.

NOTE Last year's priority category is shown in brackets (otherwise, New Entry is noted).

ABBREVIATIONS

- CA
- LB LPA
- Conservation Area Listed Building Local Planning Authority National Park NP RPG
- Registered Park and Garden Scheduled Monument
- SM

UA WHS Unitary Authority World Heritage Site

SITE NAME:

DESIGNATION:

CONDITION:

OWNER TYPE:

PRIORITY CATEGORY:

LIST ENTRY NUMBER:

	SITE NAME:	Church of St Margaret, Stoven, Brampton with Stoven	Parish church. C12 doorways. The lower portion of the tower is possibly medieval; remainder entirely rebuilt 1849-
	DESIGNATION:	Listed Place of Worship grade II*	50 in neo-Norman style. The tower is of flint rubble, the bell-chamber stage faced with knapped flint; the nave and
	CONDITION:	Poor	chancel are plastered; stone dressings. Slated roofs with courses of fish-scale slates. Poor construction in C19 has
	PRIORITY CATEGORY:	A (A)	resulted in serious structural failures in masonry,
	OWNER TYPE:	Religious organisation	particularly the south nave wall, and water penetration. Roof poor; interior fair; rainwater goods satisfactory.
	LIST ENTRY NUMBER:	1032100	Contact: Trudi Hughes 01223 582739

© Historic England

	SITE NAME:	Church of St Andrew, St Andrews Road, Felixstowe	Church built c1929-31 and is an interpretation of a late C15 East Anglian church constructed using concrete. The
	DESIGNATION:	Listed Place of Worship grade II*	concrete is in a poor condition and the congregation is exploring options for repair.
THE REAL	CONDITION:	Poor	
	PRIORITY CATEGORY:	A (A)	
11 2	OWNER TYPE:	Religious organisation	
E	LIST ENTRY NUMBER:	377388	Contact: Lynette Fawkes 01223 582751

© Historic England

A	SITE NAME:	Church of St Andrew, Church Road, Mutford	St Andrew's Mutford consists of a nave, rebuilt in the Late Medieval period but still evidently incorporating some
	DESIGNATION:	Listed Place of Worship grade I	Norman fabric in the lower portion of the wall. C14 chancel and south aisle, the 1891 south porch, the possibly
	CONDITION:	Poor	CI4 galilee porch and the Saxo-Norman round tower, altered in the CI3 and then CI4y, when the octagonal bell
	PRIORITY CATEGORY:	C (C)	stage was added - the tallest round tower in Suffolk. It is
	OWNER TYPE:	Religious organisation	also thought to be a unique combination of a round tower and a galilee porch. Tower masonry in urgent need of
	LIST ENTRY NUMBER:	1032081	consolidation; roof to Galilee porch leaking; drainage issues.
© Historic England			Contact [.] Trudi Hughes 01223 582739

Contact: Trudi Hughes 01223 582739

Church of St Mary, Hall Road, Parham	Parish church. Nave and tower probably late C14 for William de Ufford, second Earl of Suffolk; restored 1886-8.
Listed Place of Worship grade I	Comprises nave, chancel, west tower and north porch (now the vestry). Random flint rubble construction with
Poor	the chancel plastered; stone dressings. Square tower with flat stone parapet and four-stage buttresses. The church
C (C)	has been the subject of heritage crime. Nave roof
Religious organisation	temporarily covered with felt; Parish raising funds for permanent covering.
1030531	Contact: Trudi Hughes 01223 582739

© Historic England

X	SITE NAME:	Church of St Peter, Yoxford Road, Sibton	Medieval, restored 1872. Nave, Chancel, North Aisle, West Tower, South Porch, North Vestry. Random flint and
	DESIGNATION:	Listed Place of Worship grade I	stone rubble, knapped flint to lower part of Chancel; stone dressings; plain tiled roofs. Very good C15 seven-bay
	CONDITION:	Poor	hammerbeam roof to Nave which has a significant death watch beetle infestation and movement of joints. Urgent
	PRIORITY CATEGORY:	C (New entry)	investigation required. Minor Repair Grant from the Taylor
	OWNER TYPE:	Religious organisation	Review Pilot was received in 2019 to help with the repair and replacement of rainwater goods.
	LIST ENTRY NUMBER:	1283976	Contact: Trudi Hughes 01223 582739

© Nicholas Warns Architects

PRIORITY CATEGORIES

- Immediate risk of further rapid deterioration or loss of fabric; no А
- Immediate risk of further rapid deterioration or loss of fabric; solution agreed but not yet В implemented.
- C Slow decay; no solution agreed.

D

Е

Slow decay: solution agreed but F not yet implemented. Under repair or in fair to good repair, but no user identified; or under threat of vacancy with no obvious new user (applicable only to buildings capable of beneficial use) use).

Repair scheme in progress and (where applicable) end use or user identified; or functionally redundant buildings with new use agreed but not yet implemented.

NOTE Last year's priority category is shown in brackets (otherwise, New Entry is noted).

- CA LB LPA NP RPG SM
- Conservation Area Listed Building Local Planning Authority National Park
- Registered Park and Garden Scheduled Monument
- UA Unitary Authority WHS World Heritage Site

	SITE NAME:	Church of the Sacred Heart and attached presbytery, Wymering Road, Southwold	Church and presbytery 1912-16 by Catholic architect Fr. Benedict Williamson. Largely Romanesque style. Oriented north-south with nave and sacristy, with tower above.
	DESIGNATION:	Listed Place of Worship grade II, CA	There has been significant corrosion of the steel beams in the tower roof and elsewhere. The tower parapet has 'lifted' as a result of corroding internal steel. The tower
Time it and	CONDITION:	Very bad	roof slab and turret stair are potentially unsafe. Historic England Taylor Review Pilot funded work completed late
	PRIORITY CATEGORY:	F (F)	2020: capital works to tower assisted by National Heritage
	OWNER TYPE:	Religious organisation	Lottery Fund completed. Urgent work required to adjacent areas of roof and structure.
© Nicholas Warns Architects	LIST ENTRY NUMBER:	38445	Contact: Trudi Hughes 01223 582739

SITE NAME:	True manded sites a disining All Science! Church "All	Calmen and Ce. NII-I		
	Two moated sites adjoining All Saints' Church, "All Saints and St. Nicholas			
DESIGNATION:	Scheduled Monument, 2 LBs	LIST ENTRY NUMBER:	1017633	
CONDITION:	Generally unsatisfactory with major localised problems	TREND:	Declining	
PRINCIPAL VULNERABILITY:	Arable ploughing	NEW ENTRY ?:	No	
OWNER TYPE:	Mixed, multiple owners	CONTACT:	David Kenny 01223 582760	
SITE NAME:	Settlement site east of the Cedars, Alderton			
DESIGNATION:	Scheduled Monument	LIST ENTRY NUMBER:	1005977	
CONDITION:	Extensive significant problems	TREND:	Declining	
PRINCIPAL VULNERABILITY:	Arable ploughing	NEW ENTRY?:	No	
OWNER TYPE:	Commercial company	CONTACT:	David Kenny 01223 582760	
SITE NAME:	Martello tower at Rose Cottage, Bawdsey			
DESIGNATION:	Scheduled Monument, LB grade II	LIST ENTRY NUMBER:	1002969	
CONDITION:	Generally satisfactory but with significant localised problems	TREND:	Declining	
PRINCIPAL VULNERABILITY:	Coastal erosion	NEW ENTRY?:	No	
OWNER TYPE:	Private	CONTACT:	James Albone 01223 582781	
SITE NAME:	Rectilinear enclosures 1km south west of Boyton H	Hall Farm, Boyton /	Hollesley	
DESIGNATION:	Scheduled Monument	LIST ENTRY NUMBER:	1006005	
CONDITION:	Extensive significant problems	TREND:	Declining	
PRINCIPAL VULNERABILITY:	Arable ploughing	NEW ENTRY?:	No	
OWNER TYPE:	Commercial company	CONTACT:	David Kenny 01223 582760	
SITE NAME:	Settlement sites 330yds (300m) north west of Wal	nut Tree Farm, Ho	llesley	
DESIGNATION:	Scheduled Monument	LIST ENTRY NUMBER:	1006002	
CONDITION:	Extensive significant problems	TREND:	Declining	
PRINCIPAL VULNERABILITY:	Arable ploughing	NEW ENTRY?:	No	
OWNER TYPE:	Commercial company	CONTACT:	David Kenny 01223 582760	
site name:	Henge and associated barrow cemetery south of H	Iome Whin Farm, S	Shottisham / Sutton	
DESIGNATION:	Scheduled Monument	LIST ENTRY NUMBER:	1017632	
CONDITION:	Extensive significant problems	TREND:	Declining	
PRINCIPAL VULNERABILITY:	Arable ploughing	NEW ENTRY?:	No	
OWNER TYPE:	Commercial company	CONTACT:	David Kenny 01223 582760	

PRIORITY CATEGORIES

А

- B Immediate risk of further rapid deterioration or loss of fabric; solution agreed.
 C Slow decay; no solution agreed.

 Immediate risk of further rapid deterioration or loss of fabric; no solution agreed.
 D
 Slow decay; solution agreed but not yet implemented.
 F

 Immediate risk of further rapid deterioration or loss of fabric; solution agreed but not yet implemented.
 D
 Slow decay; solution agreed but not yet implemented.
 F

 Slow decay; solution agreed but deterioration or loss of fabric; solution agreed but not yet implemented.
 D
 Slow decay; solution agreed but under repair or in fair to good repair, but no user identified; or obvious new user (applicable only to buildings capable of beneficial user)

use).

Repair scheme in progress and (where applicable) end use or user identified; or functionally redundant buildings with new use agreed but not yet implemented.

NOTE Last year's priority category is shown in brackets (otherwise, New Entry is noted).

- CA Conservation Area LB Listed Building LPA Local Planning Authon NP National Park RPG Registered Park and 0 SM Scheduled Monumen UA Unitary Authority WHS World Heritage Site
 - Conservation Area Listed Building Local Planning Authority National Park Registered Park and Garden Scheduled Monument

HERITAGE AT RISK 2021 / EAST OF ENGLAND / EAST SUFFOLK / THURROCK (UA)

LIST ENTRY NUMBER:

SITE NAME:

DESIGNATION:

CONDITION:

OCCUPANCY:

OWNER TYPE:

PRIORITY CATEGORY:

LIST ENTRY NUMBER:

1001465

SITE NAME:	Bowl barrow on Waldringfield Heath, 150m south of Heath Farm, Waldringfield			
DESIGNATION:	Scheduled Monument		LIST ENTRY NUMBER:	1008506
CONDITION:	Extensive significa	int problems	TREND:	Declining
PRINCIPAL VULNERABILITY:	Arable ploughing		NEW ENTRY?:	No
OWNER TYPE:	Private		CONTACT:	David Kenny 01223 582760
	SITE NAME:	Bawdsey Manor, Bawdsey	Elaborate gardens laid out between 1885 and 1909 for S Cuthbert and Lady Quilter on advice from Alfred Parsor The site contains numerous garden features built by Jam Pulham and Son in the 1890s, including an extensive artificial cliff garden complete with seats and alcoves. The Pulhamite features require conservation, and both gardee and park are in need of strategic management. Coastal erosion remains a major concern, with planned works to repair sea defences. Restoration of some features will continue to come forward alongside redevelopment of t	
and the	DESIGNATION:	Registered Park and Garden grade II, 9 LBs		
	CONDITION:	Generally satisfactory but with significant localised problems		
	VULNERABILITY:	High		
CHAR ALCON	TREND:	Stable		
	NEW ENTRY ?:	No		or education centre.
© Historic England	OWNER TYPE:	Mixed, multiple owners		

Contact: Christopher Laine 07780 545 979

SITE NAME:	Lowestoft North		
DESIGNATION:	Conservation Area, 53 LBs, RPG grade II	NEW ENTRY?:	No
CONDITION:	Very bad	TREND:	Deteriorating significantly
VULNERABILITY:	Medium	CONTACT:	Robert Scrimgeour (LPA) 01394 444616

THURROCK (UA)

(-)			
	SITE NAME:	State Cinema, George Street, Grays	The State Cinema is one of the best preserved of the 'super cinemas' of the late 1930s.constructed in 1938 by
	DESIGNATION:	Listed Building grade II*	FGM Chancellor for Frederick's Electric Theatres. The building has suffered from heritage crime and the roof,
I TOTAL	CONDITION:	Very bad	rainwater goods and interior are in poor condition. The reuse of the vast cinema poses complex problems. Planning
	OCCUPANCY:	Vacant/not in use	approvals were granted in 2018 for conversion to public
	PRIORITY CATEGORY:	F (F)	house. Works commenced in 2019, then stalled in 2020. The conversion work is expected to be completed by the
	OWNER TYPE:	Commercial company	end of 2021.
) Historic England	LIST ENTRY NUMBER:	543	Contact: Sheila Stones 01223 582716

Coalhouse Fort, Tilbury

Part occupied/part in use

Scheduled Monument

Very bad

1013943

Local authority

F (F)

See.	Alexan	Set 2	 2
10.1.0	and to ze of a	のよう	-

Ruined C19 armoured casemate fort on site of earlier battery; refortified for both World Wars. Severe water ingress to casemates; barrack blocks in severe disrepair. The generator house has now been repaired and converted to a café. Repairs of the gatehouse barrack block completed in 2011 with Historic England Repair Grants for Heritage at Risk. Subsequent site surveys, in part funded by Historic England, were completed in early 2017, with major repairs to make the site watertight continuing in 2020 with further Historic England grant assistance.

Contact: Jess Tipper 01223 582769

© Historic England

122 ©۲

SITE NAME:	Crop mark complex, Orsett		
DESIGNATION:	Scheduled Monument	LIST ENTRY NUMBER:	1002134
CONDITION:	Generally unsatisfactory with major localised problems	TREND:	Declining
PRINCIPAL VULNERABILITY:	Arable ploughing	NEW ENTRY?:	No
OWNER TYPE:	Mixed, multiple owners	CONTACT:	David Kenny 01223 582760

PRIORITY CATEGORIES

- Immediate risk of further rapid deterioration or loss of fabric; no А
- solution agreed. Immediate risk of further rapid deterioration or loss of fabric; в solution agreed but not yet implemented.
- C Slow decay; no solution agreed.
- Slow decay; solution agreed but F not yet implemented. D Under repair or in fair to good repair, but no user identified; or under threat of vacancy with no Е obvious new user (applicable only to buildings capable of beneficial

use).

Repair scheme in progress and (where applicable) end use or user identified; or functionally redundant buildings with new use agreed but not yet implemented.

NOTE Last year's priority category is shown in brackets (otherwise, New Entry is noted).

ABBREVIATIONS

CA LB

- LPA
- Conservation Area Listed Building Local Planning Authority National Park
- NP RPG
- Registered Park and Garden Scheduled Monument SM

UA Unitary Authority WHS World Heritage Site

HERITAGE AT RISK 2021 / EAST OF ENGLAND / THURROCK (UA)

© Historic England	SITE NAME:	Belhus Park	C18 landscape park laid out for Lord Dacre by Lancelot
	DESIGNATION:	Registered Park and Garden grade II, 2 LBs	'Capability' Brown between 1753 and 1763, incorporating C17 and early C18 elements with later additions by Richard Woods in 1770. The house was demolished in
	CONDITION:	Generally unsatisfactory with major localised problems	1957 and the M25 motorway cuts through the eastern park. Surviving features including Brown's shrubbery and Woods' Long Pond are in very poor condition. Divided
	VULNERABILITY:	High	amongst multiple public and private owners, the site
	TREND:	Declining	supports a golf course and other formal and informal recreational uses. The whole landscape requires a shared
	NEW ENTRY ?:	No	vision and strategy for restoration and improved
	OWNER TYPE:	Mixed, multiple owners	management.
	LIST ENTRY NUMBER:	1000738	Contact: Christopher Laine 07780 545 979

SITE NAME:	East Tilbury		
DESIGNATION:	Conservation Area, 11 LBs	NEW ENTRY?:	No
CONDITION:	Very bad	TREND:	Deteriorating
VULNERABILITY:	Medium	CONTACT:	Planning Dept (LPA) 01375 652275

PRIORITY CATEGORIES

Immediate risk of further rapid deterioration or loss of fabric; no А

- Immediate risk of further rapid deterioration or loss of fabric; solution agreed but not yet В
- implemented. C Slow decay; no solution agreed.

 D Slow decay; solution agreed but F not yet implemented.
 E Under repair or in fair to good repair, but no user identified; or under threat of vacancy with no obvious new user (applicable only to buildings capable of beneficial use) use).

Repair scheme in progress and (where applicable) end use or user identified; or functionally redundant buildings with new use agreed but not yet implemented.

NOTE Last year's priority category is shown in brackets (otherwise, New Entry is noted).

- CA Conservation Area LB Listed Building LPA Local Planning Authon NP National Park RPG Registered Park and 0 SM Scheduled Monumen UA Unitary Authority WHS World Heritage Site
 - Conservation Area Listed Building Local Planning Authority National Park Registered Park and Garden Scheduled Monument

This document is one in a series of regional registers produced as part of Historic England's national Heritage at Risk programme. The registers for other regions and previous Heritage at Risk publications can be found at historicengland.org.uk/advice/heritage-at-risk/ registers-and-publications/ More information about Historic England's Heritage at Risk programme can be found at historicengland.org.uk/advice/heritage-at-risk/

Heritage at Risk Published November 2021 4th Floor, Cannon Bridge House 25 Dowgate Hill London EC4R 2YA © Copyright Historic England 2021 Product code: HE0060



East of England Register 2021