Heritage at **Risk**



Yorkshire Register 2018

Contents

The Register	
Content and criteria	
Criteria for inclusion on the Register	V
Reducing the risks	VII
Key statistics	XI
Publications and guidance	XII
Key to the entries	XIV
Entries on the Register by local planning authority	XVI
Cumbria	I
Yorkshire Dales (NP)	I
East Riding of Yorkshire (UA)	2
Kingston upon Hull, City of (UA)	19
Lancashire	19
Yorkshire Dales (NP)	19
North Yorkshire	20
Craven	20
Hambleton	20
Harrogate	24
North York Moors (NP) Richmondshire	28 34
Ryedale	37
Scarborough	51
Selby	54
Yorkshire Dales (NP)	58
South Yorkshire	60
Barnsley	60
Doncaster	62
Peak District (NP)	66
Rotherham	67
Sheffield	69 72
West Yorkshire	73
Bradford Calderdale	73 78
Kirklees	78 82
Leeds	87
Wakefield	93
York (UA)	95

Ш

THE REGISTER Content and criteria

LISTING Definition

All the historic environment matters but there are some elements which warrant extra protection through the planning system. These are included in the <u>National</u> <u>Heritage List for England (NHLE)</u>, an online searchable database of listed assets. Since 1882, when the first Act protecting ancient monuments and archaeological remains was passed, government has been developing the system of statutory protection of heritage assets. Listing, which is applied to buildings, emerged from the post-Blitz 1940s Planning Acts. There are now over 400,000 assets on the NHLE including listed buildings, scheduled monuments, registered parks and gardens, registered battlefields and protected wreck sites.

Historic England, as the government's expert adviser, is responsible for making recommendations – but it is still the Secretary of State at the Department for Digital, Culture, Media and Sport who makes the decisions on whether an asset is listed. Understanding and appreciation develop constantly, which makes keeping the listing database up-to-date a never-ending challenge.

While still responding to threat-driven cases, our approach is now more strategic, based around thematic and area-based projects. Recent developments have seen a greater striving for openness and transparency in the process of listing a site, and better communication of what makes something special.

In June 2016 Historic England launched <u>Enriching the</u> <u>List</u>, a crowdsourcing initiative opening up the entries on the National Heritage List to contributions by users. Anyone can register as a volunteer and submit extra information about assets on the List or submit photographs to illustrate them. This additional content will then be available for anyone to view with (but separate from) the official List Entry.

Alongside the nationally listed assets found on the National Heritage List for England are locally listed assets. Best known are conservation areas, but local authorities can also create lists of locally valued assets. Most archaeological sites of significance are not scheduled, but rely on local identification and management for their protection.

LISTED BUILDINGS

Listing is the most commonly encountered type of statutory protection of heritage assets. A listed building (or structure) is one that has been granted protection as being of special architectural or historic interest. The older and rarer a building is, the more likely it is to be listed. Buildings less than 30 years old are listed only if they are of very high quality and under threat. Listing is mandatory: if special interest is believed to be present, then the Department for Digital, Culture, Media and Sport has a duty to add the building to the List.

Listed buildings are graded I, II* and II. Grade I buildings are of outstanding interest, and II* are particularly important buildings of more than special interest; together they amount to 8.3% of all listed buildings. The remaining 91.7% are of special interest and are listed grade II. There are over 378,000 entries on the NHLE of buildings of special architectural or historic interest. Entries on the statutory list sometimes group together a number of separate buildings: a terrace will be counted as one entry, rather than as separate units. Entries on this Register reflect how buildings are grouped and recorded on the statutory List.

Structures can occasionally have dual List entries (be both listed as buildings and scheduled as monuments). In such cases, scheduling controls take precedence.

SCHEDULED MONUMENTS

Scheduled monuments include single archaeological sites and complex archaeological landscapes. Nearly 20,000 examples have been listed because of their national importance. Scheduled monuments are not graded. They cover human activity from the Paleolithic era, such as cave sites, to 20th century military and industrial remains. For the millennia before written history, archaeology is the only testament to innumerable generations of people of whom there is no other record. The later 20th century saw unprecedented changes to the landscape. As a result, some types of historic sites that once were commonplace began to become rare. Those that survive often represent just small islands of what once characterised broad sweeps of our towns and countryside.

Although protected by law, scheduled monuments are still at risk from a wide range of processes and intense pressures outside of the planning system. These include damage from cultivation, forestry and, often most seriously of all, wholly natural processes such as scrub growth, animal burrowing and coastal erosion. Scheduling is discretionary, and many archaeological sites of potential importance are not scheduled. Instead, they are managed through the planning system and other regimes.

REGISTERED PARKS AND GARDENS

There are over 1,600 landscapes on the current Historic England Register of Historic Parks and Gardens of Special Historic Interest. These registered landscapes are graded I, II* or II, and include private gardens, public parks and cemeteries, rural parkland and other green spaces. They are valued for their design and cultural importance, and are distinct from natural heritage designations.

Inclusion on the Historic England Register of Historic Parks and Gardens brings no statutory controls, but there is a clear presumption in favour of upholding their significance in government planning guidance, so they do gain protection. Local authorities are required to consult Historic England on applications affecting sites registered as grade I or II*, and the Gardens Trust on sites of all grades. The setting of other listed heritage assets can also protect registered landscapes.

REGISTERED BATTLEFIELDS

Historic England's Register of Historic Battlefields was set up in 1995, and is our youngest category of listing. Its aim is to protect and promote those sites where history was made through military engagement which can be securely identified on the ground. They range from the Battle of Maldon (991) to Sedgemoor (1685): almost half date from the period of the civil wars in the mid-17th century. These special places, where often thousands were killed, deserve our recognition and respect. Recently, additions have been made to the Register of Historic Battlefields for the first time since its creation. There are now nearly 50 registered battlefields.

Protection is needed to prevent encroachment through inappropriate development, or insensitive and damaging metal detecting, which can permanently alter the archaeological record. As with registered parks and gardens, there is a clear presumption in favour of protecting registered battlefields in government planning policy.

PROTECTED WRECK SITES

There are over 50 protected wreck sites in England, which represent a tiny proportion of the 33,000 or so pre-1945 wrecks and recorded casualties that are known to lie in the territorial waters. Wreck sites can be of importance for different reasons: the distinctive design or construction of a ship, the story it can tell about its past, its association with notable people or events and its cargo. The Protection of Wrecks Act 1973 empowers the appropriate Secretary of State to list a restricted area around a vessel to protect it or its contents from unauthorised interference, and Historic England administers the attendant licensing scheme for divers seeking access.

CONSERVATION AREAS

Conservation areas are listed by local authorities and are areas of particular architectural or historic interest, the character or appearance of which it is desirable to preserve or enhance. For over 50 years, ever since the 1967 Civic Amenities Act, conservation areas have proved a highly effective mechanism for managing change on an area-wide basis.

There are currently nearly 10,000 conservation areas in England including town and city centres, suburbs, industrial areas, rural landscapes, cemeteries and residential areas. They form the historic backcloth to national and local life and are a crucial component of local identity.

Criteria for inclusion on the Register

RISK ASSESSMENTS

Heritage assets included on the Register are risk assessed according to the nature of the site rather than the type of listing. Building or structure assessments are used for secular listed buildings and structural scheduled monuments, typically masonry remains. Archaeology assessments are used for scheduled earthworks and below-ground remains. Thus a scheduled monument may appear on the Register in either or both the building and structure and the archaeology sections, depending upon what puts it at risk. Listed buildings that are in use as places of worship are assessed using the places of worship assessment. Registered parks and gardens, conservation areas, battlefields and protected wreck sites have their own assessments because they each have their own particular characteristics and factors that may put them at risk.

BUILDINGS AND STRUCTURES

To be considered for inclusion on the Register, buildings or structures must be:

- listed on the National Heritage List for England;
- a grade I or II* listed building;
- a grade II listed building in London;
- a structural scheduled monument with upstanding remains;
- in secular (non-worship) use.

Buildings or structures are assessed on the basis of condition and, where applicable, occupancy (or use) reflecting the fact that a building which is occupied is generally less vulnerable than one that is not.

Occupancy (or use) is assessed as 'vacant', 'part occupied', 'occupied', 'not applicable', or occasionally, 'unknown'. Many structures fall into the 'not applicable' category, for example: ruins, walls, gates, headstones or boundary stones.

Condition is assessed as 'very bad', 'poor', 'fair' or 'good'. The condition of buildings or structures on the Register is typically very bad or poor, but can be fair or, very occasionally, good. This reflects the fact that some buildings or structures are vulnerable because they are empty, underused or face redundancy without a new use to secure their future. Assessing vulnerability in the case of buildings in fair condition necessarily involves judgement and discretion. A few buildings remain on the Register in good condition, having been repaired or mothballed, but still awaiting a new use or occupancy.

Buildings or structures are removed from the Register when they are fully repaired/consolidated, and their future secured either through occupation and use, or through the adoption of appropriate management.

PLACES OF WORSHIP

To be considered for inclusion on the Register, places of worship must be listed grade I, grade II* or grade II on the National Heritage List for England, and be used as a public place of worship at least six times a year.

Places of worship are assessed on the basis of condition only. If a place of worship is in very bad or poor condition, it is added to the Register. This includes places of worship which are generally in fair or good condition but have major problems with one key element, like the tower.

Historic England has visited and assessed listed places of worship considered to be in poor or very bad condition according to local assessments. Those that are identified as at risk are included on the Register.

Once on the Register, places of worship can move through the condition categories (e.g. from very bad to poor, to fair, even good) as repairs are implemented and the condition improves, until they are fully repaired and can be removed from the Register. This means that there are some places of worship in good condition on the Register but with outstanding issues still to be resolved at the time when they were assessed.

ARCHAEOLOGY

To be considered for inclusion on the Register, archaeological sites must be listed as scheduled monuments and included on the National Heritage List for England.

Archaeology assessments cover scheduled earthworks and buried archaeology. The risk assessment is based on their condition and vulnerability, the trend in their condition, and their likely future vulnerability. A site's condition is expressed in terms of the scale and severity of adverse effects on it, ranging from 'extensive significant problems' to 'minor localised problems'. Archaeological entries are removed from the Register once sufficient progress has been made to address the identified issues, and a significant reduction in the level of risk has been demonstrated.

PARKS AND GARDENS

To be considered for inclusion on the Register, parks and gardens must be listed as grade I, grade II* or grade II and included on the National Heritage List for England. Parks and gardens are assessed in terms of condition and vulnerability. Steps being taken by owners to address problems are also taken into consideration.

Parks and gardens assessed as being at risk are typically affected by development and neglect. They have frequently been altered by development or are faced with major change. The original function of these landscapes has often changed and divided ownership leads to the loss of their cohesive historic design.

Park and garden entries are removed from the Register once steps have been taken to address issues and positive progress is being made.

BATTLEFIELDS

To be considered for inclusion on the Register, battlefields must be listed and included on the National Heritage List for England. Battlefields deemed to be at risk of loss of cultural significance are included on the Register.

The principal risks and threats are:

- development pressure e.g. encroachment of buildings;
- pressures of particular use within the site e.g. arable cultivation;
- damage e.g. unregulated metal detecting.

Battlefields are removed from the Register either when damaging activities cease/are managed, or when threats recede due to effective planning.

WRECK SITES

To be considered for inclusion on the Register, wrecks must be listed and included on the National Heritage List for England. Wreck sites are assessed based on their current condition, vulnerability and the way they are being managed.

Wrecks are vulnerable to both environmental and human impacts. Risks that contribute to inclusion on the Register range from unauthorised access to erosion and fishing damage. The monitoring process ensures that the significance of the site is identified and maintained. In spite of the inherent difficulties in caring for this type of site, careful management must be maintained.

Wrecks are removed from the Register once an appropriate management and monitoring regime is operational.

CONSERVATION AREAS

Once a year Historic England asks every local authority in England to consider the state of its conservation areas and fill in (and update as appropriate) risk assessment questionnaires for those that cause concern, or are believed to no longer be at risk.

Conservation areas that are deteriorating, or are in very bad or poor condition and not expected to change significantly in the next three years, are defined as being at risk.

The approach taken to assess conservation areas at risk has been refined since the first survey in 2008/2009. An overall category for condition, vulnerability and trend is included for each conservation area on the Heritage at Risk Register. Conservation areas identified as at risk in 2009, but not reassessed since using the revised methodology, are included on the Register but with limited information.

Conservation areas are removed from the Register once plans have been put in place to address the issues that led to the conservation area being at risk, and once positive progress is being made.

Reducing the risks

One of the primary aims of the <u>Historic England</u> <u>Corporate Plan 2017-2020</u> is protecting places through Heritage at Risk grants and advice, thereby reducing the risk to heritage assets. In order to achieve this aim we are working to:

- better understand the nature and extent of risk
- encourage others to save and re-use heritage at risk
- build the capacity of the sector to deliver solutions for heritage at risk
- provide advice and grant aid to help remove sites from the Register.

Dedicated Heritage at Risk teams in our regional offices are tasked with achieving this aim.

Whilst each type of heritage asset and individual site will require its own approach and solution, there are some general approaches that are relevant to all 'at risk' assets. Finding solutions for heritage at risk requires working in close partnership with owners, local planning authorities and a wide variety of other organisations. The provision of clear advice is essential to further understanding of heritage at risk.

Maintenance and occupation or use (where appropriate) are essential in preventing heritage from becoming at risk. Maintenance of assets already at risk can prevent them from decaying further. Without maintenance, the cost of repair and consolidation escalates, the challenge for owners and occupiers increases, and the scope for affordable solutions declines.

The Heritage at Risk Register helps us understand what factors lead to heritage assets becoming at risk, what action is most likely to influence their condition and where resources can be focused to best effect. Historic Environment Records and local heritage at risk registers, maintained by local authorities, are additional repositories of information on local historic assets. They underpin the work of local authority historic environment services and can help improve the protection, conservation and management of assets.

Historic England provides a wide range of published guidance on reducing the risks, including: finding partners, funding, new uses for heritage assets, and enforcing urgent works and repairs. These are available to download from our website, <u>www.historicengland.org.uk</u>. Key publications and guidance are also listed in this Register.

BUILDINGS AND STRUCTURES

Historic England regional teams can help owners and local authorities better understand buildings and

structures at risk, advise on necessary repairs and on finding new uses. Our teams can provide support with commissioning specialist surveys, help with feasibility studies and with brokering solutions. In particularly difficult cases, they can draw on the expertise of Historic England's national advisers specialising in structural engineering, quantity surveying, development economics, enforcement and planning law.

Historic England can help with access to funding. We have two principal grant streams ourselves: Repair Grants for Heritage at Risk and Section 17 Management Agreements (which are smaller grants for scheduled monuments). More information on funding can be found on the <u>Historic England</u> website. The support of other grant providers, including the Heritage Lottery Fund, the Architectural Heritage Fund and Natural England, is also critical.

We know how useful our own Register is in managing risk, prioritising action and engaging partners. We also know that heritage, when well cared for, helps create vibrant and successful places. Our regional teams are therefore working with local authorities to encourage them to develop their own strategies for tackling buildings in poor condition. These strategies should include the use of enforcement powers; '<u>Stopping the Rot</u>' is our published guidance on this. Our legal team can provide training and support for local authorities considering enforcement action. In certain circumstances we can also provide grant aid to underwrite the cost of serving Urgent Works and Repairs Notices.

Building preservation trusts (BPTs) offer a tried and tested way of saving buildings at risk. We have close links with the <u>Architectural Heritage</u> <u>Fund</u> and help fund their regional support officers to work across the country. They help BPTs and other not- for-profit organisations to access funding, carry out feasibility studies and develop solutions for places at risk. The <u>Heritage Trust</u> <u>Network</u> is also a valuable source of advice. Further guidance and case studies are available on the <u>Historic England</u> website.

PLACES OF WORSHIP

Historic places of worship are cared for by thousands of volunteers throughout the country. Sometimes these treasured buildings will require major repairs. However, regular maintenance will help prevent minor problems developing into unnecessary crises. Keeping drains and gutters clear is essential: the overflowing gutter soon soaks the wall beneath, rots the roof timbers behind it and makes the whole building vulnerable. In some areas congregations group together to engage reputable contractors at competitive rates to clear gutters and rainwater goods. Such cooperation enables them to get good quality work carried out at reasonable prices by firms that understand historic buildings. The practical resources created by the <u>Maintenance Cooperatives Project</u> run by the Society for the Protection of Ancient Buildings are available from their website. These are a great starting point for local groups wanting to work together to do basic, regular maintenance safely.

Historic England supports congregations wanting to keep their places of worship in use and recognises the need for appropriate new facilities such as kitchens and toilets that are sensitive to the building's special character. Our <u>advice web pages</u> help congregations understand how changes can be achieved. The <u>Heritage Lottery Fund</u> welcomes applications from places of worship seeking to do repairs, develop facilities or welcome more visitors.

A network of support officers, employed locally but part-funded by Historic England, offers direct advice and encouragement to congregations. Projects to achieve repairs and develop necessary new facilities for both the community and visitors are breathing a new lease of life into these treasured parts of our heritage.

From September 2018 to March 2020 the Department for Digital, Culture, Media and Sport is funding a <u>pilot study</u> to explore a slightly different approach. This is focusing on fabric maintenance (supported by a small grant fund) and community development to explore opportunities for wider engagement beyond the congregation in voluntary, social and commercial sectors. Pilot schemes, which cover listed places of worship of all denominations and faiths, are running in Greater Manchester and Suffolk.

The Government's Listed Places of Worship scheme, enabling the reclaiming of VAT on eligible repairs, maintenance and authorised alterations, is available to all listed places of worship, whether they have obtained grants or are funding work themselves. Local and national charities also offer grants.

ARCHAEOLOGY

The continued excellent progress which is being made with reducing the number of scheduled monuments on the Register demonstrates the value which owners and land managers are placing upon the positive management of archaeological sites.

The large majority of scheduled monuments in England are on land classified as agricultural. Effective information sharing with Natural England and Defra is therefore of great importance for prioritising management action and for targeting agri-environment grant schemes to best effect. This has been especially important under the Countryside Stewardship Scheme, where our advice has resulted in the removal of 29 sites from being at risk this year. Our work in partnership with Natural England on agrienvironment schemes has removed well over 800 scheduled monuments from the Register since 2009 and we therefore welcomed the recognition given to the value and importance of heritage within the 25 Year Environment Plan and the Agriculture Bill. The Bill proposes that the conservation of rural heritage will be one of the environmental public goods funded through the domestic successor to the Common Agricultural Policy after the UK leaves the European Union. We also continue to work closely with local trusts, volunteers and the Heritage Lottery Fund to identify the nationally important monuments for enhanced conservation, presentation and access projects which is providing increased public value and enjoyment of our heritage.

Loss and damage as a consequence of arable cultivation remains the greatest source of risk to scheduled monuments on the Register, affecting 38% of archaeological entries on it. The Conservation of Scheduled Monuments in Cultivation (COSMIC) project has provided updated risk assessments for all sites affected by arable cultivation on the Register. It provides bespoke recommendations for each monument, enabling cultivation to continue where it does not present a risk. It will also be an important tool for advising owners on the longer term management of their monuments as the existing ten year Environmental Stewardship agreements expire.

Although great progress has been made, analysis of entries on the Register shows that unmanaged woodland, tree, scrub and bracken growth remains one of the most widespread causes of long-term damage to both urban and rural archaeological sites. Such vegetation growth, combined, makes up 30% of the risk factors affecting monuments at risk. To help address one of these key risk factors Historic England have been working with landowners and scientists to research and provide guidance on bracken control.

In most cases simple, low cost but regular maintenance is the key, with such improvements in management removing 36 sites from the Register this year alone. The delivery of these will always be reliant upon the help and goodwill of landowners. We are also sponsoring a number of projects to help volunteers and the public to get involved – which not only helps owners but also promotes wellbeing and public understanding of heritage.

PARKS AND GARDENS

Although a statutory list, the Register of Historic Parks and Gardens of Special Historic Interest in England in itself brings no additional statutory powers, instead it is used in the development control process to provide a valuable tool for the protection of the sites it includes. The Government's National Planning Policy Framework (NPPF) stresses the desirability of sustaining and enhancing the significance of all heritage assets and finding viable uses consistent with their conservation.

The NPPF states that great weight must be given to the conservation of sites included on the Register of Historic Parks and Gardens of Special Historic Interest and that substantial harm or loss of such features can only be justified in exceptional cases.

A great many historic parks and gardens are either privately owned or held in trust. In addition, local authorities are responsible for nearly all the public parks and cemeteries in our towns and cities.

Registered parks and gardens are typically large, complex heritage assets, many of them in multiple ownership. It can take years to identify and implement proposals to improve their condition and trajectory. To help reduce the risks, Historic England encourages and works with owners to develop conservation management strategies. Landscape architects working in our Heritage at Risk teams can help tailor conservation management plans and funding packages for individual landscape features or whole sites. We work with partners, such as Natural England and the Heritage Lottery Fund, to help source funding to secure sustainable futures for parks and gardens at risk.

BATTLEFIELDS

As with registered parks and gardens, the Register of Historic Battlefields brings no additional statutory controls to registered battlefields, but the NPPF makes it clear that registered battlefields are 'assets of the highest significance', and of equal significance to scheduled monuments, buildings listed grade I and II*, registered parks and gardens and protected wreck sites. Therefore, the positive conservation and management of registered battlefields is a core element of current heritage policy and legislation.

Historic England continues to work with owners to develop management plans for registered battlefields and, in appropriate cases, contributes towards the cost of management plans. We work to develop positive landscape strategies with owners and partners such as Defra and Natural England through environmental stewardship schemes. In some circumstances, we may encourage the conversion from arable to pasture of especially sensitive locations to protect battlefield archaeology from the effects of ploughing and as part of a wider drive to prevent unauthorised and damaging metal detecting.

Local authorities invite comments from Historic England and the Battlefields Trust on planning applications that affect registered battlefield sites.

Historic England also continues to encourage greater access to battlefields and the enhancement of their amenity value. We wish to ensure an increased understanding and wider appreciation of the ways that these dramatic historic events have shaped our nation.

WRECK SITES

At the strategic level, the major sources of risk to protected wreck sites have been identified. In terms of high priority sites, practical requirements have also been implemented through conservation management plans and appropriate intervention.

Risks to protected historic wreck sites can often be reduced through education, provision of marker buoys, or planning policies that take full account of their national importance. However, some sites require significant resources to stabilise their condition or to carry out detailed archaeological assessments of their conservation requirements. Although Historic England has statutory power to allocate funds to promote the preservation and maintenance of protected wreck sites, its financial resources can solve only a small proportion of the problems.

In spite of the inherent difficulties with caring for this type of site, careful management must be maintained if we are to avoid the loss of wreck sites. It is therefore close cooperation between the owners of protected wreck sites (where known), authorised divers and all organisations charged with care for the marine and coastal environment, that will make the real difference to their long term survival. Practical advice on the management of historic wreck sites, whether at the coast edge or under water, is available from <u>Historic England</u>.

CONSERVATION AREAS

Looking after conservation areas is a responsibility shared by those of us who live, work or do business in them, as well as those of us whose job it is to manage them or make decisions about their future.

The reasons conservation areas become at risk are difficult to address as they can cover large areas of land; they include streets, spaces, archaeology and trees as well as buildings and structures and therefore involve many different owners and approaches to management.

Local authorities assess conservation areas and fill in a questionnaire for those newly at risk, giving us an insight into the issues which have had a negative effect upon the conservation area, and so help us to establish how these issues can be addressed.

Strong planning policies, guidance and a clear management strategy for individual conservation areas, backed up by effective enforcement, are all critical in managing change in these areas. Local authorities across the country continue to see their resources reduced, and this is making their task more difficult to deliver. Armed with the information provided by conservation area questionnaires we, local authorities and other partners will have the evidence to direct resources much more accurately towards those conservation areas at greatest risk.

There are opportunities for members of the local community to get involved with protecting and enhancing their conservation area, either individually or through groups. Some local groups have helped to prepare character appraisals and management plans for conservation areas whilst others have carried out their own assessments to identify management issues.

Key statistics

BUILDINGS AND STRUCTURES

- Nationally, 834 (3.7%) of grade I and II* listed buildings (excluding places of worship) are on the Register. In Yorkshire the percentage is 5.7% (95 listed secular buildings).
- 5 building or structure entries have been removed from the 2017 Yorkshire Register because their futures have been secured, and 8 have been added.
- 67.6% of buildings or structures (119) on the Yorkshire baseline 1999 Register have been removed because their futures have been secured, compared with the national figure of 64.4%.

PLACES OF WORSHIP

- Nationally, 6.2% of listed places of worship are on the Register. In Yorkshire, 6.2% (81) are on the Register.
- 17 places of worship have been removed from the Yorkshire Register following repair work, and 5 have been added.

ARCHAEOLOGY

- 2,431 (12.2%) of England's 19,852 scheduled monuments are on the Register. 355 (13.5%) of Yorkshire's 2,638 scheduled monuments are on the Register.
- 12 archaeology entries have been removed from the 2017 Yorkshire Register for positive reasons, and 4 have been added.
- 59.1% of archaeology entries (428) on the Yorkshire baseline 2009 Register have been removed for positive reasons, compared with the national figure of 47.7%

• Nationally, damage from arable cultivation is the greatest cause of risk affecting 38.3% of archaeological entries on the Register. In Yorkshire the proportion is 49.3%.

PARKS AND GARDENS

- 99 (5.9%) of England's 1,664 registered parks and gardens are on the Register. Of the 124 registered parks and gardens in Yorkshire, 12 (9.7%) are on the Register.
- No park and garden entries were added or removed from the 2017 Yorkshire Register.

BATTLEFIELDS

• Of the 47 registered battlefields in England, 4 (8.5%) are on the Register. Of the 7 registered battlefields in Yorkshire, 2 (28.6%) are on the Register.

WRECK SITES

• Of the 53 protected wreck sites around England's coast, 4 (7.5%) are on the Register. Yorkshire's two protected wreck sites are not on the Register.

CONSERVATION AREAS

- There are currently 502 Conservation Areas on the Heritage at Risk Register. Of these 53 are in Yorkshire.
- I conservation area has been removed from the 2017 Yorkshire Register for positive reasons, and I has been added.

HISTORIC ENGLAND FUNDING

• £936k in grant was spent on 19 entries on the Yorkshire Register during 2017/18.

Risk assessments of heritage assets are based on the nature of the site. Buildings and structures include listed buildings (excluding listed places of worship) and structural scheduled monuments; archaeology assessments cover earthworks and buried archaeology.

Publications and guidance

Historic England has produced the following publications relating to heritage at risk, including:

<u>Assessment of Heritage at Risk from</u> <u>Environmental Threat: Key Message (</u>2013)

COSMIC 3 – Grappling with a 140-Year-Old Conservation Problem (2014) – <u>Historic</u> <u>England Research News 21</u>, available online

<u>Counting our Heritage: a Heritage at Risk Survey</u> <u>for High Peak Staffordshire Moorlands by</u> <u>Community Volunteers</u> (2013)

Heritage at Risk 2010 - Report (2010)

Heritage at Risk: Conservation Areas (2009)

Heritage at Risk 2018 – national summary leaflet

<u>Heritage at Risk Online Register</u> – detailed listings for: East Midlands, East of England, London, North East, North West, South East, South West, West Midlands, and Yorkshire can be downloaded from our website or viewed on an interactive database.

<u>Monuments at Risk (2008)</u> – summary of scheduled monuments at risk for: East Midlands, East of England, London, North East, North West, South East, South West, West Midlands, and Yorkshire.

Historic Wreck Sites at Risk: A Risk Management Toolkit (2017)

<u>Stopping the Rot: A Guide to Enforcement</u> <u>Action to Save Historic Buildings (2016)</u>

Vacant Historic Buildings: Guidelines on Managing Risks (2018)

HERITAGE AT RISK ON THE WEB

To find out more about the Heritage at Risk programme visit <u>Heritage at Risk</u> where you will find an interactive database providing detailed information on all heritage sites at risk nationally.

Details of all nationally designated historic places in England are available in one place on the <u>National Heritage List for England</u> online database. Further information about the different classes of designated heritage assets, including listed buildings, scheduled monuments, registered parks and gardens, registered battlefields and protected wreck sites can be viewed at the same address.

GUIDANCE NOTES AND APPLICATION FORMS FOR GRANTS

<u>Historic England Grant Schemes</u> – online overview of all our current grant schemes, including the Repair Grants for Heritage at Risk scheme.

<u>Grants to Local Authorities to Underwrite Urgent</u> <u>Works Notices</u>

Acquisition Grants to Local Authorities to Underwrite <u>Repairs Notices</u>

Repair Grants for Heritage at Risk

CONSERVATION ADVICE AND GUIDANCE

The following publications are among the numerous guidance documents available for free on <u>Historic England Advice</u> web page:

Conservation Area Designation, Appraisal and Management (2018)

<u>Conservation Principles, Policies and Guidance</u> <u>for the Sustainable Management of the</u> <u>Historic Environment</u> (2008)

<u>Conservation and Management of War</u> <u>Memorial Landscapes (</u>2016)

The Conservation, Repair and Management of War Memorials (2015)

Guidance on Constructive Conservation

Guidance on Improving Streets and Public Spaces

Guidance on Looking after Historic Buildings

<u>Guidance on Looking after Historic Cemeteries and</u> <u>Burial Grounds</u>

<u>Guidance on Looking after Historic Parks, Gardens</u> <u>and Landscapes</u>

Guidance on Looking after Places of Worship

<u>Guidance on Protecting the Rural Historic</u> <u>Environment</u>

Guidance on Tackling Heritage Crime

<u>Heritage Works: a Toolkit of Best Practice in</u> <u>Heritage Regeneration (</u>2017)

<u>Latest Advice and Guidance</u> – this web page highlights our most recent advice on a wide range of heritage-related topics.

Managing Local Authority Heritage Assets: Some Guiding Principles for Decision Makers (2017)

Metal Theft from Historic Buildings. Prevention, Response and Recovery (2017)

<u>Practical Building Conservation</u> – revised ten-part series: Building Environment; Concrete; Conservation Basics; Earth, Brick & Terracotta; Roofing, Glass & Glazing; Metals; Mortars, Renders & Plasters; Stone; Timber (2012–2015)

<u>Pillars of the Community: the Transfer of Local</u> <u>Authority Heritage Assets (2015)</u>

Post-War Public Art: Protection, Care and Conservation (2016)

<u>Registration Selection Guide: Battlefields</u> (2017)

<u>Scheduled Monument Consents: A</u> <u>Guide for Owners and Occupiers</u> (2014)

<u>The Disposal of Heritage Assets: Guidance Note</u> <u>for Government Departments and</u> <u>Non Departmental Public Bodies (</u>2010)

<u>The Installation of Telecommunications Equipment,</u> <u>Including Broadband and Mobile, in Churches and</u> <u>Other Listed Places of Worship</u> (2017)

Key to the entries

The Register includes the following risk assessment types:

- Building or structure (grade I and II* listed buildings, grade II listed buildings in London and structural scheduled monuments)
- Place of worship
 - (grade I, II^{*} and II listed buildings)
- Archaeology
 - (scheduled monuments earthworks and buried archaeology)
- Park and garden
 (Registered parks and gardens)
- Battlefield
 - (Registered battlefields)
- Wreck site
 - (Protected wreck sites)
- Conservation area
 - (Conservation areas)

Details are given here for all risk assessment types even if entries are not present in the Regional Register.

ORDER

Entries are grouped and ordered alphabetically, first by County (dark grey bands) or Unitary Authority (light grey bands), and then by Local Planning Authority (National Park/Unitary Authority/District or Borough).

A blank band denotes the end of a county and the beginning of a unitary authority.

Sites that straddle more than one local planning authority are included under the lead authority.

Within each planning authority, entries are grouped by risk assessment type in the following order:

- Buildings or structures
- Places of worship
- Archaeology
- Parks and gardens
- Battlefields
- Wreck sites
- Conservation areas

Within each risk assessment type, entries are ordered alphabetically by parish, locality and street/site name (except for conservation areas and protected wreck sites which are ordered by site name only).

LISTING

The principal listing type is noted for each entry and includes:

- Listed Building (LB) grade I or II*
- Listed Place of Worship grade I, II* or II
- Scheduled Monument (SM)
- Registered Park and Garden (RPG) grade I, II* or II
- Registered Battlefield (RB)
- Protected Wreck Site (PWS)
- Conservation Area (CÀ)

Other listing types that apply to a given site, including location within a World Heritage Site (WHS), are also noted.

If an entry is a dual list entry (both listed and scheduled), 'and' rather than a comma is used (eg 'Scheduled Monument and Listed Building grade I'). If a scheduled monument entry is a dual list entry with a number of listed buildings, each is separated by a semicolon.

The National Heritage List Entry Number is included for all entries (except conservation areas). If a site has dual list entries, all relevant List Entry Numbers are noted.

CONDITION

For buildings (including places of worship), condition is graded as: 'very bad', 'poor', 'fair' and 'good'.

For sites that cover areas (scheduled monuments – archaeology assessments, parks and gardens, battlefields and wreck sites) one overall condition category is recorded. The category may relate only to the part of the site or monument that is at risk and not the whole site:

- extensive significant problems
- generally unsatisfactory with major localised problems
- generally satisfactory but with significant localised problems
- generally satisfactory but with minor localised problems
- optimal
- unknown (noted for a number of scheduled monuments that are below-ground and where their condition cannot be established)

For conservation areas, condition is categorised as: 'very bad', 'poor', 'fair' and 'optimal'.

If a site has suffered from heritage crime it is noted in the summary. Heritage crime is defined as any offence which harms the heritage asset or its setting and includes arson, graffiti, lead theft and vandalism.

OCCUPANCY/USE

For buildings (excluding places of worship) that can be occupied or have a use, the main vulnerability is vacancy or under-use. Occupancy (or use) is noted as follows:

- vacant
- part occupied
- occupied
- unknown
- not applicable

VULNERABILITY

Principal vulnerability is noted for archaeology assessments and may relate only to the part of the site that is at risk, and include:

- animal burrowing
- arable ploughing
- coastal erosion
- collapse
- deterioration in need of management
- scrub/tree growth
- visitor erosion

For parks and gardens, battlefields, wreck sites and conservation areas, vulnerability is noted as high, medium or low.

PRIORITY CATEGORY

Priority for action is assessed on a scale of A to F, where 'A' is the highest priority for a site which is deteriorating rapidly with no solution to secure its future, and 'F' is the lowest priority.

For buildings and structures and places of worship the following priority categories are used as an indication of trend and as a means of prioritising action:

- A Immediate risk of further rapid deterioration or loss of fabric; no solution agreed
- B Immediate risk of further rapid deterioration or loss of fabric; solution agreed but not yet implemented
- C Slow decay; no solution agreed
- D Slow decay; solution agreed but not yet implemented
- E Under repair or in fair to good repair, but no user identified; or under threat of vacancy with no obvious new user (applicable only to buildings capable of beneficial use)
- F Repair scheme in progress and (where applicable) end use or user identified; or functionally redundant buildings with new use agreed but not yet implemented

For battlefields and wreck sites the following priority categories are used as a means of prioritising action:

- A No action/strategy identified or agreed (where trend is declining or unknown)
- B Action/strategy agreed but not yet implemented (where trend is declining or unknown)
- C No action/strategy identified or agreed (where trend is stable or improving)
- D Action/strategy agreed but not yet implemented (where trend is stable or improving)
- E Monitoring as appropriate (any trend)
- F Action implemented/strategy underway/scheme in progress (any trend)

Previous year priority categories are given in brackets, otherwise 'New entry' is noted.

'New entry – re-assessed' indicates an existing site on the Register that has been re-assessed using a different risk assessment methodology and is included on this year's Register under the new assessment type.

TREND

Trend for archaeology entries, parks and gardens, battlefields and wreck sites may relate only to the part of the site that is at risk and is categorised as:

- declining
- stable
- improving
- unknown

For conservation areas trend is categorised as:

- deteriorating
- deteriorating significantly
- no significant change
- improving
- improving significantly
- unknown

OWNERSHIP

A principal ownership category is given for each entry, and if sites are in divided ownership, a 'multiple' ownership category is noted.

CONTACT

This is the member of the Historic England local team who acts as a first point of contact for the case, and to whom enquiries should be addressed.

For conservation areas, the contact is the conservation/planning officer at the relevant local planning authority (indicated by 'LPA').

We are not in any sense agents for the owners of the sites included, but we will endeavour to put people in touch with them where appropriate.

- CA Conservation Area
- HE Historic England
- HLF Heritage Lottery Fund
- LB Listed Building
- LPA Local Planning Authority
- NP National Park
- PWS Protected Wreck Site
- RB Registered Battlefield
- RPG Registered Park and Garden
- SM Scheduled Monument
- UA Unitary Authority
- WHS World Heritage Site

Entries on the Register by local planning authority

Local planning authority	Building and structure entries	Place of worship entries	Archaeology entries	Park and garden entries	Battlefield entries	Wreck site entries	Conservation area entries
CUMBRIA							
Yorkshire Dales (NP)	4	0	3	0	0	0	I
EAST RIDING OF YORKSHIP	RE (UA)						
East Riding of Yorkshire _(UA)	4	П	102	2	0	0	2
KINGSTON UPON HULL, C	ITY OF (UA)	1	1		1		
Kingston upon Hull, City of (UA)	0	0	0	0	0	0	2
LANCASHIRE		1	1				
Yorkshire Dales (NP)	1	0	0	0	0	0	0
NORTH YORKSHIRE		1			1		
Craven	I	I	0	0	0	0	0
Hambleton	2	6	19	0	0	0	0
Harrogate	7	1	6	3	I	0	0
North York Moors (NP)	4	0	35	0	0	0	0
Richmondshire	7	0	10	0	0	0	I
Ryedale		8	77	<u> </u>	0	0	0
Scarborough	0	3		I	0	0	5
Selby	4	2	16	0	0	0	2
Yorkshire Dales (NP)	3	3	5	0	0	0	2
SOUTH YORKSHIRE		1			1		
Barnsley	5	3	4	0	0	0	I
Doncaster	2	6	9	0	0	0	7
Peak District (NP)	0	0	3	0	0	0	0
Rotherham	5	I	7	0	0	0	3
Sheffield	7	3	6	2	0	0	5
WEST YORKSHIRE		1					
Bradford	5	7	2	I	0	0	11
Bradford / Kirklees / Leeds [†]	0	0	0	0	I	0	0
Calderdale	12	6	5	0	0	0	3
Kirklees	8		3	0	0	0	4
Leeds	15	5	6	2	0	0	4
Leeds / Selby [†]	0	0		0	0	0	0
Peak District (NP)	0	0	0	0	0	0	0
Wakefield	6	I	5	0	0	0	0
YORK (UA)							
York (UA)		2	0	0	0	0	0
TOTAL	4	80	335	12	2	0	53

 † Sites that cross local planning authority boundaries

CUMBRIA

YORKSHIRE DALES (NP)

× 7			
	SITE NAME:	Smardale Gill Lime Kilns, Smardale, Crosby Garrett	Remains of a major mid-C19 lime production centre, with two kilns and related engine house and railway structures.
	DESIGNATION:	Scheduled Monument and Listed Building grade II	The right hand wall of the furnace is bulging and there are problems with the stability of the retaining walls of the railway embankments. The site is included in a Heritage
	CONDITION:	Very bad	Lottery Funded landscape partnership project within the Yorkshire Dales National Park extension area with funds
	OCCUPANCY:	N/A	set aside for consolidation work.
	PRIORITY CATEGORY:	D (D)	
	OWNER TYPE:	Charity (heritage)	
	LIST ENTRY NUMBER:	1021107 and 1145018	Contact: Nicola Brown 01904 601985
	SITE NAME:	Lammerside Castle, Wharton	C14 ruined castle of two storeys and with vaulted cellars. Collapse of facing stone and rubble core has been caused
			Collapse of facing storie and fubble core has been caused



DI	SITE NAME:	Lammerside Castle, Wharton	CI4 ruined castle of two storeys and with vaulted cellars.				
	DESIGNATION:	Scheduled Monument and Listed Building grade II	Collapse of facing stone and rubble core has been caused by frost action, root action and stock. Mature trees are growing out of the walls. Deterioration has accelerated				
	CONDITION:	Very bad	during the past couple of years. Requires major consolidation works. Historic England are in discussions				
	OCCUPANCY:	N/A	with the Yorkshire Dales National Park Authority to look				
-	PRIORITY CATEGORY:	A (A)	into funding opportunities to undertake recording and consolidation.				
	OWNER TYPE:	Private					
	LIST ENTRY NUMBER:	1019580 and 1145017	Contact: Nicola Brown 01904 601985				

© Historic England



SITE NAME:

Flass House, Crosby Ravensworth, Eden

© Historic England



DESIGNATION:	Listed Building grade II*, CA	grey stone to the garden front and of stucco with stone dressings to the Italianate entrance front. Slate roofs. The
CONDITION:	Poor	interior is centred on a double- height galleried hall. The house has suffered some deterioration, but the site is now
OCCUPANCY:	Occupied/in use	secure and is closely monitored.
PRIORITY CATEGORY:	C (New entry)	
OWNER TYPE:	Private	
LIST ENTRY NUMBER:	454 4	Contact: Giles Proctor 01904 601981

	11	SITE NAME:	High Hall Farmhouse including cartshed, Dent, South Lakeland	C17 farmhouse once owned by Richard Trotter who led the Dent "statesmen" to purchase the manor of Dent from
	DESIGNATION:	Listed Building grade II*	the crown in 1670. Partially derelict and collapsing.	
		CONDITION:	Very bad	
	OCCUPANCY:	Part occupied/part in use		
		PRIORITY CATEGORY:	A (A)	
	OWNER TYPE:	Private		
© Historic England		LIST ENTRY NUMBER:	1383893	Contact: Giles Proctor 01904 601981

SITE NAME:	Bowl barrow 20 metres east of Ravens' Gill, Crosby Ravensworth, Eden			
DESIGNATION:	Scheduled Monument	LIST ENTRY NUMBER:	1007603	
CONDITION:	Generally unsatisfactory with major localised problems	TREND:	Declining	
PRINCIPAL VULNERABILITY:	Stock erosion - extensive	NEW ENTRY?:	No	
OWNER TYPE:	Private	CONTACT:	Jane Jackson 01904 601880	

PRIORITY CATEGORIES

Immediate risk of further rapid deterioration or loss of fabric; no А

- solution agreed. Immediate risk of further rapid deterioration or loss of fabric; В solution agreed but not yet implemented.
- C Slow decay; no solution agreed.

 D Slow decay: solution agreed but F not yet implemented.
 E Under repair or in fair to good repair, but no user identified; or under threat of vacancy with no obvious new user (applicable only to buildings capable of beneficial use) use).

Repair scheme in progress and (where applicable) end use or user identified; or functionally redundant buildings with new use agreed but not yet implemented.

NOTE Last year's priority category is shown in brackets (otherwise, New Entry is noted).

ABBREVIATIONS

Classical country house, built 1848-61 by Gray (to 1854) and Mair (post1854) for Lancelot and Wilkinson Dent. Of

- CA LB LPA NP RPG SM
- Conservation Area Listed Building Local Planning Authority National Park Registered Park and Garden Scheduled Monument
- UA Unitary Authority WHS World Heritage Site

HERITAGE AT RISK 2018 / YORKSHIRE / YORKSHIRE DALES (NP) / EAST RIDING OF YORKSHIRE (UA)

SITE NAME:	Medieval shieling south of Cow Green, Crosby Ra	vensworth, Eden	
DESIGNATION:	Scheduled Monument	LIST ENTRY NUMBER:	1007596
CONDITION:	Generally unsatisfactory with major localised problems	TREND:	Declining
PRINCIPAL VULNERABILITY:	Vehicle damage/erosion - extensive	NEW ENTRY?:	No
OWNER TYPE:	Private	CONTACT:	Jane Jackson 01904 601880
SITE NAME:	Lammerside Castle medieval tower house, Wharte	on	
DESIGNATION:	Scheduled Monument and Listed Building grade II	LIST ENTRY NUMBER:	1019580 and 1145017
CONDITION:	Extensive significant problems	TREND:	Declining
PRINCIPAL VULNERABILITY:	Collapse	NEW ENTRY?:	No
OWNER TYPE:	Private	CONTACT:	Nicola Brown 01904 601985
SITE NAME:	Farfield Mill (Sedbergh), Sedbergh, South Lakeland		
DESIGNATION:	Conservation Area, 2 LBs	NEW ENTRY?:	No
CONDITION:	Very bad	TREND:	Deteriorating
VULNERABILITY:	Low	CONTACT:	Miles Johnson (LPA) 01969 652361

EAST RIDING OF YORKSHIRE (UA)

© Historic England	SITE NAME:	Boat hoist on south side of south dock, Bridge Street, Goole	Boat hoist of c1862 invented by WH Bartholomew to transfer coal from canal compartment boats, known as 'Tom Puddings', into seagoing vessels. The compartment
	DESIGNATION:	Listed Building grade II*, CA	boats were raised hydraulically and tipped to empty their contents down a chute and into the hold of the waiting
	CONDITION:	Poor	vessel. There were originally five of these hoists, which were peculiar to Goole; this is the last remaining example.
	OCCUPANCY:	Vacant/not in use	Structural timber and cladding repairs were carried out
	PRIORITY CATEGORY:	C (C)	with funding from Historic England and the owner in 2016. Further phases of work are required to put all timbers and
	OWNER TYPE:	Commercial company	steelwork into good repair.
	LIST ENTRY NUMBER:	1083214	Contact: Zoe Kemp 01904 601911

	SITE NAME:	Paull Point Battery, coastal artillery battery and Submarine Mining Establishment, Paull	A gun battery was established in 1542 and rebuilt in 1807. The present large complex was built in 1861-4 and remodelled in 1894. It was designed to defend Hull and
	DESIGNATION:	Scheduled Monument, LB grade II, part in CA	the Humber. Earthen banks enclose a vast irregular pentagon parallel with the Humber with long brick-built single-storey barrack blocks on the north side. Although in
	CONDITION:	Very bad	use as a museum and visitor attraction the buildings are deteriorating, with significant water ingress through the flat
The second second	OCCUPANCY:	Part occupied/part in use	roofs. The earthen ramparts are overgrown.
	PRIORITY CATEGORY:	A (New entry)	
© Historic England	OWNER TYPE:	Private	
	LIST ENTRY NUMBER:	1020425	Contact: Jenny Lee 01904 601933



SITE NAME: DESIGNATION: CONDITION: OCCUPANCY:	SITE NAME:	Paull Holme Tower, Thorngumbald Road, Paull	Mid CI5 three storey brick tower house in a scheduled moated site, originally part of a larger manorial complex. A				
	DESIGNATION:	Scheduled Monument and Listed Building grade I	unique survival for this region. Restored and re-roofed in 1871, but it subsequently became ruinous again. Historic England Grant has supported the reinstatement of the roof				
	CONDITION:	Fair	and the rebuilding of the crenellations. Some further repairs are required to low-level brickwork and the ground				
	OCCUPANCY:	Vacant/not in use	floor vault.				
	PRIORITY CATEGORY:	D (F)					
	OWNER TYPE:	Private					
	LIST ENTRY NUMBER:	1007875 and 1366242	Contact: Giles Proctor 01904 601981				

PRIORITY CATEGORIES

© Historic England

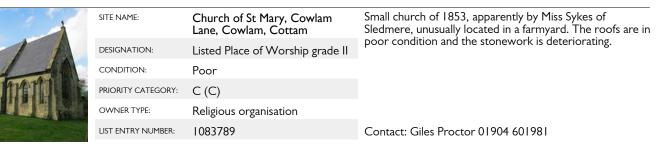
- Immediate risk of further rapid deterioration or loss of fabric; no А
- Immediate risk of further rapid deterioration or loss of fabric; solution agreed but not yet В implemented.
- C Slow decay; no solution agreed.
- D Slow decay; solution agreed but F not yet implemented.
 E Under repair or in fair to good repair, but no user identified; or under threat of vacancy with no obvious new user (applicable only to buildings capable of beneficial use)
 - use).
- Repair scheme in progress and (where applicable) end use or user identified; or functionally redundant buildings with new use agreed but not yet implemented.
- NOTE Last year's priority category is shown in brackets (otherwise, New Entry is noted).

- CA LB LPA NP RPG SM
- Conservation Area Listed Building Local Planning Authority National Park Registered Park and Garden Scheduled Monument
- UA Unitary Authority WHS World Heritage Site

Ana	SITE NAME:	Haltemprice Priory Farmhouse, Abbey Lane, Willerby	Fragmentary remains of a farmhouse dating largely from the C17 to C19, incorporating sections of reused medieval and
	DESIGNATION:	Scheduled Monument and Listed Building grade II*	C16 fabric. In a very advanced state of decay. The necessary permissions for repair and residential re-use were granted in 2012, however these have now expired.
	CONDITION:	Very bad	
. diane	OCCUPANCY:	Vacant/not in use	
	PRIORITY CATEGORY:	A (A)	
	OWNER TYPE:	Private	
D Historic England	LIST ENTRY NUMBER:	1019825 and 1103364	Contact: Nicola Brown 01904 601985
	SITE NAME:	Church of All Saints	A small medieval church. The tower was repaired a few
L'AL			years ago, but the roofs are in poor condition. The lower

	DESIGNATION:	Listed Place of Worship grade I, CA	stonework is open-jointed, with decayed stone in the gables. A Heritage Lottery Fund Grant for Places of
	CONDITION:	Poor	Worship is supporting repairs, which started in mid-2018.
PA	PRIORITY CATEGORY:	F (C)	
- J-MY-	OWNER TYPE: Religious organisation		
CIT -	LIST ENTRY NUMBER:	3 043	Contact: Giles Proctor 01904 601981

© Historic England



© Historic England

the second	SITE NAME:	Church of All Saints, Main Street, Aughton, Ellerton	Medieval village church, associated with the Pilgrimage of Grace (1536). Generally in good condition, but with some
111 2	DESIGNATION:	Listed Place of Worship grade I	structural movement to the top of the tower.
	CONDITION:	Poor	
I AT	PRIORITY CATEGORY:	C (C)	
	OWNER TYPE:	Religious organisation	
Lange Contraction	LIST ENTRY NUMBER:	1346742	Contact: Giles Proctor 01904 601981

© Historic England

	SITE NAME:	Church of St Martin, Fangfoss	Church with C12 origins partially rebuilt between 1849 and
In the second	DESIGNATION:	Listed Place of Worship grade II*	1850 by Chantrell. A Heritage Lottery Fund/Historic England grant was offered in December 2012 under the
	CONDITION:	Fair	Repair Grants for Places of Worship scheme. Grant funding has addressed the repair of the masonry, drainage
	PRIORITY CATEGORY:	C (C)	and glazing. The chancel has been reslated by the Churc
1 TERM	OWNER TYPE:	Religious organisation	Commissioners. The nave roof would also benefit from reslating.
	LIST ENTRY NUMBER:	1083833	Contact: Giles Proctor 01904 601981

© Historic England

PRIORITY	CATEGORIES	
----------	------------	--

D

Е

Immediate risk of further rapid deterioration or loss of fabric; no А

- Immediate risk of further rapid deterioration or loss of fabric; solution agreed but not yet В implemented.
- C Slow decay; no solution agreed.
- Slow decay; solution agreed but F not yet implemented.

Under repair or in fair to good repair, but no user identified; or under threat of vacancy with no obvious new user (applicable only to buildings capable of beneficial use).

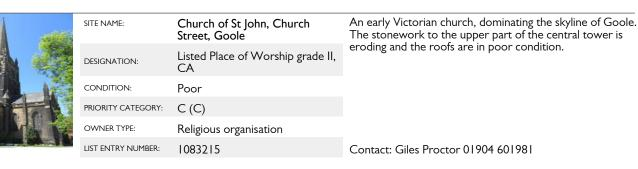
Repair scheme in progress and (where applicable) end use or user identified; or functionally redundant buildings with new use agreed but not yet implemented.

NOTE Last year's priority category is shown in brackets (otherwise, New Entry is noted).

- CA
- LB LPA
- Conservation Area Listed Building Local Planning Authority National Park NP RPG
 - Registered Park and Garden Scheduled Monument
- SM
- UA Unitary Authority WHS World Heritage Site

	SITE NAME:	Church of St Mary, The Green, Full Sutton	A small medieval church. The calcareous sandstone of the walls is eroding and the roof is in poor condition.
4	DESIGNATION:	Listed Place of Worship grade II	
PRIORITY CATEGORY: C	Poor		
	PRIORITY CATEGORY:	C (C)	
	OWNER TYPE:	Religious organisation	
	LIST ENTRY NUMBER:	1083836	Contact: Giles Proctor 01904 601981

© Historic England



© Historic England



	SITE NAME:	Church of St Augustine, Church Lane, Hedon	dominates the town. A programme of repairs over the		
	DESIGNATION:	Listed Place of Worship grade I, CA	years has addressed many issues, but parts of the building are still in poor repair, including the north transept and nave aisles.		
	CONDITION:	Poor			
	PRIORITY CATEGORY:	C (C)			
	OWNER TYPE:	Religious organisation			
	LIST ENTRY NUMBER:	1346568	Contact: Giles Proctor 01904 601981		

© Historic England

	SITE NAME:	Church of St Mary, Church Lane, Hook	Small medieval church. The roof coverings are in poor condition and there is some deterioration of the
	DESIGNATION:	Listed Place of Worship grade II*	stonework.
2 11	CONDITION:	Poor	
1	PRIORITY CATEGORY:	C (C)	
Long	OWNER TYPE:	Religious organisation	
LL	LIST ENTRY NUMBER:	1160360	Contact: Giles Proctor 01904 601981

© Historic England



SITE NAME:	Church of St Michael, Main Street, Skidby	A medieval chapel, patched and altered over the centuries. The upper part of the small tower is of brick and dates
DESIGNATION:	Listed Place of Worship grade II*, CA	from 1827. The tower and the west wall are in poor condition and the roofs need to be overhauled. A Heritage Lottery Fund Grant for Places of Worship is supporting
CONDITION:	Poor	repairs, which started in 2018.
PRIORITY CATEGORY:	F (D)	
OWNER TYPE:	Religious organisation	
LIST ENTRY NUMBER:	1103341	Contact: Giles Proctor 01904 601981

© Historic England

CATEGORIES
CATEGORIES

Immediate risk of further rapid deterioration or loss of fabric; no А

- Immediate risk of further rapid deterioration or loss of fabric; solution agreed but not yet В
- implemented. C Slow decay; no solution agreed.

D

Е

use).

Slow decay; solution agreed but F not yet implemented. Under repair or in fair to good repair, but no user identified; or under threat of vacancy with no obvious new user (applicable only to buildings capable of beneficial use)

Repair scheme in progress and (where applicable) end use or user identified; or functionally redundant buildings with new use agreed but not yet implemented.

NOTE Last year's priority category is shown in brackets (otherwise, New Entry is noted).

- CA
- LB LPA
- Conservation Area Listed Building Local Planning Authority National Park
- NP RPG
- Registered Park and Garden Scheduled Monument SM
- UA Unitary Authority WHS World Heritage Site

	SITE NAME:	Church of St Lawrence, High Street, Snaith and Cowick	Large parish church incorporating fabric dating to C12 and a C13 tower. Roofs and gutters are in poor condition
Heleford	DESIGNATION:	Listed Place of Worship grade I, CA	allowing water to enter the building. A Heritage Lottery Fund Grants for Places of Worship Project Development grant was accepted in 2017.
	CONDITION:	Poor	
	PRIORITY CATEGORY:	D (New entry)	
	OWNER TYPE:	Religious organisation	
and the second second	LIST ENTRY NUMBER:	1161899	Contact: Zoe Kemp 01904 601911
© Historic England			

	SITE NAME:	Church of St John the Baptist, Wilberfoss	Grade I listed parish church with fabric dating to C12. It is thought that the church may once have been the nave of
	DESIGNATION:	Listed Place of Worship grade I	the Priory of St Mary, a Benedictine nunnery founded before 1153 and dissolved in 1539. The chancel roof is in
	CONDITION Poor Very poor condition. A Heritage Le	very poor condition. A Heritage Lottery Fund Grants for Places of Worship Project Development grant was	
OWNER TYPE: R	PRIORITY CATEGORY:	D (New entry)	accepted in 2017.
	Religious organisation		
	LIST ENTRY NUMBER:	1162096	Contact: Zoe Kemp 01904 601911

© Historic England

SITE NAME:	Bewick Hall moated site, Aldbrough		
DESIGNATION:	Scheduled Monument	LIST ENTRY NUMBER:	1007848
CONDITION:	Generally satisfactory but with significant localised problems	TREND:	Declining
PRINCIPAL VULNERABILITY:	Scrub/tree growth	NEW ENTRY?:	No
OWNER TYPE:	Private	CONTACT:	Jane Jackson 01904 601880
SITE NAME:	Four round barrows 780m north east of Littlewoo	d Lodge, Bishop Bu	irton
DESIGNATION:	Scheduled Monument	LIST ENTRY NUMBER:	1007563
CONDITION:	Extensive significant problems	TREND:	Declining
PRINCIPAL VULNERABILITY:	Arable ploughing	NEW ENTRY?:	No
OWNER TYPE:	Private	CONTACT:	Jenny Lee 01904 601933
SITE NAME:	Round barrow 900m north east of Littlewood Lod	ge, Bishop Burton	
DESIGNATION:	Scheduled Monument	LIST ENTRY NUMBER:	1007440
CONDITION:	Extensive significant problems	TREND:	Declining
PRINCIPAL VULNERABILITY:	Arable ploughing	NEW ENTRY?:	No
OWNER TYPE:	Private	CONTACT:	Jane Jackson 01904 601880
SITE NAME:	Three round barrows 800m north east of Littlewo	od Lodge, Bishop B	Burton
DESIGNATION:	Scheduled Monument	LIST ENTRY NUMBER:	1007573
CONDITION:	Extensive significant problems	TREND:	Declining
PRINCIPAL VULNERABILITY:	Arable ploughing	NEW ENTRY ?:	No
OWNER TYPE:	Private	CONTACT:	Jenny Lee 01904 601933
SITE NAME:	Five round barrows 700m north east of Littlewood	d Lodge, Bishop Bui	rton / Newbald
DESIGNATION:	Scheduled Monument	LIST ENTRY NUMBER:	1007401
CONDITION:	Extensive significant problems	TREND:	Declining
PRINCIPAL VULNERABILITY:	Arable ploughing	NEW ENTRY?:	No
OWNER TYPE:	Private	CONTACT:	Jane Jackson 01904 601880

PRIORITY CATEGORIES

Immediate risk of further rapid deterioration or loss of fabric; no А

Immediate risk of further rapid deterioration or loss of fabric; solution agreed but not yet В

implemented. C Slow decay; no solution agreed.

 D Slow decay; solution agreed but F not yet implemented.
 E Under repair or in fair to good repair, but no user lidentified; or under threat of vacancy with no obvious new user (applicable only to buildings capable of beneficial use) use).

Repair scheme in progress and (where applicable) end use or user identified; or functionally redundant buildings with new use agreed but not yet implemented.

NOTE Last year's priority category is shown in brackets (otherwise, New Entry is noted).

- CA Conservation Area LB Listed Building LPA Local Planning Authon NP National Park RPG Registered Park and 0 SM Scheduled Monumen UA Unitary Authority WHS World Heritage Site Conservation Area Listed Building Local Planning Authority National Park Registered Park and Garden Scheduled Monument

SITE NAME:	Round barrow south east of Cot Nab Farm, Bishop	Wilton	
DESIGNATION:	Scheduled Monument	LIST ENTRY NUMBER:	1009386
CONDITION:	Extensive significant problems	TREND:	Declining
PRINCIPAL VULNERABILITY:	Arable ploughing	NEW ENTRY ?:	No
OWNER TYPE:	Private	CONTACT:	Jenny Lee 01904 601933
SITE NAME:	Site of Archbishop's moated palace and fishponds,	Hall Garth, Bishop	Wilton
DESIGNATION:	Scheduled Monument, part in CA	LIST ENTRY NUMBER:	1009383
CONDITION:	Generally satisfactory but with significant localised problems	TREND:	Declining
PRINCIPAL VULNERABILITY:	Drainage/dewatering	NEW ENTRY?:	No
OWNER TYPE:	Private	CONTACT:	Jane Jackson 01904 601880
SITE NAME:	Romano-British villa at Cockle Pits, near Brantingh	am, Brantingham	
DESIGNATION:	Scheduled Monument	LIST ENTRY NUMBER:	1014736
CONDITION:	Extensive significant problems	TREND:	Declining
PRINCIPAL VULNERABILITY:	Arable ploughing	NEW ENTRY?:	No
OWNER TYPE:	Private	CONTACT:	Jane Jackson 01904 601880
SITE NAME:	Bowl barrow, 500m south of Buckton Barn, Bridlin	gton	
DESIGNATION:	Scheduled Monument	LIST ENTRY NUMBER:	1013624
CONDITION:	Extensive significant problems	TREND:	Declining
PRINCIPAL VULNERABILITY:	Arable ploughing	NEW ENTRY?:	No
OWNER TYPE:	Private	CONTACT:	Jenny Lee 01904 601933
SITE NAME:	Bowl barrow, 500m SSW of Buckton Barn, Bridling	gton	
DESIGNATION:	Scheduled Monument	LIST ENTRY NUMBER:	1013623
CONDITION:	Generally unsatisfactory with major localised problems	TREND:	Declining
PRINCIPAL VULNERABILITY:	Arable ploughing	NEW ENTRY?:	No
OWNER TYPE:	Private	CONTACT:	Nicola Brown 01904 601985
SITE NAME:	Moated site at North Park Farm, Burstwick		
DESIGNATION:	Scheduled Monument	LIST ENTRY NUMBER:	1008047
CONDITION:	Generally satisfactory but with significant localised problems	TREND:	Declining
PRINCIPAL VULNERABILITY:	Scrub/tree growth	NEW ENTRY?:	No
OWNER TYPE:	Private	CONTACT:	Jane Jackson 01904 601880
SITE NAME:	Site south of Maiden's Grave Farm, Burton Fleming	, Burton Fleming	
DESIGNATION:	Scheduled Monument	LIST ENTRY NUMBER:	1005514
CONDITION:	Generally unsatisfactory with major localised problems	TREND:	Unknown
PRINCIPAL VULNERABILITY:	Arable ploughing	NEW ENTRY?:	No
OWNER TYPE:	Private	CONTACT:	Jenny Lee 01904 601933

PRIORITY CATEGORIES

Immediate risk of further rapid deterioration or loss of fabric; no А

- Immediate risk of further rapid deterioration or loss of fabric; solution agreed but not yet В
- implemented. C Slow decay; no solution agreed.

 D Slow decay; solution agreed but F not yet implemented.
 E Under repair or in fair to good repair, but no user identified; or under threat of vacancy with no obvious new user (applicable only to buildings capable of beneficial use) use).

Repair scheme in progress and (where applicable) end use or user identified; or functionally redundant buildings with new use agreed but not yet implemented.

NOTE Last year's priority category is shown in brackets (otherwise, New Entry is noted).

- CA Conservation Area LB Listed Building LPA Local Planning Authon NP National Park RPG Registered Park and 0 SM Scheduled Monumen UA Unitary Authority WHS World Heritage Site Conservation Area Listed Building Local Planning Authority National Park Registered Park and Garden Scheduled Monument

SITE NAME:	Site revealed by aerial photography north west of Argam Cottages, Burton Fleming / Grindale			
DESIGNATION:	Scheduled Monument	LIST ENTRY NUMBER:	1005211	
CONDITION:	Extensive significant problems	TREND:	Declining	
PRINCIPAL VULNERABILITY:	Arable ploughing	NEW ENTRY?:	No	
OWNER TYPE:	Private	CONTACT:	Jenny Lee 01904 601933	
SITE NAME:	Bowl barrow 200m west of Crest Cottages, Carna	by		
DESIGNATION:	Scheduled Monument	LIST ENTRY NUMBER:	1007733	
CONDITION:	Extensive significant problems	TREND:	Declining	
PRINCIPAL VULNERABILITY:	Arable ploughing	NEW ENTRY?:	No	
OWNER TYPE:	Private	CONTACT:	Nicola Brown 01904 601985	
SITE NAME:	Moated site and two fishponds 80m south west of	Parkhouse Farm, C	herry Burton	
DESIGNATION:	Scheduled Monument	LIST ENTRY NUMBER:	1007842	
CONDITION:	Generally satisfactory but with significant localised problems	TREND:	Declining	
PRINCIPAL VULNERABILITY:	Scrub/tree growth	NEW ENTRY ?:	No	
OWNER TYPE:	Private	CONTACT:	Jane Jackson 01904 601880	
SITE NAME:	Round barrow 700m north east of Collingwood Fa	ırm, Cottam		
DESIGNATION:	Scheduled Monument	LIST ENTRY NUMBER:	1007861	
CONDITION:	Extensive significant problems	TREND:	Declining	
PRINCIPAL VULNERABILITY:	Arable ploughing	NEW ENTRY?:	No	
OWNER TYPE:	Private	CONTACT:	Jenny Lee 01904 601933	
SITE NAME:	Baynard Castle, Cottingham			
DESIGNATION:	Scheduled Monument, LB grade II, CA	LIST ENTRY NUMBER:	1019823	
CONDITION:	Generally satisfactory but with significant localised problems	TREND:	Declining	
PRINCIPAL VULNERABILITY:	Drainage/dewatering	NEW ENTRY?:	No	
OWNER TYPE:	Private	CONTACT:	Jane Jackson 01904 601880	
SITE NAME:	Money Hill round barrow, Dalton Holme			
DESIGNATION:	Scheduled Monument	LIST ENTRY NUMBER:	1007923	
CONDITION:	Generally satisfactory but with significant localised problems	TREND:	Declining	
PRINCIPAL VULNERABILITY:	Arable ploughing	NEW ENTRY?:	No	
OWNER TYPE:	Private	CONTACT:	Jenny Lee 01904 601933	
SITE NAME:	Site of deserted village of Grimston, East Garton			
DESIGNATION:	Scheduled Monument	LIST ENTRY NUMBER:	1021241	
CONDITION:	Generally unsatisfactory with major localised problems	TREND:	Declining	
PRINCIPAL VULNERABILITY:	Coastal erosion	NEW ENTRY?:	No	
OWNER TYPE:	Utility	CONTACT:	Jane Jackson 01904 601880	

PRIORITY CATEGORIES

Immediate risk of further rapid deterioration or loss of fabric; no А

- Immediate risk of further rapid deterioration or loss of fabric; solution agreed but not yet В
- implemented. C Slow decay; no solution agreed.

 D Slow decay; solution agreed but F not yet implemented.
 E Under repair or in fair to good repair, but no user identified; or under threat of vacancy with no obvious new user (applicable only to buildings capable of beneficial use) use).

Repair scheme in progress and (where applicable) end use or user identified; or functionally redundant buildings with new use agreed but not yet implemented.

NOTE Last year's priority category is shown in brackets (otherwise, New Entry is noted).

- CA Conservation Area LB Listed Building LPA Local Planning Authon NP National Park RPG Registered Park and 0 SM Scheduled Monumen UA Unitary Authority WHS World Heritage Site
 - Conservation Area Listed Building Local Planning Authority National Park Registered Park and Garden Scheduled Monument

	Motte and bailey castle, fishpond and moated site	north and east of A	ughton church, Ellerton
DESIGNATION:	Scheduled Monument	LIST ENTRY NUMBER:	1007973
CONDITION:	Generally satisfactory but with minor localised problems	TREND:	Improving
PRINCIPAL VULNERABILITY:	Scrub/tree growth	NEW ENTRY?:	No
OWNER TYPE:	Private	CONTACT:	Jenny Lee 01904 601933
SITE NAME:	Bowl barrow 150m NNE of Towthorpe High Bar	n, Fimber	
DESIGNATION:	Scheduled Monument	LIST ENTRY NUMBER:	1013702
CONDITION:	Extensive significant problems	TREND:	Declining
PRINCIPAL VULNERABILITY:	Arable ploughing	NEW ENTRY?:	No
OWNER TYPE:	Private	CONTACT:	Jane Jackson 01904 601880
SITE NAME:	Settlement at Blealands Nook, Fimber / Sledmere	/ Wetwang	
DESIGNATION:	Scheduled Monument	LIST ENTRY NUMBER:	1005205
CONDITION:	Extensive significant problems	TREND:	Declining
PRINCIPAL VULNERABILITY:	Arable ploughing	NEW ENTRY?:	No
OWNER TYPE:	Private	CONTACT:	Jenny Lee 01904 601933
SITE NAME:	Round barrow 350m south east of Low Farm, Ga	rton	
DESIGNATION:	Scheduled Monument	LIST ENTRY NUMBER:	1007852
CONDITION:	Extensive significant problems	TREND:	Declining
PRINCIPAL VULNERABILITY:	Arable ploughing	NEW ENTRY?:	No
OWNER TYPE:	Private	CONTACT:	Jenny Lee 01904 601933
SITE NAME:	Round barrow 400m south west of Low Farm, G	arton	
DESIGNATION:	Scheduled Monument	LIST ENTRY NUMBER:	1007856
CONDITION:	Extensive significant problems	TREND:	Declining
PRINCIPAL VULNERABILITY:	Arable ploughing	NEW ENTRY?:	No
	Private	CONTACT:	Jenny Lee 01904 601933
OWNER TYPE:			
	Round barrow 420m south west of Low Farm, G	arton	
DITE NAME:	Round barrow 420m south west of Low Farm, G Scheduled Monument	arton LIST ENTRY NUMBER:	1007857
SITE NAME: DESIGNATION:			1007857 Declining
SITE NAME: DESIGNATION: CONDITION:	Scheduled Monument	LIST ENTRY NUMBER:	
TITE NAME: DESIGNATION: CONDITION: PRINCIPAL VULNERABILITY:	Scheduled Monument Extensive significant problems	LIST ENTRY NUMBER: TREND:	Declining
SITE NAME: DESIGNATION: CONDITION: PRINCIPAL VULNERABILITY: DWNER TYPE:	Scheduled Monument Extensive significant problems Arable ploughing	LIST ENTRY NUMBER: TREND: NEW ENTRY?: CONTACT:	Declining No
SITE NAME: DESIGNATION: CONDITION: PRINCIPAL VULNERABILITY: DWNER TYPE: SITE NAME:	Scheduled Monument Extensive significant problems Arable ploughing Private	LIST ENTRY NUMBER: TREND: NEW ENTRY?: CONTACT:	Declining No
SITE NAME: DESIGNATION: CONDITION: PRINCIPAL VULNERABILITY: DWNER TYPE: SITE NAME: DESIGNATION:	Scheduled Monument Extensive significant problems Arable ploughing Private Round barrow 440m south west of Low Farm, Ga	LIST ENTRY NUMBER: TREND: NEW ENTRY?: CONTACT:	Declining No Jenny Lee 01904 601933
OWNER TYPE: SITE NAME: DESIGNATION: CONDITION: PRINCIPAL VULNERABILITY: OWNER TYPE: SITE NAME: DESIGNATION: CONDITION: PRINCIPAL VULNERABILITY:	Scheduled Monument Extensive significant problems Arable ploughing Private Round barrow 440m south west of Low Farm, Ga Scheduled Monument	LIST ENTRY NUMBER: TREND: NEW ENTRY?: CONTACT: arton LIST ENTRY NUMBER:	Declining No Jenny Lee 01904 601933 1007854
SITE NAME: DESIGNATION: CONDITION: PRINCIPAL VULNERABILITY: DWNER TYPE: SITE NAME: DESIGNATION: CONDITION: PRINCIPAL VULNERABILITY:	 Scheduled Monument Extensive significant problems Arable ploughing Private Round barrow 440m south west of Low Farm, Gain Scheduled Monument Extensive significant problems 	LIST ENTRY NUMBER: TREND: NEW ENTRY?: CONTACT: CONTACT: LIST ENTRY NUMBER: TREND:	Declining No Jenny Lee 01904 601933 1007854 Declining
SITE NAME: DESIGNATION: CONDITION: PRINCIPAL VULNERABILITY: OWNER TYPE: SITE NAME: DESIGNATION: CONDITION:	 Scheduled Monument Extensive significant problems Arable ploughing Private Round barrow 440m south west of Low Farm, Gas Scheduled Monument Extensive significant problems Arable ploughing 	LIST ENTRY NUMBER: TREND: CONTACT: CONTACT: LIST ENTRY NUMBER: TREND: NEW ENTRY?: CONTACT:	Declining No Jenny Lee 01904 601933 1007854 Declining No
SITE NAME: DESIGNATION: CONDITION: PRINCIPAL VULNERABILITY: OWNER TYPE: SITE NAME: DESIGNATION: CONDITION: PRINCIPAL VULNERABILITY: OWNER TYPE:	Scheduled Monument Extensive significant problems Arable ploughing Private Round barrow 440m south west of Low Farm, Gai Scheduled Monument Extensive significant problems Arable ploughing Private	LIST ENTRY NUMBER: TREND: CONTACT: CONTACT: LIST ENTRY NUMBER: TREND: NEW ENTRY?: CONTACT:	Declining No Jenny Lee 01904 601933 1007854 Declining No
SITE NAME: DESIGNATION: CONDITION: PRINCIPAL VULNERABILITY: OWNER TYPE: CONDITION: PRINCIPAL VULNERABILITY: OWNER TYPE: SITE NAME:	 Scheduled Monument Extensive significant problems Arable ploughing Private Round barrow 440m south west of Low Farm, Gain Scheduled Monument Extensive significant problems Arable ploughing Private Round barrow 450m south west of Low Farm, Gain 	LIST ENTRY NUMBER: TREND: NEW ENTRY?: CONTACT: CONTACT: LIST ENTRY NUMBER: TREND: NEW ENTRY?: CONTACT: CONTACT:	Declining No Jenny Lee 01904 601933 1007854 Declining No Jenny Lee 01904 601933
SITE NAME: DESIGNATION: CONDITION: PRINCIPAL VULNERABILITY: OWNER TYPE: SITE NAME: DESIGNATION: CONDITION: PRINCIPAL VULNERABILITY: OWNER TYPE: SITE NAME: DESIGNATION:	 Scheduled Monument Extensive significant problems Arable ploughing Private Round barrow 440m south west of Low Farm, Gainst Scheduled Monument Extensive significant problems Arable ploughing Private Round barrow 450m south west of Low Farm, Gainst Scheduled Monument Scheduled Monument Scheduled Monument Scheduled Monument Scheduled Monument 	ILST ENTRY NUMBER: TREND: CONTACT: CONTACT: ILST ENTRY NUMBER: AREVD: CONTACT: CONTACT: LIST ENTRY NUMBER:	Declining No Jenny Lee 01904 601933 1007854 Declining No Jenny Lee 01904 601933

PRIORITY CATEGORIES

Immediate risk of further rapid deterioration or loss of fabric; no А

Immediate risk of further rapid deterioration or loss of fabric; solution agreed but not yet В

implemented. C Slow decay; no solution agreed.

 D Slow decay; solution agreed but F not yet implemented.
 E Under repair or in fair to good repair, but no user identified; or under threat of vacancy with no obvious new user (applicable only to buildings capable of beneficial use) use).

Repair scheme in progress and (where applicable) end use or user identified; or functionally redundant buildings with new use agreed but not yet implemented.

NOTE Last year's priority category is shown in brackets (otherwise, New Entry is noted).

- CA Conservation Area LB Listed Building LPA Local Planning Authon NP National Park RPG Registered Park and 0 SM Scheduled Monumen UA Unitary Authority WHS World Heritage Site Conservation Area Listed Building Local Planning Authority National Park Registered Park and Garden Scheduled Monument

SITE NAME:	Pound harrow E00m couth cost of Low Form		
	Round barrow 500m south east of Low Farm, G		1000010
DESIGNATION:	Scheduled Monument	LIST ENTRY NUMBER:	1008810
	Extensive significant problems	TREND:	Declining
	Arable ploughing	NEW ENTRY?:	No
OWNER TYPE:	Private	CONTACT:	Jenny Lee 01904 601933
SITE NAME:	Round barrow 500m south of Low Farm, Garto	n	
DESIGNATION:	Scheduled Monument	LIST ENTRY NUMBER:	1009394
CONDITION:	Extensive significant problems	TREND:	Declining
PRINCIPAL VULNERABILITY:	Arable ploughing	NEW ENTRY?:	No
OWNER TYPE:	Private	CONTACT:	Jenny Lee 01904 601933
SITE NAME:	Round barrow 700m south of Low Farm, Garton	n	
DESIGNATION:	Scheduled Monument	LIST ENTRY NUMBER:	1007850
CONDITION:	Extensive significant problems	TREND:	Declining
PRINCIPAL VULNERABILITY:	Arable ploughing	NEW ENTRY ?:	No
OWNER TYPE:	Private	CONTACT:	Jenny Lee 01904 601933
SITE NAME:	Round barrow 700m south of Low Farm, Garton	n	
DESIGNATION:	Scheduled Monument	LIST ENTRY NUMBER:	1007855
CONDITION:	Extensive significant problems	TREND:	Declining
PRINCIPAL VULNERABILITY:	Arable ploughing	NEW ENTRY ?:	No
OWNER TYPE:	Private	CONTACT:	Jenny Lee 01904 601933
SITE NAME:	Round barrow 750m south of Low Farm, Garto	n	
DESIGNATION:	Scheduled Monument	LIST ENTRY NUMBER:	1007851
CONDITION:	Extensive significant problems	TREND:	Declining
PRINCIPAL VULNERABILITY:	Arable ploughing	NEW ENTRY?:	No
OWNER TYPE:	Private	CONTACT:	Jenny Lee 01904 601933
SITE NAME:	Linear earthwork running from the head of War settlement site, Garton / Sledmere / Wetwang	ren Dale towards Sle	dmere Field Farm and associated
DESIGNATION:	Scheduled Monument	LIST ENTRY NUMBER:	1007736
CONDITION:	Extensive significant problems	TREND:	Declining
PRINCIPAL VULNERABILITY:	Arable ploughing	NEW ENTRY?:	No
OWNER TYPE:	Private, multiple owners	CONTACT:	Jenny Lee 01904 601933
	mate, multiple owners		נכלוטט דטליוויא בפר טו אסי
SITE NAME:	Bowl barrow 550m north east of Goodmanham		
DESIGNATION:	Scheduled Monument	LIST ENTRY NUMBER:	1008933
CONDITION:	Generally unsatisfactory with major localised problems	TREND:	Unknown
PRINCIPAL VULNERABILITY:	Arable ploughing	NEW ENTRY?:	Yes
OWNER TYPE:	Private	CONTACT:	Nicola Brown 01904 601985
SITE NAME:	Bowl barrow 550m south west of Enthorpe Hou	use, Goodmanham	
DESIGNATION:	Scheduled Monument	LIST ENTRY NUMBER:	1008923
CONDITION:	Extensive significant problems	TREND:	Declining
PRINCIPAL VULNERABILITY:	Arable ploughing	NEW ENTRY?:	No

PRIORITY CATEGORIES

Immediate risk of further rapid deterioration or loss of fabric; no А

Immediate risk of further rapid deterioration or loss of fabric; solution agreed but not yet В

implemented. C Slow decay; no solution agreed.

 D Slow decay; solution agreed but F not yet implemented.
 E Under repair or in fair to good repair, but no user identified; or under threat of vacancy with no obvious new user (applicable only to buildings capable of beneficial use) use).

Repair scheme in progress and (where applicable) end use or user identified; or functionally redundant buildings with new use agreed but not yet implemented.

NOTE Last year's priority category is shown in brackets (otherwise, New Entry is noted).

- CA Conservation Area LB Listed Building LPA Local Planning Authon NP National Park RPG Registered Park and 0 SM Scheduled Monumen UA Unitary Authority WHS World Heritage Site Conservation Area Listed Building Local Planning Authority National Park Registered Park and Garden Scheduled Monument

SITE NAME:	Bowl barrow 1000m north east of Goodm	hanham Wold Farm, Goodm	anham
DESIGNATION:	Scheduled Monument	LIST ENTRY NUMBER:	1008934
CONDITION:	Extensive significant problems	TREND:	Declining
PRINCIPAL VULNERABILITY:	Arable ploughing	NEW ENTRY?:	No
OWNER TYPE:	Private	CONTACT:	Nicola Brown 01904 601985
ITE NAME:	Round barrow 730m NNW of Goodmanh	nam Wold Farm, Goodmanh	am
DESIGNATION:	Scheduled Monument	LIST ENTRY NUMBER:	1007328
CONDITION:	Extensive significant problems	TREND:	Unknown
PRINCIPAL VULNERABILITY:	Arable ploughing	NEW ENTRY?:	No
OWNER TYPE:	Private	CONTACT:	Jenny Lee 01904 601933
ITE NAME:	Twelve bowl barrows 800m north of Goo	odmanham Wold Farm, Goo	dmanham
DESIGNATION:	Scheduled Monument	LIST ENTRY NUMBER:	1007642
CONDITION:	Extensive significant problems	TREND:	Declining
PRINCIPAL VULNERABILITY:	Arable ploughing	NEW ENTRY?:	No
OWNER TYPE:	Private	CONTACT:	Jenny Lee 01904 601933
SITE NAME:	Bowl barrow on Huggate Wold, 840m EN	E of Watermanhole Reserve	oir, Huggate
DESIGNATION:	Scheduled Monument	LIST ENTRY NUMBER:	1013860
CONDITION:	Extensive significant problems	TREND:	Declining
PRINCIPAL VULNERABILITY:	Arable ploughing	NEW ENTRY?:	No
OWNER TYPE:	Private	CONTACT:	Jenny Lee 01904 601933
ITE NAME:	Round barrow 240m south west of High E	Barn Farm, Huggate	
DESIGNATION:	Scheduled Monument	LIST ENTRY NUMBER:	1012491
CONDITION:	Extensive significant problems	TREND:	Declining
PRINCIPAL VULNERABILITY:	Arable ploughing	NEW ENTRY?:	No
OWNER TYPE:	Private	CONTACT:	Nicola Brown 01904 601985
ITE NAME:	Round barrow 320m south west of High E	Barn Farm, Huggate	
DESIGNATION:	Scheduled Monument	LIST ENTRY NUMBER:	1012479
CONDITION:	Extensive significant problems	TREND:	Declining
PRINCIPAL VULNERABILITY:	Arable ploughing	NEW ENTRY?:	No
OWNER TYPE:	Private	CONTACT:	Nicola Brown 01904 601985
ITE NAME:	Round barrow 390m south west of High E	Barn Farm, Huggate	
DESIGNATION:	Scheduled Monument	LIST ENTRY NUMBER:	1012489
CONDITION:	Extensive significant problems	TREND:	Declining
PRINCIPAL VULNERABILITY:	Arable ploughing	NEW ENTRY?:	No
OWNER TYPE:	Private	CONTACT:	Nicola Brown 01904 601985
SITE NAME:	Sections of linear boundary dyke in Cow I	Dale Plantation, Rabbit Dale	and Oxland Plantation, Huggate
DESIGNATION:	Scheduled Monument	LIST ENTRY NUMBER:	1015570
CONDITION:	Extensive significant problems	TREND:	Declining
PRINCIPAL VULNERABILITY:	Arable ploughing	NEW ENTRY?:	No

PRIORITY CATEGORIES

Immediate risk of further rapid deterioration or loss of fabric; no А

Immediate risk of further rapid deterioration or loss of fabric; solution agreed but not yet В

implemented. C Slow decay; no solution agreed.

 D Slow decay; solution agreed but F not yet implemented.
 E Under repair or in fair to good repair, but no user identified; or under threat of vacancy with no obvious new user (applicable only to buildings capable of beneficial use) use).

Repair scheme in progress and (where applicable) end use or user identified; or functionally redundant buildings with new use agreed but not yet implemented.

NOTE Last year's priority category is shown in brackets (otherwise, New Entry is noted).

- CA Conservation Area LB Listed Building LPA Local Planning Authon NP National Park RPG Registered Park and 0 SM Scheduled Monumen UA Unitary Authority WHS World Heritage Site Conservation Area Listed Building Local Planning Authority National Park Registered Park and Garden Scheduled Monument

SITE NAME:	Two bowl barrows on Huggate Wold, 600m north	west of Horsedale	Plantation, Huggate
DESIGNATION:	Scheduled Monument	LIST ENTRY NUMBER:	1013855
CONDITION:	Extensive significant problems	TREND:	Declining
PRINCIPAL VULNERABILITY:	Arable ploughing	NEW ENTRY?:	No
OWNER TYPE:	Private	CONTACT:	Jenny Lee 01904 601933
SITE NAME:	Shaw Fosse moated site, Humbleton		
DESIGNATION:	Scheduled Monument	LIST ENTRY NUMBER:	1007847
CONDITION:	Generally satisfactory but with significant localised problems	TREND:	Stable
PRINCIPAL VULNERABILITY:	Scrub/tree growth	NEW ENTRY?:	No
OWNER TYPE:	Private	CONTACT:	Jane Jackson 01904 601880
SITE NAME:	Nunnery Hill and adjacent earthworks, Little Kelk,	Kelk	
DESIGNATION:	Scheduled Monument	LIST ENTRY NUMBER:	1005202
CONDITION:	Extensive significant problems	TREND:	Declining
PRINCIPAL VULNERABILITY:	Arable ploughing	NEW ENTRY?:	No
OWNER TYPE:	Private	CONTACT:	Nicola Brown 01904 601985
SITE NAME:	Gallows Hill round barrow, Kilham		
DESIGNATION:	Scheduled Monument	LIST ENTRY NUMBER:	1016737
CONDITION:	Extensive significant problems	TREND:	Declining
PRINCIPAL VULNERABILITY:	Arable ploughing	NEW ENTRY?:	No
OWNER TYPE:	Private	CONTACT:	Jane Jackson 01904 601880
SITE NAME:	Iron Age barrow cemetery, Kilham		
DESIGNATION:	Scheduled Monument	LIST ENTRY NUMBER:	1005208
CONDITION:	Extensive significant problems	TREND:	Declining
PRINCIPAL VULNERABILITY:	Metal detecting - unlicensed	NEW ENTRY ?:	No
OWNER TYPE:	Private	CONTACT:	Jane Jackson 01904 601880
SITE NAME:	Round barrow 350m south east of Fordham Farm,	Kirby Underdale	
DESIGNATION:	Scheduled Monument	LIST ENTRY NUMBER:	1013165
CONDITION:	Extensive significant problems	TREND:	Stable
PRINCIPAL VULNERABILITY:	Arable ploughing	NEW ENTRY?:	No
OWNER TYPE:	Private	CONTACT:	Jane Jackson 01904 601880
SITE NAME:	Round barrow 500m south east of Painsthorpe We	old Cottages, Kirby	⁷ Underdale
DESIGNATION:	Scheduled Monument	LIST ENTRY NUMBER:	1008347
CONDITION:	Generally unsatisfactory with major localised problems	TREND:	Declining
PRINCIPAL VULNERABILITY:	Arable clipping	NEW ENTRY?:	No
OWNER TYPE:	Private	CONTACT:	Nicola Brown 01904 601985
SITE NAME:	Round barrow 850m north east of Wayrham Farm	n, Kirby Underdale	
DESIGNATION:	Scheduled Monument	LIST ENTRY NUMBER:	1008351
	Enternation of the State of Linear	TREND:	Declining
CONDITION:	Extensive significant problems		U
CONDITION: PRINCIPAL VULNERABILITY:	Arable ploughing	NEW ENTRY?:	No

PRIORITY CATEGORIES

Immediate risk of further rapid deterioration or loss of fabric; no А

Immediate risk of further rapid deterioration or loss of fabric; solution agreed but not yet В

implemented. C Slow decay; no solution agreed.

 D Slow decay; solution agreed but F not yet implemented.
 E Under repair or in fair to good repair, but no user identified; or under threat of vacancy with no obvious new user (applicable only to buildings capable of beneficial use) use).

Repair scheme in progress and (where applicable) end use or user identified; or functionally redundant buildings with new use agreed but not yet implemented.

NOTE Last year's priority category is shown in brackets (otherwise, New Entry is noted).

ABBREVIATIONS

CA Conservation Area LB Listed Building LPA Local Planning Authon NP National Park RPG Registered Park and 0 SM Scheduled Monumen UA Unitary Authority WHS World Heritage Site

- Conservation Area Listed Building Local Planning Authority National Park Registered Park and Garden Scheduled Monument

SITE NAME:	Round barrow 900m north east of Wayrham Farm	, Kirby Underdale	
DESIGNATION:	Scheduled Monument	LIST ENTRY NUMBER:	1008362
CONDITION:	Extensive significant problems	TREND:	Declining
PRINCIPAL VULNERABILITY:	Arable ploughing	NEW ENTRY?:	No
OWNER TYPE:	Private	CONTACT:	Jenny Lee 01904 601933
SITE NAME:	Round barrow south east of South Wold Farm, Ki	rby Underdale	
DESIGNATION:	Scheduled Monument	LIST ENTRY NUMBER:	1009384
CONDITION:	Generally satisfactory but with significant localised problems	TREND:	Declining
PRINCIPAL VULNERABILITY:	Arable clipping	NEW ENTRY?:	No
OWNER TYPE:	Private	CONTACT:	Jane Jackson 01904 601880
SITE NAME:	Section of linear boundary dyke 390m west of Sour	th Wold Farm, Kirt	by Underdale
DESIGNATION:	Scheduled Monument	LIST ENTRY NUMBER:	1015610
CONDITION:	Generally unsatisfactory with major localised problems	TREND:	Declining
PRINCIPAL VULNERABILITY:	Arable ploughing	NEW ENTRY?:	No
OWNER TYPE:	Private	CONTACT:	Jenny Lee 01904 601933
SITE NAME:	Moated site at Metham Hall Farm, Laxton		
DESIGNATION:	Scheduled Monument	LIST ENTRY NUMBER:	1007972
CONDITION:	Generally unsatisfactory with major localised problems	TREND:	Declining
PRINCIPAL VULNERABILITY:	Scrub/tree growth	NEW ENTRY?:	No
OWNER TYPE:	Private	CONTACT:	Jane Jackson 01904 601880
SITE NAME:	Moated site 100m north of Parkhouse Farm, Lecor	nfield	
DESIGNATION:	Scheduled Monument	LIST ENTRY NUMBER:	1008292
CONDITION:	Generally satisfactory but with significant localised problems	TREND:	Declining
PRINCIPAL VULNERABILITY:	Scrub/tree growth	NEW ENTRY?:	No
OWNER TYPE:	Private	CONTACT:	Jane Jackson 01904 601880
SITE NAME:	Moated site 550m south east of Scorborough Hall,	Leconfield	
DESIGNATION:	Scheduled Monument	LIST ENTRY NUMBER:	1016250
CONDITION:	Generally unsatisfactory with major localised problems	TREND:	Stable
PRINCIPAL VULNERABILITY:	Scrub/tree growth	NEW ENTRY?:	No
OWNER TYPE:	Private	CONTACT:	Jane Jackson 01904 601880
SITE NAME:	Moated site of Leconfield Castle, Leconfield		
DESIGNATION:	Scheduled Monument	LIST ENTRY NUMBER:	1007949
CONDITION:	Generally satisfactory but with significant localised problems	TREND:	Declining
	Drainage/dewatering	NEW ENTRY ?:	No
PRINCIPAL VULNERABILITY:	Di allager dewatering		
PRINCIPAL VULNERABILITY:	Private	CONTACT:	Jane Jackson 01904 601880

PRIORITY CATEGORIES

Immediate risk of further rapid deterioration or loss of fabric; no А

- Immediate risk of further rapid deterioration or loss of fabric; solution agreed but not yet В
- implemented. C Slow decay; no solution agreed.

 D Slow decay; solution agreed but F not yet implemented.
 E Under repair or in fair to good repair, but no user identified; or under threat of vacancy with no obvious new user (applicable only to buildings capable of beneficial use) use).

Repair scheme in progress and (where applicable) end use or user identified; or functionally redundant buildings with new use agreed but not yet implemented.

NOTE Last year's priority category is shown in brackets (otherwise, New Entry is noted).

- CA Conservation Area LB Listed Building LPA Local Planning Authon NP National Park RPG Registered Park and 0 SM Scheduled Monumen UA Unitary Authority WHS World Heritage Site
- Conservation Area Listed Building Local Planning Authority National Park Registered Park and Garden Scheduled Monument

SITE NAME:	Hayholme moated site, Leven		
DESIGNATION:	Scheduled Monument	LIST ENTRY NUMBER:	1008043
CONDITION:	Generally unsatisfactory with major localised problems	TREND:	Declining
PRINCIPAL VULNERABILITY:	Scrub/tree growth	NEW ENTRY?:	No
OWNER TYPE:	Private	CONTACT:	Nicola Brown 01904 601985
SITE NAME:	Hall Garth motte and bailey, Lockington		
DESIGNATION:	Scheduled Monument, part in CA	LIST ENTRY NUMBER:	1021289
CONDITION:	Generally satisfactory but with significant localised problems	TREND:	Unknown
PRINCIPAL VULNERABILITY:	Dewatering	NEW ENTRY?:	No
OWNER TYPE:	Private	CONTACT:	Jenny Lee 01904 601933
SITE NAME:	Cleaving Hall moated site, Londesborough		
DESIGNATION:	Scheduled Monument	LIST ENTRY NUMBER:	1007817
CONDITION:	Extensive significant problems	TREND:	Declining
PRINCIPAL VULNERABILITY:	Arable ploughing	NEW ENTRY?:	No
OWNER TYPE:	Private	CONTACT:	Nicola Brown 01904 601985
SITE NAME:	Bowl barrow 100m north east of High Wold Farm,	Market Weighton	
DESIGNATION:	Scheduled Monument	LIST ENTRY NUMBER:	1013672
CONDITION:	Extensive significant problems	TREND:	Declining
PRINCIPAL VULNERABILITY:	Arable ploughing	NEW ENTRY?:	No
OWNER TYPE:	Private	CONTACT:	Jenny Lee 01904 601933
SITE NAME:	Bowl barrow 110m east of High Wold Farm, Marke	et Weighton	
DESIGNATION:	Scheduled Monument	LIST ENTRY NUMBER:	1012091
CONDITION:	Extensive significant problems	TREND:	Declining
PRINCIPAL VULNERABILITY:	Arable ploughing	NEW ENTRY?:	No
OWNER TYPE:	Private	CONTACT:	Jenny Lee 01904 601933
SITE NAME:	Bowl barrow 200m south east of High Wold Farm,	Market Weighton	
DESIGNATION:	Scheduled Monument	LIST ENTRY NUMBER:	1012092
CONDITION:	Extensive significant problems	TREND:	Declining
PRINCIPAL VULNERABILITY:	Arable ploughing	NEW ENTRY?:	No
OWNER TYPE:	Private	CONTACT:	Jenny Lee 01904 601933
SITE NAME:	Bowl barrow 320m north east of High Wold Farm,	Market Weighton	
DESIGNATION:	Scheduled Monument	LIST ENTRY NUMBER:	1012090
CONDITION:	Extensive significant problems	TREND:	Declining
PRINCIPAL VULNERABILITY:	Arable ploughing	NEW ENTRY?:	No
OWNER TYPE:	Private	CONTACT:	Jenny Lee 01904 601933
SITE NAME:	Bowl barrow 400m south of High Wold Farm, Mar	ket Weighton	
DESIGNATION:	Scheduled Monument	LIST ENTRY NUMBER:	1012100
CONDITION:	Extensive significant problems	TREND:	Declining
PRINCIPAL VULNERABILITY:	Arable ploughing	NEW ENTRY?:	No
OWNER TYPE:	Private	CONTACT:	Jenny Lee 01904 601933

PRIORITY CATEGORIES

Immediate risk of further rapid deterioration or loss of fabric; no А

Immediate risk of further rapid deterioration or loss of fabric; solution agreed but not yet В

implemented. C Slow decay; no solution agreed.

 D Slow decay; solution agreed but F not yet implemented.
 E Under repair or in fair to good repair, but no user identified; or under threat of vacancy with no obvious new user (applicable only to buildings capable of beneficial use) use).

Repair scheme in progress and (where applicable) end use or user identified; or functionally redundant buildings with new use agreed but not yet implemented.

NOTE Last year's priority category is shown in brackets (otherwise, New Entry is noted).

- CA Conservation Area LB Listed Building LPA Local Planning Authon NP National Park RPG Registered Park and 0 SM Scheduled Monumen UA Unitary Authority WHS World Heritage Site

 - Conservation Area Listed Building Local Planning Authority National Park Registered Park and Garden Scheduled Monument

SITE NAME:	RESHIRE / EAST RIDING OF YORKSHIRE (UA)	nm Market \A/-:-ke-	
	Bowl barrow 450m north east of High Wold Fa	rm, Market vveignton	
DESIGNATION:	Scheduled Monument		1014256
	Extensive significant problems	TREND:	Declining
	Arable ploughing	NEW ENTRY?:	No
OWNER TYPE:	Private	CONTACT:	Jenny Lee 01904 601933
SITE NAME:	Bowl barrow 450m north of High Wold Farm, 1	1arket Weighton	
DESIGNATION:	Scheduled Monument	LIST ENTRY NUMBER:	1012089
CONDITION:	Extensive significant problems	TREND:	Declining
PRINCIPAL VULNERABILITY:	Arable ploughing	NEW ENTRY?:	No
OWNER TYPE:	Private	CONTACT:	Jenny Lee 01904 601933
SITE NAME:	Bowl barrow 550m north of High Wold Farm, I	1arket Weighton	
DESIGNATION:	Scheduled Monument	LIST ENTRY NUMBER:	1012088
CONDITION:	Extensive significant problems	TREND:	Declining
PRINCIPAL VULNERABILITY:	Arable ploughing	NEW ENTRY?:	No
OWNER TYPE:	Private	CONTACT:	Jenny Lee 01904 601933
SITE NAME:	Six bowl barrows 300m north east of High Wol	d Farm, Market Weig	hton
DESIGNATION:	Scheduled Monument	LIST ENTRY NUMBER:	1007501
CONDITION:	Extensive significant problems	TREND:	Declining
PRINCIPAL VULNERABILITY:	Arable ploughing	NEW ENTRY?:	No
OWNER TYPE:	Private	CONTACT:	Jenny Lee 01904 601933
SITE NAME:	Four bowl barrows 450m south east of High W	old Farm, Market We	ighton / Sancton
DESIGNATION:	Scheduled Monument	LIST ENTRY NUMBER:	1012103
CONDITION:	Extensive significant problems	TREND:	Declining
PRINCIPAL VULNERABILITY:	Arable ploughing	NEW ENTRY?:	No
OWNER TYPE:	Private	CONTACT:	Jenny Lee 01904 601933
SITE NAME:	Bowl barrow 340m south east of Watermanhol	e Reservoir, Millingtor	า
DESIGNATION:	Scheduled Monument	LIST ENTRY NUMBER:	1013865
CONDITION:	Extensive significant problems	TREND:	Declining
PRINCIPAL VULNERABILITY:	Arable ploughing	NEW ENTRY?:	No
OWNER TYPE:	Private	CONTACT:	Nicola Brown 01904 601985
SITE NAME:	Dane's Graves, Nafferton / Kilham		
DESIGNATION:	Scheduled Monument	LIST ENTRY NUMBER:	1005230
CONDITION:	Generally unsatisfactory with major localised problems	TREND:	Declining
PRINCIPAL VULNERABILITY:	Dumping	NEW ENTRY?:	No
OWNER TYPE:	Private	CONTACT:	Jenny Lee 01904 601933
SITE NAME:	Five round barrows 750m south east of Newba	d Lodge, Newbald	
DESIGNATION:	Scheduled Monument	LIST ENTRY NUMBER:	1007325
CONDITION:	Extensive significant problems	TREND:	Declining
PRINCIPAL VULNERABILITY:	Arable ploughing	NEW ENTRY?:	No

PRIORITY CATEGORIES

Immediate risk of further rapid deterioration or loss of fabric; no А

Immediate risk of further rapid deterioration or loss of fabric; solution agreed but not yet В implemented.

C Slow decay; no solution agreed.

 D Slow decay; solution agreed but F not yet implemented.
 E Under repair or in fair to good repair, but no user identified; or under threat of vacancy with no obvious new user (applicable only to buildings capable of beneficial use) use).

Repair scheme in progress and (where applicable) end use or user identified; or functionally redundant buildings with new use agreed but not yet implemented.

NOTE Last year's priority category is shown in brackets (otherwise, New Entry is noted).

ABBREVIATIONS

- CA Conservation Area LB Listed Building LPA Local Planning Authon NP National Park RPG Registered Park and 0 SM Scheduled Monumen UA Unitary Authority WHS World Heritage Site Conservation Area Listed Building Local Planning Authority National Park Registered Park and Garden Scheduled Monument

14

SITE NAME:	Round barrow 400m south west of Newbald Lodg	ge, Newbald	
DESIGNATION:	Scheduled Monument	LIST ENTRY NUMBER:	1011654
CONDITION:	Extensive significant problems	TREND:	Declining
PRINCIPAL VULNERABILITY:	Arable ploughing	NEW ENTRY?:	No
OWNER TYPE:	Private	CONTACT:	Jenny Lee 01904 601933
SITE NAME:	Round barrow 620m south east of Newbald Lodg	e, Newbald	
DESIGNATION:	Scheduled Monument	LIST ENTRY NUMBER:	1007323
CONDITION:	Extensive significant problems	TREND:	Declining
PRINCIPAL VULNERABILITY:	Arable ploughing	NEW ENTRY?:	No
OWNER TYPE:	Private	CONTACT:	Jenny Lee 01904 601933
SITE NAME:	Round barrow 700m north east of Littlewood Loo	lge, Newbald	
DESIGNATION:	Scheduled Monument	LIST ENTRY NUMBER:	1007353
CONDITION:	Extensive significant problems	TREND:	Declining
PRINCIPAL VULNERABILITY:	Arable ploughing	NEW ENTRY?:	No
OWNER TYPE:	Private	CONTACT:	Jenny Lee 01904 601933
SITE NAME:	Bowl barrow 610m east of Blanch Farm, North D	alton	
DESIGNATION:	Scheduled Monument	LIST ENTRY NUMBER:	1013460
CONDITION:	Extensive significant problems	TREND:	Declining
PRINCIPAL VULNERABILITY:	Arable ploughing	NEW ENTRY?:	No
OWNER TYPE:	Private	CONTACT:	Nicola Brown 01904 601985
SITE NAME:	Paull Point Battery, coastal artillery battery and Su	bmarine Mining Esta	blishment, Paull
DESIGNATION:	Scheduled Monument, LB grade II, part in CA	LIST ENTRY NUMBER:	1020425
CONDITION:	Generally unsatisfactory with major localised problems	TREND:	Declining
PRINCIPAL VULNERABILITY:	Coastal erosion	NEW ENTRY?:	No
OWNER TYPE:	Private	CONTACT:	Jenny Lee 01904 601933
ITE NAME:	Paull Holme moated site and tower, Paull		
DESIGNATION:	Scheduled Monument and Listed Building grade I	LIST ENTRY NUMBER:	1007875 and 1366242
CONDITION:	Optimal/generally satisfactory	TREND:	Stable
PRINCIPAL VULNERABILITY:	Drainage/dewatering	NEW ENTRY?:	No
OWNER TYPE:	Private	CONTACT:	Giles Proctor 01904 601981
ITE NAME:	Roman villa site, Rudston		
DESIGNATION:	Scheduled Monument	LIST ENTRY NUMBER:	1005222
CONDITION:	Extensive significant problems	TREND:	Declining
PRINCIPAL VULNERABILITY:	Arable ploughing	NEW ENTRY?:	No
OWNER TYPE:	Private	CONTACT:	Jane Jackson 01904 601880
SITE NAME:	Rudston Beacon and round barrows to east, Ruds	ton	
DESIGNATION:	Scheduled Monument	LIST ENTRY NUMBER:	1005231
CONDITION:	Extensive significant problems	TREND:	Declining
PRINCIPAL VULNERABILITY:	Arable ploughing	NEW ENTRY?:	No
	Private	CONTACT:	Jenny Lee 01904 601933
OWNER TYPE:	Frivale		Jenny Lee 01704 001755

PRIORITY CATEGORIES

Immediate risk of further rapid deterioration or loss of fabric; no А

Immediate risk of further rapid deterioration or loss of fabric; solution agreed but not yet В

implemented. C Slow decay; no solution agreed.

 D Slow decay; solution agreed but F not yet implemented.
 E Under repair or in fair to good repair, but no user identified; or under threat of vacancy with no obvious new user (applicable only to buildings capable of beneficial use) use).

Repair scheme in progress and (where applicable) end use or user identified; or functionally redundant buildings with new use agreed but not yet implemented.

NOTE Last year's priority category is shown in brackets (otherwise, New Entry is noted).

- CA Conservation Area LB Listed Building LPA Local Planning Authon NP National Park RPG Registered Park and 0 SM Scheduled Monumen UA Unitary Authority WHS World Heritage Site
 - Conservation Area Listed Building Local Planning Authority National Park Registered Park and Garden Scheduled Monument

SITE NAME:	Skipsea Castle: 11th century motte and bailey castle and inland harbour, Skipsea				
DESIGNATION:	Scheduled Monument	LIST ENTRY NUMBER:	1011212		
CONDITION:	Generally satisfactory but with significant localised problems	TREND:	Declining		
PRINCIPAL VULNERABILITY:	Drainage/dewatering	NEW ENTRY?:	No		
OWNER TYPE:	Private	CONTACT:	Jane Jackson 01904 601880		
SITE NAME:	Moated site, fishponds and associated earthworks a	it Manor House, Sk	kirpenbeck		
DESIGNATION:	Scheduled Monument	LIST ENTRY NUMBER:	1015614		
CONDITION:	Generally satisfactory but with significant localised problems	TREND:	Declining		
PRINCIPAL VULNERABILITY:	Drainage/dewatering	NEW ENTRY?:	No		
OWNER TYPE:	Private	CONTACT:	Nicola Brown 01904 601985		
SITE NAME:	Round barrow 1300m east of Life Hill, Sledmere				
DESIGNATION:	Scheduled Monument	LIST ENTRY NUMBER:	1007858		
CONDITION:	Extensive significant problems	TREND:	Declining		
PRINCIPAL VULNERABILITY:	Arable ploughing	NEW ENTRY?:	No		
OWNER TYPE:	Private	CONTACT:	Jenny Lee 01904 601933		
SITE NAME:	Round barrow 1400m east of Life Hill, Sledmere				
DESIGNATION:	Scheduled Monument	LIST ENTRY NUMBER:	1007859		
CONDITION:	Extensive significant problems	TREND:	Declining		
PRINCIPAL VULNERABILITY:	Arable ploughing	NEW ENTRY?:	No		
OWNER TYPE:	Private	CONTACT:	Jenny Lee 01904 601933		
SITE NAME:	Round barrow 1650m east of Life Hill, Sledmere				
DESIGNATION:	Scheduled Monument	LIST ENTRY NUMBER:	1007860		
CONDITION:	Extensive significant problems	TREND:	Declining		
PRINCIPAL VULNERABILITY:	Arable ploughing	NEW ENTRY ?:	No		
OWNER TYPE:	Private	CONTACT:	Jenny Lee 01904 601933		
SITE NAME:	Moated site at St Lois Farm, Sutton upon Derwent				
DESIGNATION:	Scheduled Monument	LIST ENTRY NUMBER:	1007818		
CONDITION:	Generally satisfactory but with significant localised problems	TREND:	Declining		
PRINCIPAL VULNERABILITY:	Drainage/dewatering	NEW ENTRY?:	No		
OWNER TYPE:	Private	CONTACT:	Jane Jackson 01904 601880		
SITE NAME:	Willy Howe round barrow, Thwing / Burton Flemin	ng			
DESIGNATION:	Scheduled Monument	LIST ENTRY NUMBER:	1008040		
CONDITION:	Generally satisfactory but with significant localised problems	TREND:	Improving		
PRINCIPAL VULNERABILITY:	Scrub/tree growth	NEW ENTRY?:	No		
OWNER TYPE:	Private	CONTACT:	Jenny Lee 01904 601933		

PRIORITY CATEGORIES

Immediate risk of further rapid deterioration or loss of fabric; no А

- Immediate risk of further rapid deterioration or loss of fabric; solution agreed but not yet В
- implemented. C Slow decay; no solution agreed.

 D Slow decay; solution agreed but F not yet implemented.
 E Under repair or in fair to good repair, but no user identified; or under threat of vacancy with no obvious new user (applicable only to buildings capable of beneficial use) use).

Repair scheme in progress and (where applicable) end use or user identified; or functionally redundant buildings with new use agreed but not yet implemented.

NOTE Last year's priority category is shown in brackets (otherwise, New Entry is noted).

- CA Conservation Area LB Listed Building LPA Local Planning Authon NP National Park RPG Registered Park and 0 SM Scheduled Monumen UA Unitary Authority WHS World Heritage Site Conservation Area Listed Building Local Planning Authority National Park Registered Park and Garden Scheduled Monument

STE NAME: Bowl barrow 760m NNE of Farberry Garth Farm, Water DESIGNATION: Scheduled Monument LET ENTRY NUMBER: 1013465 CONDITION: Extensive significant problems TREND. Declining RINOLIZA ULINERABILITY: Arable ploughing NEW ENTRY: No OWNER TYPE: Private Round barrow 100m south west of Cobdale Farm, Water DESIGNATION: Scheduled Monument LST ENTRY NUMBER: 1011895 CONDITION: Scheduled Monument LST ENTRY NUMBER: 1011895 CONDITION: Extensive significant problems TEEND: Declining RINOLIZA ULINERABILITY: Arable ploughing NEW ENTRY: No OWNER TYPE: Private CONTIGON: NEW ENTRY: No OWNER TYPE: Private Round barrow 400m north west of Cobdale Farm, Water Scheduled Monument LST ENTRY NUMBER: 1012508 STE NAME: Round barrow 400m north west of Cobdale Farm, Water Scheduled Monument LST ENTRY NUMBER: 1012508 STE NAME: Round barrow 400m north west of Cobdale Farm, Water Scheduled Monument LST ENTRY NUMBER: 1012508 STE NAME: Round barrow 400m north west of Cobdale Farm, Water Scheduled Monument LST ENTRY NUMBER: 1012508 STE NAME: Round barrow 400m north west of Cobdale Farm, Water Scheduled Monument LST ENTRY NUMBER: 1012508 STE NAME: Round barrow 400m north west of Cobdale Farm, Water Scheduled Monument LST ENTRY NUMBER: 1012508 STE NAME: Round barrow 450m north east of Blanch Farm, Water Scheduled Monument LST ENTRY NUMBER: 1012508 STE NAME: Round barrow 450m north east of Blanch Farm, Water Scheduled Monument LST ENTRY NUMBER: 1011906 CONDITION: Extensive significant problems TEEND: Declining RINOLIZA ULINERABILITY: Arable ploughing NEW ENTRY: No Scheduled Monument LST ENTRY NUMBER: 1011906 CONDITION: Extensive significant problems Scheduled Monument LST ENTRY NUMBER: 1011906 CONDITION: Extensive significant problems Scheduled Monument LST ENTRY NUMBER: 1011906 CONDITION: Extensive significant problems Scheduled Monument LST ENTRY NUMBER: 101180 CONDITION: Extensive significant problems Scheduled Monument LST ENTRY NUMBER: 101180 CONDITION: Extensive significant problems Scheduled Monument LST ENTRY NUMBER: 101180 CONDITION: Ext	SITE NAME:	Heavy Anti-aircraft gunsite, 350m west of Butt Far	m, Walkington	
problemsproblemsmap of managementmap of managementmap of managementmap of managementNoprovesPrivateCovertACL:Jenny Lee 01904 601933provesBow barrow 170m north west of Farberry Garth Farm, WarterJona 1994 601934provesScheduled MonumentINTERNITY NUMBER1013471provesScheduled MonumentINTERNITY NUMBER1013471provesArabe ploughingNoVOTTYNNoprovesScheduled MonumentUST CHTYN NUMBER1013456provesScheduled MonumentUST CHTYN NUMBER1013456provesScheduled MonumentUST CHTYN NUMBER1013456provesScheduled MonumentUST CHTYN NUMBERNoprovesScheduled MonumentUST CHTYN NUMBER1013456provesPrivateCONTACT:Nicola Brown 01904 601985provesPrivateCONTACT:Nicola Brown 01904 601985provesPrivateCONTACT:Nicola Brown 01904 601985provesPrivateCONTACT:Nicola Brown 01904 601985provesPrivateCONTACT:Nicola Brown 01904 601985provesScheduled MonumentUST ENTITY NUMBER101365provesScheduled MonumentUST ENTITYNoprovesPrivateCONTACT:Nicola Brown 01904 601985provesScheduled MonumentUST ENTITYNoprovesScheduled MonumentUST ENTITYNoprovesScheduled MonumentIST ENTITYNo <th>DESIGNATION:</th> <th>Scheduled Monument</th> <th>LIST ENTRY NUMBER:</th> <th>1019186</th>	DESIGNATION:	Scheduled Monument	LIST ENTRY NUMBER:	1019186
XMMENTPP:PrivateCMNTACT:Jenny Lee 01904 601933HTT MAPC:Sole duried MonumentUST EMTRY NAMERS:1013471XERRAMINAScheduled MonumentVETEMTRY NAMERS:DeclinigXMMENTP:Kable ploughingNOW INTER:NoXMMENTP:Able ploughingCONTACT:No all Brown 01004 601985XMMENTP:Scheduled MonumentUST EMTRY NAMERS:1013456XMMENTP:Scheduled MonumentUST EMTRY NAMERS:1013456XMMENTP:Scheduled MonumentUST EMTRY NAMERS:NoXMMENTP:Scheduled MonumentUST EMTRY NAMERS:NoXMMENTP:Anabie ploughingNew YMTR:NoXMMENTP:Scheduled MonumentUST EMTRY NAMERS:NoXMMENTP:Scheduled MonumentUST EMTRY:NoXMMENTP:PrivateOMITACT:NoXMMENTP:Anabie ploughingNONoXMMENTP:Anabie ploughingNONoXMMENTP:Anabie ploughingNONoXMMENTP:Anabie ploughingNONoXMMENTP:Anabie ploughingNONoXMMENTP:Anabie ploughingNONoXMMENTP:Anabie ploughingNONoX	CONDITION:		TREND:	Improving
Bowl barrow 170m north west of Farberry Garth Farm. Warter Instrument Instrument DEGRMATION Scheduled Monument UIS TMITAY NAMEDS 1013471 CORRENT VA. Arable ploughing New MATHYR No MIRICIPAL VALABEAGUITY Arable ploughing New MATHYR No Scheduled Monument UIS TMITAY NAMEDS 1013456 1013456 Scheduled Monument UIS TMITAY NAMEDS 1013465 1013465 Scheduled Monument UIS FMITAY NAMEDS 1013	PRINCIPAL VULNERABILITY:	Deterioration - in need of management	NEW ENTRY?:	No
BelGANTERALScheduled MonumentList ENTRY NUMBER(013471)COUNTERSExtensive significant problemsIMENDDecliningStandard VULUERBAREITYArable ploughingNEW BATRONNo.oStandard VULUERBAREITYArable ploughingUT UTYY NUMBER1013456Scheduled MonumentUE UTYYY NUMBER1013456Scheduled MonumentUE UTYYY NUMBER1013456Scheduled MonumentUE UTYYY NUMBER1013456Scheduled MonumentUE UTYYY NUMBERNoScheduled MonumentUE UTYYY NUMBERNoScheduled MonumentUE TYYY NUMBER1013456Scheduled MonumentUET STAYT NUMBER1013456Scheduled MonumentUET STAYT NUMBER1013465Scheduled MonumentUET STAYT NUMBER1013465Scheduled MonumentUET STAYT NUMBER1013465Scheduled MonumentUET STAYT NUMBERNoScheduled Monume	OWNER TYPE:	Private	CONTACT:	Jenny Lee 01904 601933
CONDITION:Extensive significant problemsTHEND:DeckningRENCEAL VULNERABULTY:Arable ploughingNEW DATTAY:NoRENCEAL VULNERABULTY:FrivateCONTAC::Nicola Brown 01904 601985BILE NAME:Bowl barrow 210m south east of Blanch Farm, VULLUIT DATTA WHERE1013456Scheduled Monumentuit DATTA WHEREDeckliningNoDESIGNATION:Extensive significant problemsNEW DATTAY:NoDATACE:Arable ploughingNEW DATTAY:NoDATACE:Bowl barrow 750m NNE of Farberry Garth FartyNicola Brown 01904 601985DERINGTAV VULNERABUTY:Arable ploughingNEW DATTAY:NoDATACE:Bowl barrow 750m NNE of Farberry Garth FartyNoDecliningDERINGTAV VULNERABUTY:Arable ploughingNEW DATTAY:NoDECINITION:Extensive significant problemsNEW DATTAY:NoDECINITION:Scheduled MonumentUIT DATTAY NUMBER1011895DECINITION:Scheduled MonumentUIT DATTAY NUMBER1011895DECINITION:Scheduled MonumentUIT DATTAY NUMBER1011895DECINITION:Scheduled MonumentUIT DATTAY NUMBER101208DECINITION:Scheduled Monument <t< td=""><td>SITE NAME:</td><td>Bowl barrow 170m north west of Farberry Garth</td><td>Farm, Warter</td><td></td></t<>	SITE NAME:	Bowl barrow 170m north west of Farberry Garth	Farm, Warter	
Present PLANDER PRESENT VIEWAnable ploughingNEW ENTRY:NoCONNER TYPEPrivateCONTACT:Nicola Brown 01904 601985Stremark:Book barrow 210m south east of Blanch Farm, Wart1013456EDEGRATION:Scheduled MonumentWITENT NUMBER:1013456EDEGRATION:Extensive significant problemsMEND:NoBONK Darrow 760m NNE of Farberry Garth Farm, WartNicola Brown 01904 601985BORK JUNERABUTY:Arable ploughingNEW ENTRY:Nicola Brown 01904 601985BORK JUNERABUTY:Scheduled MonumentUST ENTRY NUMBER:1013465CONTACT:Ricola Brown 01904 601985INEND:DecliningBRECIDAL JUNERABUTY:Arable ploughingNEW ENTRY:NoCONTACT:Ricola Brown 01904 601985INEND:NEW ENTRY:DESCRATION:Extensive significant problemsWEND TRY:NoCONTACT:Ricola Brown 01904 601985INEND:DecliningBRECIDAL JUNERABUTY:Arable ploughingNEW ENTRY:NoCONTACT:Ricola Brown 01904 601985INEND:DecliningBRECIDAL JUNERABUTY:Arable ploughingNEW ENTRY:NoCONTACT:Ricola Brown 01904 601985INEND:DecliningBRECIDAL JUNERABUTY:Arable ploughingNEW ENTRY:NoCONTACT:Round Barrow 400m north west of Cobdale Farm, Wart:Nicola Brown 01904 601985BRECIDAL JUNERABUTY:Arable ploughingNEW ENTRY:NoCONTACT:Round Barrow 400m north west of Cobdale Farm, Wart:Nico	DESIGNATION:	Scheduled Monument	LIST ENTRY NUMBER:	1013471
OWNERTIVE:PrivateOWNERTIVENocla Brown 01904 601985BERGMATION:Scheduled MonumentLST ENTRY NURSE:1013456CONTINON:Extensive significant problemsNAVENTRY:NoRENCEMULURERABLET:Anable ploughingNAVENTRY:NoOWNERTIVE:PrivateCONTACT:Nicola Brown 01904 601985BERGMATION:Scheduled MonumentNETRY NURSE:1013465CONTROM:Scheduled MonumentNENDDecliningRENCEMULURERABLET:Anable ploughingNENDDecliningRENCEMULURERABLET:Anable ploughingNENDNoRENCEMULURERABLET:Anable ploughingNENDNoRENCEMULURERABLET:Scheduled MonumentNENDNoCONTROM:Scheduled MonumentNENDNoDESIGNATION:Scheduled MonumentNENDDecliningRENCEMULURERABLET:Scheduled MonumentNENDDecliningRENCEMULURERABLET:Scheduled MonumentNONoCONTROM:Scheduled MonumentNENDDecliningRENCEMULURERABLET:NoDecliningNoRENCEMULURERABLET:NoDecliningNoRENCEMULURERABLET:NoDecliningNoRENCEMULURERABLET:NoDecliningNoRENCEMULURERABLET:NoDecliningNoRENCEMULURERABLET:NoDecliningNoRENCEMULURERABLET:NoDecliningNoRENCEMULURERABLET:NoDecliningNo <tr<< td=""><td>CONDITION:</td><td>Extensive significant problems</td><td>TREND:</td><td>Declining</td></tr<<>	CONDITION:	Extensive significant problems	TREND:	Declining
RETAMATE: Bowl barrow 210m south east of Blanch Farm, Wartzer DEBIGNATION: Scheduled Monument LSI ENTRY NURBER: 1013456 CONDITION Extensive significant problems TRRND: Decking RENCERAL VULBER/BUTY: Arable ploughing No No OWNER TYPE: Bowl barrow 760m NNE of Farberry Garth Farm. Warter Nicola Brown 01904 601985 DESIGNATION: Scheduled Monument UST ENTRY NURBER: 1013465 DESIGNATION: Scheduled Monument No No OWNER TYPE: Private CONTACT: Nicola Brown 01904 601985 STETIAME: Round barrow 100m south west of Cobdale Farm. Warter No OWNER TYPE: Private CONTACT: Nicola Brown 01904 601985 STETIAME: Round barrow 100m south west of Cobdale Farm. Warter Declining DESIGNATION: Extensive significant problems TRRND: Declining SCheduled Monument LBT ENTRY NURBER: 1011895 Odding CONDITION Scheduled Monument LBT ENTRY NURBER: 1012004 CONDITION: Scheduled Monument LB	PRINCIPAL VULNERABILITY:	Arable ploughing	NEW ENTRY?:	No
DESIGNATION:Scheduled MonumentLIST ENTRY NUMBER:1013456CONDITION:Extensive significant problemsTENO:DecliningREINCIELU VULNERABILITY:Arable ploughingNEW ENTRY:NoOWNER TYPE:PrivateCONTACT:Nicola Brown 01904 601985BRIE NAME:Bowl barrow 760m NNE of Farberry Garth Farm, W=rerDecliningDESIGNATION:Scheduled MonumentLIST ENTRY NUMBER:1013465CONDITION:Extensive significant problemsTREND:DecliningREINCRAL VULNERABILITY:Arable ploughingNoNicola Brown 01904 601985REINCRAL VULNERABILITY:Arable ploughingCONTACT:Nicola Brown 01904 601985REINCRAL VULNERABILITY:Arable ploughingCONTACT:Nicola Brown 01904 601985REINCRAL VULNERABILITY:Arable ploughingNEW ENTRY:NoCONDITION:Extensive significant problemsTREND:DecliningREINCRAL VULNERABILITY:Arable ploughingNEW ENTRY:NoCONTACT:Nicola Brown 01904 601985REINCRAL VULNERABILITY:Arable ploughingNEW ENTRY:NoCONTACT:Round barrow 400m north west of Cobdale Farm, V=rerDecliningREINCRAL VULNERABILITY:Arable ploughingNEW ENTRY:NoREINCRAL VULNERABILITY:Arable ploughingNEW ENTRY:NoREINCRAL VULNERABILITY:Arable ploughingNEW ENTRY:NoREINCRAL VULNERABILITY:Arable ploughingNEW ENTRY:NoREINCRAL VULNERABILITY:NoREINCRAL VULNERABILITY:Arab	OWNER TYPE:	Private	CONTACT:	Nicola Brown 01904 601985
Descention Descention Descention RENERING Extensive significant problems TREND: Declining RENCERLY VULNERABULTY: Arable ploughing New BITRY: Nicola Brown 01904 601985 STEE NAME: Bowl barrow 760m NNE of Farberry Garth Farm, Warter USTENTRY: Nicola Brown 01904 601985 STEE NAME: Bowl barrow 760m NNE of Farberry Garth Farm, Warter Declining DESCRATION: Extensive significant problems TREND: Declining RENCRAL VULNERABUTY: Arable ploughing New BITRY: No OWNER TYPE: Private CONTACT: Nicola Brown 01904 601985 STEE NAME: Round barrow 100m south west of Cobdale Farm, Warter Nicola Brown 01904 601985 STEE NAME: Round barrow 100m south west of Cobdale Farm, Warter: No DESCRATION: Extensive significant problems TREND: No STEE NAME: Round barrow 400m north west of Cobdale Farm, Warter: Nicola Brown 01904 601985 STEE NAME: Round barrow 400m north west of Cobdale Farm, Warter: No DESCRATION: Scheduled Monument LSTENTRY NUMBER: 1012508 </td <td>SITE NAME:</td> <td>Bowl barrow 210m south east of Blanch Farm, Wa</td> <td>rter</td> <td></td>	SITE NAME:	Bowl barrow 210m south east of Blanch Farm, Wa	rter	
RRINCIPAL VULNERABILITY: Arable ploughing NEW ENTRY: No OWNER TYPE: Private CONTACT: Nicola Brown 01904 601985 MITE NAME: Bowl barrow 760m NNE of Farberry Garth Farm, Warter 1013465 DEBIGNATION: Scheduled Monument UST ENTRY NUMBER 1013465 CONTION: Extensive significant problems TREND: Declining OWNER TYPE: Private CONTACT: Nicola Brown 01904 601985 STEE NAME: Round barrow 100m south west of Cobdale Farm, Warter No DEBIGNATION: Scheduled Monument UST ENTRY NUMBER: 1011895 STEE NAME: Round barrow 100m south west of Cobdale Farm, Warter No DEBIGNATION: Scheduled Monument UST ENTRY NUMBER: 1011895 CONTION: Extensive significant problems TREND: No DERIGNATION: Scheduled Monument UST ENTRY NUMBER: 1012508 CONTION: Extensive significant problems REND: Declining Scheduled Monument UST ENTRY NUMBER: Nicola Brown 01904 601985 RENDRAL VULNERABILITY: Arabl	DESIGNATION:	Scheduled Monument	LIST ENTRY NUMBER:	1013456
OWNER TYPEPrivateCONTACT:Nicola Brown 01904 601985STE NAME:Bowl barrow 760m NNE of Farberry Garth Farw>Scheduled MonumentUST ENTRY NUMBER:[013465CONDITIONExtensive significant problemsTRENO:DecliningCONTACT:Arable ploughingNew ENTRY:NoOWNER TYPE:PrivateCONTACT:Nicola Brown 01904 601985CONTACT:Scheduled MonumentUST ENTRY NUMBER:[01195CONTACT:Scheduled MonumentUST ENTRY NUMBER:[01195CONTACT:Scheduled MonumentUST ENTRY NUMBER:[01195CONTACT:Arable ploughingNEW ENTRY:NoCONTACT:Arable ploughingNEW ENTRY:NoCONTACT:PrivateCONTACT:Nicola Brown 01904 601985CONTACT:PrivateCONTACT:Nicola Brown 01904 601985CONTACT:Private<	CONDITION:	Extensive significant problems	TREND:	Declining
SITE NAME: Bowl barrow 760m NNE of Farberry Garth Fam., WURDER: 1013465 DEBIGNATION: Scheduled Monument LEST ENTRY NUMBER: 1013465 CONDITION: Extensive significant problems PRINC: No MINIONAL VULNERABILIT: Arable ploughing NEW OCONTACT: Nicola Brown 01904 601985 SITE NAME: Round barrow 100m south west of Cobdale Fam., WURDER: 1011895 CONTACT: DesGination: Scheduled Monument LIST ENTRY NUMBER: 1011895 CONDITION: Extensive significant problems NEW OCONTACT: Nicola Brown 01904 601985 SITE NAME: Arable ploughing NEW ENTRY: No CONTACT: Nicola Brown 01904 601985 SITE NAME: Arable ploughing NEW ENTRY: No Scheduled Monument LIST ENTRY NUMBER: 1012508 SITE NAME: Round barrow 400m north west of Cobdale Fam., WUE WITRY: Nicola Brown 01904 601985 SITE NAME: Round barrow 400m north west of Cobdale Fam., WUE WITRY: Nicola Brown 01904 601985 SITE NAME: Round barrow 400m north west of Cobdale Fam., WUE WITRY: Nicola Brown 01904 601985 SITE NAME: Round barrow 400m north west of Cobdale Fam., WUE WITRY: Nicola Brown 01904 601985 SITE NAME: Round barrow 400m north west of Cobdale Fam., WUE WITRY: NIMBER: 1012508 CONDITION: Extensive significant problems WIEND: Declining RINCPAL VULNERABILITY: Arable ploughing NEW ENTRY: NIMBER: 1012508 CONDITION: Extensive significant problems WIEND: Nicola Brown 01904 601985 SITE NAME: ROUND barrow 450m north east of Blanch Fam., WUE WITRY: NIMBER: 101196 CONDITION: Extensive significant problems WIEND: Nicola Brown 01904 601985 SITE NAME: ROUND barrow 450m north east of Blanch Fam., WUE WIENT: Nicola Brown 01904 601985 SITE NAME: ROUND BARROW SIGN Fam., WIEND: Nicola Brown 01904 601985 SITE NAME: ROUND BARROW SIGN Fam., WUE WIEND: Nicola Brown 01904 601985 SITE NAME: ROUND BARROW SIGN FAME. WIEND: Nicola Brown 01904 601985 SITE NAME: ROUND BARROW SIGN FAME. WIEND: Nicola Brown 01904 601985 SITE NAME: ROUND BARROW SIGN FAME. WIEND: Nicola Brown 01904 601985 SITE NAME: ROUND BARROW SIGN FAME. WIEND: Nicola Brown 01904 601985 SITE NAME: ROUND SIGN FAME. WIEND: Nicola BR	PRINCIPAL VULNERABILITY:	Arable ploughing	NEW ENTRY?:	No
DEBIGNATION:Scheduled MonumentLBT ENTRY NUMBERI013465CONDITION:Extensive significant problemsTREND:DecliningRRINCIRAL VULNERABILITY:Arable ploughingNEW ENTRY:NoOWNER TYPE:PrivateCONTACT:Nicola Brown 01904 601985STE NAME:Round barrow 100m south west of Cobdale Farm.VerterDESIGNATION:Scheduled MonumentLBT ENTRY NUMBER1011895CONTITION:Extensive significant problemsTREND:DecliningCONTITION:Extensive significant problemsTREND:NoCONTITION:Extensive significant problemsNEW ENTRY:NoCONTITION:Extensive significant problemsTREND:DecliningCONTITION:Extensive significant problemsTREND:Nicola Brown 01904 601985STE NAME:Round barrow 400m north west of Cobdale Farm.VerterDESIGNATION:Scheduled MonumentLBT ENTRY NUMBER1012508CONTITION:Extensive significant problemsTREND:DecliningCONTITION:Extensive significant problemsTREND:NoOWNER TYPE:PrivateContract:Nicola Brown 01904 601985STE NAME:Round barrow 450m north east of Blanch Farm.Nicola Brown 01904 601985STE NAME:Scheduled MonumentLBT ENTRY NUMBER1011906CONTITON:Extensive significant problemsTREND:DecliningRINCIPAL VULNERABILITY:Arable ploughingNEW ENTRY:NoCONTITON:Extensive significant problems <td>OWNER TYPE:</td> <td>Private</td> <td>CONTACT:</td> <td>Nicola Brown 01904 601985</td>	OWNER TYPE:	Private	CONTACT:	Nicola Brown 01904 601985
CONDITION:Extensive significant problemsTREND:DecliningRRINCERAL VULNERABILITY:Arable ploughingNEW ENTRY:NoOWINER TYPE:PrivateCONTACT:Nicola Brown 01904 601985DESIGNATION:Scheduled MonumentLIST ENTRY NUMBER:1011895CONDITION:Extensive significant problemsTREND:DocliningCONTACT:Nacola Brown 01904 601985NoCONDITION:Extensive significant problemsREND:DocliningCONDITION:Arable ploughingNEW ENTRY:NoOWINER TYPE:PrivateCONTACT:Nicola Brown 01904 601985CONDITION:Extensive significant problemsCONTACT:Nicola Brown 01904 601985CONDITION:Extensive significant problemsREND:DocliningCONDITION:Extensive significant problemsREND:DocliningCONDITION:Extensive significant problemsREND:DocliningCONDITION:Extensive significant problemsNEW ENTRY:NoOWINER TYPE:PrivateCONTACT:Nicola Brown 01904 601985STE NAME:Reund barrow 450m north east of Blanch Farm.Nicola Brown 01904 601985STE NAME:Reund barrow 450m north east of Blanch Farm.Nicola Brown 01904 601985STE NAME:Scheduled MonumentLIST ENTRY NUMBER:101906CONDITION:Extensive significant problemsREND:DocliningCONTACT:PrivateContact:Nicola Brown 01904 601985STE NAME:Arable ploughingNEW ENTRY: <td< td=""><td>SITE NAME:</td><td>Bowl barrow 760m NNE of Farberry Garth Farm,</td><td>Warter</td><td></td></td<>	SITE NAME:	Bowl barrow 760m NNE of Farberry Garth Farm,	Warter	
RRINCIPAL VOLINERABILITY: Arable ploughing NEW ENTRY: No OWNER TYPE: Private CONTACT: Nicola Brown 01904 601985 DESIGNATION: Scheduled Monument UST ENTRY NUMBER: 1011895 DESIGNATION: Scheduled Monument UST ENTRY NUMBER: 1011895 DERINGIPAL UNDERABILITY: Arable ploughing No Declining RRINGIPAL UNDERABILITY: Arable ploughing No No OWNER TYPE: Private CONTACT: Nicola Brown 01904 601985 STE NAME: Round barrow 400m north west of Cobdale Farm, Warter No DESIGNATION: Scheduled Monument UST ENTRY NUMBER: 1012508 CONDITION: Scheduled Monument UST ENTRY NUMBER: No DESIGNATION: Scheduled Monument UST ENTRY NUMBER: No OWNER TYPE: Private CONTACT: Nicola Brown 01904 601985 STE NAME: Round barrow 450m north east of Blanch Farm, Warter: No DESIGNATION: Scheduled Monument UST ENTRY NUMBER: 1011906 CONTION: Scheduled Monument <td>DESIGNATION:</td> <td>Scheduled Monument</td> <td>LIST ENTRY NUMBER:</td> <td>1013465</td>	DESIGNATION:	Scheduled Monument	LIST ENTRY NUMBER:	1013465
DWINER TYPE: Private CONTACT: Nicola Brown 01904 601985 STE NAME: Round barrow 100m south west of Cobdale Farm, Warter 1011895 DESIGNATION: Scheduled Monument List ENTRY NUMBER: 1011895 CONTACT: Micola Brown 01904 601985 Declining RRINCIPAL VOLNERABILITY: Arable ploughing New ENTRY: No OWNER TYPE: Private CONTACT: Nicola Brown 01904 601985 STE NAME: Round barrow 400m north west of Cobdale Farm, Warter No DESIGNATION: Scheduled Monument LIST ENTRY NUMBER: 1012508 CONTACT: Naciola Brown 01904 601985 Stensive significant problems TREND: Declining CONTACT: Arable ploughing NEW ENTRY: No Scheduled Monument LIST ENTRY NUMBER: 1012508 CONTACT: Private CONTACT: Nicola Brown 01904 601985 Stensive significant problems TREND: Declining CONTACT: Round barrow 450m north east of Blanch Farm, Warter No Declining EVENAME: Scheduled Monument UST ENTRY NUMBER: 10119	CONDITION:	Extensive significant problems	TREND:	Declining
SITE NAME: Round barrow 100m south west of Cobdale Farm, Warter DESIGNATION: Scheduled Monument ust entry NUMBER: 1011895 CONDITION: Extensive significant problems TREND: Declining RRINCIPAL VULNERABILITY: Arable ploughing NEW ENTRY: No OWNER TYPE: Private CONTACT: Nicola Brown 01904 601985 SITE NAME: Round barrow 400m north west of Cobdale Farm, Warter DESIGNATION: Scheduled Monument UST ENTRY NUMBER: 1012508 CONDITION: Extensive significant problems TREND: Declining RRINCIPAL VULNERABILITY: Arable ploughing NEW ENTRY: No OCONTION: Scheduled Monument UST ENTRY NUMBER: 1012508 CONDITION: Arable ploughing NEW ENTRY: No Ocontact: Nicola Brown 01904 601985 SITE NAME: Round barrow 400m north west of Blanch Farm, Warter DESIGNATION: Scheduled Monument UST ENTRY NUMBER: 1011906 CONDITION: Extensive significant problems TREND: No OWNER TYPE: No OSCHEDUITY: Arable ploughing NEW ENTRY: No Declining RRINCIPAL VULNERABILITY: Arable ploughing NEW ENTRY: NIMBER: 1011906 CONDITION: Scheduled Monument UST ENTRY NUMBER: 1011890 CONDITION: Arable ploughing NEW ENTRY: No	PRINCIPAL VULNERABILITY:	Arable ploughing	NEW ENTRY?:	No
DESIGNATION:Scheduled MonumentLIST ENTRY NUMBER:1011895CONDITION:Extensive significant problemsTREND:DecliningRRINCIPAL VULNERABILITY:Arable ploughingNEW ENTRY:NoOWNER TYPE:PrivateCONTACT:Nicola Brown 01904 601985SITE NAME:Round barrow 400m north west of Cobdale Farm;IUST ENTRY NUMBER:1012508DESIGNATION:Scheduled MonumentLIST ENTRY NUMBER:1012508CONDITION:Extensive significant problemsTREND:DecliningCONDITION:Arable ploughingNEW ENTRY:NoOWNER TYPE:PrivateCONTACT:NoOWNER TYPE:PrivateCONTACT:NoOWNER TYPE:Arable ploughingNEW ENTRY:NoOWNER TYPE:Round barrow 450m north east of Blanch Farm;VIENTERY NUMBER:1011906CONDITION:Extensive significant problemsTREND:DecliningCONDITION:Extensive significant problemsTREND:DecliningCONDITION:Extensive significant problemsTREND:DecliningCONDITION:Extensive significant problemsTREND:NoOWNER TYPE:PrivateCONTACT:Nicola Brown 01904 601985CONDITION:Extensive significant problemsTREND:DecliningCONDITION:Extensive significant problemsTREND:NoOWNER TYPE:PrivateContact:Nicola Brown 01904 601985CONDITION:Extensive significant problemsTREND:NoCONDI	OWNER TYPE:	Private	CONTACT:	Nicola Brown 01904 601985
CONDITION:Extensive significant problemsTREND:DecliningPRINCIPAL VULNERABILITY:Arable ploughingNEW ENTRY:NoOWNER TYPE:PrivateCONTACT:Nicola Brown 01904 601985SITE NAME:Round barrow 400m north west of Cobdale Farm, V=rer1012508DESIGNATION:Scheduled MonumentLIST ENTRY NUMBER:1012508CONDITION:Extensive significant problemsTREND:DecliningCONDITION:Arable ploughingNEW ENTRY:NoOWNER TYPE:PrivateCONTACT:Nicola Brown 01904 601985SITE NAME:Round barrow 450m north east of Blanch Farm, V=rerNicola Brown 01904 601985SITE NAME:Scheduled MonumentLIST ENTRY NUMBER:101906CONDITION:Extensive significant problemsNEW ENTRY:NoOWNER TYPE:Scheduled MonumentLIST ENTRY NUMBER:101906CONDITION:Extensive significant problemsNEW ENTRY:NoCONDITION:Extensive significant problemsNEW ENTRY:NoOWNER TYPE:PrivateCONTACT:Nicola Brown 01904 601985CONDITION:Extensive significant problemsNEW ENTRY:Nicola Brown 01904 601985SITE NAME:Round barrow 520m south of Warren Farm, V=rerScheduled MonumentLIST ENTRY NUMBER:101890OWNER TYPE:Scheduled MonumentLIST ENTRY NUMBER:1011890Scheduled MolCONDITION:Scheduled MonumentLIST ENTRY NUMBER:101890CONDITION:Scheduled MonumentLIST ENTRY NUMBE	SITE NAME:	Round barrow 100m south west of Cobdale Farm,	Warter	
PRINCIPAL VULNERABILITY:Arable ploughingNEW ENTRY:NoOWNER TYPE:PrivateCONTACT:Nicola Brown 01904 601985SITE NAME:Round barrow 400m north west of Cobdale Farm. WarterInternet of Scheduled MonumentInternet of Scheduled MonumentDESIGNATION:Scheduled MonumentInternet of Scheduled MonumentInternet of Scheduler Farm. WirterDESIGNATION:Scheduled MonumentInternet of Scheduler Farm. WirterDecliningCONDITION:Extensive significant problemsTREND:DecliningOWNER TYPE:PrivateCONTACT:Nicola Brown 01904 601985SITE NAME:Round barrow 450m north east of Blanch Farm. WarterNoDESIGNATION:Scheduled MonumentInternet of Scheduler MonumentInternet of Scheduler MonumentDESIGNATION:Scheduled MonumentInternet of Scheduler MonumentInternet of Scheduler MonumentDESIGNATION:Scheduled MonumentInternet of Scheduler MonumentDecliningRRINCIPAL VULNERABILITY:Arable ploughingNew ENTRY:NoOWNER TYPE:PrivateContact:Nicola Brown 01904 601985STE NAME:Round barrow S20m south of Warren Farm. WarterNoOWNER TYPE:Scheduled MonumentInternet of Entrnet NUMBER1011890OWNER TYPE:Scheduled MonumentInternet of Entrnet NUMBER1011890OWNER TYPE:Scheduled MonumentInternet of Entrnet NUMBER1011890DESIGNATION:Scheduled MonumentInternet NUMBER1011890DESIGNATION:Scheduled	DESIGNATION:	Scheduled Monument	LIST ENTRY NUMBER:	1011895
AVAILABLE DENIGRATION:PrivateCONTACT:Nicola Brown 01904 601985SITE NAME:Round barrow 400m north west of Cobdale Farm, Warter1012508DESIGNATION:Scheduled MonumentLIST ENTRY NUMBER:1012508CONDITION:Extensive significant problemsTREND:DecliningCONDITION:Arable ploughingNEW ENTRY:NoOWNER TYPE:PrivateCONTACT:Nicola Brown 01904 601985SITE NAME:Round barrow 450m north east of Blanch Farm, WarterNicola Brown 01904 601985DESIGNATION:Scheduled MonumentLIST ENTRY NUMBER:1011906CONDITION:Extensive significant problemsTREND:DecliningDESIGNATION:Scheduled MonumentLIST ENTRY NUMBER:1011906CONDITION:Extensive significant problemsNEW ENTRY?:NoDESIGNATION:Scheduled MonumentLIST ENTRY NUMBER:1011906DOWNER TYPE:PrivateCONTACT:Nicola Brown 01904 601985DEVENTRY:Arable ploughingNEW ENTRY?:NoDEVENTRY:PrivateCONTACT:Nicola Brown 01904 601985DEVENTRY:PrivateCONTACT:Nicola Brown 01904 601985DEVENTRY:Scheduled MonumentLIST ENTRY NUMBER:1011890DESIGNATION:Scheduled MonumentLIST ENTRY NUMBER:1011890DESIGNATION:Scheduled MonumentLIST ENTRY NUMBER:1011890DESIGNATION:Scheduled MonumentLIST ENTRY NUMBER:1011890DESIGNATION:Scheduled MonumentLI	CONDITION:	Extensive significant problems	TREND:	Declining
SITE NAME: Round barrow 400m north west of Cobdale Farm, Warter DESIGNATION: Scheduled Monument LIST ENTRY NUMBER 1012508 CONDITION: Extensive significant problems RINCIPAL VULNERABILIT? Arable ploughing North east of Blanch Farm, Warter SITE NAME: Round barrow 450m north east of Blanch Farm, Warter DESIGNATION: Scheduled Monument LIST ENTRY NUMBER 1011906 CONDITION: Extensive significant problems RINCIPAL VULNERABILIT? Arable ploughing North east of Blanch Farm, Warter SITE NAME: Round barrow 450m north east of Blanch Farm, Warter SITE NAME: Round barrow 450m north east of Blanch Farm, Warter DESIGNATION: Scheduled Monument LIST ENTRY NUMBER 1011906 CONDITION: Arable ploughing North east of Blanch Farm, Warter SITE NAME: Round barrow 520m south of Warren Farm	PRINCIPAL VULNERABILITY:	Arable ploughing	NEW ENTRY?:	No
DESIGNATION:Scheduled MonumentLIST ENTRY NUMBER:1012508CONDITION:Extensive significant problemsTREND:DecliningPRINCIPAL VULNERABILITY:Arable ploughingNEW ENTRY:NoOWNER TYPE:PrivateCONTACT:Nicola Brown 01904 601985SITE NAME:Round barrow 450m north east of Blanch Farm, Vartur1011906DESIGNATION:Scheduled MonumentLIST ENTRY NUMBER:1011906CONDITION:Extensive significant problemsTREND:DecliningOWNER TYPE:PrivateCONTACT:NoOWNER TYPE:PrivateCONTACT:NoSTEE NAME:Arable ploughingNEW ENTRY:NoOWNER TYPE:PrivateCONTACT:Nicola Brown 01904 601985STEE NAME:Round barrow 520m south of Warren Farm, Wart:NoNicola Brown 01904 601985STEE NAME:Scheduled MonumentLIST ENTRY NUMBER:1011890STEE NAME:Scheduled MonumentLIST ENTRY NUMBER:1011890CONDITION:Scheduled MonumentLIST ENTRY NUMBER:1011890CONDITION:Extensive significant problemsTREND:DecliningCONDITION:Katensive significant problemsINEW ENTRY NUMBER:1011890CONDITION:Katensive significant problemsNew ENTRY:NoCONDITION:Arable ploughingNEW ENTRY:No	OWNER TYPE:	Private	CONTACT:	Nicola Brown 01904 601985
CONDITION:Extensive significant problemsTREND:DecliningPRINCIPAL VULNERABILITY:Arable ploughingNEW ENTRY:NoOWNER TYPE:PrivateCONTACT:Nicola Brown 01904 601985SITE NAME:Round barrow 450m north east of Blanch Farm, W=1011906DESIGNATION:Scheduled MonumentLIST ENTRY NUMBER:1011906CONDITION:Extensive significant problemsTREND:DecliningOWNER TYPE:Arable ploughingNeW ENTRY:NoOWNER TYPE:PrivateCONTACT:Nicola Brown 01904 601985STET NAME:PrivateCONTACT:NoOWNER TYPE:PrivateCONTACT:Nicola Brown 01904 601985STET NAME:Round barrow 520m south of Warren Farm, WarterNoDESIGNATION:Scheduled MonumentLIST ENTRY NUMBER:1011890CONDITION:Extensive significant problemsMEN Dicining1011890CONDITION:Arable ploughingNEW ENTRY:NoCONDITION:Arable ploughingNEW ENTRY:No	SITE NAME:	Round barrow 400m north west of Cobdale Farm,	Warter	
PRINCIPAL VULNERABILITY:Arable ploughingNEW ENTRY?:Noown RET TYPE:PrivateCONTACT:Nicola Brown 01904 601985SITE NAME:Round barrow 450m north east of Blanch Farm, W=rerISTE ENTRY NUMBER:1011906DESIGNATION:Scheduled MonumentLIST ENTRY NUMBER:1011906CONDITION:Extensive significant problemsTREND:DecliningPRINCIPAL VULNERABILITY:Arable ploughingNEW ENTRY?:Noown RET TYPE:PrivateCONTACT:Nicola Brown 01904 601985SITE NAME:Round barrow 520m south of Warren Farm, W=rerVicola Brown 01904 601985SITE NAME:Scheduled MonumentLIST ENTRY NUMBER:1011890OWNER TYPE:Scheduled MonumentLIST ENTRY NUMBER:1011890OWNER TYPE:Scheduled MonumentLIST ENTRY NUMBER:1011890ODITION:Extensive significant problemsTREND:DecliningCONDITION:Extensive significant problemsNEW ENTRY:NoCONDITION:Extensive significant problemsNEW ENTRY:No	DESIGNATION:	Scheduled Monument	LIST ENTRY NUMBER:	1012508
Number protogningNoOWNER TYPE:PrivateCONTACT:Nicola Brown 01904 601985SITE NAME:Round barrow 450m north east of Blanch Farm, WatterDESIGNATION:Scheduled MonumentLIST ENTRY NUMBER:1011906CONDITION:Extensive significant problemsTREND:DecliningPRINCIPAL VULNERABILITY:Arable ploughingNEW ENTRY?:NoOWNER TYPE:PrivateCONTACT:Nicola Brown 01904 601985SITE NAME:Round barrow 520m south of Warren Farm, WatterVolta Brown 01904 601985SITE NAME:Scheduled MonumentLIST ENTRY NUMBER:1011890CONDITION:Extensive significant problemsTREND:DecliningSITE NAME:Scheduled MonumentLIST ENTRY NUMBER:1011890CONDITION:Extensive significant problemsTREND:DecliningCONDITION:Extensive significant problemsNEW ENTRY?:NoRINCIPAL VULNERABILITY:Arable ploughingNEW ENTRY?:No	CONDITION:	Extensive significant problems	TREND:	Declining
STE NAME: Round barrow 450m north east of Blanch Farm, WUTBER International Scheduled Monument Int	PRINCIPAL VULNERABILITY:	Arable ploughing	NEW ENTRY?:	No
DESIGNATION:Scheduled MonumentLIST ENTRY NUMBER:[011906CONDITION:Extensive significant problemsTREND:DecliningPRINCIPAL VULNERABILITY:Arable ploughingNEW ENTRY?:NoOWNER TYPE:PrivateCONTACT:Nicola Brown 01904 601985SITE NAME:Round barrow 520m south of Warren Farm, Warts-VIII ST ENTRY NUMBER:1011890DESIGNATION:Scheduled MonumentLIST ENTRY NUMBER:1011890CONDITION:Extensive significant problemsTREND:DecliningPRINCIPAL VULNERABILITY:Arable ploughingNEW ENTRY?:No	OWNER TYPE:	Private	CONTACT:	Nicola Brown 01904 601985
CONDITION:Extensive significant problemsTREND:DecliningPRINCIPAL VULNERABILITY:Arable ploughingNEW ENTRY?:NoOWNER TYPE:PrivateCONTACT:Nicola Brown 01904 601985SITE NAME:Round barrow 520m south of Warren Farm, Wart-VerticeVerticeDESIGNATION:Scheduled MonumentLIST ENTRY NUMBER:1011890CONDITION:Extensive significant problemsTREND:DecliningRNINCIPAL VULNERABILITY:Arable ploughingNEW ENTRY?:No	SITE NAME:	Round barrow 450m north east of Blanch Farm, W	/arter	
PRINCIPAL VULNERABILITY: Arable ploughing NEW ENTRY?: No DOWNER TYPE: Private CONTACT: Nicola Brown 01904 601985 SITE NAME: Round barrow 520m south of Warren Farm, Warter Voltation 1011890 DESIGNATION: Scheduled Monument LIST ENTRY NUMBER: 1011890 CONDITION: Extensive significant problems TREND: Declining PRINCIPAL VULNERABILITY: Arable ploughing NEW ENTRY?: No	DESIGNATION:	Scheduled Monument	LIST ENTRY NUMBER:	1011906
OWNER TYPE:PrivateCONTACT:Nicola Brown 01904 601985SITE NAME:Round barrow 520m south of Warren Farm, WarterDESIGNATION:Scheduled MonumentLIST ENTRY NUMBER:1011890CONDITION:Extensive significant problemsTREND:DecliningPRINCIPAL VULNERABILITY:Arable ploughingNEW ENTRY?:No	CONDITION:	Extensive significant problems	TREND:	Declining
STEE NAME: Round barrow 520m south of Warren Farm, Warten DESIGNATION: Scheduled Monument LIST ENTRY NUMBER: 1011890 CONDITION: Extensive significant problems TREND: Declining PRINCIPAL VULNERABILITY: Arable ploughing NEW ENTRY?: No	PRINCIPAL VULNERABILITY:	Arable ploughing	NEW ENTRY?:	No
DESIGNATION:Scheduled MonumentLIST ENTRY NUMBER:1011890CONDITION:Extensive significant problemsTREND:DecliningPRINCIPAL VULNERABILITY:Arable ploughingNEW ENTRY?:No	OWNER TYPE:	Private	CONTACT:	Nicola Brown 01904 601985
CONDITION: Extensive significant problems TREND: Declining PRINCIPAL VULNERABILITY: Arable ploughing NEW ENTRY?: No	SITE NAME:	Round barrow 520m south of Warren Farm, Wart	er	
PRINCIPAL VULNERABILITY: Arable ploughing NEW ENTRY?: No	DESIGNATION:	Scheduled Monument	LIST ENTRY NUMBER:	1011890
1 0 0	CONDITION:	Extensive significant problems	TREND:	Declining
OWNER TYPE: Private CONTACT: Nicola Brown 01904 601985	PRINCIPAL VULNERABILITY:	Arable ploughing	NEW ENTRY?:	No
	OWNER TYPE:	Private	CONTACT:	Nicola Brown 01904 601985

PRIORITY CATEGORIES

Immediate risk of further rapid deterioration or loss of fabric; no А

Immediate risk of further rapid deterioration or loss of fabric; solution agreed but not yet В

implemented. C Slow decay; no solution agreed.

 D Slow decay; solution agreed but F not yet implemented.
 E Under repair or in fair to good repair, but no user identified; or under threat of vacancy with no obvious new user (applicable only to buildings capable of beneficial use) use).

Repair scheme in progress and (where applicable) end use or user identified; or functionally redundant buildings with new use agreed but not yet implemented.

NOTE Last year's priority category is shown in brackets (otherwise, New Entry is noted).

- CA Conservation Area LB Listed Building LPA Local Planning Authon NP National Park RPG Registered Park and 0 SM Scheduled Monumen UA Unitary Authority WHS World Heritage Site Conservation Area Listed Building Local Planning Authority National Park Registered Park and Garden Scheduled Monument

SITE NAME:	Section of linear Warter	boundary dyke between Sylvan Da	ale and Warren Far	m, north west of Coldwold Farm,
DESIGNATION:	Scheduled Monu	ment	LIST ENTRY NUMBER:	1016191
CONDITION:	Generally satisfac problems	tory but with significant localised	TREND:	Declining
PRINCIPAL VULNERABILITY:	Arable clipping		NEW ENTRY?:	No
OWNER TYPE:	Private		CONTACT:	Nicola Brown 01904 601985
SITE NAME:	Two bowl barro	ws 300m south east of Blanch Farr	n, Warter	
DESIGNATION:	Scheduled Monu	ment	LIST ENTRY NUMBER:	1013458
CONDITION:	Extensive significa	ant problems	TREND:	Declining
PRINCIPAL VULNERABILITY:	Arable ploughing		NEW ENTRY?:	No
OWNER TYPE:	Private		CONTACT:	Nicola Brown 01904 601985
site name:	Haltemprice Aug	gustinian priory, Willerby		
DESIGNATION:	Scheduled Monu	ment and Listed Building grade II*	LIST ENTRY NUMBER:	1019825 and 1103364
CONDITION:	Generally unsatis problems	factory with major localised	TREND:	Declining
PRINCIPAL VULNERABILITY:	Arable ploughing		NEW ENTRY?:	No
OWNER TYPE:	Private		CONTACT:	Nicola Brown 01904 601985
SITE NAME:	Bowl barrow 58	0m west of High Fordon Farm, We	old Newton	
DESIGNATION:	Scheduled Monument		LIST ENTRY NUMBER:	1007743
CONDITION:	Extensive significant problems		TREND:	Declining
PRINCIPAL VULNERABILITY:	Arable ploughing		NEW ENTRY?:	No
OWNER TYPE:	Private		CONTACT:	Jenny Lee 01904 601933
SITE NAME:	Bowl barrow 60	0m west of High Fordon Farm, We	old Newton	
DESIGNATION:	Scheduled Monu	ment	LIST ENTRY NUMBER:	1007742
CONDITION:	Extensive significa	ant problems	TREND:	Declining
PRINCIPAL VULNERABILITY:	Arable ploughing		NEW ENTRY?:	No
OWNER TYPE:	Private			Jenny Lee 01904 601933
	SITE NAME:	Thwaite Hall, Cottingham		a developed mainly in the 1870s/80s, bu
	DESIGNATION:	Registered Park and Garden grade II, CA	modified in the mid-C20 to provide accommodation for the University College of Hull. Grounds partly developed as a botanical garden. Problems with flood damage in 200	
	CONDITION:	Generally satisfactory but with significant localised problems	and drainage pro lawns around the	blems are affecting mature planting and a lake.
	VULNERABILITY:	High		
	TREND:	Declining		
© Historic England	NEW ENTRY?:	No		

© Historic England

Contact: Chris Mayes 0191 269 1226

PRIORITY CATEGORIES

- Immediate risk of further rapid deterioration or loss of fabric; no А
- Immediate risk of further rapid deterioration or loss of fabric; solution agreed but not yet В implemented.
- C Slow decay; no solution agreed.

Private

1000137

OWNER TYPE:

LIST ENTRY NUMBER:

 D Slow decay; solution agreed but F not yet implemented.
 E Under repair or in fair to good repair, but no user identified; or under threat of vacancy with no obvious new user (applicable only to buildings capable of beneficial use) use).

Repair scheme in progress and (where applicable) end use or user identified; or functionally redundant buildings with new use agreed but not yet implemented.

NOTE Last year's priority category is shown in brackets (otherwise, New Entry is noted).

- CA Conservation Area LB Listed Building LPA Local Planning Authon NP National Park RPG Registered Park and 0 SM Scheduled Monumen UA Unitary Authority WHS World Heritage Site Conservation Area Listed Building Local Planning Authority National Park Registered Park and Garden Scheduled Monument

HERITAGE AT RISK 2018 / YORKSHIRE / EAST RIDING OF YORKSHIRE (UA) / KINGSTON UPON HULL, CITY OF (UA) / YORKSHIRE DALES (NP)

	SITE NAME:	Londesborough Park, Londesborough	Gardens laid out in the late C17 wholly or partly by Robert Hooke for the first Lord Burlington, with alterations and
Sec.34	DESIGNATION:	Registered Park and Garden grade II*, 5 LBs, part in CA	additions by the third Lord Burlington in the early to mid- C18. Park with avenues of early C18 date, park has earlier origins. Kitchen garden of 1730-5 with cascades and
	CONDITION:	Generally satisfactory but with significant localised problems	entrances aligned with parkland avenues. Extensive parkland requiring more detailed study of historic development of the planting design, key avenues and vistas.
使用关系 计图 132.48	VULNERABILITY:	High	Structures in walled garden in state of deterioration. The
	TREND:	Improving	west gates have been repaired and some management of the avenue has been carried out.
© Historic England	NEW ENTRY?:	No	
	OWNER TYPE:	Private, multiple owners	
	LIST ENTRY NUMBER:	1000924	Contact: Chris Mayes 0191 269 1226

SITE NAME:	Bridlington Quay, Bridlington, Bridlington		
DESIGNATION:	Conservation Area, 19 LBs	NEW ENTRY ?:	No
CONDITION:	Very bad	TREND:	Improving
VULNERABILITY:	Low	CONTACT:	Stephen Walker 01482 393724
SITE NAME:	Goole, East Riding of Yorkshire		
DESIGNATION:	Conservation Area, 12 LBs	NEW ENTRY ?:	No
CONDITION:	Very bad	TREND:	Deteriorating significantly
VULNERABILITY:	Low	CONTACT:	Stephen Walker 01482 393724

KINGSTON UPON HULL, CITY OF (UA)

SITE NAME:	Beverley Road, Hull		
DESIGNATION:	Conservation Area, 12 LBs	NEW ENTRY?:	No
CONDITION:	Very bad	TREND:	Improving
VULNERABILITY:	Low	CONTACT:	Philip Hampel (LPA) 01482 612343
SITE NAME:	St Andrew's Dock, Hull		
DESIGNATION:	St Andrew's Dock, Hull Conservation Area, LB grade II	NEW ENTRY?:	No
	•	NEW ENTRY?: TREND:	No No significant change

LANCASHIRE

YORKSHIRE DALES (NP)

	SITE NAME:	Stables west of Over Hall, Ireby, Lancaster	Stables built in 1690, belonging to Over Hall. Large two storey stone block with stone slate roof. Structural roof
	DESIGNATION:	Listed Building grade II*	members and stone slate coverings were deteriorating, permitting water ingress. The owners discussed conversion
	CONDITION:	Poor	to holiday lets with the Local Authority and Historic England in spring 2016. Listed Building Consent was
	OCCUPANCY:	Part occupied/part in use	granted in September 2016 for repairs to the roof, rainwater goods, doors and windows, as well as repoint of stonework and internal repairs.
	PRIORITY CATEGORY:	D (D)	
	OWNER TYPE:	Private	·
ngland	LIST ENTRY NUMBER:	1071662	Contact: Jane Jackson 01904 601880

© Historic Eng

- Immediate risk of further rapid deterioration or loss of fabric; no А
- Immediate risk of further rapid deterioration or loss of fabric; solution agreed but not yet В implemented.
- C Slow decay; no solution agreed.

 D Slow decay; solution agreed but F not yet implemented.
 E Under repair or in fair to good repair, but no user identified; or under threat of vacancy with no obvious new user (applicable only to buildings capable of beneficial use) use).

Repair scheme in progress and (where applicable) end use or user identified; or functionally redundant buildings with new use agreed but not yet implemented.

NOTE Last year's priority category is shown in brackets (otherwise, New Entry is noted).

- CA LB LPA NP RPG SM
- Conservation Area Listed Building Local Planning Authority National Park Registered Park and Garden Scheduled Monument
- UA Unitary Authority WHS World Heritage Site

NORTH YORKSHIRE

CRAVEN



SITE NAME:	Mill, Lothersdale	Mill dating from 1795 with later extensions and alteration
DESIGNATION:	Listed Building grade II*, part in CA	The waterwheel of 1861, which is in very poor condition, is considered to be the largest internal wheel in England. The roofs of the mill are deteriorating and the base of the mill
CONDITION:	Poor	chimney is in poor condition. Discussions are underway with the owner to find a solution for the whole complex.
OCCUPANCY:	Part occupied/part in use	what the owner to find a solution for the whole complex.
PRIORITY CATEGORY:	C (C)	
OWNER TYPE:	Private	
LIST ENTRY NUMBER:	1132272	Contact: Nicola Brown 01904 601985

© Historic England Archive



SITE NAME:	Church of the Holy Trinity, Main Street, Rathmell	Mid-C19 church with chancel and vestry added in 1883. Constructed from slobbered rubble with squared dressings
DESIGNATION:	Listed Place of Worship grade II	and slate roof. Located in small, isolated hamlet, but maintained in regular use. The roofs are in poor condition,
CONDITION:	Poor	leading to some water ingress. The tower roof is in particularly poor condition. A Heritage Lottery Fund Grant
PRIORITY CATEGORY:	D (D)	for Places of Worship has supported the first phase of
OWNER TYPE:	Religious organisation	repair, but further works, to the tower, are required.
LIST ENTRY NUMBER:	1317050	Contact: Giles Proctor 01904 601981

© Historic England

HAMBLETON

	SITE NAME:	West Lodge, Thornton Stud, Newsham Road, Newsham with Breckenbrough	Late C18 lodge and entrance gateway. Some roof repairs were undertaken in spring 2014. Further work is needed in order to return the lodge to use.
	DESIGNATION:	Listed Building grade II*	
	CONDITION:	Poor	
Constant of the Party of the Pa	OCCUPANCY:	Vacant/not in use	
and the second second	PRIORITY CATEGORY:	C (C)	
	OWNER TYPE:	Private	
© Historic England	LIST ENTRY NUMBER:	1150821	Contact: Giles Proctor 01904 601981



		1130021	
	SITE NAME:	Snape Castle, Snape with Thorp	Castle dated to circa 1430, with additions and alterations i the C16 and C18. It is comprised of extensive ruins, including some vaulted rooms and two towers. The rear ranges are in a poor condition. The upper parts of the towers are particularly unstable. Much repointing is required elsewhere. The front range is divided into two dwellings.
	DESIGNATION:	Scheduled Monument and Listed Building grade I, RPG grade II, part in CA	
	CONDITION:	Very bad	
	OCCUPANCY:	Part occupied/part in use	Gweinings.
	PRIORITY CATEGORY:	A (A)	
	OWNER TYPE:	Private	
	LIST ENTRY NUMBER:	1004908 and 1190147	Contact: Nicola Brown 01904 601985

© Historic England

PRIORITY CATEGORIES

- Immediate risk of further rapid deterioration or loss of fabric; no А
- Immediate risk of further rapid deterioration or loss of fabric; solution agreed but not yet В implemented.
- C Slow decay; no solution agreed.

 D Slow decay; solution agreed but F not yet implemented.
 E Under repair or in fair to good repair, but no user identified; or under threat of vacancy with no obvious new user (applicable only to buildings capable of beneficial use) use).

Repair scheme in progress and (where applicable) end use or user identified; or functionally redundant buildings with new use agreed but not yet implemented.

NOTE Last year's priority category is shown in brackets (otherwise, New Entry is noted).

- CA LB
- LB LPA NP RPG SM
- Conservation Area Listed Building Local Planning Authority National Park Registered Park and Garden Scheduled Monument
- UA Unitary Authority WHS World Heritage Site

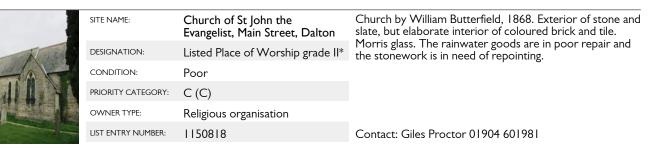
HERITAGE AT RISK 2018 / YORKSHIRE / HAMBLETON

	SITE NAME:	Church of St Mary, Church Wynd, Alne	A largely Norman church, although with medieval extensions and insertions. The nave south wall appears to
	DESIGNATION:	Listed Place of Worship grade I, CA	be a Georgian rebuild, although resetting (and jumbling) the fine Norman doorway. The tower is largely of 1766 and has a brick upper stage. The roofs and drainage are in
	CONDITION:	Poor	poor repair. A Heritage Lottery Fund Grant for Places or Worship is supporting repairs, which started in 2018.
O Dave	PRIORITY CATEGORY:	F (D)	worship is supporting repairs, which started in 2010.
	OWNER TYPE:	Religious organisation	
	LIST ENTRY NUMBER:	1151297	Contact: Giles Proctor 01904 601981
© Historic England			



	SITE NAME:	Church of St Peter, Bridge Street, Brafferton	An unusual church, the Perpendicular east end and tower separated by an aisleless nave of 1826 to 1831 by JB		
3	DESIGNATION:	Listed Place of Worship grade II*, CA	Pritchett. The tower pointing is poor and the belfry windows are deteriorating. The sandstone of the nave wal is extensively face-bedded and is eroding. The chancel		
1	CONDITION:	Poor	parapets are decaying. A Heritage Lottery Fund Grant for Places of Worship is supporting repair, which started in		
1		2018.			
	OWNER TYPE:	Religious organisation			
	LIST ENTRY NUMBER:	1314926	Contact: Giles Proctor 01904 601981		

© Historic England



© Historic England

	SITE NAME:	Church of St Wilfrid, Great Langton	Small medieval country church of roughcast cobble under a slate roof. The roof is in very poor condition and the	
alles!	DESIGNATION:	Listed Place of Worship grade II	roughcast is deteriorating.	
A all	CONDITION:	Very bad		
-017	PRIORITY CATEGORY:	C (C)		
	OWNER TYPE:	Religious organisation		
	LIST ENTRY NUMBER:	1315473	Contact: Giles Proctor 01904 601981	

© Historic England

ř	SITE NAME:	All Saints Church, Cherry Avenue, Newton-on-Ouse	Church of 1848 by GT Andrews, incorporating the Norman tower from the previous building. The spire is a
	DESIGNATION:	Listed Place of Worship grade II, CA	local landmark. The nave and aisle roofs have been recovered with a Heritage Lottery Fund Grant for Places of Worship. Further HLF grant has been offered for project
0 60 60	CONDITION:	Poor	development leading to the recovering of the remaining roofs.
m	PRIORITY CATEGORY:	D (F)	
	OWNER TYPE:	Religious organisation	
	LIST ENTRY NUMBER:	1190709	Contact: Giles Proctor 01904 601981
c England			

© Historic England

PRIORITY CA	ATEGORIES
-------------	-----------

- Immediate risk of further rapid deterioration or loss of fabric; no А
- Immediate risk of further rapid deterioration or loss of fabric; solution agreed but not yet В implemented.
- C Slow decay; no solution agreed.
- Slow decay; solution agreed but F not yet implemented.

D

Е

use).

Under repair or in fair to good repair, but no user identified; or under threat of vacancy with no obvious new user (applicable only to buildings capable of beneficial

Repair scheme in progress and (where applicable) end use or user identified; or functionally redundant buildings with new use agreed but not yet implemented.

NOTE Last year's priority category is shown in brackets (otherwise, New Entry is noted).

- CA LB
- LPA
- Conservation Area Listed Building Local Planning Authority National Park
- NP RPG
- Registered Park and Garden Scheduled Monument SM
- UA WHS Unitary Authority World Heritage Site

HERITAGE AT RISK 2018 / YORKSHIRE / HAMBLETON

e na	At St
4	TE
	in ally
	12 A

SITE NAME: Church of St Mary, Kirkings Lane, Over Silton, Hambleton DESIGNATION: Listed Place of Worship grade II* CONDITION: Poor PRIORITY CATEGORY: F (D) OWNER TYPE: Religious organisation LIST ENTRY NUMBER: 1150956

A remote medieval church, in the middle of a field. The roof of the Norman nave is hidden behind a parapet, but the roof of the medieval chancel is covered with coarse stone slates. This roof and that of the adjoining vestry are in poor repair. In fulfilment of its responsibilities for Chancel Liability for this particular building the Church Commissioners are supporting the re-covering of the chancel roof. A Heritage Lottery Fund Grant for Places of Worship is supporting the cost of the remaining repairs. Work started in 2018.

Contact: Giles Proctor 01904 601981

© Historic England

SITE NAME:	Medieval moated grange 160m south east of The C	Grange, Balk	
DESIGNATION:	Scheduled Monument	LIST ENTRY NUMBER:	1015920
CONDITION:	Generally satisfactory but with significant localised problems	TREND:	Declining
PRINCIPAL VULNERABILITY:	Drainage/dewatering	NEW ENTRY ?:	No
OWNER TYPE:	Private	CONTACT:	Jane Jackson 01904 601880
SITE NAME:	Round barrow 150m south of Warren House, Bra	ndsby-cum-Stearsby	y
DESIGNATION:	Scheduled Monument	LIST ENTRY NUMBER:	1013601
CONDITION:	Extensive significant problems	TREND:	Improving
PRINCIPAL VULNERABILITY:	Bracken	NEW ENTRY?:	No
OWNER TYPE:	Private	CONTACT:	Jenny Lee 01904 601933
SITE NAME:	Round barrow 300m east of Warren House, Brand	dsby-cum-Stearsby	
DESIGNATION:	Scheduled Monument	LIST ENTRY NUMBER:	1013600
CONDITION:	Extensive significant problems	TREND:	Improving
PRINCIPAL VULNERABILITY:	Bracken	NEW ENTRY?:	No
OWNER TYPE:	Private	CONTACT: Jenny Lee 01904 601933	
SITE NAME:	Round barrow 300m west of Quarry House, Brand	dsby-cum-Stearsby	
DESIGNATION:	Scheduled Monument	LIST ENTRY NUMBER:	1013602
CONDITION:	Extensive significant problems	TREND:	Improving
PRINCIPAL VULNERABILITY:	Bracken	NEW ENTRY?:	No
OWNER TYPE:	Private	CONTACT:	Jenny Lee 01904 601933
SITE NAME:	Round barrow 450m north east of Hagg Farm, Bra	indsby-cum-Stearsb	y / Dalby-cum-Skewsby
DESIGNATION:	Scheduled Monument	LIST ENTRY NUMBER:	1013592
CONDITION:	Generally unsatisfactory with major localised problems	TREND:	Improving
PRINCIPAL VULNERABILITY:	Bracken	NEW ENTRY ?:	No
OWNER TYPE:	Private	CONTACT:	Jenny Lee 01904 601933
SITE NAME:	Moated site immediately south of Danby Wiske ch	urch, Danby Wiske	e with Lazenby
DESIGNATION:	Scheduled Monument	LIST ENTRY NUMBER:	1020346
CONDITION:	Generally satisfactory but with minor localised problems	TREND:	Stable
PRINCIPAL VULNERABILITY:	Gardening	NEW ENTRY?:	No
OWNER TYPE:	Private	CONTACT:	Jenny Lee 01904 601933

PRIORITY CATEGORIES

Immediate risk of further rapid deterioration or loss of fabric; no А

D

Е

- solution agreed. Immediate risk of further rapid deterioration or loss of fabric; В solution agreed but not yet implemented.
- C Slow decay; no solution agreed.

Slow decay; solution agreed but F not yet implemented.

Under repair or in fair to good repair, but no user identified; or under threat of vacancy with no obvious new user (applicable only to buildings capable of beneficial use).

Repair scheme in progress and (where applicable) end use or user identified; or functionally redundant buildings with new use agreed but not yet implemented.

NOTE Last year's priority category is shown in brackets (otherwise, New Entry is noted).

- CA LB
- LPA
- Conservation Area Listed Building Local Planning Authority National Park NP RPG
 - Registered Park and Garden Scheduled Monument
- SM UA WHS
 - Unitary Authority World Heritage Site

HERITAGE AT RISK 2018 / YORKSHIRE / HAMBLETON

SITE NAME:	Deighton moated site, Deighton		
DESIGNATION:	Scheduled Monument	LIST ENTRY NUMBER:	1004099
CONDITION:	Generally satisfactory but with minor localised problems	Unknown	
PRINCIPAL VULNERABILITY:	Drainage/dewatering	NEW ENTRY?:	No
OWNER TYPE:	Private	CONTACT:	Jane Jackson 01904 601880
SITE NAME:	Lime kilns 400m south west of Furlands, Kepwick	/ Borrowby	
DESIGNATION:	Scheduled Monument	LIST ENTRY NUMBER:	1021190
CONDITION:	Generally satisfactory but with significant localised problems	TREND:	Improving
PRINCIPAL VULNERABILITY:	Deterioration - in need of management	NEW ENTRY?:	No
OWNER TYPE:	Private	CONTACT:	Jenny Lee 01904 601933
SITE NAME:	Section of cross ridge dyke and earthworks in Ron	nan Plantation, Oul	ston Moor, Oulston
DESIGNATION:	Scheduled Monument, part in RPG grade II	LIST ENTRY NUMBER:	1013438
CONDITION:	Extensive significant problems	TREND:	Improving
PRINCIPAL VULNERABILITY:	Bracken	NEW ENTRY?:	No
OWNER TYPE:	Private	CONTACT:	Jenny Lee 01904 601933
SITE NAME:	Sand Hutton Cross boundary cross 600m north ea	ast of the Old Vicar	age, Sandhutton
DESIGNATION:	Scheduled Monument	LIST ENTRY NUMBER:	1011748
CONDITION:	Generally satisfactory but with significant localised problems	TREND:	Unknown
PRINCIPAL VULNERABILITY:	Arable clipping	NEW ENTRY?:	No
OWNER TYPE:	Private	CONTACT:	Jenny Lee 01904 601933
SITE NAME:	A moated site 100m east of St Mary Magdalene's C	Church, Thirsk	
DESIGNATION:	Scheduled Monument, CA	LIST ENTRY NUMBER:	1008179
CONDITION:	Generally unsatisfactory with major localised problems	TREND:	Declining
PRINCIPAL VULNERABILITY:	Drainage/dewatering	NEW ENTRY?:	No
OWNER TYPE:	Private	CONTACT:	Jane Jackson 01904 601880
SITE NAME:	Round barrow known as Gospel Hill, 80m south w	vest of Pasture Hou	ise, Thornton Watlass
DESIGNATION:	Scheduled Monument	LIST ENTRY NUMBER:	1018922
CONDITION:	Generally satisfactory but with significant localised problems	TREND:	Unknown
PRINCIPAL VULNERABILITY:	Arable clipping	NEW ENTRY?:	No
OWNER TYPE:	Private	CONTACT:	Jenny Lee 01904 601933
SITE NAME:	Maiden Bower and Cock Lodge: a motte and baile; outwork, Topcliffe	y castle, moated site	e, windmill mound and associated linear
DESIGNATION:	Scheduled Monument	LIST ENTRY NUMBER:	1011612
CONDITION:	Generally satisfactory but with minor localised problems	TREND:	Stable
PRINCIPAL VULNERABILITY:	Vehicle damage/erosion - moderate NEW ENTRY?: No		
OWNER TYPE:	Private CONTACT: Jenny Lee 01904 601933		

PRIORITY CATEGORIES

Immediate risk of further rapid deterioration or loss of fabric; no А

B Immediate risk of further rapid deterioration or loss of fabric; solution agreed.
 C Slow decay; no solution agreed.

 D Slow decay; solution agreed but F not yet implemented.
 E Under repair or in fair to good repair, but no user identified; or under threat of vacancy with no obvious new user (applicable only to buildings capable of beneficial use) use).

Repair scheme in progress and (where applicable) end use or user identified; or functionally redundant buildings with new use agreed but not yet implemented.

NOTE Last year's priority category is shown in brackets (otherwise, New Entry is noted).

- CA Conservation Area LB Listed Building LPA Local Planning Authon NP National Park RPG Registered Park and 0 SM Scheduled Monumen UA Unitary Authority WHS World Heritage Site
 - Conservation Area Listed Building Local Planning Authority National Park Registered Park and Garden Scheduled Monument

HERITAGE AT RISK 2018 / YORKSHIRE / HAMBLETON / HARROGATE

SITE NAME:	Three round barrows at Three Hills 500m north east of Camp House, West Tanfield		
DESIGNATION:	Scheduled Monument	LIST ENTRY NUMBER:	1015764
CONDITION:	Generally satisfactory but with minor localised problems	TREND:	Improving
PRINCIPAL VULNERABILITY:	Arable ploughing	NEW ENTRY ?:	No
OWNER TYPE:	Private	CONTACT:	Nicola Brown 01904 601985
SITE NAME:	Earth circles, cursus, pit alignments and burial sites near Nosterfield and Thornborough, including Centre Hill round barrow, West Tanfield / East Tanfield		
DESIGNATION:	Scheduled Monument	LIST ENTRY NUMBER:	1004912
CONDITION:	Generally satisfactory but with significant localised problems	TREND:	Improving
PRINCIPAL VULNERABILITY:	Arable ploughing	NEW ENTRY?:	No
OWNER TYPE:	Private	CONTACT:	Nicola Brown 01904 601985
ITE NAME:	Round barrow on Rabbit Hill, 120m north of High	Park House, Winto	on, Stank and Hallikeld
DESIGNATION:	Scheduled Monument	LIST ENTRY NUMBER:	1020353
CONDITION:	Unknown	TREND:	Unknown
PRINCIPAL VULNERABILITY:	Arable clipping	NEW ENTRY ?:	No
OWNER TYPE:	Private	CONTACT:	Jane Jackson 01904 601880
SITE NAME:	Four round barrows on Yearsley Moor 200m sout	h west of High Lior	ns' Lodge, Yearsley
DESIGNATION:	Scheduled Monument, RPG grade II	LIST ENTRY NUMBER:	1013446
CONDITION:	Generally unsatisfactory with major localised problems	TREND:	Improving
PRINCIPAL VULNERABILITY:	Bracken	NEW ENTRY ?:	No
OWNER TYPE:	Private	CONTACT:	Jenny Lee 01904 601933
ITE NAME:	Round barrow on Yearsley Moor 400m south wes	t of High Lions' Loc	lge, Yearsley
DESIGNATION:	Scheduled Monument, RPG grade II	LIST ENTRY NUMBER:	1013447
CONDITION:	Generally unsatisfactory with major localised problems	TREND:	Improving
PRINCIPAL VULNERABILITY:	Forestry	NEW ENTRY?:	No
OWNER TYPE:	Private	CONTACT:	Jenny Lee 01904 601933
SITE NAME:	Two round barrows on Yearsley Moor 550m sout	h west of High Lior	ns' Lodge, Yearsley
DESIGNATION:	Scheduled Monument, RPG grade II	LIST ENTRY NUMBER:	1013449
CONDITION:	Extensive significant problems	TREND:	Stable
RINCIPAL VULNERABILITY:	Forestry	NEW ENTRY ?:	No
OWNER TYPE:	Private	CONTACT:	Jenny Lee 01904 601933
HARROGATE			
*	SITE NAME: Church of St Mary, Harlow		uilt c1916 by Sir Walter Tapper.



E			
	SITE NAME:	Church of St Mary, Harlow Terrace, Harrogate	Former church built c1916 by Sir Walter Tapper. Deterioration of the stone has occurred from an early
	DESIGNATION:	Listed Building grade II*, CA	date. There is evidence that the mineral felt to the aisle roofs is leaking. Proposals to convert the church to a new
	CONDITION:	Poor	use are under consideration.
	OCCUPANCY:	Vacant/not in use	
	PRIORITY CATEGORY:	D (D)	
	OWNER TYPE:	Commercial company	
	LIST ENTRY NUMBER:	1149482	Contact: Giles Proctor 01904 601981

© Historic England

PRIORITY CATEGORIES

- Immediate risk of further rapid deterioration or loss of fabric; no А
- B Immediate risk of further rapid deterioration or loss of fabric; solution agreed.
 C Slow decay; no solution agreed.

- D Slow decay; solution agreed but F not yet implemented.
 E Under repair or in fair to good repair, but no user lidentified; or under threat of vacancy with no obvious new user (applicable only to buildings capable of beneficial use) use).
 - Repair scheme in progress and (where applicable) end use or user identified; or functionally redundant buildings with new use agreed but not yet implemented.
- NOTE Last year's priority category is shown in brackets (otherwise, New Entry is noted).

- CA Conservation Area LB Listed Building LPA Local Planning Authon NP National Park RPG Registered Park and 0 SM Scheduled Monumen UA Unitary Authority WHS World Heritage Site Conservation Area Listed Building Local Planning Authority National Park Registered Park and Garden Scheduled Monument

HERITAGE AT RISK 2018 / YORKSHIRE / HARROGATE

HERITAGE AT RISK 2018 / YORKS				
	SITE NAME:	Coach house and bee hives approx 10 metres to north of Nutwith Cote, Grewelthorpe Road, Burton-on-Yore	Coach house with bee hives, mid C18. The rear wall of the coach house is settling and the end return of the bee hives is failing. There are structural cracks to the right hand return and rear. Some of the copings are missing from the	
6	DESIGNATION:	Listed Building grade II*	rear gable. Pointing is failing, leaving some stone loose. A schedule of repairs has been drawn up by Historic England	
	CONDITION:	Poor	and work is being undertaken with the support of an Area of Outstanding Natural Beauty grant managed by	
	OCCUPANCY:	Part occupied/part in use	Harrogate Borough Council.	
	PRIORITY CATEGORY:	F (D)		
© Harrogate Borough Council	OWNER TYPE:	Private		
	LIST ENTRY NUMBER:	32066	Contact: Giles Proctor 01904 601981	
	SITE NAME:	Outbuilding approx 20m to north of Nutwith Cote, Grewelthorpe Road, Burton- on-Yore	Early C18 outbuilding/store. The building has been vac for some time. Emergency re-roofing in corrugated asbestos was carried out many years ago. Building is slo decaying, with open joints and defective rainwater good	
	DESIGNATION:	Listed Building grade II*	The corrugated asbestos roof appears to be failing at the ridge and at one of the gables. A schedule of repairs has	
	CONDITION:	Fair	been drawn up by Historic England and work is being undertaken with the support of an Area of Outstanding	
	OCCUPANCY:	Vacant/not in use	Natural Beauty grant managed by Harrogate Borough	
	PRIORITY CATEGORY:	F (D)	Council.	
© Harrogate Borough Council	OWNER TYPE:	Private		
	LIST ENTRY NUMBER:	1316886	Contact: Giles Proctor 01904 601981	
	SITE NAME:	Temple of Victory with railed enclosure, Allerton Park, Flaxby	Summerhouse or view point, 1790, situated on a knoll in the park, to north west of the house, with extensive views	
	DESIGNATION:	Listed Building grade II*, RPG grade II	from the Temple over the park and surrounding landscape. Re-roofed, cornice repaired and building made secure some years ago with grant aid from Historic England and	
	CONDITION:	Fair	Harrogate Borough Council. Further repairs are underway with the support of a grant from Allerton Park Landscape	
	OCCUPANCY:	Vacant/not in use	and Cultural Heritage Fund.	

© Historic England



Classical Orangery in walled garden with flanking pavilions, circa 1785 by William Belwood. One surviving glasshouse, SITE NAME: Orangery with flanking walls, bothies and pavilion (Ripley Castle), Ripley circa 1840, now repaired and the East Pavilion also repaired. Bothies, mostly in poor condition, to rear, Listed Building grade II*, RPG although some recently repaired and converted to new DESIGNATION: grade II, CA uses. The Orangery remains in use, but the balustrade has been dismantled and the cornice has been temporarily CONDITION: Poor supported to prevent collapse. OCCUPANCY: Part occupied/part in use PRIORITY CATEGORY: C (C) OWNER TYPE: Private LIST ENTRY NUMBER: 1315394 Contact: Giles Proctor 01904 601981



	SITE NAME:	Butterton Bridge, Sawley / Warsill	Medieval bridge, now crossed by a public footpath. The structure is overgrown and decaying and there is danger of
	DESIGNATION:	Scheduled Monument	structural collapse. The bridge is now under new ownership.
	CONDITION:	Poor	
	OCCUPANCY:	N/A	
	PRIORITY CATEGORY:	C (C)	
	OWNER TYPE:	Commercial company	
uncil	LIST ENTRY NUMBER:	1004202	Contact: Giles Proctor 01904 601981

PRIORITY CATEGORIES

© Harrogate Borough Cou

- Immediate risk of further rapid deterioration or loss of fabric; no А
- solution agreed. Immediate risk of further rapid deterioration or loss of fabric; В solution agreed but not yet implemented.
- C Slow decay; no solution agreed.
- Slow decay; solution agreed but F not yet implemented. D Under repair or in fair to good repair, but no user identified; or under threat of vacancy with no Е obvious new user (applicable only to buildings capable of beneficial

use).

PRIORITY CATEGORY:

LIST ENTRY NUMBER:

OWNER TYPE:

F (F)

1315590

Charity (heritage)

Repair scheme in progress and (where applicable) end use or user identified; or functionally redundant buildings with new use agreed but not yet implemented.

NOTE Last year's priority category is shown in brackets (otherwise, New Entry is noted).

Contact: Giles Proctor 01904 601981

- CA LB
- LPA
- Conservation Area Listed Building Local Planning Authority National Park NP RPG
- Registered Park and Garden Scheduled Monument SM
- UA WHS Unitary Authority World Heritage Site

HERITAGE AT RISK 2018 / YORKSHIRE / HARROGATE

© Historic England	SITE NAME:	Dob Park Lodge, Dob Park Lane, Weston	Ruins of a C17 park lodge, now roofless structure three storeys high. Scheduled as a monument in 1997. Historic
	DESIGNATION:	Scheduled Monument	England has grant-aided emergency works. An archaeological assessment and feasibility study have been
	CONDITION:	Poor	produced and a project for the repair and sustainable reuse of the structure has been developed. A planning
	OCCUPANCY:	Vacant/not in use	application has been submitted for the conversion of the
	PRIORITY CATEGORY:	D (D)	ruin into a single dwelling.
	OWNER TYPE:	Commercial company	
	LIST ENTRY NUMBER:	1015630	Contact: Giles Proctor 01904 601981

	SITE NAME:	Church of St James, Wide Howe Lane, Baldersby	Church of 1856 designed in a High Victorian style by William Butterfield for Viscount Downe of Baldersby Park.
	DESIGNATION:	Listed Place of Worship grade I, CA	Constructed from snecked stone with ashlar dressings and a roof of mixed materials. Internally Butterfield's interior remains intact. The nave and chancel roofs have been re-
	CONDITION: Fair covered and the east window has be aisle roofs are still in need of repair.	covered and the east window has been repaired, but the	
	PRIORITY CATEGORY:	D (D)	
	OWNER TYPE:	Religious organisation	
	LIST ENTRY NUMBER:	1296495	Contact: Giles Proctor 01904 601981
listoric England			

© His ngl

SITE NAME:	Cairnfield, enclosures, boulder walling, hollow way at 370m south east of Crag House, Askwith	and carved rocks t	owards edge of Snowden Carr centred
DESIGNATION:	Scheduled Monument	LIST ENTRY NUMBER:	1014304
CONDITION:	Generally satisfactory but with significant localised problems	TREND:	Declining
PRINCIPAL VULNERABILITY:	Plant growth	NEW ENTRY?:	No
OWNER TYPE:	Private	CONTACT:	Jane Jackson 01904 601880
SITE NAME:	Henge monument 300m north of Nunwick, Hutto	n Conyers	
DESIGNATION:	Scheduled Monument	LIST ENTRY NUMBER:	1012724
CONDITION:	Extensive significant problems	TREND:	Declining
PRINCIPAL VULNERABILITY:	Arable ploughing	NEW ENTRY?:	No
OWNER TYPE:	Private	CONTACT:	Nicola Brown 01904 601985
SITE NAME:	Hutton Hall (site of), Hutton Conyers		
DESIGNATION:	Scheduled Monument	LIST ENTRY NUMBER:	1004074
CONDITION:	Generally satisfactory but with significant localised problems	TREND:	Stable
PRINCIPAL VULNERABILITY:	Drainage/dewatering	NEW ENTRY?:	No
OWNER TYPE:	Private	CONTACT:	Nicola Brown 01904 601985
SITE NAME:	Round barrow in Harland's Plantation, Hutton Cor	nyers	
DESIGNATION:	Scheduled Monument	LIST ENTRY NUMBER:	1009785
CONDITION:	Generally unsatisfactory with major localised problems	TREND:	Declining
PRINCIPAL VULNERABILITY:	Forestry	NEW ENTRY?:	No
OWNER TYPE:	Private	CONTACT:	Nicola Brown 01904 601985

PRIORITY CATEGORIES

Immediate risk of further rapid deterioration or loss of fabric; no А

- Immediate risk of further rapid deterioration or loss of fabric; solution agreed but not yet В
- implemented. C Slow decay; no solution agreed.

 D Slow decay; solution agreed but F not yet implemented.
 E Under repair or in fair to good repair, but no user identified; or under threat of vacancy with no obvious new user (applicable only to buildings capable of beneficial use) use).

Repair scheme in progress and (where applicable) end use or user identified; or functionally redundant buildings with new use agreed but not yet implemented.

NOTE Last year's priority category is shown in brackets (otherwise, New Entry is noted).

- CA Conservation Area LB Listed Building LPA Local Planning Authon NP National Park RPG Registered Park and 0 SM Scheduled Monumen UA Unitary Authority WHS World Heritage Site

 - Conservation Area Listed Building Local Planning Authority National Park Registered Park and Garden Scheduled Monument

HERITAGE AT RISK 2018 / YORKSHIRE / HARROGATE

SITE NAME:	Medieval monast	ic fishponds immediately east of F	Park House, Marking	gton with Wallerthwaite		
DESIGNATION:	Scheduled Monur	ment	LIST ENTRY NUMBER:	1018691		
CONDITION:	Generally unsatis problems	factory with major localised	TREND:	Declining		
PRINCIPAL VULNERABILITY:	Vehicle damage/	erosion - extensive	NEW ENTRY ?:	No		
OWNER TYPE:	Private		CONTACT:	Nicola Brown 01904 601985		
SITE NAME:	Howe Hill motte	e and bailey castle, North Deightc	n			
DESIGNATION:	Scheduled Monur	ment	LIST ENTRY NUMBER:	1015541		
CONDITION:	Generally unsatis problems	factory with major localised	TREND:	Declining		
PRINCIPAL VULNERABILITY:	Animal burrowing	g - Badger - extensive	NEW ENTRY?:	No		
OWNER TYPE:	Private		CONTACT:	Jane Jackson 01904 601880		
	SITE NAME:	Allerton Park, Allerton Mauleverer with Hopperton / Flaxby	country house, s enlarged in the 1	d gardens which provide the setting for a urrounded by parkland which was 720s and reworked in the 1770s. C20		
ALA	DESIGNATION:	Registered Park and Garden grade II, 19 LBs	the historic lands	ng has significantly changed the character of scape and a number of listed structures ar n. Proposals to repair the buildings are		
	CONDITION:	Generally unsatisfactory with major localised problems		under development.		
	VULNERABILITY:	Medium				
© Historic England	TREND:	Declining				
	NEW ENTRY?:	No				
	OWNER TYPE:	Mixed, multiple owners				
	LIST ENTRY NUMBER:	1000402	Contact: Chris N	1ayes 0191 269 1226		
E. V.	SITE NAME:	Plumpton Rocks, Plompton		e grounds laid out with advice from John nds for a country house built within a pre-		

10 - X	SITE NAME:	Plumpton Rocks, Plompton	Mid-C18 pleasure grounds laid out with advice from John
18 adale	DESIGNATION:	Registered Park and Garden grade II*, 13 LBs, part in CA	Carr as the grounds for a country house built within a pre- existing park of C16 origin. Painted by JMW Turner in 1798. Landscape designed around an artificial lake
	CONDITION:	Generally satisfactory but with minor localised problems	contained by dam, probably designed by John Carr. Lake surrounded by picturesque sandstone outcrops, often surmounted by trees. The lake has been de-silted and the
	VULNERABILITY:	Medium	dam has been repaired. Some further works are required
	TREND:	Improving	to meet the Reservoirs Act.
	NEW ENTRY ?:	No	
© Historic England	OWNER TYPE:	Private	
	LIST ENTRY NUMBER:	1000535	Contact: Giles Proctor 01904 601981



© Historic England

Cillin.	SITE NAME:	Swinton Castle, Swinton with Warthermarske	Gardens and extensive pleasure grounds with grottos, rustic bridges and rockwork laid out between 1796 and
and the second	DESIGNATION:	Registered Park and Garden grade II*, 6 LBs	c1820 under the direction of Adam Mickle the second and others for Sir William Danby, incorporating lakes and landscaping of c1760. The park probably has C17 or earlier
and the second	CONDITION:	Generally satisfactory but with significant localised problems	origins. A significant proportion of the tree cover has reached maturity and beyond, some structures are in poor condition and water bodies in Quarry Gill woods are
Mar Sa	VULNERABILITY:	Medium	heavily silted.
	TREND:	Declining	
	NEW ENTRY?:	No	
	OWNER TYPE:	Private, multiple owners	
	LIST ENTRY NUMBER:	1001074	Contact: Chris Mayes 0191 269 1226

PRIORITY CATEGORIES

- Immediate risk of further rapid deterioration or loss of fabric; no А
- B Immediate risk of further rapid deterioration or loss of fabric; solution agreed.
 C Slow decay; no solution agreed.
- D Slow decay; solution agreed but F not yet implemented.
 E Under repair or in fair to good repair, but no user identified; or under threat of vacancy with no obvious new user (applicable only to buildings capable of beneficial use)

use).

Repair scheme in progress and (where applicable) end use or user identified; or functionally redundant buildings with new use agreed but not yet implemented.

NOTE Last year's priority category is shown in brackets (otherwise, New Entry is noted).

- CA Conservation Area LB Listed Building LPA Local Planning Authon NP National Park RPG Registered Park and 0 SM Scheduled Monumen UA Unitary Authority WHS World Heritage Site Conservation Area Listed Building Local Planning Authority National Park Registered Park and Garden Scheduled Monument

SITE NAME:



© Battlefields Trust

Battle of Boroughbridge, Boroughbridge / Langthorpe / Milby	Thomas Earl of Lancaster's 1322 revolt against Edward ended with defeat as his army attempted to retreat nor and cross the River Ure. Much of the battlefield lies und
Registered Battlefield, 2 LBs, part in CA	modern Boroughbridge and there is further pressure for expansion north of the river.
Generally satisfactory but with significant localised problems	
Medium	
Stable	
D (D)	
Private	
1000003	Contact: Jane Jackson 01904 601880
	Boroughbridge / Langthorpe / Milby Registered Battlefield, 2 LBs, part in CA Generally satisfactory but with significant localised problems Medium Stable D (D) Private

Ruins of Whorlton Castle

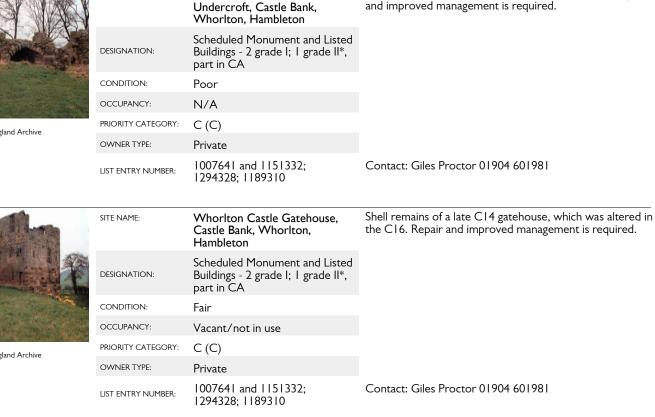
NORTH YORK MOORS (NP)



© Historic England Archive



© Historic England Archive





inte	SITE NAME:	Arden Mill, Nr. Main Lane, Hawnby, Ryedale	Early C18 water-powered corn mill, containing mainly timber original machinery, with some C19 cast iron
	DESIGNATION:	Listed Building grade II*	replacements. Damaged in floods in 2007; holding repairs undertaken, timber machinery now in need of stabilisation.
and the second	CONDITION:	Poor	
Million	OCCUPANCY:	Vacant/not in use	
and and	PRIORITY CATEGORY:	C (C)	
1	OWNER TYPE:	Private	
	LIST ENTRY NUMBER:	1391800	Contact: Jenny Lee 01904 601933

© Historic England

PRIORITY CATEGORIES

- Immediate risk of further rapid deterioration or loss of fabric; no А
- solution agreed. Immediate risk of further rapid В deterioration or loss of fabric; solution agreed but not yet implemented.
- С Slow decay; no solution agreed.
- Slow decay; solution agreed but $\ \ F$ not yet implemented.

D

Е

Under repair or in fair to good repair, but no user identified; or under threat of vacancy with no obvious new user (applicable only to buildings capable of beneficial use)

Repair scheme in progress and (where applicable) end use or user identified; or functionally redundant buildings with new use agreed but not yet implemented.

NOTE Last year's priority category is shown in brackets (otherwise, New Entry is noted).

ABBREVIATIONS

C14 castle. Parts of two vaulted chambers remain. Repair

and improved management is required.

- Conservation Area Listed Building CA
- LB I PA
- Local Planning Authority National Park NP
- RPG Registered Park and Garden Scheduled Monument
- SM ÍΙΑ
- Unitary Authority World Heritage Site WHS

	SITE NAME:	Rosedale East Mines: South 'Stone' kilns and North 'Iron' kilns, Rosedale East Side, Ryedale	South 'Stone' kilns; massive rectangular stone structure 90 metres long part of the C19 iron mining complex at Rosedale East. Recent major collapse in several places. North 'Iron' kilns; also a massive rectangular stone
	DESIGNATION:	Scheduled Monument	structure 90 metres long, partly constructed with wrought iron plates which were removed following abandonment.
	CONDITION:	Poor	Recent collapse. Now included in a major project to preserve and promote the story of ironstone mining and
	OCCUPANCY:	Vacant/not in use	associated railways. Called This Exploited Land, it is an
APRIL CONTRACT	PRIORITY CATEGORY:	B (B)	initiative of the North York Moors National Park and supported by the Heritage Lottery Fund.
© Historic England	OWNER TYPE:	Private	, , , , ,
	LIST ENTRY NUMBER:	1018981	Contact: Jenny Lee 01904 601933

SITE NAME:	Round barrow 550m east of Cam House, Bilsdale I	Midcable, Hambletc	on
DESIGNATION:	Scheduled Monument	LIST ENTRY NUMBER:	1012488
CONDITION:	Generally unsatisfactory with major localised problems	TREND:	Declining
PRINCIPAL VULNERABILITY:	Other	NEW ENTRY?:	No
OWNER TYPE:	Private	CONTACT:	Jane Jackson 01904 601880
SITE NAME:	Cock Howe round barrow, Bilsdale Midcable / Hav	wnby, Hambleton	
DESIGNATION:	Scheduled Monument	LIST ENTRY NUMBER:	1015761
CONDITION:	Generally satisfactory but with significant localised problems	TREND:	Declining
PRINCIPAL VULNERABILITY:	Visitor erosion - extensive	NEW ENTRY?:	No
OWNER TYPE:	Private	CONTACT:	Jane Jackson 01904 601880
SITE NAME:	Pit alignment forming part of the Cleave Dyke syst Hambleton	em 1000m north w	rest of Dialstone Farm, Boltby,
DESIGNATION:	Scheduled Monument	LIST ENTRY NUMBER:	1010345
CONDITION:	Extensive significant problems	TREND:	Declining
PRINCIPAL VULNERABILITY:	Arable ploughing	NEW ENTRY ?:	No
OWNER TYPE:	Private	CONTACT:	Jenny Lee 01904 601933
SITE NAME:	Pit alignment, part of the Cleave Dyke prehistoric High Paradise, Boltby, Hambleton	boundary system ar	nd round barrow 450m south east of
DESIGNATION:	Scheduled Monument	LIST ENTRY NUMBER:	1015576
CONDITION:	Extensive significant problems	TREND:	Declining
PRINCIPAL VULNERABILITY:	Arable ploughing	NEW ENTRY ?:	No
OWNER TYPE:	Private	CONTACT:	Jenny Lee 01904 601933
SITE NAME:	Round barrow 650m east of South Woods, Boltby	, Hambleton	
DESIGNATION:	Scheduled Monument	LIST ENTRY NUMBER:	1010343
CONDITION:	Extensive significant problems	TREND:	Declining
PRINCIPAL VULNERABILITY:	Arable ploughing	NEW ENTRY?:	No
OWNER TYPE:	Private	CONTACT:	Jane Jackson 01904 601880
SITE NAME:	Ayton Banks alum works, Great Ayton, Hambletor	1	
SITE NAME: DESIGNATION:	Ayton Banks alum works, Great Ayton, Hambletor Scheduled Monument	LIST ENTRY NUMBER:	1020347
	· · ·		1 020347 Declining
DESIGNATION:	Scheduled Monument Generally unsatisfactory with major localised	LIST ENTRY NUMBER:	

PRIORITY CATEGORIES

Immediate risk of further rapid deterioration or loss of fabric; no А

Immediate risk of further rapid deterioration or loss of fabric; solution agreed but not yet В

implemented. C Slow decay; no solution agreed.

D Slow decay; solution agreed but F not yet implemented.
 E Under repair or in fair to good repair, but no user identified; or under threat of vacancy with no obvious new user (applicable only to buildings capable of beneficial use)

use).

Repair scheme in progress and (where applicable) end use or user identified; or functionally redundant buildings with new use agreed but not yet implemented.

NOTE Last year's priority category is shown in brackets (otherwise, New Entry is noted).

ABBREVIATIONS

- CA Conservation Area LB Listed Building LPA Local Planning Authon NP National Park RPG Registered Park and 0 SM Scheduled Monumen UA Unitary Authority WHS World Heritage Site

Conservation Area Listed Building Local Planning Authority National Park Registered Park and Garden Scheduled Monument

Concentration Constraints Deckning Generally satisfactory but with significant localised problems TREND: Deckning RERICION VULNERABILITY: Arable clipping New WATRY: No WILL DECKNING Private CONTACT: Jenny Lee 01904 601933 WITE NAME Round barrow 40m west of Butcher's Wood, Kepwick Hambleton USI BUTAT NAMESE JO08584 CONTACT: Benny Lee 01904 601933 TREND: Deckning Desknation Scheduled Monument USI BUTAT NAMESE JO08584 CONTACT: Bracken No No CONTACT: Bracken No No CONTACT: Brany Lee 01904 601933 TREND: Deckning CONTACT: Bracken No Deckning Deckning CONTACT: Bracken No Deckning Deckning Contact: Scheduled Monument USI BUTACT No Deckning Contact: Private Contract: Jenny Lee 01904 601933 Scheduled Monument USI BUTACT Jenny Lee 01904 601933 </th <th>SITE NAME:</th> <th>Great Ayton Moor cairn cemetery and earthworks</th> <th>s, Great Ayton, Har</th> <th>nbleton</th>	SITE NAME:	Great Ayton Moor cairn cemetery and earthworks	s, Great Ayton, Har	nbleton
problemsproblemsfor a final of a	DESIGNATION:	Scheduled Monument	LIST ENTRY NUMBER:	1004102
WINDER THE: Private CONTACT: Jenny Lee 01904 601933 ARE NATE: Section of the Cleave Dyke system known as Hesketh Dike and Silver Hill round barrow, Hawnby / Old BERGANION: Scheduled Monument ISS ENTER NURSA: IO15575 SERVICEN Scheduled Monument ISS ENTER NURSA: IO15575 SERVICEN Anabie Clepping New DATAR: No STREMARC Anabie Clepping New DATAR: IO05584 STREMARC Round barrow 40m west of Butcher's Wood, Kepwickt, Hambleton IO05584 IO03584 STREMARC Scheduled Monument ISS ENTER NURSA: IO03584 STREMARC Scheduled Monument ISS ENTER NURSA: IO03584 STREMARC Generally unstificatory with major localised IRENO Declining STREMARC Round barrow 250m north of Cowesby Wood, Kepwickt, Hambleton IO03583 IO03583 STREMARC Round barrow 250m north of Cowesby Wood, Kepwickt, Hambleton IO03583 IO03583 STREMARC Scheduled Monument ISS ENTER NURSE IO03583 IO03583 STREMARC Round barrow 250m north of Cowesby Wo	CONDITION:		TREND:	Unknown
ATTENANCE Section of the Cleave Dyke system known as Hesketh Dike and Silver Hill round barrow, Hawnby / Old SHE NAME Scheduled Monument List INTENTION Dis575 Section of the Cleave Dyke system known as Hesketh Dike and Silver Hill round barrow, Hawnby / Old Dis575 Section of the Cleave Dyke system known as Hesketh Dike and Silver Hill round barrow, Hawnby / Old Dis575 Section of the Cleave Dyke system known as Hesketh Dike and Silver Hill round barrow, Hawnby / Old Declining Section of the Cleave Dyke system known as Hesketh Dike and Silver Hill round barrow, Hawnby / Old No Section of the Cleave Dyke system known as Hesketh Dike and Silver Hill round barrow, Hawnby / Old No Section of the Cleave Dyke system Vice Attabulation Internance Declining Section of the Cleave Dyke system 200m south east District Numeiae 1008583 Declining Section of the Cleave Dyke system 200m south east District Numeiae 1008583 Declining Section of the Cleave Dyke system 200m south east District Numeiae 1008583 Declining Section of the Cleave Dyke system 200m south east District Numeiae 1008583 Declining Section of the Cleave Dyke system 200m south east District Numeiae 101993 Declining Section of the Cl	PRINCIPAL VULNERABILITY:	Visitor erosion - moderate	NEW ENTRY?:	Yes
Byland and Scawton / Bolzy, Hambleton USE MUTRY NAMEON IOISS75 Decining Scheduled Monument USE MUTRY NAMEON IOISS75 Decining Generally satisfactory but with significant localised problems memory No MEMORY NUMERABUTY Arable clipping No No MEMORY NUMERABUTY Arable clipping No Declining MEMORY NUMERABUTY Scheduled Monument INSTRY NUMERABUTY Declining Scheduled Monument INSTRY NUMERABUTY Bracken No DECONTON Generally unsatisfactory with major localised problems INSTRY NUMERABUTY Bracken No Scheduled Monument INSTRY NUMBER INSTRY NUMBER INSTRY NUMBER Declining Scheduled Monument UST STRY NUMBER INSTRY NUMBER INSTRY NUMBER Declining Streaction of the Cleave Dyke system 200m south extry HENDEN Declining INSTRY NUMBER DECONDON Generally unsatisfactory with major localised problems INSTRY NUMBER INSTRY NUMBER INSTRY NUMBER DECONDON Generally unsatisfactory with major localised problems INST	OWNER TYPE:	Private	CONTACT:	Jenny Lee 01904 601933
Control problemsGenerally statisfactory but with significant localised problemsTHEND:DeckningRINGCADAL VURNERARITYA rabie clippingNEW KITARYNoA rabie clippingNEW KITARYCONTACT:Ienny Leo (1904 601933)ATTE MARERound barrow 40m west of Butcher's Wood, KEYHambleton1005584DEDISIONScheduled MonumentUST BYIRY MARIERA1005584CONTACT:BrackenNEW DATTACT:NoDENDISIONGenerally unsatisfactory with major localised problemsINEW DATTACT:NoDENDISIONBrackenNEW DATTACT:NoDENDISIONCONTACT:Intervo 250m north of Cowesby Wood, KEY, HambletonNoDENDISIONGenerally unsatisfactory with major localised problemsINEW DATTACT:NoDENDISIONGenerally unsatisfactory with major localised problemsINEW DATTACT:ID05583DENDISIONGenerally unsatisfactory with major localised problemsINEW DATTACT:ID05693DENDISIONGenerally unsatisfactory with major localised problemsINEW DATTACT:ID01904 601933DENDISIONGenerally unsatisfactory with major localised problemsINEW DATTACT:ID01904 601933DEN	SITE NAME:	Section of the Cleave Dyke system known as Hesk Byland and Scawton / Boltby, Hambleton	eth Dike and Silver	Hill round barrow, Hawnby / Old
Construction problems Private Notify No PRINCERVAL VOLUMERMAUTTY: Arable clipping New PATRYS: No PRINCERVAL VOLUMERMAUTTY: Arable clipping CONTACT: Jenny Lee 01904 601933 RITE NAME: Round barrow 40m west of Butcher's Wood, Kepwick, Hambleton Declining DERIGNATION: Scheduled Monument UST ENTRY NUMBER IO08584 CONTACT: Jenny Lee 01904 601933 Rev ENTRY: No RENGRAL VOLUMERMAUTTY: Bracken CONTACT: Jenny Lee 01904 601933 RENGRAL VOLUMERMAUTTY: Bracken CONTACT: Jenny Lee 01904 601933 RENGRAL VOLUMERMAUTTY: Bracken UST ENTRY NUMBER IO08583 RENGRAL VOLUMERMAUTTY: Bracken UST ENTRY NUMBER IO08583 CONTACT: Jenny Lee 01904 601933 Electining ISOMONE EDERIGNATION: Scheduled Monument UST ENTRY NUMBER IO2993 CONTACT: Jenny Lee 01904 601933 IENDY IO1993 CONTACT: Scheduled Monument UST ENTRY NUMBER IO1993 CONTACT	DESIGNATION:	Scheduled Monument	LIST ENTRY NUMBER:	1015575
Provide Private CONTRCT: Jenny Lee 01904 601933 Contract: Jenny Lee 01904 601933 Jenny Lee 01904 601933 Contract: Jenny Lee 01904 601933 List INTER NUMBER DESEGNATION: Scheduled Monument List INTER NUMBER Declining CONTRACT: Jenny Lee 01904 601933 TEND: Declining CONTRACT: Brancken No Declining CONTRACT: Jenny Lee 01904 601933 TEND: Declining CONTRACT: Bracken No Declining Declining CONTRACT: Bracken No Declining Declining <	CONDITION:		TREND:	Declining
Stramme Round barrow 40m west of Butcher's Wood, Ke Justice Hambleton Design ATTON Scheduled Monument LSTENTRY NUMBER 1008584 CONDITION Generally unsatisfactory with major localised problems TREND: Declining PRENCERN VULNERABILITY: Bracken Novemation: No Strate Condition: Generally unsatisfactory with major localised problems Scheduled Monument UST ENTRY NUMBER Iono Bos 30 Strate Condition: Generally unsatisfactory with major localised problems INSENT: No Scheduled Monument UST ENTRY NUMBER Declining CONTRACT: Bracken No Scheduled Monument UST ENTRY NUMBER Declining CONTRACT: Bracken No OWNER TYPE: Private CONTACT: Benny Lee 01904 601933 Strate Name: Scheduled Monument LIST ENTRY NUMBER Iolo2993 Strate Name: Scheduled Monument LIST ENTRY NUMBER Iolo2993 Strate Name: Scheduled Monument LIST ENTRY NUMBER Iolo2913 Strate Name: Scheduled Monument </td <td>PRINCIPAL VULNERABILITY:</td> <td>Arable clipping</td> <td>NEW ENTRY?:</td> <td>No</td>	PRINCIPAL VULNERABILITY:	Arable clipping	NEW ENTRY?:	No
DesiGNATION:Scheduled MonumentLIST ENTRY NUMBER:1008584CONDITION:Generally unsatisfactory with major localised problemsTERND:DecliningRIRKOPAL VULNERABULTY:BrackenNEW ENTRY:NoOWNER TYPE:PrivateCONTACT:Jenny Lee 01904 601933DESIGNATION:Scheduled MonumentLIST ENTRY NUMBER:1008583DESIGNATION:Generally unsatisfactory with major localised problemsTERND:DecliningDESIGNATION:Generally unsatisfactory with major localised problemsTERND:NoDESIGNATION:Generally unsatisfactory with major localised problemsTERND:NoBrackenFrivateCONTACT:Jenny Lee 01904 601933DESIGNATION:Scheduled MonumentLIST ENTRY NUMBER:I012993STEE NAME:Generally unsatisfactory with major localised problemsTERND:DecliningDESIGNATION:Scheduled MonumentLIST ENTRY NUMBER:I012993DESIGNATION:Government or agencyCONTACT:Jenny Lee 01904 601933STEE NAME:Government or agencyCONTACT:NoDESIGNATION:Scheduled MonumentLIST ENTRY NUMBER:NoSTEE NAME:Kirby Bank Trod, a section of paved trackway exterNTRY:NoDESIGNATION:Scheduled MonumentLIST ENTRY NUMBER:1405913STEE NAME:Kirby Bank Trod, a section of paved trackway exterNTRY:NoDESIGNATION:Scheduled MonumentLIST ENTRY NUMBER:1003660DENTRY:Vehicle damage/erosio	OWNER TYPE:	Private	CONTACT:	Jenny Lee 01904 601933
CONDITION:Generally unsatisfactory with major localisedINEND:DecliningRINCIPAL VULNERABULTY:BrackenNEW ENTRY:NoOWNER TYPE:PrivateCONTACT:Igny Lee 01904 601933DESIGNATION:Scheduled MonumentLIST ENTRY NUMBER1008583CONDITION:Scheduled MonumentLIST ENTRY NUMBER1008503CONDITION:BrackenNEW ENTRY:NoOWNER TYPE:BrackenNEW ENTRY:NoOWNER TYPE:BrackenNEW ENTRY:NoOWNER TYPE:PrivateCONTACT:Igny Lee 01904 601933OWNER TYPE:Scheduled MonumentLIST ENTRY NUMBER1012993ORIGINATION:Scheduled MonumentLIST ENTRY NUMBER1012993CONDITION:Government or agencyCONTACT:NoOWNER TYPE:Government or agencyCONTACT:NoCONDITION:GrobelmsStrikty, HambletonNEW ENTRY:NoCONDITION:Government or agencyCONTACT:NoNOCONDITION:Scheduled MonumentLIST ENTRY NUMBER140513CONDITION:Scheduled MonumentLIST ENTRY NUMBER140513CONDITION:GrobelmsScheduled MonumentLIST ENTRY NUMBER140513CONDITION:Scheduled MonumentLIST ENTRY NUMBER140513CONDITION:PrivateNoIst ENTRY NUMBER140513CONDITION:Scheduled MonumentLIST ENTRY NUMBER140513CONDITION:PrivateNoIst ENTRY NUMBER	SITE NAME:	Round barrow 40m west of Butcher's Wood, Kep	wick, Hambleton	
problemsproblemsProductDecliningPRINCIPAL VULNERABILITY:BrackenNEW ENTRY:NoOWNER TYPE:PrivateCONTACT:Jenny Lee 01904 601933DEBIGNATION:Scheduled MonumentUST ENTRY NUMBER:1008583DEBIGNATION:Scheduled MonumentUST ENTRY NUMBER:1008583CONDITION:Generally unsatisfactory with major localised problemsTREND:DecliningREINCIPAL VULNERABILITY:BrackenNEW ENTRY:NoDOWNER TYPE:PrivateCONTACT:Jenny Lee 01904 601933DOWNER TYPE:PrivateCONTACT:Jenny Lee 01904 601933DOWNER TYPE:Scheduled MonumentUST ENTRY NUMBER:1012993DEBIGNATION:Scheduled Monument:UST ENTRY NUMBER:1012993DEBIGNATION:Scheduled Monument:UST ENTRY NUMBER:1012993CONDITION:Generally unsatisfactory with major localised problemsTREND:NoDEBIGNATION:Scheduled Monument:UST ENTRY NUMBER:1012993CONDITION:Generally unsatisfactory with major localised problemsTREND:NoDEBIGNATION:Scheduled MonumentUST ENTRY NUMBER:1405913DEBIGNATION:Scheduled Mon	DESIGNATION:	Scheduled Monument	LIST ENTRY NUMBER:	1008584
Design Design Design Design Design STEE NAME: Round barrow 250m north of Cowesby Wood, Keywick, Hambleton UST ENTRY NUMBER 1008583 DESIGNATION: Scheduled Monument UST ENTRY NUMBER 1008583 CONDITION: Generally unsatisfactory with major localised problems TREND: Declining REINCIPAL VULNERABULTY: Bracken New ENTRY: No OWNUR TYPE: Private CONTACT: Jenny Lee 01904 601933 GENERATION: Section of the Cleave Dyke system 200m south est VTskshire Glive, Kilburn High and Low, Hambleton IST ENTRY: No Section of the Cleave Dyke system 200m south est ENTRY: ID12993 ID12993 CONDITION: Generally unsatisfactory with major localised problems TREND: Declining CONDITION: Generally unsatisfactory with major localised problems TREND: No Section of paved trackway externary NUMBER Id01993 Id01993 Section of paved trackway externary NUMBER No Id01913 Section of paved trackway externary NUMBER Id05913 Id01913 Section of paved trackway externary NUMBER	CONDITION:		TREND:	Declining
STRE NAME: Round barrow 250m north of Cowesby Wood, Keywick, Hambleton DEBIGNATION: Scheduled Monument LIST ENTRY NUMBER: 1008583 DECONDITION: Generally unsatisfactory with major localised problems TREND: Declining DRINCIPAL VULNERABILITY: Bracken NEW ENTRY: No OWNER TYPE: Private CONTACT: Jenny Lee 01904 601933 BRIE NAME: Section of the Cleave Dyke system 200m south east / Yorkshire Glider Klibburn High and Low, BRIE NAME: Section of the Cleave Dyke system 200m south east / Yorkshire Glider [012993 BRIE NAME: Section of the Cleave Dyke system 200m south east / Yorkshire Glider [012993 CONTACT: Jenny Lee 01904 601933 Declining DESIGNATION: Scheduled Monument List ENTRY NUMBER: [012993 CONTACT: Jenny Lee 01904 601933 Declining OWNER TYPE: Government or agency CONTACT: Jenny Lee 01904 601933 BTE NAME: Kirby Bank Trod, a section of paved trackway externtry: Moo DEGIGNATION: Scheduled Monument List ENTRY NUMBER: [405913 CONDITION:<	PRINCIPAL VULNERABILITY:	Bracken	NEW ENTRY?:	No
Designation: Scheduled Monument List ENTRY NUMBER: 1008583 CONDITION: Generally unsatisfactory with major localised problems TREND: Declining RRINCIPAL VULNERABILITY: Bracken NEW ENTRY: No OWNER TYPE: Private CONTACT: Jenny Lee 01904 601933 SITE NAME: Section of the Cleave Dyke system 200m south east of Yorkshire Glid: Club, Kilburn High and Low, Hambleton DESIGNATION: Scheduled Monument List ENTRY NUMBER: 1012993 CONDITION: Generally unsatisfactory with major localised problems No Declining RRINCIPAL VULNERABILITY: Bracken NeW ENTRY: No OWNER TYPE: Government or agency CONTACT: Jenny Lee 01904 601933 SITE NAME: Kirby Bank Trod, a section of paved trackway externation souther section from just east of The Warren, Kirkby, Hambleton Jenny Lee 01904 601933 SITE NAME: Scheduled Monument List ENTRY NUMBER: Jeolining Condition: Generally unsatisfactory with major localised problems INEW ENTRY: No Condition: Scheduled Monument List ENTRY NUMBER: Jeolining	OWNER TYPE:	Private	CONTACT:	Jenny Lee 01904 601933
CONDITION:Generally unsatisfactory with major localisedREND:DeckiningRINCAPAL VOLUMERABILITY:BrackenNEW ENTRY:NoDAVINER TYPE:PrivateCONTACT:Ipiny Leo 01904 601933DESIGNATION:Scheduled MonumentLuf ENTRY NUMBER:J012993DESIGNATION:Scheduled MonumentLuf ENTRY NUMBER:J0200000000000000000000000000000000000	SITE NAME:	Round barrow 250m north of Cowesby Wood, Ke	epwick, Hambleton	
Condition:problemsFinal of the CleaneNet ENTRY:NoPRINCIPAL VULINERABILITY:BrackenNEW ENTRY:NoDOWNER TYPE:PrivateCONTACT:Jenny Lee 01904 601933DESIGNATION:Section of the Cleane Dyke system 200m south east of Yorkshire Glub, Kilburn High and Low, HambletonUST ENTRY NUMBER:I012993DESIGNATION:Scheduled MonumentUST ENTRY NUMBER:I012993CONDITION:Generally unsatisfactory with major localised problemsTREND:DecliningCONTACT:BrackenNEW ENTRY:NoDOWNER TYPE:Government or agencyCONTACT:Jenny Lee 01904 601933ATTE NAME:Kirby Bank Trod, a section of paved trackway extention400m southers:Id05913CONDITION:Scheduled MonumentUST ENTRY NUMBER:Id05913CONDITION:Generally unsatisfactory with major localised problemsTREND:DecliningCONDITION:Scheduled MonumentUST ENTRY NUMBER:Id05913CONDITION:Generally unsatisfactory with major localised problemsTREND:NoCONDITION:FrivateTwo round barrows on Low Common, Appleton-Levres, RyedaleIo03660CONTACT:Scheduled MonumentUST ENTRY NUMBER:I003660CONTACT:Scheduled MonumentUST ENTRY NUMBER:Io03660CONTACT:PrivateContact:Io03660CONTACT:Scheduled MonumentUST ENTRY NUMBER:Io03660CONTACT:Scheduled MonumentUST ENTRY NUMBER:Io03660 <td< td=""><td>DESIGNATION:</td><td>Scheduled Monument</td><td>LIST ENTRY NUMBER:</td><td>1008583</td></td<>	DESIGNATION:	Scheduled Monument	LIST ENTRY NUMBER:	1008583
DWINER TYPE:PrivateCONTACT:Jenny Lee 01904 601933ATE NAME:Section of the Cleave Dyke system 200m south est of Yorkshire Glid:Club, Kilburn High and Low, MambletonDEBIGNATION:Scheduled MonumentINTE ENTRY NUMBER101293CONDITION:Generally Unsatisfactory with major localised problemsNEW ENTRY:NoRINCIPAL VULNERABILITY:BrackenNEW ENTRY:NoDAVINER TYPE:Government or agencyCONTACT:Jenny Lee 01904 601933DESIGNATION:Kirby Bank Trod, a section of paved trackway exterives400m south est of The Warren, Kirkby, HambletonNEW ENTRY:NoDESIGNATION:Scheduled MonumentINTE INTRY NUMBER10261013Jenny Lee 01904 601933CONTACT:Generally Unsatisfactory with major localised problemsNEW ENTRY:NoCONTACT:PrivateContact:Jenny Lee 01904 601933CONTACT:PrivateContact:InterNoCONTACT:PrivateContact:NoCONTACT:PrivateNoCONTACT:PrivateNoDESIGNATION:Scheduled MonumentUST ENTRY NUMBERNoSTE NAME:Two round barrows on Low Common, Appleton-Evers, Ryedau103660CONTACT:Scheduled MonumentUST ENTRY NUMBER103660CONTACT:Scheduled MonumentUST ENTRY NUMBER103660Contron:Scheduled MonumentUST ENTRY NUMBER103660Contron:Scheduled MonumentUST ENTRY NUMBER103660Contro:	CONDITION:		TREND:	Declining
STEE NAME: Section of the Cleave Dyke system 200m south east of Yorkshire Gliding Club, Kilburn High and Low, Hambleton DEBIGNATION: Scheduled Monument UST ENTRY NUMBER: 1012993 CONDITION: Generally unsatisfactory with major localised problems TREND: Declining CONDITION: Bracken NEW ENTRY: No OWNER TYPE: Government or agency CONTACT: Jenny Lee 01904 601933 SITE NAME: Kirby Bank Trod, a section of paved trackway extending 400m southwerk from just east of The Warren, Kirkby, Hambleton INSTENTRY NUMBER: 1405913 CONDITION: Scheduled Monument UST ENTRY NUMBER: 1405913 CONDITION: Scheduled Monument UST ENTRY NUMBER: 1405913 CONDITION: Scheduled Monument UST ENTRY NUMBER: 1405913 CONDITION: Scheduled Monument NEW ENTRY: No NOWNER TYPE: Vehicle damage/erosion - extensive NEW ENTRY: No STE NAME: Two round barrows on Low Common, Appleton-Ie-Woors, Ryedale 1003660 DESIGNATION: Scheduled Monument UST ENTRY NUMBER: 1003660 STE NAME: Two round barrows on Low Common, Appleton-Ie-Woors, Ryedale <	PRINCIPAL VULNERABILITY:	Bracken	NEW ENTRY?:	No
HambletonHambletonLIST ENTRY NUMBER:IO12993DEGIGNATION:Generally unsatisfactory with major localised problemsTREND:DecliningRRINCIPAL VULNERABILITY:BrackenNew ENTRY?:NoOWNER TYPE:Government or agencyCONTACT:Jenny Lee 01904 601933SITE NAME:Kirby Bank Trod, a section of paved trackway externation400m south constraints for paved trackway externationHambletonSITE NAME:Scheduled MonumentLIST ENTRY NUMBER:1405913DecliningCONDITION:Generally unsatisfactory with major localised problemsTREND:DecliningCONDITION:Scheduled MonumentLIST ENTRY NUMBER:1405913CONDITION:Scheduled MonumentNEW ENTRY?NoDEGIGNATION:Vehicle damage/erosion - extensiveNEW ENTRY?NoCONDITION:PrivateCONTACT:Jenny Lee 01904 601933STRE NAME:Two round barrows on Low Common, Appleton-I-Evors, Ryedale1003660DEGIGNATION:Scheduled MonumentLIST ENTRY NUMBER:1003660Scheduled MonumentLIST ENTRY NUMBER:1003660DecliningScheduled MonumentLIST ENTRY NUMBER:1003660DecliningScheduled MonumentLIST ENTRY NUMBER:1003660DecliningScheduled MonumentLIST ENTRY NUMBER:1003660DecliningCONDITION:Generally unsatisfactory with major localised problemsREND:DecliningCONDITION:Scheduled MonumentLIST ENTRY NUMBER:1003660 <t< td=""><td>OWNER TYPE:</td><td>Private</td><td>CONTACT:</td><td>Jenny Lee 01904 601933</td></t<>	OWNER TYPE:	Private	CONTACT:	Jenny Lee 01904 601933
CONDITION:Generally unsatisfactory with major localised problemsTREND:DecliningRRINCIPAL VULNERABILITY:BrackenNEW ENTRY:NoOWNER TYPE:Government or agencyCONTACT:Jenny Lee 01904 601933SITE NAME:Kirby Bank Trod, a section of paved trackway externational section of paved trackway exte	SITE NAME:		st of Yorkshire Glic	ling Club, Kilburn High and Low,
problemsproblemsDecimingPRINCIPAL VULNERABILITY:BrackenNew ENTRY?:NoGovernment or agencyCONTACT:Jenny Lee 01904 601933SITE NAME:Kirby Bank Trod, a section of paved trackway extending 400m southwards from just east of The Warren, Kirkby, HambletonIst ENTRY NUMBER:JOURDER TYPE:Scheduled MonumentLIST ENTRY NUMBER:I405913CONDITION:Scheduled MonumentIst ENTRY NUMBER:I405913CONDITION:Generally unsatisfactory with major localised problemsNoDecliningPRINCIPAL VULNERABILITY:Vehicle damage/erosion - extensiveNew ENTRY?:NoDOWNER TYPE:Two round barrows on Low Common, Appleton-I-Jenny Lee 01904 601933SITE NAME:Two round barrows on Low Common, Appleton-I-Ist ENTRY NUMBER:1003660CONDITION:Scheduled MonumentLIST ENTRY NUMBER:1003660CONDITION:Generally unsatisfactory with major localised problemsTREND:DecliningSITE NAME:Two round barrows on Low Common, Appleton-I-Ist ENTRY NUMBER:1003660CONDITION:Scheduled MonumentLIST ENTRY NUMBER:DecliningCONDITION:Generally unsatisfactory with major localised problemsTREND:DecliningCONDITION:Generally unsatisfactory with major localised problemsNew ENTRY?No	DESIGNATION:	Scheduled Monument	LIST ENTRY NUMBER:	1012993
DOWNER TYPE:Government or agencyCONTACT:Jenny Lee 01904 601933SITE NAME:Kirby Bank Trod, a section of paved trackway extern400m south sou	CONDITION:		TREND:	Declining
SITE NAME: Kirby Bank Trod, a section of paved trackway extending 400m southwards from just east of The Warren, Kirkby, Hambleton DESIGNATION: Scheduled Monument LIST ENTRY NUMBER: 1405913 CONDITION: Generally unsatisfactory with major localised problems TREND: Declining PRINCIPAL VULNERABILITY: Vehicle damage/erosion - extensive NEW ENTRY?: No DWNER TYPE: Private CONTACT: Jenny Lee 01904 601933 STIE NAME: Two round barrows on Low Common, Appleton-Ie-Woors, Ryedale IO03660 CONDITION: Scheduled Monument LIST ENTRY NUMBER: 1003660 CONDITION: Generally unsatisfactory with major localised problems TREND: Declining	PRINCIPAL VULNERABILITY:	Bracken	NEW ENTRY?:	No
An El You HallKirkby, HambletonLIST ENTRY NUMBER:1405913DESIGNATION:Scheduled MonumentLIST ENTRY NUMBER:1405913condition:Generally unsatisfactory with major localised problemsTREND:DecliningPRINCIPAL VULNERABILITY:Vehicle damage/erosion - extensiveNEW ENTRY?:NoOWNER TYPE:PrivateCONTACT:Jenny Lee 01904 601933SITE NAME:Two round barrows on Low Common, Appleton-LJenny Lee 01904 601933SITE NAME:Scheduled MonumentLIST ENTRY NUMBER:1003660CONDITION:Generally unsatisfactory with major localised problemsTREND:DecliningCONDITION:Generally unsatisfactory with major localised problemsTREND:No	OWNER TYPE:	Government or agency	CONTACT:	Jenny Lee 01904 601933
CONDITION:Generally unsatisfactory with major localised problemsTREND:DecliningPRINCIPAL VULNERABILITY:Vehicle damage/erosion - extensiveNew ENTRY?:NoOWNER TYPE:PrivateCONTACT:Jenny Lee 01904 601933SITE NAME:Two round barrows on Low Common, Appleton-Levors, Ryedal1003660DESIGNATION:Scheduled MonumentIST ENTRY NUMBER1003660CONDITION:Generally unsatisfactory with major localised problemsTREND:DecliningRINCIPAL VULNERABILITY:Arabe clippingNEW ENTRY?:No	SITE NAME:	Kirby Bank Trod, a section of paved trackway exte Kirkby, Hambleton	nding 400m southv	vards from just east of The Warren,
problemsproblemsproblemsDecliningPRINCIPAL VULNERABILITY:Vehicle damage/erosion - extensiveNEW ENTRY?:NoOWNER TYPE:PrivateCONTACT:Jenny Lee 01904 601933SITE NAME:Two round barrows on Low Common, Appleton-le-Moors, RyedaleIo03660DESIGNATION:Scheduled MonumentLIST ENTRY NUMBER:1003660CONDITION:Generally unsatisfactory with major localised problemsTREND:DecliningPRINCIPAL VULNERABILITY:Arable clippingNEW ENTRY?:No	DESIGNATION:	Scheduled Monument	LIST ENTRY NUMBER:	1405913
OWNER TYPE:PrivateCONTACT:Jenny Lee 01904 601933SITE NAME:Two round barrows on Low Common, Appleton-le-Moors, RyedaleDESIGNATION:Scheduled MonumentLIST ENTRY NUMBER:CONDITION:Generally unsatisfactory with major localised problemsTREND:DERINCIPAL VULNERABILITY:Arable clippingNEW ENTRY:	CONDITION:		TREND:	Declining
SITE NAME: Two round barrows on Low Common, Appleton-le-Moors, Ryedale DESIGNATION: Scheduled Monument LIST ENTRY NUMBER: 1003660 CONDITION: Generally unsatisfactory with major localised problems TREND: Declining PRINCIPAL VULNERABILITY: Arable clipping NEW ENTRY?: No	PRINCIPAL VULNERABILITY:	Vehicle damage/erosion - extensive	NEW ENTRY?:	No
Designation: Scheduled Monument LIST ENTRY NUMBER: 1003660 condition: Generally unsatisfactory with major localised problems TREND: Declining principal vulnerability: Arable clipping NEW ENTRY?: No	OWNER TYPE:	Private	CONTACT:	Jenny Lee 01904 601933
CONDITION: Generally unsatisfactory with major localised problems TREND: Declining PRINCIPAL VULNERABILITY: Arable clipping NEW ENTRY?: No	SITE NAME:	Two round barrows on Low Common, Appleton-I	e-Moors, Ryedale	
problems New ENTRY?: No	DESIGNATION:	Scheduled Monument	LIST ENTRY NUMBER:	1003660
	CONDITION:		TREND:	Declining
OWNER TYPE: Private CONTACT: Jenny Lee 01904 601933	PRINCIPAL VULNERABILITY:	Arable clipping	NEW ENTRY?:	No
	OWNER TYPE:	Private	CONTACT:	Jenny Lee 01904 601933

PRIORITY CATEGORIES

Immediate risk of further rapid deterioration or loss of fabric; no А

Immediate risk of further rapid deterioration or loss of fabric; solution agreed but not yet В

implemented. C Slow decay; no solution agreed.

 D Slow decay; solution agreed but F not yet implemented.
 E Under repair or in fair to good repair, but no user identified; or under threat of vacancy with no obvious new user (applicable only to buildings capable of beneficial use) use).

Repair scheme in progress and (where applicable) end use or user identified; or functionally redundant buildings with new use agreed but not yet implemented.

NOTE Last year's priority category is shown in brackets (otherwise, New Entry is noted).

- CA Conservation Area LB Listed Building LPA Local Planning Authon NP National Park RPG Registered Park and 0 SM Scheduled Monumen UA Unitary Authority WHS World Heritage Site Conservation Area Listed Building Local Planning Authority National Park Registered Park and Garden Scheduled Monument

SITE NAME:	Byland Moor round cairns, Byland with Wass, Ryeo	lale			
DESIGNATION:	Scheduled Monument	LIST ENTRY NUMBER:	1003144		
CONDITION:	Extensive significant problems	TREND:	Declining		
PRINCIPAL VULNERABILITY:	Arable ploughing	NEW ENTRY?:	No		
OWNER TYPE:	Private	CONTACT:	Jenny Lee 01904 601933		
SITE NAME:	Medieval lordly residence immediately west of Chu	ırch Farm, Old Byla	nd and Scawton, Ryedale		
DESIGNATION:	Scheduled Monument	LIST ENTRY NUMBER:	1020313		
CONDITION:	Generally satisfactory but with significant localised problems	TREND:	Declining		
PRINCIPAL VULNERABILITY:	Other	NEW ENTRY?:	No		
OWNER TYPE:	Private	CONTACT:	Jenny Lee 01904 601933		
SITE NAME:	Four round barrows 875m north west of High Blar	nsby, Pickering, Rye	dale		
DESIGNATION:	Scheduled Monument	LIST ENTRY NUMBER:	1020818		
CONDITION:	Generally satisfactory but with significant localised problems	TREND:	Declining		
PRINCIPAL VULNERABILITY:	Arable clipping	NEW ENTRY?:	No		
OWNER TYPE:	Crown	CONTACT:	Jenny Lee 01904 601933		
SITE NAME:	Linear boundary earthwork 370m east of Oscar Park Farm, Rievaulx, Ryedale				
DESIGNATION:	Scheduled Monument	LIST ENTRY NUMBER:	1019340		
CONDITION:	Generally satisfactory but with significant localised problems	TREND:	Declining		
PRINCIPAL VULNERABILITY:	Plant growth	NEW ENTRY?:	No		
OWNER TYPE:	Private	CONTACT:	Jenny Lee 01904 601933		
SITE NAME:	Hollins Mine and Bank Top iron calcining kilns, Ros	edale West Side / S	Spaunton / Lastingham, Ryedale		
DESIGNATION:	Scheduled Monument, LB grade II	LIST ENTRY NUMBER:	1018982		
CONDITION:	Generally unsatisfactory with major localised problems	TREND:	Declining		
PRINCIPAL VULNERABILITY:	Animal burrowing - localised/limited	NEW ENTRY?:	No		
OWNER TYPE:	Private	CONTACT:	Jenny Lee 01904 601933		
SITE NAME:	Pry Rigg round barrows, Sproxton, Ryedale				
DESIGNATION:	Scheduled Monument	LIST ENTRY NUMBER:	1004086		
CONDITION:	Extensive significant problems	TREND:	Declining		
PRINCIPAL VULNERABILITY:	Arable ploughing	NEW ENTRY?:	No		
OWNER TYPE:	Private	CONTACT:	Jenny Lee 01904 601933		
SITE NAME:	Regular aggregate field system on Troutsdale Moor Troutsdale, Scarborough	r, 470m north west	of Rock House Farm, Broxa-cum-		
DESIGNATION:	Scheduled Monument	LIST ENTRY NUMBER:	1020839		
CONDITION:	Generally unsatisfactory with major localised problems	TREND:	Declining		
PRINCIPAL VULNERABILITY:	Scrub/tree growth	NEW ENTRY?:	No		
OWNER TYPE:	Private	CONTACT:	Jenny Lee 01904 601933		

PRIORITY CATEGORIES

Immediate risk of further rapid deterioration or loss of fabric; no А

- B Immediate risk of further rapid deterioration or loss of fabric; solution agreed.
 C Slow decay; no solution agreed.

 D Slow decay; solution agreed but F not yet implemented.
 E Under repair or in fair to good repair, but no user identified; or under threat of vacancy with no obvious new user (applicable only to buildings capable of beneficial use) use).

Repair scheme in progress and (where applicable) end use or user identified; or functionally redundant buildings with new use agreed but not yet implemented.

NOTE Last year's priority category is shown in brackets (otherwise, New Entry is noted).

- CA Conservation Area LB Listed Building LPA Local Planning Authon NP National Park RPG Registered Park and 0 SM Scheduled Monumen UA Unitary Authority WHS World Heritage Site Conservation Area Listed Building Local Planning Authority National Park Registered Park and Garden Scheduled Monument

SITE NAME:	Two round barrows 600m NNE of the north east corner of North Ings Plantation, Commondale, Scarborough				
DESIGNATION:	Scheduled Monument	LIST ENTRY NUMBER:	1015406		
CONDITION:	Generally unsatisfactory with major localised problems	TREND:	Declining		
PRINCIPAL VULNERABILITY:	Vehicle damage/erosion - moderate	NEW ENTRY?:	No		
OWNER TYPE:	Private	CONTACT:	Jenny Lee 01904 601933		
SITE NAME:	Round barrow on Wheeldale Moor, 1150m west of Wheeldale Lodge, Egton, Scarborough				
DESIGNATION:	Scheduled Monument	LIST ENTRY NUMBER:	1021256		
CONDITION:	Generally unsatisfactory with major localised problems	TREND:	Declining		
PRINCIPAL VULNERABILITY:	Vandalism	NEW ENTRY?:	No		
OWNER TYPE:	Crown	CONTACT:	Jenny Lee 01904 601933		
SITE NAME:	Round cairn on Skivick Crag, 380m south west of	Wheeldale Lodge, E	Egton, Scarborough		
DESIGNATION:	Scheduled Monument	LIST ENTRY NUMBER:	1021258		
CONDITION:	Generally unsatisfactory with major localised problems	TREND:	Declining		
PRINCIPAL VULNERABILITY:	Bracken	NEW ENTRY?:	Yes		
OWNER TYPE:	Other	CONTACT:	Jenny Lee 01904 601933		
ITE NAME:	Fyling medieval deer park wall section, Fylingdales, Scarborough				
DESIGNATION:	Scheduled Monument	LIST ENTRY NUMBER:	1015542		
CONDITION:	Generally satisfactory but with significant localised problems	TREND:	Improving		
PRINCIPAL VULNERABILITY:	Collapse	NEW ENTRY?:	No		
OWNER TYPE:	Private	CONTACT:	Jenny Lee 01904 601933		
SITE NAME:	Round barrow in Springwood Heights Plantation, 2 Scarborough	20m north west of	Springwood Cottage, Hackness,		
DESIGNATION:	Scheduled Monument	LIST ENTRY NUMBER:	1019620		
CONDITION:	Generally satisfactory but with significant localised problems	TREND:	Declining		
PRINCIPAL VULNERABILITY:	Animal burrowing - moderate	NEW ENTRY?:	No		
OWNER TYPE:	Mixed, multiple owners	CONTACT:	Jenny Lee 01904 601933		
SITE NAME:	Moated site at Low Laithes Farm, Whitby Laithes,	Hawsker-cum-Stain	isacre, Scarborough		
DESIGNATION:	Scheduled Monument	LIST ENTRY NUMBER:	1020402		
CONDITION:	Generally satisfactory but with minor localised problems	TREND:	Unknown		
PRINCIPAL VULNERABILITY:	Dewatering	NEW ENTRY?:	No		
OWNER TYPE:	Private	CONTACT:	Jenny Lee 01904 601933		
ITE NAME:	Saltwick Nab alum quarries, Hawsker-cum-Stainsac	re, Scarborough			
DESIGNATION:	Scheduled Monument	LIST ENTRY NUMBER:	1017779		
CONDITION:	Generally satisfactory but with significant localised problems	TREND:	Declining		
PRINCIPAL VULNERABILITY:	Coastal erosion	NEW ENTRY?:	No		
OWNER TYPE:	Charity (heritage)	CONTACT:	Jenny Lee 01904 601933		

PRIORITY CATEGORIES

Immediate risk of further rapid deterioration or loss of fabric; no А

Immediate risk of further rapid deterioration or loss of fabric; solution agreed but not yet В

implemented. C Slow decay; no solution agreed.

 D Slow decay; solution agreed but F not yet implemented.
 E Under repair or in fair to good repair, but no user identified; or under threat of vacancy with no obvious new user (applicable only to buildings capable of beneficial use) use).

Repair scheme in progress and (where applicable) end use or user identified; or functionally redundant buildings with new use agreed but not yet implemented.

NOTE Last year's priority category is shown in brackets (otherwise, New Entry is noted).

- CA Conservation Area LB Listed Building LPA Local Planning Authon NP National Park RPG Registered Park and 0 SM Scheduled Monumen UA Unitary Authority WHS World Heritage Site Conservation Area Listed Building Local Planning Authority National Park Registered Park and Garden Scheduled Monument

Designation: Scheduled Monument LIST ENTRY NUMBER: 1017167 CONDITION: Extensive significant problems TREND: Declining RRINCIPAL VULNERABILITY: Arable ploughing NEW ENTRY: No OWNER TYPE: Private CONTACT: Jenny Lee 01904 601933 SITE NAME: Alum quarries and works 800m north of Sandsend Bridge, Lythe, Scarborough Declining DESIGNATION: Scheduled Monument LIST ENTRY NUMBER: 1018139 CONDITION: Extensive significant problems TREND: Declining RRINCIPAL VULNERABILITY: Coastal erosion NEW ENTRY: No OWNER TYPE: Private CONTACT: Jenny Lee 01904 601933 SITE NAME: Alum works at Kettleness, Lythe, Scarborough Declining DESIGNATION: Scheduled Monument LIST ENTRY NUMBER: 1018144 CONDITION: Generally satisfactory but with significant localised problems TREND: Declining RRINCIPAL VULNERABILITY: Coastal erosion NEW ENTRY: No OWNER TYPE: Private Contactr: Jenny Lee 01904 601933 SITE NAME: Scheduled Monument LIST ENTR	SITE NAME:	Round barrow in School Belt, 1050m north west o	f lenny Spring, Hut	ton Buscel. Scarborough		
CENNEDICAL DECENSIONExtensive significant problemsMMMDDeckliniqRENCERS, MARRARELITYAnabie ploughingMMCM MIRTYNoRENCERS, MARRARELITYPrivateCONTACT:Jenny Leo 01904 601933STER MARCAlum quarries and works 800m north of Sandsond Bridge, Lythe, Scarb-SourceDecklinigStereduled MonumentIsta Mirror MarrareNoStereduled MonumentCostal crossionMMC MIRRYNoStereduled MonumentCostal crossionMMC MIRRYNoStereduled MonumentCostal crossionMMC MIRRYNoStereduled MonumentCostal crossionMMC MIRRYNoStereduled MonumentIsta Mirry MarraeJoglingJoglingStereduled Monumen	DESIGNATION:					
Name No SWNER TYPE Arable ploughing New XYNTR* No SWNER TYPE Private CONTACT: Jenny Lee 01904 601933 STREE MATE: Alum quarries and works 800m north of Sandsend Bridge, Lythe, Scat-burgh Secondational Stree Mark Significant problems INFER MARK [DB139 MINIONAL VOLMMAUTE: Constal erosion ACM STREE MARK: Scheduled Monument LISTENTRY MARKE [DB1944 601933 MINIONAL VOLMMAUTE: Constal erosion MEMORY MARKE [DB1944 601933 MINIONAL VOLMMAUTE: Costal erosion MEMORY MARKE [DB1944 601933 MINIONAL VOLMMAUTE: Costal erosion MEMORY MARKE [DB1944 601933 MINIONAL VOLMMAUTE: Costal erosion MEMORY MARKE [DB1904 601933 MINIONAL VOLMMAUTE: Costal erosion MEMORY MARKE <	CONDITION:		TREND:	Declining		
Demotes Three Private CONTACT: Jenny Lee 01904 601933 THE NAME: Alum quarties and works 800m north of Sandsend Bridge, Lythe, Scarborugh 1018139 Declining Scheduled Monument IST DATAY NUMBER 1018139 Declining Bench Declining SINGPAL WURDPARTY: Coastal erosion New DRITY: Declining SINGPAL WURDPARTY: Coastal erosion IST DATAY NUMBER IST DATAY NUMBER IST DATAY NUMBER SINGPAL WURDPARTY: Coastal erosion IST DATAY NUMBER No Scheduled Monument IST DATAY NUMBER No IST DATAY NUMBER No Scheduled Monument IST DATAY NUMBER IST DATAY NUMBER IST DATAY NUMBER No Scheduled Monument IST DATAY NUMBER No IST DATAY NUMBER No Scheduled Monument IST DATAY NUMBER No IST DATAY NUMBER No Scheduled Monument IST DATAY NUMBER No IST DATAY NUMBER No Scheduled Monument IST DATA	PRINCIPAL VULNERABILITY:		NEW ENTRY?:			
Deside/AutionalExtensive significant problemsINFERING NUMBER:10/8139ConditionalExtensive significant problemsTREND:DecliningPRINCIPAL VULNERWARDTY:Costal erosionNew ENTRY:NoOWNER TYPE:PrivateCostal erosionNew ENTRY:NoState NAME:Scheduled MonumentUSI ENTRY NUMBER:10/81/44ConditionalGenerally satisfactory but with significant localised problemsDecliningDecliningRRECOM UNLETWARDTY:Costal erosionNoNoCONVICT:Jenny Lee 01904 601933DecliningRRECOM UNLETWARDTY:ConvirtionDecliningRRECOM UNLETWARDTY:PrivateOcoNVICT:Jenny Lee 01904 601933CONVICT:PrivateConvirtionDecliningCONVIRCT:PrivateNoDecliningCONVIRCT:PrivateOcoNVIRCT:Jenny Lee 01904 601933CONVIRCT:PrivateCONVIRCT:Jenny Lee 01904 601933CONVIRCT:PrivateCONVIRCT:Jenny Lee 01904 601933CONVIRCT:PrivateCONVIRCT:Jenny Lee 01904 601933CONVIRCT:PrivatePrivateCONVIRCT:Jenny Lee 01904 601933	OWNER TYPE:		CONTACT:	Jenny Lee 01904 601933		
Concention Extensive significant problems INEND: Declining RINGRAL WULKERABUTY: Coastal erosion New ENTRY: No RINGRAL WULKERABUTY: Coastal erosion REW ENTRY: No STREMARY WULKERABUTY: Coastal erosion REW ENTRY: Jenny Lee 01904 601933 STREMARY WULKERABUTY: Scheduled Monument IST ENTRY NUMBER 1018144 Constration: Generally satisfactory but with significant localised problems TREND: Declining CONDITION: Generally satisfactory but with significant localised problems TREND: No CONDITION: Coastal erosion New ENTRY: No CONDITION: Coastal erosion New ENTRY: No CONDITION: Coastal erosion New ENTRY: No CONDITION: Coastal erosion No Intry Constration: Constration: No Intry Constration: Scheduled Monument Intry No Constration: Scheduled Monument Intry No Contract: Jenny Lee 01904 601933 <td>SITE NAME:</td> <td colspan="5">Alum quarries and works 800m north of Sandsend Bridge, Lythe, Scarborough</td>	SITE NAME:	Alum quarries and works 800m north of Sandsend Bridge, Lythe, Scarborough				
NEW INTRY: Coastal erosion NEW INTRY: No OWNER TYPE: Private CONTACT: Jenny Lee 01904 601933 THE NAME: Alum works at Kettleness, Lythe, Scarborough Declining DESIGNATION Scheduled Monument USTENTRY NUMBER: ID18144 Declining Generally satisfactory but with significant localised problems TREND: Declining RINCIPAL WUREHABUTY: Coastal erosion New ENTRY: No OWNER TYPE: Private CONTACT: Jenny Lee 01904 601933 State Audition INTERNET WUMERE: IO16539 CONTACT: Jenny Lee 01904 601933 State Intry: No No OWNER TYPE: Private CONTACT: Jenny Lee 01904 601933 State Intry: Arable ploughing New ENTRY: No OWNER TYPE: Private CONTACT: Jenny Lee 01904 601933 State Intry: Arable ploughing New ENTRY: No OWNER TYPE: Private CONTACT: Jenny Lee 01904 601933 State State State Origining an toris state of Moorsome Farm,	DESIGNATION:	Scheduled Monument	LIST ENTRY NUMBER:	1018139		
WMRTTPEPrivateCONTACE:Jenny Lee 01904 601933BERGMATIONScheduled MonumentUST ENTRY NUMBER1018144DESIGNATIONGenerally satisfactory but with significant localised problemsTRENO.DecliningCONDITONGenerally satisfactory but with significant localised problemsNew ENTRY.NoCONDITONGenerally satisfactory but with significant localised problemsNew ENTRY.NoCONDITONGenerally satisfactory but with significant localised problemsNew ENTRY.NoCONTACE:Jenny Lee 01904 601933Old Significant problemsInfeNO.DecliningDESIGNATIONScheduled MonumentUST ENTRY NUMBERNoCONTACE:PrivateCONTACE:Jenny Lee 01904 601933CONTACE:PrivateCONTACE:Jenny Lee 01904 601933CONTACE:PrivateCONTACE:Jenny Lee 01904 601933CONTACE:PrivateCONTACE:Jenny Lee 01904 601933CONTACE:PrivateScheduled MonumentUST ENTRY NUMBERJo2036CONTACE:PrivateScheduled MonumentUST ENTRY NUMBERJo20316CONTACE:PrivateCONTACE:Jenny Lee 01904 601933CONTACE:PrivateCONTACE:Jenny Lee 01904 6019	CONDITION:	Extensive significant problems	TREND:	Declining		
NAME: Alum works at Kettleness, Lythe, Scarborough SPERGNATION: Scheduled Monument UIT ENTRY NUMBER: 1018144 CONDITION: Generally satisfactory but with significant localised problems INEND: Declining SPERGRATION: Constal erosion NEW ENTRY: No SPERGRATION: Constal erosion NEW ENTRY: No SPERGRATION: Scheduled Monument CONTACT: 1016539 CONTACT: Declining Declining SPERGRATION: Scheduled Monument UIT ENTRY NUMBER: 1016539 CONTACT: Declining Declining SPERGRATION: Scheduled Monument UIT ENTRY NUMBER: 1016639 CONTACT: Private Private CONTACT: Jenny Lee 01904 601933 SPERGRATION: Scheduled Monument UIT ENTRY NUMBER: 1020836 CONTACT: Prehistoric linear boundary and associated features: Instruments: 1020836 CONTACT: Prehistoric Unear boundary and associated features: Instruments: 1020836 CONTACT: Prehistoric Unear boundary and associated features: Instruments: 1020836 CONTACT: Prehistoric Unear boundary and associated features: Instruments: 1020836 CONTACT: Scheduled Monument <td>PRINCIPAL VULNERABILITY:</td> <td>Coastal erosion</td> <td>NEW ENTRY?:</td> <td>No</td>	PRINCIPAL VULNERABILITY:	Coastal erosion	NEW ENTRY?:	No		
DesiGNATION: Scheduled Monument LIST ENTRY NUMBER: 1018144 CONDITION: Generally satisfactory but with significant localised problems INEND: Declining STRINGTMAL VULNERABILITY: Coastal erosion NEW ENTRY: No DOWNER TYPE: Private CONTACT: Jenny Lee 01904 601933 STRINGTMAL VULNERABILITY: Coastal erosion LIST ENTRY NUMBER: I016539 SCONDITION: Extensive significant problems TBNO Declining SCONDITION: Extensive significant problems No Declining STRINGRAL VULNERABILITY: Arable ploughing No Declining SCONDITION: Generally satisfactory but with significant localised problems TREND: Declining STRINGRAL VULNERABILITY: Animal burrowing - Other - extensive No Declining SCONDITION: Generally satisfactory bu	OWNER TYPE:	Private	CONTACT:	Jenny Lee 01904 601933		
Constraint Declining CONDITION Generally statisfactory but with significant localised problems TREND: Declining RINCENAL VULNERABLITY: Coastal erosion NEW ENTRY: No WARE TYPE: Private CONTACT: Jenny Lee 01904 601933 WARE TYPE: Round barrow on Brockrigg, 400m east of Brockrigg Farm, Lytch, Scarb-orough Declining BEBIGNATION: Scheduled Monument LIST ENTRY NUMBER: 1016539 CONDITION: Extensive significant problems TREND: Declining CONDITION: Arable ploughing WE INTRY: No CONTACT: Jenny Lee 01904 601933 Jenny Lee 01904 601933 CONDITION: Arable ploughing WE INTRY: No CONTACT: Jenny Lee 01904 601933 Jenny Lee 01904 601933 CONDITION: Generally satisfactory but with significant localised problems TREND: Declining CONDITION: Generally satisfactory but with significant localised problems TREND: Declining RINCERAL VULNERABUTY: Animal burrowing - Other - extensive No Declining CONTACT:	ITE NAME:	Alum works at Kettleness, Lythe, Scarborough				
Deciding problems Deciding NINCLAL VULNERABULTY: Coastal erosion NEW ENTRY: No OWNER TYPE: Private CONTACT: Jenny Lee 01904 601933 THE NAME: Round barrow on Brockrigg, 400m east of Brockrigg Farm, Lythe, Scarborough 016539 DEBIGNATION: Scheduled Monument LST ENTRY NUMBER: 1016539 DEBIGNATION: Scheduled Monument LST ENTRY NUMBER: 1016539 DEBIGNATION: Arable ploughing NEW ENTRY: No OWNER TYPE: Private CONTACT: Jenny Lee 01904 601933 DESIGNATION: Scheduled Monument LST ENTRY NUMBER: 1020836 DONDITION: Generally satisfactory but with significant localised problems TREND: No DONDITION: Generally satisfactory but with significant localised problems TREND: No DEMOREDALULIERABULTY:<	DESIGNATION:	Scheduled Monument	LIST ENTRY NUMBER:	1018144		
WMRR TYPEPrivatePoivateCONTACT::Jenny Lee 01904 601933MITE NAME:Round barrow on Brockrigg, 400m east of BrockrigFarm, KUNER1016539BesichATTON:Scheduled MonumentUST ENTRY NUMBER:IOEcliningCONDITION:Extensive significant problemsINEND:DecliningRINCIRAL VULNERABILITY:Arable ploughingINEND::IOENTACT::Jenny Lee 01904 601933WITE NAME:PrivateCONTACT:Jenny Lee 01904 601933IOENTACT::Jenny Lee 01904 601933WITE NAME:Scheduled MonumentUST ENTRY NUMBER:JO20836JENNOCONDITION:Generally satisfactory but with significant localised problemsTREND:DecliningCONTACT:Jenny Lee 01904 601933JENNOJenny Lee 01904 601933CONDITION:Generally satisfactory but with significant localised problemsTREND:DecliningCONTACT:Jenny Lee 01904 601933JENNOJenny Lee 01904 601933CONDITION:Generally satisfactory but with significant localised problemsTREND:NoWITE NAME:Round barrow 30m north east of Old Mill Hous:JENNOJenny Lee 01904 601933CONDITION:Generally satisfactory but with significant localised problemsTREND:Jo20816CONDITION:Generally satisfactory but with significant localised problemsTREND:Jo20816CONDITION:Scheduled MonumentUST ENTRY NUMBER:NoWITE NAME:Scheduled MonumentUST ENTRY NUMBER:JeliningWITE NAME:Sched	CONDITION:		TREND:	Declining		
ITTE NAME: Round barrow on Brockrigg, 400m east of Brockrigg Farm, Lythe, Scarborough Designation: Scheduled Monument LST ENTRY NUMBER: 1016539 DONDITION Extensive significant problems TREND: Declining RINCEAL VULNERABILITY: Arable ploughing No No DONNER TYPE: Private CONTACT: Jenny Lee 01904 601933 DESIGNATION: Scheduled Monument UST ENTRY NUMBER: 1020836 ATTE NAME: Prehistoric linear boundary and associated features including a medieval monastic grange, north, east and south east of Moorsome Farm, Snainton / Brompton, Scarborough JoeBing ATTE NAME: Scheduled Monument UST ENTRY NUMBER: 1020836 CONDITION Generally satisfactory but with significant localised problems TREND: Declining RINCEAL VULNERABILITY: Animal burrow 30m north east of Old Mill House, Starborough No SCHEDUIDION Generally satisfactory but with significant localised problems TREND: Declining DESIGNATION: Scheduled Monument UST ENTRY NUMBER: 1020816 CONDITION Generally satisfactory but with significant localised problems TREND: Declining DONDER TYPE: Pr	PRINCIPAL VULNERABILITY:	Coastal erosion	NEW ENTRY?:	No		
Designation:Scheduled MonumentUST ENTRY NUMBER:1016539CONDITION:Extensive significant problemsTREND:DecliningRRINCIPAL VULNERABILITY:Arable ploughingNEW ENTRY:NoOWNER TYPE:PrivateCONTACT:Jenny Lee 01904 601933SITE NAME:Scheduled MonumentUST ENTRY NUMBER:1020836DESIGNATION:Scheduled MonumentUST ENTRY NUMBER:1020836CONDITION:Generally satisfactory but with significant localised problemsTREND:DecliningCONDITION:Generally satisfactory but with significant localised problemsTREND:DecliningCONDITION:Scheduled MonumentUST ENTRY NUMBER:NoCONDITION:Scheduled MonumentUST ENTRY NUMBER:NoCONDITION:Scheduled MonumentNEW ENTRY:NoCONDITION:Scheduled MonumentUST ENTRY NUMBER:1020816CONDITION:Scheduled MonumentUST ENTRY NUMBER:1020816CONDITION:Scheduled MonumentUST ENTRY NUMBER:1020816CONDITION:Scheduled MonumentUST ENTRY NUMBER:1020816CONDITION:Scrub/tree growthNEW ENTRY:NoOWNER TYPE:PrivateCONTACT:Jenny Lee 01904 601933CONDITION:Scrub/tree growthNEW ENTRY:NoCONDITION:Contifice:Scrub/tree growthNEW ENTRY:RITE NAME:Thieves' Dikes: prehistoric linear boundaries artsociated features:Suffield-cum-Everley / Silpho,DESIGNATION: <td< td=""><td>OWNER TYPE:</td><td>Private</td><td>CONTACT:</td><td>Jenny Lee 01904 601933</td></td<>	OWNER TYPE:	Private	CONTACT:	Jenny Lee 01904 601933		
CONDITION:Extensive significant problemsTREND:DecliningRINCIPAL VULNERABULTY:Arable ploughingNEW ENTRY:NoWINER TYPE:PrivateCONTACT:Jenny Lee 01904 601933WINER TYPE:PrivatePrivateCONTACT:Jenny Lee 01904 601933ARE NAME:Scheduled MonumentLIST ENTRY NUMBER1020836SCONDITION:Generally satisfactory but with significant localised problemsTREND:DecliningSCINCIPAL VULNERABULTY:Animal burrowing - Other - extensiveNEW ENTRY:NoSCINCIPAL VULNERABULTY:Animal burrowing - Other - extensiveNEW ENTRY:NoSCINCIPAL VULNERABULTY:Scheduled MonumentLIST ENTRY NUMBER1020816SCINCIPAL VULNERABULTY:Animal burrowing - Other - extensiveNEW ENTRY:NoSCINCIPAL VULNERABULTY:Scheduled MonumentLIST ENTRY NUMBER1020816SCINCIPAL VULNERABULTY:Scheduled MonumentUST ENTRY NUMBER1020816SCINCIPAL VULNERABULTY:Scrub / tree growthNEW ENTRY:NoSCINCIPAL VULNERABULTY:Scrub / tree growthNEW ENTRY:NoSCINCIPAL VULNERABULTY:Scheduled MonumentLIST ENTRY NUMBER101627SCINCIPAL VULNERABULTY:Scheduled MonumentLIST ENTRY NUMBER101627SCINCIPAL VULNERABULTY:Scheduled MonumentLIST ENTRY NUMBER101627SCINCIPAL VULNERABULTY:Scheduled MonumentLIST ENTRY NUMBER101627SCINCIPAL VULNERABULTY:Scheduled MonumentLIST ENTRY NUMBER1016	ITE NAME:	Round barrow on Brockrigg, 400m east of Brockri	gg Farm, Lythe, Sca	rborough		
RENCIPAL VULNERABILITY:Arable ploughingNEW ENTRY:NoWINDER TYPE:PrivateCONTACT:Jenny Lee 01904 601933WINDER TYPE:Prehistoric linear boundary and associated features including a medievalmonastic grange, north, east and south east of Moorsome Farm, Snainton / Bromptor, Scarborough1020836Arrabele MonumentUST ENTRY NUMBER:1020836CONTACT:Generally satisfactory but with significant localised problemsTREND:DecliningRINCIPAL VULNERABILITY:Animal burrowing - Other - extensiveNEW ENTRY?NoWINER TYPE:PrivateCONTACT:Jenny Lee 01904 601933CONDITION:Scheduled MonumentUST ENTRY NUMBER:1020816DEVENTRYAnimal burrowing - Other - extensiveNEW ENTRY?NoWINER TYPE:PrivateCONTACT:Jenny Lee 01904 601933CONDITION:Scheduled MonumentUST ENTRY NUMBER:1020816CONTACT:Jenny Lee 01904 601933DecliningCONTACT:Jenny Lee 01904 601933DecliningCONTACT:Jenny Lee 01904 601933DecliningCONTACT:Scheduled MonumentUST ENTRY NUMBER:1020816CONDITION:Scheduled MonumentNEW ENTRY?NoCONTACT:Jenny Lee 01904 601933DecliningCONDITION:Scrub/tree growthNEW ENTRY?NoWINER TYPE:Scheduled MonumentUST ENTRY NUMBER:1019627CONTACT:Jenny Lee 01904 601933DecliningDecliningCONTACT:Scheduled Monument <td< td=""><td>DESIGNATION:</td><td>Scheduled Monument</td><td>LIST ENTRY NUMBER:</td><td>1016539</td></td<>	DESIGNATION:	Scheduled Monument	LIST ENTRY NUMBER:	1016539		
DWN RET TYPE:PrivateCONTACT:Jenny Lee 01904 601933ATE NAME:Prehistoric linear boundary and associated features scarboroughmonastic grange, north, east and south east of Moorsome Farm, Snainton / BromportDESIGNATION:Scheduled MonumentLIST ENTRY NUMBER1020836CONDITION:Generally satisfactory but with significant localised problemsTREND:DecliningRINCIPAL VULNERABILITY:Animal burrowing - Other - extensiveNEW ENTRY:NoDWN RET TYPE:PrivateCONTACT:Jenny Lee 01904 601933DESIGNATION:Scheduled MonumentLIST ENTRY NUMBER1020816DESIGNATION:Scheduled MonumentLIST ENTRY NUMBER1020816DESIGNATION:Scheduled MonumentLIST ENTRY NUMBER1020816CONDITION:Generally satisfactory but with significant localised problemsTREND:DecliningCONDITION:Generally satisfactory but with significant localised problemsTREND:NoCONDITION:Scheduled MonumentLIST ENTRY NUMBER1020816CONDITION:Generally satisfactory but with significant localised problemsTREND:NoCONDITION:FrivateCONTACT:Jenny Lee 01904 601933CONDITION:Scheduled MonumentLIST ENTRY NUMBERNoCONTACT:Jenny Lee 01904 601933Jenny Lee 01904 601933CONDITION:Scheduled MonumentLIST ENTRY NUMBERNoCONTACT:Jenny Lee 01904 601933Jenny Lee 01904 601933CONDITION:Scheduled MonumentLIST ENTRY	CONDITION:	Extensive significant problems	TREND:	Declining		
ATTE NAME: Prehistoric linear boundary and associated features including a medieval monastic grange, north, east and south east of Moorsome Farm, Snainton / Brompton, Scarborough monastic grange, north, east and south east of Moorsome Farm, Snainton / Brompton, Scarborough DESIGNATION: Scheduled Monument UST ENTRY NUMBER 1020836 CONDITION: Generally satisfactory but with significant localised problems TREND: Declining RINCIPAL VULNERABILITY: Animal burrowing - Other - extensive New ENTRY?: No DWINER TYPE: Private CONTACT: Jenny Lee 01904 601933 DESIGNATION: Scheduled Monument UST ENTRY NUMBER: 1020816 CONDITION: Generally satisfactory but with significant localised problems TREND: Declining CONDITION: Generally satisfactory but with significant localised problems TREND: Declining CONDITION: Scheduled Monument UST ENTRY NUMBER: 1020816 CONDITION: Generally satisfactory but with significant localised problems TREND: Declining CONDITION: Scheduled Monument UST ENTRY NUMBER: No MIRE TYPE: Private CONTACT: Jenny Lee 01904 601933 MIRE NAME: Scheduled Monume	PRINCIPAL VULNERABILITY:	Arable ploughing	NEW ENTRY?:	No		
An FindenceSouth east of Moorsome Farm, Snainton / Brompton, ScarböroughConstructionDesignAnTION:Scheduled MonumentLIST ENTRY NUMBER:1020836CONDITION:Generally satisfactory but with significant localised problemsTREND:DecliningRRINCIPAL VULNERABULTY:Animal burrowing - Other - extensiveNoNoDWN ER TYPE:PrivateCONTACT:Jenny Lee 01904 601933DESIGNATION:Scheduled MonumentLIST ENTRY NUMBER:1020816DESIGNATION:Scheduled MonumentLIST ENTRY NUMBER:1020816CONDITION:Generally satisfactory but with significant localised problemsTREND:DecliningCONDITION:Scheduled MonumentNEW ENTRY:NoCONDITION:Scrub/tree growthNEW ENTRY:NoOWNER TYPE:The Thieves' Dikes: prehistoric linear boundaries art associated features:Suffield-cum-Everley / Silpho, ScarboroughDESIGNATION:Scheduled MonumentLIST ENTRY NUMBER:1019627DYNER TYPE:The Thieves' Dikes: prehistoric linear boundaries art associated features:Suffield-cum-Everley / Silpho, ScarboroughDESIGNATION:Scheduled MonumentLIST ENTRY NUMBER:1019627DESIGNATION:Scheduled M	OWNER TYPE:	Private	CONTACT:	Jenny Lee 01904 601933		
CONDITION:Generally satisfactory but with significant localised problemsTREND:DecliningRINCIPAL VULNERABILITY:Animal burrowing - Other - extensiveNEW ENTRY?NoOWNER TYPE:PrivateCONTACT:Jenny Lee 01904 601933SITE NAME:Round barrow 30m north east of Old Mill House, Status Ton Dale, Scatus1020816DESIGNATION:Scheduled MonumentUST ENTRY NUMBER:1020816CONDITION:Generally satisfactory but with significant localised problemsTREND:DecliningPRINCIPAL VULNERABILITY:Scrub / tree growthNEW ENTRY?NoOWNER TYPE:PrivateCONTACT:Jenny Lee 01904 601933OWNER TYPE:PrivateCONTACT:Jenny Lee 01904 601933OWNER TYPE:Scrub / tree growthNEW ENTRY?NoOWNER TYPE:PrivateCONTACT:Jenny Lee 01904 601933OWNER TYPE:Scheduled MonumentLIST ENTRY NUMBER:Jenny Lee 01904 601933DESIGNATION:Scheduled MonumentUST ENTRY NUMBER:Jenny Lee 01904 601933DESIGNATION:Scheduled MonumentLIST ENTRY NUMBER:Jenny Lee 01904 601933DESIGNATION:Scheduled MonumentLIST ENTRY NUMBER:Jenny Lee 01904 601933DESIGNATION:Scheduled MonumentLIST ENTRY NUMBER:Jenny Lee 01904 601933DESIGNATION:Scheduled MonumentNEW ENTRY:MolecomentCONDITION:Generally unsatisfactory with major localisedTREND:JecliningCONDITION:Generally unsatisfactory with major localisedNEW E	SITE NAME:			al monastic grange, north, east and		
problemsPrivateNew ENTRY?:NoPRINCIPAL VULNERABILITY:Animal burrowing - Other - extensiveNEW ENTRY?:NoOWW ERTYPE:PrivateCONTACT:Jenny Lee 01904 601933SITE NAME:Round barrow 30m north east of Old Mill House, Stainton Dale, Scarborough1020816DESIGNATION:Scheduled MonumentLIST ENTRY NUMBER:1020816CONDITION:Generally satisfactory but with significant localised problemsTREND:DecliningPRINCIPAL VULNERABILITY:Scrub/tree growthNEW ENTRY?:NoOWNER TYPE:PrivateCONTACT:Jenny Lee 01904 601933SITE NAME:The Thieves' Dikes: prehistoric linear boundaries associated features.Suffield-cum-Everley / Silpho, ScarboroughSITE NAME:Scheduled MonumentLIST ENTRY NUMBER:1019627DESIGNATION:Scheduled MonumentLIST ENTRY NUMBER:1019627CONDITION:Generally unsatisfactory with major localised problemsTREND:DecliningCONDITION:Generally unsatisfactory with major localised problemsTREND:NoCONDITION:Arable clippingNEW ENTRY?No	DESIGNATION:	Scheduled Monument	LIST ENTRY NUMBER:	1020836		
DWNER TYPE:PrivateCONTACT:Jenny Lee 01904 601933DESIGNATION:Round barrow 30m north east of Old Mill House, ScarrowJUST ENTRY NUMBER:1020816DESIGNATION:Scheduled MonumentLIST ENTRY NUMBER:1020816CONDITION:Generally satisfactory but with significant localised problemsTREND:DecliningRRINCIPAL VULNERABILITY:Scrub/tree growthNEW ENTRY?:NoDWNER TYPE:PrivateCONTACT:Jenny Lee 01904 601933STE NAME:The Thieves' Dikes: prehistoric linear boundariesJust ENTRY NUMBER:Juny Lee 01904 601933STE NAME:Scheduled MonumentLIST ENTRY NUMBER:019627CONDITION:Scheduled MonumentLIST ENTRY NUMBER:019627CONDITION:Generally unsatisfactory with major localised problemsTREND:DecliningCONDITION:Arable clippingNEW ENTRY?:No	CONDITION:		TREND:	Declining		
SITE NAME: Round barrow 30m north east of Old Mill House, Stainton Dale, Scarborough DESIGNATION: Scheduled Monument UST ENTRY NUMBER: 1020816 CONDITION: Generally satisfactory but with significant localised problems TREND: Declining PRINCIPAL VULNERABILITY: Scrub/tree growth NEW ENTRY? No OWNER TYPE: Private CONTACT: Jenny Lee 01904 601933 STE NAME: Scheduled Monument UST ENTRY NUMBER: Sufficience/suf	PRINCIPAL VULNERABILITY:	Animal burrowing - Other - extensive	NEW ENTRY ?:	No		
DESIGNATION:Scheduled MonumentLIST ENTRY NUMBER:1020816CONDITION:Generally satisfactory but with significant localised problemsTREND:DecliningPRINCIPAL VULNERABILITY:Scrub/tree growthNEW ENTRY:NoOWNER TYPE:PrivateCONTACT:Jenny Lee 01904 601933SITE NAME:Scheduled MonumentLIST ENTRY NUMBER:1019627DESIGNATION:Scheduled MonumentLIST ENTRY NUMBER:1019627CONDITION:Generally unsatisfactory with major localised problemsTREND:DecliningRRINCIPAL VULNERABILITY:Arable clippingNEW ENTRY:No	OWNER TYPE:	Private	CONTACT:	Jenny Lee 01904 601933		
CONDITION:Generally satisfactory but with significant localised problemsTREND:DecliningRINCIPAL VULNERABILITY:Scrub/tree growthNEW ENTRY?:NoDWNER TYPE:PrivateCONTACT:Jenny Lee 01904 601933ITE NAME:The Thieves' Dikes: prehistoric linear boundaries and associated features. Suffield-cum-Everley / Silpho, ScarboroughScheduled MonumentUST ENTRY NUMBER:DESIGNATION:Scheduled MonumentUST ENTRY NUMBER:1019627CONDITION:Generally unsatisfactory with major localised problemsTREND:DecliningRINCIPAL VULNERABILITY:Arable clippingNEW ENTRY?:No	ITE NAME:	Round barrow 30m north east of Old Mill House,	Stainton Dale, Scar	borough		
CONDITION:problemsProblemsProblemsProblemsProblemsProblemsProblemsNew ENTRY?:NoPRINCIPAL VULNERABILITY:Scrub/tree growthNEW ENTRY?:CONTACT:Jenny Lee 01904 601933Designation:The Thieves' Dikes: prehistoric linear boundaries and associated features.Suffield-cum-Everley / Silpho,SITE NAME:Scheduled MonumentLIST ENTRY NUMBER:1019627CONDITION:Generally unsatisfactory with major localised problemsTREND:DecliningRINCIPAL VULNERABILITY:Arable clippingNEW ENTRY?:No	DESIGNATION:	Scheduled Monument	LIST ENTRY NUMBER:	1020816		
DWNER TYPE:PrivateCONTACT:Jenny Lee 01904 601933SITE NAME:The Thieves' Dikes: prehistoric linear boundaries associated features.Suffield-cum-Everley / Silpho, ScarboroughDESIGNATION:Scheduled MonumentLIST ENTRY NUMBER:1019627CONDITION:Generally unsatisfactory with major localised problemsTREND:DecliningPRINCIPAL VULNERABILITY:Arable clippingNEW ENTRY:No	CONDITION:		TREND:	Declining		
SITE NAME: The Thieves' Dikes: prehistoric linear boundaries and associated features. Suffield-cum-Everley / Silpho, Scarborough DESIGNATION: Scheduled Monument LIST ENTRY NUMBER: 1019627 CONDITION: Generally unsatisfactory with major localised problems TREND: Declining PRINCIPAL VULNERABILITY: Arable clipping NEW ENTRY: No	PRINCIPAL VULNERABILITY:	Scrub/tree growth	NEW ENTRY?:	No		
Scarborough List ENTRY NUMBER: 1019627 DESIGNATION: Scheduled Monument LIST ENTRY NUMBER: 1019627 CONDITION: Generally unsatisfactory with major localised problems TREND: Declining PRINCIPAL VULNERABILITY: Arable clipping NEW ENTRY: No	OWNER TYPE:	Private	CONTACT:	Jenny Lee 01904 601933		
CONDITION:Generally unsatisfactory with major localised problemsTREND:DecliningPRINCIPAL VULNERABILITY:Arable clippingNEW ENTRY?:No	SITE NAME:		nd associated featu	res, Suffield-cum-Everley / Silpho,		
problems Inclusion Declining PRINCIPAL VULNERABILITY: Arable clipping NEW ENTRY: No	DESIGNATION:	Scheduled Monument	LIST ENTRY NUMBER:	1019627		
PRINCIPAL VULNERABILITY: Arable clipping NEW ENTRY?: No	CONDITION:		TREND:	Declining		
	PRINCIPAL VULNERABILITY:	Arable clipping	NEW ENTRY?:	No		
	OWNER TYPE:	Mixed multiple owners	CONTACT:	ane ackson 01904 601880		

PRIORITY CATEGORIES

Immediate risk of further rapid deterioration or loss of fabric; no А

- Immediate risk of further rapid deterioration or loss of fabric; solution agreed but not yet В
- implemented. C Slow decay; no solution agreed.

 D Slow decay; solution agreed but F not yet implemented.
 E Under repair or in fair to good repair, but no user identified; or under threat of vacancy with no obvious new user (applicable only to buildings capable of beneficial use) use).

Repair scheme in progress and (where applicable) end use or user identified; or functionally redundant buildings with new use agreed but not yet implemented.

NOTE Last year's priority category is shown in brackets (otherwise, New Entry is noted).

- CA Conservation Area LB Listed Building LPA Local Planning Authon NP National Park RPG Registered Park and 0 SM Scheduled Monumen UA Unitary Authority WHS World Heritage Site Conservation Area Listed Building Local Planning Authority National Park Registered Park and Garden Scheduled Monument

HERITAGE AT RISK 2018 / YORKSHIRE / NORTH YORK MOORS (NP) / RICHMONDSHIRE

SITE NAME:	Southern of two round barrows known as Row Howes, 680m south east of East Moor Farm, Wykeham, Scarborough			
DESIGNATION:	Scheduled Monument	LIST ENTRY NUMBER:	1019370	
CONDITION:	Extensive significant problems	TREND:	Declining	
PRINCIPAL VULNERABILITY:	Arable ploughing	NEW ENTRY ?:	No	
OWNER TYPE:	Private	CONTACT:	Jenny Lee 01904 601933	

RICHMONDSHIRE

A COM	SITE NAME:	The Old Gatehouse (occupied part), Jervaulx Park, East Witton	The house, known as the Old Gatehouse, was probably constructed from re-used medieval masonry in the C19, on medieval foundations. Part of the building is occupied and
	DESIGNATION:	Listed Building grade I, SM	being repaired but the western end is ruinous and in need of repair. This entry relates to the occupied part of the
	CONDITION:	Very bad	Gatehouse.
	OCCUPANCY:	Part occupied/part in use	
	PRIORITY CATEGORY:	C (C)	
© Historic England Archive	OWNER TYPE:	Private	
	LIST ENTRY NUMBER:	1318555	Contact: Nicola Brown 01904 601985



© Historic England Archive

© Historic England

LIST ENTRY NUMBER:	1318555	Contact: Nicola Brown 01904 601985
SITE NAME:	The Old Gatehouse (unoccupied part), Jervaulx Park, East Witton	The house, known as the Old Gatehouse, was probably constructed from re-used medieval masonry in the C19, on medieval foundations and it is occupied and in fair repair.
DESIGNATION:	Scheduled Monument and Listed Buildings - I grade I; I grade II, LB grade I	The western end of the house is built into in situ medieval fabric, which is ruinous and in need of repair. This entry relates to the non-occupied ruins of the Gatehouse.
CONDITION:	Very bad	
OCCUPANCY:	Part occupied/part in use	
PRIORITY CATEGORY:	C (C)	
OWNER TYPE:	Private	
LIST ENTRY NUMBER:	1020493 and 1130961; 1130962	Contact: Nicola Brown 01904 601985

	SITE NAME:	Grotto and Icehouse, Forcett and Carkin	A late C18 Grotto and Icehouse, constructed of cyclopean dry-stone masonry forming three roundish arches. It stands
	DESIGNATION:	Listed Building grade II*, RPG grade II	at the head of the lake in Forcett Park. The stonework is eroding and stones are becoming loose. The estate is currently on the market.
		Poor	
	OCCUPANCY:	N/A	
	PRIORITY CATEGORY:	C (C)	
	OWNER TYPE:	Private	
1	LIST ENTRY NUMBER:	1157748	Contact: Giles Proctor 01904 601981

	SITE NAME:	Keld Heads lead smeltmill and mine complex, Preston-under- Scar, Preston-under-Scar / Wensley	The mine complex displays a wide range of features associated with lead exploitation and processing. The site has been mined since the C12 but the present complex dates from C18 and C19. Scrub clearance was undertaken
	DESIGNATION:	Scheduled Monument and Listed Buildings - 2 grade II	by North Yorkshire County Council volunteers in 2005 to assist with the preparation of survey documents. Options appraisal complete.
	CONDITION:	Poor	
	OCCUPANCY:	N/A	
	PRIORITY CATEGORY:	D (D)	
	OWNER TYPE:	Private	
	LIST ENTRY NUMBER:	1014763 and 1179229; 1130869	Contact: Giles Proctor 01904 601981

PRIORITY CATEGORIES

© Historic England

- Immediate risk of further rapid deterioration or loss of fabric; no А
- Immediate risk of further rapid deterioration or loss of fabric; solution agreed but not yet В implemented.
- C Slow decay; no solution agreed.
- D Slow decay; solution agreed but F not yet implemented.
 E Under repair or in fair to good repair, but no user identified; or under threat of vacancy with no obvious new user (applicable only to buildings capable of beneficial use)

use).

Repair scheme in progress and (where applicable) end use or user identified; or functionally redundant buildings with new use agreed but not yet implemented.

NOTE Last year's priority category is shown in brackets (otherwise, New Entry is noted).

- CA LB LPA NP RPG SM
- Conservation Area Listed Building Local Planning Authority National Park Registered Park and Garden Scheduled Monument
- UA Unitary Authority WHS World Heritage Site

HERITAGE AT RISK 2018 / YORKSHIRE / RICHMONDSHIRE

	SITE NAME:	Ravensworth Castle and park wall, The Green, Ravensworth	ancillary building	roofless keep/gate tower and ruins of s together with impressive water defence	
AL	DESIGNATION:	Scheduled Monument and Listed Building grade I, part in CA	consolidation ne	form water gardens. Much repointing and eded to all parts of the building. Significar ding remains, including the gate tower, ar	
	CONDITION:	Poor	now at risk. A detailed record of the standing fabric		
	OCCUPANCY:	N/A	been completed.		
WAR I WA	PRIORITY CATEGORY:	A (A)			
	OWNER TYPE:	Private			
) Historic England Archive	LIST ENTRY NUMBER:	1013087 and 1166522	Contact: Nicola	Brown 01904 601985	
	SITE NAME:	Old Grandstand, Richmond	A rare example of	of an C18 racecourse grandstand. The	
-	DESIGNATION:	Listed Building grade II*, CA	racecourse was closed in the late C19 and the Grandst became derelict. It was partially demolished c1960. Rui		
Files M	CONDITION:	Poor	cleared and ston	ework sorted c1995. A conservation plar	
Attent	OCCUPANCY:	N/A	for the building h Historic England	as been completed with the support of The Racecourse is now a conservation	
	PRIORITY CATEGORY:	C (C)	area.		
	OWNER TYPE:				
the second of the		Commercial company			
	LIST ENTRY NUMBER:	1131277	Contact: Jane Jac	kson 01904 601880	
	SITE NAME:	St Martins Priory Ruins, A6136, St. Martin's	(possibly earlier)	nall medieval monastic house, of C12 and C15. Part of a church, small gate	
	DESIGNATION:	Scheduled Monument and Listed Building grade I, CA	tower and the ruined walls of other buildings also ren Extensive consolidation and repointing work is requir		
	CONDITION:	Poor			
	OCCUPANCY:	N/A			
	PRIORITY CATEGORY:	A (A)			
	OWNER TYPE:	Private	Contact: Nicola Brown 01904 601985		
) Historic England	LIST ENTRY NUMBER:	1012995 and 1131548			
SITE NAME:	Section of Scots	Dyke linear boundary 150m ENE of	f Olliver, Aske		
DESIGNATION:	Scheduled Monur		LIST ENTRY NUMBER:	1013780	
CONDITION:		factory with major localised	TREND:	Declining	
PRINCIPAL VULNERABILITY:	' Arable clipping		NEW ENTRY?:	No	
	Private		CONTACT:	Jane Jackson 01904 601880	
OWNER TYPE:	Frivate			Jane Jackson 01701 001000	
	St Giles medieval	hospital, post-medieval farmstead and with St. Giles	and Iron Age occu	upation site immediately north of St	
SITE NAME:	St Giles medieval Giles Farm, Brou	gh with St. Giles	and Iron Age occu	upation site immediately north of St	
SITE NAME: DESIGNATION: CONDITION:	St Giles medieval Giles Farm, Brou Scheduled Monur	gh with St. Giles	-		
SITE NAME: DESIGNATION: CONDITION:	St Giles medieval Giles Farm, Brou Scheduled Monur Generally satisfac problems	gh with St. Giles nent tory but with significant localised	LIST ENTRY NUMBER:	upation site immediately north of St 1021210 Declining	
SITE NAME: DESIGNATION: CONDITION: PRINCIPAL VULNERABILITY:	St Giles medieval Giles Farm, Brou Scheduled Monur Generally satisfac	gh with St. Giles nent tory but with significant localised	LIST ENTRY NUMBER: TREND:	Ipation site immediately north of St	
SITE NAME: DESIGNATION: CONDITION: PRINCIPAL VULNERABILITY: OWNER TYPE:	St Giles medieval Giles Farm, Brou Scheduled Monur Generally satisfac problems Natural erosion - Private	gh with St. Giles nent tory but with significant localised	LIST ENTRY NUMBER: TREND: NEW ENTRY?: CONTACT:	upation site immediately north of St 1021210 Declining No Jenny Lee 01904 601933	
SITE NAME: DESIGNATION: CONDITION: PRINCIPAL VULNERABILITY: OWNER TYPE: SITE NAME:	St Giles medieval Giles Farm, Brou Scheduled Monur Generally satisfac problems Natural erosion - Private	gh with St. Giles nent tory but with significant localised extensive oman forts and town, Brough with	LIST ENTRY NUMBER: TREND: NEW ENTRY?: CONTACT:	upation site immediately north of St 1021210 Declining No Jenny Lee 01904 601933	
SITE NAME: DESIGNATION: CONDITION: PRINCIPAL VULNERABILITY: OWNER TYPE: SITE NAME:	St Giles medieval Giles Farm, Brou Scheduled Monur Generally satisfac problems Natural erosion - Private Cataractonium R Scheduled Monur	gh with St. Giles nent tory but with significant localised extensive oman forts and town, Brough with	LIST ENTRY NUMBER: TREND: NEW ENTRY?: CONTACT: St. Giles / Catteri	upation site immediately north of St 1021210 Declining No Jenny Lee 01904 601933 ck / Brompton-on-Swale	
SITE NAME: DESIGNATION: CONDITION: PRINCIPAL VULNERABILITY: OWNER TYPE: SITE NAME: DESIGNATION:	St Giles medieval Giles Farm, Brou Scheduled Monur Generally satisfac problems Natural erosion - Private Cataractonium R Scheduled Monur Generally satisfac problems	gh with St. Giles ment tory but with significant localised extensive oman forts and town, Brough with ment, LB grade II	LIST ENTRY NUMBER: TREND: NEW ENTRY?: CONTACT: St. Giles / Catteri LIST ENTRY NUMBER:	upation site immediately north of St 1021210 Declining No Jenny Lee 01904 601933 ck / Brompton-on-Swale 1021181	

A Immediate risk of further rapid deterioration or loss of fabric; no solution agreed.
B Immediate risk of further rapid deterioration or loss of fabric; solution agreed but not yet implemented.
C Slow decay; no solution agreed.

D Slow decay; solution agreed but F not yet implemented.
 E Under repair or in fair to good repair, but no user identified; or under threat of vacancy with no obvious new user (applicable only to buildings capable of beneficial use)

use).

Repair scheme in progress and (where applicable) end use or user identified; or functionally redundant buildings with new use agreed but not yet implemented.

NOTE Last year's priority category is shown in brackets (otherwise, New Entry is noted).

CA Conservation Area LB Listed Building LPA Local Planning Authon NP National Park RPG Registered Park and 0 SM Scheduled Monumen UA Unitary Authority WHS World Heritage Site

- Conservation Area Listed Building Local Planning Authority National Park Registered Park and Garden Scheduled Monument

HERITAGE AT RISK 2018 / YORKSHIRE / RICHMONDSHIRE

SITE NAME:	Medieval settlement of Dalton upon Tees and asso	ciated field system,	Dalton-on-Tees		
DESIGNATION:	Scheduled Monument	LIST ENTRY NUMBER:	1019724		
CONDITION:	Generally satisfactory but with significant localised problems	TREND:	Stable		
PRINCIPAL VULNERABILITY:	Permitted development	NEW ENTRY?:	No		
OWNER TYPE:	Private	CONTACT:	Jenny Lee 01904 601933		
SITE NAME:	Two moated sites, the site of a dovecote and further associated features 120m north west and 180m nor of The Old Hall, East Layton / Forcett and Carkin				
DESIGNATION:	Scheduled Monument, part in CA	LIST ENTRY NUMBER:	1021039		
CONDITION:	Generally satisfactory but with significant localised problems	TREND:	Stable		
PRINCIPAL VULNERABILITY:	Drainage/dewatering	NEW ENTRY?:	No		
OWNER TYPE:	Private	CONTACT:	Jane Jackson 01904 601880		
SITE NAME:	Medieval village of Hunton and field system, Hunto	'n			
DESIGNATION:	Scheduled Monument	LIST ENTRY NUMBER:	1018380		
CONDITION:	Generally satisfactory but with significant localised problems	TREND:	Declining		
PRINCIPAL VULNERABILITY:	Permitted development	NEW ENTRY?:	No		
OWNER TYPE:	Private	CONTACT:	Jenny Lee 01904 601933		
SITE NAME:	Section of Scots Dyke linear boundary east of Langdale Rush, Melsonby				
DESIGNATION:	Scheduled Monument	LIST ENTRY NUMBER:	1014240		
CONDITION:	Generally satisfactory but with significant localised problems	TREND:	Stable		
PRINCIPAL VULNERABILITY:	Scrub/tree growth	NEW ENTRY?:	No		
OWNER TYPE:	Private	CONTACT:	Jenny Lee 01904 601933		
SITE NAME:	William's Hill, Middleham				
DESIGNATION:	Scheduled Monument, part in CA	LIST ENTRY NUMBER:	1004907		
CONDITION:	Generally satisfactory but with significant localised problems	TREND:	Declining		
PRINCIPAL VULNERABILITY:	Stock erosion - extensive	NEW ENTRY?:	No		
OWNER TYPE:	Private	CONTACT:	Jenny Lee 01904 601933		
SITE NAME:	Section of Scots Dyke linear boundary and portion / Easby	of field system 100	Im east of Whitefields Farm, Richmor		
DESIGNATION:	Scheduled Monument	LIST ENTRY NUMBER:	1013777		
CONDITION:	Generally satisfactory but with significant localised problems	TREND:	Declining		
PRINCIPAL VULNERABILITY:	Permitted development	NEW ENTRY?:	No		
OWNER TYPE:	Private	CONTACT:	Jenny Lee 01904 601933		
SITE NAME:	Section of the Scots Dyke linear boundary 225m s	outh of St Martin's	Priory, St. Martin's		
DESIGNATION:	Scheduled Monument	LIST ENTRY NUMBER:	1018143		
CONDITION:	Generally satisfactory but with significant localised problems	TREND:	Declining		
PRINCIPAL VULNERABILITY:	Dumping	NEW ENTRY?:	No		
OWNER TYPE:	Local authority	CONTACT:	Jenny Lee 01904 601933		

PRIORITY CATEGORIES

А

B Immediate risk of further rapid deterioration or loss of fabric; solution agreed.
 C Slow decay; no solution agreed.

Immediate risk of further rapid deterioration or loss of fabric; no solution agreed. Immediate risk of further rapid deterioration or loss of fabric; solution agreed but not yet implemented. Slow decay; solution agreed but Under repair or in fair to good repair, but no user identified; or obvious new user (applicable only to buildings capable of beneficial user. use).

Repair scheme in progress and (where applicable) end use or user identified; or functionally redundant buildings with new use agreed but not yet implemented.

NOTE Last year's priority category is shown in brackets (otherwise, New Entry is noted).

- CA Conservation Area LB Listed Building LPA Local Planning Authon NP National Park RPG Registered Park and 0 SM Scheduled Monumen UA Unitary Authority WHS World Heritage Site Conservation Area Listed Building Local Planning Authority National Park Registered Park and Garden Scheduled Monument

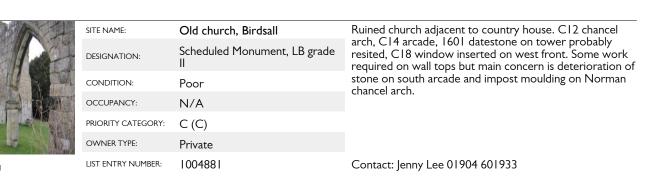
HERITAGE AT RISK 2018 / YORKSHIRE / RICHMONDSHIRE / RYEDALE

SITE NAME:	Newsham		
DESIGNATION:	Conservation Area, 11 LBs	NEW ENTRY?:	No
CONDITION:	Poor	TREND:	Deteriorating
VULNERABILITY:	High	CONTACT:	Ann Smith (LPA) 01748 901130

RYEDALE

A DIAMAN	SITE NAME:	Lime Kilns, A170, Allerston	Bank of four lime kilns circa 1800. For Sir George
	DESIGNATION:	Scheduled Monument and Listed Building grade II	Osbaldeston. Situated in woodland. These are in a poor state of repair. Some parts are starting to collapse. Section 17 Management Agreement works to remove damaging
100	CONDITION:	Fair	trees completed.
	OCCUPANCY:	N/A	
	PRIORITY CATEGORY:	C (C)	
A PRO	OWNER TYPE:	Private	
ic England	LIST ENTRY NUMBER:	1021084 and 1206153	Contact: Jenny Lee 01904 601933

© Historic



© Historic England

	And and	
R. SINA	1	in
	1	pr.
1 and		
	M. ander	A LANGE COM
A lad		
	11211	THE P
	Ster William	

SITE NAME:	Coulton Mill, Scackleton Lane, Coulton	C17/18 corn mill, with timber wheel of early C19 design. The millrace/gable end wall and the roof covering are in
DESIGNATION:	Listed Building grade II*	poor condition.
CONDITION:	Poor	
OCCUPANCY:	Part occupied/part in use	
PRIORITY CATEGORY:	C (New entry)	
OWNER TYPE:	Private	
LIST ENTRY NUMBER:	1296371	Contact: Giles Proctor 01904 601981

© Historic England



© Historic England

	SITE NAME:	Wall of cascade approximately 100 metres north of Ebberston Hall, A170, Ebberston and Yedingham	Rubble stone cascade within a water garden of circa 1718, situated in the narrow valley of Kirk Dale approximately 100 metres to the north of the Hall by Colen Campbell. Forms the middle cascade of the three in the water garden.
	Listed Building grade U* PPC	The cascade leaks severely and the pond does not hold water.	
	CONDITION:	Poor	
	OCCUPANCY: N/A		
8	PRIORITY CATEGORY:	C (C)	
	OWNER TYPE:	Private	
	LIST ENTRY NUMBER:	1315781	Contact: Chris Mayes 0191 269 1226

PRIORITY CATEGORIES

Immediate risk of further rapid deterioration or loss of fabric; no А

D

Е

- solution agreed. Immediate risk of further rapid deterioration or loss of fabric; В solution agreed but not yet implemented.
- C Slow decay; no solution agreed.
- Slow decay; solution agreed but F not yet implemented.

Under repair or in fair to good repair, but no user identified; or under threat of vacancy with no obvious new user (applicable only to buildings capable of beneficial use).

Repair scheme in progress and (where applicable) end use or user identified; or functionally redundant buildings with new use agreed but not yet implemented.

NOTE Last year's priority category is shown in brackets (otherwise, New Entry is noted).

- CA
- LB LPA
- Conservation Area Listed Building Local Planning Authority National Park NP RPG
 - Registered Park and Garden Scheduled Monument
- SM
- UA Unitary Authority WHS World Heritage Site




	SITE NAME:	Wall of cascade approximately 50 metres north of Ebberston Hall, A170, Ebberston and Yedingham	Stepped cascade within a water garden of circa 1718, situated in the narrow valley of Kirk Dale circa 50 metres to the north of the Hall by Colen Campbell. Forms the lower cascade of the three in the water garden. Although
	DESIGNATION:	Listed Building grade II*, RPG grade II*	the pond holds water, the cascade is very mossy, concealing its condition.
	CONDITION:	Fair	
12.5	OCCUPANCY:	N/A	
	PRIORITY CATEGORY:	C (C)	
	OWNER TYPE:	Private	
	LIST ENTRY NUMBER:	1206196	Contact: Chris Mayes 0191 269 1226

© Historic England

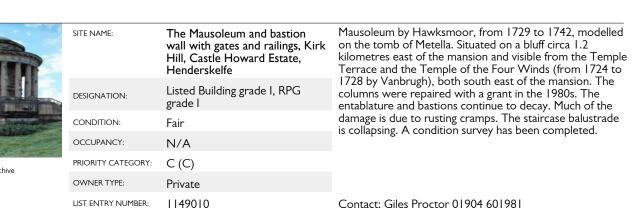
© Historic England



XX	pate piers to bouth Lane, suffering from the effects of rusting iron cramps and f		ne, at Castle Howard, probably by Vanbrugh. The sto is suffering from the effects of rusting iron cramps
	rade II*, RPG damage. Ă programme of repair has been identified.	DN:	, RPG
		l:	
		Y:	
		TEGORY:	
		E:	
	Contact: Giles Proctor 01904 601981	NUMBER:	Contact: Giles Proctor 01904 601981
6.9	Contact: Giles Proctor 01904 601981	Y: NTEGORY: PE:	Contact: Giles Proctor 01904 601981



© Historic England Archive





SITE NAME: Walls to walled garden with Walls to the walled garden, early C18 by Sir John Vanbrugh. The brick walls are in fair condition but the gates and corner piers, Castle calcareous sandstone piers are decaying, largely due to Howard Estate, Henderskelfe corrosion of iron cramps. They are in need of extensive Listed Building grade I, RPG repair. A programme of repair has identified. DESIGNATION: grade l CONDITION: Poor OCCUPANCY: N/A PRIORITY CATEGORY: D (D) OWNER TYPE: Private LIST ENTRY NUMBER: 1296425 Contact: Giles Proctor 01904 601981

© Historic England

PRIORITY CATEGORIES

Immediate risk of further rapid deterioration or loss of fabric; no А

D

Е

- solution agreed. Immediate risk of further rapid В deterioration or loss of fabric; solution agreed but not yet implemented.
- C Slow decay; no solution agreed.
- Slow decay; solution agreed but $\ \ F$ not yet implemented.
- Under repair or in fair to good repair, but no user identified; or under threat of vacancy with no obvious new user (applicable only to buildings capable of beneficial use)

Repair scheme in progress and (where applicable) end use or user identified; or functionally redundant buildings with new use agreed but not yet implemented.

NOTE Last year's priority category is shown in brackets (otherwise, New Entry is noted).

ABBREVIATIONS

- Conservation Area Listed Building CA LB
- I PA

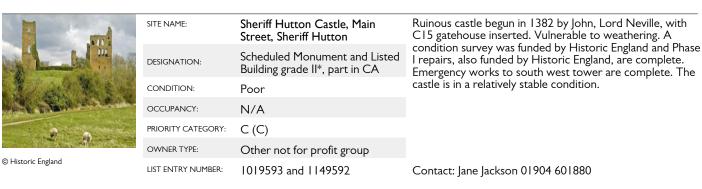
WHS

- Local Planning Authority National Park NP
- RPG Registered Park and Garden Scheduled Monument
- SM UÁ
 - Unitary Authority World Heritage Site



© Historic England Archive

Courtyard wall circa 1604, part of the screen wall to the SITE NAME: Screen wall, north west of outer forecourt of the former Eure mansion, the remains Malton Lodge, Old Maltongate, of which are now known as Malton Lodge. Very heavily Malton decayed and potentially unstable. DESIGNATION: Listed Building grade II*, SM, CA CONDITION: Very bad OCCUPANCY: N/A PRIORITY CATEGORY: A (A) OWNER TYPE: Private LIST ENTRY NUMBER: 1219922 Contact: Jane Jackson 01904 601880



1000	SITE NAME:	Slingsby Castle, Slingsby	C16 Great House built on the site of a medieval castle.
	DESIGNATION:	Scheduled Monument and Listed Building grade II, part in CA	Ruinous, but surviving up to the eaves in height. In need of urgent consolidation; the site is deteriorating as a result of natural erosion and some vandalism.
	CONDITION:	Very bad	
	OCCUPANCY:	N/A	
	PRIORITY CATEGORY:	C (C)	
	OWNER TYPE:	Private	
© Historic England	LIST ENTRY NUMBER:	1004178 and 1149761	Contact: Nicola Brown 01904 601985

SITE NAME:	Church of St Helen, Church Lane, Amotherby	Partly medieval church, extensively restored by George Fowler Jones between 1870 and 1872. Decay to medieval
DESIGNATION:	Listed Place of Worship grade II	west tower and Victorian north aisle. Some loose roof slates.
CONDITION:	Poor	
PRIORITY CATEGORY:	C (C)	
OWNER TYPE:	Religious organisation	
LIST ENTRY NUMBER:	1149153	Contact: Giles Proctor 01904 601981
	DESIGNATION: CONDITION: PRIORITY CATEGORY: OWNER TYPE:	Lane, AmotherbyDESIGNATION:Listed Place of Worship grade IICONDITION:PoorPRIORITY CATEGORY:C (C)OWNER TYPE:Religious organisation

© Historic England



~	SITE NAME:	Church of St Michael, Main Street, Barton-le-Street	Church dating to 1871, but incorporating C12 fabric. Constructed from sandstone ashlar with a slate roof. The	
	DESIGNATION:	Listed Place of Worship grade I, CA	church is well maintained and in a good condition internal However, externally the building has a number of missing ridge pieces and some severely eroded stone.	
	CONDITION:	Poor		
	PRIORITY CATEGORY:	C (C)		
	OWNER TYPE:	Religious organisation		
	LIST ENTRY NUMBER:	48993	Contact: Giles Proctor 01904 601981	

© Historic England

PRIORITY CATEGORIES

- Immediate risk of further rapid deterioration or loss of fabric; no А
- solution agreed. Immediate risk of further rapid В deterioration or loss of fabric; solution agreed but not yet implemented.
- C Slow decay; no solution agreed.
- Slow decay; solution agreed but F not yet implemented. Under repair or in fair to good

D

Е

repair, but no user identified; or under threat of vacancy with no obvious new user (applicable only to buildings capable of beneficial use).

Repair scheme in progress and (where applicable) end use or user identified; or functionally redundant buildings with new use agreed but not yet implemented.

NOTE Last year's priority category is shown in brackets (otherwise, New Entry is noted).

- Conservation Area Listed Building CA LB
- LPA
- Local Planning Authority National Park NP
- RPG
- Registered Park and Garden Scheduled Monument SM
- UA WHS Unitary Authority World Heritage Site

	SITE NAME:	Church of St Andrew, A170, Middleton	Anglo-Saxon tower with C13 belfry. C13 nave with C15 clerestory. Chancel restored by C Hodgson Fowler in
	DESIGNATION:	Listed Place of Worship grade I, CA	1886. Good fittings, including C15 stalls in the chancel. The nave roof and masonry have been repaired with the support of a Heritage Lottery Fund Grant for Places of Worship. Further repairs are needed to the tower and chancel roof.
	CONDITION:	Fair	
	PRIORITY CATEGORY:	D (F)	chancer root.
	OWNER TYPE:	Religious organisation	
	LIST ENTRY NUMBER:	1315705	Contact: Giles Proctor 01904 601981
oric England			

© Histori

	SITE NAME:	Church of St John of Beverley, Salton	A complete Norman church consisting of tower, nave and chancel, although built over more than one campaign. The
	DESIGNATION:	Listed Place of Worship grade I	church was restored by Charles Hodgson Fowler in 1881. The north slope of the chancel roof, the drainage and the tower and spire are in poor condition. Repairs started in 2018, supported by a Heritage Lottery Fund Grant for Places of Worship.
	CONDITION:	Poor	
	PRIORITY CATEGORY:	F (D)	
	OWNER TYPE:	Religious organisation	
	LIST ENTRY NUMBER:	1315726	Contact: Giles Proctor 01904 601981

© Historic England

	SITE NAME:	Church of St Martin, Town Street, Scampston	Small village church from 1845 to 1846 by GT Andrews, with fittings from 1906 to 1914 by Temple Moore. The
14	DESIGNATION:	Listed Place of Worship grade II	slating to the south roof slopes is deteriorating and the bellcote has been split by rusting ironwork.
	CONDITION:	Poor	
1	PRIORITY CATEGORY:	C (C)	
	OWNER TYPE:	Religious organisation	
	LIST ENTRY NUMBER:	1315719	Contact: Giles Proctor 01904 601981

© Historic England

	SITE NAME:	Church of All Saints, Church Lane, Slingsby	The medieval church was rebuilt by R J Johnson in 1869, incorporating elements of the earlier building. The roofs
	DESIGNATION:	Listed Place of Worship grade II*, CA	have recently been severely damaged and a Heritage Lottery Fund Places of Worship Grant has been offered for project development towards the replacement of the coverings.
	CONDITION:	Good	
	PRIORITY CATEGORY:	D (New entry)	
	OWNER TYPE:	Religious organisation	
	LIST ENTRY NUMBER:	49788	Contact: Giles Proctor 01904 601981
England			

© Historic En



SITE NAME:	Wesleyan Chapel and Hall, The Green, Slingsby	Methodist chapel of 1837. The roof slates are in poor condition and there is erosion to the gable stonework.
DESIGNATION:	Listed Place of Worship grade II, CA	
CONDITION:	Poor	
PRIORITY CATEGORY:	C (C)	
OWNER TYPE:	Religious organisation	
LIST ENTRY NUMBER:	4979	Contact: Giles Proctor 01904 601981

© Historic England

- А
- Immediate risk of further rapid deterioration or loss of fabric; no solution agreed. Immediate risk of further rapid deterioration or loss of fabric; solution agreed but not yet implemented. В
- C Slow decay; no solution agreed.

use).

D Slow decay; solution agreed but F not yet implemented.
 E Under repair or in fair to good repair, but no user latentified; or under threat of vacancy with no obvious new user (applicable only to buildings capable of beneficial use)

Repair scheme in progress and (where applicable) end use or user identified; or functionally redundant buildings with new use agreed but not yet implemented.

NOTE Last year's priority category is shown in brackets (otherwise, New Entry is noted).

- CA Conservation Area LB Listed Building LPA Local Planning Authon NP National Park RPG Registered Park and 0 SM Scheduled Monumen UA Unitary Authority WHS World Heritage Site Conservation Area Listed Building Local Planning Authority National Park Registered Park and Garden Scheduled Monument

	SITE NAME:	Church of St Giles, Village Street, Lockton, Ryedale	Medieval church at the centre of a moorland village. Generally well maintained, but significant repair needed to
	DESIGNATION:	Listed Place of Worship grade II*, CA	the tower. The drainage needs to be overhauled. An unsuccessful application to the Heritage Lottery Fund Grants for Places of Worship Scheme was made in 2017.
	CONDITION:	Poor	
	PRIORITY CATEGORY:	C (C)	
A- A- X-	OWNER TYPE:	Religious organisation	
	LIST ENTRY NUMBER:	1260741	Contact: Giles Proctor 01904 601981
Historic England			

© Historic England

SITE NAME:	Acklam Wold barrow group: a bowl barrow 450m	south west of Ack	lam Wold House, Acklam
DESIGNATION:	Scheduled Monument	LIST ENTRY NUMBER:	1011573
CONDITION:	Extensive significant problems	TREND:	Declining
PRINCIPAL VULNERABILITY:	Arable ploughing	NEW ENTRY ?:	No
OWNER TYPE:	Private	CONTACT:	Nicola Brown 01904 601985
SITE NAME:	Round barrow 250m NNE of Easthorpe Cottages,	Amotherby	
DESIGNATION:	Scheduled Monument	LIST ENTRY NUMBER:	1014566
CONDITION:	Extensive significant problems	TREND:	Declining
PRINCIPAL VULNERABILITY:	Arable ploughing	NEW ENTRY?:	No
OWNER TYPE:	Private	CONTACT:	Jenny Lee 01904 601933
SITE NAME:	Round barrow 310m NNE of Easthorpe Lodge, Ar	notherby	
DESIGNATION:	Scheduled Monument	LIST ENTRY NUMBER:	1014565
CONDITION:	Extensive significant problems	TREND:	Declining
PRINCIPAL VULNERABILITY:	Arable ploughing	NEW ENTRY?:	No
OWNER TYPE:	Private	CONTACT:	Jenny Lee 01904 601933
site name:	Round barrow 380m NNW of Easthorpe Lodge, A	motherby	
DESIGNATION:	Scheduled Monument	LIST ENTRY NUMBER:	1014569
CONDITION:	Extensive significant problems	TREND:	Declining
PRINCIPAL VULNERABILITY:	Arable ploughing	NEW ENTRY ?:	No
OWNER TYPE:	Private	CONTACT:	Nicola Brown 01904 601985
SITE NAME:	Cross dyke 600m north west of Easthorpe Farm, A	Appleton-le-Street	with Easthorpe
DESIGNATION:	Scheduled Monument	LIST ENTRY NUMBER:	1016261
CONDITION:	Generally satisfactory but with significant localised problems	TREND:	Declining
PRINCIPAL VULNERABILITY:	Scrub/tree growth	NEW ENTRY ?:	No
OWNER TYPE:	Private	CONTACT:	Jane Jackson 01904 601880
SITE NAME:	Iron Age settlement, Barton-le-Street		
DESIGNATION:	Scheduled Monument	LIST ENTRY NUMBER:	1003666
CONDITION:	Extensive significant problems	TREND:	Declining
PRINCIPAL VULNERABILITY:	Arable ploughing	NEW ENTRY?:	No
OWNER TYPE:	Private	CONTACT:	Nicola Brown 01904 601985

PRIORITY CATEGORIES

Immediate risk of further rapid deterioration or loss of fabric; no А

- B Immediate risk of further rapid deterioration or loss of fabric; solution agreed.
 C Slow decay; no solution agreed.

 D Slow decay; solution agreed but F not yet implemented.
 E Under repair or in fair to good repair, but no user identified; or under threat of vacancy with no obvious new user (applicable only to buildings capable of beneficial use) use).

Repair scheme in progress and (where applicable) end use or user identified; or functionally redundant buildings with new use agreed but not yet implemented.

NOTE Last year's priority category is shown in brackets (otherwise, New Entry is noted).

- CA Conservation Area LB Listed Building LPA Local Planning Authon NP National Park RPG Registered Park and 0 SM Scheduled Monumen UA Unitary Authority WHS World Heritage Site Conservation Area Listed Building Local Planning Authority National Park Registered Park and Garden Scheduled Monument

SITE NAME:	Round barrow in the west of Scarrish Wood, B	arton-le-Street	
DESIGNATION:	Scheduled Monument	LIST ENTRY NUMBER:	1014677
CONDITION:	Extensive significant problems	TREND:	Improving
PRINCIPAL VULNERABILITY:	Scrub/tree growth	NEW ENTRY ?:	No
OWNER TYPE:	Private	CONTACT:	Jenny Lee 01904 601933
SITE NAME:	Pockley Gates round barrow 600m west of Bea	ıdlam Grange, Beadlam	1
DESIGNATION:	Scheduled Monument	LIST ENTRY NUMBER:	1019341
CONDITION:	Extensive significant problems	TREND:	Declining
PRINCIPAL VULNERABILITY:	Arable ploughing	NEW ENTRY ?:	No
OWNER TYPE:	Private	CONTACT:	Jenny Lee 01904 601933
ITE NAME:	A bowl barrow on Birdsall Wold, 300m north e	east of Vessey Pasture	Farm, Birdsall
DESIGNATION:	Scheduled Monument	LIST ENTRY NUMBER:	1007570
CONDITION:	Extensive significant problems	TREND:	Declining
PRINCIPAL VULNERABILITY:	Arable ploughing	NEW ENTRY ?:	No
OWNER TYPE:	Private	CONTACT:	Jenny Lee 01904 601933
SITE NAME:	A bowl barrow on Birdsall Wold, 750m east of	Aldro Farm, Birdsall	
DESIGNATION:	Scheduled Monument	LIST ENTRY NUMBER:	1007468
CONDITION:	Extensive significant problems	TREND:	Declining
PRINCIPAL VULNERABILITY:	Arable ploughing	NEW ENTRY ?:	No
OWNER TYPE:	Private	CONTACT:	Jenny Lee 01904 601933
ITE NAME:	A bowl barrow on Birdsall Wold, between Bird	Isall Dale and Vessey P	Pasture Dale, Birdsall
DESIGNATION:	Scheduled Monument	LIST ENTRY NUMBER:	1007442
CONDITION:	Extensive significant problems	TREND:	Declining
PRINCIPAL VULNERABILITY:	Arable ploughing	NEW ENTRY?:	No
OWNER TYPE:	Private	CONTACT:	Jenny Lee 01904 601933
SITE NAME:	Hedon Howe tumulus, Burythorpe		
DESIGNATION:	Scheduled Monument	LIST ENTRY NUMBER:	1005487
CONDITION:	Generally unsatisfactory with major localised problems	TREND:	Declining
PRINCIPAL VULNERABILITY:	Arable ploughing	NEW ENTRY ?:	No
OWNER TYPE:	Private	CONTACT:	Jenny Lee 01904 601933
SITE NAME:	Bossall Hall: a quadrangular castle, Buttercramb	e with Bossall	
DESIGNATION:	Scheduled Monument, LB grade II	LIST ENTRY NUMBER:	1008016
CONDITION:	Generally satisfactory but with minor localised problems	TREND:	Declining
PRINCIPAL VULNERABILITY:	Drainage/dewatering	NEW ENTRY?:	No
OWNER TYPE:	Private	CONTACT:	Jane Jackson 01904 601880
SITE NAME:	Cawthorne medieval settlement remains 150m	north east of West Ca	awthorne, Cropton
DESIGNATION:	Scheduled Monument	LIST ENTRY NUMBER:	1018951
CONDITION:	Generally satisfactory but with minor localised problems	TREND:	Stable
PRINCIPAL VULNERABILITY:	' Stock erosion - localised/limited	NEW ENTRY?:	No
OWNER TYPE:	Private	CONTACT:	Jane Jackson 01904 601880
RIORITY CATEGORIES Immediate risk of further rapideterioration or loss of fabric: solution agreed. Immediate risk of further rapideterioration or loss of fabric; solution agreed but not yet	; no not yet implemented. (where applicable) end E Under repair or in fair to good d repair, but no user identified; or redundant buildings wi	I use or Last year's pri tionally shown in brac th new use New Entry is	ABBREVIATIONS CA Conservation Area LB Listed Building kets (otherwise, LPA Local Planning Authority noted). NP National Park RPG Registered Park and Gard SM Scheduled Monument

solution agreed but not yet implemented. C Slow decay; no solution agreed.

obvious new user (applicable only to buildings capable of beneficial use).

- SM Scheduled Monument UA Unitary Authority WHS World Heritage Site

SITE NAME:	Round barrow 350m north west of Hen Flatts, Cr	opton	
DESIGNATION:	Scheduled Monument	LIST ENTRY NUMBER:	1018408
CONDITION:	Extensive significant problems	TREND:	Declining
PRINCIPAL VULNERABILITY:	Arable ploughing	NEW ENTRY ?:	No
OWNER TYPE:	Private	CONTACT:	Jenny Lee 01904 601933
ITE NAME:	Round barrow 550m north of High Nova Farm, C	ropton	
DESIGNATION:	Scheduled Monument	LIST ENTRY NUMBER:	1015440
CONDITION:	Extensive significant problems	TREND:	Declining
PRINCIPAL VULNERABILITY:	Arable ploughing	NEW ENTRY?:	No
OWNER TYPE:	Private	CONTACT:	Jenny Lee 01904 601933
SITE NAME:	Long barrow 630m north west of Scamridge Farm	, Ebberston and Ye	dingham / Allerston
DESIGNATION:	Scheduled Monument	LIST ENTRY NUMBER:	1020832
CONDITION:	Generally satisfactory but with significant localised problems	TREND:	Declining
PRINCIPAL VULNERABILITY:	Arable clipping	NEW ENTRY ?:	No
OWNER TYPE:	Private	CONTACT:	Nicola Brown 01904 601985
SITE NAME:	Foston medieval settlement and moated monastic	grange, Foston	
DESIGNATION:	Scheduled Monument	LIST ENTRY NUMBER:	1019388
CONDITION:	Generally satisfactory but with significant localised problems	TREND:	Declining
PRINCIPAL VULNERABILITY:	Stock erosion - localised/limited	NEW ENTRY?:	No
OWNER TYPE:	Private	CONTACT:	Jenny Lee 01904 601933
SITE NAME:	Boythorpe settlement site, Foxholes		
DESIGNATION:	Scheduled Monument	LIST ENTRY NUMBER:	1004059
CONDITION:	Extensive significant problems	TREND:	Declining
PRINCIPAL VULNERABILITY:	Arable ploughing	NEW ENTRY?:	No
OWNER TYPE:	Private	CONTACT:	Nicola Brown 01904 601985
SITE NAME:	Settlement site at Butterwick, Foxholes		
DESIGNATION:	Scheduled Monument	LIST ENTRY NUMBER:	1004047
CONDITION:	Extensive significant problems	TREND:	Declining
PRINCIPAL VULNERABILITY:	Arable ploughing	NEW ENTRY ?:	No
OWNER TYPE:	Private	CONTACT:	Nicola Brown 01904 601985
SITE NAME:	Round barrow 350m NNE of High Baxtonhowe, F	ryton	
DESIGNATION:	Scheduled Monument	LIST ENTRY NUMBER:	1013681
CONDITION:	Extensive significant problems	TREND:	Declining
PRINCIPAL VULNERABILITY:	Arable ploughing	NEW ENTRY?:	No
OWNER TYPE:	Private	CONTACT:	Jenny Lee 01904 601933
SITE NAME:	Round barrow 350m north east of Hollin Hill, Fryt	ton	
DESIGNATION:	Scheduled Monument	LIST ENTRY NUMBER:	1013690
CONDITION:	Generally unsatisfactory with major localised problems	TREND:	Improving
PRINCIPAL VULNERABILITY:	Forestry	NEW ENTRY?:	No
OWNER TYPE:	Private	CONTACT:	Jenny Lee 01904 601933
RIORITY CATEGORIES Immediate risk of further rapid deterioration or loss of fabric; no solution agreed. Immediate risk of further rapid deterioration or loss of fabric; solution agreed but not yet implemented. Slow decay; no solution agreed.	 D Slow decay; solution agreed but on tyet implemented. E Under repair or in fair to good repair, but no user identified; or under threat of vacancy with no obvious new user (applicable only to buildings capable of beneficial use). F Repair scheme in progress (where applicable) end use user identified; or function: redundant buildings with magnet but not yet implemented. 	e or Last year's pri ally shown in brac ew use New Entry is	ABBREVIATIONS CA Conservation Area LB Listed Building kets (otherwise, LPA Local Planning Authon noted). NP National Park RPG Registered Park and O SM Scheduled Monument UA Unitary Authority WHS World Heritage Site

SITE NAME:	Round barrow 400m north east of Hollin Hill, F	ryton	
DESIGNATION:	Scheduled Monument	LIST ENTRY NUMBER:	1013691
CONDITION:	Generally unsatisfactory with major localised problems	TREND:	Improving
PRINCIPAL VULNERABILITY:	Forestry	NEW ENTRY?:	No
OWNER TYPE:	Private	CONTACT:	Jenny Lee 01904 601933
SITE NAME:	Round barrow 800m north east of High Baxton	nowe, Fryton	
DESIGNATION:	Scheduled Monument	LIST ENTRY NUMBER:	1013688
CONDITION:	Generally unsatisfactory with major localised problems	TREND:	Improving
PRINCIPAL VULNERABILITY:	Forestry	NEW ENTRY?:	No
OWNER TYPE:	Private	CONTACT:	Jenny Lee 01904 601933
SITE NAME:	Round barrow 250m ENE of High Baxtonhowe,	Fryton / Hovingham	
DESIGNATION:	Scheduled Monument	LIST ENTRY NUMBER:	1013682
CONDITION:	Extensive significant problems	TREND:	Declining
PRINCIPAL VULNERABILITY:	Arable ploughing	NEW ENTRY?:	No
OWNER TYPE:	Private	CONTACT:	Jenny Lee 01904 601933
SITE NAME:	Round barrow 450m south west of Coney Hill F	arm, Gilling East	
DESIGNATION:	Scheduled Monument	LIST ENTRY NUMBER:	1014082
CONDITION:	Extensive significant problems	TREND:	Unknown
PRINCIPAL VULNERABILITY:	Arable ploughing	NEW ENTRY?:	No
OWNER TYPE:	Private	CONTACT:	Jenny Lee 01904 601933
SITE NAME:	Round barrow 500m SSW of Coney Hill Farm, 0	Gilling East	
DESIGNATION:	Scheduled Monument	LIST ENTRY NUMBER:	1014083
CONDITION:	Extensive significant problems	TREND:	Unknown
PRINCIPAL VULNERABILITY:	Arable ploughing	NEW ENTRY?:	No
OWNER TYPE:	Private	CONTACT:	Jenny Lee 01904 601933
SITE NAME:	Round barrow 530m NNW of Maidensworth Fa	rm, Grimstone	
DESIGNATION:	Scheduled Monument	LIST ENTRY NUMBER:	1013599
CONDITION:	Generally unsatisfactory with major localised problems	TREND:	Improving
PRINCIPAL VULNERABILITY:	Bracken	NEW ENTRY ?:	No
OWNER TYPE:	Private	CONTACT:	Jenny Lee 01904 601933
SITE NAME:	Round barrow on Grimston Moor 350m north	east of Black Gill Plant	tation, Grimstone
DESIGNATION:	Scheduled Monument	LIST ENTRY NUMBER:	1013444
CONDITION:	Extensive significant problems	TREND:	Improving
PRINCIPAL VULNERABILITY:	Bracken	NEW ENTRY?:	No
OWNER TYPE:	Government or agency	CONTACT:	Jenny Lee 01904 601933

PRIORITY CATEGORIES

Immediate risk of further rapid deterioration or loss of fabric; no А

- B Immediate risk of further rapid deterioration or loss of fabric; solution agreed.
 C Slow decay; no solution agreed.

 D Slow decay; solution agreed but F not yet implemented.
 E Under repair or in fair to good repair, but no user lidentified; or under threat of vacancy with no obvious new user (applicable only to buildings capable of beneficial use) use).

Repair scheme in progress and (where applicable) end use or user identified; or functionally redundant buildings with new use agreed but not yet implemented.

NOTE Last year's priority category is shown in brackets (otherwise, New Entry is noted).

- CA Conservation Area LB Listed Building LPA Local Planning Authon NP National Park RPG Registered Park and 0 SM Scheduled Monumen UA Unitary Authority WHS World Heritage Site
 - Conservation Area Listed Building Local Planning Authority National Park Registered Park and Garden Scheduled Monument

HERITAGE AT RISK 2018 / TOP				
SITE NAME:	Round barrow 400m SSW of Low Gaterley Cottag	ges, Henderskelfe		
DESIGNATION:	Scheduled Monument, RPG grade I	LIST ENTRY NUMBER:	1013694	
CONDITION:	Generally unsatisfactory with major localised problems	TREND:	Improving	
PRINCIPAL VULNERABILITY:	Forestry	NEW ENTRY?:	No	
OWNER TYPE:	Private	CONTACT:	Jenny Lee 01904 601933	
SITE NAME:	East Heslerton Brow barrow group: a bowl barrow	v 1,300m east of M	anor Wold Farm, Heslerton	
DESIGNATION:	Scheduled Monument	LIST ENTRY NUMBER:	1011579	
CONDITION:	Extensive significant problems	TREND:	Declining	
PRINCIPAL VULNERABILITY:	Arable ploughing	NEW ENTRY?:	No	
OWNER TYPE:	Private	CONTACT:	Jane Jackson 01904 601880	
SITE NAME:	New Bield round barrow and ringwork, Heslerton			
DESIGNATION:	Scheduled Monument	LIST ENTRY NUMBER:	1004105	
CONDITION:	Extensive significant problems	TREND:	Declining	
PRINCIPAL VULNERABILITY:	Arable ploughing	NEW ENTRY?:	No	
OWNER TYPE:	Private	CONTACT:	Nicola Brown 01904 601985	
SITE NAME:	Round barrow 170m north of Wool Knoll, Hoving	ham		
DESIGNATION:	Scheduled Monument	LIST ENTRY NUMBER:	1013548	
CONDITION:	Generally unsatisfactory with major localised problems	TREND:	Declining	
PRINCIPAL VULNERABILITY:	Scrub/tree growth	NEW ENTRY?:	No	
OWNER TYPE:	Private	CONTACT:	Jenny Lee 01904 601933	
SITE NAME:	Round barrow 350m south west of Moor House F	arm, Hovingham		
DESIGNATION:	Scheduled Monument	LIST ENTRY NUMBER:	1013545	
CONDITION:	Extensive significant problems	TREND:	Declining	
PRINCIPAL VULNERABILITY:	Arable ploughing	NEW ENTRY?:	No	
OWNER TYPE:	Private	CONTACT:	Jenny Lee 01904 601933	
SITE NAME:	Round barrow 400m ESE of Theaker Waster's Spr	ing, Hovingham		
DESIGNATION:	Scheduled Monument	LIST ENTRY NUMBER:	1013553	
CONDITION:	Generally unsatisfactory with major localised problems	TREND:	Improving	
PRINCIPAL VULNERABILITY:	Bracken	NEW ENTRY?:	No	
OWNER TYPE:	Private	CONTACT:	Jenny Lee 01904 601933	
SITE NAME:	Round barrow 545m NNW of Wool Knoll, Hovingham			
DESIGNATION:	Scheduled Monument	LIST ENTRY NUMBER:	1013549	
CONDITION:	Generally satisfactory but with significant localised problems	TREND:	Improving	
PRINCIPAL VULNERABILITY:	Forestry	NEW ENTRY?:	No	
OWNER TYPE:	Private	CONTACT:	Jenny Lee 01904 601933	

PRIORITY CATEGORIES

Immediate risk of further rapid deterioration or loss of fabric; no А

- B Immediate risk of further rapid deterioration or loss of fabric; solution agreed.
 C Slow decay; no solution agreed.

 D Slow decay; solution agreed but F not yet implemented.
 E Under repair or in fair to good repair, but no user lidentified; or under threat of vacancy with no obvious new user (applicable only to buildings capable of beneficial use) use).

Repair scheme in progress and (where applicable) end use or user identified; or functionally redundant buildings with new use agreed but not yet implemented.

NOTE Last year's priority category is shown in brackets (otherwise, New Entry is noted).

- CA Conservation Area LB Listed Building LPA Local Planning Authon NP National Park RPG Registered Park and 0 SM Scheduled Monumen UA Unitary Authority WHS World Heritage Site Conservation Area Listed Building Local Planning Authority National Park Registered Park and Garden Scheduled Monument

SITE NAME:	Round barrow 550m NNW of Wool Knoll, Hovin	gham	
DESIGNATION:	Scheduled Monument	LIST ENTRY NUMBER:	1013550
CONDITION:	Generally unsatisfactory with major localised problems	TREND:	Improving
PRINCIPAL VULNERABILITY:	Scrub/tree growth	NEW ENTRY?:	No
OWNER TYPE:	Private	CONTACT:	Jenny Lee 01904 601933
SITE NAME:	Round barrow 700m north of Moor House Farm,	Hovingham	
DESIGNATION:	Scheduled Monument	LIST ENTRY NUMBER:	1013546
CONDITION:	Generally satisfactory but with significant localised problems	TREND:	Improving
PRINCIPAL VULNERABILITY:	Scrub/tree growth	NEW ENTRY?:	No
OWNER TYPE:	Private	CONTACT:	Jenny Lee 01904 601933
SITE NAME:	Moated site known as Vivers Hill Castle, 300m nor	th east of the paris	h church, Kirkbymoorside
DESIGNATION:	Scheduled Monument	LIST ENTRY NUMBER:	1015811
CONDITION:	Generally satisfactory but with significant localised problems	TREND:	Declining
PRINCIPAL VULNERABILITY:	Scrub/tree growth	NEW ENTRY?:	No
OWNER TYPE:	Private	CONTACT:	Jenny Lee 01904 601933
SITE NAME:	Starfits round barrow, 450m north east of Starfits	House, Kirkbymoo	rside
DESIGNATION:	Scheduled Monument	LIST ENTRY NUMBER:	1015810
CONDITION:	Extensive significant problems	TREND:	Declining
PRINCIPAL VULNERABILITY:	Arable ploughing	NEW ENTRY?:	No
OWNER TYPE:	Private	CONTACT:	Nicola Brown 01904 601985
SITE NAME:	Three bowl barrows 200m west of Belle Vue Farm	, Luttons	
DESIGNATION:	Scheduled Monument	LIST ENTRY NUMBER:	1011514
CONDITION:	Extensive significant problems	TREND:	Declining
PRINCIPAL VULNERABILITY:	Arable ploughing	NEW ENTRY?:	No
OWNER TYPE:	Private	CONTACT:	Jenny Lee 01904 601933
SITE NAME:	Middleton Heights round barrow, Middleton		
DESIGNATION:	Scheduled Monument	LIST ENTRY NUMBER:	1003258
CONDITION:	Extensive significant problems	TREND:	Declining
PRINCIPAL VULNERABILITY:	Arable ploughing	NEW ENTRY?:	No
OWNER TYPE:	Private	CONTACT:	Nicola Brown 01904 601985
SITE NAME:	Black Howe round barrow, Newton		
DESIGNATION:	Scheduled Monument	LIST ENTRY NUMBER:	1019777
CONDITION:	Generally satisfactory but with significant localised problems	TREND:	Declining
PRINCIPAL VULNERABILITY:	Plant growth	NEW ENTRY?:	No
OWNER TYPE:	Private	CONTACT:	Jenny Lee 01904 601933

PRIORITY CATEGORIES

Immediate risk of further rapid deterioration or loss of fabric; no А

- B Immediate risk of further rapid deterioration or loss of fabric; solution agreed.
 C Slow decay; no solution agreed.

 D Slow decay; solution agreed but F not yet implemented.
 E Under repair or in fair to good repair, but no user lidentified; or under threat of vacancy with no obvious new user (applicable only to buildings capable of beneficial use) use).

Repair scheme in progress and (where applicable) end use or user identified; or functionally redundant buildings with new use agreed but not yet implemented.

NOTE Last year's priority category is shown in brackets (otherwise, New Entry is noted).

- CA Conservation Area LB Listed Building LPA Local Planning Authon NP National Park RPG Registered Park and 0 SM Scheduled Monumen UA Unitary Authority WHS World Heritage Site Conservation Area Listed Building Local Planning Authority National Park Registered Park and Garden Scheduled Monument

SITE NAME:	Beacon Hill ringwork siege castle and Royal Obser	ver Corps post, Pic	kering
DESIGNATION:	Scheduled Monument, CA	LIST ENTRY NUMBER:	1019091
CONDITION:	Generally unsatisfactory with major localised problems	TREND:	Declining
PRINCIPAL VULNERABILITY:	Vandalism	NEW ENTRY?:	No
OWNER TYPE:	Private, multiple owners	CONTACT:	Jenny Lee 01904 601933
ITE NAME:	Round barrow 400m north east of Haugh Rigg, Pic	kering	
DESIGNATION:	Scheduled Monument	LIST ENTRY NUMBER:	1019778
CONDITION:	Extensive significant problems	TREND:	Declining
RINCIPAL VULNERABILITY:	Arable ploughing	NEW ENTRY ?:	No
OWNER TYPE:	Private	CONTACT:	Jenny Lee 01904 601933
SITE NAME:	Round barrow 570m south of Saintoft Grange, Pic	kering	
DESIGNATION:	Scheduled Monument	LIST ENTRY NUMBER:	1020115
CONDITION:	Extensive significant problems	TREND:	Declining
PRINCIPAL VULNERABILITY:	Arable ploughing	NEW ENTRY?:	No
OWNER TYPE:	Private	CONTACT:	Jenny Lee 01904 601933
ITE NAME:	Round barrow 600m SSW of Saintoft Grange, Pick	ering	
DESIGNATION:	Scheduled Monument	LIST ENTRY NUMBER:	1020114
CONDITION:	Extensive significant problems	TREND:	Declining
PRINCIPAL VULNERABILITY:	Arable ploughing	NEW ENTRY?:	No
OWNER TYPE:	Private	CONTACT:	Jenny Lee 01904 601933
SITE NAME:	Iron Age barrow cemetery, East Field, Rillington		
DESIGNATION:	Scheduled Monument	LIST ENTRY NUMBER:	1004072
CONDITION:	Generally unsatisfactory with major localised problems	TREND:	Declining
PRINCIPAL VULNERABILITY:	Metal detecting - unlicensed	NEW ENTRY?:	No
OWNER TYPE:	Private	CONTACT:	Jane Jackson 01904 601880
SITE NAME:	Moated site and ridge and furrow cultivation 230m	n south east of Man	or Farm, Scackleton
DESIGNATION:	Scheduled Monument	LIST ENTRY NUMBER:	1015491
CONDITION:	Generally satisfactory but with significant localised problems	TREND:	Declining
PRINCIPAL VULNERABILITY:	Animal burrowing - extensive	NEW ENTRY ?:	No
OWNER TYPE:	Private	CONTACT:	Nicola Brown 01904 601985
SITE NAME:	Round barrow on Knapton Brow, Scampston		
DESIGNATION:	Scheduled Monument	LIST ENTRY NUMBER:	1004109
CONDITION:	Extensive significant problems	TREND:	Declining
PRINCIPAL VULNERABILITY:	Arable ploughing	NEW ENTRY?:	No
OWNER TYPE:	Private	CONTACT:	Jane Jackson 01904 601880

PRIORITY CATEGORIES

Immediate risk of further rapid deterioration or loss of fabric; no А

- B Immediate risk of further rapid deterioration or loss of fabric; solution agreed.
 C Slow decay; no solution agreed.

 D Slow decay; solution agreed but F not yet implemented.
 E Under repair or in fair to good repair, but no user identified; or under threat of vacancy with no obvious new user (applicable only to buildings capable of beneficial use) use).

Repair scheme in progress and (where applicable) end use or user identified; or functionally redundant buildings with new use agreed but not yet implemented.

NOTE Last year's priority category is shown in brackets (otherwise, New Entry is noted).

- CA Conservation Area LB Listed Building LPA Local Planning Authon NP National Park RPG Registered Park and 0 SM Scheduled Monumen UA Unitary Authority WHS World Heritage Site Conservation Area Listed Building Local Planning Authority National Park Registered Park and Garden Scheduled Monument

SITE NAME:	Part of Leppington medieval village, a moated site a Scrayingham	ind site of the form	er parish church of St Helen,
DESIGNATION:	Scheduled Monument	LIST ENTRY NUMBER:	1011515
CONDITION:	Generally satisfactory but with significant localised problems	TREND:	Unknown
PRINCIPAL VULNERABILITY:	Vehicle damage/erosion - moderate	NEW ENTRY?:	No
OWNER TYPE:	Private	CONTACT:	Nicola Brown 01904 601985
SITE NAME:	Round barrow north east of Lawson's Wold Barn,	Sherburn	
DESIGNATION:	Scheduled Monument	LIST ENTRY NUMBER:	1003140
CONDITION:	Extensive significant problems	TREND:	Declining
PRINCIPAL VULNERABILITY:	Arable ploughing	NEW ENTRY?:	No
OWNER TYPE:	Private	CONTACT:	Jenny Lee 01904 601933
ITE NAME:	Barrow near Middle Plantation, Thixendale		
DESIGNATION:	Scheduled Monument	LIST ENTRY NUMBER:	1004171
CONDITION:	Extensive significant problems	TREND:	Improving
PRINCIPAL VULNERABILITY:	Arable ploughing	NEW ENTRY ?:	No
OWNER TYPE:	Private	CONTACT:	Jenny Lee 01904 601933
ITE NAME:	Barrow west of Bradeham Farm, Thixendale		
DESIGNATION:	Scheduled Monument	LIST ENTRY NUMBER:	1004170
CONDITION:	Extensive significant problems	TREND:	Declining
PRINCIPAL VULNERABILITY:	Arable ploughing	NEW ENTRY ?:	No
OWNER TYPE:	Private	CONTACT:	Nicola Brown 01904 601985
SITE NAME:	Hanging Grimston barrow group: a bowl barrow 3	00m east of Stone	Sleights Farm, Thixendale
DESIGNATION:	Scheduled Monument	LIST ENTRY NUMBER:	1007906
CONDITION:	Extensive significant problems	TREND:	Declining
PRINCIPAL VULNERABILITY:	Arable ploughing	NEW ENTRY ?:	No
OWNER TYPE:	Private	CONTACT:	Jenny Lee 01904 601933
ITE NAME:	Hanging Grimston barrow group: a bowl barrow 6	50m south west of	Thixendale Grange, Thixendale
DESIGNATION:	Scheduled Monument	LIST ENTRY NUMBER:	1008481
CONDITION:	Extensive significant problems	TREND:	Declining
PRINCIPAL VULNERABILITY:	Arable ploughing	NEW ENTRY?:	No
OWNER TYPE:	Private	CONTACT:	Jenny Lee 01904 601933
ITE NAME:	Hanging Grimston barrow group: a long barrow 40 linear boundary, Thixendale	00m east of Wold F	arm, incorporating part of a prehisto
DESIGNATION:	Scheduled Monument	LIST ENTRY NUMBER:	1007922
CONDITION:	Extensive significant problems	TREND:	Declining
PRINCIPAL VULNERABILITY:	Arable ploughing	NEW ENTRY?:	No
OWNER TYPE:	Private	CONTACT:	Jenny Lee 01904 601933

PRIORITY CATEGORIES

Immediate risk of further rapid deterioration or loss of fabric; no А

- Immediate risk of further rapid deterioration or loss of fabric; solution agreed but not yet В
- implemented. C Slow decay; no solution agreed.

 D Slow decay; solution agreed but F not yet implemented.
 E Under repair or in fair to good repair, but no user identified; or under threat of vacancy with no obvious new user (applicable only to buildings capable of beneficial use) use).

Repair scheme in progress and (where applicable) end use or user identified; or functionally redundant buildings with new use agreed but not yet implemented.

NOTE Last year's priority category is shown in brackets (otherwise, New Entry is noted).

- CA Conservation Area LB Listed Building LPA Local Planning Authon NP National Park RPG Registered Park and 0 SM Scheduled Monumen UA Unitary Authority WHS World Heritage Site Conservation Area Listed Building Local Planning Authority National Park Registered Park and Garden Scheduled Monument

DESIGNATION: Scheduled Monument Noted of Nation Networks of National Scheduled Monument Intervention Networks National Scheduled Monument Conditions: Scheduled Monument Scheduled Monument Interventions: Scheduled Monument Conditions: Scheduled Monument Conditions Conditions: Scheduled Monum	of a cross dyke 600m SSW of Thixendale
NRINCIPAL VOLNERABILITY: Arable ploughing NEW ENTRY: OWNER TYPE: Private CONTACT: STEE NAME: Hanging Grimston barrow group: four bowl barrows on Uncleby DESGNATION: Scheduled Monument USTENTRY NU CONTACT: Generally unsatisfactory with major localised problems TRIND: REINCIPAL VOLNERABILITY: Arable ploughing NEW ENTRY: OWNER TYPE: Private CONTACT: STEE NAME: Hanging Grimston barrow group: three bowl barrows: 600m sou DESGNATION: Scheduled Monument UST ENTRY NU CONTACT: Stensive significant problems ININ: RENCENALTION: Scheduled Monument UST ENTRY NU CONTACT: Stensive significant problems ININ: STEE NAME: Round barrow north of manor house, Thixendale: DESGNATION: CONTACT: Scheduled Monument UST ENTRY NU CONTACT: Stensive significant problems TRUND: REINAME: Round barrow south east of Gill's Farm, Thixendale: DESGNATION: CONTACT: Scheduled Monument UST ENTRY NU CONTACT:	UMBER: 1008484
DWNER TYPE: Private CONTRACT: STEE NAME: Hanging Grimston barrow group: four bowl barrows on Uncleby DEBIGNATION: Scheduled Monument USTENTRY NUL CONDITION: CONTRACT: Generally unsatisfactory with major localised problems TRIND: RRINCRA: VULNERABILTY: Arable ploughing NEW ENTRY: OWNER TYPE: Private CONTRACT: STEE NAME: Hanging Grimston barrow group: three bowl barrows 600m sou DEBIGNATION: Scheduled Monument USTENTRY NUL CONDITION DEBIGNATION: Scheduled Monument USTENTRY NUL CONDITION Scheduled Monument USTENTRY NUL CONDITION RRINCRA: VULNERABILTY: Arable ploughing NEW ENTRY: CONTRACT: STEE NAME: Round barrow north of manor house, Thixendale: Scheduled Monument USTENTRY NUL CONDITION CONTRACT: Private CONTRACT: Scheduled Monument USTENTRY NUL CONDITION CONTRACT: Private CONTRACT: Scheduled Monument USTENTRY NUL CONDITION: CONTRACT: Private CONTRACT: Scheduled Monument USTENTRY NUL CONDITION: CONTRACT: Private CONTRACT:	Declining
STRE NAME: Hanging Grimston barrow group: four bowl barrows on Uncleby DEBIGNATION: Scheduled Monument uST ENTRY NU GONDITION: Generally unsatisfactory with major localised problems Problems Private CONTACT: STREND: Arable ploughing NEW ENTRY: CONTACT: STREND: Scheduled Monument UST ENTRY NU CONDITION: Scheduled Monument UST ENTRY NU CONDITION: Extensive significant problems TREND: Private Private CONTACT: SCHEDULED NEW ENTRY: CONTRR TYPE: Private CONTACT: SCHEDULED NEW ENTRY: CONTRR TYPE: Private CONTACT: SCHEDULED NEW ENTRY: CONTRR TYPE: Private Scheduled Monument UST ENTRY NU CONDITION: Extensive significant problems TREND: Scheduled Monument UST ENTRY NU CONDITION: Extensive significant problems TREND: Scheduled Monument UST ENTRY NU CONDITION: Scheduled Monument UST ENTRY NU CONDITION: Extensive significant problems TREND: PRINCIPAL VULNERABILITY: Arable ploughing NEW ENTRY: CONTRR TYPE: Private CONTACT: SCHEDULED NEW ENTRY: NU ESIGNATION: Scheduled Monument UST ENTRY NU CONDITION: Extensive significant problems TREND: PRINCIPAL VULNERABILITY: Arable ploughing NEW ENTRY: CONTRCT: SCHEDULED NEW ENTRY: CONTRCT: SCHEDULED NEW ENTRY: CONTRCT: Private CONTACT: SCHEDULED NEW ENTRY: NU CONDITION: Scheduled Monument UST ENTRY NU CONDITION: Scheduled Monument UST ENTRY NU CONTACT: SCHEDULED NEW ENTRY: CONTRCT: Private ROUND barrows south of Gill'S Farm, Thixendale DESIGNATION: Scheduled Monument UST ENTRY NU CONTACT: SCHEDULED NEW ENTRY: CONTRCT: Arable ploughing NEW ENTRY: CONTRCT: SCHEDULED NEW ENTRY: NU CONTACT: SCHEDULED NEW ENTRY: NU CONTRCT: Private ROUND South west of Riggs Farm, Thixendale DESIGNATION: Scheduled Monument UST ENTRY NU CONTRCT: STRE NAME: ROUND BARY SOUTH WEST OF LING. WEAVENTRY: CONTRCT: Private ROUND ROUND NEW ENTRY: CONTRCT: Private ROUND ROUND NEW ENTRY: CONTRCT: STRE NAME: ROUND BARY WES	No
DEDERNATION: Scheduled Monument LIST ENTRY NUL CONDITION: Generally unsatisfactory with major localised problems TREND: RENDERNATION: Arable ploughing NEW ENTRY: OWNER TYPE: Private CONTACT: STE NAME: Hanging Grimston barrow group: three bowl barrows 600m sou DERIGNATION: Scheduled Monument LIST ENTRY NUL DERIGNATION: Scheduled Monument LIST ENTRY NUL CONDITION: Extensive significant problems TREND: RRINDERLITY: Arable ploughing NEW ENTRY: OWNER TYPE: Private CONTACT: STE NAME: Round barrow north of manor house, Thixendale DERIGNATION: Scheduled Monument LIST ENTRY NUL CONTACT: Stre NAME: Round barrow south east of Gill'S Farm, Thixendale DERIGNATION: Scheduled Monument LIST ENTRY NUL CONTACT: Scheduled Monument	Jenny Lee 01904 601933
CONDITION:Generally unsatisfactory with major localised problemsTREND:RRINCIPAL VULNERABILITY:Arable ploughingNEW ENTERY:OWNER TYPE:PrivateCONTACT:SITE NAME:Hanging Grimston barrow group: three bowl barrows:600m sou possou sou pesson atom souDESIGNATION:Scheduled MonumentLIST ENTRY NULCONTACT:Extensive significant problemsTREND:RRINDIRAL VULNERABILITY:Arable ploughingNEW ENTRY:OWNER TYPE:PrivateCONTACT:SITE NAME:Round barrow north of manor house, ThixendaleDESIGNATION:CONDITION:Extensive significant problemsTREND:CONTACT:Scheduled MonumentLIST ENTRY: NULCONTACT:Scheduled MonumentLIST ENTRY:OWNER TYPE:PrivateCONTACT:SITE NAME:Round barrow south east of Gill's Farm, ThixendaleDESIGNATION:Scheduled MonumentLIST ENTRY:CONTACT:Scheduled MonumentLIST ENTRY:CONTACT:PrivateCONTACT:SITE NAME:Round barrow south east of Gill's Farm, ThixendaleDESIGNATION:Scheduled MonumentLIST ENTRY:CONDITION:Scheduled MonumentLIST ENTRY:CONTACT:Scheduled MonumentLIST ENTRY:CONTACT:Scheduled MonumentLIST ENTRY NULCONDITION:Scheduled MonumentLIST ENTRY:CONDITION:Scheduled MonumentLIST ENTRY:CONDITION:Scheduled MonumentLIST ENTRY:CONDITION: <td< td=""><td>y Stoop, Thixendale</td></td<>	y Stoop, Thixendale
Concention problems Network RRINCIPAL VOLUMERABILITY: Arable ploughing NEW ENTRY: OWNER TYPE: Private CONTACT: SITE NAME: Hanging Grimston barrow group: three bowl barrows 600m sou DESIGNATION: Scheduled Monument LIST ENTRY NUL CONTACT: Strentry Nul ReNO: PRINCIPAL VOLUMERABILITY: Arable ploughing NEW ENTRY: OWNER TYPE: Private CONTACT: SITE NAME: Round barrow north of manor house, Thixendale ESTENTRY NUL CONDITION: Scheduled Monument LIST ENTRY NUL CONDITION: Scheduled Monument LIST ENTRY NUL CONDITION: Extensive significant problems TREND: RRINCIPAL VOLUMERABILITY: Arable ploughing NEW ENTRY: OWNER TYPE: Private CONTACT: SITE NAME: Round barrow south east of Gill's Farm, Thixendale DESIGNATION: Scheduled Monument LIST ENTRY NUL CONTACT: Strentry NUL CONTACT: SITE NAME: Round barrows south of Gill's Farm, Thixendale CONT	UMBER: 1008474
OWNER TYPE: Private CONTACT: STRE NAME: Hanging Grimston barrow group: three bowl barrow 600m sou DESIGNATION: Scheduled Monument LIST ENTRY NUL CONDITION: Extensive significant problems TREND: PRINCIPAL VULNERABILITY: Arable ploughing NEW ENTRY: OWNER TYPE: Private CONTACT: STRE NAME: Round barrow north of manor house, Thixendale Extensive significant problems DESIGNATION: Scheduled Monument LIST ENTRY NUL CONTACT: Scheduled Monument LIST ENTRY NUL CONTACT: Private CONTACT: DESIGNATION: Scheduled Monument LIST ENTRY NUL CONTACT: Private CONTACT: STRE NAME: Round barrow south east of Gill's Farm, Thixendale DESIGNATION: Scheduled Monument LIST ENTRY NUL CONTACT: Private CONTACT: STRE NAME: Round barrows south of Gill's Farm, Thixendale DESIGNATION: CONDITION: Scheduled Monument LIST ENTRY NUL CONTACT: Scheduled Monument L	Declining
STE NAME: Hanging Grimston barrow group: three bowl barrow 600m sou DESIGNATION: Scheduled Monument LIST ENTRY NU CONDITION: Extensive significant problems TREND: PRINCIPAL VULNERABILITY: Arable ploughing NEW ENTRY? OWNER TYPE: Private CONTACT: SITE NAME: Round barrow north of manor house, Thixendale DESIGNATION: Scheduled Monument LIST ENTRY NU CONDITION: Extensive significant problems TREND: PRINCIPAL VULNERABILITY: Arable ploughing NEW ENTRY? OWNER TYPE: Private CONTACT: SITE NAME: Round barrow south east of Gill's Farm, Thixendale DESIGNATION: Scheduled Monument LIST ENTRY NU CONDITION: Extensive significant problems TREND: SCHeduled Monument LIST ENTRY NU CONDITION: Extensive significant problems TREND: SCHeduled Monument LIST ENTRY NU CONDITION: Scheduled Monument LIST ENTRY NU CONDITION: Extensive significant problems TREND: STE NAME: Round barrows south of Gill's Farm, Thixendale DESIGNATION: Scheduled Monument LIST ENTRY NU CONDITION: Scheduled Monument LIST ENTRY NU CONDITION: Scheduled Monument LIST ENTRY NU CONDITION: Arable ploughing NEW ENTRY: OWNER TYPE: Private CONTACT: STE NAME: Round barrows south of Gill's Farm, Thixendale DESIGNATION: Scheduled Monument LIST ENTRY NU CONDITION: REND: TREND: STE NAME: Round barrows south west of Riggs Farm, Thixendale DESIGNATION: Scheduled Monument LIST ENTRY NU CONDITION: Extensive significant problems TREND: STE NAME: Round barrow east of Weaverthorpe Ling, Weaverthorpe DESIGNATION: Scheduled Monument LIST ENTRY NU CONDITION: Scheduled MO	No
DESIGNATION: Scheduled Monument LIST ENTRY NUL CONDITION: Extensive significant problems TREND: CONTACT: Arable ploughing NEW ENTRY: DWNRE TYPE: Private CONTACT: DESIGNATION: Scheduled Monument LIST ENTRY NUL CONTACT: Private CONTACT: DESIGNATION: Scheduled Monument LIST ENTRY NUL CONTACT: Private CONTACT: STE NAME: Round barrow south east of Gill's Farm, Thixendale DESIGNATION: Scheduled Monument LIST ENTRY NUL CONDITION: Extensive significant problems TREND: REINCIPAL VULNERABILITY: Arable ploughing NEW ENTRY: DOWNER TYPE: Private CONTACT: DESIGNATION: Scheduled Monument LIST ENTRY NUL CONDITION: <td>Jane Jackson 01904 601880</td>	Jane Jackson 01904 601880
CONDITION: Extensive significant problems TREND: RINCIPAL VULNERABILITY: Arable ploughing NEW ENTRY: DWNER TYPE: Private CONTACT: SCREADION: Scheduled Monument LIST ENTRY NUL CONTACT: Scheduled Monument LIST ENTRY NUL CONTACT: Scheduled Monument LIST ENTRY NUL CONTACT: Scheduled Monument CONTACT: DWNER TYPE: Private CONTACT: DWNER TYPE: Private CONTACT: DWNER TYPE: Round barrow south east of Gill's Farm, Thixendale CONTACT: DESIGNATION: Scheduled Monument LIST ENTRY NUL CONTACT: Private CONTACT: DWNER TYPE: Round barrows south of Gill's Farm, Thixendale CONTACT: DESIGNATION: Scheduled Monument LIST ENTRY NUL DONDITION: Sch	uth west of Thixendale Grange, Thixendal
RRINCIPAL VULNERABILITY: Arable ploughing NEW ENTRY: DWN RE TYPE: Private CONTACT: STEE NAME: Round barrow north of manor house, Thixendale Ist ENTRY NUL DESIGNATION: Scheduled Monument LIST ENTRY NUL CONTACT: Extensive significant problems TREND: CONTACT: Frivate CONTACT: STEE NAME: Round barrow south east of Gill's Farm, Thixendale CONTACT: DESIGNATION: Scheduled Monument LIST ENTRY NUL CONTACT: Private CONTACT: STEE NAME: Round barrows south of Gill's Farm, Thixendale CONTACT: DESIGNATION: Scheduled Monument LIST ENTRY NUL CONTACT: Generally satisfactory but with significant localised problems TREND: STEE NAME: Round barrows south west of Riggs Farm, Thixendale TREND: DESIGNATION: Scheduled Monument LIST ENTRY NUL CONTACT: Scheduled Monument LIST ENTRY NUL CONTACT: Scheduled Monument LIST EN	UMBER: 1008483
OWNER TYPE:PrivateCONTACT:SITE NAME:Round barrow north of manor house, ThixendaleISTE NAMEDESIGNATION:Scheduled MonumentISTE NTRY NULCONDITION:Extensive significant problemsTREND:PRINCIPAL VULNERABILITY:Arable ploughingNEW ENTRY:OWNER TYPE:PrivateCONTACT:DESIGNATION:Scheduled MonumentIIST ENTRY NULCONDITION:Extensive significant problemsTREND:CONTACT:Scheduled MonumentIIST ENTRY NULCONDITION:Extensive significant problemsTREND:CONTACT:PrivateCONTACT:CONTACT:PrivateCONTACT:CONTACT:PrivateCONTACT:CONTACT:Scheduled MonumentIIST ENTRY NULCONDITION:Scheduled MonumentIIST ENTRY NULCONTACT:Scheduled MonumentIIST ENTRY NULCONDITION:Scheduled MonumentIIST ENTRY NULCONDITION:Extensive significant problemsTREND:STE NAME:Round barrow south west of Riggs Farm, ThixendalIIST ENTRY NULCONDITION:Extensive significant problemsTREND:RRINCIPAL VULNE	Declining
STEE NAME: Round barrow north of manor house, Thixendale DESIGNATION: Scheduled Monument LIST ENTRY NUL CONDITION: Extensive significant problems TREND: RINCIPAL VULNERABILITY: Arable ploughing NEW ENTRY: OWNER TYPE: Private CONTACT: STE NAME: Round barrow south east of Gill's Farm, Thixendale UST ENTRY NUL DESIGNATION: Scheduled Monument LIST ENTRY NUL CONDITION: Extensive significant problems TREND: CONTACT: Scheduled Monument LIST ENTRY NUL CONDITION: Extensive significant problems NEW ENTRY: OWNER TYPE: Private CONTACT: SITE NAME: Round barrows south of Gill's Farm, Thixendale DESIGNATION: Scheduled Monument LIST ENTRY NUL CONDITION: Scheduled Monument LIST ENTRY NUL CONDITION: Generally satisfactory but with significant localised problems TREND: STE NAME: Round barrows south west of Riggs Farm, Thixendale CONTACT: DESIGNATION: Scheduled Monument LIST ENTRY NUL CONDITION: Extensive significant problems TREND:<	No
DESIGNATION:Scheduled MonumentLIST ENTRY NULCONDITION:Extensive significant problemsTREND:PRINCIPAL VULNERABILITY:Arable ploughingNEW ENTRY:OWNER TYPE:PrivateCONTACT:SITE NAME:Round barrow south east of Gill's Farm, ThixendaleCONTACT:DESIGNATION:Scheduled MonumentLIST ENTRY NULCONDITION:Extensive significant problemsTREND:PRINCIPAL VULNERABILITY:Arable ploughingNEW ENTRY:OWNER TYPE:PrivateCONTACT:SITE NAME:Round barrows south of Gill's Farm, ThixendaleNEW ENTRY:OWNER TYPE:PrivateCONTACT:SITE NAME:Round barrows south of Gill's Farm, ThixendaleTREND:DESIGNATION:Scheduled MonumentLIST ENTRY NULCONDITION:Generally satisfactory but with significant localised problemsTREND:PRINCIPAL VULNERABILITY:Arable ploughingNEW ENTRY:OWNER TYPE:PrivateCONTACT:SITE NAME:Round barrows south west of Riggs Farm, ThixendaleEXTENTRY NULCONDITION:Extensive significant problemsTREND:PRINCIPAL VULNERABILITY:Arable ploughingNEW ENTRY:OWNER TYPE:PrivateCONTACT:SITE NAME:Round barrow south west of Riggs Farm, ThixendaleEXTENTRY NULCONDITION:Extensive significant problemsTREND:PRINCIPAL VULNERABILITY:Arable ploughingNEW ENTRY:OWNER TYPE:PrivateCONTACT:SITE NAME:Roun	Jenny Lee 01904 601933
CONDITION:Extensive significant problemsTREND:PRINCIPAL VULNERABILITY:Arable ploughingNEW ENTRY:OWNER TYPE:PrivateCONTACT:STE NAME:Round barrow south east of Gill's Farm, ThixendaleISTE ENTRY NULDESIGNATION:Scheduled MonumentISTE ENTRY NULCONDITION:Extensive significant problemsREND:PRINCIPAL VULNERABILITY:Arable ploughingNEW ENTRY:OWNER TYPE:PrivateCONTACT:STE NAME:Round barrows south of Gill's Farm, ThixendaleCONTACT:DESIGNATION:Scheduled MonumentISTE ENTRY NULCONDITION:Generally satisfactory but with significant localised problemsITREND:PRINCIPAL VULNERABILITY:Arable ploughingNEW ENTRY:CONDITION:Scheduled MonumentISTE ENTRY NULCONDITION:Scheduled MonumentISTE ENTRY NULCONDITION:PrivateCONTACT:STE NAME:Round barrows south west of Riggs Farm, ThixendaleISTE ENTRY NULCONDITION:Extensive significant problemsISTE ENTRY NULCONDITION:Extensive significant problemsNEW ENTRY:SCheduled MonumentIST ENTRY NULCONDITION:PrivateCONTACT:OWNER TYPE:PrivateCONTACT:OWNER TYPE:PrivateCONTACT:STE NAME:Round barrow east of Weaverthorpe Ling, WeaverthorDESIGNATION:Scheduled MonumentIST ENTRY NULOWNER TYPE:PrivateCONTACT:STE NAME:Schedule	
RRINCIPAL VULNERABILITY: Arable ploughing NEW ENTRY: OWNER TYPE: Private CONTACT: SITE NAME: Round barrow south east of Gill's Farm, Thixendale UST ENTRY NUL DESIGNATION: Scheduled Monument UST ENTRY NUL CONTACT: Scheduled Monument UST ENTRY NUL CONTOTION: Extensive significant problems TREND: PRINCIPAL VULNERABILITY: Arable ploughing NEW ENTRY:: OWNER TYPE: Private CONTACT: SITE NAME: Round barrows south of Gill's Farm, Thixendale CONTACT: DESIGNATION: Scheduled Monument UST ENTRY NUL CONDITION: Scheduled Monument UST ENTRY NUL CONDITION: Generally satisfactory but with significant localised problems TREND: PRINCIPAL VULNERABILITY: Arable ploughing NEW ENTRY: OWNER TYPE: Private CONTACT: CONTACT: DESIGNATION: Scheduled Monument	UMBER: 1004128
OWNER TYPE: Private CONTACT: SITE NAME: Round barrow south east of Gill's Farm, Thixendale UST ENTRY NUL DESIGNATION: Scheduled Monument UST ENTRY NUL CONDITION: Extensive significant problems TREND: PRINCIPAL VULNERABILITY: Arable ploughing NEW ENTRY:: OWNER TYPE: Private CONTACT: SITE NAME: Round barrows south of Gill's Farm, Thixendale CONTACT: DESIGNATION: Scheduled Monument UST ENTRY NUL CONDITION: Scheduled Monument UST ENTRY NUL CONDITION: Generally satisfactory but with significant localised problems TREND: PRINCIPAL VULNERABILITY: Arable ploughing NEW ENTRY:: OWNER TYPE: Private CONTACT: SITE NAME: Round barrows south west of Riggs Farm, Thixendale Extensive significant problems DESIGNATION: Scheduled Monument UST ENTRY NUL CONDITION: Extensive significant problems RenD: SITE NAME: Round barrows south west of Riggs Farm, Thixendale DESIGNATION: CONDITION: Extensive significant problems TREND: OWNER TYPE:<	Declining
SITE NAME: Round barrow south east of Gill's Farm, Thixendale DESIGNATION: Scheduled Monument LIST ENTRY NUL CONDITION: Extensive significant problems TREND: PRINCIPAL VULNERABILITY: Arable ploughing NEW ENTRY: OWNER TYPE: Private CONTACT: SITE NAME: Round barrows south of Gill's Farm, Thixendale UST ENTRY NUL DESIGNATION: Scheduled Monument UST ENTRY NUL CONDITION: Generally satisfactory but with significant localised problems TREND: PRINCIPAL VULNERABILITY: Arable ploughing NEW ENTRY: OWNER TYPE: Private CONTACT: SITE NAME: Round barrows south west of Riggs Farm, Thixendale UST ENTRY NUL OWNER TYPE: Private CONTACT: Scheduled Monument UST ENTRY NUL SITE NAME: Round barrows south west of Riggs Farm, Thixendale UST ENTRY NUL CONDITION: Extensive significant problems TREND: SITE NAME: Round barrow south west of Riggs Farm, Thixendale UST ENTRY NUL CONDITION: Extensive significant problems REND: SITE NAME: Round barrow saut of Weaverthorpe Ling, Wea	No
DESIGNATION:Scheduled MonumentLIST ENTRY NULCONDITION:Extensive significant problemsTREND:PRINCIPAL VULNERABILITY:Arable ploughingNEW ENTRY:OWNER TYPE:PrivateCONTACT:SITE NAME:Round barrows south of Gill's Farm, ThixendaleLIST ENTRY NULDESIGNATION:Scheduled MonumentLIST ENTRY NULCONDITION:Generally satisfactory but with significant localised problemsTREND:CONDITION:Arable ploughingNEW ENTRY:OWNER TYPE:PrivateCONTACT:SITE NAME:Round barrows south west of Riggs Farm, ThixendaleLIST ENTRY NULCONDITION:Scheduled MonumentLIST ENTRY NULCONDITION:PrivateCONTACT:SITE NAME:Round barrows south west of Riggs Farm, ThixendaleLIST ENTRY NULDESIGNATION:Scheduled MonumentLIST ENTRY NULCONDITION:Extensive significant problemsTREND:PRINCIPAL VULNERABILITY:Arable ploughingNEW ENTRY?:OWNER TYPE:PrivateCONTACT:SITE NAME:Round barrow east of Weaverthorpe Ling, WeaverthorpeScheduled MonumentDESIGNATION:Scheduled MonumentLIST ENTRY NULSITE NAME:Round barrow east of Weaverthorpe Ling, WeaverthorpeDESIGNATION:Scheduled MonumentLIST ENTRY NULDESIGNATION:Scheduled MonumentLIST ENTRY NULDESIGNATION:Scheduled MonumentLIST ENTRY NULDESIGNATION:Scheduled MonumentLIST ENTRY NULDESIGNA	Jenny Lee 01904 601933
CONDITION:Extensive significant problemsTREND:PRINCIPAL VULNERABILITY:Arable ploughingNEW ENTRY:OWNER TYPE:PrivateCONTACT:SITE NAME:Round barrows south of Gill's Farm, ThixendaleIST ENTRY NUDESIGNATION:Scheduled MonumentIST ENTRY NUCONDITION:Generally satisfactory but with significant localised problemsREND:OWNER TYPE:Arable ploughingNEW ENTRY:OWNER TYPE:PrivateCONTACT:SITE NAME:Round barrows south west of Riggs Farm, ThixendaleIST ENTRY NUDESIGNATION:Scheduled MonumentIST ENTRY NUSITE NAME:Round barrows south west of Riggs Farm, ThixendaleIST ENTRY NUCONDITION:Scheduled MonumentIST ENTRY NUCONDITION:Extensive significant problemsREND:SITE NAME:Round barrow east of Weaverthorpe Ling, WeaverthorpeCONTACT:SITE NAME:Scheduled MonumentIST ENTRY NUSITE NAME:Round barrow east of Weaverthorpe Ling, WeaverthorpeCONTACT:SITE NAME:Scheduled MonumentIST ENTRY NUDESIGNATION:Scheduled MonumentIST ENTRY NUSITE NAME:Round barrow east of Weaverthorpe Ling, WeaverthorpeIST ENTRY NUDESIGNATION:Scheduled MonumentIST	
PRINCIPAL VULNERABILITY: Arable ploughing NEW ENTRY: OWNER TYPE: Private CONTACT: SITE NAME: Round barrows south of Gill's Farm, Thixendale IST ENTRY NUL DESIGNATION: Scheduled Monument LIST ENTRY NUL CONDITION: Generally satisfactory but with significant localised problems TREND: PRINCIPAL VULNERABILITY: Arable ploughing NEW ENTRY: OWNER TYPE: Private CONTACT: SITE NAME: Round barrows south west of Riggs Farm, Thixendale IST ENTRY NUL SITE NAME: Round barrows south west of Riggs Farm, Thixendale IST ENTRY NUL CONDITION: Scheduled Monument LIST ENTRY NUL CONDITION: Extensive significant problems TREND: PRINCIPAL VULNERABILITY: Arable ploughing NEW ENTRY: OWNER TYPE: Private CONTACT: SITE NAME: Round barrow east of Weaverthorpe Ling, Weaverthorpe INCIPAL VULNERABILITY: Scheduled Monument LIST ENTRY NUL SITE NAME: Round barrow east of Weaverthorpe Ling, Weaverthorpe CONTACT: DESIGNATION: Scheduled Monument LIST ENTRY NUL CONDITION	UMBER: 1004537
OWNER TYPE:PrivateCONTACT:SITE NAME:Round barrows south of Gill's Farm, ThixendaleDESIGNATION:Scheduled MonumentCONDITION:Generally satisfactory but with significant localised problemsPRINCIPAL VULNERABILITY:Arable ploughingNEW ENTRY:OWNER TYPE:PrivateCONTACT:SITE NAME:Round barrows south west of Riggs Farm, ThixendaleDESIGNATION:Scheduled MonumentLIST ENTRY NULCONTACT:Scheduled MonumentDESIGNATION:Scheduled MonumentCONDITION:Extensive significant problemsRINCIPAL VULNERABILITY:Arable ploughingNEW ENTRY:OWNER TYPE:PrivateCONDITION:Extensive significant problemsRINCIPAL VULNERABILITY:Arable ploughingNEW ENTRY:OWNER TYPE:PrivateCONTACT:Scheduled MonumentSITE NAME:Round barrow east of Weaverthorpe Ling, Weave-tropeDESIGNATION:Scheduled MonumentUST ENTRY NULSITE NAME:Scheduled MonumentDESIGNATION:Scheduled MonumentDESIGNA	Declining
SITE NAME: Round barrows south of Gill's Farm, Thixendale DESIGNATION: Scheduled Monument LIST ENTRY NULL CONDITION: Generally satisfactory but with significant localised problems TREND: PRINCIPAL VULNERABILITY: Arable ploughing NEW ENTRY: OWNER TYPE: Private CONTACT: DESIGNATION: Scheduled Monument LIST ENTRY NULL CONDITION: Extensive significant problems TREND: OWNER TYPE: Private CONTACT: DESIGNATION: Scheduled Monument LIST ENTRY NULL CONDITION: Extensive significant problems TREND: PRINCIPAL VULNERABILITY: Arable ploughing NEW ENTRY: OWNER TYPE: Private CONTACT: SITE NAME: Round barrow east of Weaverthorpe Ling, Weave-thrope SITE NAME: Scheduled Monument LIST ENTRY NULL SITE NAME: Scheduled Monument LIST ENTRY NULL DESIGNATION: Scheduled Monument LIST ENTRY NULL DIST ENTRY NULL Scheduled Monument LIST ENTRY NULL DESIGNATION: Scheduled Monument LIST ENTRY NULL DESIGNATION: <td>No</td>	No
DESIGNATION:Scheduled MonumentLIST ENTRY NUCONDITION:Generally satisfactory but with significant localised problemsTREND:PRINCIPAL VULNERABILITY:Arable ploughingNEW ENTRY:OWNER TYPE:PrivateCONTACT:SITE NAME:Round barrows south west of Riggs Farm, ThixendalUST ENTRY NUCONDITION:Extensive significant problemsTREND:PRINCIPAL VULNERABILITY:Arable ploughingNEW ENTRY:OWNER TYPE:PrivateCONTACT:SITE NAME:Round barrow east of Weaverthorpe Ling, Weavertry:OWNER TYPE:Scheduled MonumentLIST ENTRY NUCONDITION:Extensive significant problemsNEW ENTRY:OWNER TYPE:PrivateCONTACT:SITE NAME:Round barrow east of Weaverthorpe Ling, Weavertry:DESIGNATION:Scheduled MonumentLIST ENTRY NUCONDITION:Extensive significant problemsTREND:DESIGNATION:Scheduled MonumentLIST ENTRY NUCONDITION:Extensive significant problemsTREND:DESIGNATION:Scheduled MonumentLIST ENTRY NUCONDITION:Extensive significant problemsTREND:	Jenny Lee 01904 601933
CONDITION:Generally satisfactory but with significant localised problemsTREND:PRINCIPAL VULNERABILITY:Arable ploughingNEW ENTRY:OWNER TYPE:PrivateCONTACT:DESIGNATION:Scheduled MonumentLIST ENTRY NULCONDITION:Extensive significant problemsNEW ENTRY:OWNER TYPE:PrivateCONTACT:OWNER TYPE:PrivateNEW ENTRY:OWNER TYPE:PrivateNEW ENTRY:OWNER TYPE:PrivateCONTACT:OWNER TYPE:Scheduled MonumentLIST ENTRY NULSITE NAME:Round barrow east of Weaverthorpe Ling, WeavertryeCONTACT:DESIGNATION:Scheduled MonumentLIST ENTRY NULDESIGNATION:Scheduled MonumentLIST ENTRY NULDESIGNATION:Scheduled MonumentLIST ENTRY NULCONDITION:Extensive significant problemsTREND:DESIGNATION:Scheduled MonumentLIST ENTRY NULCONDITION:Extensive significant problemsTREND:	
problems problems NEW ENTRY: PRINCIPAL VULNERABILITY: Arable ploughing NEW ENTRY: OWNER TYPE: Private CONTACT: SITE NAME: Round barrows south west of Riggs Farm, Thixendale LIST ENTRY NUL DESIGNATION: Scheduled Monument LIST ENTRY NUL CONDITION: Extensive significant problems TREND: PRINCIPAL VULNERABILITY: Arable ploughing NEW ENTRY:: OWNER TYPE: Private CONTACT: SITE NAME: Round barrow east of Weaverthorpe Ling, Weavertry: CONTACT: SITE NAME: Scheduled Monument LIST ENTRY NUL OWNER TYPE: Private CONTACT: SITE NAME: Round barrow east of Weaverthorpe Ling, Weavertry: CONTACT: DESIGNATION: Scheduled Monument LIST ENTRY NUL DESIGNATION: Scheduled Monument LIST ENTRY NUL CONDITION: Extensive significant problems TREND:	UMBER: 1004149
OWNER TYPE:PrivateCONTACT:SITE NAME:Round barrows south west of Riggs Farm, ThixendalIST ENTRY NULDESIGNATION:Scheduled MonumentIST ENTRY NULCONDITION:Extensive significant problemsTREND:PRINCIPAL VULNERABILITY:Arable ploughingNEW ENTRY:OWNER TYPE:PrivateCONTACT:SITE NAME:Round barrow east of Weaverthorpe Ling, WeaverthorpeIST ENTRY NULDESIGNATION:Scheduled MonumentIST ENTRY NULCONDITION:Extensive significant problemsTREND:	Declining
SITE NAME: Round barrows south west of Riggs Farm, Thixendal DESIGNATION: Scheduled Monument LIST ENTRY NUL CONDITION: Extensive significant problems TREND: PRINCIPAL VULNERABILITY: Arable ploughing NEW ENTRY: OWNER TYPE: Private CONTACT: SITE NAME: Round barrow east of Weaverthorpe Ling, Weaverthorpe LIST ENTRY NUL DESIGNATION: Scheduled Monument LIST ENTRY NUL CONDITION: Extensive significant problems TREND:	No
DESIGNATION: Scheduled Monument LIST ENTRY NUL CONDITION: Extensive significant problems TREND: PRINCIPAL VULNERABILITY: Arable ploughing NEW ENTRY: OWNER TYPE: Private CONTACT: SITE NAME: Round barrow east of Weaverthorpe Ling, Weaverthorpe DESIGNATION: Scheduled Monument LIST ENTRY NUL CONDITION: Extensive significant problems TREND:	Jenny Lee 01904 601933
CONDITION: Extensive significant problems TREND: PRINCIPAL VULNERABILITY: Arable ploughing NEW ENTRY?: DWWER TYPE: Private CONTACT: SITE NAME: Round barrow east of Weaverthorpe Ling, Weaverthorpe Ling Entry NUL DESIGNATION: Scheduled Monument LIST ENTRY NUL CONDITION: Extensive significant problems TREND:	
PRINCIPAL VULNERABILITY: Arable ploughing NEW ENTRY: OWNER TYPE: Private CONTACT: SITE NAME: Round barrow east of Weaverthorpe Ling, Weaverthorpe DESIGNATION: Scheduled Monument LIST ENTRY NUL CONDITION: Extensive significant problems TREND:	UMBER: 1004554
OWNER TYPE: Private CONTACT: SITE NAME: Round barrow east of Weaverthorpe Ling, Weaverthorpe DESIGNATION: Scheduled Monument LIST ENTRY NUL ISTEND: CONDITION: Extensive significant problems	Declining
SITE NAME: Round barrow east of Weaverthorpe Ling, Weaverthorpe DESIGNATION: Scheduled Monument LIST ENTRY NUL CONDITION: Extensive significant problems TREND:	No
DESIGNATION: Scheduled Monument LIST ENTRY NUL CONDITION: Extensive significant problems TREND:	Jenny Lee 01904 601933
CONDITION: Extensive significant problems TREND:	
	UMBER: 1004098
	Declining
PRINCIPAL VULNERABILITY: Arable ploughing NEW ENTRY?:	-
OWNER TYPE: Private CONTACT:	Nicola Brown 01904 601985

A Immediate risk of further rapid deterioration or loss of fabric; no

B Immediate risk of further rapid deterioration or loss of fabric; solution agreed.
 C Slow decay; no solution agreed.

 D Slow decay; solution agreed but F not yet implemented.
 E Under repair or in fair to good repair, but no user lidentified; or under threat of vacancy with no obvious new user (applicable only to buildings capable of beneficial use) use).

Repair scheme in progress and (where applicable) end use or user identified; or functionally redundant buildings with new use agreed but not yet implemented.

NOTE Last year's priority category is shown in brackets (otherwise, New Entry is noted).

- CA Conservation Area LB Listed Building LPA Local Planning Authon NP National Park RPG Registered Park and 0 SM Scheduled Monumen UA Unitary Authority WHS World Heritage Site Conservation Area Listed Building Local Planning Authority National Park Registered Park and Garden Scheduled Monument

SITE NAME:	Round barrow north west of Mount Spaniel, Weav	rerthorpe	
DESIGNATION:	Scheduled Monument	LIST ENTRY NUMBER:	1003141
CONDITION:	Extensive significant problems	TREND:	Declining
PRINCIPAL VULNERABILITY:	Arable ploughing	NEW ENTRY?:	No
OWNER TYPE:	Private	CONTACT:	Nicola Brown 01904 601985
SITE NAME:	Section of linear earthwork in Pasture Plantation, V	Veaverthorpe	
DESIGNATION:	Scheduled Monument	LIST ENTRY NUMBER:	1007864
CONDITION:	Generally unsatisfactory with major localised problems	TREND:	Declining
PRINCIPAL VULNERABILITY:	Dumping	NEW ENTRY?:	No
OWNER TYPE:	Private	CONTACT:	Jenny Lee 01904 601933
SITE NAME:	Round barrows on Wharram Percy Wold, Wharra	ım	
DESIGNATION:	Scheduled Monument	LIST ENTRY NUMBER:	1004127
CONDITION:	Generally satisfactory but with significant localised problems	TREND:	Unknown
PRINCIPAL VULNERABILITY:	Arable ploughing	NEW ENTRY?:	No
OWNER TYPE:	Private	CONTACT:	Jenny Lee 01904 601933
SITE NAME:	Bowl barrow 800m west of High Fordon Farm, Wi	llerby	
DESIGNATION:	Scheduled Monument	LIST ENTRY NUMBER:	1007744
CONDITION:	Extensive significant problems	TREND:	Declining
PRINCIPAL VULNERABILITY:	Arable ploughing	NEW ENTRY?:	No
OWNER TYPE:	Private	CONTACT:	Jane Jackson 01904 601880
SITE NAME:	Bowl barrow 1100m west of High Fordon Farm, V	/illerby	
DESIGNATION:	Scheduled Monument	LIST ENTRY NUMBER:	1007745
CONDITION:	Extensive significant problems	TREND:	Declining
PRINCIPAL VULNERABILITY:	Arable ploughing	NEW ENTRY?:	No
OWNER TYPE:	Private	CONTACT:	Jane Jackson 01904 601880
SITE NAME:	Prior Moor round barrow, Willerby		
DESIGNATION:	Scheduled Monument	LIST ENTRY NUMBER:	1004106
CONDITION:	Extensive significant problems	TREND:	Declining
PRINCIPAL VULNERABILITY:	Arable ploughing	NEW ENTRY?:	No
OWNER TYPE:	Private	CONTACT:	Nicola Brown 01904 601985
SITE NAME:	Round barrow south east of Willerby Wold House	e, Willerby	
DESIGNATION:	Scheduled Monument	LIST ENTRY NUMBER:	1004112
CONDITION:	Extensive significant problems	TREND:	Declining
PRINCIPAL VULNERABILITY:	Arable ploughing	NEW ENTRY?:	No
OWNER TYPE:	Private	CONTACT:	Jane Jackson 01904 601880
SITE NAME:	Round barrow west of Willerby Wold House, Wil	lerby	
DESIGNATION:	Scheduled Monument	LIST ENTRY NUMBER:	1004107
CONDITION:	Extensive significant problems	TREND:	Declining
PRINCIPAL VULNERABILITY:	Arable ploughing	NEW ENTRY?:	No
OWNER TYPE:	Private	CONTACT:	Jane Jackson 01904 601880

PRIORITY CATEGORIES

Immediate risk of further rapid deterioration or loss of fabric; no А

B Immediate risk of further rapid deterioration or loss of fabric; solution agreed.
 C Slow decay; no solution agreed.

 D Slow decay; solution agreed but F not yet implemented.
 E Under repair or in fair to good repair, but no user lidentified; or under threat of vacancy with no obvious new user (applicable only to buildings capable of beneficial use) use).

Repair scheme in progress and (where applicable) end use or user identified; or functionally redundant buildings with new use agreed but not yet implemented.

NOTE Last year's priority category is shown in brackets (otherwise, New Entry is noted).

- CA Conservation Area LB Listed Building LPA Local Planning Authon NP National Park RPG Registered Park and 0 SM Scheduled Monumen UA Unitary Authority WHS World Heritage Site Conservation Area Listed Building Local Planning Authority National Park Registered Park and Garden Scheduled Monument

HERITAGE AT RISK 2018 / YORKSHIRE / RYEDALE / SCARBOROUGH

SITE NAME:	Wilton Hall moa	ted site 250m south of Manor Fa	rm, Wilton	
DESIGNATION:	Scheduled Monur	ment	LIST ENTRY NUMBER:	1021269
CONDITION:	Generally satisfac problems	tory but with minor localised	TREND:	Stable
PRINCIPAL VULNERABILITY:	Drainage/dewate	ering	NEW ENTRY?:	No
OWNER TYPE:	Private		CONTACT:	Nicola Brown 01904 601985
SITE NAME:	Round barrow I	/4 mile (400m) south east of New	rton South Wold Fa	rm, Wintringham
DESIGNATION:	Scheduled Monur	ment	LIST ENTRY NUMBER:	1003136
CONDITION:	Extensive significa	ant problems	TREND:	Declining
PRINCIPAL VULNERABILITY:	Arable ploughing		NEW ENTRY?:	No
OWNER TYPE:	Private		CONTACT:	Nicola Brown 01904 601985
SITE NAME:	Round barrow 3	30yds (300m) NNW of Ladyhills,	Wintringham	
DESIGNATION:	Scheduled Monur	ment	LIST ENTRY NUMBER:	1003135
CONDITION:	Extensive significa	ant problems	TREND:	Declining
PRINCIPAL VULNERABILITY:	Arable ploughing		NEW ENTRY?:	No
OWNER TYPE:	Private		CONTACT:	Nicola Brown 01904 601985
SITE NAME:	Round barrow n	orth east of Wintringham South V	Nold Farm, Wintrin	gham
DESIGNATION:	Scheduled Monur	ment	LIST ENTRY NUMBER:	1004163
CONDITION:	Extensive significa	ant problems	TREND:	Declining
PRINCIPAL VULNERABILITY:	Arable ploughing		NEW ENTRY?:	No
OWNER TYPE:	Private		CONTACT:	Jane Jackson 01904 601880
the com	SITE NAME:	Ebberston Hall, Ebberston and Yedingham	Ebberston Hall a	ater features c1718 integral to the design of nd views of the wider landscape from it.
Strates 3	DESIGNATION:	Registered Park and Garden grade II*, 5 LBs, 2 SMs	consolidation an	water features (listed grade Iİ*) in need of d repair.
	CONDITION:	Generally satisfactory but with significant localised problems		
	VULNERABILITY:	Medium		
	TREND:	Declining		
D Historic England	NEW ENTRY?:	No		
	OWNER TYPE:	Private		
	LIST ENTRY NUMBER:	1001062	Contact: Chris N	1ayes 0191 269 1226

SCARBOROUGH

*	

SITE NAME:	Church of St Martin, Main Street, Seamer	Substantial C12 church with later medieval alterations. Nave roof re-covered and nave south wall repaired with a
DESIGNATION:	Listed Place of Worship grade I, CA	Heritage Lottery Fund and Historic England Repair Grant for Places of Worship, accepted in December 2009. Further stonework repairs are required, particularly to the
CONDITION:	Poor	chancel.
PRIORITY CATEGORY:	C (C)	
OWNER TYPE:	Religious organisation	
LIST ENTRY NUMBER:	1316472	Contact: Giles Proctor 01904 601981
	DESIGNATION: CONDITION: PRIORITY CATEGORY: OWNER TYPE:	Street, Seamer DESIGNATION: Listed Place of Worship grade I, CA CONDITION: Poor PRIORITY CATEGORY: C (C) OWNER TYPE: Religious organisation

© Historic England

PRIORITY CATEGORIES

- A Immediate risk of further rapid deterioration or loss of fabric; no
- Immediate risk of further rapid deterioration or loss of fabric; solution agreed but not yet В implemented.
- C Slow decay; no solution agreed.

 D Slow decay; solution agreed but F not yet implemented.
 E Under repair or in fair to good repair, but no user identified; or under threat of vacancy with no obvious new user (applicable only to buildings capable of beneficial use) use).

Repair scheme in progress and (where applicable) end use or user identified; or functionally redundant buildings with new use agreed but not yet implemented.

NOTE Last year's priority category is shown in brackets (otherwise, New Entry is noted).

- CA Conservation Area LB Listed Building LPA Local Planning Authon NP National Park RPG Registered Park and 0 SM Scheduled Monumen UA Unitary Authority WHS World Heritage Site Conservation Area Listed Building Local Planning Authority National Park Registered Park and Garden Scheduled Monument

HERITAGE AT RISK 2018 / YORKSHIRE / SCARBOROUGH

	SITE NAME:	Church of St Stephen, High Street, Snainton	The church was rebuilt in 1835 by John Barry of Scarborough and is a simple rectangular building of
24 Harris	DESIGNATION:	Listed Place of Worship grade II, CA	Tudorish appearance. The roof is in poor condition and water penetration has caused timber decay in the vestry. A Heritage Lottery Fund Grant for Places of Worship is
	CONDITION:	Poor	supporting repair works, which started in 2018.
	PRIORITY CATEGORY:	F (D)	
	OWNER TYPE:	Religious organisation	
	LIST ENTRY NUMBER:	1148835	Contact: Giles Proctor 01904 601981
© Historic England			

	SITE NAME:	Glaisdale Head Methodist Church and walls, Glaisdale, Scarborough	Small Georgian Methodist chapel in a moorland setting. Gothic sash windows and original benches. The roof covering is deteriorating and the interior is damp - the
	DESIGNATION:	Listed Place of Worship grade II	chapel is built into the hillside.
	CONDITION:	Poor	
	PRIORITY CATEGORY:	C (C)	
No. of Concession	OWNER TYPE:	Religious organisation	
	LIST ENTRY NUMBER:	1148582	Contact: Giles Proctor 01904 601981

© Historic England

SITE NAME: DESIGNATION: CONDITION: PRINCIPAL VULNERABILITY: OWNER TYPE: SITE NAME: DESIGNATION: CONDITION:	Round barrow 460m south of Oliver's Mount Farm Scheduled Monument Extensive significant problems Arable ploughing Private Three barrows at Seamer Beacon and the ruins of B Scheduled Monument	LIST ENTRY NUMBER: TREND: NEW ENTRY?: CONTACT:	1021233 Declining No Jane Jackson 01904 601880
CONDITION: PRINCIPAL VULNERABILITY: OWNER TYPE: SITE NAME: DESIGNATION:	Extensive significant problems Arable ploughing Private Three barrows at Seamer Beacon and the ruins of B	TREND: NEW ENTRY?: CONTACT:	Declining No
PRINCIPAL VULNERABILITY: OWNER TYPE: SITE NAME: DESIGNATION:	Arable ploughing Private Three barrows at Seamer Beacon and the ruins of B	NEW ENTRY?: CONTACT:	No
OWNER TYPE: SITE NAME: DESIGNATION:	Private Three barrows at Seamer Beacon and the ruins of B	CONTACT:	
SITE NAME: DESIGNATION:	Three barrows at Seamer Beacon and the ruins of B		Jane Jackson 01904 601880
DESIGNATION:		Baron Albert's Tow	
	Scheduled Monument		ver
CONDITION:	Scheduled Fiohament	LIST ENTRY NUMBER:	1008486
	Generally satisfactory but with significant localised problems	TREND:	Declining
PRINCIPAL VULNERABILITY:	Plant growth	NEW ENTRY?:	No
OWNER TYPE:	Local authority	CONTACT:	Jenny Lee 01904 601933
SITE NAME:	Bowl barrow 920m north of Betton Farm, East Ayto	on	
DESIGNATION:	Scheduled Monument	LIST ENTRY NUMBER:	1008129
CONDITION:	Extensive significant problems	TREND:	Declining
PRINCIPAL VULNERABILITY:	Arable ploughing	NEW ENTRY?:	No
OWNER TYPE:	Private	CONTACT:	Jenny Lee 01904 601933
SITE NAME:	Roman signal station, Carr Naze, Filey		
DESIGNATION:	Scheduled Monument	LIST ENTRY NUMBER:	1004187
CONDITION:	Extensive significant problems	TREND:	Declining
PRINCIPAL VULNERABILITY:	Coastal erosion	NEW ENTRY?:	No
OWNER TYPE:	Local authority	CONTACT:	Nicola Brown 01904 601985
SITE NAME:	Round barrow on Flixton Wold, Folkton		
DESIGNATION:	Scheduled Monument	LIST ENTRY NUMBER:	1004113
CONDITION:	Extensive significant problems	TREND:	Declining
PRINCIPAL VULNERABILITY:	Arable ploughing	NEW ENTRY?:	No
FRINCIPAL VOLINERABILITT:	Private	CONTACT:	

PRIORITY CATEGORIES

Immediate risk of further rapid deterioration or loss of fabric; no А

Immediate risk of further rapid deterioration or loss of fabric; solution agreed but not yet В

implemented. C Slow decay; no solution agreed.

 D Slow decay; solution agreed but F not yet implemented.
 E Under repair or in fair to good repair, but no user lidentified; or under threat of vacancy with no obvious new user (applicable only to buildings capable of beneficial use) use).

Repair scheme in progress and (where applicable) end use or user identified; or functionally redundant buildings with new use agreed but not yet implemented.

NOTE Last year's priority category is shown in brackets (otherwise, New Entry is noted).

- CA Conservation Area LB Listed Building LPA Local Planning Authon NP National Park RPG Registered Park and 0 SM Scheduled Monumen UA Unitary Authority WHS World Heritage Site Conservation Area Listed Building Local Planning Authority National Park Registered Park and Garden Scheduled Monument

HERITAGE AT RISK 2018 / YORKSHIRE / SCARBOROUGH

SITE NAME:	Round barrow	on Flotmanby Brow, Folkton		
DESIGNATION:	Scheduled Mor	•	LIST ENTRY NUMBER:	1004096
CONDITION:	Unknown	lument	TREND:	Unknown
PRINCIPAL VULNERABILITY:		Arable ploughing		No
OWNER TYPE:	Private			Jane Jackson 01904 601880
				· ·
SITE NAME:		south of Long Plantation, Folkton		
DESIGNATION:	Scheduled Mor		LIST ENTRY NUMBER:	1004539
CONDITION:	Extensive signif	•	TREND:	Declining
PRINCIPAL VULNERABILITY:	Arable ploughi	ng	NEW ENTRY?:	No
OWNER TYPE:	Private		CONTACT:	Jane Jackson 01904 601880
SITE NAME:	Round barrow	south of Grange Farm, Hunmanby		
DESIGNATION:	Scheduled Mor	nument	LIST ENTRY NUMBER:	1004093
CONDITION:	Extensive signif	Extensive significant problems		Declining
PRINCIPAL VULNERABILITY:	Arable ploughi	Arable ploughing		No
OWNER TYPE:	Private	Private		Nicola Brown 01904 601985
SITE NAME:	Bowl barrow 8	800m north west of Moor House Fa	rm, Seamer	
DESIGNATION:	Scheduled Mor	nument	LIST ENTRY NUMBER:	1008137
CONDITION:	Extensive signif	icant problems	TREND:	Declining
PRINCIPAL VULNERABILITY:	Arable ploughi		NEW ENTRY ?:	No
OWNER TYPE:	Private		CONTACT:	Jane Jackson 01904 601880
SITE NAME:	Section of linea	Section of linear earthwork on Seamer Moor Hill, S		
DESIGNATION:	Scheduled Mor	Scheduled Monument		1008135
CONDITION:	Generally satisf problems	Generally satisfactory but with significant localised		Stable
PRINCIPAL VULNERABILITY:	Bracken		NEW ENTRY ?:	No
OWNER TYPE:	Government o	r agency	CONTACT:	Jane Jackson 01904 601880
SITE NAME:	Star Carr Early	Mesolithic settlement site, 960m N	INW of Woodhous	e Farm. Seamer
DESIGNATION:	Scheduled Mor		LIST ENTRY NUMBER:	1401425
CONDITION:			TREND:	Declining
PRINCIPAL VULNERABILITY:	0	Extensive significant problems Drainage/dewatering		No
OWNER TYPE:	Private	··· 'S	NEW ENTRY?: CONTACT:	Jane Jackson 01904 601880
	SITE NAME:	Valley Gardens and South Cliff		omprising a series of seaside walks and
		Gardens	gardens with feat	tures from the mid-C19 to the 1930s utions from George Knowles, William
	DESIGNATION:	Registered Park and Garden grade II, 6 LBs, part in CA	Skipsey, Sir Josep Shuttleworth. De	oh Paxton, HW Smith and Alfred eterioration of the wider park combined
	CONDITION:	Generally satisfactory but with significant localised problems	path systems and	is resulting in the loss of sections of the park integrity. Scarborough Borough wavarded Heritage Lottery Funding to
	VULNERABILITY:	Medium		Is for a major restoration of the park.
CARL AND A DECK	TREND	D ulition		

© Historic England

significant localised problems	Council has been awarded Heritage Lottery Fun
Medium	develop proposals for a major restoration of the
Declining	
No	
Mixed, multiple owners	

Contact: Chris Mayes 0191 269 1226

PRIORITY CATEGORIES

- Immediate risk of further rapid deterioration or loss of fabric; no А
- Immediate risk of further rapid deterioration or loss of fabric; solution agreed but not yet В implemented.
- C Slow decay; no solution agreed.

TREND:

NEW ENTRY ?:

OWNER TYPE:

LIST ENTRY NUMBER:

 D Slow decay; solution agreed but F not yet implemented.
 E Under repair or in fair to good repair, but no user identified; or under threat of vacancy with no obvious new user (applicable only to buildings capable of beneficial use) use).

1001528

Repair scheme in progress and (where applicable) end use or user identified; or functionally redundant buildings with new use agreed but not yet implemented.

NOTE Last year's priority category is shown in brackets (otherwise, New Entry is noted).

- CA LB
- LB LPA NP RPG SM
- Conservation Area Listed Building Local Planning Authority National Park Registered Park and Garden Scheduled Monument
- UA Unitary Authority WHS World Heritage Site

HERITAGE AT RISK 2018 / YORKSHIRE / SCARBOROUGH / SELBY

SITE NAME:	Cayton		
DESIGNATION:	Conservation Area, 2 LBs	NEW ENTRY ?:	No
CONDITION:	Poor	TREND:	Deteriorating
VULNERABILITY:	High	CONTACT:	Stephen Gandolfi (LPA) 01723 383685
SITE NAME:	Dean Road / Manor Road Cemetery		
DESIGNATION:	Conservation Area, part in RPG grade II	NEW ENTRY?:	No
CONDITION:	Very bad	TREND:	Improving
VULNERABILITY:	Medium	CONTACT:	Stephen Gandolfi (LPA) 01723 383685
SITE NAME:	Falsgrave		
DESIGNATION:	Conservation Area, 22 LBs	NEW ENTRY?:	No
CONDITION:	Fair	TREND:	Deteriorating
VULNERABILITY:	Medium	CONTACT:	Stephen Gandolfi (LPA) 01723 383685
SITE NAME:	Flixton		
DESIGNATION:	Conservation Area, 5 LBs	NEW ENTRY ?:	No
CONDITION:	Poor	TREND:	Deteriorating
VULNERABILITY:	High	CONTACT:	Stephen Gandolfi (LPA) 01723 383685
SITE NAME:	Scarborough		
DESIGNATION:	Conservation Area, 271 LBs, 2 RPGs, 2 SMs	NEW ENTRY?:	No
CONDITION:	Poor	TREND:	Deteriorating
VULNERABILITY:	High	CONTACT:	Stephen Gandolfi (LPA) 01723 383685

SELBY



(now barn), west of house, Laith Staid Lane, Huddleston with Newthorpeeast and later alterations. The building is disused and t roof coverings are in poor repair, resulting in water in to the interior.DESIGNATION:Listed Building grade II*			
	SITE NAME:	(now barn), west of house, Laith Staid Lane, Huddleston	Former chapel with C15 origins, with C16 rebuilding to the east and later alterations. The building is disused and the roof coverings are in poor repair, resulting in water ingrest to the interior.
	DESIGNATION:	Listed Building grade II*	
CONDITION: Poor	CONDITION:	Poor	
OCCUPANCY: Vacant/not in use	OCCUPANCY:	Vacant/not in use	
PRIORITY CATEGORY: C (C)	PRIORITY CATEGORY:	C (C)	
OWNER TYPE: Private	OWNER TYPE:	Private	





	SITE NAME:	Huddleston Hall, Laith Staid Lane, Huddleston with Newthorpe	Late C16 manor house, now used as a farmhouse. The roofs are in poor condition resulting in water ingress to the interior, and there is some decaying stonework. Repairs
T	DESIGNATION:	Listed Building grade II*	are planned.
	CONDITION:	Poor	
2	OCCUPANCY:	Part occupied/part in use	
	PRIORITY CATEGORY:	C (C)	
	OWNER TYPE:	Private	
	LIST ENTRY NUMBER:	1167923	Contact: Giles Proctor 01904 601981

© Historic England

PRIORITY	CATEGORIES
----------	------------

- А
- Immediate risk of further rapid deterioration or loss of fabric; no solution agreed. Immediate risk of further rapid deterioration or loss of fabric; solution agreed but not yet implemented В implemented.
- C Slow decay; no solution agreed.

LIST ENTRY NUMBER:

1167970

 D Slow decay; solution agreed but F not yet implemented.
 E Under repair or in fair to good repair, but no user identified; or under threat of vacancy with no obvious new user (applicable only to buildings capable of beneficial use) use).

Repair scheme in progress and (where applicable) end use or user identified; or functionally redundant buildings with new use agreed but not yet implemented.

NOTE Last year's priority category is shown in brackets (otherwise, New Entry is noted).

Contact: Giles Proctor 01904 601981

- CA Conservation Area LB Listed Building LPA Local Planning Authon NP National Park RPG Registered Park and 0 SM Scheduled Monumen UA Unitary Authority WHS World Heritage Site
 - Conservation Area Listed Building Local Planning Authority National Park Registered Park and Garden Scheduled Monument

LIST ENTRY NUMBER:

1167953

land in		
MIGTIK		
12 - 12	1 1 1 1 1 1 1 1 1 1 1 1 1 1 1 1 1 1 1	and the second

SITE NAME:	Stables to Huddleston Hall, south east of house, Laith Staid Lane, Huddleston with Newthorpe	Stables of the late C16 with C19 additions and alterations. The roof coverings have some missing tiles.
DESIGNATION:	Listed Building grade II*	
CONDITION:	Fair	
OCCUPANCY:	Part occupied/part in use	
PRIORITY CATEGORY:	C (C)	
OWNER TYPE:	Private	

Contact: Giles Proctor 01904 601981

© Historic England



© Selby District Council

ALC: NOT THE OWNER OF	SITE NAME:	Abbot's Staith Buildings, Water Lane, Selby	C15 or early C16, two storey, 'H' shaped plan warehou built for Selby Abbey. Mainly of magnesian limestone as			
「日本」	DESIGNATION:	Scheduled Monument and Listed Building grade II*, CA	with some brick. The roof is modern, the building is in poor condition and the roof is deteriorating. Historic England has supported the cost of a condition survey and a			
X	CONDITION:	Poor	programme of urgent works. Discussions with the own local community group and Selby district council are or			
The second	OCCUPANCY:	ANCY: Part occupied/part in use	going regarding the longer term future of the building.			
100	PRIORITY CATEGORY:	C (C)				
2	OWNER TYPE:	Private				
	LIST ENTRY NUMBER:	1004181 and 1167663	Contact: Nicola Brown 01904 601985			





DESIGNATI CONDITIO PRIORITY C OWNER T	SITE NAME:	Church of St Edward, Church Street, Brotherton	Church of 1842 by Pritchett of York, of sandstone with cast-iron windows. Some of the stonework is suffering
	DESIGNATION:	Listed Place of Worship grade II	from extensive erosion, particularly to the tower and th south elevation and the tower roof is in poor condition
	CONDITION:	Poor	first phase of work to repair the tower, funded by the Heritage Lottery Fund Grants for Places of Worship
	PRIORITY CATEGORY:	C (D)	scheme, was completed in 2018. A further phase of work is
	OWNER TYPE:	Religious organisation	required to return the parapets to good condition.
	LIST ENTRY NUMBER:	1132452	Contact: Zoe Kemp 01904 601911

1.1	SITE NAME:	Church of All Saints, Church Hill, Sherburn in Elmet	Medieval parish church, from C12 to C16 with east end restored by Anthony Salvin in 1857. Magnesian limestone
- the	DESIGNATION:	Listed Place of Worship grade I	masonry is very badly eroded to clerestories, east and west windows and spiral stair to the belfry. Localised defects to
the second second	CONDITION:	Poor	glazing, rainwater goods and south aisle roof. Repair works to the south elevation and spiral stair were carried out in
BAREA	PRIORITY CATEGORY:	D (D)	2015 with funding from the Heritage Lottery Fund Grants
	OWNER TYPE:	Religious organisation	for Places of Worship scheme. A further phase of work is required to fully repair the church and a second Heritage
al have	LIST ENTRY NUMBER:	48444	Lottery Fund Grants for Places of Worship Repair grant was accepted in 2018.
			was accepted in 2010.

© Historic England

Contact: Zoe Kemp 01904 601911

SITE NAME: St Andrew's College and moat, 440m north east of College Farm, Acaster Selby DESIGNATION: Scheduled Monument LIST ENTRY NUMBER: 1017457 CONDITION: Generally satisfactory but with minor localised problems TREND: Stable PRINCIPAL VULNERABILITY: Animal burrowing - moderate NEW ENTRY?: No				
CONDITION: Generally satisfactory but with minor localised problems TREND: Stable	1E: St	St Andrew's College and moat, 440m north east of College Farm, Acaster Selby		
problems Stable	TION: Sc	cheduled Monument	LIST ENTRY NUMBER:	1017457
PRINCIPAL VULNERABILITY: Animal burrowing - moderate NEW ENTRY?: No			TREND:	Stable
	L VULNERABILITY: Ar	Animal burrowing - moderate	NEW ENTRY?:	No
OWNER TYPE: Private CONTACT: Nicola Brown 01904 60	TYPE: Pr	^o rivate	CONTACT:	Nicola Brown 01904 601985

PRIORITY CATEGORIES

А

- В
- implemented. C Slow decay; no solution agreed.
- Immediate risk of further rapid deterioration or loss of fabric; no solution agreed. Immediate risk of further rapid deterioration or loss of fabric; solution agreed but not yet implemented. Slow decay; solution agreed but F Under repair or in fair to good repair, but no user identified; or obvious new user (applicable only to buildings capable of beneficial use use).

Repair scheme in progress and (where applicable) end use or user identified; or functionally redundant buildings with new use agreed but not yet implemented.

NOTE Last year's priority category is shown in brackets (otherwise, New Entry is noted).

- CA LB
- LB LPA NP RPG SM
- Conservation Area Listed Building Local Planning Authority National Park Registered Park and Garden Scheduled Monument
- UA Unitary Authority WHS World Heritage Site
- 55

SITE NAME:	Mote Hill: a moated site, two fishponds and part of Appleton Roebuck	i an aujacent field s	ystem South west of Nun Appleton H
DESIGNATION:	Scheduled Monument	LIST ENTRY NUMBER:	1008229
CONDITION:	Generally satisfactory but with significant localised problems	TREND:	Unknown
PRINCIPAL VULNERABILITY:	Drainage/dewatering	NEW ENTRY ?:	No
OWNER TYPE:	Private	CONTACT:	Nicola Brown 01904 601985
SITE NAME:	Catterton Hall moated site and adjacent building p	latform, Catterton	
DESIGNATION:	Scheduled Monument	LIST ENTRY NUMBER:	1017456
CONDITION:	Generally satisfactory but with significant localised problems	TREND:	Declining
PRINCIPAL VULNERABILITY:	Drainage/dewatering	NEW ENTRY?:	No
OWNER TYPE:	Private	CONTACT:	Nicola Brown 01904 601985
SITE NAME:	Castle Hill moated site, 350m south of St Peter and	d St Paul's Church,	Drax
DESIGNATION:	Scheduled Monument	LIST ENTRY NUMBER:	1017455
CONDITION:	Generally satisfactory but with significant localised problems	TREND:	Stable
PRINCIPAL VULNERABILITY:	Drainage/dewatering	NEW ENTRY?:	No
OWNER TYPE:	Private	CONTACT:	Nicola Brown 01904 601985
SITE NAME:	Scurff Hall moated site, Newland		
DESIGNATION:	Scheduled Monument	LIST ENTRY NUMBER:	1017485
CONDITION:	Generally satisfactory but with significant localised problems	TREND:	Unknown
PRINCIPAL VULNERABILITY:	Drainage/dewatering	NEW ENTRY?:	No
OWNER TYPE:	Private	CONTACT:	Nicola Brown 01904 601985
SITE NAME:	Toulston medieval village, manor house site and ea	rly garden earthwo	orks, Newton Kyme cum Toulston
DESIGNATION:	Scheduled Monument	LIST ENTRY NUMBER:	1017922
CONDITION:	Generally satisfactory but with minor localised problems	TREND:	Stable
PRINCIPAL VULNERABILITY:	Permitted development	NEW ENTRY?:	No
OWNER TYPE:	Private	CONTACT:	Jane Jackson 01904 601880
SITE NAME:	Two Roman forts, two Roman camps, vicus, Iron A monument west of Newton Kyme, Newton Kyme	Age enclosure, Bron cum Toulston	nze Age barrows and Neolithic henge
DESIGNATION:	Scheduled Monument	LIST ENTRY NUMBER:	1017693
CONDITION:	Extensive significant problems	TREND:	Declining
PRINCIPAL VULNERABILITY:	Arable ploughing	NEW ENTRY?:	No
OWNER TYPE:	Private	CONTACT:	Nicola Brown 01904 601985
SITE NAME:	Paradise Lodge moated site and grange of the Prior	r of Bolton, Ryther	cum Ossendyke
DESIGNATION:	Scheduled Monument	LIST ENTRY NUMBER:	1008225
CONDITION:	Generally satisfactory but with significant localised problems	TREND:	Declining
PRINCIPAL VULNERABILITY:	Drainage/dewatering	NEW ENTRY?:	No
OWNER TYPE:	Local authority	CONTACT:	Jane Jackson 01904 601880

PRIORITY CATEGORIES

Immediate risk of further rapid deterioration or loss of fabric; no А

- B Immediate risk of further rapid deterioration or loss of fabric; solution agreed.
 C Slow decay; no solution agreed.

 D Slow decay; solution agreed but F not yet implemented.
 E Under repair or in fair to good repair, but no user lidentified; or under threat of vacancy with no obvious new user (applicable only to buildings capable of beneficial use) use).

Repair scheme in progress and (where applicable) end use or user identified; or functionally redundant buildings with new use agreed but not yet implemented.

NOTE Last year's priority category is shown in brackets (otherwise, New Entry is noted).

- CA Conservation Area LB Listed Building LPA Local Planning Authon NP National Park RPG Registered Park and 0 SM Scheduled Monumen UA Unitary Authority WHS World Heritage Site

 - Conservation Area Listed Building Local Planning Authority National Park Registered Park and Garden Scheduled Monument

SITE NAME:	Thorpe Hall moated monastic grange, Selby		
DESIGNATION:	Scheduled Monument, LB grade II	LIST ENTRY NUMBER:	1017460
CONDITION:	Generally satisfactory but with minor localised problems	TREND:	Unknown
PRINCIPAL VULNERABILITY:	Drainage/dewatering	NEW ENTRY?:	No
OWNER TYPE:	Private	CONTACT:	Jane Jackson 01904 601880
SITE NAME:	Danes Hills square barrow cemetery on Crook Mo	oor, Skipwith	
DESIGNATION:	Scheduled Monument	LIST ENTRY NUMBER:	1016619
CONDITION:	Generally satisfactory but with significant localised problems	TREND:	Declining
PRINCIPAL VULNERABILITY:	Plant growth	NEW ENTRY?:	No
OWNER TYPE:	Private	CONTACT:	Nicola Brown 01904 601985
SITE NAME:	Moated site and fishpond 140m south of St Helen's	s Church, Skipwith	
DESIGNATION:	Scheduled Monument	LIST ENTRY NUMBER:	1015543
CONDITION:	Generally satisfactory but with significant localised problems	TREND:	Improving
PRINCIPAL VULNERABILITY:	Drainage/dewatering	NEW ENTRY?:	No
OWNER TYPE:	Private	CONTACT:	Nicola Brown 01904 601985
SITE NAME:	Round barrow on Skipwith Common, 800m south	east of Adamson F	arm, Skipwith
DESIGNATION:	Scheduled Monument	LIST ENTRY NUMBER:	1018604
CONDITION:	Generally unsatisfactory with major localised problems	TREND:	Declining
PRINCIPAL VULNERABILITY:	Plant growth	NEW ENTRY ?:	No
OWNER TYPE:	Private	CONTACT:	Nicola Brown 01904 601985
SITE NAME:	Round barrow on Skipwith Common, 810m south	of Skipwith Church	n, Skipwith
DESIGNATION:	Scheduled Monument	LIST ENTRY NUMBER:	1018601
CONDITION:	Generally unsatisfactory with major localised problems	TREND:	Declining
PRINCIPAL VULNERABILITY:	Plant growth	NEW ENTRY?:	No
OWNER TYPE:	Private	CONTACT:	Nicola Brown 01904 601985
SITE NAME:	Round barrow on Skipwith Common, 830m south	east of Adamson F	arm, Skipwith
DESIGNATION:	Scheduled Monument	LIST ENTRY NUMBER:	1018605
CONDITION:	Generally unsatisfactory with major localised problems	TREND:	Declining
PRINCIPAL VULNERABILITY:	Plant growth	NEW ENTRY?:	No
OWNER TYPE:	Private	CONTACT:	Nicola Brown 01904 601985
SITE NAME:	Danes Hills square barrow cemetery, 300m south	of Adamson Farm,	Skipwith / Riccall
DESIGNATION:	Scheduled Monument	LIST ENTRY NUMBER:	1018603
CONDITION:	Generally unsatisfactory with major localised problems	TREND:	Stable
PRINCIPAL VULNERABILITY:	Plant growth	NEW ENTRY?:	No
OWNER TYPE:	Private	CONTACT:	Nicola Brown 01904 601985

PRIORITY CATEGORIES

Immediate risk of further rapid deterioration or loss of fabric; no А

- B Immediate risk of further rapid deterioration or loss of fabric; solution agreed.
 C Slow decay; no solution agreed.

 D Slow decay; solution agreed but F not yet implemented.
 E Under repair or in fair to good repair, but no user identified; or under threat of vacancy with no obvious new user (applicable only to buildings capable of beneficial use) use).

Repair scheme in progress and (where applicable) end use or user identified; or functionally redundant buildings with new use agreed but not yet implemented.

NOTE Last year's priority category is shown in brackets (otherwise, New Entry is noted).

- CA Conservation Area LB Listed Building LPA Local Planning Authon NP National Park RPG Registered Park and 0 SM Scheduled Monumen UA Unitary Authority WHS World Heritage Site
 - Conservation Area Listed Building Local Planning Authority National Park Registered Park and Garden Scheduled Monument

HERITAGE AT RISK 2018 / YORKSHIRE / SELBY / YORKSHIRE DALES (NP)

SITE NAME:	Steeton Hall medieval magnate's residence and man	norial centre, South	n Milford
DESIGNATION:	Scheduled Monument, 3 LBs	LIST ENTRY NUMBER:	1015504
CONDITION:	Generally satisfactory but with significant localised problems	TREND:	Declining
PRINCIPAL VULNERABILITY:	Permitted development	NEW ENTRY?:	No
OWNER TYPE:	Private	CONTACT:	Nicola Brown 01904 601985
SITE NAME:	Selby, Armoury Road and Brook Street, Selby		
DESIGNATION:	Conservation Area, LB grade II	NEW ENTRY?:	No
CONDITION:	Very bad	TREND:	No significant change
VULNERABILITY:	High	CONTACT:	Diane Wilson (LPA) 01757 292069
SITE NAME:	Selby, Millgate, Selby		
DESIGNATION:	Conservation Area, 11 LBs	NEW ENTRY?:	No
CONDITION:	Poor	TREND:	No significant change
VULNERABILITY:	High	CONTACT:	Diane Wilson (LPA) 01757 292069

YORKSHIRE DALES (NP)

	SITE NAME:	Henry Simpson's Barn, Appletreewick, Craven	Barn built in 1737 for Lord Burlington. Of a high level of embellishment and craftsmanship, unusual for the date. The
	DESIGNATION:	Listed Building grade II*	roof was partly stripped in 1995 and the roof timbers are consequently in very bad condition.
	CONDITION:	Very bad	
	OCCUPANCY:	Vacant/not in use	
	PRIORITY CATEGORY:	A (A)	
	OWNER TYPE:	Charity (non-heritage)	
© Historic England	LIST ENTRY NUMBER:	1249282	Contact: Giles Proctor 01904 601981

	SITE NAME:	Lodge Hall, Ingman Lodge Road, Selside, Horton in Ribblesdale, Craven	Farmhouse dated 1687. Structural cracks to main (east) front and bulge on north side. Roof leaks badly with attendant decay. Integral part of a working farm.
	DESIGNATION:	Listed Building grade II*	
© Historic England	CONDITION:	Poor	
	OCCUPANCY:	Part occupied/part in use	
	PRIORITY CATEGORY:	C (D)	
	OWNER TYPE:	Private	
	LIST ENTRY NUMBER:	1289489	Contact: Giles Proctor 01904 601981



SITE NAME:	Nappa Hall, Askrigg, Richmondshire	A fortified manor house built in 1459 for James Metcalf. A wing was added in C17. Most of the medieval portion has
DESIGNATION:	Listed Building grade I	not been occupied for some years. The roof of the west tower has leaked and the floor is in a rotten and dangerous
CONDITION:	Poor	state. The roof coverings over the great hall and the south east wing are in poor condition, although the owner has
OCCUPANCY:	Vacant/not in use	carried out urgent works. Proposals for the repair and
PRIORITY CATEGORY:	D (D)	reuse of the hall have received Listed Building Consent and work is likely to start in late 2018.
OWNER TYPE:	Private	
LIST ENTRY NUMBER:	1157398	Contact: Giles Proctor 01904 601981

© Historic England

Contact: Glies Proc

PRIORITY CATEGORIES

- Immediate risk of further rapid deterioration or loss of fabric; no А
- Immediate risk of further rapid deterioration or loss of fabric; solution agreed but not yet В implemented.
- C Slow decay; no solution agreed.

 D Slow decay; solution agreed but F not yet implemented.
 E Under repair or in fair to good repair, but no user identified; or under threat of vacancy with no obvious new user (applicable only to buildings capable of beneficial use) use).

Repair scheme in progress and (where applicable) end use or user identified; or functionally redundant buildings with new use agreed but not yet implemented.

NOTE Last year's priority category is shown in brackets (otherwise, New Entry is noted).

- CA Conservation Area LB Listed Building LPA Local Planning Authon NP National Park RPG Registered Park and 0 SM Scheduled Monumen UA Unitary Authority WHS World Heritage Site Conservation Area Listed Building Local Planning Authority National Park Registered Park and Garden Scheduled Monument

HERITAGE AT RISK 2018 / YORKSHIRE / YORKSHIRE DALES (NP)

	SITE NAME:	Church of St Margaret, Gruel Street, Hawes, Richmondshire	1851 church with later furnishings. Two phases of grant offered in March 2012 and March 2013 under a Heritag
	DESIGNATION:	Listed Place of Worship grade II	Lottery Fund and Historic England Repair Grant for Places of Worship. Repairs to the south aisle and chancel and to
	CONDITION:	Fair	the north aisle and tower were completed in 2015. A third phase is proposed in order to complete the repair of the
	PRIORITY CATEGORY:	C (C)	church, principally to underpin the north porch and to
	OWNER TYPE:	Religious organisation	repair the tower interior.
	LIST ENTRY NUMBER:	1166758	Contact: Giles Proctor 01904 601981

© Historic England

	SITE NAME:	Church of St Michael and All Angels, Hudswell, Richmondshire	Small church of 1884 in rock-faced sandstone with Westmorland slate roofs. Roofs poor, leading to significant water ingress to the interior. The church is likely to be		
	DESIGNATION:	Listed Place of Worship grade II	made redundant.		
	CONDITION:	Poor			
	PRIORITY CATEGORY:	D (D)			
	OWNER TYPE:	Religious organisation			
	LIST ENTRY NUMBER:	1130830	Contact: Giles Proctor 01904 601981		
oric England					

SITE NAME:	Church of Holy Trinity, Melbecks, Richmondshire	A small early C19 church, set in Swaledale. The west wall is suffering from severe water penetration. Grant-aided
DESIGNATION:	Listed Place of Worship grade II	repairs to the windows, under the Heritage Lottery Fund Grants for Places of Worship scheme, were completed in
CONDITION:	Poor	2016. A further phase of work will be required to address the repair of the west wall. An unsuccessful application to
PRIORITY CATEGORY:	C (D)	the Heritage Lottery Fund Grants for Places of Worship
OWNER TYPE:	Religious organisation	was made in 2017.
LIST ENTRY NUMBER:	3 863	Contact: Giles Proctor 01904 601981

© Historic England

© Histor

SITE NAME:	Kinsey Cave, Giggleswick Scar, Giggleswick, Craven		
DESIGNATION:	Scheduled Monument	LIST ENTRY NUMBER:	1010295
CONDITION:	Extensive significant problems	TREND:	Declining
PRINCIPAL VULNERABILITY:	Animal burrowing - Badger - extensive	NEW ENTRY?:	No
OWNER TYPE:	Private	CONTACT:	Jane Jackson 01904 601880
SITE NAME:	Unenclosed prehistoric hut circle settlement and as Hebden, Craven	sociated field syste	em and cremation cemetery at Blea Gill,
DESIGNATION:	Scheduled Monument	LIST ENTRY NUMBER:	1018689
CONDITION:	Generally unsatisfactory with major localised problems	TREND:	Declining
PRINCIPAL VULNERABILITY:	Bracken	NEW ENTRY?:	No
OWNER TYPE:	Commercial company, multiple owners	CONTACT:	Jane Jackson 01904 601880
SITE NAME:	Meal Bank Quarry Hoffmann kiln, quarry and lime w	vorks, Ingleton, Cr	aven
DESIGNATION:	Scheduled Monument	LIST ENTRY NUMBER:	1020889
CONDITION:	Generally unsatisfactory with major localised problems	TREND:	Declining
PRINCIPAL VULNERABILITY:	Collapse	NEW ENTRY?:	No
OWNER TYPE:	Local authority	CONTACT:	Jane Jackson 01904 601880

PRIORITY CATEGORIES

Immediate risk of further rapid deterioration or loss of fabric; no А

- Immediate risk of further rapid deterioration or loss of fabric; solution agreed but not yet В
- implemented. C Slow decay; no solution agreed.

 D Slow decay; solution agreed but F not yet implemented.
 E Under repair or in fair to good repair, but no user identified; or under threat of vacancy with no obvious new user (applicable only to buildings capable of beneficial use) use).

Repair scheme in progress and (where applicable) end use or user identified; or functionally redundant buildings with new use agreed but not yet implemented.

NOTE Last year's priority category is shown in brackets (otherwise, New Entry is noted).

- CA Conservation Area LB Listed Building LPA Local Planning Authon NP National Park RPG Registered Park and 0 SM Scheduled Monumen UA Unitary Authority WHS World Heritage Site

 - Conservation Area Listed Building Local Planning Authority National Park Registered Park and Garden Scheduled Monument

HERITAGE AT RISK 2018 / YORKSHIRE / YORKSHIRE DALES (NP) / BARNSLEY

SITE NAME:	Large univallate hillfort on Ingleborough Hill, Inglet	on / Clapham cum	Newby, Craven
DESIGNATION:	Scheduled Monument	LIST ENTRY NUMBER:	1008876
CONDITION:	Generally unsatisfactory with major localised problems	TREND:	Declining
PRINCIPAL VULNERABILITY:	Visitor erosion - extensive	NEW ENTRY?:	No
OWNER TYPE:	Private	CONTACT:	Jane Jackson 01904 601880
SITE NAME:	Marrick ore hearth lead smeltmill, Marrick / Marsk	e, Richmondshire	
DESIGNATION:	Scheduled Monument, 2 LBs	LIST ENTRY NUMBER:	1015824
CONDITION:	Generally satisfactory but with significant localised problems	TREND:	Improving
PRINCIPAL VULNERABILITY:	Dumping	NEW ENTRY?:	No
OWNER TYPE:	Private	CONTACT:	Jane Jackson 01904 601880
SITE NAME:	Littondale barns and walls, Halton Gill / Hawkswic	k / Litton / Arncliffe	e / Conistone with Kilnsey, Craven
DESIGNATION:	Conservation Area, 58 LBs, 3 SMs	NEW ENTRY?:	No
CONDITION:	Poor	TREND:	Deteriorating
VULNERABILITY:	Medium	CONTACT:	Miles Johnson (LPA) 01969 652361
SITE NAME:	Swaledale and Arkengarthdale barns and walls, Mu Grinton / Marrick / Melbecks, Richmondshire	ker / Reeth, Fremir	ngton and Healaugh / Arkengarthdale /
DESIGNATION:	Conservation Area, 136 LBs, 9 SMs	NEW ENTRY ?:	No
CONDITION:	Very bad	TREND:	Deteriorating
VULNERABILITY:	Low	CONTACT:	Miles Johnson (LPA) 01969 652361

SOUTH YORKSHIRE

BARNSLEY

DAININGLET			
	SITE NAME:	Grimethorpe Hall, Brierley Road, Brierley	House, circa 1670, altered in C18, C19 and C20, which requires extensive repairs, the setting of which has been
	DESIGNATION:	Listed Building grade II*	eroded by the construction of housing to the west. Consent was granted for conversion to a restaurant in
	CONDITION:	Very bad	2005, but the scheme failed. Following the dissolution of the company that owned the property, it has become
	OCCUPANCY:	Vacant/not in use	subject to escheat to the Crown. The building has been
State 1	PRIORITY CATEGORY:	A (A)	subject to heritage crime.
	OWNER TYPE:	Crown	
© Historic England	LIST ENTRY NUMBER:	1151202	Contact: Jane Jackson 01904 601880



© Historic England

SITE NAME:	Knabbe's Hall, Nabs Lane, Silkstone	Large C17 farmhouse which retains many original features. The existing building probably incorporates elements of an
DESIGNATION:	Listed Building grade II*	earlier house and was rebuilt for William Wood, an ironmaster at nearby Wortley Forge, and his wife Elizabeth.
CONDITION:	Poor	It is now in need of repair and maintenance to address issues of water ingress and structural movement affecting
OCCUPANCY:	Part occupied/part in use	the historic fabric.
PRIORITY CATEGORY:	C (C)	
OWNER TYPE:	Private	
LIST ENTRY NUMBER:	1314749	Contact: Zoe Kemp 01904 601911

PRIORITY CATEGORIES

- Immediate risk of further rapid deterioration or loss of fabric; no А
- Immediate risk of further rapid deterioration or loss of fabric; solution agreed but not yet В implemented.
- C Slow decay; no solution agreed.

 D Slow decay; solution agreed but F not yet implemented.
 E Under repair or in fair to good repair, but no user lidentified; or under threat of vacancy with no obvious new user (applicable only to buildings capable of beneficial use) use).

Repair scheme in progress and (where applicable) end use or user identified; or functionally redundant buildings with new use agreed but not yet implemented.

NOTE Last year's priority category is shown in brackets (otherwise, New Entry is noted).

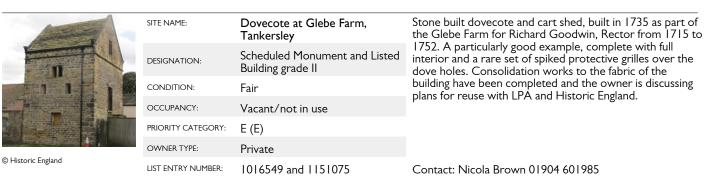
- CA Conservation Area LB Listed Building LPA Local Planning Authon NP National Park RPG Registered Park and 0 SM Scheduled Monumen UA Unitary Authority WHS World Heritage Site Conservation Area Listed Building Local Planning Authority National Park Registered Park and Garden Scheduled Monument

HERITAGE AT RISK 2018 / YORKSHIRE / BARNSLEY



© Stephen Elliott, Purcell Miller Tritton

	SITE NAME:	Gun Room, Wentworth Castle, Stainborough	Probably built as a banqueting house or a bath-house, it was used as a gun room in the C19. The interior has
-	DESIGNATION:	Listed Building grade II*, RPG grade I, CA	exceptionally fine plasterwork. Repairs to the walls and roof were carried out in 2006 and 2007, but a further phase of conservation is required to the interior which is in
	CONDITION:	Fair	very poor condition. The trust running the site has been wound up and the management of the site has reverted to
	OCCUPANCY:	Vacant/not in use	the local authority. Alternative management of the site is
	PRIORITY CATEGORY:	E (E)	under discussion.
	OWNER TYPE: Local au	Local authority	
	LIST ENTRY NUMBER:	1151066	Contact: Giles Proctor 01904 601981



A series of the series	SITE NAME:	Low Forge, Wortley / Hunshelf	Roofless remains of an early C18 water-powered iron
	DESIGNATION:	Scheduled Monument	forge, including waterwheel and tilt-hammer, associated wheelraces, forge and bloomery building; in need of repair.
	CONDITION:	Poor	wheelraces, forge and bloomery building; in need of repair. Tree and scrub clearance undertaken. Solution agreed for repair of masonry.
	OCCUPANCY:	N/A	repair of masonily.
	PRIORITY CATEGORY:	D (D)	
	OWNER TYPE:	Private	
	LIST ENTRY NUMBER:	1020626	Contact: Nicola Brown 01904 601985
England			

© Historic Er

	SITE
NON A	DES
1-11-5-23	CON
- MED	PRIC
	ow
	LIST

Church and attached wall and gateway, 1893 to 1910 by NAME: Church of St Peter including attached wall and gateway to Temple Moore. In generally good order; nave appears to have been reslated. Slates to chancel roof appear to be in south west, Brinckman Street poor condition and there is salting brickwork to the Lady SIGNATION: Listed Place of Worship grade II* Chapel. NDITION: Poor ORITY CATEGORY: C (C) /NER TYPE: Religious organisation LIST ENTRY NUMBER: 1314984 Contact: Zoe Kemp 01904 601911

© Historic England



SITE NAME: Church of St Helen, High Street, Thurnscoe Victorian church with Georgian tower, the re- 1887. Clay tiled roofs to nave and south east	corner are
DESIGNATION: Listed Place of Worship grade II failing and need to be regularly overhauled. Er stonework to porch.	oded
CONDITION: Poor	
PRIORITY CATEGORY: C (C)	
OWNER TYPE: Religious organisation	
LIST ENTRY NUMBER: 1151168 Contact: Giles Proctor 01904 601981	

© Historic England

PRIORITY CATEGORIES

- Immediate risk of further rapid deterioration or loss of fabric; no А
- solution agreed. Immediate risk of further rapid В deterioration or loss of fabric; solution agreed but not yet implemented.
- C Slow decay; no solution agreed.
- Slow decay; solution agreed but $\ \ F$ not yet implemented.

D

Е

Under repair or in fair to good repair, but no user identified; or under threat of vacancy with no obvious new user (applicable only to buildings capable of beneficial use)

Repair scheme in progress and (where applicable) end use or user identified; or functionally redundant buildings with new use agreed but not yet implemented.

NOTE Last year's priority category is shown in brackets (otherwise, New Entry is noted).

- Conservation Area Listed Building CA LB
- LPA
- Local Planning Authority National Park NP
- Registered Park and Garden Scheduled Monument RPG
- SM
- UA Unitary Authority WHS World Heritage Site

HERITAGE AT RISK 2018 / YORKSHIRE / BARNSLEY / DONCASTER

A Starte	SITE NAME:	Church of St Paul, Church Street, Brierley	A small Victorian church with west tower, 1869 by John Wade. Built of coursed, squared sandstone with a
AAA	DESIGNATION:	Listed Place of Worship grade II, CA	graduated slate roof. The tower was repaired a few years ago. The stone eaves gutters to the nave and chancel are leaking and there is significant water damage to the lower
	CONDITION:	Poor	stonework. A Heritage Lottery Fund Grant for Places Worship is supporting repairs, which started in 2018.
49月1日日日	PRIORITY CATEGORY:	F (D)	worship is supporting repairs, which started in 2010.
	OWNER TYPE:	Religious organisation	
	LIST ENTRY NUMBER:	1314994	Contact: Giles Proctor 01904 601981
storic England			

© Historic England

SITE NAME:	East Gawber Hall colliery fanhouse, 800m north	east of Croft Farm	
DESIGNATION:	Scheduled Monument	LIST ENTRY NUMBER:	1017748
CONDITION:	Extensive significant problems	TREND:	Declining
PRINCIPAL VULNERABILITY:	Collapse	NEW ENTRY?:	No
OWNER TYPE:	Private	CONTACT:	Nicola Brown 01904 601985
SITE NAME:	Heavy anti-aircraft gunsite 330m south east of L	owfield Farm	
DESIGNATION:	Scheduled Monument	LIST ENTRY NUMBER:	1019872
CONDITION:	Generally unsatisfactory with major localised problems	TREND:	Declining
PRINCIPAL VULNERABILITY:	Scrub/tree growth	NEW ENTRY?:	No
OWNER TYPE:	Private	CONTACT:	Jane Jackson 01904 601880
SITE NAME:	Romano-British settlements at Finkle Street, Wo	ortley	
DESIGNATION:	Scheduled Monument	LIST ENTRY NUMBER:	1004801
CONDITION:	Generally unsatisfactory with major localised problems	TREND:	Declining
PRINCIPAL VULNERABILITY:	Plant growth	NEW ENTRY?:	No
OWNER TYPE:	Private	CONTACT:	Jane Jackson 01904 601880
SITE NAME:	Water powered bloomery, iron forge and rolling	g mill at Low Forge, V	Vortley / Hunshelf
DESIGNATION:	Scheduled Monument	LIST ENTRY NUMBER:	1020626
CONDITION:	Extensive significant problems	TREND:	Stable
PRINCIPAL VULNERABILITY:	Collapse	NEW ENTRY?:	No
OWNER TYPE:	Private	CONTACT:	Nicola Brown 01904 601985
SITE NAME:	Worsbrough		
DESIGNATION:	Conservation Area, 9 LBs	NEW ENTRY?:	No
CONDITION:	Very bad	TREND:	Deteriorating
VULNERABILITY:	Low	CONTACT:	Tony Wiles (LPA) 01226 772576

DONCASTER



	SITE NAME:	Moat Hall ruins, Braithwell
	DESIGNATION:	Scheduled Monument, LB grade II
	CONDITION:	Very bad
	OCCUPANCY:	N/A
	PRIORITY CATEGORY:	B (B)
	OWNER TYPE:	Private
	LIST ENTRY NUMBER:	1012461

Ruins of medieval monastic grange and post-medieval dwelling, consisting of arched doorway and low walls, in bad repair. Programme of works agreed with the owner.

© Historic England

PRIORITY CATEGORIES

- Immediate risk of further rapid deterioration or loss of fabric; no А
- Immediate risk of further rapid deterioration or loss of fabric; solution agreed but not yet В implemented.
- C Slow decay; no solution agreed.

D

Е

use).

- Slow decay: solution agreed but F not yet implemented. Under repair or in fair to good repair, but no user identified; or under threat of vacancy with no obvious new user (applicable only to buildings capable of beneficial use)
 - Repair scheme in progress and (where applicable) end use or user identified; or functionally redundant buildings with new use agreed but not yet implemented.
- NOTE Last year's priority category is shown in brackets (otherwise, New Entry is noted).

Contact: Nicola Brown 01904 601985

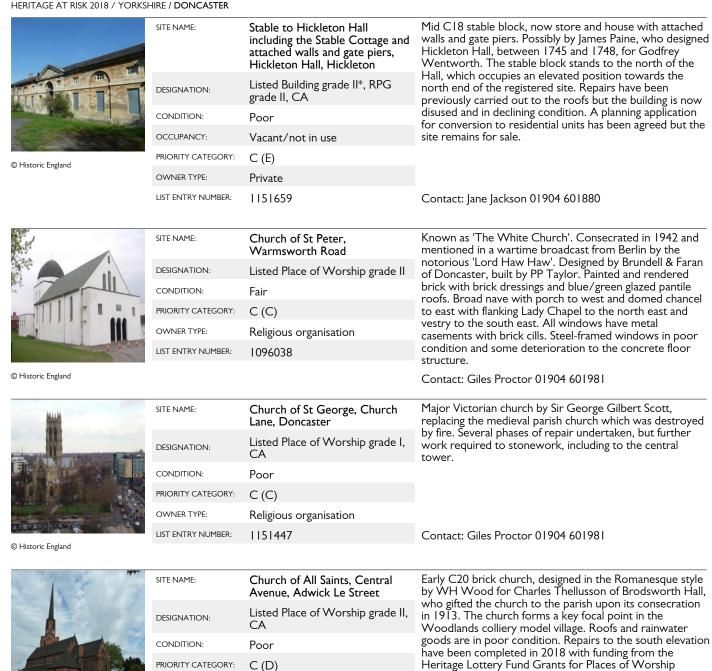
ABBREVIATIONS

- CA LB
- LPA NP RPG SM
- Conservation Area Listed Building Local Planning Authority National Park

 - Registered Park and Garden Scheduled Monument

UA Unitary Authority WHS World Heritage Site

HERITAGE AT RISK 2018	/ YORKSHIRE / DONCASTER



© Historic England

-

	SITE NAME:	Church of St Lawrence, Station Road, Hatfield	Norman church of C12 origin with C13 arcades, the remostly C15. Altered in 1872 by Thomas Jackson and		
	DESIGNATION:	Listed Place of Worship grade I, CA	restoration in 1882 by Edwin Dolby. The tower is in poor condition.		
	CONDITION:	Poor			
	PRIORITY CATEGORY:	C (C)			
	OWNER TYPE:	Religious organisation			
	LIST ENTRY NUMBER:	1192628	Contact: Zoe Kemp 01904 601911		

© St Lawrence PCC

PRIORITY CATEGORIES

- Immediate risk of further rapid deterioration or loss of fabric; no
- solution agreed. Immediate risk of further rapid deterioration or loss of fabric; solution agreed but not yet implemented.
- Slow decay; no solution agreed. С
- Slow decay; solution agreed but F not yet implemented. Under repair or in fair to good

D

Е

use)

OWNER TYPE:

LIST ENTRY NUMBER:

Religious organisation

1151514

repair, but no user identified; or under threat of vacancy with no obvious new user (applicable only to buildings capable of beneficial

Repair scheme in progress and (where applicable) end use or user identified; or functionally redundant buildings with new use agreed but not yet implemented.

NOTE Last year's priority category is shown in brackets (otherwise. New Entry is noted).

scheme. A further phase of work to repair the north

elevation is still required.

Contact: Zoe Kemp 01904 601911

ABBREVIATIONS

WHS

- Conservation Area Listed Building
- LB I PA
- Local Planning Authority National Park NP
- RPG
 - Registered Park and Garden Scheduled Monument
- SM ΪA
 - Unitary Authority World Heritage Site

HERITAGE AT RISK 2018 / YORKSHIRE / DONCASTER

	SITE NAME:	Church of St Helen, Church Lane, Marr	Church of C12 origin. West tower added and rest remodelled C13 to early C14. South porch, tower parapet
	DESIGNATION:	Listed Place of Worship grade I, CA	and spire added in C15. The church is constructed from rubble limestone with stone slate roofs. Roof coverings, rainwater goods, window tracery and masonry are in poor
	CONDITION:	Poor	condition with failing temporary repairs.
	PRIORITY CATEGORY:	C (C)	
	OWNER TYPE:	Religious organisation	
	LIST ENTRY NUMBER:	1192644	Contact: Zoe Kemp 01904 601911
© Historic England			

	SITE NAME:	Church of St Mary Magdalene, High Street, Norton	Large Perpendicular church of cruciform plan with embattled west tower and nave parapets. Elements of the
	DESIGNATION:	Listed Place of Worship grade I, CA	structure date to the C12, with C13, C14 and C15 additions. The restored C12 west door has shafts to a four-order round arch, scalloped capitals and zig-zag
	CONDITION:	Poor	ornament. Roofs, rainwater goods and masonry are in poor condition.
	PRIORITY CATEGORY:	C (C)	
	OWNER TYPE:	Religious organisation	
	LIST ENTRY NUMBER:	1151464	Contact: Zoe Kemp 01904 601911

© Historic England

SITE NAME: Castle Hills motte and bailey castle, Langthwaite, Adwick le Street DESIGNATION: Scheduled Monument LIST ENTRY NUMBER: 1013654 CONDITION: Generally unsatisfactory with major localised problems TREND: Declining PRINCIPAL VULNERABILITY: Vehicle damage/erosion - extensive NEW ENTRY?: No OWNER TYPE: Private CONTACT: Jane Jackson 01904 601880	
CONDITION: Generally unsatisfactory with major localised problems TREND: Declining PRINCIPAL VULNERABILITY: Vehicle damage/erosion - extensive NEW ENTRY?: No OWNER TYPE: Private CONTACT: Jane Jackson 01904 601880	
PRINCIPAL VULNERABILITY: Vehicle damage/erosion - extensive NEW ENTRY?: No OWNER TYPE: Private CONTACT: Jane Jackson 01904 601880	
OWNER TYPE: Private CONTACT: Jane Jackson 01904 601880	
erround March 1911 and the David	
SITE NAME: Moat Hills moated site, Bentley	
DESIGNATION: Scheduled Monument LIST ENTRY NUMBER: 1013655	
CONDITION: Generally unsatisfactory with major localised TREND: Declining	
PRINCIPAL VULNERABILITY: Scrub/tree growth NEW ENTRY: No	
OWNER TYPE: Private CONTACT: Jane Jackson 01904 601880	
SITE NAME: Moat Hall moated site and site of external ancillary buildings, Braithwell	
DESIGNATION: Scheduled Monument, LB grade II LIST ENTRY NUMBER: 1012461	
CONDITION: Generally satisfactory but with significant localised TREND: Improving problems	
CONDITION: Generally satisfactory but with significant localised TREND: Improving	
CONDITION: Generally satisfactory but with significant localised TREND: Improving problems	5
CONDITION: Generally satisfactory but with significant localised problems TREND: Improving PRINCIPAL VULNERABILITY: Collapse NEW ENTRY?: No	5
CONDITION: Generally satisfactory but with significant localised problems TREND: Improving PRINCIPAL VULNERABILITY: Collapse NEW ENTRY?: No OWNER TYPE: Private CONTACT: Nicola Brown 01904 60198	5
CONDITION: Generally satisfactory but with significant localised problems TREND: Improving PRINCIPAL VULNERABILITY: Collapse NEW ENTRY?: No OWNER TYPE: Private Contact: Nicola Brown 01904 60194 SITE NAME: Roman potteries 300yds (270m) north east of Rossington Bridge, Carty / Rossington	5
CONDITION: Generally satisfactory but with significant localised problems TREND: Improving PRINCIPAL VULNERABILITY: Collapse NEW ENTRY?: No OWNER TYPE: Private CONTACT: Nicola Brown 01904 60198 SITE NAME: Roman potteries 300yds (270m) north east of Rossington Bridge, Cantley / Rossington DESIGNATION: Scheduled Monument LIST ENTRY NUMBER: 1004787 CONDITION: Generally satisfactory but with significant localised TREND: Descliping	5

PRIORITY CATEGORIES

Immediate risk of further rapid deterioration or loss of fabric; no А

- Immediate risk of further rapid deterioration or loss of fabric; solution agreed but not yet В
- implemented. C Slow decay; no solution agreed.

 D Slow decay; solution agreed but F not yet implemented.
 E Under repair or in fair to good repair, but no user identified; or under threat of vacancy with no obvious new user (applicable only to buildings capable of beneficial use) use).

Repair scheme in progress and (where applicable) end use or user identified; or functionally redundant buildings with new use agreed but not yet implemented.

NOTE Last year's priority category is shown in brackets (otherwise, New Entry is noted).

- CA Conservation Area LB Listed Building LPA Local Planning Authon NP National Park RPG Registered Park and 0 SM Scheduled Monumen UA Unitary Authority WHS World Heritage Site
 - Conservation Area Listed Building Local Planning Authority National Park Registered Park and Garden Scheduled Monument

HERITAGE AT RISK 2018 / YORKSHIRE / DONCASTER

SITE NAME:	Lindholme Neolithic Timber Trackway And Platfor	m, Hatfield	
DESIGNATION:	Scheduled Monument	LIST ENTRY NUMBER:	1443481
CONDITION:	Extensive significant problems	TREND:	Declining
PRINCIPAL VULNERABILITY:	Dewatering	NEW ENTRY?:	Yes
OWNER TYPE:	Government or agency	CONTACT:	
SITE NAME:	Earthworks on Sutton Common, Norton		
DESIGNATION:	Scheduled Monument	LIST ENTRY NUMBER:	1004816
CONDITION:	Generally satisfactory but with significant localised problems	TREND:	Declining
PRINCIPAL VULNERABILITY:	Drainage/dewatering	NEW ENTRY?:	No
OWNER TYPE:	Private	CONTACT:	Jane Jackson 01904 601880
SITE NAME:	Thorpe in Balne moated site, chapel and fishpond,	Thorpe in Balne	
DESIGNATION:	Scheduled Monument, LB grade II*	LIST ENTRY NUMBER:	1012111
CONDITION:	Generally satisfactory but with significant localised problems	TREND:	Declining
PRINCIPAL VULNERABILITY:	Drainage/dewatering	NEW ENTRY?:	No
OWNER TYPE:	Private	CONTACT:	Jane Jackson 01904 601880
SITE NAME:	Site of the Saxon church of Dadesley, 670m south west of Dadsley Wells Farm, Tickhill		
DESIGNATION:	Scheduled Monument	LIST ENTRY NUMBER:	1016947
CONDITION:	Generally satisfactory but with significant localised problems	TREND:	Unknown
PRINCIPAL VULNERABILITY:	Animal burrowing - Badger - extensive	NEW ENTRY?:	No
OWNER TYPE:	Private	CONTACT:	Nicola Brown 01904 601985
SITE NAME:	Tickhill Castle, Tickhill		
DESIGNATION:	Scheduled Monument, CA	LIST ENTRY NUMBER:	1004828
CONDITION:	Extensive significant problems	TREND:	Declining
PRINCIPAL VULNERABILITY:	Collapse	NEW ENTRY ?:	No
OWNER TYPE:	Crown	CONTACT:	Giles Proctor 01904 601981
SITE NAME:	Hatfield High Street, Hatfield		
DESIGNATION:	Conservation Area, 11 LBs	NEW ENTRY?:	No
CONDITION:	Very bad	TREND:	No significant change
VULNERABILITY:	Medium	CONTACT:	Malcolm Thomas (LPA) 01302 73519
SITE NAME:	Marr		
DESIGNATION:	Conservation Area, 6 LBs	NEW ENTRY?:	No
CONDITION:	Poor	TREND:	Deteriorating
VULNERABILITY:	Medium	CONTACT:	Malcolm Thomas (LPA) 01302 73519
SITE NAME:	Mexborough, Mexborough		
DESIGNATION:	Conservation Area	NEW ENTRY?:	Yes
CONDITION:	Poor	TREND:	Deteriorating
	High	CONTACT:	Malcolm Thomas (LPA) 01302 73519

PRIORITY CATEGORIES

Immediate risk of further rapid deterioration or loss of fabric; no А

B Immediate risk of further rapid deterioration or loss of fabric; solution agreed.
 C Slow decay; no solution agreed.

 D Slow decay; solution agreed but F not yet implemented.
 E Under repair or in fair to good repair, but no user lidentified; or under threat of vacancy with no obvious new user (applicable only to buildings capable of beneficial use) use).

Repair scheme in progress and (where applicable) end use or user identified; or functionally redundant buildings with new use agreed but not yet implemented.

NOTE Last year's priority category is shown in brackets (otherwise, New Entry is noted).

- CA Conservation Area LB Listed Building LPA Local Planning Authon NP National Park RPG Registered Park and 0 SM Scheduled Monumen UA Unitary Authority WHS World Heritage Site
 - Conservation Area Listed Building Local Planning Authority National Park Registered Park and Garden Scheduled Monument

HERITAGE AT RISK 2018 / YORKSHIRE / DONCASTER / PEAK DISTRICT (NP)

SITE NAME:	St George's, Doncaster		
DESIGNATION:	Conservation Area, 2 LBs, SM	NEW ENTRY?:	No
CONDITION:	Very bad	TREND:	No significant change
VULNERABILITY:	Medium	CONTACT:	Malcolm Thomas (LPA) 01302 73519
SITE NAME:	Thorne Central, Thorne, Thorne		
DESIGNATION:	Conservation Area, 15 LBs, SM	NEW ENTRY?:	No
CONDITION:	Very bad	TREND:	Improving
VULNERABILITY:	Low	CONTACT:	Malcolm Thomas (LPA) 01302 73519
SITE NAME:	Thorne Road, Doncaster		
DESIGNATION:	Conservation Area, LB grade II	NEW ENTRY?:	No
CONDITION:	Poor	TREND:	Deteriorating
VULNERABILITY:	Low	CONTACT:	Malcolm Thomas (LPA) 01302 73519
SITE NAME:	Woodlands		
DESIGNATION:	Conservation Area, 26 LBs	NEW ENTRY?:	No
CONDITION:	Very bad	TREND:	Deteriorating
VULNERABILITY:	Medium	CONTACT:	Malcolm Thomas (LPA) 01302 73519
PEAK DISTRICT (NP)			
SITE NAME:	Bailey Hill motte and bailey castle, High Bradfield, I	Bradfield, Sheffield	
DESIGNATION:	Scheduled Monument, part in CA	LIST ENTRY NUMBER:	1013217
CONDITION:	Generally unsatisfactory with major localised problems	TREND:	Improving
PRINCIPAL VULNERABILITY:	Plant growth	NEW ENTRY?:	No
OWNER TYPE:	Private	CONTACT:	Nicola Brown 01904 601985
SITE NAME:	Castle Hill motte and bailey castle, High Bradfield,	Bradfield, Sheffield	
DESIGNATION:	Scheduled Monument	LIST ENTRY NUMBER:	1017612
CONDITION:	Generally satisfactory but with significant localised problems	TREND:	Declining
PRINCIPAL VULNERABILITY:	Animal burrowing - moderate	NEW ENTRY ?:	No
OWNER TYPE:	Local authority	CONTACT:	Nicola Brown 01904 601985
SITE NAME:	Cowell Flat prehistoric field system, 350m south ea	ast of Mortimer Ho	ouse, Bradfield, Sheffield
DESIGNATION:	Scheduled Monument	LIST ENTRY NUMBER:	1017833
CONDITION:	Generally unsatisfactory with major localised problems	TREND:	Declining
PRINCIPAL VULNERABILITY:	Plant growth	NEW ENTRY?:	No
OWNER TYPE:	Local authority	CONTACT:	Nicola Brown 01904 601985

PRIORITY CATEGORIES

Immediate risk of further rapid deterioration or loss of fabric; no А

- Immediate risk of further rapid deterioration or loss of fabric; solution agreed but not yet В
- implemented. C Slow decay; no solution agreed.

 D Slow decay; solution agreed but F not yet implemented.
 E Under repair or in fair to good repair, but no user identified; or under threat of vacancy with no obvious new user (applicable only to buildings capable of beneficial use) use).

Repair scheme in progress and (where applicable) end use or user identified; or functionally redundant buildings with new use agreed but not yet implemented.

NOTE Last year's priority category is shown in brackets (otherwise, New Entry is noted).

- CA Conservation Area LB Listed Building LPA Local Planning Authon NP National Park RPG Registered Park and 0 SM Scheduled Monumen UA Unitary Authority WHS World Heritage Site Conservation Area Listed Building Local Planning Authority National Park Registered Park and Garden Scheduled Monument

ROTHERHAM

C

	SITE NAME:	Keppels Column, Admirals Crest, Thorpe Common	Monumental column built 1773 to 1780 to the design of John Carr of York. Now on the edge of Wentworth
	DESIGNATION:	Listed Building grade II*, RPG grade II*, CA	Woodhouse Estate and a landmark on the approach to Rotherham. Emergency repairs have been carried out to the viewing platform and stairwell, but there are significant
	CONDITION:	Poor	structural cracks and stonework erosion. Historic England grant has supported project development which is intended
	OCCUPANCY:	N/A	to lead to repair.
	PRIORITY CATEGORY:	D (D)	
	OWNER TYPE:	Local authority	
© Historic England	LIST ENTRY NUMBER:	1314632	Contact: Giles Proctor 01904 601981

Camellia House, Wentworth Woodhouse, Wentworth

Listed Building grade II*, RPG

grade II*

Very bad

D (D)

Vacant/not in use



	SITE NAME:	Thorpe Salvin Old Hall (ruins of), Ladyfield Road, Thorpe Salvin	
DE	DESIGNATION:	Scheduled Monument and Listed Buildings - 2 grade II*, CA	need of consolidation and some vegetation growth is present which needs to be managed.
	CONDITION:	Poor	
-	OCCUPANCY: N/A		
PRIC	PRIORITY CATEGORY:	C (C)	
	OWNER TYPE:	Private	
	LIST ENTRY NUMBER:	1004788 and 1286372; 1314668	Contact: Zoe Kemp 01904 601911



SITE NAME:

DESIGNATION:

CONDITION:

OCCUPANCY:

PRIORITY CATEGORY:

© Historic England

© Historic England



6	OWNER TYPE:	Charity (heritage)	
	LIST ENTRY NUMBER:	1286162	Contact: Giles Proctor 01904 601981
	SITE NAME:	Stable block and riding school, Wentworth Woodhouse, Wentworth	Monumental stable block and riding school, built in 1768 the design of John Carr of York, situated to the north-we of the house. The roof coverings are deteriorating and
	DESIGNATION:	Listed Building grade I, RPG grade II*	there is erosion to the stonework, particularly inside the courtyard. The core of the estate has recently been purchased by the Wentworth Woodhouse Preservation
	CONDITION:	Poor	Trust and urgent repairs have been carried out with the support of a grant from DCMS, managed by Historic
	OCCUPANCY:	Part occupied/part in use	England. A contract has also been placed for the reroofing
	PRIORITY CATEGORY:	F (D)	of the Riding School.
	OWNER TYPE:	Charity (heritage)	
	LIST ENTRY NUMBER:	1203779	Contact: Giles Proctor 01904 601981

© Historic England

PRIORITY CATEGORIES

Immediate risk of further rapid deterioration or loss of fabric; no А

D

Е

- solution agreed. Immediate risk of further rapid В deterioration or loss of fabric; solution agreed but not yet implemented.
- C Slow decay; no solution agreed.
- Slow decay; solution agreed but F not yet implemented.
- Under repair or in fair to good repair, but no user identified; or under threat of vacancy with no obvious new user (applicable only to buildings capable of beneficial use).

Repair scheme in progress and (where applicable) end use or user identified; or functionally redundant buildings with new use agreed but not yet implemented.

NOTE Last year's priority category is shown in brackets (otherwise, New Entry is noted).

ABBREVIATIONS

Early C19 conservatory incorporating mid-C18 section to

rear, situated south-west of the house in the CI8 and CI9 gardens to Wentworth Woodhouse, within the park

remodelled by Humphry Repton in the early 1790s. The condition of the Camellia House has deteriorated, in part

due to vandalism, and the roof and glazing are in very bad

condition. The core of the estate has been purchased by

urgent works have been carried out with a DCMS grant,

the Wentworth Woodhouse Preservation Trust and

managed by Historic England.

- Conservation Area Listed Building Local Planning Authority National Park CA
- LB LPA
- NP RPG
 - Registered Park and Garden Scheduled Monument
- SM
- UA Unitary Authority WHS World Heritage Site

HERITAGE AT	RISK 2018	/ ROTHERHAM
	11011 2010	

	SITE NAME:	Wentworth Woodhouse, Wentworth	One of the largest historic houses in England. Built for the Ist Marquess of Rockingham, the Baroque West Front in	
	DESIGNATION:	Listed Building grade I, RPG grade II*	1725 -35 and the 600 foot wide Palladian East Front in 1734 - 50, the latter designed by Henry Flitcroft. The house was further enlarged by John Carr in 1782 - 84. The north	
	CONDITION:	Poor	and south wings are in very bad condition and largely vacant. The house has recently been purchased by the	
	OCCUPANCY:	Part occupied/part in use	Wentworth Woodhouse Preservation Trust and urgent	
	PRIORITY CATEGORY:	F (D)	repairs have been funded by a DCMS grant, managed by Historic England. Work has started on permanent repairs	
Contraction of the second second	OWNER TYPE:	Charity (heritage)	to the South Wing.	
Historic England	LIST ENTRY NUMBER:	32769	Contact: Giles Proctor 01904 601981	
			later additions. The building incorporates a five-bay na	
4	SITE NAME:	Church of the Holy Trinity, Sough Hall Avenue, Rotherham	later additions. The building incorporates a five-bay nave	
1 and a start of the start of t	SITE NAME: DESIGNATION:	Church of the Holy Trinity, Sough Hall Avenue, Rotherham Listed Place of Worship grade II, CA	and single-bay chancel, three-stage west tower which rises to a slender spire, porches, vestry and boiler house.	
A ANN		Sough Hall Avenue, Rotherham Listed Place of Worship grade II,	later additions. The building incorporates a five-bay nave and single-bay chancel, three-stage west tower which rises to a slender spire, porches, vestry and boiler house. Masonry is severely eroded to the north, south and east elevations and boiler house roof is in poor condition. A	
	DESIGNATION:	Sough Hall Avenue, Rotherham Listed Place of Worship grade II, CA	later additions. The building incorporates a five-bay nave and single-bay chancel, three-stage west tower which rises to a slender spire, porches, vestry and boiler house. Masonry is severely eroded to the north, south and east elevations and boiler house roof is in poor condition. A Heritage Lottery Fund Grants for Places of Worship Repair grant was accepted in 2018 and repairs to the masonry and	
	DESIGNATION: CONDITION:	Sough Hall Avenue, Rotherham Listed Place of Worship grade II, CA Poor	later additions. The building incorporates a five-bay nave and single-bay chancel, three-stage west tower which rises to a slender spire, porches, vestry and boiler house. Masonry is severely eroded to the north, south and east elevations and boiler house roof is in poor condition. A Heritage Lottery Fund Grants for Places of Worship Repair	
Historic England	DESIGNATION: CONDITION: PRIORITY CATEGORY:	Sough Hall Avenue, Rotherham Listed Place of Worship grade II, CA Poor F (D)	later additions. The building incorporates a five-bay nave and single-bay chancel, three-stage west tower which rises to a slender spire, porches, vestry and boiler house. Masonry is severely eroded to the north, south and east elevations and boiler house roof is in poor condition. A Heritage Lottery Fund Grants for Places of Worship Repain grant was accepted in 2018 and repairs to the masonry and	

SITE NAME:	Kimberworth motte and bailey castle		
DESIGNATION:	Scheduled Monument	LIST ENTRY NUMBER:	1013469
CONDITION:	Generally unsatisfactory with major localised problems	TREND:	Declining
PRINCIPAL VULNERABILITY:	Dumping	NEW ENTRY?:	No
OWNER TYPE:	Private	CONTACT:	Jane Jackson 01904 601880
SITE NAME:	Roman Ridge: section 110yds (100m) long, 450yds (410m) NNE of Kimberworth Park Farm		
DESIGNATION:	Scheduled Monument	LIST ENTRY NUMBER:	1004835
CONDITION:	Generally satisfactory but with minor localised problems	TREND:	Declining
PRINCIPAL VULNERABILITY:	Scrub/tree growth	NEW ENTRY?:	No
OWNER TYPE:	Private	CONTACT:	Jane Jackson 01904 601880
SITE NAME:	Roman Ridge: section 400yds (370m) long from Hi	ll Top Lane to Littl	e Common Lane
SITE NAME: DESIGNATION:	Roman Ridge: section 400yds (370m) long from Hi Scheduled Monument	II Top Lane to Little	e Common Lane 1004808
	o <i>i i i i</i>	•	
DESIGNATION:	Scheduled Monument Generally satisfactory but with significant localised	LIST ENTRY NUMBER:	1004808
DESIGNATION: CONDITION:	Scheduled Monument Generally satisfactory but with significant localised problems	LIST ENTRY NUMBER:	1004808 Declining
DESIGNATION: CONDITION: PRINCIPAL VULNERABILITY:	Scheduled Monument Generally satisfactory but with significant localised problems Visitor erosion - moderate	LIST ENTRY NUMBER: TREND: NEW ENTRY?: CONTACT:	1004808 Declining No
DESIGNATION: CONDITION: PRINCIPAL VULNERABILITY: OWNER TYPE:	Scheduled Monument Generally satisfactory but with significant localised problems Visitor erosion - moderate Local authority	LIST ENTRY NUMBER: TREND: NEW ENTRY?: CONTACT:	1004808 Declining No
DESIGNATION: CONDITION: PRINCIPAL VULNERABILITY: OWNER TYPE: SITE NAME:	Scheduled Monument Generally satisfactory but with significant localised problems Visitor erosion - moderate Local authority Roman Ridge: section 400yds (370m) long in Wath	LIST ENTRY NUMBER: TREND: NEW ENTRY?: CONTACT: Wood	1004808 Declining No Jane Jackson 01904 601880
DESIGNATION: CONDITION: PRINCIPAL VULNERABILITY: OWNER TYPE: SITE NAME: DESIGNATION:	Scheduled Monument Generally satisfactory but with significant localised problems Visitor erosion - moderate Local authority Roman Ridge: section 400yds (370m) long in Wath Scheduled Monument Generally satisfactory but with significant localised	LIST ENTRY NUMBER: TREND: NEW ENTRY?: CONTACT: Wood LIST ENTRY NUMBER:	1004808 Declining No Jane Jackson 01904 601880

PRIORITY CATEGORIES

A Immediate risk of further rapid deterioration or loss of fabric; no

- B Immediate risk of further rapid deterioration or loss of fabric; solution agreed.
 C Slow decay; no solution agreed.

 D Slow decay; solution agreed but F not yet implemented.
 E Under repair or in fair to good repair, but no user identified; or under threat of vacancy with no obvious new user (applicable only to buildings capable of beneficial use) use).

Repair scheme in progress and (where applicable) end use or user identified; or functionally redundant buildings with new use agreed but not yet implemented.

NOTE Last year's priority category is shown in brackets (otherwise, New Entry is noted).

- CA Conservation Area LB Listed Building LPA Local Planning Authon NP National Park RPG Registered Park and 0 SM Scheduled Monumen UA Unitary Authority WHS World Heritage Site Conservation Area Listed Building Local Planning Authority National Park Registered Park and Garden Scheduled Monument

HERITAGE AT RISK 2018 / YORKSHIRE / ROTHERHAM / SHEFFIELD

TERITAGE AT RISK 2016 / TOP			
SITE NAME:	Roman Ridge: south east of Hill Top (section 700y	ds (660m) long, Me	adowhall Road to Hill Top)
DESIGNATION:	Scheduled Monument	LIST ENTRY NUMBER:	1004807
CONDITION:	Generally satisfactory but with significant localised problems	TREND:	Declining
PRINCIPAL VULNERABILITY:	Deterioration - in need of management	NEW ENTRY?:	No
OWNER TYPE:	Local authority	CONTACT:	Jane Jackson 01904 601880
SITE NAME:	Roman Ridge: section 400yds (370m) long south o	f Abdy Farm, Bramı	oton Bierlow
DESIGNATION:	Scheduled Monument	LIST ENTRY NUMBER:	1004810
CONDITION:	Generally unsatisfactory with major localised problems	TREND:	Declining
PRINCIPAL VULNERABILITY:	Arable clipping	NEW ENTRY?:	No
OWNER TYPE:	Private	CONTACT:	Nicola Brown 01904 601985
SITE NAME:	Roman Ridge: section 500yds (460m) long, north c	of Dog Kennel Pond	l, Wentworth Park, Wentworth
DESIGNATION:	Scheduled Monument, RPG grade II*	LIST ENTRY NUMBER:	1004832
CONDITION:	Generally unsatisfactory with major localised problems	TREND:	Declining
PRINCIPAL VULNERABILITY:	Stock erosion - extensive	NEW ENTRY?:	No
OWNER TYPE:	Private	CONTACT:	Nicola Brown 01904 601985
SITE NAME:	Doncaster Road, Rotherham Town Centre		
DESIGNATION:	Conservation Area, 2 LBs	NEW ENTRY?:	No
CONDITION:	Very bad	TREND:	Deteriorating significantly
VULNERABILITY:	Low	CONTACT:	Jonathan Bell (LPA) 01709 823811
SITE NAME:	Rotherham Town Centre		
DESIGNATION:	Conservation Area, 19 LBs, part in SM	NEW ENTRY?:	No
CONDITION:	Very bad	TREND:	Improving significantly
VULNERABILITY:	Low	CONTACT:	Jonathan Bell (LPA) 01709 823811
SITE NAME:	Wales, Rotherham South		
DESIGNATION:	Conservation Area, 6 LBs	NEW ENTRY?:	No
CONDITION:	Poor	TREND:	Deteriorating
VULNERABILITY:	Low	CONTACT:	Jonathan Bell (LPA) 01709 823811

SHEFFIELD

	SITE NAME:	Beehive Works, Milton Street	Purpose-built cutlery works, constructed in phases
	DESIGNATION:	Listed Building grade II*	between the late 1850s, or early 1860s, and c1890. Much of the site has been repaired and is now in use as offices,
	CONDITION:	Poor	workshops and other commercial operations. The four- storey workshop range to the rear of the second courtyard
	OCCUPANCY:	Part occupied/part in use	is only partially occupied and its vacant upper floors are in
	PRIORITY CATEGORY:	D (New entry)	poor condition having suffered structural movement and water ingress over a prolonged period of time. A Project
	OWNER TYPE:	Commercial company	Development Grant for Heritage at Risk was awarded by Historic England in 2018.
	LIST ENTRY NUMBER:	1271239	Contact: Zoe Kemp 01904 601911

© Historic England

Contact: Zoe Kemp 01904 601911

PRIORITY CATEGORIES

- Immediate risk of further rapid deterioration or loss of fabric; no А
- Immediate risk of further rapid deterioration or loss of fabric; solution agreed but not yet В implemented.
- C Slow decay; no solution agreed.

 D Slow decay; solution agreed but F not yet implemented.
 E Under repair or in fair to good repair, but no user identified; or under threat of vacancy with no obvious new user (applicable only to buildings capable of beneficial use) use).

Repair scheme in progress and (where applicable) end use or user identified; or functionally redundant buildings with new use agreed but not yet implemented.

NOTE Last year's priority category is shown in brackets (otherwise, New Entry is noted).

- CA Conservation Area LB Listed Building LPA Local Planning Authon NP National Park RPG Registered Park and 0 SM Scheduled Monumen UA Unitary Authority WHS World Heritage Site Conservation Area Listed Building Local Planning Authority National Park Registered Park and Garden Scheduled Monument

SITE NAME:	Globe Works, Penistone Road	Dating to 1825, with later C19 workshop ranges, this is
DESIGNATION: Listed Building grade II*, CA Sheffield's earliest k	Sheffield's earliest known surviving example of a purpose- built cutlery and edge tool works retaining both its front	
CONDITION:	Poor	display range and workshop ranges. It incorporates four hand forges and the only known remaining example of
OCCUPANCY:	Part occupied/part in use	urban back-to-back grinding hulls. The front range of this
PRIORITY CATEGORY:	C (New entry)	complex is occupied and in good condition and is not considered to be at risk, but the rear ranges are derelict
OWNER TYPE:	Private	and in poor condition.
LIST ENTRY NUMBER:	1271128	Contact: Jane Jackson 01904 601880

© Historic England



SITE NAME:	Park Hill, Talbot Street, Park Hill, Duke Street, Park Hill, south Street	1957-60 innovative flats development by the City Architect's Department under J L Womersley, designed by Jack Lynn and Ivor Smith, part of post-war slum clearance.
DESIGNATION:	Listed Building grade II*	Exposed concrete frame grid to elevations with brick infill panels. Combines I and 2 storey units with 'streets in the
CONDITION:	Poor	sky' deck access. Laid out in 4 cranked ranges to take advantage of the sunlight and views. Condition is poor and
OCCUPANCY:	Part occupied/part in use	at risk, with extensive concrete surface spalling and current
PRIORITY CATEGORY:	D (New entry)	vacancy of parts awaiting redevelopment. However redevelopment of the site is planned, split into 5 phases
OWNER TYPE:	Commercial company	with the 1st phase complete.
LIST ENTRY NUMBER:	1246881	Contact: John-Paul Walker 01904 601943

© Historic England



© Elden Minns and Co. Ltd

	SITE NAME:	Bower Spring Cementation Furnace	Remains of two early C19 brick-built cementation furnaces, with parts of the cone-shaped superstructures
-	DESIGNATION:	Scheduled Monument, CA	incorporated in a boundary wall. Very rare survivals of once common furnaces used for early methods of mass
	CONDITION:	Poor	producing steel.
	OCCUPANCY:	N/A	
	PRIORITY CATEGORY:	A (A)	
	OWNER TYPE:	Charity (heritage)	
	LIST ENTRY NUMBER:	1004795	Contact: Nicola Brown 01904 601985

	SITE NAME:	Leah's Yard, 20-22, Cambridge Street, Sheffield	Mid C19 cutlery/silversmithing works, with late C19 alterations. General decay, some fire damage. Use for
	DESIGNATION:	Listed Building grade II*, CA	shops and food/drink outlets proposed as part of a new retail quarter. The front elevation has been propped and
	CONDITION:	Poor	urgent works have been carried out. A scheme for full repair and reuse is being developed.
	OCCUPANCY:	Vacant/not in use	repair and redde is being developed.
	PRIORITY CATEGORY:	D (D)	
	OWNER TYPE:	Local authority	
© Historic England	LIST ENTRY NUMBER:	1247012	Contact: Jane Jackson 01904 601880

©



use).

	1217012	Contact. Jane Jackson 01701 001000
SITE NAME:	Old Hall Farmhouse, Brightholmlee Lane, Bradfield	C15 yeoman house with cruck frame dating to 1484. The original timber framed dwelling was encased in local
DESIGNATION:	Listed Building grade II*, CA	gritstone in C17 and a two-storey stone extension was added to the west of the original house. In late-C17 a stone
CONDITION:	Very bad	parlour block was added to the east. The farmhouse is in very poor condition but is under new ownership and a
OCCUPANCY:	Vacant/not in use	scheme for its refurbishment and repair has received
PRIORITY CATEGORY:	B (B)	Planning Permission and Listed Building Consent.
OWNER TYPE:	Private	
LIST ENTRY NUMBER:	1132870	Contact: Zoe Kemp 01904 601911

© Historic England

PRIORITY CATEGORIES

- Immediate risk of further rapid deterioration or loss of fabric; no А
- Immediate risk of further rapid deterioration or loss of fabric; solution agreed but not yet В implemented.
- C Slow decay; no solution agreed.
- D Slow decay; solution agreed but F not yet implemented.
 E Under repair or in fair to good repair, but no user identified; or under threat of vacancy with no obvious new user (applicable only to buildings capable of beneficial use)

Repair scheme in progress and (where applicable) end use or user identified; or functionally redundant buildings with new use agreed but not yet implemented.

NOTE Last year's priority category is shown in brackets (otherwise, New Entry is noted).

ABBREVIATIONS

- CA Conservation Area LB Listed Building LPA Local Planning Authon NP National Park RPG Registered Park and 0 SM Scheduled Monumen UA Unitary Authority WHS World Heritage Site
 - Conservation Area Listed Building Local Planning Authority National Park Registered Park and Garden Scheduled Monument

70

	SITE NAME:	Loxley United Reformed Church, Loxley Road, Bradfield	Former United Reformed church of 1787, closed in 1994. The building was gutted by fire in August 2016 and is now a
	DESIGNATION:	Listed Building grade II*	shell. Works have been undertaken to stabilise the walls and to restrict access. Restoration and reuse is under
	CONDITION:	Very bad	discussion.
	OCCUPANCY:	Vacant/not in use	
	PRIORITY CATEGORY:	A (A)	
	OWNER TYPE:	Private	
storic England	LIST ENTRY NUMBER:	1314565	Contact: Giles Proctor 01904 601981

4	SITE NAME:	Seventh Day Adventist Church adjoining school and boundary wall, Andover Street	Gothic Revival Victorian chapel, now Seventh Day Adventist Church, dating to 1865 by William Hill of Leeds for the Methodist New Connexion and school dated 1862.
The second secon	DESIGNATION:	Listed Place of Worship grade II	Rock-faced stone with ashlar dressings and steep pitched gabled and hipped slate roofs with coped gables. Roofs and
	CONDITION:	Poor	rainwater goods in poor condition.
	PRIORITY CATEGORY:	C (C)	
	OWNER TYPE:	Religious organisation	
	LIST ENTRY NUMBER:	1246453	Contact: Zoe Kemp 01904 601911
ric England			

© Historic Engl

© Hist

	SITE NAME:	Church of St Mary, Howard Road, Sheffield	Parish church in the Gothic Revival style dating to 1869, with vestry added in 1928. High-level roof coverings and
	DESIGNATION:	Listed Place of Worship grade II	rainwater goods have been repaired with grant offered under Heritage Lottery Fund and Historic England Repair
	CONDITION:	Poor	Grants for Places of Worship scheme. North and south aisle roofs remain in poor condition. An unsuccessful
	PRIORITY CATEGORY:	C (C)	application to Heritage Lottery Fund's Grants for Place Worship scheme was made in 2017.
	OWNER TYPE:	Religious organisation	Worship scheme was made in 2017.
	LIST ENTRY NUMBER:	1270449	Contact: Zoe Kemp 01904 601911

© Historic England

	SITE NAME:	Church of St Paul, Wordsworth Avenue, Sheffield	1960s church by Sir Basil Spence. Repairs carried out to body of church, but further extensive repair needed to the
	DESIGNATION:	Listed Place of Worship grade II*	concrete cloisters which extend from the front of the church. Some repairs grant-aided under the Heritage
	CONDITION:	Poor	Lottery Fund and Historic England Repair Grants for Places of Worship scheme have been completed, but more work
	PRIORITY CATEGORY:	A (A)	is required.
	OWNER TYPE:	Religious organisation	
	LIST ENTRY NUMBER:	1376605	Contact: Zoe Kemp 01904 601911

© Historic England

SITE NAME:	Roman Ridge: section 600yds (550m) long betweer	n Jenkin Lane (now	Road) and Tylers Street
DESIGNATION:	Scheduled Monument	LIST ENTRY NUMBER:	1004806
CONDITION:	Generally unsatisfactory with major localised problems	TREND:	Declining
PRINCIPAL VULNERABILITY:	Visitor erosion - moderate	NEW ENTRY?:	No
OWNER TYPE:	Local authority	CONTACT:	Jane Jackson 01904 601880
SITE NAME:	Bower Spring cementation furnace		
SITE NAME: DESIGNATION:	Bower Spring cementation furnace Scheduled Monument, CA	LIST ENTRY NUMBER:	1004795
		LIST ENTRY NUMBER: TREND:	1 004795 Declining
DESIGNATION:	Scheduled Monument, CA Generally unsatisfactory with major localised		

PRIORITY CATEGORIES

- Immediate risk of further rapid deterioration or loss of fabric; no А
- solution agreed. Immediate risk of further rapid deterioration or loss of fabric; solution agreed but not yet implemented. В
- C Slow decay; no solution agreed.

D Slow decay; solution agreed but F not yet implemented.
 E Under repair or in fair to good repair, but no user lidentified; or under threat of vacancy with no obvious new user (applicable only to buildings capable of beneficial use)

use).

Repair scheme in progress and (where applicable) end use or user identified; or functionally redundant buildings with new use agreed but not yet implemented.

NOTE Last year's priority category is shown in brackets (otherwise, New Entry is noted).

- CA Conservation Area LB Listed Building LPA Local Planning Authon NP National Park RPG Registered Park and 0 SM Scheduled Monumen UA Unitary Authority WHS World Heritage Site
 - Conservation Area Listed Building Local Planning Authority National Park Registered Park and Garden Scheduled Monument

SITE NAME:	Little Matlock rolling mill immediately south and ea	st of Olive Terrace	e, Bradfield
DESIGNATION:	Scheduled Monument, LB grade II*	LIST ENTRY NUMBER:	1019857
CONDITION:	Generally unsatisfactory with major localised problems	TREND:	Declining
PRINCIPAL VULNERABILITY:	Other	NEW ENTRY?:	No
OWNER TYPE:	Private	CONTACT:	Nicola Brown 01904 601985
SITE NAME:	Handlands Romano-British settlement, 460m south	west of Woodsea	ts Farm, Ecclesfield
DESIGNATION:	Scheduled Monument	LIST ENTRY NUMBER:	1017835
CONDITION:	Generally satisfactory but with significant localised problems	TREND:	Declining
PRINCIPAL VULNERABILITY:	Visitor erosion - extensive	NEW ENTRY?:	No
OWNER TYPE:	Private	CONTACT:	Nicola Brown 01904 601985
SITE NAME:	Willow Garth moated site and fishpond, Ecclesfield		
DESIGNATION:	Scheduled Monument, CA	LIST ENTRY NUMBER:	1012477
CONDITION:	Generally satisfactory but with significant localised problems	TREND:	Declining
PRINCIPAL VULNERABILITY:	Scrub/tree growth	NEW ENTRY?:	No
OWNER TYPE:	Private	CONTACT:	Jane Jackson 01904 601880
SITE NAME:	Iron Age and Roman quern workings on Wharnclif	fe Rocks, Stocksbri	dge
DESIGNATION:	Scheduled Monument	LIST ENTRY NUMBER:	1004802
CONDITION:	Generally unsatisfactory with major localised problems	TREND:	Declining
PRINCIPAL VULNERABILITY:	Plant growth	NEW ENTRY?:	No
OWNER TYPE:	Government or agency	CONTACT:	Jane Jackson 01904 601880
	SITE NAME: Oakes Park, Sheffield	Gardens and ple	asure grounds with early to mid-C18

	SITE NAME:	Oakes Park, Sheffield	Gardens and pleasure grounds with early to mid-C18
	DESIGNATION:	Registered Park and Garden grade II, 9 LBs	origins, an early C19 terrace and parkland probably dating from the early C19. Park and gardens compromised by multiple use, condition of park is poor and listed structures
	CONDITION:	Extensive significant problems	in very poor condition.
	VULNERABILITY:	High	
	TREND:	Declining	
	NEW ENTRY?:	No	
© Historic England	OWNER TYPE:	Mixed, multiple owners	
	LIST ENTRY NUMBER:	1001160	Contact: Chris Mayes 0191 269 1226



© Historic England

	SITE NAME:	Sheffield General Cemetery	Cemetery of 1836 for Nonconformist burials designed by
	DESIGNATION:	Registered Park and Garden grade II*, 9 LBs, 2 CAs	Sheffield architect Samuel Worth with a chapel, catacombs, a cemetery office and a layout which makes dramatic use of a quarried hillside site. Extended in 1846 for Anglican
	CONDITION:	Generally unsatisfactory with major localised problems	burials, laid out by Robert Marnock. Essential repairs to the Anglican Chapel have been made. The Nonconformist Chapel is now in use as an events venue. Sheffield City
	VULNERABILITY:	High	Council has been awarded Heritage Lottery funding for a
	TREND:	Improving	major restoration of the cemetery.
	NEW ENTRY ?:	No	
	OWNER TYPE:	Local authority, multiple owners	
	LIST ENTRY NUMBER:	1001391	Contact: Chris Mayes 0191 269 1226

PRIORITY CATEGORIES

- Immediate risk of further rapid deterioration or loss of fabric; no А
- Immediate risk of further rapid deterioration or loss of fabric; solution agreed but not yet В
- implemented. C Slow decay; no solution agreed.

 D Slow decay; solution agreed but F not yet implemented.
 E Under repair or in fair to good repair, but no user lidentified; or under threat of vacancy with no obvious new user (applicable only to buildings capable of beneficial use) use).

Repair scheme in progress and (where applicable) end use or user identified; or functionally redundant buildings with new use agreed but not yet implemented.

NOTE Last year's priority category is shown in brackets (otherwise, New Entry is noted).

- CA Conservation Area LB Listed Building LPA Local Planning Authon NP National Park RPG Registered Park and 0 SM Scheduled Monumen UA Unitary Authority WHS World Heritage Site

 - Conservation Area Listed Building Local Planning Authority National Park Registered Park and Garden Scheduled Monument

HERITAGE AT RISK 2018 / YORKSHIRE / SHEFFIELD / BRADFORD

SITE NAME:	Furnace Hill, Sheffield		
DESIGNATION:	Conservation Area, 7 LBs, 2 SMs	NEW ENTRY?:	No
CONDITION:	Very bad	TREND:	Deteriorating significantly
VULNERABILITY:	Low	CONTACT:	John Stonard (LPA) 0114 273 6202
SITE NAME:	Hillsborough Park		
DESIGNATION:	Conservation Area, 9 LBs	NEW ENTRY?:	No
CONDITION:	Poor	TREND:	Deteriorating
VULNERABILITY:	Low	CONTACT:	John Stonard (LPA) 0114 273 6202
SITE NAME:	Kelham Island		
DESIGNATION:	Conservation Area, 18 LBs	NEW ENTRY?:	No
CONDITION:	Very bad	TREND:	Improving significantly
VULNERABILITY:	Low	CONTACT:	John Stonard (LPA) 0114 273 6202
SITE NAME:	Sheffield General Cemetery		
DESIGNATION:	Conservation Area, 10 LBs, part in RPG grade II*	NEW ENTRY?:	No
CONDITION:	Very bad	TREND:	No significant change
VULNERABILITY:	Low	CONTACT:	John Stonard (LPA) 0114 273 6202
SITE NAME:	Well Meadow		
DESIGNATION:	Conservation Area, 7 LBs	NEW ENTRY?:	No
CONDITION:	Very bad	TREND:	Improving

WEST YORKSHIRE

BRADFORD

	SITE NAME:	Feversham Street First School, Feversham Street Bd3	Gothic Revival style school of 1873 commissioned by the Bradford School Board in response to the 1870 Elementary
	DESIGNATION:	Listed Building grade II*	Education Act and designed by Lockwood and Mawson. This school later became the first mixed Higher Elementary
-	CONDITION:	Poor	Board School in England. It closed as a school in 1993 and its condition has subsequently deteriorated. Roofs are in
OCCUPANCY:	OCCUPANCY:	Part occupied/part in use	very poor condition.
	PRIORITY CATEGORY:	C (New entry)	
de la	OWNER TYPE:	Private	
	LIST ENTRY NUMBER:	33 62	Contact: Jane Jackson 01904 601880

© Historic England



SITE NAME:	Manningham Mill (ancillary buildings and boiler house), Heaton Street, Heaton	Silk mill with boiler house, chimney and warehouse. 1870 to 1873 with later additions. Scheme of residential and office conversion complete. Mill no longer at risk but
DESIGNATION:	Listed Building grade II*, CA	ancillary buildings and boiler house are. Condition surveys of the at risk buildings have been completed with Historic
CONDITION:	Fair	England grant aid. The 1870 Warehouse on Beamsley Road, which was at risk of structural collapse, has recently
OCCUPANCY:	Part occupied/part in use	been demolished to ground floor level. A project
PRIORITY CATEGORY:	D (C)	development grant for Heritage at Risk has been offered and accepted and a scheme to retain and repair the
OWNER TYPE:	Commercial company	perimeter wall is being developed.
LIST ENTRY NUMBER:	1314426	Contact: Zoe Kemp 01904 601911

© Historic England

AME:	Manningham Mill (ancillary buildings and boiler house), Heaton Street, Heaton	Silk mill with boiler house, chimney and ware to 1873 with later additions. Scheme of resid office conversion complete. Mill no longer at
IATION:	Listed Building grade II*, CA	ancillary buildings and boiler house are. Conc of the at risk buildings have been completed
ITION:	Fair	England grant aid. The 1870 Warehouse on E Road, which was at risk of structural collapse
PANCY:	Part occupied/part in use	been demolished to ground floor level. A pro
TY CATEGORY:	D (C)	development grant for Heritage at Risk has be and accepted and a scheme to retain and rep
R TYPE:	Commercial company	perimeter wall is being developed.
ITRY NUMBER:	1314426	Contact: Zoe Kemp 01904 601911

PRIORITY CATEGORIES

- Immediate risk of further rapid deterioration or loss of fabric; no А
- Immediate risk of further rapid deterioration or loss of fabric; solution agreed but not yet В implemented.
- C Slow decay; no solution agreed.

use).

D Slow decay; solution agreed but F not yet implemented.
 E Under repair or in fair to good repair, but no user identified; or under threat of vacancy with no obvious new user (applicable only to buildings capable of beneficial use)

Repair scheme in progress and (where applicable) end use or user identified; or functionally redundant buildings with new use agreed but not yet implemented.

NOTE Last year's priority category is shown in brackets (otherwise, New Entry is noted).

- CA LB LPA NP RPG SM
- Conservation Area Listed Building Local Planning Authority National Park Registered Park and Garden Scheduled Monument

- UA Unitary Authority WHS World Heritage Site

	SITE NAME:	Leventhorpe Hall, 1289 and 1291, Thornton Road, Lower Grange	Late C17 house with C19 additions. Roof structure intact but at risk of further decay and eventual collapse. Main walls, despite significant areas of movement are capable of
	DESIGNATION:	Listed Building grade II*	repair. All the windows require replacement. The Hall forms part of a group of historic buildings that includes two
	CONDITION:	Poor	grade II listed barns. A new owner has secured Planning
	OCCUPANCY:	Vacant/not in use	Permission and Listed Building Consent for alterations to bring the property back into use supported by the
Committee and and a	PRIORITY CATEGORY:	D (C)	construction of 26 new houses as Enabling Development on adjacent land within the Green Belt.
	OWNER TYPE:	Commercial company	
∋ Historic England	LIST ENTRY NUMBER:	1133692	Contact: Jane Jackson 01904 601880
	SITE NAME:	Dalton Mills, all attached buildings and yard surface, Dalton Lane, Keighley	Worsted mill built between 1866 and 1877 for J&J Craven. The site comprises three multi-storey mills: Tower Mill (not at risk), Genappe Mill and New Mill. There are also
	DESIGNATION:	Listed Building grade II*	several ancillary buildings, an elaborate chimney and intact surviving machinery. The site was acquired by a new owner
	CONDITION:	Poor	early in 2014 who has begun to implement a programme o
	OCCUPANCY:	Part occupied/part in use	phased repair and refurbishment to create a mixed commercial development.
A Real of the second se	PRIORITY CATEGORY:	C (D)	
	OWNER TYPE:	Private	
D Historic England	LIST ENTRY NUMBER:		
	LIST ENTRY NOPIBER:	1134129	Contact: Zoe Kemp 01904 601911
	SITE NAME:	Mill Building at Low Mills, Low Mill Lane, Keighley	Late C18. Early cotton mill, adjacent to supermarket and car park. Discussions underway with new owner regarding
1	DESIGNATION:	Listed Building grade II*	potential reuse and development.
	CONDITION:	Very bad	
家。《非正理》	OCCUPANCY:	Vacant/not in use	
	PRIORITY CATEGORY:	A (A)	
	OWNER TYPE:	Commercial company	
© Historic England	LIST ENTRY NUMBER:	1200162	Contact: Nicola Brown 01904 601985
str.	SITE NAME:	Bradford Synagogue (Reform), Bowland Street	Synagogue of 1880 to 1881 in the Moorish revival style t Francis and Thomas Healey. The principal elevation is of
THE REPORT OF THE PARTY OF THE	DESIGNATION:	Listed Place of Worship grade II*	gold and red banded ashlar with bracketed eaves and an ornate pierced parapet. It has a central raised panel with a
	CONDITION:	Fair	Hebrew inscription beneath the cresting incorporating the
	PRIORITY CATEGORY:	F (C)	Star of David. Repair works to the roofs and rainwater goods were carried out in 2015 with funding from the
	OWNER TYPE:	Religious organisation	Heritage Lottery Fund Grants for Places of Worship
	LIST ENTRY NUMBER:	1227613	scheme. An outbreak of dry rot has recently been treated and the building is being monitored to ensure that it does
© Historic England			not recur.
- Historic England			Contact: Zoe Kemp 01904 601911
Store the	SITE NAME:	Church of St Paul, Kirkgate	Commissioners' Church of 1823 to 1825 designed in the Perpendicular style by John Oates of Halifax. Roofs,
to the	DESIGNATION:	Listed Place of Worship grade II, WHS	rainwater goods, high-level masonry and glazing are all in poor condition. Repair works to the south slope of the
	CONDITION:	Poor	nave were carried out in 2015 with funding from the Heritage Lottery Fund Grants for Places of Worship
	PRIORITY CATEGORY:	F (D)	scheme. A second Heritage Lottery Fund Grants for Places
	OWNER TYPE:	Religious organisation	of Worship Repair grant was accepted in 2017 and repairs to the north slope of the nave commenced in 2018.
A ALARD T IN	LIST ENTRY NUMBER:	1133546	Contact: Zoe Kemp 01904 601911

© Historic England

PRIORITY CATEGORIES

- Immediate risk of further rapid deterioration or loss of fabric; no А
- B Immediate risk of further rapid deterioration or loss of fabric; solution agreed.
 C Slow decay; no solution agreed.

 D Slow decay; solution agreed but F not yet implemented.
 E Under repair or in fair to good repair, but no user identified; or under threat of vacancy with no obvious new user (applicable only to buildings capable of beneficial use) use).

Repair scheme in progress and (where applicable) end use or user identified; or functionally redundant buildings with new use agreed but not yet implemented.

NOTE Last year's priority category is shown in brackets (otherwise, New Entry is noted).

- Conservation Area Listed Building Local Planning Authority National Park Registered Park and Garden Scheduled Monument
- CA Conservation Area LB Listed Building LPA Local Planning Authon NP National Park RPG Registered Park and 0 SM Scheduled Monumen UA Unitary Authority WHS World Heritage Site

HERITAGE AT RISK 2018 / YORKSHIRE / BRADFORD

SITE NAME:	Church of St John, Wakefield Road	Dating to 1842, this church was built at the expense of the Bowling Iron Company. The architects, RH and S Sharpe of
DESIGNATION:	Listed Place of Worship grade II	York, were assisted by Fred Stott, works engineer at the Bowling Foundry, as its construction made extensive use of
CONDITION:	Poor	iron. Roof coverings, rainwater goods and cast iron windows are in poor condition.
PRIORITY CATEGORY:	C (C)	
OWNER TYPE:	Religious organisation	
LIST ENTRY NUMBER:	3 4 37	Contact: Zoe Kemp 01904 601911
	DESIGNATION: CONDITION: PRIORITY CATEGORY: OWNER TYPE:	RoadDESIGNATION:Listed Place of Worship grade IICONDITION:PoorPRIORITY CATEGORY:C (C)OWNER TYPE:Religious organisation

© Historic England

	SITE NAME:	Church of St Saviour, Ings Way, Fairweather Green	by architect George Pace. Characterized by asymmetric
	DESIGNATION:	Listed Place of Worship grade II	arrangement of roofs, exposed structure and juxtaposition of materials, this is a complete and largely unaltered
	CONDITION:	Poor	example of Pace's work. The asphalt roof and windows are in very poor condition. Repair works to the roof were
	PRIORITY CATEGORY:	C (C)	carried out in 2016 with funding from the Heritage Lottery
	OWNER TYPE:	Religious organisation	Fund Grants for Places of Worship scheme. A further phase of work is required to repair the windows.
	LIST ENTRY NUMBER:	1392312	Contact: Zoe Kemp 01904 601911
	OWNER TYPE:	Religious organisation	carried out in 2016 with funding from the Heritage Lotter; Fund Grants for Places of Worship scheme. A further phase of work is required to repair the windows.

© Historic England

	SITE NAME:	Church of St Paul and St Jude, Church Street	Large church with prominent spire and crossing tower dating from 1847 to 1848 by architects Mallinson and
	DESIGNATION:	Listed Place of Worship grade II, CA	Healy. Roofs are in poor condition. Repairs were carried out in 2016 to the tower and spire and the chancel and north transept roofs with funding from the Heritage
	CONDITION:	Poor	Lottery Fund Grants for Places of Worship scheme. Further phases of repair are required to put the roofs of the nave, south transept, choir vestry and aisles into good condition. An unsuccessful application to Heritage Lottery Fund's Grants for Places of Worship scheme was made in
	PRIORITY CATEGORY:	C (C)	
	OWNER TYPE:	Religious organisation	
	LIST ENTRY NUMBER:	1133216	2017.
© Historic England			Contact: Zoe Kemp 01904 601911

	LIST ENTRY NUMBER:	1133216	2017.
			Contact: Zoe Kemp 01904 601911
	SITE NAME:	Church of St James, Haworth Road Crossroads, Haworth, Cross Roads and Stanbury	Parish church of 1909 to 1910 designed by JB Bailey & Son of Keighley. The building comprises nave with north and south aisles; chancel with organ chamber, vestry and
DESIGNATION: CONDITION:	DESIGNATION:	Listed Place of Worship grade II	sacristy and a north west porch which was to have formed the lowest stage of a tower that was never built. Aisle
	CONDITION:	Poor	windows incorporate modern stained glass. Aisle roofs, rainwater goods and clerestory windows were repaired in
	,	C (C)	2016 with funding from the Heritage Lottery Fund's Grants
		Religious organisation	for Places of Worship scheme. High-level roofs have subsequently deteriorated and require a further phase of
	LIST ENTRY NUMBER:	1266785	repair.
			Contact: Zoe Kemp 01904 601911

© Historic England



911 Victorian city church. All roofs were in poor condition SITE NAME: Church of St Stephen, Donisthorpe Street, Trident leading to extensive water penetration and timber decay throughout the church. Grant-aided repair works to the DESIGNATION: Listed Place of Worship grade II north, east and south elevations have now been completed with funding from both the Heritage Lottery Fund and CONDITION: Poor Historic England's Repair Grants for Places of Worship PRIORITY CATEGORY: scheme and Heritage Lottery Fund's Grants for Places of C (D) Worship scheme but repairs to the west elevation and OWNER TYPE-Religious organisation tower are still required. LIST ENTRY NUMBER: 1133174 Contact: Zoe Kemp 01904 601911

© Historic England

PRIORITY CATEGORIES

- Immediate risk of further rapid deterioration or loss of fabric; no А
- solution agreed. Immediate risk of further rapid deterioration or loss of fabric; В solution agreed but not yet implemented.
- C Slow decay; no solution agreed.
- Slow decay; solution agreed but $\ \ F$ not yet implemented.

D

Е

Under repair or in fair to good repair, but no user identified; or under threat of vacancy with no obvious new user (applicable only to buildings capable of beneficial use)

Repair scheme in progress and (where applicable) end use or user identified; or functionally redundant buildings with new use agreed but not yet implemented.

NOTE Last year's priority category is shown in brackets (otherwise, New Entry is noted).

ABBREVIATIONS

CA

- LB LPA
- Conservation Area Listed Building Local Planning Authority National Park NP
- RPG Registered Park and Garden Scheduled Monument
- SM
- UA Unitary Authority WHS World Heritage Site

HERITAGE AT RISK 2018 / YORKSHIRE / BRADFORD

SITE NAME:	Twelve Apostles	stone circle, Burley Moor, Burley		
DESIGNATION:	Scheduled Monu	ment	LIST ENTRY NUMBER:	1011763
CONDITION:	Generally unsatisfactory with major localised problems		TREND:	Declining
PRINCIPAL VULNERABILITY:	Visitor erosion -	extensive	NEW ENTRY?:	No
OWNER TYPE:	Private		CONTACT:	Nicola Brown 01904 601985
SITE NAME:	Late prehistoric	enclosed settlement known as Cat	stones Ring on Cat	tstones Hill, Cullingworth
DESIGNATION:	Scheduled Monu	ment	LIST ENTRY NUMBER:	1018240
CONDITION:	Generally unsatis problems	factory with major localised	TREND:	Declining
PRINCIPAL VULNERABILITY:	Bracken		NEW ENTRY?:	No
OWNER TYPE:	Private		CONTACT:	Nicola Brown 01904 601985
	SITE NAME:	Whinburn, Keighley	Gardens and plea	asure grounds belonging to Whinburn out c1897 with additional formal
	DESIGNATION:	Registered Park and Garden grade II, 3 LBs	landscaping and f some design wor	features dating from 1912 to 1938, with rk in the latter period by TH Mawson ar
	CONDITION:	Generally satisfactory but with minor localised problems	structures are in	s are overgrown and its buildings and need of repair. The house has fine ors. The property is currently for sale.
E Strange All	VULNERABILITY:	Medium		
	TREND:	Declining		
	NEW ENTRY?:	No		
) Historic England	OWNER TYPE:	Private		
	LIST ENTRY NUMBER:	1001643	Contact: Chris M	1ayes 0191 269 1226
	LIST ENTRY NUMBER:	1001643	Contact: Chris M	1ayes 0191 269 1226
SITE NAME:		1001643 , Manningham, Bradford	Contact: Chris M	1ayes 0191 269 1226
		, Manningham, Bradford	NEW ENTRY:	No
DESIGNATION:	Apsley Crescent	, Manningham, Bradford	_	·
DESIGNATION: CONDITION:	Apsley Crescent, Conservation Are	, Manningham, Bradford	NEW ENTRY?:	No
DESIGNATION: CONDITION: VULNERABILITY:	Apsley Crescent, Conservation Ard Poor Low	, Manningham, Bradford	NEW ENTRY?: TREND: CONTACT:	No Deteriorating
DESIGNATION: CONDITION: VULNERABILITY: SITE NAME:	Apsley Crescent, Conservation Ard Poor Low	, Manningham, Bradford ea, 15 LBs and Cliffe Castle, Keighley, Keighl	NEW ENTRY?: TREND: CONTACT:	No Deteriorating
DESIGNATION: CONDITION: VULNERABILITY: SITE NAME: DESIGNATION:	Apsley Crescent Conservation Are Poor Low Devonshire Park	, Manningham, Bradford ea, 15 LBs and Cliffe Castle, Keighley, Keighl	NEW ENTRY?: TREND: CONTACT: ey	No Deteriorating Jon Ackroyd (LPA) 01274 433952
DESIGNATION: CONDITION: VULNERABILITY: SITE NAME: DESIGNATION: CONDITION:	Apsley Crescent Conservation Are Poor Low Devonshire Park Conservation Are	, Manningham, Bradford ea, 15 LBs and Cliffe Castle, Keighley, Keighl	NEW ENTRY?: TREND: CONTACT: ey NEW ENTRY?:	No Deteriorating Jon Ackroyd (LPA) 01274 433952 No
DESIGNATION: CONDITION: VULNERABILITY: SITE NAME: DESIGNATION: CONDITION: VULNERABILITY:	Apsley Crescent, Conservation Ard Poor Low Devonshire Park Conservation Ard Poor	, Manningham, Bradford ea, 15 LBs and Cliffe Castle, Keighley, Keighl	NEW ENTRY?: TREND: CONTACT: ey NEW ENTRY?: TREND:	No Deteriorating Jon Ackroyd (LPA) 01274 433952 No Deteriorating
DESIGNATION: CONDITION: VULNERABILITY: SITE NAME: DESIGNATION: CONDITION: VULNERABILITY: SITE NAME:	Apsley Crescent Conservation Ard Poor Low Devonshire Park Conservation Ard Poor Low Great Horton	, Manningham, Bradford ea, 15 LBs and Cliffe Castle, Keighley, Keighl	NEW ENTRY?: TREND: CONTACT: ey NEW ENTRY?: TREND:	No Deteriorating Jon Ackroyd (LPA) 01274 433952 No Deteriorating
DESIGNATION: CONDITION: VULNERABILITY: SITE NAME: DESIGNATION: CONDITION: VULNERABILITY: SITE NAME: DESIGNATION:	Apsley Crescent Conservation Ard Poor Low Devonshire Park Conservation Ard Poor Low Great Horton	, Manningham, Bradford ea, 15 LBs and Cliffe Castle, Keighley, Keighl ea, 10 LBs	NEW ENTRY?: TREND: CONTACT: ey NEW ENTRY?: TREND: CONTACT:	No Deteriorating Jon Ackroyd (LPA) 01274 433952 No Deteriorating Jon Ackroyd (LPA) 01274 433952
DESIGNATION: CONDITION: VULNERABILITY: SITE NAME: DESIGNATION: CONDITION: VULNERABILITY: SITE NAME: DESIGNATION: CONDITION:	Apsley Crescent, Conservation Ard Poor Low Devonshire Park Conservation Ard Poor Low Great Horton Conservation Ard	, Manningham, Bradford ea, 15 LBs and Cliffe Castle, Keighley, Keighl ea, 10 LBs	NEW ENTRY?: TREND: CONTACT: ey NEW ENTRY?: CONTACT: CONTACT:	No Deteriorating Jon Ackroyd (LPA) 01274 433952 No Deteriorating Jon Ackroyd (LPA) 01274 433952
DESIGNATION: CONDITION: VULNERABILITY: SITE NAME: DESIGNATION: CONDITION: VULNERABILITY: SITE NAME: DESIGNATION: CONDITION: VULNERABILITY:	Apsley Crescent Conservation Are Poor Low Devonshire Park Conservation Are Poor Low Great Horton Conservation Are Very bad	, Manningham, Bradford ea, 15 LBs and Cliffe Castle, Keighley, Keighl ea, 10 LBs	NEW ENTRY?: TREND: CONTACT: ey NEW ENTRY?: TREND: CONTACT: NEW ENTRY?: TREND: TREND:	No Deteriorating Jon Ackroyd (LPA) 01274 433952 No Deteriorating Jon Ackroyd (LPA) 01274 433952
SITE NAME: DESIGNATION: CONDITION: VULNERABILITY: SITE NAME: DESIGNATION: CONDITION: VULNERABILITY: SITE NAME: DESIGNATION: CONDITION: VULNERABILITY: SITE NAME: DESIGNATION: CONDITION:	Apsley Crescent, Conservation Ard Poor Low Devonshire Park Conservation Ard Poor Low Great Horton Conservation Ard Very bad Low	, Manningham, Bradford ea, 15 LBs and Cliffe Castle, Keighley, Keighl ea, 10 LBs ea, 42 LBs, part in RPG grade II	NEW ENTRY?: TREND: CONTACT: ey NEW ENTRY?: TREND: CONTACT: NEW ENTRY?: TREND: TREND:	No Deteriorating Jon Ackroyd (LPA) 01274 433952 No Deteriorating Jon Ackroyd (LPA) 01274 433952
DESIGNATION: CONDITION: VULNERABILITY: SITE NAME: DESIGNATION: CONDITION: VULNERABILITY: SITE NAME: DESIGNATION: CONDITION: VULNERABILITY: SITE NAME: SITE NAME:	Apsley Crescent, Conservation Ard Poor Low Devonshire Park Conservation Ard Poor Low Great Horton Conservation Ard Very bad Low Heaton Estates	, Manningham, Bradford ea, 15 LBs and Cliffe Castle, Keighley, Keighl ea, 10 LBs ea, 42 LBs, part in RPG grade II	NEW ENTRY?: TREND: CONTACT: ey NEW ENTRY?: TREND: CONTACT: NEW ENTRY?: TREND: CONTACT:	No Deteriorating Jon Ackroyd (LPA) 01274 433952 No Deteriorating Jon Ackroyd (LPA) 01274 433952 No Deteriorating Jon Ackroyd (LPA) 01274 433952
DESIGNATION: CONDITION: VULNERABILITY: SITE NAME: DESIGNATION: CONDITION: VULNERABILITY: SITE NAME: DESIGNATION: CONDITION: VULNERABILITY: SITE NAME: DESIGNATION: CONDITION: SITE NAME: DESIGNATION: CONDITIO	Apsley Crescent, Conservation Ard Poor Low Devonshire Park Conservation Ard Poor Low Great Horton Conservation Ard Very bad Low Heaton Estates Conservation Ard	, Manningham, Bradford ea, 15 LBs and Cliffe Castle, Keighley, Keighl ea, 10 LBs ea, 42 LBs, part in RPG grade II	NEW ENTRY?: TREND: CONTACT: EV NEW ENTRY?: CONTACT:	No Deteriorating Jon Ackroyd (LPA) 01274 433952 No Deteriorating Jon Ackroyd (LPA) 01274 433952 No Deteriorating Jon Ackroyd (LPA) 01274 433952
DESIGNATION: CONDITION: VULNERABILITY: SITE NAME: DESIGNATION: CONDITION: VULNERABILITY: SITE NAME: DESIGNATION: CONDITION: VULNERABILITY: SITE NAME: DESIGNATION: SITE NAME: DESIGNATION:	Apsley Crescent, Conservation Ard Poor Low Devonshire Park Conservation Ard Poor Low Great Horton Conservation Ard Very bad Low Heaton Estates Conservation Ard	, Manningham, Bradford ea, 15 LBs and Cliffe Castle, Keighley, Keighl ea, 10 LBs ea, 42 LBs, part in RPG grade II ea, 8 LBs	NEW ENTRY?: TREND: CONTACT: ey NEW ENTRY?: CONTACT: CONTACT: NEW ENTRY?: CONTACT: CONTACT: NEW ENTRY?: TREND: CONTACT:	No Deteriorating Jon Ackroyd (LPA) 01274 433952 No Deteriorating Jon Ackroyd (LPA) 01274 433952 No Deteriorating Jon Ackroyd (LPA) 01274 433952
DESIGNATION: CONDITION: VULNERABILITY: SITE NAME: DESIGNATION: CONDITION: VULNERABILITY: SITE NAME: DESIGNATION: CONDITION: VULNERABILITY: SITE NAME: DESIGNATION: CONDITION: VULNERABILITY: CONDITION: VULNERABILITY: CONDITION:	Apsley Crescent, Conservation Ard Poor Low Devonshire Park Conservation Ard Poor Low Great Horton Conservation Ard Very bad Low Heaton Estates Conservation Ard Poor	, Manningham, Bradford ea, 15 LBs and Cliffe Castle, Keighley, Keighl ea, 10 LBs ea, 42 LBs, part in RPG grade II ea, 8 LBs	NEW ENTRY?: TREND: CONTACT: ey NEW ENTRY?: CONTACT: CONTACT: NEW ENTRY?: CONTACT: CONTACT: NEW ENTRY?: TREND: CONTACT:	No Deteriorating Jon Ackroyd (LPA) 01274 433952 No Deteriorating Jon Ackroyd (LPA) 01274 433952 No Deteriorating Jon Ackroyd (LPA) 01274 433952 No Deteriorating Jon Ackroyd (LPA) 01274 433952
DESIGNATION: CONDITION: VULNERABILITY: SITE NAME: DESIGNATION: CONDITION: VULNERABILITY: SITE NAME: DESIGNATION: CONDITION: VULNERABILITY: SITE NAME: DESIGNATION: CONDITION: VULNERABILITY: SITE NAME: DESIGNATION: CONDITION: VULNERABILITY: SITE NAME: CONDITION: VULNERABILITY: CONDITION: VULNERABILITY: CONDITION: VULNERABILITY: CONDITION: CONDITION: VULNERABILITY: CONDITION: CONDITIO	Apsley Crescent, Conservation Ard Poor Low Devonshire Park Conservation Ard Poor Low Great Horton Conservation Ard Very bad Low Heaton Estates Conservation Ard Poor Low	, Manningham, Bradford ea, 15 LBs and Cliffe Castle, Keighley, Keighl ea, 10 LBs ea, 42 LBs, part in RPG grade II ea, 8 LBs	NEW ENTRY?: TREND: CONTACT: PUUUUUUUUUUUUUUUUUUUUUUUUUUUUUUUUUUUU	No Deteriorating Jon Ackroyd (LPA) 01274 433952 No Deteriorating Jon Ackroyd (LPA) 01274 433952 No Deteriorating Jon Ackroyd (LPA) 01274 433952 No Deteriorating Jon Ackroyd (LPA) 01274 433952

PRIORITY CATEGORIES

Immediate risk of further rapid deterioration or loss of fabric; no А

B Immediate risk of further rapid deterioration or loss of fabric; solution agreed.
 C Slow decay; no solution agreed.

 D Slow decay; solution agreed but F not yet implemented.
 E Under repair or in fair to good repair, but no user lidentified; or under threat of vacancy with no obvious new user (applicable only to buildings capable of beneficial use) use).

Repair scheme in progress and (where applicable) end use or user identified; or functionally redundant buildings with new use agreed but not yet implemented.

NOTE Last year's priority category is shown in brackets (otherwise, New Entry is noted).

- CA Conservation Area LB Listed Building LPA Local Planning Authon NP National Park RPG Registered Park and 0 SM Scheduled Monumen UA Unitary Authority WHS World Heritage Site
 - Conservation Area Listed Building Local Planning Authority National Park Registered Park and Garden Scheduled Monument

HERITAGE AT RISK 2018 / YORKSHIRE / BRADFORD

SITE NAME:	Little Horton Lane, Bradford, Trident		
DESIGNATION:	Conservation Area, 60 LBs	NEW ENTRY?:	No
CONDITION:	Poor	TREND:	Deteriorating
VULNERABILITY:	Low	CONTACT:	Jon Ackroyd (LPA) 01274 433952
SITE NAME:	North Park Road		
DESIGNATION:	Conservation Area, 12 LBs, part in RPG grade II	NEW ENTRY?:	No
CONDITION:	Very bad	TREND:	Deteriorating
VULNERABILITY:	Low	CONTACT:	Jon Ackroyd (LPA) 01274 433952
SITE NAME:	Southfield Square, Manningham, Bradford		
DESIGNATION:	Conservation Area, 6 LBs	NEW ENTRY?:	No
CONDITION:	Poor	TREND:	Deteriorating
VULNERABILITY:	Low	CONTACT:	Jon Ackroyd (LPA) 01274 433952
SITE NAME:	St Paul		
DESIGNATION:	Conservation Area, 18 LBs, part in RPG grade II	NEW ENTRY?:	No
CONDITION:	Very bad	TREND:	Deteriorating
VULNERABILITY:	Low	CONTACT:	Jon Ackroyd (LPA) 01274 433952
SITE NAME:	The Goitside, Bradford		
DESIGNATION:	Conservation Area, 5 LBs	NEW ENTRY?:	No
CONDITION:	Very bad	TREND:	Deteriorating
VULNERABILITY:	Low	CONTACT:	Jon Ackroyd (LPA) 01274 433952
SITE NAME:	Thornton		
DESIGNATION:	Conservation Area, 52 LBs	NEW ENTRY?:	No
CONDITION:	Very bad	TREND:	Deteriorating
VULNERABILITY:	Low	CONTACT:	Jon Ackroyd (LPA) 01274 433952

BRADFORD / KIRKLEES / LEEDS



SITE NAME:	Battle of Adwalton Moor, Drighlington	The out
DESIGNATION:	Registered Battlefield, LB grade II	con batt
CONDITION:	Generally satisfactory but with significant localised problems	Eng thes
VULNERABILITY:	High	
TREND:	Stable	
PRIORITY CATEGORY:	D (D)	
OWNER TYPE:	Private	
LIST ENTRY NUMBER:	1000000	Cor

e 1643 battle during the English Civil War on moorland tside Bradford in which some 14,000 men fought, gave ntrol of the north of England to the Royalists. The ttlefield faces various development pressures. Historic gland is advising Local Planning Authorities on managing ese issues through their respective Local Plans.

© Battlefields Trust

ntact: Jane Jackson 01904 601880

PRIORITY CATEGORIES

Immediate risk of further rapid deterioration or loss of fabric; no А

Е

- Immediate risk of further rapid deterioration or loss of fabric; solution agreed but not yet В implemented.
- C Slow decay; no solution agreed.

D Slow decay; solution agreed but F not yet implemented.

Under repair or in fair to good repair, but no user identified; or under threat of vacancy with no obvious new user (applicable only to buildings capable of beneficial use).

Repair scheme in progress and (where applicable) end use or user identified; or functionally redundant buildings with new use agreed but not yet implemented.

NOTE Last year's priority category is shown in brackets (otherwise, New Entry is noted).

ABBREVIATIONS

- CA LB
- LPA
- Conservation Area Listed Building Local Planning Authority National Park NP RPG
 - Registered Park and Garden Scheduled Monument
- SM

UA Unitary Authority WHS World Heritage Site

CALDERDALE



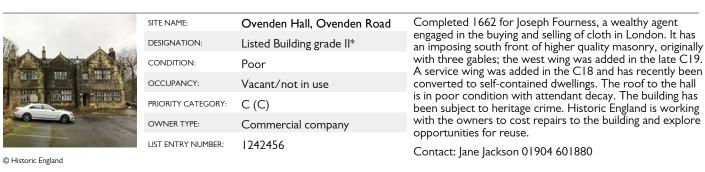
SITE NAME:	Former boiler house and attached chimney to north of Old Lane Mill, Old Lane	Boiler house and integral chimney of 1827 to 1828, built to serve Old Lane Mill which is the oldest and largest surviving example of a multi-storey, steam-powered, iron-framed
DESIGNATION:	Listed Building grade II*	textile mill in Halifax. Not in use and in poor repair.
CONDITION:	Very bad	
OCCUPANCY:	Vacant/not in use	
PRIORITY CATEGORY:	C (C)	
OWNER TYPE:	Private	
LIST ENTRY NUMBER:	1272533	Contact: Zoe Kemp 01904 601911

© Historic England



SITE NAME:	Old Lane Mill, Old Lane, Rawson's Mill, Old Lane	Worsted mill of 1825 to 1828, the oldest and largest surviving example of a multi-storey, steam-powered, iron-
DESIGNATION:	Listed Building grade II*	framed textile mill in Halifax. Unoccupied and in poor repair. This site has been subject to heritage crime.
CONDITION:	Poor	
OCCUPANCY:	Vacant/not in use	
PRIORITY CATEGORY:	C (C)	
OWNER TYPE:	Private	
LIST ENTRY NUMBER:	1244144	Contact: Zoe Kemp 01904 601911

© Historic England



 SITE NAME:	Scout Hall, Lee Lane, Halifax	Late C17 house. Part has been repaired and converted and
DESIGNATION:	Listed Building grade II*	is occupied as a dwelling. The remainder is undergoing conversion, but work is not complete.
CONDITION:	Fair	
OCCUPANCY:	Part occupied/part in use	
PRIORITY CATEGORY:	F (F)	
OWNER TYPE:	Private	
LIST ENTRY NUMBER:	1203783	Contact: Jane Jackson 01904 601880

© Historic England

© Historic England



1	SITE NAME:	Former lock-up, 121, Keighley Road, Illingworth, Halifax	Located on the north side of the A629 Halifax to Keighley Road, the lock-up is a small two-storey building of coursed
	DESIGNATION: Listed Building grade II*	sandstone walls and stone slate roof, dating to 1823. The building is vacant. The roof covering and roof drainage is in	
	CONDITION:	Very bad	very poor condition. North Halifax Historic Buildings Preservation Trust is in the process of acquiring the
	OCCUPANCY:	CUPANCY: Vacant/not in use	building under asset transfer from the Local Authority. A condition survey and options appraisal has been complete with a grant from the Architectural Heritage Fund and a
	PRIORITY CATEGORY:		
	OWNER TYPE:Local authorityLIST ENTRY NUMBER:1314017	schedule of repair works has been developed with a grant from Historic England.	
		Contact: Zoe Kemp 01904 601911	

PRIORITY CATEGORIES

- Immediate risk of further rapid deterioration or loss of fabric; no А
- solution agreed. Immediate risk of further rapid deterioration or loss of fabric; В solution agreed but not yet implemented.
- C Slow decay; no solution agreed.
- Slow decay; solution agreed but F not yet implemented.

D

Е

Under repair or in fair to good repair, but no user identified; or under threat of vacancy with no obvious new user (applicable only to buildings capable of beneficial use)

Repair scheme in progress and (where applicable) end use or user identified; or functionally redundant buildings with new use agreed but not yet implemented.

NOTE Last year's priority category is shown in brackets (otherwise, New Entry is noted).

- CA
- LB LPA
- Conservation Area Listed Building Local Planning Authority National Park NP
- RPG Registered Park and Garden Scheduled Monument
- SM UA WHS
 - Unitary Authority World Heritage Site

HERITAGE AT RISK 2018 / YORKSHIRE / CALDERDALE

LIST ENTRY NUMBER:

LIST ENTRY NUMBER:

D

Е

1133848

1133808



SITE NAME: Double aisled barn to north west of Kirklees Priory Gatehouse, Kirklees Park, Brighouse Listed Building grade I, RPG DESIGNATION: grade II CONDITION: Fair OCCUPANCY: Part occupied/part in use PRIORITY CATEGORY: C (C) OWNER TYPE: Private

Aisled barn. One of the farm buildings of the former Priory, with a CI5 timber frame, later stone-clad. The north east corner of stables and the north threshing porch appear to be unstable. The roof of the stables is in poor condition. Some maintenance has been carried out.

Contact: Giles Proctor 01904 601981

Contact: Giles Proctor 01904 601981

© Historic England



	SITE NAME:	Home Farm Building No. 6, Kirklees Park, Brighouse	Early C17 cowhouse and a two cell house, possibly originally slaughter house. The east gable wall and the roof
	DESIGNATION:	Listed Building grade II*, RPG grade II	have partially collapsed and have been partly dismantled.
	CONDITION:	Very bad	
	OCCUPANCY:	Vacant/not in use	
	PRIORITY CATEGORY:	A (A)	
der.	OWNER TYPE:	Private	
	LIST ENTRY NUMBER:	1133805	Contact: Giles Proctor 01904 601981

Aisled barn, early C16, encased in stone during the early to SITE NAME: L-shaped aisled barn, Kirklees mid-C17. An area of roof is missing to north and there is Park, Brighouse some timber decay to the frame. Some maintenance has Listed Building grade II*, RPG been undertaken. DESIGNATION: grade II CONDITION: Fair OCCUPANCY: Vacant/not in use PRIORITY CATEGORY: C (C) OWNER TYPE: Private

© Historic England

© Historic England



SITE NAME:	Malthouse, Kirklees Park, Brighouse	Malthouse, late C17, forming part of a farm complex. The building is in a stable condition.
DESIGNATION:	Listed Building grade I, RPG grade II	
CONDITION:	Fair	
OCCUPANCY:	Vacant/not in use	
PRIORITY CATEGORY:	C (C)	
OWNER TYPE:	Private	
LIST ENTRY NUMBER:	1133809	Contact: Giles Proctor 01904 601981

© Historic England



SITE NAME:	Broad Bottom Old Hall, Mytholmroyd, Hebden Royd	A rare and important example of an aisled timber-framed open hall dating to 1464 and encased in stone in late-C16.
DESIGNATION:	Listed Building grade II*	Watertight but vacant for some years and vulnerable to decay without a sustaining use. Old Hall was probably built
CONDITION:	Fair	for the Draper family, who were cloth merchants. The estate is typical of the post-medieval economy of the
OCCUPANCY:	Vacant/not in use	Calder valley combining small-scale farming with textile
PRIORITY CATEGORY:	D (C)	production. Tree ring dating and a historical and architectural survey has been completed. A project
OWNER TYPE:	Private	development grant for Heritage at Risk has been offered.
LIST ENTRY NUMBER:	1279330	Contact: Zoe Kemp 01904 601911

© Historic England

PRIORITY CATEGORIES

- Immediate risk of further rapid deterioration or loss of fabric; no А
- solution agreed. Immediate risk of further rapid deterioration or loss of fabric; В solution agreed but not yet implemented.
- С Slow decay; no solution agreed.
- Slow decay; solution agreed but F not yet implemented.
- Under repair or in fair to good repair, but no user identified; or under threat of vacancy with no obvious new user (applicable only to buildings capable of beneficial use)

Repair scheme in progress and (where applicable) end use or user identified; or functionally redundant buildings with new use agreed but not yet implemented.

NOTE Last year's priority category is shown in brackets (otherwise, New Entry is noted).

- CA
- LB I PA
- Conservation Area Listed Building Local Planning Authority National Park NP
- RPG Registered Park and Garden Scheduled Monument
- SM ŬA
- Unitary Authority World Heritage Site WHS

HERITAGE AT RISK 2018 / YORKSHIRE / CALDERDALE

	SITE NAME:	Barn to north west of Greenwood Lee, Widdop Road, Heptonstall	Late CI6 aisled barn. Major failure of roof structure and loss of roof covering. Some temporary holding repairs have been undertaken.
	DESIGNATION:	Listed Building grade II*	
	CONDITION:	Very bad	
and the second	OCCUPANCY:	Vacant/not in use	
© Historic England	PRIORITY CATEGORY:	C (C)	
	OWNER TYPE:	Private	
	LIST ENTRY NUMBER:	1265719	Contact: Nicola Brown 01904 601985



	SITE NAME:	Wainsgate Baptist Church, Wainsgate Lane, Hebden Bridge, Wadsworth	Former chapel with attached Sunday school and minister's house dating from 1859. The chapel is now wind and wate tight following grant-aided repairs but the interior remains
	DESIGNATION:	Listed Building grade II*	in very poor condition following prolonged and extensive water ingress and this is limiting the use of the building.
	CONDITION:	Poor	
	OCCUPANCY:	Part occupied/part in use	
	PRIORITY CATEGORY:	C (C)	
	OWNER TYPE:	Charity (heritage)	
	LIST ENTRY NUMBER:	1227399	Contact: Nicola Brown 01904 601985



	SITE NAME:	Church of St Thomas Charlestown, St Thomas Street, Halifax	A Victorian church, prominently located above Halifax. The roof slates and rainwater goods are in poor condition and the stonework is deteriorating.
	DESIGNATION:	Listed Place of Worship grade II	
	CONDITION:	Poor	
	PRIORITY CATEGORY:	C (C)	
	OWNER TYPE:	Religious organisation	
	LIST ENTRY NUMBER:	1254025	Contact: Zoe Kemp 01904 601911

© Historic England

© Historic England

The state in	I
THE REAL	
	I
	•
	I

SITE NAME:	Church of St Peter, Town Gate, Halifax	Church of 1763 to 1766 in the Classical style, based or design for the Church of the Holy Trinity, Leeds. The building incorporates a page with massive composite
DESIGNATION:	Listed Place of Worship grade I	building incorporates a nave with massive composite columns and horseshoe gallery, north organ chamber and
CONDITION:	Poor	vestry, apsidal sanctuary and three-stage west tower. The finely decorated interior is particularly noteworthy and
PRIORITY CATEGORY:	C (C)	includes Royal Arms dated 1766 flanked by four cartouches
OWNER TYPE:	Religious organisation	with coats of arms by Guiseppe Cortese, the Ten Commandments and relief figures of Moses and Jesus.
LIST ENTRY NUMBER:	1313775	Water ingress is causing damage to the finishes and decorations.

© Historic England



SITE NAME:	Church of St Paul, Queen's Road, King Cross	Large parish church of 1911 to 1912 in the free- Perpendicular style by Sir Charles Nicholson. The church
comprises		comprises a three-stage west tower; nave with aisles and porches; chancel with chapel, vestries and an organ
CONDITION:	Poor	chamber with a south-west bellcote turret. Masonry is in very poor condition, particularly to the tower which suffers
PRIORITY CATEGORY:	D (D)	extensive water ingress. Tower roof is also poor. A
OWNER TYPE:	Religious organisation	Heritage Lottery Fund Grants for Places of Worship Project Development grant was accepted in 2017.
LIST ENTRY NUMBER:	1258113	Contact: Zoe Kemp 01904 601911

© Historic England

PRIORITY CATEGORIES

- Immediate risk of further rapid deterioration or loss of fabric; no А
- Immediate risk of further rapid deterioration or loss of fabric; solution agreed but not yet В implemented.
- C Slow decay; no solution agreed.

 D Slow decay; solution agreed but F not yet implemented.
 E Under repair or in fair to good repair, but no user latentified; or under threat of vacancy with no obvious new user (applicable only to buildings capable of beneficial use) use).

Repair scheme in progress and (where applicable) end use or user identified; or functionally redundant buildings with new use agreed but not yet implemented.

NOTE Last year's priority category is shown in brackets (otherwise, New Entry is noted).

Contact: Zoe Kemp 01904 601911

- CA LB LPA NP RPG SM
- Conservation Area Listed Building Local Planning Authority National Park Registered Park and Garden Scheduled Monument
- UA Unitary Authority WHS World Heritage Site

HERITAGE AT RISK 2018 / YORKSHIRE / CALDERDALE

	SITE NAME:	Christ Church, Church Lane, Mount Pellon	Large Gothic Revival Commissioners' Church built in 1853 to 1854. Roofs and rainwater goods are in poor condition
	DESIGNATION:	Listed Place of Worship grade II	and structural issues are affecting the south arcade. A Heritage Lottery Fund Grants for Places of Worship Repair
	CONDITION:	Poor	grant has been accepted in 2018.
	PRIORITY CATEGORY:	D (D)	
	OWNER TYPE:	Religious organisation	
1 1 1 1 h	LIST ENTRY NUMBER:	1313998	Contact: Zoe Kemp 01904 601911

© Historic England

159 100

Tool of the second

	SITE NAME:	Church of St James, Church Lane, Hebden Royd	Early C19 Gothic church, with additions by Richard Norman Shaw. The north slope of the roof was re-covered
	DESIGNATION:	Listed Place of Worship grade II	in 2016 with the support of a Heritage Lottery Fund Gra for Places of Worship. A further grant has been offered f
	CONDITION:	Poor	project development leading to the recovering of the south roof slope.
	PRIORITY CATEGORY:	D (C)	
	OWNER TYPE:	Religious organisation	
	LIST ENTRY NUMBER:	1229139	Contact: Giles Proctor 01904 601981

© Historic England

	SITE NAME:	Church of St Michael and All Angels, Burnley Road, Todmorden	A Gothic/Tudor Revival church dating to 1902 with embattled west tower and octagonal spire. The buildir constructed from hammer-dressed stone with ashlar
the state	DESIGNATION:	Listed Place of Worship grade II	dressings. A phase of work supported by a Heritage Lottery Fund Grant for Places of Worship has been
THE PART	CONDITION:	Poor	completed, but further work is required to the vestry a south aisle roofs and the tower.
	PRIORITY CATEGORY:	C (C)	south also roots and the tower.
	OWNER TYPE:	Religious organisation	
	LIST ENTRY NUMBER:	1133755	Contact: Giles Proctor 01904 601981

© Historic England

DesignationCamp at Kinkees rankDesignationScheduled Monument, LB grade II, RPG grade IILIST ENTRY NUMBER:1005806CONDITION:Generally unsatisfactory with major localised problemsTREND:DecliningPRINCIPAL VULNERABILITY:Scrub/tree growthNEW ENTRY:NoOWNER TYPE:PrivateCONTACT:Nicola Brown 01904 601985STE NAME:Mill gas plant, Shaw Lodge MillsUST ENTRY NUMBER:1005783DESIGNATION:Scheduled MonumentUST ENTRY NUMBER:1005783CONDITION:Generally unsatisfactory with major localised problemsTREND:DecliningCONDITION:CollapseNEW ENTRY:NoOWNER TYPE:PrivateCONTACT:Nicola Brown 01904 601985STE NAME:Ventilation chimney and furnace house 260m south FrankNew ENTRY:NoOWNER TYPE:Scheduled Monument, part in RPG grade IIUST ENTRY NUMBER:1017655Scheduled Monument, part in RPG grade IIUST ENTRY NUMBER:1017655CONDITION:Generally unsatisfactory with major localised problemsTREND:DecliningSTE NAME:Ventilation chimney and furnace house 260m south F Park FarmISTE ENTRY NUMBER:1017655CONDITION:Generally unsatisfactory with major localised problemsTREND:DecliningCONDITION:CollapseNEW ENTRY:No				
CONDITION:Generally unsatisfactory with major localised problemsTREND:DecliningRINCIPAL VULNERABILITY:Scrub/tree growthNEW ENTRY:NoOWNER TYPE:PrivateCONTACT:Nicola Brown 01904 601985SITE NAME:Mill gas plant, Shaw Lodge MillsISTENTRY NUMBER:1005783DESIGNATION:Scheduled MonumentLIST ENTRY NUMBER:1005783conDITION:Generally unsatisfactory with major localised problemsTREND:DecliningRINCIPAL VULNERABILITY:CollapseNEW ENTRY:Noowner TYPE:PrivateCollapseNEW ENTRY:Nicola Brown 01904 601985SITE NAME:Ventilation chimney and furnace house 260m southStre NATCT:Nicola Brown 01904 601985SITE NAME:Ventilation chimney and furnace house 260m southStre NATRY NUMBER:1017655DESIGNATION:Scheduled Monument, part in RPG grade IIUST ENTRY NUMBER:1017655CONDITION:Generally unsatisfactory with major localised problemsTREND:DecliningCONDITION:CollapseNEW ENTRY:No	SITE NAME:	Camp at Kirklees Park		
PRINCIPAL VULNERABILITY:Scrub/tree growthNEW ENTRY:NoOWNER TYPE:PrivateCONTACT:Nicola Brown 01904 601985SITE NAME:Mill gas plant, Shaw Lodge MillsUST ENTRY NUMBER:1005783DESIGNATION:Scheduled MonumentLIST ENTRY NUMBER:1005783CONDITION:Generally unsatisfactory with major localised problemsNEW ENTRY:NoPRINCIPAL VULNERABILITY:CollapseNEW ENTRY:NoOWNER TYPE:PrivateCollapseNEW ENTRY:NoSITE NAME:Ventilation chinney and furnace house 260m southSouth Contact:1017655SITE NAME:Scheduled Monument, part in RPG grade IIUST ENTRY NUMBER:1017655CONDITION:Generally unsatisfactory with major localised problemsINE ENTRY NUMBER:1017655SITE NAME:Contact:DecliningDecliningOWNER TYPE:CollapseNEW ENTRY:NoSITE NAME:Contact:Stentary NUMBER:1017655CONDITION:Generally unsatisfactory with major localised problemsTREND:DecliningCONDITION:CollapseNEW ENTRY:No	DESIGNATION:	Scheduled Monument, LB grade II, RPG grade II	LIST ENTRY NUMBER:	1005806
OWNER TYPE:PrivatePrivateCONTACT:Nicola Brown 01904 601985SITE NAME:Mill gas plant, Shaw Lodge MillsIST ENTRY NUMBER1005783DESIGNATION:Scheduled MonumentIST ENTRY NUMBER1005783CONDITION:Generally unsatisfactory with major localised problemsTREND:DecliningPRINCIPAL VULNERABILITY:CollapseNEW ENTRY?:NoOWNER TYPE:PrivateCollapseCONTACT:Nicola Brown 01904 601985SITE NAME:Ventilation chimney and furnace house 260m sout- FarkTDESIGNATION:Scheduled Monument, part in RPG grade IIIST ENTRY NUMBER1017655CONDITION:Generally unsatisfactory with major localised problemsTREND:DecliningCONDITION:CollapseITEND:DecliningCondition:CollapseIST ENTRY NUMBER:1017655Condition:CollapseITEND:DecliningCondition:CollapseNEW ENTRY:No	CONDITION:		TREND:	Declining
SITE NAME:Mill gas plant, Shaw Lodge MillsDESIGNATION:Scheduled MonumentLIST ENTRY NUMBER:1005783CONDITION:Generally unsatisfactory with major localised problemsTREND:DecliningPRINCIPAL VULNERABILITY:CollapseNEW ENTRY?:NoOWNER TYPE:PrivateContact:Nicola Brown 01904 601985SITE NAME:Ventilation chimney and furnace house 260m southVertDESIGNATION:Scheduled Monument, part in RPG grade IILIST ENTRY NUMBER:1017655CONDITION:Generally unsatisfactory with major localised problemsTREND:DecliningCONDITION:CollapseLIST ENTRY NUMBER:1017655CONDITION:CollapseReenrally unsatisfactory with major localised problemsTREND:DecliningCONDITION:CollapseNEW ENTRY?:NoRINCIPAL VULNERABILITY:CollapseNEW ENTRY?:No	PRINCIPAL VULNERABILITY:	Scrub/tree growth	NEW ENTRY?:	No
DESIGNATION:Scheduled MonumentLIST ENTRY NUMBER:1005783CONDITION:Generally unsatisfactory with major localised problemsTREND:DecliningPRINCIPAL VULNERABILITY:CollapseNEW ENTRY?:NoOWNER TYPE:PrivateContact:Nicola Brown 01904 601985SITE NAME:Ventilation chimney and furnace house 260m south - Fark FarmNicola Brown 01904 601985DESIGNATION:Scheduled Monument, part in RPG grade IILIST ENTRY NUMBER:1017655CONDITION:Generally unsatisfactory with major localised problemsTREND:DecliningCONDITION:CollapseNEW ENTRY?:No	OWNER TYPE:	Private	CONTACT:	Nicola Brown 01904 601985
CONDITION:Generally unsatisfactory with major localised problemsTREND:DecliningPRINCIPAL VULNERABILITY:CollapseNEW ENTRY?:NoOWNER TYPE:PrivateCoNTACT:Nicola Brown 01904 601985SITE NAME:Ventilation chimney and furnace house 260m south - Fark south of the statisticatory with major localised problemsIIST ENTRY NUMBER:1017655DESIGNATION:Scheduled Monument, part in RPG grade IIIIST ENTRY NUMBER:1017655CONDITION:Generally unsatisfactory with major localised problemsTREND:DecliningPRINCIPAL VULNERABILITY:CollapseNew ENTRY?:No	SITE NAME:	Mill gas plant, Shaw Lodge Mills		
PRINCIPAL VULNERABILITY:CollapseNEW ENTRY?:NoOWNER TYPE:PrivateCONTACT:Nicola Brown 01904 601985SITE NAME:Ventilation chimney and furnace house 260m south of Park FarmNoDESIGNATION:Scheduled Monument, part in RPG grade IIUIST ENTRY NUMBER:1017655CONDITION:Generally unsatisfactory with major localised problemsTREND:DecliningPRINCIPAL VULNERABILITY:CollapseNEW ENTRY?:No	DESIGNATION:	Scheduled Monument	LIST ENTRY NUMBER:	1005783
OWNER TYPE:PrivateCONTACT:Nicola Brown 01904 601985SITE NAME:Ventilation chimney and furnace house 260m south of Park FarmDESIGNATION:Scheduled Monument, part in RPG grade IIUST ENTRY NUMBER:1017655CONDITION:Generally unsatisfactory with major localised problemsTREND:DecliningPRINCIPAL VULNERABILITY:CollapseNEW ENTRY?:No	CONDITION:		TREND:	Declining
SITE NAME: Ventilation chimney and furnace house 260m south of Park Farm DESIGNATION: Scheduled Monument, part in RPG grade II LIST ENTRY NUMBER: 1017655 CONDITION: Generally unsatisfactory with major localised problems TREND: Declining PRINCIPAL VULNERABILITY: Collapse NEW ENTRY?: No	PRINCIPAL VULNERABILITY:	Collapse	NEW ENTRY?:	No
DESIGNATION: Scheduled Monument, part in RPG grade II LIST ENTRY NUMBER: 1017655 CONDITION: Generally unsatisfactory with major localised problems TREND: Declining PRINCIPAL VULNERABILITY: Collapse NEW ENTRY?: No	OWNER TYPE:	Private	CONTACT:	Nicola Brown 01904 601985
CONDITION: Generally unsatisfactory with major localised problems TREND: Declining PRINCIPAL VULNERABILITY: Collapse NEW ENTRY?: No	SITE NAME:	Ventilation chimney and furnace house 260m south	of Park Farm	
problems rend: Declining PRINCIPAL VULNERABILITY: Collapse NEW ENTRY?: No	DESIGNATION:	Scheduled Monument, part in RPG grade II	LIST ENTRY NUMBER:	1017655
	CONDITION:		TREND:	Declining
OWNER TYPE: Private CONTACT: Nicola Brown 01904 601985	PRINCIPAL VULNERABILITY:	Collapse	NEW ENTRY?:	No
	OWNER TYPE:	Private	CONTACT:	Nicola Brown 01904 601985

PRIORITY CATEGORIES

Immediate risk of further rapid deterioration or loss of fabric; no А

- Immediate risk of further rapid deterioration or loss of fabric; solution agreed but not yet В implemented.
- C Slow decay; no solution agreed.

 D Slow decay; solution agreed but F not yet implemented.
 E Under repair or in fair to good repair, but no user identified; or under threat of vacancy with no obvious new user (applicable only to buildings capable of beneficial use) use).

Repair scheme in progress and (where applicable) end use or user identified; or functionally redundant buildings with new use agreed but not yet implemented.

NOTE Last year's priority category is shown in brackets (otherwise, New Entry is noted).

- CA Conservation Area LB Listed Building LPA Local Planning Authon NP National Park RPG Registered Park and 0 SM Scheduled Monumen UA Unitary Authority WHS World Heritage Site
 - Conservation Area Listed Building Local Planning Authority National Park Registered Park and Garden Scheduled Monument

HERITAGE AT RISK 2018 / YORKSHIRE / CALDERDALE / KIRKLEES

	(ISTAILE / CAEDENDALE / KINKEELS		
SITE NAME:	Cairnfield on Ringstone Edge Moor, 240m south west of Clay House, Ripponden		
DESIGNATION:	Scheduled Monument	LIST ENTRY NUMBER:	1018560
CONDITION:	Generally unsatisfactory with major localised problems	TREND:	Declining
PRINCIPAL VULNERABILITY:	Arable ploughing	NEW ENTRY?:	No
OWNER TYPE:	Private	CONTACT:	Nicola Brown 01904 601985
SITE NAME:	Ring cairn known as the Ring of Stones on Ringsto Ripponden	ne Edge Moor, 800	m south of Upper Gosling Royd,
DESIGNATION:	Scheduled Monument	LIST ENTRY NUMBER:	1018559
CONDITION:	Generally satisfactory but with significant localised problems	TREND:	Unknown
PRINCIPAL VULNERABILITY:	Arable clipping	NEW ENTRY ?:	No
OWNER TYPE:	Private	CONTACT:	Nicola Brown 01904 601985
SITE NAME:	Akroydon		
DESIGNATION:	Conservation Area, 27 LBs	NEW ENTRY ?:	No
CONDITION:	Poor	TREND:	Deteriorating
VULNERABILITY:	Medium	CONTACT:	Kate Peach (LPA) 01422 392265
SITE NAME:	Elland		
DESIGNATION:	Conservation Area, 20 LBs	NEW ENTRY?:	No
CONDITION:	Very bad	TREND:	Unknown
VULNERABILITY:	Low	CONTACT:	Kate Peach (LPA) 01422 392265
SITE NAME:	Mytholmroyd, Hebden Royd		
DESIGNATION:	Conservation Area, 23 LBs	NEW ENTRY?:	No
CONDITION:	Poor	TREND:	Deteriorating
VULNERABILITY:	Medium	CONTACT:	Kate Peach (LPA) 01422 392265

KIRKLEES

	SITE NAME:	Former Huddersfield Infirmary	Huddersfield's first infirmary was opened in 1831 to designs
	DESIGNATION:	Listed Building grade II*, CA	by architect John Oates. It was built in response to concerns about industrial accidents and funded by public
	CONDITION:	Poor	donations. Originally set in landscaped gardens, its grand entrance was modelled on a Greek temple. Through later
TIN	OCCUPANCY:	Vacant/not in use	additions, its accommodation grew from 20 beds to 85 by
	PRIORITY CATEGORY:	C (New entry)	1885. It was last in use as a college. The roof is leaking significantly causing damage to the roof structure, walls and
100	OWNER TYPE:	Commercial company	interior. The building has been subject to heritage crime. Its re-use forms part of a major mixed use development
1000	LIST ENTRY NUMBER:	1228645	proposal, Trinity West.
			Contact: Jane Jackson 01904 601880

© Historic England

© Historic England

		A
	Hitte R	
84'8		

Е

use).

SITE NAME:	New House Hall, Newhouse Road	Built by Thomas Brooke in c1550, the hall range and solar wing were altered in C17 by later generations of the
DESIGNATION:	Listed Building grade II*	Brooke family and the east wing was rebuilt in 1865 and refronted in 1903. The oldest part of the hall was
CONDITION:	Very bad	extensively damaged by a fire in April 2017. Since that time the owners, with the advice of Historic England, have
OCCUPANCY:	Vacant/not in use	commenced repair.
PRIORITY CATEGORY:	F (B)	
OWNER TYPE:	Private	
LIST ENTRY NUMBER:	1279156	Contact: Giles Proctor 01904 601981

PRIORITY CATEGORIES

- Immediate risk of further rapid deterioration or loss of fabric; no А
- solution agreed. Immediate risk of further rapid deterioration or loss of fabric; В solution agreed but not yet implemented.
- C Slow decay; no solution agreed.
- D Slow decay; solution agreed but F not yet implemented.

Under repair or in fair to good repair, but no user identified; or under threat of vacancy with no obvious new user (applicable only to buildings capable of beneficial

Repair scheme in progress and (where applicable) end use or user identified; or functionally redundant buildings with new use agreed but not yet implemented.

NOTE Last year's priority category is shown in brackets (otherwise, New Entry is noted).

- CA LB
- LPA
- Conservation Area Listed Building Local Planning Authority National Park
- NP RPG Registered Park and Garden Scheduled Monument
- SM
- UA Unitary Authority WHS World Heritage Site

1. 1.16	SITE NAME:	Poilor house orgine house	An early C19 mill complex, with some later C19
R II KANNE	SITE NAME:	Boiler house, engine house, rope race, water tower and powerhouse at Westwood Mills, Lowestwood Lane, Linthwaite, Huddersfield	An early CT9 mill complex, with some later CT9 alterations. Buildings include former scribbling, carding and fulling mill, office, warehouse, workshops, boiler and engine house. Interiors and roofs stripped for refurbishment. Part lacks roof covering.
	DESIGNATION:	Listed Building grade II*, CA	
	CONDITION:	Very bad	
	OCCUPANCY:	Vacant/not in use	
) Historic England	PRIORITY CATEGORY:	A (A)	
	OWNER TYPE:	Commercial company	
	LIST ENTRY NUMBER:	1271263	Contact: Jane Jackson 01904 601880
la com	SITE NAME:	Mill Dam at Westwood Mills, Lowestwood Lane, Linthwaite, Huddersfield	An early C19 mill complex, with some later C19 alterations. Buildings include former scribbling, carding and fulling mill, office, warehouse, workshops, boiler and engine
	DESIGNATION:	Listed Building grade II*, CA	house. Interiors and roofs stripped for refurbishment. Part lacks roof covering.
	CONDITION:	Poor	-
	OCCUPANCY:	Vacant/not in use	
	PRIORITY CATEGORY:	A (A)	
	OWNER TYPE:	Commercial company	
© Historic England	LIST ENTRY NUMBER:	1271264	Contact: Jane Jackson 01904 601880
	SITE NAME:	North Range at Westwood Mills, Lowestwood Lane, Linthwaite, Huddersfield	An early C19 mill complex with some later C19 alterations Buildings include former scribbling, carding, and fulling mill, office, warehouse workshops, boiler and engine house.
	DESIGNATION:	Listed Building grade II*, CA	Interiors and roofs stripped for refurbishment. Part lacks roof covering.
	CONDITION:	Very bad	5
	OCCUPANCY:	Vacant/not in use	
A HAR STREAM	PRIORITY CATEGORY:	A (A)	
	OWNER TYPE:	Commercial company	
D Historic England	LIST ENTRY NUMBER:	1216965	Contact: Jane Jackson 01904 601880
THE FLERE	SITE NAME:	Offices and workshop ranges at Westwood Mills, Lowestwood Lane, Linthwaite, Huddersfield	An early C19 mill complex, with some later C19 alterations. Buildings include former scribbling, carding and fulling mill, office, warehouse, workshops, boiler and engine
II IN THE TRANS	DESIGNATION:	Listed Building grade II*, CA	house. Interiors and roofs stripped for refurbishment. Part lacks roof covering.
	CONDITION:	Very bad	0
	OCCUPANCY:	Vacant/not in use	
	PRIORITY CATEGORY:	A (A)	
and the second se	OWNER TYPE:	Commercial company	



	OCCUPANCY:	Vacant/not in use			
	PRIORITY CATEGORY:	A (A)			
1	OWNER TYPE:	Commercial company			
	LIST ENTRY NUMBER:	1217132	Contact: Jane Jackson 01904 601880		
A STATE	SITE NAME: DESIGNATION:	West Block at Westwood Mills, Lowestwood Lane, Linthwaite, Huddersfield	An early C19 mill complex, with some later C19 alterations. Buildings include former scribbling, carding and fulling mill, office, warehouse, workshops, boiler and engine		
		Listed Building grade II*, CA	house. Interiors and roofs stripped for refurbishment. Part lacks roof covering.		
	CONDITION:	Very bad			
CONT OF	OCCUPANCY: Vacant/not in use				
ALL STATE	PRIORITY CATEGORY:	A (A)			

© Historic England

PRIORITY CATEGORIES

- A Immediate risk of further rapid deterioration or loss of fabric; no
- Immediate risk of further rapid deterioration or loss of fabric; solution agreed but not yet В implemented.
- C Slow decay; no solution agreed.
- Slow decay: solution agreed but F not yet implemented. Under repair or in fair to good repair, but no user identified; or under threat of vacancy with no obvious new user (applicable only to buildings capable of beneficial use) D Е use).

OWNER TYPE:

LIST ENTRY NUMBER:

Repair scheme in progress and (where applicable) end use or user identified; or functionally redundant buildings with new use agreed but not yet implemented.

Commercial company

1216966

NOTE Last year's priority category is shown in brackets (otherwise, New Entry is noted).

Contact: Jane Jackson 01904 601880

ABBREVIATIONS

- CA LB LPA NP RPG SM UA WHS

 - Conservation Area Listed Building Local Planning Authority National Park Registered Park and Garden Scheduled Monument

 - Unitary Authority World Heritage Site

	SITE NAME:	Hopton Congregational Church, Calder Road, Mirfield	Former church and attached school buildings to rear dated 1829. Largely unaltered and retaining box pews in the bod
	DESIGNATION:	Listed Building grade II*	of the church and original windows throughout. Water penetration has resulted in patches of timber decay and a
	CONDITION:	Fair	failing roof truss. Planning Permission granted for enabling development subject to a Section 106 agreement over phasing of repair work to the church. Some repairs to roc
	OCCUPANCY:	Vacant/not in use	
	PRIORITY CATEGORY:	D (D)	already carried out.
	OWNER TYPE:	Private	
ric England	LIST ENTRY NUMBER:	1134675	Contact: Zoe Kemp 01904 601911

SITE NAME:	Christ Church, Church Lane, Batley and Liversedge	1812 to 1816 by Thomas Taylor of Leeds. Gothic in style with west tower. Roofs are in poor repair. Repairs to
DESIGNATION:	Listed Place of Worship grade II	tower completed with a Heritage Lottery Fund and Historic England Repair Grant for Places of Worship. A
CONDITION:	Poor	further phase of work to repair the north elevation is required.
PRIORITY CATEGORY: C (C)		
OWNER TYPE:	Religious organisation	
LIST ENTRY NUMBER:	1313710	Contact: Zoe Kemp 01904 601911
	DESIGNATION: CONDITION: PRIORITY CATEGORY: OWNER TYPE:	Batley and Liversedge DESIGNATION: Listed Place of Worship grade II CONDITION: Poor PRIORITY CATEGORY: C (C) OWNER TYPE: Religious organisation

© Historic England


© Histori

	SITE NAME:	Church of St Peter, Kirkgate, Huddersfield	The present church is the third to have stood on the site and was built in 1836. The internal plaster work, roofs an masonry to the north elevation have recently been repaired with funding from a Heritage Lottery Fund and Historic England Repair Grant for Places of Worship. A Heritage Lottery Fund Grants for Places of Worship Rep. grant to repair masonry and glazing was accepted in 2018
	DESIGNATION:	Listed Place of Worship grade II*, CA	
	CONDITION:	Poor	
	PRIORITY CATEGORY:	D (D)	
	OWNER TYPE:	Religious organisation	
	LIST ENTRY NUMBER:	1134977	Contact: Zoe Kemp 01904 601911

© Historic England

	SITE NAME:	Church of St Stephen, Lidget Street, Huddersfield	Building of 1829 by John Oates of Halifax in Gothic style. Tower roof, masonry, rainwater goods and drainage in
	DESIGNATION:	Listed Place of Worship grade II	poor condition. Repair works to the tower and south porch were carried out in 2015 with funding from the
	CONDITION:	Poor	Heritage Lottery Fund Grants for Places of Worship scheme. A further phase of repair is required to return the
	PRIORITY CATEGORY:	C (C)	church to good condition. An unsuccessful application to
	OWNER TYPE:	Religious organisation	Heritage Lottery Fund's Grants for Places of Worship scheme was made in 2017.
Car H	LIST ENTRY NUMBER:	1134994	Contact: Zoe Kemp 01904 601911

© Historic England



SITE NAME:	Church of St Thomas, Manchester Road, Huddersfield	Church of 1857 to 1859 by Sir George Gilbert Scott. Roofs and tower masonry in poor condition. North and south
DESIGNATION:	Listed Place of Worship grade II*	roof slopes have now been successfully repaired with two phases of funding from the Heritage Lottery Fund and
CONDITION:	Poor	Historic England Repair Grants for Places of Worship scheme and the Heritage Lottery Fund Grants for Places of
PRIORITY CATEGORY:	C (C)	Worship scheme. However, a further phase of repair is
OWNER TYPE:	Religious organisation	needed to return the tower to good condition.
LIST ENTRY NUMBER:	1134950	Contact: Zoe Kemp 01904 601911

© Historic England

PRIORITY CATEGORIES

- Immediate risk of further rapid deterioration or loss of fabric; no А
- Immediate risk of further rapid deterioration or loss of fabric; solution agreed but not yet В implemented.
- C Slow decay; no solution agreed.
- D Slow decay; solution agreed but F not yet implemented.
 E Under repair or in fair to good repair, but no user lacentified; or under threat of vacancy with no obvious new user (applicable only to buildings capable of beneficial use) use).

Repair scheme in progress and (where applicable) end use or user identified; or functionally redundant buildings with new use agreed but not yet implemented.

NOTE Last year's priority category is shown in brackets (otherwise, New Entry is noted).

- CA Conservation Area LB Listed Building LPA Local Planning Authon NP National Park RPG Registered Park and 0 SM Scheduled Monumen UA Unitary Authority WHS World Heritage Site Conservation Area Listed Building Local Planning Authority National Park Registered Park and Garden Scheduled Monument

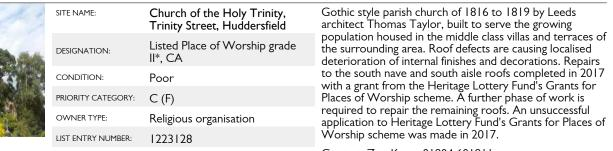
	SITE NAME:	Church of St John, St John's Road, Huddersfield	Victorian church by William Butterfield with tower and spire. Works to stabilise and repair the east end of the
	DESIGNATION:	Listed Place of Worship grade II*, CA	church and to repair the roofs on the north side of the church were carried out with grant-aid under a Heritage Lottery Fund and Historic England Repair Grant for Plac of Worship. Further phases of repair work are still required. A Heritage Lottery Fund Grants for Places of
	CONDITION:	Poor	
	PRIORITY CATEGORY:	F (D)	Worship Repair grant was accepted in 2018 and repairs to
	OWNER TYPE:	Religious organisation	the south side of the church are underway.
	LIST ENTRY NUMBER:	1217625	Contact: Zoe Kemp 01904 601911
ric England			

© Historic England



Church of St Mark, St Marks Road, Huddersfield	Parish church of 1877 to 1882 in the Decorated style with south-west tower added in 1914. Roofs, rainwater goods
Listed Place of Worship grade II	and masonry are in poor condition.
Poor	
C (C)	
Religious organisation	
1217677	Contact: Zoe Kemp 01904 601911
	Road, Huddersfield Listed Place of Worship grade II Poor C (C) Religious organisation

© Historic England



© Historic England

© Historic England

Contact: Zoe Kemp 01904 601911

Gothic Revival parish church of 1823 to 1824 by Leeds architect Thomas Taylor, built to accommodate the growing population of industrial Huddersfield. Widespread defects affecting weathering details, rainwater goods, masonry and windows. Structural movement in evidence to organ chamber, tower and spire. Repairs to the tower and spire and general masonry have been completed in 2018 with a Heritage Lottery Fund Grant for Places of Worship. A further phase of work to repair the organ chamber is required.

Contact: Zoe Kemp 01904 601911

	SITE NAME:	Church of Emmanuel, Huddersfield Road, Kirkburton	Gothic Revival church dating to 1868 with arched, braced hammerbeam roof. Repair works to the nave and chancel ridges were carried out in 2016 with funding from the Heritage Lottery Fund Grants for Places of Worship scheme. Issues with the tower masonry have also been identified and a future phase of repair is required to return the tower to good condition.
	DESIGNATION:	Listed Place of Worship grade II	
	CONDITION:	Poor	
	PRIORITY CATEGORY:	C (C)	
-AU WILL THE A	OWNER TYPE:	Religious organisation	
	LIST ENTRY NUMBER:	1135365	Contact: Zoe Kemp 01904 601911

Christ Church, Woodhouse

Listed Place of Worship grade II

Hill, Huddersfield

Religious organisation

Poor

C (D)

1225622

© Historic England

PRIORITY CATEGORIES

- Immediate risk of further rapid deterioration or loss of fabric; no А
- solution agreed. Immediate risk of further rapid В deterioration or loss of fabric; solution agreed but not yet implemented.
- C Slow decay; no solution agreed.
- Slow decay; solution agreed but F not yet implemented.

D

Е

SITE NAME:

DESIGNATION:

CONDITION:

OWNER TYPE:

PRIORITY CATEGORY:

LIST ENTRY NUMBER:

Under repair or in fair to good repair, but no user identified; or under threat of vacancy with no obvious new user (applicable only to buildings capable of beneficial use)

Repair scheme in progress and (where applicable) end use or user identified; or functionally redundant buildings with new use agreed but not yet implemented.

NOTE Last year's priority category is shown in brackets (otherwise, New Entry is noted).

- Conservation Area Listed Building CA
- LB I PA
- Local Planning Authority National Park NP
- RPG Registered Park and Garden Scheduled Monument
- SM ŬA
- Unitary Authority World Heritage Site WHS
- 85

	SITE NAME:	Church of St Thomas, Marsh Hall Lane, Kirkburton	Gothic Revival church by James Mallinson and William Swinden Barber consecrated in 1870. The church
	DESIGNATION:	Listed Place of Worship grade II, CA	comprises five-bay nave and two-bay chancel with organ chamber and vestry on north side and three-stage tower with spire on south side. The east window is in poor
	CONDITION:	Poor	condition, held in place with temporary supports; roofs rainwater goods and masonry also poor. An unsuccessf
	PRIORITY CATEGORY:	C (C)	application to Heritage Lottery Fund's Grants for Places of
	OWNER TYPE:	Religious organisation	Worship scheme was made in 2017.
	LIST ENTRY NUMBER:	1135375	Contact: Zoe Kemp 01904 601911
c England			

© Historic England



	SITE NAME:	Church of St Mary, Church Lane, Mirfield	Large Victorian church dating from 1871, designed in the Early English style by Sir George Gilbert Scott. Repairs to
	DESIGNATION:	Listed Place of Worship grade II*	high-level tower masonry and tower roof covering were carried out in 2015 with funding from the Heritage Lottery
	CONDITION:	Poor	Fund Grants for Places of Worship scheme. A further phase of work is required to repair the vestry and
	PRIORITY CATEGORY:	C (C)	rainwater goods.An unsuccessful application to Heritage
	OWNER TYPE:	Religious organisation	Lottery Fund's Grants for Places of Worship scheme was made in 2017.
	LIST ENTRY NUMBER:	1134677	Contact: Zoe Kemp 01904 601911

© Historic England

SITE NAME:	Emley Day Holes, 200m east of Churchill Farm, De	enby Dale	
DESIGNATION:	Scheduled Monument	LIST ENTRY NUMBER:	1017656
CONDITION:	Generally unsatisfactory with major localised problems	TREND:	Declining
PRINCIPAL VULNERABILITY:	Scrub/tree growth	NEW ENTRY?:	No
OWNER TYPE:	Private	CONTACT:	Nicola Brown 01904 601985
SITE NAME:	Medieval ironstone pits south of Bentley Grange, D	Denby Dale	
DESIGNATION:	Scheduled Monument	LIST ENTRY NUMBER:	1005786
CONDITION:	Generally satisfactory but with significant localised problems	TREND:	Declining
PRINCIPAL VULNERABILITY:	Scrub/tree growth	NEW ENTRY?:	No
OWNER TYPE:	Private	CONTACT:	Nicola Brown 01904 601985
SITE NAME:	Crosland Lower Hall moated site, Meltham		
DESIGNATION:	Scheduled Monument	LIST ENTRY NUMBER:	1013896
CONDITION:	Generally satisfactory but with significant localised problems	TREND:	Declining
PRINCIPAL VULNERABILITY:	Development requiring planning permission	NEW ENTRY?:	No
OWNER TYPE:	Private	CONTACT:	Jane Jackson 01904 601880
SITE NAME:	Birkby, Huddersfield		
DESIGNATION:	Conservation Area, 33 LBs	NEW ENTRY?:	No
CONDITION:	Poor	TREND:	Deteriorating
VULNERABILITY:	High	CONTACT:	Nigel Hunston (LPA) 01484 221000
SITE NAME:	Dewsbury		
DESIGNATION:	Conservation Area, 41 LBs	NEW ENTRY?:	No
CONDITION:	Very bad	TREND:	Deteriorating
VULNERABILITY:	Low	CONTACT:	Nigel Hunston (LPA) 01484 221000

PRIORITY CATEGORIES

Immediate risk of further rapid deterioration or loss of fabric; no А

- B Immediate risk of further rapid deterioration or loss of fabric; solution agreed.
 C Slow decay; no solution agreed.

 D Slow decay; solution agreed but F not yet implemented.
 E Under repair or in fair to good repair, but no user lidentified; or under threat of vacancy with no obvious new user (applicable only to buildings capable of beneficial use) use).

Repair scheme in progress and (where applicable) end use or user identified; or functionally redundant buildings with new use agreed but not yet implemented.

NOTE Last year's priority category is shown in brackets (otherwise, New Entry is noted).

- CA Conservation Area LB Listed Building LPA Local Planning Authon NP National Park RPG Registered Park and 0 SM Scheduled Monumen UA Unitary Authority WHS World Heritage Site Conservation Area Listed Building Local Planning Authority National Park Registered Park and Garden Scheduled Monument

HERITAGE AT RISK 2018 / YORKSHIRE / KIRKLEES / LEEDS

SITE NAME:	Holmfirth		
DESIGNATION:	IGNATION: Conservation Area, 38 LBs		No
CONDITION:	CONDITION: Very bad		Deteriorating significantly
ULNERABILITY: Medium		CONTACT:	Nigel Hunston (LPA) 01484 221000
SITE NAME:	Huddersfield, Huddersfield		
SITE NAME: DESIGNATION:	Huddersfield, Huddersfield Conservation Area, 215 LBs	NEW ENTRY?:	No
	,	NEW ENTRY?: TREND:	No Deteriorating
DESIGNATION:	Conservation Area, 215 LBs		

Little Temple, Temple Newsam

Listed Building grade II*, RPG

Park

grade II

Poor

N/A

C (C)

Local authority

LEEDS



SITE NAME:	Calverley Old Hall, 14-24, Woodhall Road	Medieval manor house with C15 Great Hall, solar wing and chapel, also later extensions and alterations. The site was
DESIGNATION:	Listed Building grade I, CA	purchased by a charitable trust in 1981 to ensure that it remained in single ownership. Phased repairs have been
CONDITION:	Poor	carried out and part of the site is now in good condition and used as holiday accommodation. The unoccupied
OCCUPANCY:	Part occupied/part in use	buildings are generally in poor condition and the timber-
PRIORITY CATEGORY:	C (C)	framed solar wing is of particular concern due to ongoing water ingress. A competition was held in 2017 and a design
OWNER TYPE:	Charity (heritage)	team has been appointed to work up proposals for repair and conversion.
LIST ENTRY NUMBER:	1265966	Contact: Zoe Kemp 01904 601911

© Historic England



SITE NAME:

DESIGNATION:

CONDITION:

OCCUPANCY:

OWNER TYPE:

PRIORITY CATEGORY:

© Historic England



	LIST ENTRY NUMBER:	1255949	Contact: Giles Proctor 01904 601981
	SITE NAME:	Rothwell Castle, Church Street (off)	Ruined chapel to medieval manor complex. C14. Masonry needs to be consolidated. The site is part of an active Local
_	DESIGNATION:	Scheduled Monument, CA	Heritage Initiative scheme to investigate its surroundings.
	CONDITION:	Poor	
Contraction of the	OCCUPANCY:	N/A	
and the second	PRIORITY CATEGORY:	C (C)	
State 1	OWNER TYPE:	Private	
	LIST ENTRY NUMBER:	1005792	Contact: Nicola Brown 01904 601985

© Historic England



SITE NAME:	Stank Hall quasi-manorial site, Dewsbury Road	Remains of a major yeoman farm of sub-manorial type, with surviving barn of CI5 of eight bays. Southern-most
DESIGNATION:	Scheduled Monument and Listed Building grade II*, part in CA	bays rebuilt in stone mid C17. Roof slates missing. Temporary roof now put in place.
CONDITION:	Very bad	
OCCUPANCY:	Vacant/not in use	
PRIORITY CATEGORY:	A (A)	
OWNER TYPE:	Local authority	
LIST ENTRY NUMBER:	1002985 and 1375339	Contact: Nicola Brown 01904 601985

PRIORITY CATEGORIES

- Immediate risk of further rapid deterioration or loss of fabric; no А
- solution agreed. Immediate risk of further rapid deterioration or loss of fabric; В solution agreed but not yet implemented.
- C Slow decay; no solution agreed.
- Slow decay; solution agreed but F not yet implemented. Under repair or in fair to good repair, but no user identified; or under threat of vacancy with no obvious pow user (coplicable only D Е

obvious new user (applicable only to buildings capable of beneficial use).

Repair scheme in progress and (where applicable) end use or user identified; or functionally redundant buildings with new use agreed but not yet implemented.

NOTE Last year's priority category is shown in brackets (otherwise, New Entry is noted).

ABBREVIATIONS

Garden eye-catcher and viewpoint in the form of a small prostyle temple. Built in the 1760s, most probably designed

by Lancelot 'Capability' Brown. Sandstone and rendered

mixing gothic and classical detailing.

brick, stone-slate roof with clay ridge tiles. A hybrid design

- CA
- LB LPA NP RPG
- Conservation Area Listed Building Local Planning Authority National Park
 - Registered Park and Garden Scheduled Monument
- SM
- UA Unitary Authority WHS World Heritage Site

OCCUPANCY:

OWNER TYPE:

PRIORITY CATEGORY:

LIST ENTRY NUMBER:

N/A

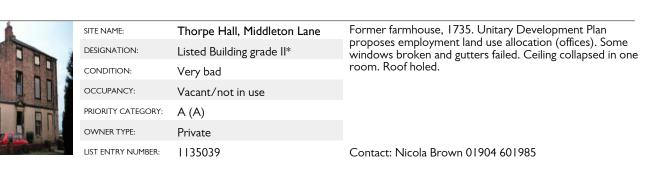
C (C)

1375166

Commercial company

	SITE NAME:	First Leeds White Cloth Hall, 98-101 (consecutive), Kirkgate	A rare example of an early C18 arcaded cloth hall, built in 1711. Its construction helped establish Leeds as the
	DESIGNATION:	Listed Building grade II*, CA	mercantile heart of Yorkshire. The building is derelict and deteriorating, the west wing was demolished in 2010. Part
	CONDITION:	Very bad	of a generally dilapidated block along Kirkgate that is the focus of a Heritage Lottery Fund Townscape Heritage
	OCCUPANCY:	Vacant/not in use	Scheme. Survey work funded by Historic England and
Anten Curter	PRIORITY CATEGORY:	B (A)	Leeds City Council was completed in 2016 and the site was subsequently acquired by a new owner who has
	OWNER TYPE:	Commercial company	successfully obtained Planning Permission and Listed Building Consent for repair and redevelopment.
© Historic England	LIST ENTRY NUMBER:	1375042	Contact: Zoe Kemp 01904 601911
	SITE NAME:	Temple Works gate lodge, Marshall Street	Small derelict gate lodge to spinning, water, steam and flax mill of 1836 to 1840 designed by Bonomi in the Egyptian
	DESIGNATION:	Listed Building grade II*, CA	style. Walls stable, but lacks a roof. The building has recently changed hands.
	CONDITION:	Poor	, .

© Historic England Archive



Contact: Giles Proctor 01904 601981

© Historic England

	SITE NAME:	Temple Mill, Marshall Street, Holbeck	The majestic Egyptian facade, by Ignatius Bonomi, 1836 to 1840, for John Marshall. It fronts a brick-vaulted spinning
The second	DESIGNATION:	Listed Building grade I, CA	mill with circular roof lights. Failure of a tie bar has cause collapse of two front bays. Other bays are vulnerable to
HIMM	CONDITION:	Very bad	similar failure. The office block is in a fair condition. The building has recently changed hands and proposals for
And entires	OCCUPANCY:	Part occupied/part in use	structural repair of the buildings are in development.
	PRIORITY CATEGORY:	A (A)	
	OWNER TYPE:	Commercial company	
ngland	LIST ENTRY NUMBER:	1375162	Contact: Giles Proctor 01904 601981

© Historic Eng



Flax mill of 1838 with later infill in south block. Currently Hunslet Mill, Goodman Street, SITE NAME: Hunslet vacant. The multi-storey mill has a new steel roof and the lower block has been re-covered with corrugated metal. DESIGNATION: Listed Building grade II* The masonry remains in poor repair. A condition survey has been carried out with grant aid and a new owner has CONDITION: Poor acquired the site and has begun to redevelop it. One of the OCCUPANCY: Vacant/not in use grade II listed buildings within the complex has been repaired and repairs to the grade II* mill building are PRIORITY CATEGORY: D (C) planned in the near future. OWNER TYPE: Commercial company LIST ENTRY NUMBER: Contact: Jane Jackson 01904 601880 1256253

© Historic England

PRIORITY	CATEGORIES

- Immediate risk of further rapid deterioration or loss of fabric; no
- solution agreed. Immediate risk of further rapid В deterioration or loss of fabric; solution agreed but not yet implemented.
- C Slow decay; no solution agreed.
- Slow decay; solution agreed but F not yet implemented.

D

Е

Under repair or in fair to good repair, but no user identified; or under threat of vacancy with no obvious new user (applicable only to buildings capable of beneficial use)

Repair scheme in progress and (where applicable) end use or user identified; or functionally redundant buildings with new use agreed but not yet implemented.

NOTE Last year's priority category is shown in brackets (otherwise, New Entry is noted).

- Conservation Area Listed Building CA
- LB I PA
- Local Planning Authority National Park NP
- RPG
- Registered Park and Garden Scheduled Monument SM
- UA Unitary Authority WHS World Heritage Site



SITE NAME:	Gazebo north of Clumpcliffe Farmhouse, Methley Lane, Methley	Hunting lodge dated 1708 on rainwater heads. Total collapse of the front elevation. Temporary cover on the flanking roofs has failed. Residential conversion has been
DESIGNATION:	Listed Building grade II*	agreed with consents issued in March 2014. The building is now being actively marketed.
CONDITION:	Very bad	
OCCUPANCY:	Vacant/not in use	
PRIORITY CATEGORY:	B (B)	
OWNER TYPE:	Private	
LIST ENTRY NUMBER:	1135669	Contact: Nicola Brown 01904 601985



	SITE NAME:	St Mary's Convent Church (Mount Saint Mary), Church Road, Richmond Hill	Former Roman Catholic Church, 1852, by Joseph Hansom. Chancel and transepts by EW Pugin, 1866. Gothic style. Presbytery roof slates are partly missing, the windows are
	DESIGNATION:	Listed Building grade II*	boarded and broken and the interior of the church has been stripped. Surveyed following concern of the Council
	CONDITION:	Poor	for public safety. Holding works have been undertaken. Housing development has received consent.
	OCCUPANCY:	Vacant/not in use	rousing development has received consent.
	PRIORITY CATEGORY:	D (D)	
	OWNER TYPE:	Commercial company	
nd Archive	LIST ENTRY NUMBER:	1255558	Contact: Jane Jackson 01904 601880



© Historic England Archive

© Historic England



Local authority LIST ENTRY NUMBER: 1255642 Contact: Nicola Brown 01904 601985 C17 manor house with alterations in 1750 to 1756 by SITE NAME: Bramham Biggin, Bramham cum James Paine. Built of magnesian limestone ashlar under a Oglethorpe stone slate roof. The house has been vacant for some years DESIGNATION: Listed Building grade II* and is in poor condition. Potential for reuse is under discussion. CONDITION: Poor OCCUPANCY: Vacant/not in use PRIORITY CATEGORY: C (C)

Memorial to Queen Victoria, Woodhouse Lane, Woodhouse

Listed Building grade II*, CA

Moor

Poor

N/A

C (C)

Private

1135632

© Historic England



	SITE NAME:	Gate Piers on Former Drive Approximately 150 metres north of Ledston Hall, Hall Lane, Ledston	Mid C18 gate piers constructed from sandstone and magnesian limestone which comprise a pair of large inner piers with scrolled consoles and short screen walls which ramp down to a pair of lower outer piers. Masonry is in
	DESIGNATION:	Listed Building grade II*, RPG grade II*	poor condition with areas of extensive erosion, displacement and partial collapse. Repair is proposed as part of a wider scheme for the repair and conversion of
	CONDITION:	Poor	Ledston Hall.
	OCCUPANCY:	N/A	
	PRIORITY CATEGORY:	D (D)	
	OWNER TYPE:	Private	
	LIST ENTRY NUMBER:	1264016	Contact: Zoe Kemp 01904 601911

PRIORITY CATEGORIES

© Historic England

- Immediate risk of further rapid deterioration or loss of fabric; no А
- solution agreed. Immediate risk of further rapid deterioration or loss of fabric; В solution agreed but not yet implemented.
- C Slow decay; no solution agreed.
- Slow decay; solution agreed but F not yet implemented. D Under repair or in fair to good repair, but no user identified; or under threat of vacancy with no

Е

OWNER TYPE:

LIST ENTRY NUMBER:

- obvious new user (applicable only to buildings capable of beneficial use)
- Repair scheme in progress and (where applicable) end use or user identified; or functionally redundant buildings with new use agreed but not yet implemented.
- NOTE Last year's priority category is shown in brackets (otherwise, New Entry is noted).

Contact: Giles Proctor 01904 601981

ABBREVIATIONS

1903 by Sir George Frampton, formerly located in front of

the Town Hall. Portland stone base flanked by bronzes of "Peace" and "Industry", supporting an enthroned bronze statue of Queen Victoria. The figure of Industry is severely

damaged and now in store. The remaining bronzes are corroding. A local group is hoping to support the first

phase of repair.

- Conservation Area Listed Building Local Planning Authority National Park CA
- LB I PA
- NP
- RPG
- Registered Park and Garden Scheduled Monument SM
- UA Unitary Authority WHS World Heritage Site

ric England	LIST ENTRY NOMBER:	1237569	Contact: Zoe Kemp 01904 601911
	LIST ENTRY NUMBER:	1227570	Cantasta Zas Karas 01001 (01011
AND AN PUR	OWNER TYPE:	Private	
	PRIORITY CATEGORY:	D (D)	conversion scheme.
	OCCUPANCY:	Part occupied/part in use	completed for the estate. A programme of priority repairs has been identified and consents have been obtained for a
	CONDITION:	Poor	chapel and kitchen. Landscape condition is generally fair to good. A conservation plan and strategic plan have been
	DESIGNATION:	Listed Building grade I, RPG grade II*	west, grass terraces to the east and an early C18 park to the north. Five periods of building starting in c1200 with
	SITE NAME:	Ledston Hall, Hall Lane, Ledston	Country house, now partly subdivided into flats, situated in late C17 to C18 walled gardens with terraces to south and



	SITE NAME: Sikh Temple (former Potternewton Park Mansion)		Originally known as Harehills Grove, this classical mansion was built in the early C19 for a local wool merchant. It was				
	DESIGNATION: Listed Place of Worship grade II CONDITION: Poor PRIORITY CATEGORY: D (D)	sold to the Leeds Corporation at the turn of the century and remained in educational use until 2006 when it was purchased for use as a Sikh Gurdwara. It suffered extensive water ingress due to shell defects. Repair works to the roofs and windows were carried out in 2015 with funding					
IN.							
	OWNER TYPE:	Religious organisation	from the Heritage Lottery Fund Grants for Places of Worship scheme. A second Project Development grant				
	LIST ENTRY NUMBER:	1256051	from Heritage Lottery Fund Grants for Places of Worship scheme was accepted in 2017.				

© Historic England

© Histori



SITE NAME:	Church of St Augustine, Hyde Park Road	Gothic Revival church completed in 1871 on a site acquired by Leeds Church Extension Society. The three-stage tower
DESIGNATION:	Listed Place of Worship grade II, 2 CAs	with octagonal lantern and surmounted by a tall stone spire is a landmark on the Leeds skyline. The masonry of the tower and spire is in poor condition and high-level water
CONDITION:	Poor	ingress is an issue. An unsuccessful application to Heritage Lottery Fund's Grants for Places of Worship scheme was
PRIORITY CATEGORY:	C (New entry)	made in 2017.
OWNER TYPE:	Religious organisation	
LIST ENTRY NUMBER:	1255576	Contact: Zoe Kemp 01904 601911

Contact: Zoe Kemp 01904 601911

© Historic England

SITE NAME:	Church of St John the Evangelist, Leeds Road	Dating to 1829 this landmark church with its soaring spire was designed by Rickman and Hutchinson in the Early
DESIGNATION:	Listed Place of Worship grade II*, RPG grade II, CA	English style. Damage to nave and chancel roofs caused extensive internal damage to historic fabric and finishes. Aisle roofs also in poor condition. A first phase of work to
CONDITION:	Very bad	repair high-level roofs was completed in 2017 with funding from Heritage Lottery Fund's Grants for Places of Worship
PRIORITY CATEGORY:	C (F)	scheme. Further phases of repair are required to return the
OWNER TYPE:	Religious organisation	church to good condition. An unsuccessful application to Heritage Lottery Fund's Grants for Places of Worship
LIST ENTRY NUMBER:	1135676	scheme was made in 2017.
		Contact: Zoe Kemp 01904 601911
-	DESIGNATION: CONDITION: PRIORITY CATEGORY: OWNER TYPE:	Evangelist, Leeds RoadDESIGNATION:Listed Place of Worship grade II*, RPG grade II, CACONDITION:Very badPRIORITY CATEGORY:C (F)OWNER TYPE:Religious organisation

© Historic England



SITE NAME:	Church of St Wilfrid, Selby Road	Modern 1930s Expressionist church by Randall Wells. roofs have recently been entirely renewed with funding			
DESIGNATION:	Listed Place of Worship grade II*	from Heritage Lottery Fund and Historic England's Repair Grants for Places of Worship scheme but the timber tower			
CONDITION:	Poor	and spire are in poor condition and are allowing water to penetrate the fabric of the church. A Heritage Lottery Fund			
PRIORITY CATEGORY:	D (New entry)	Grants for Places of Worship Project Development grant			
OWNER TYPE:	Religious organisation	has been accepted in 2017.			
LIST ENTRY NUMBER:	1256092	Contact: Zoe Kemp 01904 601911			

© Historic England

PRIORITY CATEGORIES

Immediate risk of further rapid deterioration or loss of fabric; no А

- Immediate risk of further rapid deterioration or loss of fabric; solution agreed but not yet В implemented.
- C Slow decay; no solution agreed.
- D Slow decay; solution agreed but F not yet implemented.
 E Under repair or in fair to good repair, but no user lidentified; or under threat of vacancy with no obvious new user (applicable only to buildings capable of beneficial use) use).

Repair scheme in progress and (where applicable) end use or user identified; or functionally redundant buildings with new use agreed but not yet implemented.

NOTE Last year's priority category is shown in brackets (otherwise, New Entry is noted).

- CA Conservation Area LB Listed Building LPA Local Planning Authon NP National Park RPG Registered Park and 0 SM Scheduled Monumen UA Unitary Authority WHS World Heritage Site Conservation Area Listed Building Local Planning Authority National Park Registered Park and Garden Scheduled Monument

	SITE NAME:	Church of St Andrew, Haw Lane, Yeadon and Guiseley	Church by Thomas and Francis Healey dating to 1890 to 1891 in the Arts and Crafts Perpendicular style. Distinctive
	DESIGNATION:	Listed Place of Worship grade II, CA	octagonal bell turret with wooden traceried bellcote and ogival cap. Chancel and vestry roofs, bellcote, rainwater goods and glazing repaired with grant offered under
	CONDITION:	Poor	Heritage Lottery Fund and Historic England's Repair Grants for Places of Worship scheme. A further phase of work is
	PRIORITY CATEGORY:	C (C)	required to repair the nave, south aisle and transept roofs.
	OWNER TYPE:	Religious organisation	
	LIST ENTRY NUMBER:	1313171	Contact: Zoe Kemp 01904 601911
pric England			

© Historic England

2

SITE NAME:	Cairn west of Craven Hall Hill		
DESIGNATION:	Scheduled Monument	LIST ENTRY NUMBER:	1010355
CONDITION:	Generally unsatisfactory with major localised problems	TREND:	Declining
PRINCIPAL VULNERABILITY:	Plant growth	NEW ENTRY?:	No
OWNER TYPE:	Private	CONTACT:	Jane Jackson 01904 601880
SITE NAME:	Medieval farmstead in Ireland Wood, 150m north east of Cookridge Hospital		
DESIGNATION:	Scheduled Monument	LIST ENTRY NUMBER:	1018553
CONDITION:	Generally unsatisfactory with major localised problems	TREND:	Declining
PRINCIPAL VULNERABILITY:	Vehicle damage/erosion - extensive	NEW ENTRY?:	No
OWNER TYPE:	Charity (non-heritage)	CONTACT:	Nicola Brown 01904 601985
SITE NAME:	Stone hut circle settlement in Clayton Wood on th	ne south west side	of Iveson Drive
DESIGNATION:	Scheduled Monument	LIST ENTRY NUMBER:	1018814
CONDITION:	Generally unsatisfactory with major localised TREND problems		Declining
PRINCIPAL VULNERABILITY:	Visitor erosion - extensive	NEW ENTRY?:	No
OWNER TYPE:	Local authority	CONTACT:	Nicola Brown 01904 601985
site name:	Stone hut circle settlement in Iveson Wood	Stone hut circle settlement in Iveson Wood	
DESIGNATION:	Scheduled Monument LIST ENTRY NUMBER: 10188		1018815
CONDITION:	Generally unsatisfactory with major localised TREND: Decl problems		Declining
PRINCIPAL VULNERABILITY:	Visitor erosion - extensive	NEW ENTRY?:	No
OWNER TYPE:	Local authority	CONTACT:	Nicola Brown 01904 601985
SITE NAME:	Howley Hall: a 16th century country house and ga	rdens, Morley	
DESIGNATION:	Scheduled Monument	LIST ENTRY NUMBER:	1016323
CONDITION:	Generally satisfactory but with significant localised problems	TREND:	Declining
PRINCIPAL VULNERABILITY:	Scrub/tree growth	NEW ENTRY?:	No
OWNER TYPE:	Private	CONTACT:	Nicola Brown 01904 601985
SITE NAME:	Settlement site revealed by aerial photography nea	r Moat House, Wa	lton / Wighill
DESIGNATION:	Scheduled Monument	LIST ENTRY NUMBER:	1003801
CONDITION:	Extensive significant problems	TREND:	Declining
PRINCIPAL VULNERABILITY:	Arable ploughing	NEW ENTRY?:	No
OWNER TYPE:	Private	CONTACT:	Nicola Brown 01904 601985

PRIORITY CATEGORIES

Immediate risk of further rapid deterioration or loss of fabric; no А

B Immediate risk of further rapid deterioration or loss of fabric; solution agreed.
 C Slow decay; no solution agreed.

 D Slow decay; solution agreed but F not yet implemented.
 E Under repair or in fair to good repair, but no user lidentified; or under threat of vacancy with no obvious new user (applicable only to buildings capable of beneficial use) use).

Repair scheme in progress and (where applicable) end use or user identified; or functionally redundant buildings with new use agreed but not yet implemented.

NOTE Last year's priority category is shown in brackets (otherwise, New Entry is noted).

- CA Conservation Area LB Listed Building LPA Local Planning Authon NP National Park RPG Registered Park and 0 SM Scheduled Monumen UA Unitary Authority WHS World Heritage Site
 - Conservation Area Listed Building Local Planning Authority National Park Registered Park and Garden Scheduled Monument

HERITAGE AT RISK 2018 / YOR	KSHIRE / LEEDS			
	SITE NAME:	Oulton Hall	Park and pleasure grounds laid out in 1809 to 1810 in part	
	DESIGNATION:	Registered Park and Garden grade II, 2 LBs, part in CA	WA Nesfield. hotel and golf	Humphry Repton, with mid-C19 additions by Chequered C20 history and now split as a course. The De Vere hotel group restored
	CONDITION:	Generally satisfactory but with significant localised problems	the main building. The garden layout survives in part b the golf course and new development predominate.	
E en	VULNERABILITY:	ABILITY: Medium		
	TREND:	Stable		
© Historic England	NEW ENTRY?:	No		
	OWNER TYPE:	Mixed, multiple owners		
	LIST ENTRY NUMBER:	1000413	Contact: Chris	s Mayes 0191 269 1226
	SITE NAME:	High Royds Hospital,		of an echelon-style psychiatric hospital,
		Aireborough, Menston	opened in 1888, including airing courts, sports grou woodland and parkland. The hospital is under conv	
A Da. de	DESIGNATION:	Registered Park and Garden grade II, LB grade II		use including extensive new build within the historic landscape is now significantly
1 and the second	CONDITION:	Extensive significant problems		and peripheral areas neglected.
	VULNERABILITY:	High		
	TREND:	Declining		
and the second sec	NEW ENTRY ?:	No		
© Historic England	OWNER TYPE:	Mixed, multiple owners		
	LIST ENTRY NUMBER:	1001469	Contact: Chris	s Mayes 0191 269 1226
SITE NAME:	Buslingthorpe, Leeds			
DESIGNATION:	Conservation Area, 4 LBs		NEW ENTRY?:	No
CONDITION:	Poor	,	TREND:	Deteriorating
VULNERABILITY:	High			Phil Ward (LPA) 0113 37 87625
SITE NAME:				
DESIGNATION:	Headingley Hill,	Hyde Park and Woodhouse Moor,	Leeds	
	Conservation Ar		Leeds NEW ENTRY?:	No
CONDITION:				No Deteriorating
CONDITION: VULNERABILITY:	Conservation Ar		NEW ENTRY?:	
	Conservation Ar Poor		NEW ENTRY?: TREND:	Deteriorating
VULNERABILITY:	Conservation Ar Poor Low	ea, 82 LBs	NEW ENTRY?: TREND:	Deteriorating
VULNERABILITY: SITE NAME:	Conservation Ar Poor Low Holbeck, Leeds	ea, 82 LBs	NEW ENTRY?: TREND: CONTACT:	Deteriorating Phil Ward (LPA) 0113 37 87625
VULNERABILITY: SITE NAME: DESIGNATION:	Conservation Ar Poor Low Holbeck, Leeds Conservation Ar	ea, 82 LBs	NEW ENTRY?: TREND: CONTACT: NEW ENTRY?:	Deteriorating Phil Ward (LPA) 0113 37 87625 No
VULNERABILITY: SITE NAME: DESIGNATION: CONDITION:	Conservation Ar Poor Low Holbeck, Leeds Conservation Ar Very bad	ea, 82 LBs ea, 21 LBs	NEW ENTRY?: TREND: CONTACT: NEW ENTRY?: TREND:	Deteriorating Phil Ward (LPA) 0113 37 87625 No No significant change
VULNERABILITY: SITE NAME: DESIGNATION: CONDITION: VULNERABILITY:	Conservation Ar Poor Low Holbeck, Leeds Conservation Ar Very bad Medium Stank Hall, Leeds	ea, 82 LBs ea, 21 LBs	NEW ENTRY?: TREND: CONTACT: NEW ENTRY?: TREND:	Deteriorating Phil Ward (LPA) 0113 37 87625 No No significant change
VULNERABILITY: SITE NAME: DESIGNATION: CONDITION: VULNERABILITY: SITE NAME:	Conservation Ar Poor Low Holbeck, Leeds Conservation Ar Very bad Medium Stank Hall, Leeds	ea, 82 LBs ea, 21 LBs	NEW ENTRY?: TREND: CONTACT: NEW ENTRY?: TREND: CONTACT:	Deteriorating Phil Ward (LPA) 0113 37 87625 No No significant change Phil Ward (LPA) 0113 37 87625

PRIORITY CATEGORIES

Immediate risk of further rapid deterioration or loss of fabric; no А

- B Immediate risk of further rapid deterioration or loss of fabric; solution agreed.
 C Slow decay; no solution agreed.

 D Slow decay; solution agreed but F not yet implemented.
 E Under repair or in fair to good repair, but no user identified; or under threat of vacancy with no obvious new user (applicable only to buildings capable of beneficial use) use).

Repair scheme in progress and (where applicable) end use or user identified; or functionally redundant buildings with new use agreed but not yet implemented.

NOTE Last year's priority category is shown in brackets (otherwise, New Entry is noted).

- CA Conservation Area LB Listed Building LPA Local Planning Authon NP National Park RPG Registered Park and 0 SM Scheduled Monumen UA Unitary Authority WHS World Heritage Site Conservation Area Listed Building Local Planning Authority National Park Registered Park and Garden Scheduled Monument

WEST YORKSHIRE / NORTH YORKSHIRE

LEEDS / SELBY

SITE NAME:	Linear earthwork, part of the Aberford Dyke system Aberford / Stutton with Hazlewood	m, extending 770m	east from Humphrey Dale Cottage,
DESIGNATION:	Scheduled Monument	LIST ENTRY NUMBER:	1016953
CONDITION:	Extensive significant problems	TREND:	Declining
PRINCIPAL VULNERABILITY:	Arable ploughing	NEW ENTRY?:	No
OWNER TYPE:	Private	CONTACT:	Nicola Brown 01904 601985

WEST YORKSHIRE

WAKEFIELD

	SITE NAME:	Crown Court House, Wood Street	Built in 1810 in the neo-Greek style with extensions of 1849 to 1850. Two storeys, sandstone ashlar with banded
	DESIGNATION:	Listed Building grade II*, CA	rustication to all walls. Four columned Doric pedimented portico and one-storey side wings. Unoccupied and in very
	CONDITION:	Very bad	poor condition. The building has been bought by Wakefield Council for repair and is now protected by a temporary
	OCCUPANCY:	Vacant/not in use	roof. Project development was completed in 2016 with
	PRIORITY CATEGORY:	F (D)	grant from Historic England and repair works are now on site.
	OWNER TYPE:	Local authority	
© Historic England	LIST ENTRY NUMBER:	1258996	Contact: Giles Proctor 01904 601981



© Historic England



SITE NAME:	Malt House approx 15 metres south west of Blacker Hall Farmhouse, Crigglestone Branch Road, Crigglestone	Rare early-mid C17 malt house located approximately 15 metres south west of Blacker Hall Farmhouse. Impressive group value. Partial collapse of front wall, roof covering missing, roof timbers collapsing. Historic England grant for
DESIGNATION:	Listed Building grade II*	Project Development work completed in 2015. Urgent repairs are currently being undertaken and Planning
CONDITION:	Very bad	Permission and Listed Building Consent have been obtained in 2018 for a site-wide scheme; the development of the
OCCUPANCY:	Vacant/not in use	wider site is dependent on the repair and conversion of the
PRIORITY CATEGORY:	F (B)	Malt House.
OWNER TYPE:	Private	
LIST ENTRY NUMBER:	1135604	Contact: Zoe Kemp 01904 601911

	SITE NAME:	Pontefract Castle, Pontefract	Substantial ruins comprising motte, bailey and Saxon
	DESIGNATION:	Scheduled Monument, CA	cemetery. The Castle is subject to a £3 million grant from the Heritage Lottery Fund match funded by Wakefield
	CONDITION:	Poor	Council and Historic England. A new visitor centre opened in 2017 and consolidation of the ruins is well advanced.
	OCCUPANCY:	N/A	
	PRIORITY CATEGORY:	F (F)	
	OWNER TYPE:	Local authority	
	LIST ENTRY NUMBER:	1010127	Contact: Zoe Kemp 01904 601911

© Historic England



12	SITE NAME:	Church of All Saints, South Baileygate	This entry refers only to the ruinous portion of the church as the main worship space is in good condition. This C14
	DESIGNATION:	Listed Place of Worship grade II*, CA	and C15 century church was severely damaged under siege during the Civil War. The ruined aisled nave is in very poor condition with signs warning of the danger of falling
	CONDITION:	Very bad	masonry.
	OCCUPANCY:	N/A	
	PRIORITY CATEGORY:	A (A)	
	OWNER TYPE:	Religious organisation	
	LIST ENTRY NUMBER:	1313269	Contact: Nicola Brown 01904 601985

PRIORITY CATEGORIES

© Historic England

- A Immediate risk of further rapid deterioration or loss of fabric; no
- Immediate risk of further rapid deterioration or loss of fabric; solution agreed but not yet В
- implemented.
- C Slow decay; no solution agreed.
- D Slow decay; solution agreed but F not yet implemented.
 E Under repair or in fair to good repair, but no user identified; or under threat of vacancy with no obvious new user (applicable only to buildings capable of beneficial use)
 - use).
- Repair scheme in progress and (where applicable) end use or user identified; or functionally redundant buildings with new use agreed but not yet implemented.
- NOTE Last year's priority category is shown in brackets (otherwise, New Entry is noted).

- CA LB LPA NP RPG SM
- Conservation Area Listed Building Local Planning Authority National Park Registered Park and Garden Scheduled Monument
- UA WHS Unitary Authority World Heritage Site

	SITE NAME:	The Hermitage, Southgate, Pontefract	The Hermitage consists of two below ground chambers hewn out of sandstone. The deeper chamber dates from
Carlos Carlos	DESIGNATION:	Listed Building grade I	1386 and consists of a short corridor which leads to a spiral stair which descends to a well. The second chamber,
MI TEM	CONDITION:	Poor	known as the Oratory, is later and consists of a spiral stair which leads to a cell with altar and fireplace. At risk due to
A LA	OCCUPANCY:	Vacant/not in use	flooding. Following completion of a Hydrological Survey a
No.	PRIORITY CATEGORY:	F (F)	solution to flooding has been identified and negotiation with the owner are progressing.
100	OWNER TYPE:	Health authority	
	LIST ENTRY NUMBER:	1135427	Contact: Nicola Brown 01904 601985

© Historic England

© Historic England

CONDITION:

OWNER TYPE:

PRIORITY CATEGORY:

LIST ENTRY NUMBER:

Poor

C (C)

1135502

Religious organisation

	SITE NAME:	Dame Mary Bolle's water tower including water wheel housing and overflow channel, Heath Common, Warmfield cum Heath	Dating to C17, this five-stage, square water tower was originally associated with the now demolished Heath Old Hall. Some high-level repairs were carried out in 1980s but low-level masonry and interior are in poor condition.	
	DESIGNATION:	Listed Building grade II*		
	CONDITION:	Poor		
	OCCUPANCY:	Vacant/not in use		
	PRIORITY CATEGORY:	C (C)		
	OWNER TYPE:	Private		
	LIST ENTRY NUMBER:	1200499	Contact: Nicola Brown 01904 601985	
	SITE NAME:	Church of St John, Jackson Lane, Darrington	Rock-faced magnesian limestone church dating to 1878 in C12 northern French style to designs of Sir Arthur	
	DESIGNATION:	Listed Place of Worship grade II, CA	Blomfield. Roofs, masonry and windows are in poor condition.	

© Historic England

SITE NAME:	Earthwork west of Ferrybridge, Knottingley		
DESIGNATION:	Scheduled Monument	LIST ENTRY NUMBER:	1005789
CONDITION:	Extensive significant problems	TREND:	Declining
PRINCIPAL VULNERABILITY:	Arable ploughing	NEW ENTRY?:	No
OWNER TYPE:	Private	CONTACT:	Nicola Brown 01904 601985
SITE NAME:	Newland Preceptory, Newland with Woodhouse Moor / Normanton		
DESIGNATION:	Scheduled Monument, 2 LBs	LIST ENTRY NUMBER:	1012153
CONDITION:	Extensive significant problems	TREND:	Declining
PRINCIPAL VULNERABILITY:	Scrub/tree growth	NEW ENTRY?:	No
OWNER TYPE:	Private	CONTACT:	Jane Jackson 01904 601880
SITE NAME:	Sharlston Common coal and ironstone workings, Sharlston		
DESIGNATION:	Scheduled Monument	LIST ENTRY NUMBER:	1018399
CONDITION:	Generally satisfactory but with significant localised problems	TREND:	Declining

PRIORITY CATEGORIES

PRINCIPAL VULNERABILITY:

OWNER TYPE:

Immediate risk of further rapid deterioration or loss of fabric; no А

Immediate risk of further rapid deterioration or loss of fabric; solution agreed but not yet В implemented.

C Slow decay; no solution agreed.

Vehicle damage/erosion - moderate

Private

D

Е

Slow decay: solution agreed but F not yet implemented. Under repair or in fair to good repair, but no user identified; or under threat of vacancy with no obvious new user (applicable only to buildings capable of beneficial use) use).

Repair scheme in progress and (where applicable) end use or user identified; or functionally redundant buildings with new use agreed but not yet implemented.

NOTE Last year's priority category is shown in brackets (otherwise, New Entry is noted).

No

NEW ENTRY ?:

CONTACT:

Contact: Zoe Kemp 01904 601911

ABBREVIATIONS

Nicola Brown 01904 601985

CA LB

- LPA NP RPG SM
- Conservation Area Listed Building Local Planning Authority National Park Registered Park and Garden Scheduled Monument

UA Unitary Authority WHS World Heritage Site

HERITAGE AT RISK 2018 / YORKSHIRE / WAKEFIELD / YORK (UA)

SITE NAME:	Site of post-medieval tannery, Felkirk, South Hiendley		
DESIGNATION:	Scheduled Monument	LIST ENTRY NUMBER:	1005775
CONDITION:	Generally unsatisfactory with major localised problems	TREND:	Declining
PRINCIPAL VULNERABILITY:	Vandalism	NEW ENTRY?:	No
OWNER TYPE:	Private	CONTACT:	Jane Jackson 01904 601880
SITE NAME:	Prehistoric enclosed settlement known as South K	Kirkby Camp, South	Kirkby and Moorthorpe
SITE NAME: DESIGNATION:	Prehistoric enclosed settlement known as South K Scheduled Monument	Kirkby Camp, South	Kirkby and Moorthorpe
DESIGNATION:	Scheduled Monument Generally unsatisfactory with major localised	LIST ENTRY NUMBER:	1018818
designation: condition:	Scheduled Monument Generally unsatisfactory with major localised problems	LIST ENTRY NUMBER:	1018818 Declining

YORK (UA)

fair.	SITE NAME:	Kexby Old Bridge, Old Bridge Street, Kexby / Catton	Bridge, built in 1650 for Sir Roger Tresuer, with later additions and alterations. Ashlar and red brick. 3 rounded
part.	DESIGNATION:	Listed Building grade II*, SM	triple-chamfered aches. Pointed cutwaters with sloped tops between. The bridge was damaged by flooding in
	CONDITION:	Poor	December 2015 and requires extensive structural repairs. Steel bracing has been introduced to support the damaged
A	OCCUPANCY:	Vacant/not in use	arch.
	PRIORITY CATEGORY:	D (D)	
	OWNER TYPE:	Local authority, multiple owners	
© Historic England	LIST ENTRY NUMBER:	1316288	Contact: Giles Proctor 01904 601981
-			



SITE NAME:	Church of St Thomas, Lowther Street, York	Victorian church with severe erosion to the stonework of the transept gables and also at low level. Recent repairs
DESIGNATION:	Listed Place of Worship grade II	have been carried out to the west gable and nave walls but further repairs will be needed.
CONDITION:	Poor	
PRIORITY CATEGORY:	C (C)	
OWNER TYPE:	Religious organisation	
LIST ENTRY NUMBER:	1257401	Contact: Giles Proctor 01904 601981

© Historic England



© Historic England

	SITE NAME:	Church of St Mary, Jackson's Walk, Askham Richard	Late C12 church with earlier origins, restored in 1879. Repairs to the bell turret and high-level stonework are
	DESIGNATION:	Listed Place of Worship grade II*, CA	complete. The works have revealed that the north roof slope is in poor condition and a further phase of repair is required.
	CONDITION:	Fair	
	PRIORITY CATEGORY:	C (C)	
	OWNER TYPE:	Religious organisation	
	LIST ENTRY NUMBER:	1316686	Contact: Giles Proctor 01904 601981

PRIORITY CATEGORIES

- Immediate risk of further rapid deterioration or loss of fabric; no А
- Immediate risk of further rapid deterioration or loss of fabric; solution agreed but not yet В implemented.
- C Slow decay; no solution agreed.
- D Slow decay; solution agreed but F not yet implemented.
 E Under repair or in fair to good repair, but no user identified; or under threat of vacancy with no obvious new user (applicable only to buildings capable of beneficial use) use).

Repair scheme in progress and (where applicable) end use or user identified; or functionally redundant buildings with new use agreed but not yet implemented.

NOTE Last year's priority category is shown in brackets (otherwise, New Entry is noted).

- CA Conservation Area LB Listed Building LPA Local Planning Authon NP National Park RPG Registered Park and 0 SM Scheduled Monumen UA Unitary Authority WHS World Heritage Site Conservation Area Listed Building Local Planning Authority National Park Registered Park and Garden Scheduled Monument

This document is one in a series of publications produced as part of Historic England's national **Heritage at Risk** programme. More information about **Heritage at Risk** and other titles in the series can be found at **HistoricEngland.org.uk/har**

Heritage at Risk Published November 2018 4th Floor, Cannon Bridge House 25 Dowgate Hill London EC4R 2YA © Copyright Historic England 2018 Product code: 52103



Yorkshire Register 2018