Heritage at Risk



Contents

Heritage at Risk	III	Plymouth, City of (UA)	179
T. D	\ /II	Poole (UA)	184
The Register	VII	Somerset	184
Content and criteria	VII	Exmoor (NP)	184
Criteria for inclusion on the Register	IX	Mendip	188
Reducing the risks	ΧI	Sedgemoor South Somerset	192 196
Key statistics	XIV	Taunton Deane	202
Publications and guidance	XV	West Somerset	205
Key to the entries	XVII	South Gloucestershire (UA)	206
Entries on the Register by local planning	XIX	Swindon (UA)	208
authority		Torbay (UA)	210
Bath and North East Somerset (UA)	1	Wiltshire (UA)	212
Bournemouth (UA)	3		
Bristol, City of (UA)	4		
Cornwall (UA)	8		
Devon	46		
Dartmoor (NP)	46		
East Devon	73		
Exeter	80		
Exmoor (NP)	81		
Mid Devon	82		
North Devon	84		
South Hams	89		
Teignbridge	98		
Torridge	101		
West Devon	110		
Dorset	113		
Christchurch	113		
East Dorset	114		
North Dorset	119		
Purbeck	126		
West Dorset	13 4		
Weymouth and Portland	152		
Gloucestershire	153		
Cheltenham	153		
Cotswold	154		
Forest of Dean	160		
Gloucester	164		
Stroud	166		
Tewkesbury	169		
Isles of Scilly (UA)	172		
Isles of Scilly (UA) (off)	177		
North Somerset (UA)	177		

II







he South West has an exceptionally rich and diverse heritage, especially important for its prehistoric monuments such as Maiden Castle in Dorset, the largest Iron Age hill fort in England. The region also played a key role in the nation's industrial heritage leaving an important, but sometimes challenging legacy, from its iconic Cornish tin mines to its textile mills and Brunel's engineering masterpieces for the Great Western Railway. The South West is also notable for its outstanding military heritage, for example, its array of 19th-century fortifications built to protect the coast and safeguard the nation from invasion, including the hilltop fortifications around Plymouth. As a result the South West Region has the largest number of designated sites (97,179). Challenges brought about by the passage of time and economic change sees our 2016 Heritage at

Risk Register including 1,535 entries, which is 28.7% of the Heritage at Risk Register for England.

Andrew Vines Planning Director, South West



The local Heritage at Risk team are fully engaged throughout the year working with external owners and partners, as well as colleagues in Historic England to improve the management of key historic sites and help reduce risk. It has

been a very successful year with 103 sites removed for positive reasons, including Berry Hillfort, near Torridge in Devon, following clearance and vegetation management, which will be safeguarded into the future by a dedicated a team of volunteers. We also visit and identify new sites for inclusion with 83 new entries assessed and added to the Register, including: 18 buildings or structures, 47 archaeological entries, 14 places of worship, 3 conservation areas and one historic wreck – The Colossus, located off the Isles of Scilly.

The reasons why sites become at risk are varied – from changing agricultural practices to natural events like storms or flooding. Loss and deterioration is also sometimes caused by economic circumstances or even neglect. We have been working to help address this by engaging with partners to survey and better understand risk, recently funding the Cornish Archaeology Service to survey and come up with positive strategies for sites on the Isles of Scilly. In addition we are working with volunteers to help monitor sites in Areas of Outstanding

Natural Beauty in locations including The South Dorset Ridgeway (where volunteers visited over 50 sites), Quantock Hills, Bodmin Moor and in the Cotswolds. We are working closely with the National Parks for Exmoor and Dartmoor where we share a staff member dedicated to addressing 'at risk' sites.

Building local partnerships with local authorities, supporting enforcement action where necessary, working on grant aided projects (which sometimes include the Heritage Lottery Fund, National Trust, Architectural Heritage Fund, and Natural England) as well as private individuals and trusts can produce excellent outcomes. Our case studies at Mount Batten Tower and the Lizard Windmill as well as the successful on-going project to conserve Brandy Bottom Colliery are proof of what can be achieved. Historic England grants of over £1.175m have been carefully targeted to help reduce risk for 67 entries including the Stipples Stones, stone circle on Bodmin Moor. Successful rescues can be recognised and celebrated, with over 30 South West-based projects nominated for a Historic England Angel Award. These include many exceptional ones such as the restoration of the Clevedon Pier, North Somerset, which can now be safely enjoyed by many visitors to the region. We wish the best of luck to all the shortlisted projects.

John Ette Principal Adviser, Heritage at Risk

Cover image: Part of the wider Bristol Coalfield, **Brandy Bottom** is a rare example of the remains of a complete 19th century steam powered colliery. It closed in 1936 and has been derelict ever since. The site has been on the Heritage at Risk Register since 2012 but work is now progressing apace to record, stabilise and repair the structures. Volunteers from the Avon Industrial Buildings Trust (AIBT) hold the lease on the monument and, with grant assistance from Historic England, are well on the way to improving the condition of the site so that it might be removed from the Register.



There are 1,536 assets on the South West Register, 26 fewer than in 2015

Old Windmill Landewednack, Cornwall



A very early tower mill, scheduled and listed grade II, which dates from the late 17th century.
Originally for grinding grain, it was reused in the Second World War as a Home Guard observation platform. The windmill is a prominent and much-loved feature in the landscape, serving as a famous land and

seamark since the 17th century. Use as a windmill is well-documented but seems to have been intermittent; it is also famous as the den, in the 18th century, of the locally notorious 'Windmill Gang' of highwaymen!

The mill was added to the 2013 Heritage at Risk Register due to structural problems following removal of a temporary roof in the 1960s. The building was in an increasingly fragile state, requiring urgent repair and conservation. A significant concern was around the

Second World War opening on the west side of the tower, where timber supports had rotted away, leading to cracks and a loss of masonry. In addition, the earth mortar of the building had substantially eroded, leaving large voids, and the building was suffering movement following loss of the roof and floors.

The windmill is owned by the Cornwall Wildlife Trust and sits on the edge of a nature reserve. Historic England worked with the Trust, and with Natural England and the Heritage Lottery Fund (HLF), to arrive at an innovative and constructive solution. The strikingly designed work, funded mainly by the HLF, involved construction within the shell of the windmill of a free-standing structure to support a roof, spiral steps and a viewing platform. The roof will help to protect the tops of the walls. This not only rescued the building but also provided an imaginative new use, allowing visitors to overlook the Lizard and the adjacent nature reserve.

Mount Batten Tower Plymouth, Devon

Mount Batten Tower is sited on a promontory jutting into Plymouth Sound. It was built as a gun tower to help defend the harbour entrance, probably during 1645-6, and is both listed grade II* and a part of a scheduled monument.

The tower is built of rubble with walls over three metres thick. Its entrance door is at first floor level, which helped protect it from attack. Up to eight guns were sited on the flat stone roof. Beneath this, the upper chamber has a stone vault supporting the roof, and a large fireplace .There is a smaller fireplace to the cellar. The interior is lit by small windows on the more protected north side.

Mount Batten Tower was added to the Heritage at Risk Register in 2015. Water was leaking through the walls, access was slippery, the oak lintels had rotted and there has been falls of stone internally. Historic England and Plymouth City Council have funded repairs during 2016.



The tower is now free of leaks and stonework and lintels are secure. It will be removed from the Heritage at Risk Register early next year.

Further money from the Coastal Revival Fund will provide a guard-rail around the parapets. Plans for a variety of new uses are underway.

50th Anniversary of Conservation Areas

In 2017, Historic England will celebrate the 50th anniversary of conservation areas. These precious historic areas, from urban and industrial to rural and remote, create a strong sense of place and are likely to be what you think of when you think of special local character.

We'll carry out research into people's attitudes towards conservation areas and the challenges they

face in protecting them. We also plan to analyse local authorities' conservation area survey data to better understand what puts conservation areas up and down the country at risk. Finally, at a time when local authority resources are under pressure, we'll ask how local civic groups and organisations can become more involved to help safeguard conservation areas.

For more information contact:

John Ette, Historic England South West 29 Queen Square, Bristol, BS1 4ND

Telephone: 0117 975 1308

Email: southwest@HistoricEngland.org.uk

Twitter: @HE_SouthWest

For a different format of this document contact our customer services department on:

Telephone: 0370 333 0608 Textphone: 0800 015 0516

 ${\it Email: {\bf customers@HistoricEngland.org.uk}}$

Product code: 52042

Find out what's at risk by searching or downloading the online Heritage at Risk Register at:

HistoricEngland.org.uk/har

THE REGISTER

Content and criteria

DESIGNATION

Definition

All the historic environment matters but there are some elements which warrant extra protection through the planning system. These are included in the National Heritage List for England (NHLE), an online searchable database of designated assets. Since 1882, when the first Act protecting ancient monuments and archaeological remains was passed, government has been developing the designation system. Listing, which is applied to buildings, emerged from the post-Blitz 1940s Planning Acts. There are now nearly 400,000 designated assets on the NHLE including listed buildings, scheduled monuments, registered parks and gardens, registered battlefields and protected wreck sites.

Historic England, as the government's expert adviser, is responsible for making recommendations – but it is still the Secretary of State at the Department for Culture, Media and Sport who makes the decisions on whether an asset is designated. Understanding and appreciation develop constantly, which makes keeping the designation base up-to-date a never-ending challenge.

While still responding to threat-driven cases, our approach is now more strategic, based around thematic and area-based projects. Recent developments have seen a greater striving for openness and transparency in the process of designating a site, and better communication of what makes something special.

In June 2016 Historic England launched Enriching the List, a crowdsourcing initiative opening up the entries on the National Heritage List to contributions by users. Anyone can register as a volunteer and submit extra information about one of the assets on the List or submit photographs to illustrate it. This additional content will then be available for anyone to view with but separate from the official List Entry.

Alongside the nationally designated assets found on the National Heritage List for England are locally designated assets. Best known are conservation areas, but local authorities can also create lists of locally valued assets. Most archaeological sites of significance are not scheduled, but rely on local identification and management for their protection.

LISTED BUILDINGS

Listing is by far the most commonly encountered type of designation. A listed building (or structure) is one that has been designated as being of special architectural or historic interest. The older and rarer a building is, the more likely it is to be listed. Buildings less than 30 years old are listed only if they are of very high quality and under threat. Listing is mandatory: if special interest is believed to be present, then the Department for Culture Media and Sport has a duty to add the building to the List.

Listed buildings are graded I, II* and II. Grade I buildings are of outstanding interest, and II* are particularly important buildings of more than special interest; together they amount to 8% of all listed buildings. The remaining 92% are of special interest and are listed grade II.

There are over 376,000 listed entries on the NHLE of buildings of special architectural or historic interest. Entries on the statutory list sometimes group together a number of separate buildings: a terrace will be counted as one entry, rather than as separate units. Entries on this Register reflect how buildings are grouped and recorded on the statutory list.

Structures can occasionally be dual designated (both listed as buildings and scheduled as monuments). In such cases, scheduling controls take precedence.

SCHEDULED MONUMENTS

Scheduled monuments include single archaeological sites and complex archaeological landscapes. Nearly 20,000 examples have been designated because of their national importance. Scheduled monuments are not graded. They cover human activity from the prehistoric era, such as burial mounds, to 20th century military and industrial remains. For the millennia before written history, archaeology is the only testament to innumerable generations of people of whom there is no other record.

The later 20th century saw unprecedented changes to the landscape. As a result, some types of historic site that once were commonplace began to become rare. Those that survive often represent just small islands of what once characterised broad sweeps of our towns and countryside. Although protected by law, scheduled monuments are still at risk from a wide range of processes and intense pressures outside of the planning system. These include damage from cultivation, forestry and, often most seriously of all, wholly natural processes such as scrub growth, animal burrowing and coastal erosion. Scheduling is discretionary, and many archaeological sites of potential importance are not designated. Instead, they are managed through the planning system and other regimes.

REGISTERED PARKS AND GARDENS

There are over 1,600 designed landscapes on the current Historic England Register of Historic Parks and Gardens of Special Historic Interest. These registered landscapes are graded I, II* or II, and include private gardens, public parks and cemeteries, rural parkland and other green spaces. They are valued for their design and cultural importance, and are distinct from natural heritage designations.

Inclusion on the Historic England Register of Historic Parks and Gardens brings no statutory controls, but there is a clear presumption in favour of upholding their significance in government planning guidance, so they do gain protection. Local authorities are required to consult Historic England on applications affecting sites registered as grade I or II*, and the Gardens Trust on sites of all grades. The setting of other designated heritage assets can also protect registered landscapes.

REGISTERED BATTLEFIELDS

Historic England's Register of Historic Battlefields was set up in 1995, and is our youngest category of designation. Its aim is to protect and promote those sites where history was made through military engagement which can be securely identified on the ground. They range from the Battle of Maldon (991) to Sedgemoor (1685): almost half date from the period of the civil wars in the mid-17th century. These special places, where often thousands were killed, deserve our recognition and respect. Recently, additions have been made to the Register of Historic Battlefields for the first time since its creation. There are now 46 registered battlefields.

Protection is needed to prevent encroachment through inappropriate development, or insensitive (and damaging) metal detecting, which can permanently alter the archaeological record. As with registered parks and gardens, there is a clear presumption in favour of protecting registered battlefields in government planning policy.

PROTECTED WRECK SITES

England's 49 protected wreck sites represent a tiny proportion of the 33,000 or so pre-1945 wrecks and recorded casualties that are known to lie in the territorial waters. Wreck sites can be of importance for different reasons: the distinctive design or construction of a ship, the story it can tell about its past, its association with notable people or events and its cargo. The Protection of Wrecks Act 1973 empowers the appropriate Secretary of State to designate a restricted area around a vessel to protect it or its contents from unauthorised interference, and Historic England administers the attendant licensing scheme for divers seeking access.

CONSERVATION AREAS

Conservation areas are designated by local authorities and are areas of particular architectural or historic interest, the character or appearance of which it is desirable to preserve or enhance. For almost 50 years, ever since the 1967 Civic Amenities Act, conservation areas have proved a highly effective mechanism for managing change on an area-wide basis. There are currently nearly 10,000 conservation areas in England including town and city centres, suburbs, industrial areas, rural landscapes, cemeteries and residential areas. They form the historic backcloth to national and local life and are a crucial component of local identity.

Criteria for inclusion on the Register

RISK ASSESSMENTS

Heritage assets included on the Register are risk assessed according to the nature of the site rather than the type of designation. Building or structure assessments are used for secular listed buildings and structural scheduled monuments, typically masonry remains. Archaeology assessments are used for scheduled earthworks and below-ground remains. Thus a scheduled monument may appear on the Register in either or both the building and structure and the archaeology sections depending upon what puts it at risk. Listed buildings that are in use as places of worship are assessed using the places of worship assessment. Registered parks and gardens, conservation areas, battlefields and protected wreck sites have their own assessments because they each have their own particular characteristics and factors that may put them at risk.

BUILDINGS AND STRUCTURES

To be considered for inclusion on the Register, buildings or structures must be:

- designated and included on the National Heritage List for England
- a grade I or II* listed building
- a grade II listed building in London
- a structural scheduled monument with upstanding remains
- in secular (non-worship) use

Buildings or structures are assessed on the basis of condition and, where applicable, occupancy (or use) reflecting the fact that a building which is occupied is generally less vulnerable than one that is not.

Occupancy (or use) is assessed as 'vacant', 'part occupied', 'occupied', 'not applicable', or occasionally, 'unknown'. Many structures fall into the 'not applicable' category for example: ruins, walls, gates, headstones or boundary stones.

Condition is assessed as 'very bad', 'poor', 'fair' or 'good'. The condition of buildings or structures on the Register is typically very bad or poor, but can be fair or, very occasionally, good. This reflects the fact that some buildings or structures are vulnerable because they are empty, underused or face redundancy without a new use to secure their future. Assessing vulnerability in the case of buildings in fair condition necessarily involves judgement and discretion. A few buildings remain on the Register in good condition, having been

repaired or mothballed, but still awaiting a new use or occupancy.

Buildings or structures are removed from the Register when they are fully repaired/consolidated, and their future secured either through occupation and use, or through the adoption of appropriate management.

PLACES OF WORSHIP

To be considered for inclusion on the Register places of worship must be designated and listed grade I, II* or II on the National Heritage List for England, and be used as a public place of worship at least six times a year.

Places of worship are assessed on the basis of condition only. If a place of worship is in very bad or poor condition it is added to the Register. This includes places of worship which are generally in fair or good condition but have major problems with one key element, like the tower.

Historic England has visited and assessed listed places of worship considered to be in poor or very bad condition according to local assessments. Those that are identified as at risk are included on the Register.

Once on the Register, places of worship can move through the condition categories (e.g. from very bad to poor, to fair, even good) as repairs are implemented and the condition improves, until they are fully repaired and can be removed from the Register. This means that there are some places of worship in good condition on the Register but with outstanding issues still to be resolved at the time when they were assessed.

ARCHAEOLOGY

To be considered for inclusion on the Register archaeological sites must be designated as scheduled monuments and included on the National Heritage List for England. Archaeology assessments cover scheduled earthworks and buried archaeology. The risk assessment is based on their condition and vulnerability, the trend in their condition, and their likely future vulnerability. A site's condition is expressed in terms of the scale and severity of adverse effects on it ranging from 'extensive significant problems', to 'minor localised problems'.

Archaeological entries are removed from the Register once sufficient progress has been made to address the identified issues, and a significant reduction in the level of risk has been demonstrated.

PARKS AND GARDENS

To be considered for inclusion on the Register parks and gardens must be designated as grade I, II* or grade II and included on the National Heritage List for England. Parks and gardens are assessed in terms of condition and vulnerability. Steps being taken by owners to address problems are also taken into consideration.

Parks and gardens assessed as being at risk are typically affected by development and neglect. They have frequently been altered by development or are faced with major change. The original function of these landscapes has often changed and divided ownership leads to the loss of their cohesive historic design.

Park and garden entries are removed from the Register once steps have been taken to address issues and positive progress is being made.

BATTLEFIELDS

To be considered for inclusion on the Register battlefields must be designated and included on the National Heritage List for England. Battlefields deemed to be at risk of loss of cultural significance are included on the Register.

The principal risks and threats are:

- development pressure e.g. encroachment of buildings
- pressures of particular use within the site e.g. arable cultivation
- damage e.g. unregulated metal detecting

Battlefields are removed from the Register either when damaging activities cease, are managed, or when threats recede due to effective planning.

WRECK SITES

To be considered for inclusion on the Register wrecks must be designated and included on the National Heritage List for England. Wreck sites are assessed based on their current condition, vulnerability and the way they are being managed.

Wrecks are vulnerable to both environmental and human impacts. Risks that contribute to inclusion on the Register range from unauthorised access to erosion and fishing damage.

The monitoring process ensures that the significance of the site is identified and maintained. In spite of the inherent difficulties in caring for this type of site, careful management must be maintained.

Wrecks are removed from the Register once an appropriate management and monitoring regime is operational.

CONSERVATION AREAS

Historic England has asked every local authority in England to complete (and update as appropriate) a survey of its conservation areas, highlighting current condition, threats and trends. Conservation areas that are deteriorating, or are in very bad or poor condition and not expected to change significantly in the next three years, are defined as being at risk.

The approach taken to assess conservation areas at risk has been refined since the first survey in 2008/2009. The information provides a detailed assessment of each conservation area. An overall category for condition, vulnerability and trend is included for each conservation area on this Register. Conservation areas identified as at risk in 2009, but not reassessed since using the revised methodology, are included on the Register but with limited information.

Conservation areas are removed from the Register once plans have been put in place to address the issues that led to the conservation area being at risk, and once positive progress is being made.

Reducing the risks

One of the primary aims of the Historic England Corporate Plan 2015-2018 is reducing the risk to heritage assets. In order to achieve this aim we are working to:

- better understand the nature and extent of risk
- encourage others to save and re-use heritage at risk
- build the capacity of the sector to deliver solutions for heritage at risk
- provide advice and grants to help remove heritage from the Register

Dedicated Heritage at Risk teams in our nine regional offices are tasked with achieving this aim.

Whilst each type of heritage asset and individual site will require its own approach and solution, there are some general approaches that are relevant to all 'at risk' assets. Finding solutions for heritage at risk requires working in close partnership with owners, local planning authorities and a wide variety of other organisations. The provision of clear advice is essential to further understanding of heritage at risk.

Maintenance and occupation or use (where appropriate) are essential in preventing heritage from becoming at risk. Maintenance of assets already at risk can prevent them from decaying further. Without maintenance, the cost of repair and consolidation escalates the challenge for owners and occupiers increases, and the scope for affordable solutions declines.

The Heritage at Risk Register helps us understand what factors lead to heritage assets becoming at risk, what action is most likely to influence their condition and where resources can be focused to best effect. Historic Environment Records and local heritage at risk registers, maintained by local authorities, are additional repositories of information on local historic assets. They underpin the work of local authority historic environment services and can help improve the protection, conservation and management of heritage assets.

Historic England provides a wide range of published guidance on reducing the risks, including: finding partners, funding, new uses for heritage assets, and enforcing urgent works and repairs. These are available to download from our website, www.historicengland.org.uk. Key publications and guidance are listed on pages XV-XVI.

BUILDINGS AND STRUCTURES

Our nine regional teams can help existing and potential owners, developers and local authorities with the assessment of risk and the identification of appropriate programmes of repair. They can advise on the benefits of additional survey and assessment, help with feasibility studies and with brokering solutions. In particularly difficult cases, they can draw on the additional expertise of our national advisers specialising in structural engineering, quantity surveying, development economics, enforcement and planning law.

Historic England can help with access to funding. We have two principal grant streams ourselves: Repair Grants for Heritage at Risk for all asset types and Section 17 Management Agreements which are smaller grants for scheduled monuments. More information on funding can be found on the Historic England website. The support of other grant providers, including the Heritage Lottery Fund and Natural England, is also critical.

We know how useful our own Register is in managing risk, prioritising action and engaging partners. We are therefore working with local authorities to encourage them to develop strategies for tackling buildings in poor condition. These strategies should include the use of enforcement powers; 'Stopping the Rot' is our published guidance on this. Our Heritage at Risk Solicitor can provide training and support for local authorities considering enforcement action. In certain circumstances we can also provide grant aid to underwrite the cost of serving Urgent Works and Repairs Notices.

Building preservation trusts (BPTs) offer a tried and tested way of saving buildings at risk. We have close links with the <u>Architectural Heritage Fund</u> and fund their regional support officers to work across the country. They help BPTs and other notfor-profit organisations to access funding, carry out feasibility studies and develop solutions for buildings at risk. The <u>Heritage Network Trust</u> also provides information about support officers and BPTs. Guidance and case studies are available on the <u>Historic England</u> website.

PLACES OF WORSHIP

Regular maintenance helps to keep all buildings in good condition but those suffering major problems need repairs to minimise the risks to both the structure and the contents. Keeping drains and gutters clear so that water is taken away from the building efficiently is the most important thing congregations can do as this stops small problems developing into unnecessary crises. The overflowing gutter soon soaks the wall beneath, rots the roof timbers behind it and makes the whole building vulnerable.

In some areas congregations group together to engage reputable contractors at competitive rates to clear gutters and rainwater goods. Such cooperation enables them to get good quality work carried out at reasonable prices by firms that understand historic buildings. The <u>Maintenance Cooperatives Project</u> run by the Society for the Protection of Ancient Buildings helps to connect, inform and empower those people who look after places of worship. Other successful initiatives include the Yorkshire Maintenance Project run by the National Churches Trust.

The Heritage Lottery Fund runs the <u>Grants for Places</u> of <u>Worship</u> scheme. The main focus of the scheme is fabric repairs but it also provides funds for modest changes to enhance community use of the building. Historic England's architects and surveyors, based in our regional Heritage at Risk teams, provide technical advice to the Heritage Lottery Fund on fabric repairs to ensure appropriate conservation standards are met.

The Government's <u>Listed Places of Worship scheme</u>, enabling the reclaiming of VAT on eligible repairs, maintenance and authorised alterations, is available to all listed places of worship, whether they have obtained grants or are funding work themselves. Local and national charities also offer grants.

Historic England supports congregations wanting to keep their places of worship in use and recognises the need for appropriate new facilities such as kitchens and toilets that are sensitive to the building's special character. New Work in Historic Places of Worship helps congregations understand how changes can be achieved.

A network of support officers, employed locally but part funded by Historic England, offers direct advice and encouragement to congregations. Projects to effect repairs and develop necessary new facilities for both the community and visitors are breathing a new lease of life into these treasured parts of our heritage.

ARCHAEOLOGY

The excellent progress which is being made with reducing the number of scheduled monuments on the Register continues to demonstrate the value which owners and land managers are placing upon the positive management of archaeological sites.

The large majority of the 19,850 scheduled monuments in England are on land classified as agricultural. Effective information sharing with Natural England and Defra is therefore of great importance for prioritising management action and for targeting agrienvironment grant schemes to best effect. This has been especially important under the new Countryside Stewardship Scheme, under which the first agreements commenced in January 2016. Historic England, Natural England and local authority curators have collaborated on developing a new web portal for the scheme which provides local advice to support landowner applications. Our work in partnership with

Natural England on agri-environment schemes has removed 778 scheduled monuments from the Register since 2009. We also continue to work closely with the Heritage Lottery Fund to identify the nationally important monuments deserving of grant-aid for enhanced conservation, presentation and access projects.

Loss and damage as a consequence of arable cultivation remains the greatest source of risk to scheduled monuments on the Register. The Conservation of Scheduled Monuments in Cultivation (COSMIC) project has provided updated risk assessments for all sites affected by arable cultivation on the Register. It provides bespoke recommendations for each monument, enabling cultivation to continue where it does not present a risk. It will also be an important tool for advising owners on the longer term management of their monuments as the existing ten year Environmental Stewardship agreements gradually expire.

Although great progress has been made, analysis of entries on the Register shows that prehistoric barrows continue to be one of the most 'at risk' types of archaeological site on the Register. Unmanaged woodland, tree, scrub and bracken growth remains one of the most widespread causes of long-term damage to both urban and rural archaeological sites - even if the effects are not as visible or as immediately destructive as other processes. In most cases simple, low cost but regular maintenance is the key. The delivery of this will always be reliant upon the help and goodwill of landowners.

PARKS AND GARDENS

Although a statutory list, the Register of Historic Parks and Gardens of Special Historic Interest in England in itself brings no additional statutory powers, instead it is used in the development control process to provide a valuable tool for the protection of the sites it includes. The Government's National Planning Policy Framework (NPPF) stresses the desirability of sustaining and enhancing the significance of all heritage assets and finding viable uses consistent with their conservation.

The NPPF states that great weight must be given to the conservation of sites included on the Register of Historic Parks and Gardens of Special Historic Interest and that substantial harm or loss of such features can only be justified in exceptional cases.

A great many historic parks and gardens are either privately owned or held in trust. In addition, local authorities are responsible for nearly all the public parks and cemeteries in our towns and cities. Registered parks and gardens are typically large, complex heritage assets, many of them in multiple ownership. It can take years to identify and implement proposals to improve their condition and trajectory. To help reduce the risks, Historic England encourages and works with owners to develop conservation management strategies. Landscape architects working in our Heritage at Risk teams can help tailor conservation management plans and funding packages for individual landscape features or whole sites. We work with partners, such as Natural England and the Heritage Lottery Fund, to help source funding to secure sustainable futures for parks and gardens at risk.

BATTLEFIELDS

As with registered parks and gardens, the Register of Historic Battlefields brings no additional statutory controls to registered battlefields, but the National Planning Policy Framework makes it clear that registered battlefields are of equal significance to scheduled monuments, buildings listed grade I and II*, registered parks and gardens and protected wreck sites. Therefore, the positive conservation and management of registered battlefields is a core element of current heritage legislation.

Historic England continues to work with owners to develop management plans for registered battlefields and, in appropriate cases, contribute towards the cost of management plans. We work to develop positive landscape strategies with owners and partners such as Defra through Environmental Stewardship schemes. In some circumstances, we may encourage the conversion from arable to pasture of especially sensitive locations to protect battlefield archaeology from the effects of ploughing and as part of a wider drive to prevent unauthorised or damaging metal detecting.

Historic England also continues to encourage greater access to battlefields and the improvement of their amenity value and visitors' understanding of the impact these dramatic historic events had on our development as a nation.

Local authorities can also invite comments from the Battlefields Trust on planning applications affecting the setting of registered battlefield sites.

WRECK SITES

At the strategic level, the major sources of risk to protected wreck sites have been identified. In terms of high priority sites, practical requirements have also been implemented through conservation management plans and appropriate intervention.

Risks to protected historic wreck sites can often be reduced through education, provision of marker buoys, or planning policies that take full account of their

national importance. However, some sites require significant resources to stabilise their condition or to carry out detailed archaeological assessments of their conservation requirements. Although Historic England has statutory power to allocate funds to promote the preservation and maintenance of protected wreck sites, its financial resources can solve only a small proportion of the problems.

In spite of the inherent difficulties with caring for this type of site, careful management must be maintained if we are to avoid the loss of wreck sites. It is therefore close cooperation between the owners of protected wreck sites (where known), authorised divers and all organisations charged with care for the marine and coastal environment, that will make the real difference to their long term survival.

Practical advice on the management of historic wreck sites, whether at the coast edge or under water, is available from <u>Historic England</u>.

CONSERVATION AREAS

Looking after conservation areas is a responsibility shared by those of us who live, work or do business in them as well as those of us whose job it is to manage them or make decisions about their future.

The reasons conservation areas become at risk are difficult to address as they can cover large areas of land; they include streets, spaces, archaeology and trees as well as buildings and structures and therefore involve many different owners and approaches to management.

Local authorities complete the Conservation Areas Survey, providing us with an understanding of what is particularly affecting the character and appearance of conservation areas, what is working well or what is putting them at risk. Strong planning policies, guidance and a clear management strategy for individual conservation areas, backed up by effective enforcement, are all critical in managing change in these areas. Local authorities across the country continue to see their resources reduced, and this is making their task more difficult to deliver. Armed with the information provided by conservation area surveys, we, local authorities and other partners will have the evidence to direct resources much more accurately towards those conservation areas at greatest risk.

There are opportunities for members of the local community to get involved with protecting and enhancing their conservation area, either individually or through groups. Some local groups have helped to prepare character appraisals and management plans for conservation areas whilst others have carried out their own assessments to identify management issues.

Key statistics

BUILDINGS AND STRUCTURES

- Nationally, 3.8% of grade I and II* listed buildings (excluding places of worship) are on the Register. In the South West the percentage is 3.0% (161 listed secular buildings).
- 8 building or structure entries have been removed from the 2015 South West Register because their futures have been secured, and 18 have been added.
- 59.8% of buildings or structures (110) on the South West baseline 1999 Register have been removed because their futures have been secured, compared with the national figure of 61.2%.

PLACES OF WORSHIP

- Nationally, 6.3% of listed places of worship are on the Register. In the South West, 6.1% (178) are on the Register.
- 18 places of worship have been removed from the South West Register following repair work, and 14 have been added.

ARCHAEOLOGY

- 2,528 (13.9%) of England's 19,848 scheduled monuments are on the Register. 1,144 (16.4%) of the South West's 6,006 scheduled monuments are on the Register.
- 68 archaeology entries have been removed from the 2015 South West Register for positive reasons, and 47 have been added.
- 34.8% of archaeology entries (495) on the South West baseline 2009 Register have been removed for positive reasons, compared with the national figure of 42.2%.
- Nationally, damage from arable cultivation is the greatest cause of risk affecting 39% of

archaeological entries on the Register. In the South West the proportion is 31.8%. The risk to 33.8% of entries on the South West Register is from unrestricted plant, scrub and tree growth. The national figure for plant, scrub and tree growth is 26.2%.

PARKS AND GARDENS

- 95 (5.8%) of England's 1,639 registered parks and gardens are on the Register. Of the 300 registered parks and gardens in the South West, 17 (5.7%) are on the Register.
- I park and garden entries has been removed from the 2015 South West Register for positive reasons, and none have been added.

BATTLEFIELDS

Of the 46 registered battlefields in England, 6
(13.0%) are on the Register. Of the 10 registered
battlefields in the South West, 1 is on the Register.

WRECK SITES

 Of the 49 protected wreck sites around England's coast, 6 (12.2%) are on the Register. I of the South West's 24 protected wreck sites is on the Register.

CONSERVATION AREAS

- 8,286 of England's 9,848 conservation areas have been surveyed by local authorities and 496 (6.0%) are on the Register. Of the 1,561 conservation areas in the South West, 1,174 have been surveyed and 34 (2.9%) are on the Register.
- 8 conservation areas have been removed from the 2015 South West Register for positive reasons, and 3 have been added.

HISTORIC ENGLAND FUNDING

• £1.2 million in grant was spent on 66 entries on the South West Register during 2015/16.

Risk assessments of heritage assets are based on the nature of the site. Buildings and structures include listed buildings (excluding listed places of worship) and structural scheduled monuments; archaeology assessments cover earthworks and buried archaeology.

Publications and guidance

Historic England has produced the following publications relating to heritage at risk, including:

<u>Assessment of Heritage at Risk from Environmental</u> <u>Threat: Key Message</u> (2013)

<u>Caring for Places of Worship 2010</u> (2010) – a report on the condition of England's listed places of worship and the needs of the congregations

COSMIC 3 — Grappling with a 140-Year-Old Conservation Problem (2014) — <u>Historic England</u> Research News 21, available online

<u>Counting our Heritage: a Heritage at Risk Survey for High Peak Staffordshire Moorlands by Community Volunteers</u> (2013)

Heritage at Risk 2010 - Report (2010)

Heritage at Risk: Conservation Areas (2009)

Heritage at Risk 2016 – national summary leaflet and regional summary leaflets for: East Midlands, East of England, London, North East, North West, South East, South West, West Midlands, and Yorkshire

Heritage at Risk Online Register – detailed listings for: East Midlands, East of England, London, North East, North West, South East, South West, West Midlands, and Yorkshire can be downloaded from our website or viewed on an interactive database.

<u>How to Assess the Condition of Historic Buildings</u> – an on-line introduction to assessing condition.

<u>Monuments at Risk (2008)</u> – summary of scheduled monuments at risk for: East Midlands, East of England, London, North East, North West, South East, South West, West Midlands, and Yorkshire

<u>Protected Wreck Sites at Risk: A Risk Management</u> <u>Handbook</u> (2008)

Saving London: 20 Years of Heritage at Risk in the Capital (2010)

<u>Stopping the Rot: A Guide to Enforcement Action</u> <u>to Save Historic Buildings</u> (2016)

<u>Vacant Historic Buildings: An Owner's Guide to</u> <u>Temporary Uses, Maintenance and Mothballing</u> (2011)

HERITAGE AT RISK ON THE WEB

To find out more about the Heritage at Risk programme visit <u>Heritage at Risk</u> where you will find an interactive database providing detailed information on all heritage sites at risk nationally.

Details of all nationally designated historic places in England are available in one place on the <u>National Heritage List for England</u> online database. Further information about the different classes of designated heritage assets, including listed buildings, scheduled monuments, registered parks and gardens, registered battlefields and protected wreck sites can be viewed at the same address.

CONSERVATION POLICIES AND GUIDANCE

The following publications are among the numerous guidance documents available on our website – <u>Historic England Publications</u>.

<u>Caring for Historic Graveyard and Cemetery</u> <u>Monuments</u> (2011)

Caring for Our Shipwreck Heritage: Guidelines on the First Aid Treatment and Conservation

Management of Finds Recovered from Designated Wreck Sites Resulting from Licensed Investigations (2012)

<u>Caring for Places of Worship</u> (2010) – a practical booklet for everyone involved in caring for England's listed places of worship

<u>Conservation Area Designation, Appraisal and Management</u> (2016)

Conservation Principles, Policies and Guidance for the Sustainable Management of the Historic Environment (2008)

Conservation and Management of War Memorial Landscapes (2016)

The Conservation, Repair and Management of War Memorials (2015)

Constructive Conservation in Practice (2008)

<u>Constructive Conservation: Sustainable</u> <u>Growth for Historic Places</u> (2013)

<u>Creativity and Care: New Works in English Cathedrals</u> (2009)

The Disposal of Heritage Assets: Guidance Note for Government Departments and Non Departmental Public Bodies (2010)

Enabling Development and the Conservation of Significant Places (2008)

Farming the Historic Landscape: Caring for Archaeological Sites on Arable Land (2004)

Farming the Historic Landscape: Caring for Archaeological Sites in Grassland (2004)

Farming the Historic Landscape: Caring for Historic Parkland (2005)

Guidance notes and application forms for grants:

- <u>Historic England Grant Schemes</u> overview of all our current grant schemes
- Grants to Local Authorities to Underwrite Urgent Works Notices (1998)
- Acquisition Grants to Local Authorities to Underwrite Repairs Notices (1998)
- Repair Grants for Heritage at Risk (2015)

Guidance on Looking after Historic Buildings

Guidance on Improving Streets and Public Spaces

Heritage Crime Prevention: A Guide for Owners, Tenants and Managers of Heritage Assets (2013)

Heritage Crime Risk: Quick Assessment Tool (2013)

<u>Heritage Works: the Use of Historic Buildings in Regeneration</u> (2013)

<u>Landscape Advice Note: Trees and the Law</u> (2014)

Managing Local Authority Heritage Assets: Some Guiding Principles for Decision Makers (2003)

Management and Maintenance of Historic Parks and Gardens. The English Heritage Handbook (2007)

New Uses for Former Places of Worship (2010)

New Work in Historic Places of Worship (2012)

Options for the Disposal of Redundant Churches and Other Places of Worship (2010)

Paradise Preserved: An Introduction to the Assessment, Evaluation, Conservation and Management of Historic Cemeteries (2007)

<u>Pillars of the Community: the Transfer of Local</u> <u>Authority Heritage Assets</u> (2015)

<u>Post-War Public Art: Protection, Care and Conservation</u> (2016)

<u>Practical Building Conservation</u> – revised ten-part series: Glass & Glazing; Metals, Mortars, Renders & Plasters; Stone; Timber; Building Environment; Concrete; Conservation Basics; Earth, Brick & Terracotta; Roofing (2012–2015)

<u>Scheduled Monument Consent: A Guide for Owners and Occupiers</u> (2014)

<u>Shared Interest: Celebrating Investment in the Historic Environment</u> (2006)

Theft of Metal from Church Buildings (2011)

<u>Valuing Places: Good Practice in Conservation Areas</u> (2011)

Key to the entries

The Register includes the following risk assessment types:

• Building or structure

(grade I and II* listed buildings, grade II listed buildings in London and structural scheduled monuments)

Place of worship

(grade I, II* and II listed buildings)

Archaeology

(scheduled monuments – earthworks and buried archaeology)

• Park and garden

(Registered parks and gardens)

Battlefield

(Registered battlefields)

Wreck site

(Protected wreck sites)

Conservation area

(Conservation areas)

Details are given here for all risk assessment types even if entries are not present in the Regional Register.

ORDER

Entries are grouped and ordered alphabetically, first by County (dark grey bands) or Unitary Authority (light grey bands), and then by Local Planning Authority (National Park/Unitary Authority/District or Borough).

A blank band denotes the end of a county and the beginning of a unitary authority.

Sites that straddle more than one local planning authority are included under the lead authority.

Within each planning authority, entries are grouped by risk assessment type in the following order:

- Buildings or structures
- Places of worship
- Archaeology
- Parks and gardens
- Battlefields
- Wreck sites
- Conservation areas

Within each risk assessment type, entries are ordered alphabetically by parish, locality and street/site name (except for conservation areas and protected wreck sites which are ordered by site name only).

DESIGNATION

The principal designation is noted for each entry and includes:

- Listed Building (LB) grade I or II*
- Listed Place of Worship grade I, II* or II
- Scheduled Monument (SM)
- Registered Park and Garden (RPG) grade I, II* or II
- Registered Battlefield (RB)
- Protected Wreck Site (PWS)
- Conservation Area (CA)

Other designations that apply to the designated site, including location within a World Heritage Site (WHS), are also noted.

If an entry is dual designated (both listed and scheduled), 'and' rather than a comma is used (eg 'Scheduled Monument and Listed Building grade I'). If a scheduled monument entry is dual designated with a number of listed buildings, each is separated by a semicolon.

The National Heritage List Entry Number is included for all entries (except conservation areas). If a site is dual designated, all relevant List Entry Numbers are noted.

CONDITION

For buildings (including places of worship), condition is graded as: 'very bad', 'poor', 'fair' and 'good'.

For sites that cover areas (scheduled monuments (archaeology assessments), parks and gardens, battlefields and wreck sites) one overall condition category is recorded. The category may relate only to the part of the site or monument that is at risk and not the whole site:

- extensive significant problems
- generally unsatisfactory with major localised problems
- generally satisfactory but with significant localised problems
- generally satisfactory but with minor localised problems
- optimal
- unknown (noted for a number of scheduled monuments that are below-ground and where their condition cannot be established).

For conservation areas, condition is categorised as: 'very bad', 'poor', 'fair' and 'optimal'.

If a site has suffered from heritage crime it is noted in the summary. Heritage crime is defined as any offence which harms the heritage asset or its setting and includes arson, graffiti, lead theft and vandalism.

OCCUPANCY/USE

For buildings (excluding places of worship) that can be occupied or have a use, the main vulnerability is vacancy or under-use. Occupancy (or use) is noted as follows:

- vacant
- part occupied
- occupied
- unknown
- not applicable

VULNERABILITY

Principal vulnerability is noted for archaeology assessments and may relate only to the part of the site that is at risk, and include:

- animal burrowing
- arable ploughing
- coastal erosion
- collapse
- deterioration in need of management
- scrub/tree growth
- visitor erosion

For parks and gardens, battlefields, wreck sites and conservation areas, vulnerability is noted as high, medium or low.

PRIORITY CATEGORY

Priority for action is assessed on a scale of A to F, where 'A' is the highest priority for a site which is deteriorating rapidly with no solution to secure its future, and 'F' is the lowest priority.

For buildings and structures and places of worship the following priority categories are used as an indication of trend and as a means of prioritising action:

- A Immediate risk of further rapid deterioration or loss of fabric; no solution agreed
- B Immediate risk of further rapid deterioration or loss of fabric; solution agreed but not yet implemented
- C Slow decay; no solution agreed
- D Slow decay; solution agreed but not yet implemented
- E Under repair or in fair to good repair, but no user identified; or under threat of vacancy with no obvious new user (applicable only to buildings capable of beneficial use)
- F Repair scheme in progress and (where applicable) end use or user identified; or functionally redundant buildings with new use agreed but not yet implemented.

For battlefields and wreck sites the following priority categories are used as a means of prioritising action:

- A No action/strategy identified or agreed (where trend is declining or unknown)
- B Action/strategy agreed but not yet implemented (where trend is declining or unknown)
- C No action/strategy identified or agreed (where trend is stable or improving)
- D Action/strategy agreed but not yet implemented (where trend is stable or improving)
- E Monitoring as appropriate (any trend)
- F Action implemented/strategy underway/scheme in progress (any trend)

Previous year priority categories are given in brackets, otherwise 'New entry' is noted.

'New entry – re-assessed' indicates an existing site on the Register that has been re-assessed using a different risk assessment methodology and is included on this year's Register under the new assessment type.

TREND

Trend for archaeology entries, parks and gardens, battlefields and wreck sites may relate only to the part of the site that is at risk and is categorised as:

- declining
- stable
- improving
- unknown

For conservation areas trend is categorised as:

- deteriorating
- deteriorating significantly
- no significant change
- improving
- improving significantly
- unknown

OWNERSHIP

A principal ownership category is given for each entry, and if sites are in divided ownership, a 'multiple' ownership category is noted.

CONTACT

This is the member of the Historic England local team who acts as a first point of contact for the case, and to whom enquiries should be addressed.

For conservation areas, the contact is the conservation/planning officer at the relevant local planning authority (indicated by 'LPA').

We are not in any sense agents for the owners of the sites included, but we will endeavour to put people in touch with them where appropriate.

ABBREVIATIONS

CA Conservation Area
HE Historic England
HLF Heritage Lottery Fund
LB Listed Building

LPA Local Planning Authority

NP National Park

PWS Protected Wreck Site RB Registered Battlefield RPG Registered Park and Ga

RPG Registered Park and Garden SM Scheduled Monument

UA Unitary Authority
WHS World Heritage Site

Entries on the Register by local planning authority

Local planning authority	Building and structure entries	Place of worship entries	Archaeology entries	Park and garden entries	Battlefield entries	Wreck site entries	Conservation area entries
BATH AND NORTH EAST S	OMERSET (UA)						
Bath and North East	3	ı	8	0	0	0	4
Somerset (UA)							<u>'</u>
BOURNEMOUTH (UA)		<u> </u>					1 .
Bournemouth (UA)	0	4	I	0	0	0	<u> </u>
BRISTOL, CITY OF (UA)		l .		1 .		_	l .
Bristol, City of (UA)	9	4	4	0	0	0	I
Bristol, City of (UA) / Bath and North East Somerset (UA) [†]	0	0	0	I	0	0	0
CORNWALL (UA)				1			'
Cornwall (UA)	33	27	179	ı	1	0	I
DEVON							
Dartmoor (NP)	2	0	180	0	0	0	0
East Devon	4	6	36	I	0	0	0
Exeter	I	3	0	0	0	0	0
Exmoor (NP)	0	0	5	0	0	0	0
Mid Devon	2	I	15	0		0	3
North Devon	2	10	17	0		0	ı
South Hams	8	16	25	0	0	0	0
Teignbridge	3	5	8	2		0	2
Torridge	3	14	39	0		0	1
West Devon	6	3	8	0	0	0	0
DORSET							
Christchurch	0	0	2	0	0	0	0
East Dorset	2	0	34	0		0	0
North Dorset	4	3	44	0		0	3
Purbeck	3	0	48	0		0	2
West Dorset	13	2	104	ı	0	0	0
Weymouth and Portland	3	0	4	0		0	ı
GLOUCESTERSHIRE			•				
Cheltenham	0	2	0	0	0	0	0
Cotswold	7	6	26	ī	0	0	0
Forest of Dean	4	10	7	0	0	0	0
Gloucester	6	0	0	0		0	2
Stroud	5	6	4	0		0	
Tewkesbury	6	4	6	0		0	
ISLES OF SCILLY (UA)	0	'	0	<u> </u>	U	J	
Isles of Scilly (UA)	2	0	34	0	0	0	0
ISLES OF SCILLY (UA) (OFF)			31	<u> </u>		<u> </u>	
Isles of Scilly (UA) (off)	0	0	0	0	0	ı	0
NORTH SOMERSET (UA)			<u> </u>	U U	· ·	'	
North Somerset (UA)	3	3	1	0	0	0	4
PLYMOUTH, CITY OF (UA)	, ,			U U	U	U	
Plymouth, City of (UA)	13	ı	14	0	0	0	0
POOLE (UA)	13		17	0	0	0	0
Poole (UA)	0	ı	ı	0	0	0	
SOMERSET	0	<u> </u>	<u> </u>	0	U	0	<u> </u>
Exmoor (NP)	0	0	22	0	0	0	0
Mendip	4	9	17	0		0	0
Sedgemoor	2	10	10	1	0	0	0
South Somerset	9	13	3	2		0	^
Taunton Deane	5	2	10	0		0	0
West Somerset	(114)	0	6		0	0	0
SOUTH GLOUCESTERSHIRE						-	
South Gloucestershire (UA)	6	l l		2	0	0	2

Local planning authority	Building and structure entries	Place of worship entries	Archaeology entries	Park and garden entries	Battlefield entries	Wreck site entries	Conservation area entries
SWINDON (UA)							
Swindon (UA)	2	0	11	0	0	0	0
TORBAY (UA)							
Torbay (UA)	4	I	1	3	0	0	1
WILTSHIRE (UA)							
Wiltshire (UA)	18	10	170	I	0	0	0
Wiltshire (UA) / New Forest (NP) [†]	0	0	1	0	0	0	0
TOTAL	198	178	1106	17	I	I	34

 $^{^{\}dagger}$ Sites that cross local planning authority boundaries

BATH AND NORTH EAST SOMERSET (UA)



© Historic England Archive

SITE NAME: King Edward's School, Broad Street, Bath

Listed Building grade II*, CA, DESIGNATION: WHS

CONDITION:

OCCUPANCY: Vacant/not in use

PRIORITY CATEGORY: E (E)

OWNER TYPE: Commercial company

LIST ENTRY NUMBER: 1395027 School dating from 1752. A scheme for use as a hotel was submitted but withdrawn in 2006. Works to repair the roof have been successfully completed. The threat of decay has therefore diminished but the building remains vacant. Permission for hotel use was granted in 2010 and renewed in 2013. Work has not been started as of May 2016.

Contact: Simon Ramsden 0117 975 0676



© Jim Warren

SITE NAME: Cleveland Baths, Hampton Row, Listed Building grade II*, CA, DESIGNATION: WHS CONDITION: Poor


Vacant/not in use PRIORITY CATEGORY:

D (D)

OWNER TYPE: Local authority

LIST ENTRY NUMBER: 1396146 Dating from 1815, Cleveland Baths are believed to be the oldest surviving public outdoor swimming pools in England. A diminutive Georgian crescent houses the changing rooms and Caretaker's Cottage. The Cleveland Pool Trust completed a business plan, condition survey and scheme design with Historic England grant aid in 2012. They were awarded Heritage Lottery Fund funding in 2014 and are undertaking Stage I project development works.

Contact: Sarah Ball 0117 975 0666



© Historic England

SITE NAME:	Hinton Priory, Hinton Charterhouse
DESIGNATION:	Scheduled Monument and Listed Buildings - 3 grade I, LB grade II
CONDITION:	Poor
OCCUPANCY:	N/A
PRIORITY CATEGORY:	C (C)
OWNER TYPE:	Private

1007014 and 1136191; LIST ENTRY NUMBER: 1320809; 1129461

Early C13 Carthusian monastery, chapter house and refectory still standing. Later stables, coach house and garden buildings incorporate earlier material and follow original complex layout of cloister and cells. All structures in use except chapter house, which is the area at risk. Some parts are in need of a condition assessment.

Contact: Sarah Ball 0117 975 0666



© Historic England

SITE NAME:	Church of the Holy Trinity, Newton St. Loe
DESIGNATION:	Listed Place of Worship grade II*, CA
CONDITION:	Poor
PRIORITY CATEGORY:	D (New entry)
OWNER TYPE:	Religious organisation
LIST ENTRY NUMBER:	1129501

Parish church consisting of west tower, nave, north aisle and porch, south aisle and porch, chancel and organ chamber/vestry. C14 origins with C15 three-stage tower with embattled parapet and pinnacles. Subsequent alterations to church included a restoration by CE Davis of Bath in 1857, whereby the chancel and roofs were rebuilt and the north aisle was added. The vestry has over many years suffered significant structural movement and requires repair. A Heritage Lottery Fund Grant for Places of Worship was offered in 2015 and project development work is underway in 2016.

Contact: Sarah Ball 0117 975 0666

SITE NAME:	Camerton Romano-British town and associated prehistoric and early medieval monuments, Camerton / Norton-Radstock		
DESIGNATION:	Scheduled Monument	LIST ENTRY NUMBER:	1013881
CONDITION:	Extensive significant problems	TREND:	Stable
PRINCIPAL VULNERABILITY:	Arable ploughing	NEW ENTRY?:	No
OWNER TYPE:	Private, multiple owners	CONTACT:	Alessandra Perrone 0117 975 1345

PRIORITY CATEGORIES

- Immediate risk of further rapid deterioration or loss of fabric; no
- solution agreed. Immediate risk of further rapid deterioration or loss of fabric: solution agreed but not yet implemented.
- Slow decay; no solution agreed.
- Slow decay; solution agreed but F not yet implemented.
- Under repair or in fair to good repair, but no user identified; or under threat of vacancy with no obvious new user (applicable only to buildings capable of beneficial
- Repair scheme in progress and (where applicable) end use or user identified; or functionally redundant buildings with new use agreed but not yet implemented.

Last year's priority category is shown in brackets (otherwise. New Entry is noted).

ABBREVIATIONS

SITE NAME:	Roman road 720 yards (660 metres) long, north of	Abbey Farm, Hinto	on Charterhouse
DESIGNATION:	Scheduled Monument	LIST ENTRY NUMBER:	1005421
CONDITION:	Extensive significant problems	TREND:	Declining
PRINCIPAL VULNERABILITY:	Arable ploughing	NEW ENTRY?:	No
OWNER TYPE:	Commercial company	CONTACT:	Alessandra Perrone 0117 975 1345
SITE NAME:	Stantonbury camp and adjacent sections of Wansdy	yke, Marksbury	
designation:	Scheduled Monument	LIST ENTRY NUMBER:	1002487
CONDITION:	Generally unsatisfactory with major localised problems	TREND:	Declining
PRINCIPAL VULNERABILITY:	Animal burrowing - extensive	NEW ENTRY?:	No
OWNER TYPE:	Crown	CONTACT:	Alessandra Perrone 0117 975 1345
SITE NAME:	Lansdown Roman camp, North Stoke		
DESIGNATION:	Scheduled Monument	LIST ENTRY NUMBER:	1005422
CONDITION:	Generally satisfactory but with significant localised problems	TREND:	Declining
PRINCIPAL VULNERABILITY:	Arable ploughing	NEW ENTRY?:	No
OWNER TYPE:	Private	CONTACT:	Alessandra Perrone 0117 975 1345
SITE NAME:	Little Down camp, North Stoke		
DESIGNATION:	Scheduled Monument	LIST ENTRY NUMBER:	1004677
CONDITION:	Extensive significant problems	TREND:	Declining
PRINCIPAL VULNERABILITY:	Arable ploughing	NEW ENTRY?:	No
OWNER TYPE:	Private	CONTACT:	Alessandra Perrone 0117 975 1345
SITE NAME:	Wansdyke: south east of Newbarn Farm, Norton N	Malreward	
DESIGNATION:	Scheduled Monument	LIST ENTRY NUMBER:	1003066
CONDITION:	Generally satisfactory but with significant localised problems	TREND:	Declining
PRINCIPAL VULNERABILITY:	Arable clipping	NEW ENTRY?:	No
OWNER TYPE:	Private	CONTACT:	Alessandra Perrone 0117 975 1345
SITE NAME:	Wansdyke: section 1230 yards (1120 metres) eastw	wards from Burnt H	House Inn, Southstoke
designation:	Scheduled Monument, WHS	LIST ENTRY NUMBER:	1007003
CONDITION:	Generally unsatisfactory with major localised problems	TREND:	Declining
PRINCIPAL VULNERABILITY:	Gardening	NEW ENTRY?:	No
OWNER TYPE:	Mixed, multiple owners	CONTACT:	Alessandra Perrone 0117 975 1345
SITE NAME:	Roman villa at Upper Hayes, Wellow		
DESIGNATION:	Scheduled Monument	LIST ENTRY NUMBER:	1007002
CONDITION:	Generally satisfactory but with minor localised problems	TREND:	Declining
PRINCIPAL VULNERABILITY:	Arable clipping	NEW ENTRY?:	No
OWNER TYPE:	Private	CONTACT:	Alessandra Perrone 0117 975 1345

PRIORITY CATEGORIES

- Immediate risk of further rapid deterioration or loss of fabric; no
- B Immediate risk of further rapid deterioration or loss of fabric; solution agreed but not yet implemented.

 C Slow decay; no solution agreed.

- D Slow decay; solution agreed but not yet implemented.

 E Under repair or in fair to good repair, but no user identified; or under threat of vacancy with no obvious new user (applicable only to buildings capable of beneficial use) use).

Repair scheme in progress and (where applicable) end use or user identified; or functionally redundant buildings with new use agreed but not yet implemented.

NOTE Last year's priority category is shown in brackets (otherwise, New Entry is noted).

ABBREVIATIONS

CA Conservation Area Listed Building LPA Local Planning Author NP National Park RPG Registered Park and G SM Scheduled Monumen UA Unitary Authority WHS World Heritage Site Conservation Area Listed Building Local Planning Authority National Park Registered Park and Garden Scheduled Monument

SITE NAME:	Keynsham Dapps Hill, Keynsham		
DESIGNATION:	Conservation Area, 9 LBs	NEW ENTRY?:	No
CONDITION:	Poor	TREND:	Deteriorating
VULNERABILITY:	High	CONTACT:	Adrian Neilson (LPA) 01225 477020
SITE NAME:	Keynsham High Street, Keynsham		
DESIGNATION:	Conservation Area, 30 LBs, SM	NEW ENTRY?:	No
CONDITION:	Very bad	TREND:	Deteriorating
VULNERABILITY:	Medium	CONTACT:	Adrian Neilson (LPA) 01225 477020
SITE NAME:	Midsomer Norton and Welton, Norton-Radstock		
SITE NAME: DESIGNATION:	Midsomer Norton and Welton, Norton-Radstock Conservation Area, 36 LBs	NEW ENTRY?:	No
		NEW ENTRY?: TREND:	No Improving
DESIGNATION:	Conservation Area, 36 LBs		
DESIGNATION: CONDITION: VULNERABILITY:	Conservation Area, 36 LBs Very bad Medium	TREND:	Improving
DESIGNATION: CONDITION:	Conservation Area, 36 LBs Very bad	TREND:	Improving
DESIGNATION: CONDITION: VULNERABILITY:	Conservation Area, 36 LBs Very bad Medium	TREND:	Improving
DESIGNATION: CONDITION: VULNERABILITY: SITE NAME:	Conservation Area, 36 LBs Very bad Medium Paulton (including Paulton Basin)	TREND: CONTACT:	Improving Adrian Neilson (LPA) 01225 477020
DESIGNATION: CONDITION: VULNERABILITY: SITE NAME: DESIGNATION:	Conservation Area, 36 LBs Very bad Medium Paulton (including Paulton Basin) Conservation Area, 16 LBs	TREND: CONTACT: NEW ENTRY?:	Improving Adrian Neilson (LPA) 01225 477020 No

BOURNEMOUTH (UA)



SITE NAME: Church of St John the Evangelist, Christchurch Road, Bournemouth

> Listed Place of Worship grade II*. CA

CONDITION: Very bad PRIORITY CATEGORY: A (A)

OWNER TYPE: Religious organisation

© Historic England LIST ENTRY NUMBER: 1152799

DESIGNATION:

Flint-clad Victorian church. Rainwater goods are failing, roof needs repairing and there is significant water ingress into the fabric of the building. Discussions around initial repairs have begun, and it is hoped that work may start in 2016.

Contact: Katy Hoskyn 0117 975 1311



Church of St Michael, Poole SITE NAME: Road, Bournemouth

Listed Place of Worship grade DESIGNATION:

II*, CA

CONDITION: Poor

PRIORITY CATEGORY: C (C)

SITE NAME:

LIST ENTRY NUMBER:

OWNER TYPE: Religious organisation

LIST ENTRY NUMBER: 1324732 Substantial Victorian church with very large tower. This tower has significant problems and is difficult to access for maintenance. The rainwater goods are not taking water away and interior wall paintings are vulnerable to water ingress.

Contact: Katy Hoskyn 0117 975 1311



Clement's Road, Bournemouth DESIGNATION: Listed Place of Worship grade I CONDITION: Poor PRIORITY CATEGORY: C (C) OWNER TYPE: Religious organisation

1324751

Church of St Clement, St

A large Victorian church set in a public park. The tower roof is leaking badly and needs to be replaced. The rainwater goods are inadequate to carry water away from the building and the masonry is showing signs of damp.

© Historic England

Contact: Katy Hoskyn 0117 975 1311

PRIORITY CATEGORIES

- Immediate risk of further rapid deterioration or loss of fabric; no
- solution agreed. Immediate risk of further rapid deterioration or loss of fabric; solution agreed but not yet implemented.
- C Slow decay; no solution agreed.
- Slow decay; solution agreed but not yet implemented.
- Under repair or in fair to good repair, but no user identified; or under threat of vacancy with no obvious new user (applicable only to buildings capable of beneficial
- Repair scheme in progress and (where applicable) end use or user identified; or functionally redundant buildings with new use agreed but not yet implemented.

Last year's priority category is shown in brackets (otherwise, New Entry is noted).

ABBREVIATIONS

CONDITION:



© Historic England

SITE NAME: Church of St Stephen, St Stephen's Road, Bournemouth Listed Place of Worship grade I, DESIGNATION:

Poor PRIORITY CATEGORY: C (C)

OWNER TYPE: Religious organisation

LIST ENTRY NUMBER: 1324756

Monumental Victorian church with a faceted east end, set within a small, restricted site. There is some water penetration, and there have been falls of interior masonry due to rusting ferramenta (iron fittings). The church has been the victim of heritage crime in recent years.

Contact: Katy Hoskyn 0117 975 1311

SITE NAME:	Two round barrows 300 yards (270 metres) nor	th west of Double Dy	ykes, Hengistbury Head
DESIGNATION:	Scheduled Monument	LIST ENTRY NUMBER:	1002397
CONDITION:	Generally unsatisfactory with major localised problems	TREND:	Declining
PRINCIPAL VULNERABILITY:	Scrub/tree growth	NEW ENTRY?:	No
OWNER TYPE:	Local authority	CONTACT:	Katy Hoskyn 0117 975 1311
SITE NAME:	Churchill Gardens, Boscombe		
DESIGNATION:	Conservation Area	NEW ENTRY?:	No
CONDITION:	Very bad	TREND:	Improving
VULNERABILITY:	Low	CONTACT:	Caroline Peach (LPA) 01202 451323

BRISTOL, CITY OF (UA)



© Historic England

SITE NAME: Two lodges and attached garden walls opposite former Kings Weston stables, Napier Miles Road Listed Building grade II*, RPG DESIGNATION: grade II, CA

CONDITION: Poor

Vacant/not in use

PRIORITY CATEGORY:

C (C)

OWNER TYPE: Educational (state sector)

LIST ENTRY NUMBER: 1187186 Square pedimented ashlar lodges, flanking a central square pond and attached to a garden wall. 1763, by Robert Mylne. The buildings have been vacant for a number of years and appear to be in poor condition. Damaged rainwater goods have led to the deterioration of some areas of stonework on the visible elevations and vegetation is growing on the roof.

Contact: Alessandra Perrone 0117 975 1345



@ Bristol City Council

SITE NAME:	Lower Lodge to Ashton Court, Ashton Road, Bristol
DESIGNATION:	Listed Building grade II*, RPG grade II*, CA
CONDITION:	Poor
OCCUPANCY:	Vacant/not in use
PRIORITY CATEGORY:	F(D)
OWNER TYPE:	Local authority
LIST ENTRY NUMBER:	1203599

Picturesque Gothic style entrance lodge built 1805 by Henry Wood. Limestone ashlar, two storeys with wrought iron gates. The building is covered by a protective scaffold and a scheme for its repair and reuse has been agreed. Works have commenced on site and are due for completion in 2016. The project is funded in part by the Heritage Lottery Fund, Bristol City Council and Historic England.

Contact: Sarah Ball 0117 975 0666

PRIORITY CATEGORIES

- Immediate risk of further rapid deterioration or loss of fabric; no
- solution agreed. Immediate risk of further rapid deterioration or loss of fabric; solution agreed but not yet implemented.
- Slow decay; no solution agreed.
- Slow decay; solution agreed but F not yet implemented.
- Under repair or in fair to good repair, but no user identified; or under threat of vacancy with no obvious new user (applicable only to buildings capable of beneficial
- Repair scheme in progress and (where applicable) end use or user identified; or functionally redundant buildings with new use agreed but not yet implemented.

Last year's priority category is shown in brackets (otherwise, New Entry is noted).

ABBREVIATIONS

OWNER TYPE:

LIST ENTRY NUMBER:

LIST ENTRY NUMBER:

LIST ENTRY NUMBER:

LIST ENTRY NUMBER:



© Historic England

SITE NAME:	Mortimer House, Clifton Down Road, Bristol
DESIGNATION:	Listed Building grade II*, CA
CONDITION:	Poor
OCCUPANCY:	Vacant/not in use
PRIORITY CATEGORY	F (F)

Private

1202096

Imposing mid-C18 Palladian suburban villa, until recently in hospital use, now vacant. A scheme of repair and conversion was granted consent in 2013, and works to the exterior of the main building are largely complete. The House was sold to a new owner in November 2015, although works to the interior have not started.

Wrought iron bridge built c1844 by IK Brunel with tubular supporting members. Moved to current location in 1873. It has been redundant and decaying on the dock since construction of Plimsoll Bridge in C20. A number of surveys and investigations on the condition of the fabric, hydraulic mechanism and setting of the structure, along with some trial repairs, were carried out with the help of a grant from Historic England during winter 2014/15. Further investigations were also funded by Historic England

Contact: Simon Ramsden 0117 975 0676

during winter 2015/16.



© Historic England

SITE NAME:	Swing Bridge over North Entrance Lock, Cumberland Basin, Bristol
DESIGNATION:	Listed Building grade II*, CA
CONDITION:	Very bad
OCCUPANCY:	N/A
PRIORITY CATEGORY:	C (C)
OWNER TYPE:	Local authority

LIST ENTRY NUMBER: 1202186 Contact: Alessandra Perrone 0117 975 1345



© Historic England Archive

SITE NAME:	Stair turret (Holy Cross), Inns Court Vicarage, Inns Court Green, Knowle, Bristol	
DESIGNATION:	Listed Building grade II*	
CONDITION:	Fair	
OCCUPANCY:	Vacant/not in use	
PRIORITY CATEGORY:	C (C)	
OWNER TYPE:	Private	

C15 stair turret attached to C20 building. Situated in the middle of a housing estate. The house the turret is attached to changed hands in 2014 and the roof of the stair turret was repaired when improvement works were undertaken to the house.



© Historic England

SITE NAME:	Church of St Michael and attached railings, St Michael's Hill, Bristol
DESIGNATION:	Listed Building grade II*, CA
CONDITION:	Poor
OCCUPANCY:	Vacant/not in use
PRIORITY CATEGORY:	A (A)
OWNER TYPE:	Religious organisation

1202314

Church, rebuilt between 1775 and 1777 in a Gothic style, but retaining the mid C15 tower. The interior is divided in three aisles by classical colonnades and has some late C19 fittings. The church has been vacant for over eight years. A scheme has been proposed for new denominational church use, although a bid to the HLF was unsuccessful. A new use for the building is being sought.



© Historic England

SITE NAME:	28, Portland Square, St Pauls, Bristol
DESIGNATION:	Listed Building grade I, CA
CONDITION:	Poor
OCCUPANCY:	Vacant/not in use
PRIORITY CATEGORY:	D (D)
OWNER TYPE:	Commercial company

1202444

1282109

One of a terrace of seven houses located in a largely complete Georgian square, c1789-1820. Limestone ashlar, brick stacks, slate mansard roofs, double-depth plan. Late Georgian style, four storeys with attic and basement. A planning application for repair works and conversion to residential use was approved in November 2015, and an application to convert the buildings on site into a hotel is

under consideration as of June 2016.

Contact: Simon Ramsden 0117 975 0676

Contact: Sarah Ball 0117 975 0666

Contact: Alessandra Perrone 0117 975 1345

PRIORITY CATEGORIES

- A Immediate risk of further rapid deterioration or loss of fabric; no solution agreed.
- solution agreed.

 B Immediate risk of further rapid deterioration or loss of fabric; solution agreed but not yet implemented.
- C Slow decay; no solution agreed.
- Slow decay; solution agreed but F not yet implemented.
- E Under repair or in fair to good repair, but no user identified; or under threat of vacancy with no obvious new user (applicable only to buildings capable of beneficial use).
- Repair scheme in progress and (where applicable) end use or user identified; or functionally redundant buildings with new use agreed but not yet implemented.

Last year's priority category is shown in brackets (otherwise, New Entry is noted).

ABBREVIATIONS

CA Conservation Area
LB Listed Building
LPA Local Planning Authority
NP National Park
RPG Registered Park and Garden
SM Scheduled Monument
UA Unitary Authority
WHS World Heritage Site

OWNER TYPE:

LIST ENTRY NUMBER:

LIST ENTRY NUMBER:

LIST ENTRY NUMBER:



© Historic England Archive

SITE NAME:	31 and 32, Portland Square, St Pauls, Bristol
DESIGNATION:	Listed Building grade I, CA
CONDITION:	Very bad
OCCUPANCY:	Vacant/not in use
PRIORITY CATEGORY:	D (D)

1208879

Commercial company Contact: Alessandra Perrone 0117 975 1345

expired in December 2015.



© Historic England Archive

SITE NAME:	Carriage Works, 104, Stokes Croft, Bristol
DESIGNATION:	Listed Building grade II*, CA
CONDITION:	Very bad
OCCUPANCY:	Vacant/not in use
PRIORITY CATEGORY:	A (A)
OWNER TYPE:	Private

1025273

recognised as particular to the city. Large and complex site including 4, Ashley Road (grade II), also in very bad condition. Planning permission for a mixed use redevelopment of the site was granted (subject to a Planning Agreement) in October 2015, although that agreement has yet to be signed (June 2016).

Carriage works, 1862. A notable building in a manner

Terraced houses, built from 1789 to 1820. Emergency repairs carried out with Historic England grant aid in 1996. Wind and weather tight, but masonry continues to decay. There has been a partial collapse of the facade. An approved scheme for repairs and residential conversion

© Historic England

SITE NAME:	Church of All Hallows, All Hallows Road, Bristol
DESIGNATION:	Listed Place of Worship grade II
CONDITION:	Fair
PRIORITY CATEGORY:	C (C)
OWNER TYPE:	Religious organisation
LIST ENTRY NUMBER:	1201954

Large Decorated Gothic Revival church of c1900 by the Bristol architect Sir George Oatley. Plan and form considered exceptional for its creative fusion of the congregational and liturgical. Site was a former clay quarry and the foundations rest on filled ground at differing levels. The building suffered from differential settlement and was monitored for structural movement. A Repair Grant from Historic England and the Heritage Lottery Fund was offered in 2012 for surface water drainage works and structural repairs. Repairs completed 2014. Some roofing and drainage issues yet to be addressed.

Contact: Chris Miners 0117 975 1308

Contact: Simon Ramsden 0117 975 0676



© Historic England

SITE NAME:	Church of St Mary the Virgin, Church Close, Bristol
DESIGNATION:	Listed Place of Worship grade II*, CA
CONDITION:	Poor
PRIORITY CATEGORY:	C (C)
OWNER TYPE:	Religious organisation

1205113

vegetation growing out of the eroding masonry. Areas of mortar erosion and cement render are in need of replacement. This building has been a victim of heritage crime.

A C13 church with C19 restoration. Roof coverings and rainwater goods are all in poor condition and there is

Contact: Katy Hoskyn 0117 975 1311



© Historic England

SITE NAME:	Church of the Holy Trinity, Church Road, Bristol
DESIGNATION:	Listed Place of Worship grade I, CA
CONDITION:	Poor
PRIORITY CATEGORY:	F (D)
OWNER TYPE:	Religious organisation
LIST ENTRY NUMBER:	1202080

Parish church is made up of nave, north and south aisles, south porch, chancel, north and south chapels, sacristy (north of chancel) and west tower. It is built of limestone and sandstone rubble with limestone dressings. The stonework, particularly to the parapets, pinnacles, buttresses and string courses, is in poor condition in some areas because it is incorrectly face bedded. Conservation and repair of stonework at east end of church needed. Repairs to stonework are due to commence summer 2016 with a Heritage Lottery Fund Grant for Places of Worship.

Contact: Sarah Ball 0117 975 0666

PRIORITY CATEGORIES

- Immediate risk of further rapid deterioration or loss of fabric; no
- solution agreed. Immediate risk of further rapid deterioration or loss of fabric; solution agreed but not yet implemented.
- Slow decay; no solution agreed.
- Under repair or in fair to good repair, but no user identified; or under threat of vacancy with no obvious new user (applicable only to buildings capable of beneficial
- Repair scheme in progress and (where applicable) end use or user identified; or functionally redundant buildings with new use agreed but not yet implemented.

Last year's priority category is shown in brackets (otherwise, New Entry is noted).



SITE NAME:	Church of St Philip and St Jacob, Tower Hill, Bristol
DESIGNATION:	Listed Place of Worship grade II*
CONDITION:	Poor
PRIORITY CATEGORY:	C (New entry)
OWNER TYPE:	Religious organisation
LIST ENTRY NUMBER:	1218100

Large parish church in the eastern part of central Bristol. It is believed to stand on the site of the oldest church in the Bristol area; a Benedictine Priory dating from at least AD 900. The chancel, nave and lower tower are C13/C14 whilst the north chancel aisle and upper tower are mid C15. There was a distinctive Gothic revival phase in 1764, and alterations in 1836-41. The roof is leaking and causing damage to roof structure and ceiling plaster. The building has been a victim of heritage crime.

Contact: Sarah Ball 0117 975 0666

© Copyright Ferguson Mann Architects

SITE NAME:	Anti-aircraft gun site, Purdown		
DESIGNATION:	Scheduled Monument, RPG grade II, CA	LIST ENTRY NUMBER:	1004531
CONDITION:	Generally unsatisfactory with major localised problems	TREND:	Declining
PRINCIPAL VULNERABILITY:	Deterioration - in need of management	NEW ENTRY?:	No
OWNER TYPE:	Local authority	CONTACT:	Alessandra Perrone 0117 975 1345
SITE NAME:	Civil War earthworks on Brandon Hill		
DESIGNATION:	Scheduled Monument, CA	LIST ENTRY NUMBER:	1006989
CONDITION:	Generally satisfactory but with significant localised problems	TREND:	Improving
PRINCIPAL VULNERABILITY:	Deterioration - in need of management	NEW ENTRY?:	No
OWNER TYPE:	Local authority	CONTACT:	Alessandra Perrone 0117 975 1345
SITE NAME:	Heavy Anti-aircraft battery 520 metres east of Hol	es Mouth	
DESIGNATION:	Scheduled Monument	LIST ENTRY NUMBER:	1021291
CONDITION:	Generally unsatisfactory with major localised problems	TREND:	Declining
PRINCIPAL VULNERABILITY:	Deterioration - in need of management	NEW ENTRY?:	No
OWNER TYPE:	Commercial company	CONTACT:	Alessandra Perrone 0117 975 1345
SITE NAME:	St Mary-le-Port Church, High Street		
DESIGNATION:	Scheduled Monument, LB grade II	LIST ENTRY NUMBER:	1021385
CONDITION:	Extensive significant problems	TREND:	Declining
PRINCIPAL VULNERABILITY:	Deterioration - in need of management	NEW ENTRY?:	No
OWNER TYPE:	Local authority	CONTACT:	Alessandra Perrone 0117 975 1345
SITE NAME:	Stokes Croft		
DESIGNATION:	Conservation Area, 19 LBs	NEW ENTRY?:	No
CONDITION:	Very bad	TREND:	Deteriorating
VULNERABILITY:	Low	CONTACT:	Kingsley Fulbrook (LPA) 0117 922 2966

PRIORITY CATEGORIES

- Immediate risk of further rapid deterioration or loss of fabric; no
- solution agreed. Immediate risk of further rapid deterioration or loss of fabric; solution agreed but not yet implemented.
- C Slow decay; no solution agreed.
- D Slow decay; solution agreed but F not yet implemented.
 - Under repair or in fair to good repair, but no user identified; or under threat of vacancy with no obvious new user (applicable only to buildings capable of beneficial
- Repair scheme in progress and (where applicable) end use or user identified; or functionally redundant buildings with new use agreed but not yet implemented.

Last year's priority category is shown in brackets (otherwise, New Entry is noted).

ABBREVIATIONS

BRISTOL, CITY OF (UA) / BATH AND NORTH EAST SOMERSET (UA)

LIST ENTRY NUMBER:



© Historic England

SITE NAME:	Brislington House, Keynsham
DESIGNATION:	Registered Park and Garden grade II*, 5 LBs, part in CA
CONDITION:	Extensive significant problems
VULNERABILITY:	High
TREND:	Stable
NEW ENTRY?:	No
OWNER TYPE:	Mixed, multiple owners

1001529

One of the first and most influential asylum landscapes in Britain. Now subdivided between a sixth form college, private residential development, commercial sports facilities, industrial units and a management training centre. Despite this, some components of the designed landscape survive. Its designation is being re-evaluated by Historic England. Part of the park is in Bath and North East Somerset Unitary Authority.

Contact: Kim Auston 0117 975 0696

CORNWALL (UA)



© North Cornwall District Council

SITE NAME:	Codda Farmhouse, Bolventor, Altarnun
DESIGNATION:	Listed Building grade II*
CONDITION:	Poor
OCCUPANCY:	Part occupied/part in use
PRIORITY CATEGORY:	F (F)
OWNER TYPE:	Private

LIST ENTRY NUMBER: 1142823

Farmhouse. C17 or earlier. Partly collapsed. Repairs to the habitable part of the house have been undertaken and works are now underway on the shippon and ancillary buildings which are in poor condition. The collapsed gable end has been rebuilt.

Contact: Chris Miners 0117 975 1308



SITE NAME:	Scraesdon Fort, Antony
DESIGNATION:	Scheduled Monument and Listed Building grade II
CONDITION:	Poor
OCCUPANCY:	Vacant/not in use
PRIORITY CATEGORY:	C (C)
OWNER TYPE:	Government or agency

Built 1868, used for military training purposes. Vegetation is being kept under reasonable control. Works have been undertaken to stop water ingress and repairs to metalwork throughout site. Drawbridge and main gate repairs were completed in 2014. The ditch has been cleared in 2015.

© Historic England

LIST ENTRY NUMBER: 1004347 and 1140707

Contact: Annie Evans 0117 975 1308



© Ministry of Defence

SITE NAME:	Tregantle Fort, Antony
DESIGNATION:	Scheduled Monument and Listed Building grade II
CONDITION:	Fair
OCCUPANCY:	Vacant/not in use
PRIORITY CATEGORY:	C (C)
OWNER TYPE:	Government or agency
LIST ENTRY NUMBER:	1004346 and 1159255

Fort, built 1858-1865. The fort is vacant, with no end use identified. The interior of the Keep is in poor condition, notably the wooden floors. New external doors and windows have been fitted. Interior partitions are still awaiting re-installation. Elsewhere in the fort, the barracks accommodation is no longer used full time with interiors deteriorating in places due to moisture penetration. A section of the counterscarp wall has collapsed. Significant localised problems remain to be tackled elsewhere on the site.

Contact: Annie Evans 0117 975 1308



SITE NAME: Medieval chapel of St Thomas Becket 45 metres east of the church, Priory Road, Bodmin Scheduled Monument, LB grade DESIGNATION: II*, CA CONDITION: OCCUPANCY: Vacant/not in use C (C)

The monument is the roofless ruin of a C14 chapel, located within the churchyard of St Petroc's church. The building suffers ivy growth on the walls, vandalism and anti-social use of the crypt.

© Historic England

PRIORITY CATEGORY: OWNER TYPE: Religious organisation LIST ENTRY NUMBER 1002937

Contact: Ann Preston-Jones 07917 642388

PRIORITY CATEGORIES

- Immediate risk of further rapid deterioration or loss of fabric; no
- solution agreed. Immediate risk of further rapid deterioration or loss of fabric; solution agreed but not yet implemented.
- Slow decay; no solution agreed.
- Slow decay; solution agreed but F not yet implemented.
- Under repair or in fair to good repair, but no user identified; or under threat of vacancy with no obvious new user (applicable only to buildings capable of beneficial
- Repair scheme in progress and (where applicable) end use or user identified; or functionally redundant buildings with new use agreed but not yet implemented.

Last year's priority category is shown in brackets (otherwise, New Entry is noted).

I PA ΝP RPG



© Historic England

ITE NAME:	Rosewarne House (Gladys Holman House), Tehidy Road Camborne

Listed Building grade II*, CA, DESIGNATION:

CONDITION: Very bad

OCCUPANCY: Vacant/not in use

PRIORITY CATEGORY: F (F)

OWNER TYPE: Private

LIST ENTRY NUMBER: 1142639 Large early C19 H-plan granite town house in its own grounds. Latterly a residential home but vacant for some time. Lack of maintenance and vandalism resulted in rapidly increasing deterioration. Repairs agreed in 2012 and a revised scheme approved in 2013. The building has been made secure and weatherproof, and work continues to implement the approved scheme (2016).

Contact: Rhiannon Rhys 0117 975 0685



© Cornwall Council

SITE NAME: Boiler house to winding engine house at King Edward Mine, Troon, Camborne DESIGNATION: Listed Building grade II*, WHS CONDITION: OCCUPANCY: Vacant/not in use PRIORITY CATEGORY:

D (D) OWNER TYPE: Local authority LIST ENTRY NUMBER: 1159235

Boiler house to winding engine house, built 1904. Part of the King Edward Mine complex, the most complete surviving mine-head complex in the Cornish Mining World Heritage Site. One of the very few boiler houses for an engine house in the World Heritage Site with an original roof. The roof urgently needs replacing to match existing and repairs are required to the windows, doors and brick lintel. Repair and conversion scheme agreed 2015. Heritage Lottery Fund bid pending with a planned completion date in 2016.

Contact: Chris Miners 0117 975 1308



© Cornwall Council

Weighbridge stores, assay office and brass machining shop at King Edward Mine, Troon, Camborne DESIGNATION: Listed Building grade II*, WHS CONDITION: Very bad OCCUPANCY: Vacant/not in use PRIORITY CATEGORY: D (D)

Local authority LIST ENTRY NUMBER: 1142686 Contact: Chris Miners 0117 975 1308

Weighbridge stores, assay office and brass machining shop built in 1870s. Part of the King Edward Mine complex, the most complete surviving mine-head complex in the Cornish Mining World Heritage Site. Repair and conversion scheme agreed 2013. Bid pending for Heritage Lottery Fund grant, submission in 2015 with a completion date in 2016.



© Historic England

SITE NAME: Former Carharrack Methodist Church, Church Street, Carharrack DESIGNATION: Listed Building grade II*, WHS CONDITION: Poor OCCUPANCY: Vacant/not in use PRIORITY CATEGORY: C (New entry)

OWNER TYPE: Private LIST ENTRY NUMBER: 1160248

OWNER TYPE:

Grade II* Methodist chapel built in 1815, recently sold following its redundancy as a place of worship. Structural issues with window lintels and floor of gallery, water ingress and deterioration of roof cover and under sized rainwater goods.

Contact: Rhiannon Rhys 0117 975 0685

Grade II* former country house now in suburbs of

Falmouth. Building was sold at auction in 2015 when empty

and in poor condition. Discussions about its repair and use

have since been taking place with the new owners. A listed building application for its refurbishment as a single dwelling



©	Historic	England
9	I IIJCOI IC	Lingiania

SITE NAME: Marlborough House, Silverdale Road, Falmouth DESIGNATION: Listed Building grade II* CONDITION: Poor OCCUPANCY: Vacant/not in use PRIORITY CATEGORY: D(C)OWNER TYPE:

has been approved, following advice on the treatment of dry rot from Historic England specialists. Commercial company 1270002

Contact: Stephen Guy 0117 975 0725

PRIORITY CATEGORIES

- Immediate risk of further rapid deterioration or loss of fabric; no
- solution agreed. Immediate risk of further rapid deterioration or loss of fabric: solution agreed but not yet implemented.
- Slow decay; no solution agreed.
- Slow decay; solution agreed but not yet implemented.

LIST ENTRY NUMBER:

- Under repair or in fair to good repair, but no user identified; or under threat of vacancy with no obvious new user (applicable only to buildings capable of beneficial
- Repair scheme in progress and (where applicable) end use or user identified; or functionally redundant buildings with new use agreed but not yet implemented.

Last year's priority category is shown in brackets (otherwise. New Entry is noted).

ABBREVIATIONS



© Historic England

SITE NAME:	Church of St Rumon, Ruan Major, Grade-Ruan
DESIGNATION:	Listed Building grade I
CONDITION:	Poor
OCCUPANCY:	Vacant/not in use
PRIORITY CATEGORY:	C (C)
OWNER TYPE:	Religious organisation

Religious organisation

LIST ENTRY NUMBER: 1141915

Medieval former parish church, in picturesque churchyard. Roof removed shortly after closure in 1963. The Diocese has undertaken consolidation to the low walls but not to the tower which has a tree growing out of it at high level. Discussions for the future of the ruin are ongoing.

Contact: Chris Miners 0117 975 1308



© Historic England

SITE NAME:	Cusgarne Manor farmhouse and mounting block to rear, Higher Cusgarne, Gwennap
DESIGNATION:	Listed Building grade II*
CONDITION:	Poor
OCCUPANCY:	Vacant/not in use
PRIORITY CATEGORY:	C (New entry)
OWNER TYPE:	Private

LIST ENTRY NUMBER: 1140913 Early C17 manor farmhouse, possibly with earlier origins, remodelled in early C18 and preserving important windows from that date. The building had been in decline for a considerable time before being sold at auction in late 2015 in a very dilapidated condition. Since then, discussions have been taking place with the new owners regarding refurbishment and repair proposals. The traditional scantle slate roof and early sash windows are particularly vulnerable.

Contact: Stephen Guy 0117 975 0725



© Historic England

SITE NAME:	Chapel at Hall, Lanteglos
DESIGNATION:	Scheduled Monument
CONDITION:	Poor
OCCUPANCY:	N/A
PRIORITY CATEGORY:	A (A)
OWNER TYPE:	Private
LIST ENTRY NUMBER:	1004361

Site consists of the walls and well-preserved bell turret of a C14 manorial chapel. Re-use as a farm building in the C19 caused modifications to the structure which nonetheless retained its original oak wagon roof until the 1960s. Conservation work in the 1990s helped protect and stabilise the structure, but now water seeping into rear wall has built up causing it to distort out of shape and become unstable. Scaffolding funded by Historic England in 2015 was urgently needed to save the wall from falling. Further long term measures are required to protect the ruin from further decay.

Contact: Chris Miners 0117 975 1308



© Cornwall Council

SITE NAME:	13, High Street, Launceston
DESIGNATION:	Listed Building grade II*, CA
CONDITION:	Poor
OCCUPANCY:	Part occupied/part in use
PRIORITY CATEGORY:	A (A)
OWNER TYPE:	Commercial company
LIST ENTRY NUMBER:	1206510

Jettied and timber-framed corner house, prominent on town's market square. Roof structure and upper level party wall in poor condition. Some of the structural work undertaken but condition of building remains serious. A recent application for replacement of an C18 window has been modified by subsequent negotiations to a repair of the existing window. However, there is no sign of comprehensive repairs being undertaken and recent inspection revealed the rear of the building to be in a deteriorating state with plastic sheeting protecting the

Contact: Chris Miners 0117 975 1308



@ Cornwall Council

SITE NAME:	Treffry Viaduct, Luxulyan / Lanlivery
DESIGNATION:	Scheduled Monument, WHS
CONDITION:	Poor
OCCUPANCY:	N/A
PRIORITY CATEGORY:	B (B)
OWNER TYPE:	Charity (heritage)
LIST ENTRY NUMBER:	1007279

Combined viaduct and aqueduct. Granite built ten-arched bridge with a span approximately 200 metres, standing up to 27 metres above the valley floor. Water gushes from the leat within the structure. Leaks became evident at abutments and locations within the main spans of the structure. The main leaks have to be stopped to prevent progressive damage to the joints in the masonry. A solution to the leaking channel has now been agreed. Funding now being sought.

Contact: Chris Miners 0117 975 1308

PRIORITY CATEGORIES

- Immediate risk of further rapid deterioration or loss of fabric; no
- solution agreed. Immediate risk of further rapid deterioration or loss of fabric; solution agreed but not yet implemented.
- Slow decay; no solution agreed.
- Slow decay; solution agreed but F not yet implemented.
- Under repair or in fair to good repair, but no user identified; or under threat of vacancy with no obvious new user (applicable only to buildings capable of beneficial
- Repair scheme in progress and (where applicable) end use or user identified; or functionally redundant buildings with new use agreed but not yet implemented.

Last year's priority category is shown in brackets (otherwise. New Entry is noted).

ABBREVIATIONS



© Historic England

SITE NAME:	Maker Heights Barracks Block, Maker-with-Rame
DESIGNATION:	Listed Building grade II*
CONDITION:	Poor
OCCUPANCY:	Part occupied/part in use
PRIORITY CATEGORY:	A (A)
OWNER TYPE:	Charity (heritage)

1375582

Built in 1804-1808 as a barracks for a line of earlier redoubts built to protect Devonport Dockyard in 1782. The two storey block was altered in the mid C19 when the formerly tile-hung first floor was rebuilt in brick. It is the most complete small garrison barracks from this significant period. Partially repaired and in use as a community art centre.

Contact: Annie Evans 0117 975 1308



© Historic England

SITE NAME:	Maker Heights Guard House, boundary wall and attached ancillary buildings, Maker-with- Rame
DESIGNATION:	Listed Building grade II*
CONDITION:	Very bad
OCCUPANCY:	Part occupied/part in use
PRIORITY CATEGORY:	A (A)
OWNER TYPE:	Charity (heritage)

Built in 1804-1808 as Barracks for a line of earlier redoubts built to protect Devonport Dockyard in 1782. Altered in mid C19. Guard House in good condition and used as offices but several of the other buildings are in poor to bad condition, in particular the Straw Store, Wash House and Caponier. Negotiations to re-roof the pay store stalled several years ago and there has been no known progress

LIST ENTRY NUMBER: 1329099

LIST ENTRY NUMBER:

OWNER TYPE:

Contact: Annie Evans 0117 975 1308



© Vickery Holman Ltd

SITE NAME:	Boundary wall to Lanherne Carmelite Convent, Mawgan-in- Pydar
DESIGNATION:	Listed Building grade II*, CA
CONDITION:	Poor
OCCUPANCY:	N/A
PRIORITY CATEGORY:	A (A)
OWNER TYPE:	Religious organisation

1137593

C16 or C17 boundary park wall. Substantial loam bonded random rubble masonry wall almost one metre thick standing up to four metres in places. Neglected, heavily overgrown with ivy and partially collapsed in places. Historic England continues to work with agent to encourage urgent remedial repairs but so far only fencing off and clearance of collapses taken place. Condition survey needed to understand and monitor decay and to prioritise

Contact: Annie Evans 0117 975 1308



© Historic England

SITE NAME:	Perran Foundry, Perran Wharf, Mylor
DESIGNATION:	Listed Building grade II*, CA, WHS
CONDITION:	Very bad
OCCUPANCY:	N/A
PRIORITY CATEGORY:	F (F)

Commercial company

Early to mid C19 mould and casting buildings. This is the main furnace building, an impressive and intact structure. Urgent repairs carried out early 2005. Listed Building Consent and Planning Permission for repair and conversion granted 2008, with an expected completion date of 2016. The buildings have been reroofed but the consented scheme for reuse has not yet been implemented (2016).

LIST ENTRY NUMBER: 1141603

Contact: Stephen Guy 0117 975 0725

Engineers' shop, boring mill and pattern shop circa early/mid C18. Listed Building Consent and Planning Permission for repair and conversion of whole Perran Foundry site granted 2008 and now being implemented in a phased manner, with an expected completion date of 2016. Sections of the building appear to have been scaffolded but it is not known if works have commenced



© Historic England

SITE NAME:	Engineers' Shop, Perran Foundry, Perran Wharf, Mylor
DESIGNATION:	Listed Building grade II*, CA, WHS
CONDITION:	Very bad
OCCUPANCY:	N/A
PRIORITY CATEGORY:	D (D)
OWNER TYPE:	Commercial company

LIST ENTRY NUMBER: 1141643 Contact: Stephen Guy 0117 975 0725

PRIORITY CATEGORIES

- Immediate risk of further rapid deterioration or loss of fabric; no
- solution agreed. Immediate risk of further rapid deterioration or loss of fabric: solution agreed but not yet implemented.
- Slow decay; no solution agreed.
- Slow decay; solution agreed but F not yet implemented.
- Under repair or in fair to good repair, but no user identified; or under threat of vacancy with no obvious new user (applicable only to buildings capable of beneficial
- Repair scheme in progress and (where applicable) end use or user identified; or functionally redundant buildings with new use agreed but not yet implemented.

Last year's priority category is shown in brackets (otherwise. New Entry is noted).

on site to repair the building (2016).

ABBREVIATIONS

LIST ENTRY NUMBER

LIST ENTRY NUMBER:



© Historic England

© Historic England

SITE NAME:	Trenearne, Padstow
DESIGNATION:	Listed Building grade II*
CONDITION:	Poor
OCCUPANCY:	Occupied/in use
PRIORITY CATEGORY:	C (C)
OWNER TYPE:	Private

1211508

House, now farmhouse. Circa early C17, possibly remodelled in 1660 (datestone) for 'PW'. The house only survives in part and was probably of overall 'H' shaped plan. It has been a tenanted farm for a number of years and the lack of recent maintenance has left all the buildings in a poor state. Following an unsuccessful application to convert its barns to individual dwellings, the estate which owns Trenearne is considering an alternative scheme for refurbishment of the house and farm buildings.

Contact: Stephen Guy 0117 975 0725

			4
*	P AND SE	50	

SITE NAME:	Rosecadgehill House, Penzance
DESIGNATION:	Listed Building grade II*
CONDITION:	Poor
OCCUPANCY:	Vacant/not in use
PRIORITY CATEGORY:	F (C)
OWNER TYPE:	Unknown
LIST ENTRY NUMBER:	1143171

Built in 1699. A formal granite built house with a symmetrical frontage and a pedimented Doric porch on the outskirts of Penzance. The interior is said to be of good quality, including a panelled room. The building has been vacant for some time and suffered from lack of maintenance. It was sold in 2015 and listed building consent was granted for repairs to the roof, rainwater goods, windows and repointing and works are underway in 2016.

Contact: Rhiannon Rhys 0117 975 0685

Contact: Chris Miners 0117 975 1308



© Penwith District Council

SITE NAME:	Trinity Methodist Chapel, Chywoone Hill, Newlyn, Penzance
DESIGNATION:	Listed Building grade II*, CA
CONDITION:	Poor
OCCUPANCY:	N/A
PRIORITY CATEGORY:	C (C)
OWNER TYPE:	Religious organisation

Former Nonconformist Wesleyan chapel c1834, enlarged 1866. One of the best and most complete early C19 chapels in Cornwall. No longer used for religious worship. It is planned to re-submit a Heritage Lottery Fund bid for multi-purpose community use.



© Cornwall Council

SITE NAME:	Tolgus Calciner, New Portreath Road, Redruth
DESIGNATION:	Scheduled Monument, LB grade II, WHS
CONDITION:	Poor
OCCUPANCY:	Vacant/not in use
DDIODITY CATECORY.	A (A)

1386515

Remains of a calciner used in the production of arsenic. It has been vacant for many years and is vulnerable with a damaged main roof and a collapsed adjoining tin roofed extension. The main hipped slate roof of the building has been damaged through vandalism and there is an urgent need for weather proofing.

OWNER TYPE: Mixed, multiple owners LIST ENTRY NUMBER: 1021240

Contact: Ann Preston-Jones 07917 642388



© Cornwall Council

SITE NAME:	Sara's Foundry, Tolgus Place, Redruth
DESIGNATION:	Listed Building grade II*, WHS
CONDITION:	Very bad
OCCUPANCY:	N/A
PRIORITY CATEGORY:	A (A)
OWNER TYPE:	Private
LIST ENTRY NUMBER:	1142573

C19 and C20 iron foundry and engineering works, containing a large quantity of tools and associated machinery. Buildings continue to deteriorate and are now in a very vulnerable condition. Discussions with Cornwall Council to identify an appropriate strategy to secure the building and prevent further deterioration have continued.

Contact: Chris Miners 0117 975 1308

PRIORITY CATEGORIES

- Immediate risk of further rapid deterioration or loss of fabric; no
- solution agreed. Immediate risk of further rapid deterioration or loss of fabric; solution agreed but not yet implemented.
- Slow decay; no solution agreed.
- Under repair or in fair to good repair, but no user identified; or under threat of vacancy with no obvious new user (applicable only to buildings capable of beneficial
- Repair scheme in progress and (where applicable) end use or user identified; or functionally redundant buildings with new use agreed but not yet implemented.

Last year's priority category is shown in brackets (otherwise, New Entry is noted).

	n :
A	THE REAL PROPERTY OF THE PERSON OF THE PERSO

© Restormel Borough Council

SITE NAME:	Charlestown Methodist Church, Charlestown Road, St. Austell
DESIGNATION:	Listed Building grade II*, CA, WHS
CONDITION:	Very bad
OCCUPANCY:	Vacant/not in use
PRIORITY CATEGORY:	B (B)
OWNER TYPE:	Private

1144292

LIST ENTRY NUMBER:

LIST ENTRY NUMBER:

LIST ENTRY NUMBER:

LIST ENTRY NUMBER:

Former Wesleyan chapel (1827) and attached schoolroom (mid C19). No longer used for worship. Building weathertight. Listed Building Consent granted for conversion of rear school block and stabilisation of chapel agreed, with revised consent subsequently approved in 2013. Work still not commenced in spring 2016 and the condition of the building is noticeably deteriorating.

Contact: Stephen Guy 0117 975 0725

	4

© Historic England

SITE NAME:	Engine Sheds, Stack and Turntable, St Blazey Road, St. Blaise
DESIGNATION:	Listed Building grade II*
CONDITION:	Poor
OCCUPANCY:	Part occupied/part in use
PRIORITY CATEGORY:	C (C)
OWNER TYPE:	Government or agency

Locomotive turntable associated with adjacent roundhouse is deteriorating through lack of maintenance having been taken out of service in 2002. The roundhouse building is in light industrial use. A community interest group has been formed to develop a project to restore the site and bring it into more sympathetic uses. A Coastal Communities Fund grant was awarded in 2016 to develop the project.

LIST ENTRY NUMBER: 1289905 Contact: Simon Hickman 0117 975 0717



© Historic England

SITE NAME:	Hockings House Bible Christian Chapel, St. Cleer
DESIGNATION:	Listed Building grade II*
CONDITION:	Very bad
OCCUPANCY:	Vacant/not in use
PRIORITY CATEGORY:	B (A)
OWNER TYPE:	Private

1311103

Chapel dated 1846. Good interior with gallery and original fittings including leaders' pew. Now separated from the small Sunday school. Damaging partial conversion works in 2012 preceded sale of the building. Protracted negotiations have been taking place with the new owner about the possible extent of conversion. The building has been deteriorating in the interim and its roof is now in a very poor state, with consequential damage occurring to the interior. Listed building consent was granted in 2015 for roof repairs and works are due to commence in 2016.

Contact: Stephen Guy 0117 975 0725



© Cornwall Council

	the bridge over moat about 8 metres east of Old Rectory, Old Rectory Drive, St. Columb Major
DESIGNATION:	Listed Building grade II*
CONDITION:	Very bad
OCCUPANCY:	N/A
PRIORITY CATEGORY:	C (C)
OWNER TYPE:	Private

1144097

Flanking walls and gateway to

Mid C19, part of William White's layout for the Bishop's Palace which became a Rectory and latterly a hotel. Obscured and threatened by dense vegetation. White's wrought iron gate, referred to in the List description, is not at present hung and its whereabouts is unknown.



@ Cornwall Council

SITE NAME:	Old Bishop's Palace, Old Rectory Drive, St. Columb Major
DESIGNATION:	Listed Building grade II*
CONDITION:	Very bad
OCCUPANCY:	Vacant/not in use
PRIORITY CATEGORY:	A (A)
OWNER TYPE:	Commercial company

1144096

1851 by William White. Picturesque Gothic Revival country gentleman's rectory, a classic of the type. In very poor state of repair caused by lack of maintenance, vandalism, vegetation, inappropriate finishes and unlived-in state. Water ingress has resulted in dry rot and damage to historic fabric. Statutory action by Local Planning Authority on hold (2016).

Contact: Chris Miners 0117 975 1308

Contact: Chris Miners 0117 975 1308

PRIORITY CATEGORIES

- Immediate risk of further rapid deterioration or loss of fabric; no
- solution agreed. Immediate risk of further rapid deterioration or loss of fabric; solution agreed but not yet implemented.
- C Slow decay; no solution agreed.
- Slow decay; solution agreed but F not yet implemented.
- Under repair or in fair to good repair, but no user identified; or under threat of vacancy with no obvious new user (applicable only to buildings capable of beneficial
- Repair scheme in progress and (where applicable) end use or user identified; or functionally redundant buildings with new use agreed but not yet implemented.

Last year's priority category is shown in brackets (otherwise. New Entry is noted).

ABBREVIATIONS

		- 33	地
	VERT OF		7
IIIII			× f
			Y

© Cornwall Council

SITE NAME: Calf House at Lithiack and stable adjacent to north, Port Eliot Estate, St. Germans

Listed Building grade II*, RPG DESIGNATION: grade I

CONDITION: Poor

OCCUPANCY: Occupied/in use

PRIORITY CATEGORY: C (C)

OWNER TYPE: Private

LIST ENTRY NUMBER: 1140518

Late C18/early C19 estate agricultural building. Attributed to Soane for the Port Eliot Estate. In low key use but condition remains very poor. Currently tenanted by a roofing company who are undertaking localised repairs. Condition improving.

Contact: Annie Evans 0117 975 1308



© Historic England

SITE NAME: Little Trethewey Methodist Chapel, Little Trethewey, St. Levan DESIGNATION: Listed Building grade II* CONDITION: Very bad OCCUPANCY: Vacant/not in use PRIORITY CATEGORY: A (B) OWNER TYPE: Religious organisation

LIST ENTRY NUMBER: 1311918

Built as Wesleyan Chapel in 1868. Small chapel with stuccoed Italianate front. Modest and complete interior with closed box pews. The church is in a bad condition with holes in the roof. The downpipes are blocked and external render is failing. Front gable is unstable and resulted in damage to the interior. Chapel closed April 2013. The condition continues to deteriorate. A Historic England grant was offered for a temporary sheet covering over the slate roof and which was built in the summer of 2015.

Contact: Chris Miners 0117 975 1308



© Historic England

Holmbush Mine: Windsor Lane SITE NAME: rotative engine house with adjacent boiler house, loadings and platform, Stokeclimsland Scheduled Monument, LB grade DESIGNATION: II, WHS CONDITION: Very bad OCCUPANCY: Vacant/not in use

PRIORITY CATEGORY: C(C)OWNER TYPE: Crown LIST ENTRY NUMBER: 1020327

This is a substantial mine engine house in deteriorating condition. The building is densely covered in ivy and surrounded by trees. The roof is mostly collapsed but still retains a few slates and roof timbers which are vulnerable to further damage. Timber fittings are deteriorated and rotten. Arched window openings have slipped bricks.

Contact: Ann Preston-Jones 07917 642388



© HE staff copyright

Wesleyan Chapel, Porkellis, SITE NAME: Wendron DESIGNATION: Listed Building grade II*, WHS CONDITION: Poor OCCUPANCY: Part occupied/part in use PRIORITY CATEGORY: F (F)

OWNER TYPE: Other not for profit group LIST ENTRY NUMBER: 1162569

Former Wesleyan Methodist chapel, built 1866. The congregation has moved into the Sunday school and the chapel was sold to a private buyer. New owner has addressed the most serious roof leaks and obtained Listed Building Consent for conversion to residential use from Cornwall Council. The repairs are ongoing.

Contact: Chris Miners 0117 975 1308



© Historic England

Church of St Protus and St SITE NAME: Hyacinth, Blisland Listed Place of Worship grade I, DESIGNATION: CONDITION: Poor PRIORITY CATEGORY: A(A)OWNER TYPE: Religious organisation LIST ENTRY NUMBER: 1142367

Large parish church on the south of the village green, high on the edge of Bodmin Moor. Three aisles, C15 formed from C12 cruciform plan and with projecting south transept and north tower. Rubble stone walling for the early work and granite ashlar for the later. Restored by FC Eden 1896. Graduated Cornish slate roofs failing with slates slipped or fractured. Rainwater goods rusted and leaking which has resulted in internal damp problems.

Contact: Chris Miners 0117 975 1308

PRIORITY CATEGORIES

- Immediate risk of further rapid deterioration or loss of fabric; no
- solution agreed. Immediate risk of further rapid deterioration or loss of fabric: solution agreed but not yet implemented.
- Slow decay; no solution agreed.
- Slow decay; solution agreed but not yet implemented.
- Under repair or in fair to good repair, but no user identified; or under threat of vacancy with no obvious new user (applicable only to buildings capable of beneficial
- Repair scheme in progress and (where applicable) end use or user identified; or functionally redundant buildings with new use agreed but not yet implemented.

Last year's priority category is shown in brackets (otherwise. New Entry is noted).

ABBREVIATIONS



© Historic England

© Historic England

© Historic England

SITE NAME:	Church of St Breaca, Churchtown, Breage
DESIGNATION:	Listed Place of Worship grade I, CA, WHS
CONDITION:	Poor
PRIORITY CATEGORY:	B (B)
OWNER TYPE:	Religious organisation
LIST ENTRY NUMBER:	1158264

Large rural parish church. Three parallel ranges of nave and chancel flanked by shorter north and south aisles. It has a three-stage west tower, projecting south porch, and north and south chapels. Rebuilt c1466 mostly in granite ashlar. Slate roofs. Crenellated tower parapets with large corner pinnacles corbelled out. Tower has C19 roof with unlined parapet gutters draining to gargoyle shoots. Steeplejack survey shows two of the pinnacles are in urgent need of stabilisation. A grant has been offered through the Listed Places of Worship Roof Repair Fund 2015.

Contact: Chris Miners 0117 975 1308

ă.				
No.	1	1	1.0	
	0			
		9 200		
lan				¥
		Myllion Mr.		

SITE NAME: Church of St John the Evangelist, Treslothan, Camborne DESIGNATION: Listed Place of Worship grade II CONDITION: Poor PRIORITY CATEGORY: A(A)OWNER TYPE: Religious organisation LIST ENTRY NUMBER: 1142640

Small parish church built as the chapel to Pendarves House (now demolished) in 1841 by Wightwick, altered 1889. Killas rubble walling with granite ashlar dressings and slate roof. Large nave with small chancel with later additions of north transept and vestry. The unlined parapet gutters are leaking. Water ingress generally causing the rot of timbers.

Contact: Chris Miners 0117 975 1308



SITE NAME:	Church of St Julitta, Lanteglos, Camelford
DESIGNATION:	Listed Place of Worship grade I
CONDITION:	Very bad
PRIORITY CATEGORY:	A (A)
OWNER TYPE:	Religious organisation
LIST ENTRY NUMBER:	1142729

Large rural parish church that historically served Camelford two miles to the east. Norman origins with rubble stone nave, chancel and north transept. Slate walled west tower added in C14 and the granite ashlar south aisle and porch added in C15. Restored in 1864 and 1873 by JP St Aubyn. Cornish rag slate roofs. There is excessive vegetation growth in the damp walls on the north side. The slates have slipped and fractured. The gutters are under-sized, leaking and part fallen and there are symptoms of valley gutter leaks.

Contact: Chris Miners 0117 975 1308



SITE NAME:	Church of St Crewen, Crowan
DESIGNATION:	Listed Place of Worship grade II*
CONDITION:	Poor
PRIORITY CATEGORY:	C (C)
OWNER TYPE:	Religious organisation
LIST ENTRY NUMBER:	1160230

Large rural parish church in the centre of a small village. Cornish three-aisle church with a tall west tower. CI4 and C15 severely restored 1872, with a C20 south organ chamber. All granite ashlar and Cornish slate roofs. The rainwater system has had some repair. A leaking valley gutter has caused interior damage.

Contact: Chris Miners 0117 975 1308



© Historic England

SITE NAME:	Church of St Cubert, Cubert
DESIGNATION:	Listed Place of Worship grade I
CONDITION:	Poor
PRIORITY CATEGORY:	C (C)
OWNER TYPE:	Religious organisation
LIST ENTRY NUMBER	1141573

Small parish church with a prominent spire. Two aisles with north and south transepts and south porch. Tower added c1300, south aisle and transept C15. Restored by GE Street 1849, tower rebuilt 1852. Slatestone rubble with granite dressings, the broached spire is ashlar. Cornish slate roofs. South transept gable is unstable as is the south east corner of the south aisle. Some rainwater goods have rusted, leak and need urgent overhaul. A damp spire is causing timber decay in the tower.

Contact: Chris Miners 0117 975 1308

PRIORITY CATEGORIES

- Immediate risk of further rapid deterioration or loss of fabric; no
- solution agreed. Immediate risk of further rapid deterioration or loss of fabric; solution agreed but not yet implemented.
- Slow decay; no solution agreed.
- Under repair or in fair to good repair, but no user identified; or under threat of vacancy with no obvious new user (applicable only to buildings capable of beneficial
- Repair scheme in progress and (where applicable) end use or user identified; or functionally redundant buildings with new use agreed but not yet implemented.

Last year's priority category is shown in brackets (otherwise. New Entry is noted).



SITE NAME:	Church of St Cuby, Cuby
DESIGNATION:	Listed Place of Worship grade I, CA
CONDITION:	Poor
PRIORITY CATEGORY:	C (C)
OWNER TYPE:	Religious organisation
LIST ENTRY NUMBER:	1291868

Small parish church. The tower is C14, of slate. The rest of the church is of rubble with granite dressings and has medieval origins but mostly displays the 1828 rebuilding with the 1899 St Aubyn restoration. Cornish slate roofs. The church is in fair condition overall but the tower has major problems with its drainage resulting in a wet north wall with harmful excessive vegetation growth.

Contact: Chris Miners 0117 975 1308

© Historic England



SITE NAME:	Church of St Corentin, Cury
DESIGNATION:	Listed Place of Worship grade I
CONDITION:	Poor
PRIORITY CATEGORY:	C (C)
OWNER TYPE:	Religious organisation
LIST ENTRY NUMBER:	1157903

Small rural parish church in the centre of a village. C14 nave and chancel with C15 south transept, north aisle and tower, and roofs all from 1858 restoration. Granite with Cornish slate roofs. The walls have low level open jointing and damp ingress. The gutters and downpipes are rusted and partly fallen.

Contact: Chris Miners 0117 975 1308

© Historic England

© Historic England



SITE NAME:	Church of St Michael, Penwerris, Falmouth
DESIGNATION:	Listed Place of Worship grade II, CA
CONDITION:	Very bad
PRIORITY CATEGORY:	C (D)
OWNER TYPE:	Religious organisation
LICT ENITRY NILIMBED.	1270074

A large suburban parish church fronting the estuary north of Falmouth. It was built in 1827 to the design of R Grout and has remained substantially unaltered since. A Repair Grant for Places of Worship was offered by the Heritage Lottery Fund and Historic England for roof repairs and this was completed in 2012. However, work is still needed to the timber windows which are progressively decaying and the building has been the victim of heritage crime.

Contact: Chris Miners 0117 975 1308 LIST ENTRY NUMBER: 1269974

Church of St Stephen, St

SITE NAME:

© Historic England

	Stephen's Hill, Launceston
DESIGNATION:	Listed Place of Worship grade I, CA
CONDITION:	Poor
PRIORITY CATEGORY:	A (A)
OWNER TYPE:	Religious organisation
LIST ENTRY NUMBER:	1297830

Large urban parish church and the mother church for Launceston. Norman core with many additions finishing with the C16 tower. Restored 1883. Granite ashlar tower and outer walls to the west and south, the rest slatestone rubble with granite or greenstone dressings. The roof leaks and needs extensive renewal and repair.

Contact: Chris Miners 0117 975 1308

© Historic England

SITE NAME:	Church of St Martin, Lewannick
DESIGNATION:	Listed Place of Worship grade II*
CONDITION:	Poor
PRIORITY CATEGORY:	A (New entry)
OWNER TYPE:	Religious organisation
LIST ENTRY NUMBER:	1277508

Small parish church with tall tower. Plan of three-parallel aisles with opposing north and south gabled porches and a west tower. Mostly granite ashlar with slate roofs. Extensively rebuilt late C19. The tower has serious faults at high level on the north side. The bell opening and the parapet above have serious structural faults.

Contact: Chris Miners 0117 975 1308

PRIORITY CATEGORIES

- Immediate risk of further rapid deterioration or loss of fabric; no
- solution agreed. Immediate risk of further rapid deterioration or loss of fabric; solution agreed but not yet implemented.
- Slow decay; no solution agreed.
- Under repair or in fair to good repair, but no user identified; or under threat of vacancy with no obvious new user (applicable only to buildings capable of beneficial
- Repair scheme in progress and (where applicable) end use or user identified; or functionally redundant buildings with new use agreed but not yet implemented.

Last year's priority category is shown in brackets (otherwise. New Entry is noted).



0	Historic	England

© Historic England

© Historic England

SITE NAME:	Gunwen Methodist Church, Luxulyan
DESIGNATION:	Listed Place of Worship grade II
CONDITION:	Poor
PRIORITY CATEGORY:	D (New entry)
OWNER TYPE:	Religious organisation
LIST ENTRY NUMBER:	1158020

A simple two storey hall, with datestone of 1869. Chapel on first floor with round headed sash windows. Small gabled porch with a granite stair at the rear. Ground floor originally used as a Sunday school. Roof in poor condition with slipped slates. Rot and water ingress to ground floor and windows in poor condition. The chapel has been awarded a first round Heritage Lottery Fund Grant for Places of Worship in 2016.

Contact: Annie Evans 0117 975 1308

SITE NAME:	Church of Saint Maugan, Mawgan-in-Meneage
DESIGNATION:	Listed Place of Worship grade I
CONDITION:	Poor
PRIORITY CATEGORY:	B (New entry)
OWNER TYPE:	Religious organisation
LIST ENTRY NUMBER:	1328596

Parish church. C13 cruciform plan which was altered to a twin aisle plan in the C15 retaining older phase on the south wall, parts of porch, and south transept. C15 arcade, north aisle and waggon roofs, C15 3-stage west tower. Restored by Sedding 1894. Slate rubble walls with mostly granite dressings, granite ashlar west tower and sized Cornish slate roofs. Cast iron moulded gutters and rectangular downpipes. The slate roofs leak, rainwater goods need urgent overhaul, the tower is damp with high level structural instability with the pinnacles. The gables of the church have structural cracking.

Contact: Chris Miners 0117 975 1308



SITE NAME:	Church of St Torney, North Hill
DESIGNATION:	Listed Place of Worship grade I
CONDITION:	Poor
PRIORITY CATEGORY:	C (C)
OWNER TYPE:	Religious organisation
LIST ENTRY NUMBER:	1249982

Large parish church on the eastern edge of Bodmin Moor. There are structural problems in the tower where the floors are unsafe for use. The rainwater goods are rusted and leaking. There are major damp problems in the east end and structural problems in the tower.

Contact: Chris Miners 0117 975 1308



SITE NAME:	Church of St Denis, North Tamerton
DESIGNATION:	Listed Place of Worship grade I
CONDITION:	Poor
PRIORITY CATEGORY:	C (C)
OWNER TYPE:	Religious organisation
LIST ENTRY NUMBER:	1142437

A parish church set in a hillside churchyard. Plan of twin aisles with south porch, north vestry and west tower. Early C15 with C19 north vestry added in 1875 restoration. Rubble stone with granite dressings, complete ashlar tower and porch. Cornish slate roofs, some pitches rag slate. The rainwater goods are in poor condition especially on the north side with rusting and fallen sections. The slate roofs have slipped and fractured slates need replacement.

Contact: Chris Miners 0117 975 1308

	74
	*
-	000

© Historic England

© Historic England

SITE NAME:	Church of St Petroc, Church Street, Padstow
DESIGNATION:	Listed Place of Worship grade I, CA
CONDITION:	Poor
PRIORITY CATEGORY:	B (B)
OWNER TYPE:	Religious organisation
LIST ENTRY NUMBER:	1289931

Large parish church in the village of Padstow. Three-aisled plan with a west tower mostly C15 with C12 work surviving on the lower stages of the tower. The tower stonework has bowing and unstable stonework in the core, at mid height and head. Inserted internal reinforced concrete beams are now decaying. Some of the bellied stonework could become sufficiently fluid in very wet weather to collapse without notice. A C20 flat tower roof has failed with decay threatening the structure. A Heritage Lottery Fund Grant for Places of Worship was awarded in 2015 and it is in the development stage.

Contact: Chris Miners 0117 975 1308

PRIORITY CATEGORIES

- A Immediate risk of further rapid deterioration or loss of fabric; no solution agreed.
- solution agreed.

 Immediate risk of further rapid deterioration or loss of fabric; solution agreed but not yet implemented.
- C Slow decay; no solution agreed.
- Slow decay; solution agreed but F not yet implemented.
- E Under repair or in fair to good repair, but no user identified; or under threat of vacancy with no obvious new user (applicable only to buildings capable of beneficial use).
- Repair scheme in progress and (where applicable) end use or user identified; or functionally redundant buildings with new use agreed but not yet implemented.

Last year's priority category is shown in brackets (otherwise, New Entry is noted).

ABBREVIATIONS CA Conservation Area LB Listed Building LPA Local Planning Authority NP National Park RPG Registered Park and Garden SM Scheduled Monument UA Unitary Authority WHS World Heritage Site



Church of St Rumon, Ruanlanihorne
Listed Place of Worship grade I
Poor
C (C)
Religious organisation
1141087

Small parish church in the centre of a small village. Two aisles and a south transept and west tower mostly from the C14 but roofs from the C19 restoration. The stonework is badly open jointed at the west end, the roofs need repair as there are evident leaks and rot in the valley gutter with resultant falls of ceiling plaster.

Contact: Chris Miners 0117 975 1308

© Historic England

© Historic England

© Historic England

© Historic England



SITE NAME:	Church of St Credan, Sancreed
DESIGNATION:	Listed Place of Worship grade II*, CA
CONDITION:	Very bad
PRIORITY CATEGORY:	B (B)
OWNER TYPE:	Religious organisation
LIST ENTRY NUMBER:	1143822

Small parish church. C14 short west tower otherwise twin aisled plan, south porch and north transept all C15 and all granite with Cornish slate roofs. Largely rebuilt by JD Sedding in 1891. Vegetation growth on and around the church makes the condition difficult to assess. Slates have slipped from the main roofs. The rainwater system is rusted and leaking, harming the structure behind, and the leaking valley has caused internal decay. Falls of masonry have shattered slates on the tower roof. A Heritage Lottery Fund Grant for Places of Worship was awarded in 2015 and is at development stage.

Contact: Chris Miners 0117 975 1308



Church of St Clement, St. SITE NAME: Clement Listed Place of Worship grade I, DESIGNATION: CONDITION: Poor PRIORITY CATEGORY: B (New entry) OWNER TYPE: Religious organisation LIST ENTRY NUMBER: 1328900

Large rural church in the centre of a small village. Twin aisle plan of parallel nave and south aisle, three-stage tower, projecting gabled north transept and south entrance porch. Plain gabled Cornish slate roofs of dry-laid diminishing coursed slates to the outer slopes, sized elsewhere. Roof has many minor repairs over the years, and each year more slates fail. The slates are failing causing ever increasing water ingress and a major overhaul is urgently required. The antiquated cast iron rainwater goods and cement based mortar pointing are also causing rapid deterioration of the walls.

Contact: Chris Miners 0117 975 1308



SITE NAME:	Church of St Hermes, St. Ervan
DESIGNATION:	Listed Place of Worship grade II*
CONDITION:	Poor
PRIORITY CATEGORY:	C (C)
OWNER TYPE:	Religious organisation
LIST ENTRY NUMBER:	1212526

Small rural parish church famed for reference in John Betjeman's autobiographical 'Summoned by Bells'. C15 core but part ruinous until a 1956 restoration when the unusual truncated tower with hipped roof was created. Cruciform plan of nave and chancel with opposing north and south transepts all C13. There are structural problems with three of the gables, one of which has harmful vegetation growth.

Contact: Chris Miners 0117 975 1308



© Historic England

SITE NAME:	Parish Church of St Just, Church Street, St. Just
DESIGNATION:	Listed Place of Worship grade II, CA, WHS
CONDITION:	Poor
PRIORITY CATEGORY:	C (C)
OWNER TYPE:	Religious organisation
LIST ENTRY NUMBER:	1159637

Large parish church in the centre of the most westerly town in England. Classic Cornish pattern church of three aisles and a tall west tower. C13 cruciform church remodeled in the early C15 creating the outer aisles and tower. C19 restoration created the current roofs. All of granite ashlar with Cornish slate roofs. The slate roofs are failing and have caused the fall of ceiling plaster. Rainwater goods are rusted and failing.

Contact: Chris Miners 0117 975 1308

PRIORITY CATEGORIES

- Immediate risk of further rapid deterioration or loss of fabric; no
- solution agreed. Immediate risk of further rapid deterioration or loss of fabric: solution agreed but not yet implemented.
- Slow decay; no solution agreed.
- Slow decay; solution agreed but F not yet implemented.
- Under repair or in fair to good repair, but no user identified; or under threat of vacancy with no obvious new user (applicable only to buildings capable of beneficial
- Repair scheme in progress and (where applicable) end use or user identified; or functionally redundant buildings with new use agreed but not yet implemented.

Last year's priority category is shown in brackets (otherwise. New Entry is noted).

ABBREVIATIONS I PA

Conservation Area Listed Building Local Planning Authority National Park ΝP Registered Park and Garden Scheduled Monument RPG Unitary Authority World Heritage Site



SITE NAME:	Church of St Pynnochus, St. Pinnock
DESIGNATION:	Listed Place of Worship grade I
CONDITION:	Poor
PRIORITY CATEGORY:	C (C)
OWNER TYPE:	Religious organisation
LIST ENTRY NUMBER:	1140308

Small parish church. Norman cruciform origins with C15 north aisle and nave rebuilds, the tower of C14, C16 south porch. Coursed rubble with granite dressings. Cornish slated roofs with some slates slipped. Damp tower with much vegetation growth and problem downpipe on the north side.

Contact: Chris Miners 0117 975 1308

© Historic England



SITE NAME:	Church of St Stephen, St. Stephen-in-Brannel
DESIGNATION:	Listed Place of Worship grade I
CONDITION:	Very bad
PRIORITY CATEGORY:	B (B)
OWNER TYPE:	Religious organisation
LIST ENTRY NUMBER:	1137033

Large parish church. Classic Cornish plan of three parallel ranges with a west tower and south porch. C12 origins and developed in the CI5 and CI9 restorations. Granite walls and sized Cornish slates, with ragslates on the outer pitches. The porch roof and the south outer pitch had sufficient slippage to need replacement. The south valley gutter arcade plate had dry rot from a former leak. The tower roof had stress cracking. A Heritage Lottery Fund Grant for Places of Worship was awarded, and repair work was completed in 2016. More faults on the north roof slopes still keep the church at risk

Contact: Chris Miners 0117 975 1308

© Historic England



SITE NAME:	Church of St Gregory, Treneglos
DESIGNATION:	Listed Place of Worship grade II*
CONDITION:	Very bad
PRIORITY CATEGORY:	A (C)
OWNER TYPE:	Religious organisation
LIST ENTRY NUMBER:	1310214

Small parish church high on the North Cornish plateau. Two aisles and a high west tower are from the C15, heavily restored 1858. Tower rebuilt 1871. The slate roofs need renewing with slipped or missing slates. The tower internal structure has major timber decay. The rainwater goods are leaking or cracked with bad replacements.

Contact: Chris Miners 0117 975 1308

© Historic England

1.1	-A	
1		
100		

SITE NAME:	Church of St Werburgh, Warbstow
DESIGNATION:	Listed Place of Worship grade II*
CONDITION:	Poor
PRIORITY CATEGORY:	C (C)
OWNER TYPE:	Religious organisation
LIST ENTRY NUMBER:	1161531

Small parish church. Nave and chancel of Norman origin and of rubblestone, coursed slate tower and granite ashlar north aisle added in CI5 and north porch in 1601. Restored 1861. Cornish slate roofs which have slipped slates, especially the porch.

Contact: Chris Miners 0117 975 1308

© Historic England



© Historic England

SITE NAME:	Church of St Bartholomew, Warleggan
DESIGNATION:	Listed Place of Worship grade II*
CONDITION:	Poor
PRIORITY CATEGORY:	C (New entry)
OWNER TYPE:	Religious organisation
LIST ENTRY NUMBER:	1140464

Small parish church on the edge of Bodmin Moor. Continuous nave and chancel C13. The west tower was probably built in the early C15. The south aisle with south porch added in later C15. In 1818 the spire fell on the body of the church, therefore the roof over the nave and probably south aisle are of this date, also the tower parapet and pinnacles. The tower is very wet with an excessive internal growth of algae. The tower external rainwater downpipe is rusted and leaking.

Contact: Chris Miners 0117 975 1308

PRIORITY CATEGORIES

- Immediate risk of further rapid deterioration or loss of fabric; no
- solution agreed. Immediate risk of further rapid deterioration or loss of fabric: solution agreed but not yet implemented.
- Slow decay; no solution agreed.
- Slow decay; solution agreed but F not yet implemented.
- Under repair or in fair to good repair, but no user identified; or under threat of vacancy with no obvious new user (applicable only to buildings capable of beneficial
- Repair scheme in progress and (where applicable) end use or user identified; or functionally redundant buildings with new use agreed but not yet implemented.

Last year's priority category is shown in brackets (otherwise. New Entry is noted).

ABBREVIATIONS Conservation Area Listed Building Local Planning Authority National Park I PA ΝP Registered Park and Garden Scheduled Monument RPG Unitary Authority World Heritage Site



SITE NAME:	Parish Church of St Anne, Whitstone Head, Whitstone
DESIGNATION:	Listed Place of Worship grade I
CONDITION:	Poor
PRIORITY CATEGORY:	C (C)
OWNER TYPE:	Religious organisation
LIST ENTRY NUMBER:	1142426

Large parish church with a C13 core with C15 upper tower and three-aisle plan. The porch and the chancel originate from the 1882 restoration. Mostly slatestone rubble with granite dressings. Cornish slate roofs. In fair condition overall but very bad damp in the tower due to a leaking downpipe on the north side. Unguttered pitches on the north and south eaves. Slates are starting to slip from the roof pitches.

Contact: Chris Miners 0117 975 1308

© Historic England

SITE NAME:	Deserted medieval settlement and field system v post-medieval farmhouse north west of Tresibbo	vith incorporated pre et Farm, Altarnun	historic settlement and field system a	
DESIGNATION:	Scheduled Monument	LIST ENTRY NUMBER:	1007775	
CONDITION:	Generally unsatisfactory with major localised problems	TREND:	Declining	
PRINCIPAL VULNERABILITY:	Scrub/tree growth	NEW ENTRY?:	No	
OWNER TYPE:	Private	CONTACT:	Ann Preston-Jones 07917 642388	
SITE NAME:		Prehistoric coaxial field system, incorporated and adjacent hut circles, stone setting, linear boundaries and medieval settlement on Fox Tor and Treburland Farm, Altarnun		
DESIGNATION:	Scheduled Monument	LIST ENTRY NUMBER:	1008245	
CONDITION:	Generally unsatisfactory with major localised problems	TREND:	Declining	
PRINCIPAL VULNERABILITY:	Stock erosion - extensive	NEW ENTRY?:	No	
OWNER TYPE:	Private, multiple owners	CONTACT:	Ann Preston-Jones 07917 642388	
SITE NAME:	Prehistoric irregular field system and hut circle settlement with adjacent medieval regular field system and deserted settlement south east of Tresibbet Farm, Altarnun			
DESIGNATION:	Scheduled Monument	LIST ENTRY NUMBER:	1007776	
CONDITION:	Generally unsatisfactory with major localised problems	TREND:	Improving	
PRINCIPAL VULNERABILITY:	Scrub/tree growth	NEW ENTRY?:	No	
OWNER TYPE:	Private, multiple owners	CONTACT:	Ann Preston-Jones 07917 642388	
SITE NAME:	Prehistoric stone alignment 1 kilometre SSE of E	astmoorgate, Altarnu	n	
DESIGNATION:	Scheduled Monument	LIST ENTRY NUMBER:	1012228	
CONDITION:	Generally unsatisfactory with major localised problems	TREND:	Declining	
PRINCIPAL VULNERABILITY:	Stock erosion - moderate	NEW ENTRY?:	No	
OWNER TYPE:	Mixed, multiple owners	CONTACT:	Ann Preston-Jones 07917 642388	
SITE NAME:	Nine Stones stone circle 1.03 kilometres NNW	of Bowhayland Farm,	Altarnun / North Hill	
Designation:	Scheduled Monument	LIST ENTRY NUMBER:	1008631	
CONDITION:	Generally unsatisfactory with major localised problems	TREND:	Stable	
PRINCIPAL VULNERABILITY:	Stock erosion - extensive	NEW ENTRY?:	No	
OWNER TYPE:	Private, multiple owners	CONTACT:	Ann Preston-Jones 07917 642388	

PRIORITY CATEGORIES

- Immediate risk of further rapid deterioration or loss of fabric; no
- solution agreed. Immediate risk of further rapid deterioration or loss of fabric; solution agreed but not yet implemented.
- C Slow decay; no solution agreed.
- D Slow decay; solution agreed but F not yet implemented.

 E Under repair or in fair to good repair, but no user identified; or under threat of vacancy with no obvious power (applicable only). obvious new user (applicable only to buildings capable of beneficial
- Repair scheme in progress and (where applicable) end use or user identified; or functionally redundant buildings with new use agreed but not yet implemented.

Last year's priority category is shown in brackets (otherwise, New Entry is noted).

ABBREVIATIONS

Conservation Area Listed Building Local Planning Authority National Park LPA NP RPG Registered Park and Garden Scheduled Monument UA Unitary Authority
WHS World Heritage Site

SITE NAME:	Scraesdon Fort, Antony		
DESIGNATION:	Scheduled Monument and Listed Building grade II	LIST ENTRY NUMBER:	1004347 and 1140707
CONDITION:	Generally satisfactory but with significant localised problems	TREND:	Improving
PRINCIPAL VULNERABILITY:	Scrub/tree growth	NEW ENTRY?:	No
OWNER TYPE:	Government or agency	CONTACT:	Annie Evans 0117 975 1308
SITE NAME:	Hut circle group and enclosure north east of Carw	ren, Blisland	
DESIGNATION:	Scheduled Monument	LIST ENTRY NUMBER:	1004659
CONDITION:	Extensive significant problems	TREND:	Declining
PRINCIPAL VULNERABILITY:	Scrub/tree growth	NEW ENTRY?:	No
OWNER TYPE:	Private	CONTACT:	Ann Preston-Jones 07917 642388
SITE NAME:	Peverells Cross, Blisland		
DESIGNATION:	Scheduled Monument	LIST ENTRY NUMBER:	1006641
CONDITION:	Generally unsatisfactory with major localised problems	TREND:	Stable
PRINCIPAL VULNERABILITY:	Other	NEW ENTRY?:	Yes
OWNER TYPE:	Government or agency	CONTACT:	Ann Preston-Jones 07917 642388
SITE NAME:	Castle Pencaire hillfort, two rounds and a field syst	em, Tregonning Hi	II, Breage / Germoe
DESIGNATION:	Scheduled Monument, LB grade II, CA, WHS	LIST ENTRY NUMBER:	1007293
CONDITION:	Generally unsatisfactory with major localised problems	TREND:	Declining
PRINCIPAL VULNERABILITY:	Scrub/tree growth	NEW ENTRY?:	No
OWNER TYPE:	Private	CONTACT:	Ann Preston-Jones 07917 642388
SITE NAME:	Group of round barrows south east of Middle Tapl	house, Broadoak	
DESIGNATION:	Scheduled Monument, RB	LIST ENTRY NUMBER:	1004433
CONDITION:	Extensive significant problems	TREND:	Declining
PRINCIPAL VULNERABILITY:	Arable ploughing	NEW ENTRY?:	No
OWNER TYPE:	Private	CONTACT:	John Ette 0117 975 0687
SITE NAME:	Group of round barrows south of Penadlake, Broad	doak	
DESIGNATION:	Scheduled Monument	LIST ENTRY NUMBER:	1004436
CONDITION:	Generally satisfactory but with significant localised problems	TREND:	Declining
PRINCIPAL VULNERABILITY:	Arable clipping	NEW ENTRY?:	No
OWNER TYPE:	Commercial company	CONTACT:	John Ette 0117 975 0687
SITE NAME:	Round barrow 310 yards (280 metres) south of Kil	lmansag, Broadoak	
DESIGNATION:	Scheduled Monument	LIST ENTRY NUMBER:	1004434
	Generally satisfactory but with significant localised	TRENE	D 1: :
CONDITION:	problems	TREND:	Declining
CONDITION: PRINCIPAL VULNERABILITY:		NEW ENTRY?:	No

- Immediate risk of further rapid deterioration or loss of fabric; no
- B Immediate risk of further rapid deterioration or loss of fabric; solution agreed but not yet implemented.

 C Slow decay; no solution agreed.

- D Slow decay; solution agreed but F not yet implemented.

 E Under repair or in fair to good repair, but no user identified; or under threat of vacancy with no obvious new user (applicable only to buildings capable of beneficial use) use).

Repair scheme in progress and (where applicable) end use or user identified; or functionally redundant buildings with new use agreed but not yet implemented.

NOTE Last year's priority category is shown in brackets (otherwise, New Entry is noted).

ABBREVIATIONS

SITE NAME:	Round barrows west of West Taphouse, Broadoak		
DESIGNATION:	Scheduled Monument	LIST ENTRY NUMBER:	1004617
CONDITION:	Generally satisfactory but with significant localised problems	TREND:	Declining
PRINCIPAL VULNERABILITY:	Arable clipping	NEW ENTRY?:	No
OWNER TYPE:	Private	CONTACT:	John Ette 0117 975 0687
ITE NAME:	Two round barrows north west of Middle Taphous	se, Broadoak / St. P	innock
DESIGNATION:	Scheduled Monument	LIST ENTRY NUMBER:	1003077
CONDITION:	Extensive significant problems	TREND:	Declining
PRINCIPAL VULNERABILITY:	Arable ploughing	NEW ENTRY?:	No
OWNER TYPE:	Private, multiple owners	CONTACT:	John Ette 0117 975 0687
ITE NAME:	Binhamy moat 500 yards (460 metres) west of Binh	namy Farm, Bude-S	tratton
DESIGNATION:	Scheduled Monument	LIST ENTRY NUMBER:	1004655
CONDITION:	Generally unsatisfactory with major localised problems	TREND:	Declining
PRINCIPAL VULNERABILITY:	Permitted development	NEW ENTRY?:	No
OWNER TYPE:	Private, multiple owners	CONTACT:	Ann Preston-Jones 07917 642388
ITE NAME:	Gunnislake Clitters copper, tin, arsenic and wolfrar	m mine, Calstock	
DESIGNATION:	Scheduled Monument, LB grade II, WHS	LIST ENTRY NUMBER:	1017088
CONDITION:	Generally unsatisfactory with major localised problems	TREND:	Declining
PRINCIPAL VULNERABILITY:	Scrub/tree growth	NEW ENTRY?:	No
OWNER TYPE:	Mixed, multiple owners	CONTACT:	John Ette 0117 975 0687
SITE NAME:	Okeltor C19 arsenic, copper and tin mine, Calstoc	k	
DESIGNATION:	Scheduled Monument, WHS	LIST ENTRY NUMBER:	1019440
CONDITION:	Generally unsatisfactory with major localised problems	TREND:	Declining
PRINCIPAL VULNERABILITY:	Permitted development	NEW ENTRY?:	No
OWNER TYPE:	Private	CONTACT:	John Ette 0117 975 0687
ITE NAME:	Prince of Wales Mine at Harrowbarrow, Calstock		
DESIGNATION:	Scheduled Monument, WHS	LIST ENTRY NUMBER:	1021411
CONDITION:	Extensive significant problems	TREND:	Declining
PRINCIPAL VULNERABILITY:	Vandalism	NEW ENTRY?:	No
OWNER TYPE:	Crown	CONTACT:	John Ette 0117 975 0687
ITE NAME:	Tamar Canal, Gunnislake, Calstock		
DESIGNATION:	Scheduled Monument, WHS	LIST ENTRY NUMBER:	1007302
CONDITION:	Generally satisfactory but with significant localised problems	TREND:	Improving
PRINCIPAL VULNERABILITY:	Deterioration - in need of management	NEW ENTRY?:	No
OWNER TYPE:	Private, multiple owners	CONTACT:	John Ette 0117 975 0687

- Immediate risk of further rapid deterioration or loss of fabric; no
- B Immediate risk of further rapid deterioration or loss of fabric; solution agreed but not yet implemented.

 C Slow decay; no solution agreed.

- D Slow decay; solution agreed but F not yet implemented.

 E Under repair or in fair to good repair, but no user identified; or under threat of vacancy with no obvious new user (applicable only to buildings capable of beneficial use) use).

Repair scheme in progress and (where applicable) end use or user identified; or functionally redundant buildings with new use agreed but not yet implemented.

NOTE Last year's priority category is shown in brackets (otherwise, New Entry is noted).

ABBREVIATIONS

HERITAGE AT RISK 2016 / SOL	JTH WEST / CORNWALL (UA)		
SITE NAME:	Carn Brea Castle, Carn Brea		
DESIGNATION:	Scheduled Monument, 2 LBs, CA, WHS	LIST ENTRY NUMBER:	1006704
CONDITION:	Generally unsatisfactory with major localised problems	TREND:	Stable
PRINCIPAL VULNERABILITY:	Scrub/tree growth	NEW ENTRY?:	No
OWNER TYPE:	Local authority	CONTACT:	Ann Preston-Jones 07917 642388
SITE NAME:	Wheal Busy, Chacewater		
DESIGNATION:	Scheduled Monument, LB grade II, WHS	LIST ENTRY NUMBER:	1021392
CONDITION:	Generally unsatisfactory with major localised problems	TREND:	Stable
PRINCIPAL VULNERABILITY:	Deterioration - in need of management	NEW ENTRY?:	No
OWNER TYPE:	Private	CONTACT:	Ann Preston-Jones 07917 642388
SITE NAME:	Melangoose camp, Colan		
DESIGNATION:	Scheduled Monument	LIST ENTRY NUMBER:	1004426
CONDITION:	Generally unsatisfactory with major localised problems	TREND:	Declining
PRINCIPAL VULNERABILITY:	Scrub/tree growth	NEW ENTRY?:	No
OWNER TYPE:	Mixed, multiple owners	CONTACT:	Ann Preston-Jones 07917 642388
SITE NAME:	Killibury Castle later prehistoric hillfort, Eglosha	/le	
DESIGNATION:	Scheduled Monument	LIST ENTRY NUMBER:	1010439
CONDITION:	Extensive significant problems	TREND:	Declining
PRINCIPAL VULNERABILITY:	Deterioration - in need of management	NEW ENTRY?:	No
OWNER TYPE:	Commercial company	CONTACT:	Ann Preston-Jones 07917 642388
SITE NAME:	Jewish and Congregationalist cemeteries at Pons	harden, Falmouth / Po	enryn
DESIGNATION:	Scheduled Monument, LB grade II	LIST ENTRY NUMBER:	1020815
CONDITION:	Generally unsatisfactory with major localised problems	TREND:	Stable
PRINCIPAL VULNERABILITY:	Vandalism	NEW ENTRY?:	No
OWNER TYPE:	Mixed, multiple owners	CONTACT:	Ann Preston-Jones 07917 642388
SITE NAME:	An early Christian memorial stone 380 metres s	outh east of Worthy	vale Manor, Forrabury and Minster
DESIGNATION:	Scheduled Monument	LIST ENTRY NUMBER:	1018701
CONDITION:	Generally unsatisfactory with major localised problems	TREND:	Declining
PRINCIPAL VULNERABILITY:	Flooding	NEW ENTRY?:	No
OWNER TYPE:	Private	CONTACT:	Ann Preston-Jones 07917 642388
SITE NAME:	Cliff castle west of Gunwalloe Church, Gunwallo	e	
DESIGNATION:	Scheduled Monument	LIST ENTRY NUMBER:	1004265
CONDITION:	Generally unsatisfactory with major localised problems	TREND:	Declining
PRINCIPAL VULNERABILITY:	Coastal erosion	NEW ENTRY?:	No
OWNER TYPE:	Charity (heritage)	CONTACT:	Ann Preston-Jones 07917 642388

- B Immediate risk of further rapid deterioration or loss of fabric; solution agreed but not yet implemented.

 C Slow decay; no solution agreed.

- Immediate risk of further rapid deterioration or loss of fabric; no solution agreed. Immediate risk of further rapid deterioration or loss of fabric; solution agreed but not yet implemented.

 Slow decay; solution agreed but for tyet implemented. Under repair or in fair to good repair, but no user identified; or under threat of vacancy with no obvious new user (applicable only to buildings capable of beneficial like) use).

Repair scheme in progress and (where applicable) end use or user identified; or functionally redundant buildings with new use agreed but not yet implemented.

NOTE Last year's priority category is shown in brackets (otherwise, New Entry is noted).

SITE NAME:	Grambla Roman camp, Gweek		
DESIGNATION:	Scheduled Monument	LIST ENTRY NUMBER:	1003078
CONDITION:	Extensive significant problems	TREND:	Declining
PRINCIPAL VULNERABILITY:	Stock erosion - moderate	NEW ENTRY?:	No
OWNER TYPE:	Commercial company	CONTACT:	Ann Preston-Jones 07917 642388
SITE NAME:	Rectangular camp south west of Trevarnon Round	, Gwinear-Gwithiar	1
DESIGNATION:	Scheduled Monument	LIST ENTRY NUMBER:	1004468
CONDITION:	Generally unsatisfactory with major localised problems	TREND:	Declining
PRINCIPAL VULNERABILITY:	Arable ploughing	NEW ENTRY?:	No
OWNER TYPE:	Commercial company	CONTACT:	Ann Preston-Jones 07917 642388
SITE NAME:	Roseworthy Arsenic Works, 700 metres west of C	Cornhill Farm, Gwir	near-Gwithian
DESIGNATION:	Scheduled Monument	LIST ENTRY NUMBER:	1021418
CONDITION:	Generally unsatisfactory with major localised problems	TREND:	Declining
PRINCIPAL VULNERABILITY:	Collapse	NEW ENTRY?:	No
OWNER TYPE:	Private, multiple owners	CONTACT:	Ann Preston-Jones 07917 642388
SITE NAME:	Trevarnon Round, Gwithian, Gwinear-Gwithian		
DESIGNATION:	Scheduled Monument	LIST ENTRY NUMBER:	1006696
CONDITION:	Extensive significant problems	TREND:	Declining
PRINCIPAL VULNERABILITY:	Arable ploughing	NEW ENTRY?:	No
OWNER TYPE:	Private, multiple owners	CONTACT:	Ann Preston-Jones 07917 642388
SITE NAME:	Castle Kayle (earthwork), Phillack, Hayle		
DESIGNATION:	Scheduled Monument	LIST ENTRY NUMBER:	1006688
CONDITION:	Extensive significant problems	TREND:	Declining
PRINCIPAL VULNERABILITY:	Permitted development	NEW ENTRY?:	No
OWNER TYPE:	Private, multiple owners	CONTACT:	Ann Preston-Jones 07917 642388
SITE NAME:	Hayle inscribed stone, Hayle		
designation:	Scheduled Monument, CA, WHS	LIST ENTRY NUMBER:	1006720
CONDITION:	Generally satisfactory but with significant localised problems	TREND:	Declining
PRINCIPAL VULNERABILITY:	Deterioration - in need of management	NEW ENTRY?:	No
OWNER TYPE:	Local authority	CONTACT:	Ann Preston-Jones 07917 642388
SITE NAME:	Carvannel cliff castle, Illogan		
DESIGNATION:	Scheduled Monument	LIST ENTRY NUMBER:	1004390
CONDITION:	Generally unsatisfactory with major localised problems	TREND:	Stable
PRINCIPAL VULNERABILITY:	Coastal erosion	NEW ENTRY?:	No
OWNER TYPE:	Charity (heritage)	CONTACT:	Ann Preston-Jones 07917 642388

- Immediate risk of further rapid deterioration or loss of fabric; no
- B Immediate risk of further rapid deterioration or loss of fabric; solution agreed but not yet implemented.

 C Slow decay; no solution agreed.

- D Slow decay; solution agreed but F not yet implemented.

 E Under repair or in fair to good repair, but no user identified; or under threat of vacancy with no obvious new user (applicable only to buildings capable of beneficial use) use).

Repair scheme in progress and (where applicable) end use or user identified; or functionally redundant buildings with new use agreed but not yet implemented.

NOTE Last year's priority category is shown in brackets (otherwise, New Entry is noted).

ABBREVIATIONS

SITE NAME:	"Headen Parrow" near Headen Cross Jacobstow		
DESIGNATION:	'Headon Barrow' near Headon Cross, Jacobstow Scheduled Monument	LIST ENTRY NUMBER:	1005434
DESIGNATION:		LIST EINTRT INOMBER:	1005434
CONDITION:	Generally unsatisfactory with major localised problems	TREND:	Declining
PRINCIPAL VULNERABILITY:	Scrub/tree growth	NEW ENTRY?:	No
OWNER TYPE:	Private	CONTACT:	Ann Preston-Jones 07917 642388
SITE NAME:	Round barrow 650 metres east of Carrine, Kea		
DESIGNATION:	Scheduled Monument	LIST ENTRY NUMBER:	1019086
CONDITION:	Generally unsatisfactory with major localised problems	TREND:	Declining
PRINCIPAL VULNERABILITY:	Scrub/tree growth	NEW ENTRY?:	Yes
OWNER TYPE:	Mixed, multiple owners	CONTACT:	Ann Preston-Jones 07917 642388
SITE NAME:	Round 200 metres north west of Penventinnie, Ke	nwyn	
DESIGNATION:	Scheduled Monument	LIST ENTRY NUMBER:	1016063
CONDITION:	Generally unsatisfactory with major localised problems	TREND:	Declining
PRINCIPAL VULNERABILITY:	Animal burrowing - extensive	NEW ENTRY?:	No
OWNER TYPE:	Private	CONTACT:	Ann Preston-Jones 07917 642388
SITE NAME:	The Castles, Kilkhampton		
DESIGNATION:	Scheduled Monument	LIST ENTRY NUMBER:	1003079
CONDITION:	Generally satisfactory but with significant localised problems	TREND:	Declining
PRINCIPAL VULNERABILITY:	Scrub/tree growth	NEW ENTRY?:	Yes
OWNER TYPE:	Charity (heritage)	CONTACT:	Ann Preston-Jones 07917 642388
SITE NAME:	Five bowl barrows 480 metres and 510 metres no	rth of Hendra Farm	ı, Ladock
DESIGNATION:	Scheduled Monument	LIST ENTRY NUMBER:	1019021
CONDITION:	Generally unsatisfactory with major localised problems	TREND:	Stable
PRINCIPAL VULNERABILITY:	Scrub/tree growth	NEW ENTRY?:	No
OWNER TYPE:	Private	CONTACT:	Ann Preston-Jones 07917 642388
SITE NAME:	Round and annexe 720 metres WSW of Tregear, I	Ladock	
DESIGNATION:	Scheduled Monument	LIST ENTRY NUMBER:	1020179
CONDITION:	Generally unsatisfactory with major localised problems	TREND:	Declining
PRINCIPAL VULNERABILITY:	Arable ploughing	NEW ENTRY?:	No
OWNER TYPE:	Private	CONTACT:	Ann Preston-Jones 07917 642388
SITE NAME:	Respryn Bridge, Lanhydrock / St. Winnow		
DESIGNATION:	Scheduled Monument, 2 LBs, RPG grade II*	LIST ENTRY NUMBER:	1006701
CONDITION:	Generally satisfactory but with significant localised problems	TREND:	Declining
PRINCIPAL VULNERABILITY:	Vehicle damage/erosion - limited/localised	NEW ENTRY?:	No
OWNER TYPE:	Local authority	CONTACT:	John Ette 0117 975 0687

- Immediate risk of further rapid deterioration or loss of fabric; no
- B Immediate risk of further rapid deterioration or loss of fabric; solution agreed but not yet implemented.

 C Slow decay; no solution agreed.

- D Slow decay; solution agreed but F not yet implemented.

 E Under repair or in fair to good repair, but no user identified; or under threat of vacancy with no obvious new user (applicable only to buildings capable of beneficial use) use).

Repair scheme in progress and (where applicable) end use or user identified; or functionally redundant buildings with new use agreed but not yet implemented.

NOTE Last year's priority category is shown in brackets (otherwise, New Entry is noted).

HERITAGE AT RISK 2016 / SOL	JTH WEST / CORNWALL (UA)		
SITE NAME:	Ruthern Bridge with adjacent ford, Lanivet / Withio	el	
designation:	Scheduled Monument, LB grade II*	LIST ENTRY NUMBER:	1020810
CONDITION:	Generally satisfactory but with significant localised problems	TREND:	Declining
PRINCIPAL VULNERABILITY:	Vehicle damage/erosion - extensive	NEW ENTRY?:	Yes
OWNER TYPE:	Local authority	CONTACT:	Ann Preston-Jones 07917 642388
ITE NAME:	Neolithic settlement and hut circle on Helman Tor	-, Lanlivery	
DESIGNATION:	Scheduled Monument	LIST ENTRY NUMBER:	1007306
CONDITION:	Generally satisfactory but with significant localised problems	TREND:	Improving
PRINCIPAL VULNERABILITY:	Scrub/tree growth	NEW ENTRY?:	No
OWNER TYPE:	Charity (non-heritage)	CONTACT:	Ann Preston-Jones 07917 642388
ITE NAME:	Giants Hedge, Lerryn to Lanreath, Lanreath / St. V	еер	
DESIGNATION:	Scheduled Monument	LIST ENTRY NUMBER:	1006681
CONDITION:	Generally satisfactory but with significant localised problems	TREND:	Declining
PRINCIPAL VULNERABILITY:	Other	NEW ENTRY?:	No
OWNER TYPE:	Mixed, multiple owners	CONTACT:	John Ette 0117 975 0687
ITE NAME:	Mabel Barrow, Lansallos		
DESIGNATION:	Scheduled Monument	LIST ENTRY NUMBER:	1006683
CONDITION:	Extensive significant problems	TREND:	Declining
PRINCIPAL VULNERABILITY:	Arable ploughing	NEW ENTRY?:	No
OWNER TYPE:	Private	CONTACT:	John Ette 0117 975 0687
SITE NAME:	Earlier prehistoric hillfort, two cairns, medieval pot transhumance huts on Stowe's Hill, Linkinhorne	und and adjacent pr	rehistoric field systems, hut circles and
DESIGNATION:	Scheduled Monument, CA, WHS	LIST ENTRY NUMBER:	1012352
CONDITION:	Generally satisfactory but with significant localised problems	TREND:	Declining
PRINCIPAL VULNERABILITY:	Plant growth	NEW ENTRY?:	No
OWNER TYPE:	Crown	CONTACT:	John Ette 0117 975 0687
ITE NAME:	Early medieval transhumance hut 740 metres west	of Blackcoombe Fa	ırm, Linkinhorne
DESIGNATION:	Scheduled Monument	LIST ENTRY NUMBER:	1011899
CONDITION:	Generally unsatisfactory with major localised problems	TREND:	Declining
PRINCIPAL VULNERABILITY:	Plant growth	NEW ENTRY?:	No
OWNER TYPE:	Crown	CONTACT:	John Ette 0117 975 0687
ITE NAME:	Prehistoric funerary cist 1.275 kilometres north we	est of Wardbrook I	Farm, Linkinhorne
DESIGNATION:	Scheduled Monument	LIST ENTRY NUMBER:	1012043
CONDITION:	Generally unsatisfactory with major localised problems	TREND:	Declining
PRINCIPAL VULNERABILITY:	Flooding	NEW ENTRY?:	No
OWNER TYPE:	Crown	CONTACT:	John Ette 0117 975 0687

- Immediate risk of further rapid deterioration or loss of fabric; no
- B Immediate risk of further rapid deterioration or loss of fabric; solution agreed but not yet implemented.

 C Slow decay; no solution agreed.

- D Slow decay; solution agreed but not yet implemented.

 E Under repair or in fair to good repair, but no user identified; or under threat of vacancy with no obvious new user (applicable only to buildings capable of beneficial use) use).

Repair scheme in progress and (where applicable) end use or user identified; or functionally redundant buildings with new use agreed but not yet implemented.

NOTE Last year's priority category is shown in brackets (otherwise, New Entry is noted).

ABBREVIATIONS

SITE NAME:	Round cairn with central cist on Bearah Common,	1.106 kilometres n	orth of Wardbrook Farm, Linkinhor
DESIGNATION:	Scheduled Monument	LIST ENTRY NUMBER:	1010411
CONDITION:	Generally satisfactory but with significant localised problems	TREND:	Unknown
PRINCIPAL VULNERABILITY:	Plant growth	NEW ENTRY?:	No
OWNER TYPE:	Crown	CONTACT:	John Ette 0117 975 0687
SITE NAME:	Two adjacent transhumance huts on Caradon Hill,	450 metres north	of East Caradon Farm, Linkinhorne
DESIGNATION:	Scheduled Monument, CA, WHS	LIST ENTRY NUMBER:	1011900
CONDITION:	Generally unsatisfactory with major localised problems	TREND:	Declining
PRINCIPAL VULNERABILITY:	Plant growth	NEW ENTRY?:	No
OWNER TYPE:	Private	CONTACT:	John Ette 0117 975 0687
SITE NAME:	Neolithic long cairn, prehistoric regular and irregulenclosure 625 metres west of Blackcoombe Farm,		
DESIGNATION:	Scheduled Monument	LIST ENTRY NUMBER:	1010221
CONDITION:	Generally unsatisfactory with major localised problems	TREND:	Declining
PRINCIPAL VULNERABILITY:	Plant growth	NEW ENTRY?:	No
OWNER TYPE:	Private	CONTACT:	John Ette 0117 975 0687
SITE NAME:	Medieval and post-medieval tin and copper mines v northern slopes of Caradon Hill, Linkinhorne / St.		system on the middle and lower
DESIGNATION:	Scheduled Monument, 2 LBs, CA, WHS	LIST ENTRY NUMBER:	1020942
CONDITION:	Generally satisfactory but with significant localised problems	TREND:	Declining
PRINCIPAL VULNERABILITY:	Plant growth	NEW ENTRY?:	No
OWNER TYPE:	Private	CONTACT:	John Ette 0117 975 0687
SITE NAME:	Castle an Dinas, Ludgvan		
DESIGNATION:	Scheduled Monument, LB grade II	LIST ENTRY NUMBER:	1006725
CONDITION:	Generally unsatisfactory with major localised problems	TREND:	Stable
PRINCIPAL VULNERABILITY:	Scrub/tree growth	NEW ENTRY?:	No
OWNER TYPE:	Mixed, multiple owners	CONTACT:	Ann Preston-Jones 07917 642388
SITE NAME:	Round 450 yards (405 metres) north west of Lowe	er Chellew Farm, L	udgvan
DESIGNATION:	Scheduled Monument	LIST ENTRY NUMBER:	1004262
CONDITION:	Extensive significant problems	TREND:	Declining
PRINCIPAL VULNERABILITY:	Vehicle damage/erosion - extensive	NEW ENTRY?:	No
OWNER TYPE:	Private	CONTACT:	Ann Preston-Jones 07917 642388
SITE NAME:	Innis Downs earthwork, Luxulyan		
DESIGNATION:	Scheduled Monument	LIST ENTRY NUMBER:	1006684
CONDITION:	Generally satisfactory but with significant localised problems	TREND:	Declining
PRINCIPAL VULNERABILITY:	Scrub/tree growth	NEW ENTRY?:	No
OWNER TYPE:	Private, multiple owners	CONTACT:	Ann Preston-Jones 07917 642388

- B Immediate risk of further rapid deterioration or loss of fabric; solution agreed but not yet implemented.

 C Slow decay; no solution agreed.

- Immediate risk of further rapid deterioration or loss of fabric; no solution agreed. Immediate risk of further rapid deterioration or loss of fabric; solution agreed but not yet implemented.

 Slow decay; solution agreed but for tyet implemented. Under repair or in fair to good repair, but no user identified; or under threat of vacancy with no obvious new user (applicable only to buildings capable of beneficial like) use).

Repair scheme in progress and (where applicable) end use or user identified; or functionally redundant buildings with new use agreed but not yet implemented.

NOTE Last year's priority category is shown in brackets (otherwise, New Entry is noted).

ABBREVIATIONS

SITE NAME:	Ancient village and fields at Boswarva Carn, Madro	n	
DESIGNATION:	Scheduled Monument	LIST ENTRY NUMBER:	1004466
CONDITION:	Generally satisfactory but with significant localised problems	TREND:	Improving
PRINCIPAL VULNERABILITY:	Scrub/tree growth	NEW ENTRY?:	No
OWNER TYPE:	Private	CONTACT:	Ann Preston-Jones 07917 642388
SITE NAME:	Courtyard houses north east of Newmill, Madron		
DESIGNATION:	Scheduled Monument	LIST ENTRY NUMBER:	1004356
CONDITION:	Generally unsatisfactory with major localised problems	TREND:	Declining
PRINCIPAL VULNERABILITY:	Scrub/tree growth	NEW ENTRY?:	No
OWNER TYPE:	Private	CONTACT:	Ann Preston-Jones 07917 642388
SITE NAME:	Hut circles with associated field system 400 yards ((360 metres) south	west of Little Higher Bosullow, Madro
designation:	Scheduled Monument, WHS	LIST ENTRY NUMBER:	1004316
CONDITION:	Generally unsatisfactory with major localised problems	TREND:	Declining
PRINCIPAL VULNERABILITY:	Scrub/tree growth	NEW ENTRY?:	No
OWNER TYPE:	Private	CONTACT:	Ann Preston-Jones 07917 642388
SITE NAME:	Round 300 yards (270 metres) north east of Newn	nill, Madron	
DESIGNATION:	Scheduled Monument	LIST ENTRY NUMBER:	1004627
CONDITION:	Generally unsatisfactory with major localised problems	TREND:	Declining
PRINCIPAL VULNERABILITY:	Scrub/tree growth	NEW ENTRY?:	No
OWNER TYPE:	Private	CONTACT:	Ann Preston-Jones 07917 642388
SITE NAME:	Settlement 450 yards (400 metres) north west of N	Middle Carnaquidde	en, Madron
DESIGNATION:	Scheduled Monument	LIST ENTRY NUMBER:	1003100
CONDITION:	Extensive significant problems	TREND:	Stable
PRINCIPAL VULNERABILITY:	Scrub/tree growth	NEW ENTRY?:	No
OWNER TYPE:	Private	CONTACT:	Ann Preston-Jones 07917 642388
SITE NAME:	St Madron Well 500 yards (460 metres) SE of Boss	warthen, Madron	
DESIGNATION:	Scheduled Monument	LIST ENTRY NUMBER:	1004310
CONDITION:	Generally unsatisfactory with major localised problems	TREND:	Stable
PRINCIPAL VULNERABILITY:	Flooding	NEW ENTRY?:	No
OWNER TYPE:	Private	CONTACT:	Ann Preston-Jones 07917 642388
SITE NAME:	Chun Downs prehistoric landscape complex, incoryards (180 metres) south west of Chun Farm, Mad	porating Chun Cro ron / Morvah / San	omlech, Chun Castle, and barrow 200 creed / St. Just
DESIGNATION:	Scheduled Monument	LIST ENTRY NUMBER:	1007264
CONDITION:	Generally unsatisfactory with major localised problems	TREND:	Declining
PRINCIPAL VULNERABILITY:	Scrub/tree growth	NEW ENTRY?:	No
OWNER TYPE:	Private, multiple owners	CONTACT:	Ann Preston-Jones 07917 642388

- Immediate risk of further rapid deterioration or loss of fabric; no
- deterioration or loss of labric; is solution agreed. Immediate risk of further rapid deterioration or loss of fabric; solution agreed but not yet implemented.
- C Slow decay; no solution agreed.
- D Slow decay; solution agreed but F not yet implemented.

 E Under repair or in fair to good repair, but no user identified; or under threat of vacancy with no obvious new user (applicable only to buildings capable of beneficial use) use).

Repair scheme in progress and (where applicable) end use or user identified; or functionally redundant buildings with new use agreed but not yet implemented.

NOTE Last year's priority category is shown in brackets (otherwise, New Entry is noted).

ABBREVIATIONS

SITE NAME:	Barrow 800 yards (730 metres) WNW of Boswen	s Farm, Madron / S	t. Just
DESIGNATION:	Scheduled Monument	LIST ENTRY NUMBER:	1004286
CONDITION:	Generally satisfactory but with significant localised problems	TREND:	Declining
PRINCIPAL VULNERABILITY:	Visitor erosion - moderate	NEW ENTRY?:	No
OWNER TYPE:	Private	CONTACT:	Ann Preston-Jones 07917 642388
SITE NAME:	Cawsand Fort, Maker-with-Rame		
DESIGNATION:	Scheduled Monument, LB grade II	LIST ENTRY NUMBER:	1016102
CONDITION:	Generally satisfactory but with significant localised problems	TREND:	Declining
PRINCIPAL VULNERABILITY:	Development requiring planning permission	NEW ENTRY?:	No
OWNER TYPE:	Mixed, multiple owners	CONTACT:	John Ette 0117 975 0687
SITE NAME:	Earthwork redoubts Nos. 1, 2 and 3, Maker-with-F	Rame	
DESIGNATION:	Scheduled Monument	LIST ENTRY NUMBER:	1004254
CONDITION:	Generally satisfactory but with significant localised problems	TREND:	Declining
PRINCIPAL VULNERABILITY:	Scrub/tree growth	NEW ENTRY?:	No
OWNER TYPE:	Mixed, multiple owners	CONTACT:	John Ette 0117 975 0687
SITE NAME:	Grenville Battery 550 yards (500 metres) SSW of N	Maker Farm, Maker	-with-Rame
DESIGNATION:	Scheduled Monument, LB grade II	LIST ENTRY NUMBER:	1003114
CONDITION:	Generally satisfactory but with significant localised problems	TREND:	Declining
PRINCIPAL VULNERABILITY:	Development requiring planning permission	NEW ENTRY?:	No
OWNER TYPE:	Mixed, multiple owners	CONTACT:	John Ette 0117 975 0687
SITE NAME:	Incomplete Palmerstonian fort 650 yards (600 met	res) west of Forder	, Maker-with-Rame
DESIGNATION:	Scheduled Monument	LIST ENTRY NUMBER:	1007299
CONDITION:	Generally satisfactory but with significant localised problems	TREND:	Declining
PRINCIPAL VULNERABILITY:	Stock erosion - localised/limited	NEW ENTRY?:	No
OWNER TYPE:	Private	CONTACT:	John Ette 0117 975 0687
SITE NAME:	Mount Edgcumbe round barrow, Maker-with-Rame	e	
DESIGNATION:	Scheduled Monument, RPG grade I	LIST ENTRY NUMBER:	1004496
CONDITION:	Generally unsatisfactory with major localised problems	TREND:	Declining
PRINCIPAL VULNERABILITY:	Stock erosion - extensive	NEW ENTRY?:	No
OWNER TYPE:	Local authority	CONTACT:	John Ette 0117 975 0687
SITE NAME:	No. 5 redoubt 450 yards (410 metres) north west	of Maker Farm, Ma	ker-with-Rame
DESIGNATION:	Scheduled Monument, LB grade II	LIST ENTRY NUMBER:	1004255
CONDITION:	Generally satisfactory but with significant localised problems	TREND:	Declining
PRINCIPAL VULNERABILITY:	Development requiring planning permission	NEW ENTRY?:	No
OWNER TYPE:	Mixed, multiple owners	CONTACT:	John Ette 0117 975 0687

- C Slow decay; no solution agreed.
- Immediate risk of further rapid deterioration or loss of fabric; no solution agreed. Immediate risk of further rapid deterioration or loss of fabric; solution agreed but not yet implemented.

 D Slow decay; solution agreed but F not yet implemented. Under repair or in fair to good repair, but no user identified; or under threat of vacancy with no obvious new user (applicable only to buildings capable of beneficial list). use).

Repair scheme in progress and (where applicable) end use or user identified; or functionally redundant buildings with new use agreed but not yet implemented.

NOTE Last year's priority category is shown in brackets (otherwise, New Entry is noted).

ABBREVIATIONS

SITE NAME:	Hillfort at Blacketon Farm, Menheniot		
DESIGNATION:	Scheduled Monument	LIST ENTRY NUMBER:	1007296
CONDITION:	Generally satisfactory but with significant localised problems	TREND:	Declining
PRINCIPAL VULNERABILITY:	Other	NEW ENTRY?:	No
OWNER TYPE:	Private	CONTACT:	John Ette 0117 975 0687
SITE NAME:	Inswork Chapel, Millbrook		
DESIGNATION:	Scheduled Monument, LB grade II*	LIST ENTRY NUMBER:	1003095
CONDITION:	Generally satisfactory but with significant localised problems	TREND:	Declining
PRINCIPAL VULNERABILITY:	Development requiring planning permission	NEW ENTRY?:	No
OWNER TYPE:	Private	CONTACT:	John Ette 0117 975 0687
SITE NAME:	Croftoe British village, Morvah		
DESIGNATION:	Scheduled Monument	LIST ENTRY NUMBER:	1006740
CONDITION:	Generally unsatisfactory with major localised problems	TREND:	Improving
PRINCIPAL VULNERABILITY:	Scrub/tree growth	NEW ENTRY?:	No
OWNER TYPE:	Private	CONTACT:	Ann Preston-Jones 07917 642388
SITE NAME:	Round barrow on Bin Down, Morval		
DESIGNATION:	Scheduled Monument	LIST ENTRY NUMBER:	1006651
CONDITION:	Generally satisfactory but with significant localised problems	TREND:	Declining
PRINCIPAL VULNERABILITY:	Other	NEW ENTRY?:	No
OWNER TYPE:	Private	CONTACT:	John Ette 0117 975 0687
SITE NAME:	Group of four round barrows east of Bottaborough	, Morwenstow / K	Cilkhampton
DESIGNATION:	Scheduled Monument	LIST ENTRY NUMBER:	1004402
CONDITION:	Generally satisfactory but with significant localised problems	TREND:	Stable
PRINCIPAL VULNERABILITY:	Arable ploughing	NEW ENTRY?:	No
OWNER TYPE:	Private	CONTACT:	Ann Preston-Jones 07917 642388
SITE NAME:	Trevelgue promontory camp and two barrows, New	wquay	
DESIGNATION:	Scheduled Monument	LIST ENTRY NUMBER:	1006712
CONDITION:	Extensive significant problems	TREND:	Stable
PRINCIPAL VULNERABILITY:	Visitor erosion - extensive	NEW ENTRY?:	No
OWNER TYPE:	Local authority	CONTACT:	Ann Preston-Jones 07917 642388
SITE NAME:	Battens Cross, one of three medieval wayside cross	ses 70 metres sout	
DESIGNATION:	Scheduled Monument	LIST ENTRY NUMBER:	1012045
CONDITION:	Generally unsatisfactory with major localised problems	TREND:	Declining
PRINCIPAL VULNERABILITY:	Collapse	NEW ENTRY?:	No
OWNER TYPE:	Private, multiple owners	CONTACT:	Ann Preston-Jones 07917 642388

- Immediate risk of further rapid deterioration or loss of fabric; no
- B Immediate risk of further rapid deterioration or loss of fabric; solution agreed but not yet implemented.

 C Slow decay; no solution agreed.

- D Slow decay; solution agreed but F not yet implemented.

 E Under repair or in fair to good repair, but no user identified; or under threat of vacancy with no obvious new user (applicable only to buildings capable of beneficial use) use).

Repair scheme in progress and (where applicable) end use or user identified; or functionally redundant buildings with new use agreed but not yet implemented.

NOTE Last year's priority category is shown in brackets (otherwise, New Entry is noted).

ABBREVIATIONS

SITE NAME:	Hut circle settlement 975 metres north east of Tre	ewortha Farm, Nor	th Hill		
DESIGNATION:	Scheduled Monument	LIST ENTRY NUMBER:	1009806		
CONDITION:	Generally unsatisfactory with major localised problems	TREND:	Stable		
PRINCIPAL VULNERABILITY:	Plant growth	NEW ENTRY?:	No		
OWNER TYPE:	Crown	CONTACT:	Ann Preston-Jones 07917 642388		
SITE NAME:	Prehistoric co-axial and regular aggregate field syst on Bastreet Downs, south of Bowda Farm, North	ems with incorpora	ated and adjacent hut circle settlements		
DESIGNATION:	Scheduled Monument	LIST ENTRY NUMBER:	1011558		
CONDITION:	Generally unsatisfactory with major localised problems	TREND:	Declining		
PRINCIPAL VULNERABILITY:	Scrub/tree growth	NEW ENTRY?:	No		
OWNER TYPE:	Commercial company	CONTACT:	Ann Preston-Jones 07917 642388		
SITE NAME:	Round cairn 1,175 metres WSW of East Castick Fa	arm, North Hill			
DESIGNATION:	Scheduled Monument	LIST ENTRY NUMBER:	1010412		
CONDITION:	Generally unsatisfactory with major localised problems	TREND:	Declining		
PRINCIPAL VULNERABILITY:	Scrub/tree growth	NEW ENTRY?:	No		
OWNER TYPE:	Commercial company	CONTACT:	Ann Preston-Jones 07917 642388		
SITE NAME:	Stone hut circle 1,225 metres WSW of East Castick Farm, North Hill				
DESIGNATION:	Scheduled Monument	LIST ENTRY NUMBER:	1010414		
CONDITION:	Generally satisfactory but with significant localised problems	TREND:	Declining		
PRINCIPAL VULNERABILITY:	Scrub/tree growth	NEW ENTRY?:	No		
OWNER TYPE:	Commercial company	CONTACT:	Ann Preston-Jones 07917 642388		
SITE NAME:	Three adjoining prehistoric linear boundaries on B Farm, North Hill	earah Tor, 687 me	tres south west of Nodmans Bowda		
DESIGNATION:	Scheduled Monument	LIST ENTRY NUMBER:	1010220		
CONDITION:	Generally unsatisfactory with major localised problems	TREND:	Declining		
PRINCIPAL VULNERABILITY:	Scrub/tree growth	NEW ENTRY?:	No		
OWNER TYPE:	Crown	CONTACT:	Ann Preston-Jones 07917 642388		
SITE NAME:	Three stone hut circles 1.06 kilometres north east	of Trewortha Farr	m, North Hill		
DESIGNATION:	Scheduled Monument	LIST ENTRY NUMBER:	1009807		
CONDITION:	Generally unsatisfactory with major localised problems	TREND:	Stable		
PRINCIPAL VULNERABILITY:	Scrub/tree growth	NEW ENTRY?:	No		
OWNER TYPE:	Crown	CONTACT:	Ann Preston-Jones 07917 642388		
SITE NAME:	Two stone hut circles and adjacent prehistoric bou Hill	undary wall 575 me	tres west of West Berriow Farm, North		
DESIGNATION:	Scheduled Monument	LIST ENTRY NUMBER:	1010218		
CONDITION:	Generally unsatisfactory with major localised problems	TREND:	Declining		
PRINCIPAL VULNERABILITY:	Scrub/tree growth	NEW ENTRY?:	No		
OWNER TYPE:	Commercial company	CONTACT:	Ann Preston-Jones 07917 642388		

- Immediate risk of further rapid deterioration or loss of fabric; no
- solution agreed. Immediate risk of further rapid deterioration or loss of fabric; solution agreed but not yet implemented.
- C Slow decay; no solution agreed.
- D Slow decay; solution agreed but not yet implemented.

 E Under repair or in fair to good repair, but no user identified; or under threat of vacancy with no obvious new user (applicable only to buildings capable of beneficial use). use).

Repair scheme in progress and (where applicable) end use or user identified; or functionally redundant buildings with new use agreed but not yet implemented.

NOTE Last year's priority category is shown in brackets (otherwise, New Entry is noted).

ABBREVIATIONS

SITE NAME:	Unenclosed hut circle settlement and adjacent prel Farm, North Hill	historic linear boun	dary 800 metres SSE of Trewortha
DESIGNATION:	Scheduled Monument	LIST ENTRY NUMBER:	1008958
CONDITION:	Generally unsatisfactory with major localised problems	TREND:	Stable
PRINCIPAL VULNERABILITY:	Scrub/tree growth	NEW ENTRY?:	No
OWNER TYPE:	Unknown	CONTACT:	Ann Preston-Jones 07917 642388
SITE NAME:	Unenclosed hut circle settlement with incorporate Farm, North Hill	d enclosure 1.5 kilo	ometres north west of Wardbrook
DESIGNATION:	Scheduled Monument	LIST ENTRY NUMBER:	1008954
CONDITION:	Generally unsatisfactory with major localised problems	TREND:	Declining
PRINCIPAL VULNERABILITY:	Bracken	NEW ENTRY?:	No
OWNER TYPE:	Unknown	CONTACT:	Ann Preston-Jones 07917 642388
ITE NAME:	Two adjacent prehistoric coaxial field systems inco and medieval fields on East Moor and Ridge, North		ield systems, stone hut circles, cairns
DESIGNATION:	Scheduled Monument	LIST ENTRY NUMBER:	1008439
CONDITION:	Generally unsatisfactory with major localised problems	TREND:	Declining
PRINCIPAL VULNERABILITY:	Plant growth	NEW ENTRY?:	No
OWNER TYPE:	Mixed, multiple owners	CONTACT:	Ann Preston-Jones 07917 642388
SITE NAME:	Three barrows 550 metres ENE of Cansford, Otte	rham	
DESIGNATION:	Scheduled Monument	LIST ENTRY NUMBER:	1005463
CONDITION:	Generally satisfactory but with significant localised problems	TREND:	Stable
PRINCIPAL VULNERABILITY:	Plant growth	NEW ENTRY?:	No
OWNER TYPE:	Mixed, multiple owners	CONTACT:	Ann Preston-Jones 07917 642388
ITE NAME:	Roundago, hut circle and field system on Castallack	c Carn, Paul	
DESIGNATION:	Scheduled Monument	LIST ENTRY NUMBER:	1004654
CONDITION:	Generally unsatisfactory with major localised problems	TREND:	Declining
PRINCIPAL VULNERABILITY:	Scrub/tree growth	NEW ENTRY?:	No
OWNER TYPE:	Private	CONTACT:	Ann Preston-Jones 07917 642388
ITE NAME:	Bake Rings later prehistoric-Roman round with att	ached enclosure an	nd outwork, Pelynt
DESIGNATION:	Scheduled Monument	LIST ENTRY NUMBER:	1017682
CONDITION:	Extensive significant problems	TREND:	Declining
PRINCIPAL VULNERABILITY:	Arable ploughing	NEW ENTRY?:	No
OWNER TYPE:	Private, multiple owners	CONTACT:	John Ette 0117 975 0687
SITE NAME:	Group of three round barrows north of Hendra, P	elynt	
DESIGNATION:	Scheduled Monument	LIST ENTRY NUMBER:	1004621
CONDITION:	Generally satisfactory but with significant localised problems	TREND:	Declining
PRINCIPAL VULNERABILITY:	Stock erosion - localised/limited	NEW ENTRY?:	No
OWNER TYPE:	Private	CONTACT:	John Ette 0117 975 0687

- Immediate risk of further rapid deterioration or loss of fabric; no
- solution agreed. Immediate risk of further rapid deterioration or loss of fabric; solution agreed but not yet
- implemented.

 C Slow decay; no solution agreed.
- D Slow decay; solution agreed but not yet implemented.

 E Under repair or in fair to good repair, but no user identified; or under threat of vacancy with no obvious new user (applicable only to buildings capable of beneficial use) use).

Repair scheme in progress and (where applicable) end use or user identified; or functionally redundant buildings with new use agreed but not yet implemented.

NOTE Last year's priority category is shown in brackets (otherwise, New Entry is noted).

ABBREVIATIONS

SITE NAME:	Hall Rings, Pelynt		
DESIGNATION:	Scheduled Monument	LIST ENTRY NUMBER:	1006682
CONDITION:	Extensive significant problems	TREND:	Declining
PRINCIPAL VULNERABILITY:	Arable ploughing	NEW ENTRY?:	No
OWNER TYPE:	Mixed, multiple owners	CONTACT:	John Ette 0117 975 0687
SITE NAME:	Ten barrows south of Wilton Mill, Pelynt		
DESIGNATION:	Scheduled Monument	LIST ENTRY NUMBER:	1004465
CONDITION:	Generally unsatisfactory with major localised problems	TREND:	Declining
PRINCIPAL VULNERABILITY:	Arable ploughing	NEW ENTRY?:	No
OWNER TYPE:	Commercial company	CONTACT:	John Ette 0117 975 0687
SITE NAME:	Glasney College, Penryn		
DESIGNATION:	Scheduled Monument, LB grade II, part in CA	LIST ENTRY NUMBER:	1007260
CONDITION:	Generally satisfactory but with significant localised problems	TREND:	Stable
PRINCIPAL VULNERABILITY:	Permitted development	NEW ENTRY?:	No
OWNER TYPE:	Local authority	CONTACT:	Ann Preston-Jones 07917 642388
SITE NAME:	Lescudjack Castle, Penzance		
DESIGNATION:	Scheduled Monument	LIST ENTRY NUMBER:	1003270
CONDITION:	Generally satisfactory but with significant localised problems	TREND:	Declining
PRINCIPAL VULNERABILITY:	Scrub/tree growth	NEW ENTRY?:	No
OWNER TYPE:	Local authority	CONTACT:	Ann Preston-Jones 07917 642388
SITE NAME:	St Piran's Oratory and associated early medieval ce	emetery, Perranzab	uloe
DESIGNATION:	Scheduled Monument, LB grade II	LIST ENTRY NUMBER:	1018955
CONDITION:	Generally unsatisfactory with major localised problems	TREND:	Stable
PRINCIPAL VULNERABILITY:	Flooding	NEW ENTRY?:	No
OWNER TYPE:	Local authority	CONTACT:	Ann Preston-Jones 07917 642388
SITE NAME:	The Tolgus arsenic works 80 metres south east of	East Tolgus House	, Redruth
DESIGNATION:	Scheduled Monument, LB grade II, WHS	LIST ENTRY NUMBER:	1021240
CONDITION:	Generally unsatisfactory with major localised problems	TREND:	Declining
PRINCIPAL VULNERABILITY:	Other	NEW ENTRY?:	No
OWNER TYPE:	Mixed, multiple owners	CONTACT:	Ann Preston-Jones 07917 642388
SITE NAME:	Botrea barrows, Sancreed		
DESIGNATION:	Scheduled Monument	LIST ENTRY NUMBER:	1004467
CONDITION:	Generally unsatisfactory with major localised problems	TREND:	Declining
PRINCIPAL VULNERABILITY:	Scrub/tree growth	NEW ENTRY?:	No
OWNER TYPE:	Private, multiple owners	CONTACT:	Ann Preston-Jones 07917 642388

- Immediate risk of further rapid deterioration or loss of fabric; no
- B Immediate risk of further rapid deterioration or loss of fabric; solution agreed but not yet implemented.

 C Slow decay; no solution agreed.

- D Slow decay; solution agreed but F not yet implemented.

 E Under repair or in fair to good repair, but no user identified; or under threat of vacancy with no obvious new user (applicable only to buildings capable of beneficial use) use).
 - Repair scheme in progress and (where applicable) end use or user identified; or functionally redundant buildings with new use agreed but not yet implemented.

NOTE Last year's priority category is shown in brackets (otherwise, New Entry is noted).

ABBREVIATIONS

SITE NAME:	Early Christian memorial stone and churchyard cro Sancreed	oss in Sancreed chu	irchyard, 10 metres south of the chu
DESIGNATION:	Scheduled Monument, LB grade II*, CA	LIST ENTRY NUMBER:	1015615
CONDITION:	Generally unsatisfactory with major localised problems	TREND:	Stable
PRINCIPAL VULNERABILITY:	Collapse	NEW ENTRY?:	No
OWNER TYPE:	Mixed, multiple owners	CONTACT:	Ann Preston-Jones 07917 642388
SITE NAME:	Enclosed hut circle settlement and field system, 50	0 metres north we	est of Jericho Farm, Sancreed
DESIGNATION:	Scheduled Monument, WHS	LIST ENTRY NUMBER:	1418283
CONDITION:	Generally satisfactory but with significant localised problems	TREND:	Declining
PRINCIPAL VULNERABILITY:	Plant growth	NEW ENTRY?:	No
OWNER TYPE:	Private	CONTACT:	Ann Preston-Jones 07917 642388
SITE NAME:	Field system on Boswens Common, Sancreed		
DESIGNATION:	Scheduled Monument	LIST ENTRY NUMBER:	1007268
CONDITION:	Generally unsatisfactory with major localised problems	TREND:	Declining
PRINCIPAL VULNERABILITY:	Scrub/tree growth	NEW ENTRY?:	No
OWNER TYPE:	Unknown	CONTACT:	Ann Preston-Jones 07917 642388
SITE NAME:	Hut cluster Chirgwidden Vean, Sancreed		
DESIGNATION:	Scheduled Monument	LIST ENTRY NUMBER:	1006715
CONDITION:	Generally unsatisfactory with major localised problems	TREND:	Declining
PRINCIPAL VULNERABILITY:	Scrub/tree growth	NEW ENTRY?:	No
OWNER TYPE:	Private	CONTACT:	Ann Preston-Jones 07917 642388
SITE NAME:	Boslow Cross 550 yards (500 metres) north west	of Boslow Farm, Sa	ancreed / St. Just
DESIGNATION:	Scheduled Monument, WHS	LIST ENTRY NUMBER:	1003110
CONDITION:	Generally satisfactory but with significant localised problems	TREND:	Declining
PRINCIPAL VULNERABILITY:	Vehicle damage/erosion - moderate	NEW ENTRY?:	Yes
OWNER TYPE:	Private	CONTACT:	Ann Preston-Jones 07917 642388
SITE NAME:	Bolster Bank, St. Agnes		
DESIGNATION:	Scheduled Monument, WHS	LIST ENTRY NUMBER:	1016444
CONDITION:	Generally satisfactory but with minor localised problems	TREND:	Stable
PRINCIPAL VULNERABILITY:	Arable clipping	NEW ENTRY?:	No
OWNER TYPE:	Mixed, multiple owners	CONTACT:	Ann Preston-Jones 07917 642388
SITE NAME:	Wheal Kitty C20 tin processing works, St. Agnes		
DESIGNATION:	Scheduled Monument, WHS	LIST ENTRY NUMBER:	1021164
CONDITION:	Generally unsatisfactory with major localised problems	TREND:	Declining
PRINCIPAL VULNERABILITY:	Deterioration - in need of management	NEW ENTRY?:	No
OWNER TYPE:	Commercial company	CONTACT:	Ann Preston-Jones 07917 642388

- Immediate risk of further rapid deterioration or loss of fabric; no
- B Immediate risk of further rapid deterioration or loss of fabric; solution agreed but not yet implemented.

 C Slow decay; no solution agreed.

- D Slow decay; solution agreed but F not yet implemented.

 E Under repair or in fair to good repair, but no user identified; or under threat of vacancy with no obvious new user (applicable only to buildings capable of beneficial use) use).

Repair scheme in progress and (where applicable) end use or user identified; or functionally redundant buildings with new use agreed but not yet implemented.

NOTE Last year's priority category is shown in brackets (otherwise, New Entry is noted).

ABBREVIATIONS

SITE NAME:	Black Head promontory fort, St. Austell Bay			
Designation:	Scheduled Monument	LIST ENTRY NUMBER:	1004391	
CONDITION:	Generally unsatisfactory with major localised problems	TREND:	Stable	
PRINCIPAL VULNERABILITY:	Scrub/tree growth	NEW ENTRY?:	No	
OWNER TYPE:	Charity (heritage)	CONTACT:	Ann Preston-Jones 07917 642388	
SITE NAME:	Promontory fort and Civil War battery, Little Den	nis Head, St. Antho	ny-in-Meneage	
DESIGNATION:	Scheduled Monument	LIST ENTRY NUMBER:	1004431	
CONDITION:	Generally unsatisfactory with major localised problems	TREND:	Declining	
PRINCIPAL VULNERABILITY:	Scrub/tree growth	NEW ENTRY?:	No	
OWNER TYPE:	Private	CONTACT:	Ann Preston-Jones 07917 642388	
SITE NAME:	Prehistoric to post-medieval settlement, and religion west and south of Roughtor, St. Breward	ous and funerary re	mains on the middle and lower slope	
DESIGNATION:	Scheduled Monument	LIST ENTRY NUMBER:	1019172	
CONDITION:	Generally satisfactory but with significant localised problems	TREND:	Stable	
PRINCIPAL VULNERABILITY:	Scrub/tree growth	NEW ENTRY?:	No	
OWNER TYPE:	Private	CONTACT:	Ann Preston-Jones 07917 642388	
SITE NAME:	Stone circle on Emblance Common, St. Breward			
DESIGNATION:	Scheduled Monument	LIST ENTRY NUMBER:	1004459	
CONDITION:	Generally unsatisfactory with major localised problems	TREND:	Stable	
PRINCIPAL VULNERABILITY:	Stock erosion - extensive	NEW ENTRY?:	No	
OWNER TYPE:	Unknown	CONTACT:	Ann Preston-Jones 07917 642388	
SITE NAME:	Camp 900 yards (820 metres) south east of St Buryan village, St. Buryan			
DESIGNATION:	Scheduled Monument	LIST ENTRY NUMBER:	1004483	
CONDITION:	Extensive significant problems	TREND:	Declining	
PRINCIPAL VULNERABILITY:	Arable ploughing	NEW ENTRY?:	No	
OWNER TYPE:	Private, multiple owners	CONTACT:	Ann Preston-Jones 07917 642388	
SITE NAME:	Round barrow 200 yards (180 metres) north of the	e Merry Maidens, S	t. Buryan	
DESIGNATION:	Scheduled Monument	LIST ENTRY NUMBER:	1004358	
CONDITION:	Generally unsatisfactory with major localised problems	TREND:	Declining	
PRINCIPAL VULNERABILITY:	Scrub/tree growth	NEW ENTRY?:	No	
OWNER TYPE:	Private	CONTACT:	Ann Preston-Jones 07917 642388	
SITE NAME:	Embanked platform cairn with central mound 375	metres north west	of Trewalla Farm, St. Cleer	
DESIGNATION:	Scheduled Monument, CA	LIST ENTRY NUMBER:	1015976	
CONDITION:	Generally satisfactory but with minor localised problems	TREND:	Declining	
PRINCIPAL VULNERABILITY:	Scrub/tree growth	NEW ENTRY?:	No	
OWNER TYPE:	Private	CONTACT:	John Ette 0117 975 0687	

- Immediate risk of further rapid deterioration or loss of fabric; no
- B Immediate risk of further rapid deterioration or loss of fabric; solution agreed but not yet implemented.

 C Slow decay; no solution agreed.

- D Slow decay; solution agreed but F not yet implemented.

 E Under repair or in fair to good repair, but no user identified; or under threat of vacancy with no obvious new user (applicable only to buildings capable of beneficial use) use).

Repair scheme in progress and (where applicable) end use or user identified; or functionally redundant buildings with new use agreed but not yet implemented.

NOTE Last year's priority category is shown in brackets (otherwise, New Entry is noted).

ABBREVIATIONS

SITE NAME:	Prehistoric cist, cairns and cairnfield on north east Smallacoombe Tor, St. Cleer	Smallacoombe Do	wns, 570 metres north west of
DESIGNATION:	Scheduled Monument	LIST ENTRY NUMBER:	1018630
CONDITION:	Generally satisfactory but with significant localised problems	TREND:	Stable
PRINCIPAL VULNERABILITY:	Plant growth	NEW ENTRY?:	No
OWNER TYPE:	Mixed, multiple owners	CONTACT:	John Ette 0117 975 0687
SITE NAME:	Prehistoric enclosure 325 metres west of Trewalla	Farm, St. Cleer	
DESIGNATION:	Scheduled Monument, CA	LIST ENTRY NUMBER:	1010434
CONDITION:	Generally unsatisfactory with major localised problems	TREND:	Declining
PRINCIPAL VULNERABILITY:	Plant growth	NEW ENTRY?:	No
OWNER TYPE:	Mixed, multiple owners	CONTACT:	John Ette 0117 975 0687
SITE NAME:	Prehistoric enclosure and field system, two hut circ east of Sparretts Farm, St. Cleer	cles and parts of a i	medieval field system 350 metres sour
DESIGNATION:	Scheduled Monument, CA	LIST ENTRY NUMBER:	1013216
CONDITION:	Generally unsatisfactory with major localised problems	TREND:	Declining
PRINCIPAL VULNERABILITY:	Plant growth	NEW ENTRY?:	No
OWNER TYPE:	Private	CONTACT:	John Ette 0117 975 0687
SITE NAME:	Prehistoric irregular aggregate field system with inc Farm, St. Cleer	corporated stone h	ut circles 375 metres SSE of Sparretts
DESIGNATION:	Scheduled Monument, CA	LIST ENTRY NUMBER:	1008765
CONDITION:	Generally satisfactory but with significant localised problems	TREND:	Declining
PRINCIPAL VULNERABILITY:	Plant growth	NEW ENTRY?:	No
OWNER TYPE:	Private, multiple owners	CONTACT:	John Ette 0117 975 0687
SITE NAME:	Prehistoric irregular and regular aggregate field sys of Siblyback Farm, St. Cleer	tems with incorpor	rated stone hut circles 750 metres EN
DESIGNATION:	Scheduled Monument, part in CA	LIST ENTRY NUMBER:	1011315
CONDITION:	Generally unsatisfactory with major localised problems	TREND:	Declining
PRINCIPAL VULNERABILITY:	Plant growth	NEW ENTRY?:	No
OWNER TYPE:	Mixed, multiple owners	CONTACT:	John Ette 0117 975 0687
SITE NAME:	Prehistoric irregular and regular aggregate field sys boulder 750 metres ESE of Siblyback Farm, St. Clee	tems, enclosure, st	one hut circles, cairnfield and kerbed
DESIGNATION:	Scheduled Monument, CA	LIST ENTRY NUMBER:	1010060
CONDITION:	Generally unsatisfactory with major localised problems	TREND:	Unknown
PRINCIPAL VULNERABILITY:	Plant growth	NEW ENTRY?:	No
			John Ette 0117 975 0687

- Immediate risk of further rapid deterioration or loss of fabric; no
- B Immediate risk of further rapid deterioration or loss of fabric; solution agreed but not yet implemented.

 C Slow decay; no solution agreed.

- D Slow decay; solution agreed but F not yet implemented.

 E Under repair or in fair to good repair, but no user identified; or under threat of vacancy with no obvious new user (applicable only to buildings capable of beneficial use) use).

Repair scheme in progress and (where applicable) end use or user identified; or functionally redundant buildings with new use agreed but not yet implemented.

NOTE Last year's priority category is shown in brackets (otherwise, New Entry is noted).

ABBREVIATIONS

SITE NAME:	Prehistoric regular aggregate field system with inco enclosure 550 metres WSW of Trewalla Farm, St.	orporated and adjac Cleer	ent stone hut circles and an adjacen
DESIGNATION:	Scheduled Monument, part in CA	LIST ENTRY NUMBER:	1009731
CONDITION:	Generally satisfactory but with significant localised problems	TREND:	Declining
PRINCIPAL VULNERABILITY:	Plant growth	NEW ENTRY?:	No
OWNER TYPE:	Private, multiple owners	CONTACT:	John Ette 0117 975 0687
SITE NAME:	Prehistoric to post-medieval field systems, boundar north eastern Siblyback Moor, St. Cleer	ries, settlements an	d railway at Smallacoombe Parks and
DESIGNATION:	Scheduled Monument	LIST ENTRY NUMBER:	1018631
CONDITION:	Generally satisfactory but with significant localised problems	TREND:	Stable
PRINCIPAL VULNERABILITY:	Forestry	NEW ENTRY?:	No
OWNER TYPE:	Mixed, multiple owners	CONTACT:	John Ette 0117 975 0687
SITE NAME:	Round cairn 450 metres east of Sparretts Farm, St.	. Cleer	
DESIGNATION:	Scheduled Monument, CA	LIST ENTRY NUMBER:	1009838
CONDITION:	Generally unsatisfactory with major localised problems	TREND:	Unknown
PRINCIPAL VULNERABILITY:	Plant growth	NEW ENTRY?:	No
OWNER TYPE:	Private	CONTACT:	John Ette 0117 975 0687
SITE NAME:	Round cairn 480 metres SSW of Caradon Hill sum	mit, St. Cleer	
DESIGNATION:	Scheduled Monument, CA, WHS	LIST ENTRY NUMBER:	1011825
CONDITION:	Generally unsatisfactory with major localised problems	TREND:	Stable
PRINCIPAL VULNERABILITY:	Vandalism	NEW ENTRY?:	No
OWNER TYPE:	Private	CONTACT:	John Ette 0117 975 0687
SITE NAME:	Round cairn 525 metres east of Trewalla Farm, St.	Cleer	
DESIGNATION:	Scheduled Monument, CA, WHS	LIST ENTRY NUMBER:	1012041
CONDITION:	Generally satisfactory but with significant localised problems	TREND:	Declining
PRINCIPAL VULNERABILITY:	Plant growth	NEW ENTRY?:	No
OWNER TYPE:	Private	CONTACT:	John Ette 0117 975 0687
SITE NAME:	Round cairn 527 metres SSW of Caradon Hill sum	mit, St. Cleer	
DESIGNATION:	Scheduled Monument, CA, WHS	LIST ENTRY NUMBER:	1011840
CONDITION:	Generally satisfactory but with minor localised problems	TREND:	Declining
PRINCIPAL VULNERABILITY:	Plant growth	NEW ENTRY?:	No
OWNER TYPE:	Private	CONTACT:	John Ette 0117 975 0687
SITE NAME:	Round cairn 557 metres SSW of Caradon Hill sum	mit, St. Cleer	
DESIGNATION:	Scheduled Monument, CA, WHS	LIST ENTRY NUMBER:	1011844
CONDITION:	Generally satisfactory but with significant localised problems	TREND:	Declining
PRINCIPAL VULNERABILITY:	Vehicle damage/erosion - moderate	NEW ENTRY?:	No
OWNER TYPE:	Private	CONTACT:	John Ette 0117 975 0687

- Immediate risk of further rapid deterioration or loss of fabric; no
- B Immediate risk of further rapid deterioration or loss of fabric; solution agreed but not yet implemented.

 C Slow decay; no solution agreed.

- D Slow decay; solution agreed but F not yet implemented.

 E Under repair or in fair to good repair, but no user identified; or under threat of vacancy with no obvious new user (applicable only to buildings capable of beneficial use) use).

Repair scheme in progress and (where applicable) end use or user identified; or functionally redundant buildings with new use agreed but not yet implemented.

NOTE Last year's priority category is shown in brackets (otherwise, New Entry is noted).

ABBREVIATIONS

SITE NAME:	Round cairn 740 metres SSW of Caradon Hill sum	mit, St. Cleer	
DESIGNATION:	Scheduled Monument, CA, WHS	LIST ENTRY NUMBER:	1011774
CONDITION:	Generally satisfactory but with minor localised problems	TREND:	Declining
PRINCIPAL VULNERABILITY:	Plant growth	NEW ENTRY?:	No
OWNER TYPE:	Private	CONTACT:	John Ette 0117 975 0687
SITE NAME:	Round cairn and shelters 812 metres SSW of Cara	don Hill summit, St	. Cleer
DESIGNATION:	Scheduled Monument, CA, WHS	LIST ENTRY NUMBER:	1011784
CONDITION:	Generally satisfactory but with significant localised problems	TREND:	Declining
PRINCIPAL VULNERABILITY:	Public utilities	NEW ENTRY?:	No
OWNER TYPE:	Private	CONTACT:	John Ette 0117 975 0687
SITE NAME:	Round cairn with peripheral berm 402 metres SSV	V of Caradon Hill s	ummit, St. Cleer
DESIGNATION:	Scheduled Monument, CA, WHS	LIST ENTRY NUMBER:	1011822
CONDITION:	Generally satisfactory but with significant localised problems	TREND:	Declining
PRINCIPAL VULNERABILITY:	Vehicle damage/erosion - moderate	NEW ENTRY?:	No
OWNER TYPE:	Private	CONTACT:	John Ette 0117 975 0687
SITE NAME:	South Caradon C19 copper mine, St. Cleer		
designation:	Scheduled Monument, 2 LBs, part in CA, WHS	LIST ENTRY NUMBER:	1020614
CONDITION:	Generally satisfactory but with significant localised problems	TREND:	Improving
PRINCIPAL VULNERABILITY:	Collapse	NEW ENTRY?:	No
OWNER TYPE:	Mixed, multiple owners	CONTACT:	John Ette 0117 975 0687
SITE NAME:	The Tinners' Dyke 160 yards (150 metres) in lengt	h south of Henders	grove Wood, St. Cleer
DESIGNATION:	Scheduled Monument	LIST ENTRY NUMBER:	1004364
CONDITION:	Generally satisfactory but with significant localised problems	TREND:	Declining
PRINCIPAL VULNERABILITY:	Arable ploughing	NEW ENTRY?:	No
OWNER TYPE:	Private	CONTACT:	John Ette 0117 975 0687
SITE NAME:	Tor cairn with adjacent sub-rectangular hut 650 m	etres SSW of Cara	don Hill summit, St. Cleer
DESIGNATION:	Scheduled Monument, CA, WHS	LIST ENTRY NUMBER:	1011793
CONDITION:	Generally satisfactory but with minor localised problems	TREND:	Stable
PRINCIPAL VULNERABILITY:	Plant growth	NEW ENTRY?:	No
OWNER TYPE:	Private	CONTACT:	John Ette 0117 975 0687
SITE NAME:	Two adjacent stone hut circles 265 metres WNW	of Trewalla Farm,	St. Cleer
DESIGNATION:	Scheduled Monument, CA	LIST ENTRY NUMBER:	1009738
CONDITION:	Generally unsatisfactory with major localised problems	TREND:	Declining
PRINCIPAL VULNERABILITY:	Plant growth	NEW ENTRY?:	No
OWNER TYPE:	Private, multiple owners	CONTACT:	John Ette 0117 975 0687

- Immediate risk of further rapid deterioration or loss of fabric; no
- solution agreed. Immediate risk of further rapid deterioration or loss of fabric; solution agreed but not yet
- implemented.

 C Slow decay; no solution agreed.
- D Slow decay; solution agreed but F not yet implemented.

 E Under repair or in fair to good repair, but no user identified; or under threat of vacancy with no obvious new user (applicable only to buildings capable of beneficial use) use).
 - Repair scheme in progress and (where applicable) end use or user identified; or functionally redundant buildings with new use agreed but not yet implemented.

NOTE Last year's priority category is shown in brackets (otherwise, New Entry is noted).

ABBREVIATIONS

SITE NAME:	Two adjacent stone hut circles 290 metres west of	f Trewalla Farm St	Cleer
DESIGNATION:	Scheduled Monument. CA	LIST ENTRY NUMBER:	1009703
CONDITION:	Generally unsatisfactory with major localised problems	TREND:	Declining
PRINCIPAL VULNERABILITY:	Plant growth	NEW ENTRY?:	No
OWNER TYPE:	Private, multiple owners	CONTACT:	John Ette 0117 975 0687
			·
SITE NAME:	Two platform cairns 750 metres and 785 metres e	ast of Sparretts Far	m, St. Cleer
DESIGNATION:	Scheduled Monument, CA	LIST ENTRY NUMBER:	1010325
CONDITION:	Generally satisfactory but with significant localised problems	TREND:	Improving
PRINCIPAL VULNERABILITY:	Vehicle damage/erosion - moderate	NEW ENTRY?:	No
OWNER TYPE:	Private	CONTACT:	John Ette 0117 975 0687
SITE NAME:	Two round cairns 455 metres and 475 metres nor	th west of Trewalla	Farm, St. Cleer
DESIGNATION:	Scheduled Monument, CA	LIST ENTRY NUMBER:	1010324
CONDITION:	Generally satisfactory but with minor localised problems	TREND:	Declining
PRINCIPAL VULNERABILITY:	Scrub/tree growth	NEW ENTRY?:	No
OWNER TYPE:	Private	CONTACT:	John Ette 0117 975 0687
SITE NAME:	Two stone hut circles and an adjoining prehistoric	boundary wall 470	metres east of Trewalla Farm, St. Clee
DESIGNATION:	Scheduled Monument, CA, WHS	LIST ENTRY NUMBER:	1012000
CONDITION:	Generally unsatisfactory with major localised problems	TREND:	Declining
PRINCIPAL VULNERABILITY:	Plant growth	NEW ENTRY?:	No
OWNER TYPE:	Private	CONTACT:	John Ette 0117 975 0687
SITE NAME:	Prehistoric to medieval settlements, field systems, railway on north east Smallacoombe Down, St. Cle	enclosures and cair eer / Altarnun	rns, with post-medieval boundary and
DESIGNATION:	Scheduled Monument	LIST ENTRY NUMBER:	1018629
CONDITION:	Generally unsatisfactory with major localised problems	TREND:	Improving
PRINCIPAL VULNERABILITY:	Forestry	NEW ENTRY?:	No
OWNER TYPE:	Mixed, multiple owners	CONTACT:	John Ette 0117 975 0687
SITE NAME:	Prehistoric round cairn on Caradon Hill, 310 metr	es west of Heather	House, St. Cleer / Linkinhorne
DESIGNATION:	Scheduled Monument, CA, WHS	LIST ENTRY NUMBER:	1020939
CONDITION:	Generally satisfactory but with significant localised problems	TREND:	Declining
PRINCIPAL VULNERABILITY:	Plant growth	NEW ENTRY?:	No
OWNER TYPE:	Private	CONTACT:	John Ette 0117 975 0687
SITE NAME:	The Nine Maidens stone alignment, The Fiddler sta Columb Major / St. Issey	anding stone and tw	vo Bronze Age round barrows, St.
DESIGNATION:	Scheduled Monument, LB grade I	LIST ENTRY NUMBER:	1021223
CONDITION:	Generally unsatisfactory with major localised problems	TREND:	Declining
PRINCIPAL VULNERABILITY:	Stock erosion - extensive	NEW ENTRY?:	No
OWNER TYPE:	Private, multiple owners	CONTACT:	Ann Preston-Jones 07917 642388

- Immediate risk of further rapid deterioration or loss of fabric; no
- solution agreed.
 Immediate risk of further rapid deterioration or loss of fabric; solution agreed but not yet
- implemented.

 C Slow decay; no solution agreed.
- D Slow decay; solution agreed but not yet implemented.

 E Under repair or in fair to good repair, but no user identified; or under threat of vacancy with no obvious new user (applicable only to buildings capable of beneficial use) use).

Repair scheme in progress and (where applicable) end use or user identified; or functionally redundant buildings with new use agreed but not yet implemented.

NOTE Last year's priority category is shown in brackets (otherwise, New Entry is noted).

ABBREVIATIONS

HERITAGE AT RISK 2016 / SOU	JTH WEST / CORNWALL (UA)		
SITE NAME:	Bury camp, St. Dominick		
DESIGNATION:	Scheduled Monument	LIST ENTRY NUMBER:	1004393
CONDITION:	Generally satisfactory but with significant localised problems	TREND:	Declining
PRINCIPAL VULNERABILITY:	Stock erosion - localised/limited	NEW ENTRY?:	No
OWNER TYPE:	Private, multiple owners	CONTACT:	John Ette 0117 975 0687
SITE NAME:	Medieval wayside cross in the churchyard at St End	dellion, St. Endellior	1
DESIGNATION:	Scheduled Monument	LIST ENTRY NUMBER:	1014011
CONDITION:	Generally unsatisfactory with major localised problems	TREND:	Stable
PRINCIPAL VULNERABILITY:	Other	NEW ENTRY?:	No
OWNER TYPE:	Religious organisation	CONTACT:	Ann Preston-Jones 07917 642388
SITE NAME:	Warren's Barrow, St. Erme		
DESIGNATION:	Scheduled Monument	LIST ENTRY NUMBER:	1016888
CONDITION:	Generally satisfactory but with significant localised problems	TREND:	Improving
PRINCIPAL VULNERABILITY:	Scrub/tree growth	NEW ENTRY?:	No
OWNER TYPE:	Commercial company	CONTACT:	Ann Preston-Jones 07917 642388
SITE NAME:	Enclosures east of Gurlyn, St. Erth		
DESIGNATION:	Scheduled Monument, WHS	LIST ENTRY NUMBER:	1007282
CONDITION:	Extensive significant problems	TREND:	Declining
PRINCIPAL VULNERABILITY:	Arable ploughing	NEW ENTRY?:	No
OWNER TYPE:	Private	CONTACT:	Ann Preston-Jones 07917 642388
SITE NAME:	Redcliff Castle, later prehistoric cliff castle 550 me	tres south west of	Bedruthan, St. Eval
DESIGNATION:	Scheduled Monument	LIST ENTRY NUMBER:	1021006
CONDITION:	Generally unsatisfactory with major localised problems	TREND:	Declining
PRINCIPAL VULNERABILITY:	Coastal erosion	NEW ENTRY?:	No
OWNER TYPE:	Private	CONTACT:	Ann Preston-Jones 07917 642388
SITE NAME:	Promontory fort north of village, St. Gennys		
DESIGNATION:	Scheduled Monument	LIST ENTRY NUMBER:	1003097
CONDITION:	Generally unsatisfactory with major localised problems	TREND:	Declining
PRINCIPAL VULNERABILITY:	Scrub/tree growth	NEW ENTRY?:	No
OWNER TYPE:	Charity (heritage)	CONTACT:	Ann Preston-Jones 07917 642388
SITE NAME:	Gunpowder storage complex at Kennall Vale, St. C	Gluvias	
DESIGNATION:	Scheduled Monument, 3 LBs, WHS	LIST ENTRY NUMBER:	1020441
CONDITION:	Generally unsatisfactory with major localised problems	TREND:	Declining
PRINCIPAL VULNERABILITY:	Deterioration - in need of management	NEW ENTRY?:	No
OWNER TYPE:	Private	CONTACT:	Ann Preston-Jones 07917 642388

- Immediate risk of further rapid deterioration or loss of fabric; no
- solution agreed. Immediate risk of further rapid deterioration or loss of fabric; solution agreed but not yet
- implemented.

 C Slow decay; no solution agreed.
- D Slow decay; solution agreed but not yet implemented.

 E Under repair or in fair to good repair, but no user identified; or under threat of vacancy with no obvious new user (applicable only to buildings capable of beneficial use) use).

Repair scheme in progress and (where applicable) end use or user identified; or functionally redundant buildings with new use agreed but not yet implemented.

NOTE Last year's priority category is shown in brackets (otherwise, New Entry is noted).

ABBREVIATIONS

TIERT / GE / CT MISIC 2010 / 50	STITUTES TO CONTACT (CT)		
SITE NAME:	Later prehistoric cliff castle, two prehistoric round Dodman Point, St. Goran	d barrows, medieva	I field system, and associated remains o
DESIGNATION:	Scheduled Monument, LB grade II	LIST ENTRY NUMBER:	1020865
CONDITION:	Generally satisfactory but with significant localised problems	TREND:	Improving
PRINCIPAL VULNERABILITY:	Scrub/tree growth	NEW ENTRY?:	No
OWNER TYPE:	Private, multiple owners	CONTACT:	Ann Preston-Jones 07917 642388
SITE NAME:	Camp 500 yards (460 metres) west of Trenance, S	St. Issey	
DESIGNATION:	Scheduled Monument	LIST ENTRY NUMBER:	1004235
CONDITION:	Generally satisfactory but with significant localised problems	TREND:	Declining
PRINCIPAL VULNERABILITY:	Permitted development	NEW ENTRY?:	No
OWNER TYPE:	Private, multiple owners	CONTACT:	Ann Preston-Jones 07917 642388
SITE NAME:	Cadson Bury hillfort, St. Ive		
DESIGNATION:	Scheduled Monument	LIST ENTRY NUMBER:	1004494
CONDITION:	Extensive significant problems	TREND:	Declining
PRINCIPAL VULNERABILITY:	Scrub/tree growth	NEW ENTRY?:	No
OWNER TYPE:	Charity (heritage)	CONTACT:	John Ette 0117 975 0687
SITE NAME:	Hut circles, Higher Bussow, St. Ives		
DESIGNATION:	Scheduled Monument	LIST ENTRY NUMBER:	1006689
CONDITION:	Generally unsatisfactory with major localised problems	TREND:	Declining
PRINCIPAL VULNERABILITY:	Scrub/tree growth	NEW ENTRY?:	No
OWNER TYPE:	Private	CONTACT:	Ann Preston-Jones 07917 642388
SITE NAME:	Whitesand Bay (or Tregonhawke) battery, St. John	ı	
DESIGNATION:	Scheduled Monument	LIST ENTRY NUMBER:	1004664
CONDITION:	Generally unsatisfactory with major localised problems	TREND:	Declining
PRINCIPAL VULNERABILITY:	Permitted development	NEW ENTRY?:	No
OWNER TYPE:	Commercial company	CONTACT:	John Ette 0117 975 0687
SITE NAME:	Chambered barrow 100 yards (90 metres) east of	Kerrow Farm, St. J	ust
DESIGNATION:	Scheduled Monument	LIST ENTRY NUMBER:	1004637
CONDITION:	Generally unsatisfactory with major localised problems	TREND:	Declining
PRINCIPAL VULNERABILITY:	Scrub/tree growth	NEW ENTRY?:	No
OWNER TYPE:	Private	CONTACT:	Ann Preston-Jones 07917 642388
SITE NAME:	Geevor Mine, St. Just		
DESIGNATION:	Scheduled Monument, WHS	LIST ENTRY NUMBER:	1021361
CONDITION:	Generally unsatisfactory with major localised problems	TREND:	Stable
PRINCIPAL VULNERABILITY:	Collapse	NEW ENTRY?:	No
OWNER TYPE:	Local authority	CONTACT:	Nick Russell 0117 975 0671

- Immediate risk of further rapid deterioration or loss of fabric; no
- B Immediate risk of further rapid deterioration or loss of fabric; solution agreed but not yet implemented.

 C Slow decay; no solution agreed.

- D Slow decay; solution agreed but F not yet implemented.

 E Under repair or in fair to good repair, but no user identified; or under threat of vacancy with no obvious new user (applicable only to buildings capable of beneficial use) use).

Repair scheme in progress and (where applicable) end use or user identified; or functionally redundant buildings with new use agreed but not yet implemented.

NOTE Last year's priority category is shown in brackets (otherwise, New Entry is noted).

ABBREVIATIONS

	JTH WEST / CORNWALL (UA)		
SITE NAME:	Standing stone 200 yards (180 metres) west of C		1002117
DESIGNATION:	Scheduled Monument	LIST ENTRY NUMBER:	1003116
CONDITION:	Unknown	TREND:	Unknown
PRINCIPAL VULNERABILITY:	Arable ploughing	NEW ENTRY?:	No
OWNER TYPE:	Private	CONTACT:	Ann Preston-Jones 07917 642388
SITE NAME:	Two barrows on Woon Gumpus Common 700 y	vards (640 metres) N	INW of Boslow Farm, St. Just
DESIGNATION:	Scheduled Monument	LIST ENTRY NUMBER:	1004287
CONDITION:	Generally unsatisfactory with major localised problems	TREND:	Stable
PRINCIPAL VULNERABILITY:	Scrub/tree growth	NEW ENTRY?:	No
OWNER TYPE:	Private	CONTACT:	Ann Preston-Jones 07917 642388
SITE NAME:	Chapel enclosure 150 yards (140 metres) south of	of Trelease Farm, St.	Keverne
DESIGNATION:	Scheduled Monument	LIST ENTRY NUMBER:	1004334
CONDITION:	Extensive significant problems	TREND:	Declining
PRINCIPAL VULNERABILITY:	Other	NEW ENTRY?:	No
OWNER TYPE:	Private	CONTACT:	Ann Preston-Jones 07917 642388
SITE NAME:	Settlement sites 500 yards (460 metres) SSE of T	rebarveth, St. Keveri	ne
DESIGNATION:	Scheduled Monument	LIST ENTRY NUMBER:	1004319
CONDITION:	Generally unsatisfactory with major localised problems	TREND:	Declining
PRINCIPAL VULNERABILITY:	Scrub/tree growth	NEW ENTRY?:	Yes
OWNER TYPE:	Private, multiple owners	CONTACT:	Ann Preston-Jones 07917 642388
SITE NAME:	St Levan Chapel site, St. Levan		
DESIGNATION:	Scheduled Monument	LIST ENTRY NUMBER:	1007285
CONDITION:	Generally unsatisfactory with major localised problems	TREND:	Declining
PRINCIPAL VULNERABILITY:	Coastal erosion	NEW ENTRY?:	No
OWNER TYPE:	Private	CONTACT:	Ann Preston-Jones 07917 642388
SITE NAME:	Treryn Dinas fort, St. Levan		
DESIGNATION:	Scheduled Monument	LIST ENTRY NUMBER:	1006733
CONDITION:	Generally unsatisfactory with major localised problems	TREND:	Improving
PRINCIPAL VULNERABILITY:	Scrub/tree growth	NEW ENTRY?:	No
OWNER TYPE:	Charity (heritage)	CONTACT:	Ann Preston-Jones 07917 642388
SITE NAME:	Westcott Cross, 480 metres south east of West	cott Lodge, St. Mellic	on / St. Dominick
DESIGNATION:	Scheduled Monument	LIST ENTRY NUMBER:	1018019
CONDITION:	Generally satisfactory but with significant localised problems	TREND:	Declining
PRINCIPAL VULNERABILITY:	Other	NEW ENTRY?:	No
OWNER TYPE:	Local authority	CONTACT:	John Ette 0117 975 0687

- Immediate risk of further rapid deterioration or loss of fabric; no
- B Immediate risk of further rapid deterioration or loss of fabric; solution agreed but not yet implemented.

 C Slow decay; no solution agreed.

- D Slow decay; solution agreed but not yet implemented.

 E Under repair or in fair to good repair, but no user identified; or under threat of vacancy with no obvious new user (applicable only to buildings capable of beneficial use) use).

Repair scheme in progress and (where applicable) end use or user identified; or functionally redundant buildings with new use agreed but not yet implemented.

NOTE Last year's priority category is shown in brackets (otherwise, New Entry is noted).

ABBREVIATIONS

SITE NAME:	Cliff castle at Winecove Point, St. Merryn		
DESIGNATION:	Scheduled Monument	LIST ENTRY NUMBER:	1004234
CONDITION:	Generally satisfactory but with significant localised problems	TREND:	Declining
PRINCIPAL VULNERABILITY:	Coastal erosion	NEW ENTRY?:	No
OWNER TYPE:	Private, multiple owners	CONTACT:	Ann Preston-Jones 07917 642388
SITE NAME:	St Constantine's chapel and holy well, St. Merryn		
DESIGNATION:	Scheduled Monument, LB grade II	LIST ENTRY NUMBER:	1018569
CONDITION:	Generally unsatisfactory with major localised problems	TREND:	Declining
PRINCIPAL VULNERABILITY:	Plant growth	NEW ENTRY?:	No
OWNER TYPE:	Commercial company	CONTACT:	Ann Preston-Jones 07917 642388
SITE NAME:	Hobbs Hill tin mine, openwork and lodeback tinwo Chyseger Farm, St. Neot	ork 530 metres eas	t and 160 metres north east of
DESIGNATION:	Scheduled Monument	LIST ENTRY NUMBER:	1021410
CONDITION:	Extensive significant problems	TREND:	Unknown
PRINCIPAL VULNERABILITY:	Scrub/tree growth	NEW ENTRY?:	No
OWNER TYPE:	Private	CONTACT:	John Ette 0117 975 0687
SITE NAME:	Hut circle village 330 yards (300 metres) west of V	Vest Northwood F	arm, St. Neot
designation:	Scheduled Monument	LIST ENTRY NUMBER:	1004662
CONDITION:	Generally unsatisfactory with major localised problems	TREND:	Declining
PRINCIPAL VULNERABILITY:	Scrub/tree growth	NEW ENTRY?:	No
OWNER TYPE:	Mixed, multiple owners	CONTACT:	John Ette 0117 975 0687
SITE NAME:	Medieval homestead and fields on Redhill Downs, S	St. Neot	
DESIGNATION:	Scheduled Monument	LIST ENTRY NUMBER:	1003074
CONDITION:	Generally unsatisfactory with major localised problems	TREND:	Declining
PRINCIPAL VULNERABILITY:	Plant growth	NEW ENTRY?:	No
OWNER TYPE:	Commercial company	CONTACT:	John Ette 0117 975 0687
SITE NAME:	Prehistoric field systems, enclosure, hut circles and field system on Higher Langdon Farm, St. Neot	rounds, with adjac	ent medieval settlement, longhouse an
DESIGNATION:	Scheduled Monument	LIST ENTRY NUMBER:	1007475
CONDITION:	Generally satisfactory but with significant localised problems	TREND:	Improving
PRINCIPAL VULNERABILITY:	Scrub/tree growth	NEW ENTRY?:	No
OWNER TYPE:	Private, multiple owners	CONTACT:	John Ette 0117 975 0687
SITE NAME:	Prehistoric settlements and field system with adjace streamworks on the Brown Gelly Downs, St. Neot		ment, field systems, boundaries and tin
DESIGNATION:	Scheduled Monument	LIST ENTRY NUMBER:	1007770
CONDITION:	Generally unsatisfactory with major localised problems	TREND:	Declining
PRINCIPAL VULNERABILITY:	Scrub/tree growth	NEW ENTRY?:	No

- B Immediate risk of further rapid deterioration or loss of fabric; solution agreed but not yet implemented.

 C Slow decay; no solution agreed.

- Immediate risk of further rapid deterioration or loss of fabric; no solution agreed.
 Immediate risk of further rapid deterioration or loss of fabric; solution agreed but not yet implemented.

 Slow decay; solution agreed but F not yet implemented.

 Under repair or in fair to good repair, but no user identified; or under threat of vacancy with no obvious new user (applicable only to buildings capable of beneficial slow decay; no solution agreed but F not yet implemented. use).

Repair scheme in progress and (where applicable) end use or user identified; or functionally redundant buildings with new use agreed but not yet implemented.

NOTE Last year's priority category is shown in brackets (otherwise, New Entry is noted).

ABBREVIATIONS

SITE NAME:	Round cairn 1.062 kilometres south west of Highe	r Langdon Farm, St	. Neot
DESIGNATION:	Scheduled Monument	LIST ENTRY NUMBER:	1007476
CONDITION:	Generally satisfactory but with minor localised problems	TREND:	Unknown
PRINCIPAL VULNERABILITY:	Other	NEW ENTRY?:	No
OWNER TYPE:	Private	CONTACT:	John Ette 0117 975 0687
SITE NAME:	Round cairn 1.17 kilometres south west of Higher	Langdon Farm, St.	Neot
DESIGNATION:	Scheduled Monument	LIST ENTRY NUMBER:	1007477
CONDITION:	Generally satisfactory but with minor localised problems	TREND:	Unknown
PRINCIPAL VULNERABILITY:	Other	NEW ENTRY?:	No
OWNER TYPE:	Private	CONTACT:	John Ette 0117 975 0687
SITE NAME:	Tregargus stone grinding mill No. 2, St. Stephen-in	-Brannel	
DESIGNATION:	Scheduled Monument, LB grade II	LIST ENTRY NUMBER:	1003101
CONDITION:	Generally unsatisfactory with major localised problems	TREND:	Declining
PRINCIPAL VULNERABILITY:	Deterioration - in need of management	NEW ENTRY?:	No
OWNER TYPE:	Other not for profit group	CONTACT:	Ann Preston-Jones 07917 642388
SITE NAME:	Round barrow north east of Kernick, St. Stephens	By Launceston Rur	al
DESIGNATION:	Scheduled Monument	LIST ENTRY NUMBER:	1003272
CONDITION:	Generally unsatisfactory with major localised problems	TREND:	Declining
PRINCIPAL VULNERABILITY:	Scrub/tree growth	NEW ENTRY?:	No
OWNER TYPE:	Private, multiple owners	CONTACT:	Ann Preston-Jones 07917 642388
SITE NAME:	Two round barrows north east of Fairy Cross, St.	Winnow	
DESIGNATION:	Scheduled Monument	LIST ENTRY NUMBER:	1004439
CONDITION:	Generally unsatisfactory with major localised problems	TREND:	Declining
PRINCIPAL VULNERABILITY:	Arable ploughing	NEW ENTRY?:	No
OWNER TYPE:	Commercial company	CONTACT:	John Ette 0117 975 0687
SITE NAME:	Gunpowder works at Kennall Vale, Stithians / St. C	Gluvias	
DESIGNATION:	Scheduled Monument, 9 LBs, WHS	LIST ENTRY NUMBER:	1020143
CONDITION:	Generally satisfactory but with significant localised problems	TREND:	Stable
PRINCIPAL VULNERABILITY:	Scrub/tree growth	NEW ENTRY?:	No
OWNER TYPE:	Private, multiple owners	CONTACT:	Ann Preston-Jones 07917 642388
SITE NAME:	New Consols Mine: surface, buried and undergrou	nd remains, Lucket	t , Stokeclimsland
DESIGNATION:	Scheduled Monument, 5 LBs, CA, WHS	LIST ENTRY NUMBER:	1409595
CONDITION:	Generally unsatisfactory with major localised problems	TREND:	Declining
PRINCIPAL VULNERABILITY:	Collapse	NEW ENTRY?:	No
OWNER TYPE:	Crown	CONTACT:	Ann Preston-Jones 07917 642388

- implemented.

 C Slow decay; no solution agreed.
- Immediate risk of further rapid deterioration or loss of fabric; no solution agreed. Immediate risk of further rapid deterioration or loss of fabric; solution agreed but not yet implemented.

 D Slow decay; solution agreed but F not yet implemented. Under repair or in fair to good repair, but no user identified; or under threat of vacancy with no obvious new user (applicable only to buildings capable of beneficial like). use).

Repair scheme in progress and (where applicable) end use or user identified; or functionally redundant buildings with new use agreed but not yet implemented.

NOTE Last year's priority category is shown in brackets (otherwise, New Entry is noted).

The Ballast Pond, Torpoint DESIGNATION Scheduled Monument CONDITION Generally satisfactory but with significant localised problems PRINCIPLE VALUE AND	HERITAGE AT RISK 2016 / SOU	JTH WEST / CORNWALL (UA)		
CONDITION OF Generally satisfactory but with significant localised movements. Stock erosion - localised/limited NEW INTER: No OWNER TYPE: Private CONTACT: Ann Preston-Jones 07917 642381 STE NAME: The Ballast Pond, Torpoint Scheduled Monument Last INDEX NUMBER: 1007261 CONTACT: Ann Preston-Jones 07917 642381 STE NAME: DESCRIPTION OF CONTACT: John Ette 0117 975 0687 STE NAME: Private CONTACT: John Ette 0117 975 0687 STE NAME: Private CONTACT: John Ette 0117 975 0687 STE NAME: Private CONTACT: John Ette 0117 975 0687 STE NAME: Private CONTACT: John Ette 0117 975 0687 STE NAME: Private CONTACT: John Ette 0117 975 0687 STE NAME: DESCRIPTION OF CONTACT: John Ette 0117 975 0687 STE NAME: DESCRIPTION OF CONTACT: John Ette 0117 975 0687 STE NAME: DESCRIPTION OF CONTACT: John Ette 0117 975 0687 STE NAME: DESCRIPTION OF CONTACT: John Ette 0117 975 0687 STE NAME: DESCRIPTION OF CONTACT: No CON	SITE NAME:	Condolden Barrow, Tintagel		
PRINCIPLY VULNETABILITY: Stock erosion - localised / limited New BRITISH: Private The Ballast Pond, Torpoint CONTINCE: Scheduled Monument CONTINCE: CONTINCE:	DESIGNATION:	Scheduled Monument	LIST ENTRY NUMBER:	1004652
OWNER TYPE Private The Ballast Pond, Torpoint DESCRIPTION: Scheduled Monument UST DITENT NUMBER: IO07261 CONCRITON: Scheduled Monument UST DITENT NUMBER: IO07261 CONCRITON:	CONDITION:		TREND:	Declining
The Ballast Pond, Torpoint DESIGNATION Scheduled Monument DESIGNATION DESIGNATION DESIGNATION DESIGNATION Scheduled Monument DESIGNATION Scheduled Monument DESIGNATION DESIGNATION DESIGNATION DESIGNATION Scheduled Monument DESIGNATION DESIGNA	PRINCIPAL VULNERABILITY:	Stock erosion - localised/limited	NEW ENTRY?:	No
EDESCRIATION: Scheduled Monument UET DITENT NUMBER: 1007261 CONDITION: Generally statisfactory but with significant localised Tracks: Unknown Problems FRINCIPAL YULNETABILITY: Coastal erosion NEW DITENT: No CONNECT TYPE: Private Coastal erosion NEW DITENT: No CONNECT TYPE: University of the state of the st	OWNER TYPE:	Private	CONTACT:	Ann Preston-Jones 07917 642388
CONDITION Generally satisfactory but with significant localised problems PRINCIPAL VULNERABILITY: Costal erosion Private Private Wheal Marryn china clay works, Treverbyn ESSIGNATION: Scheduled Monument CONDITION: Generally unsatisfactory with major localised problems PRINCIPAL VULNERABILITY: COILIBSE OWNER TITE: Mixed, multiple owners CONTACT: Ann Preston-jones 07917 642381 STITNAME: CONDITION: Generally satisfactory but with significant localised problems PRINCIPAL VULNERABILITY: CONDITION: Generally satisfactory but with significant localised problems PRINCIPAL VULNERABILITY: CONDITION: Generally satisfactory but with significant localised problems PRINCIPAL VULNERABILITY: CONDITION: Generally satisfactory but with significant localised problems PRINCIPAL VULNERABILITY: CONDITION: Generally satisfactory but with significant localised problems PRINCIPAL VULNERABILITY: CONDITION: Generally satisfactory but with significant localised problems PRINCIPAL VULNERABILITY: CONDITION: Generally satisfactory but with significant localised problems PRINCIPAL VULNERABILITY: CONTACT: Ann Preston-jones 07917 642381 STENAME: Warbstow Bury camp, Warbstow DESIGNATION: CONTACT: CONTACT: Ann Preston-jones 07917 642381 TREND: Improving PRINCIPAL VULNERABILITY: CONTACT: Ann Preston-jones 07917 642381 TREND: Improving PRINCIPAL VULNERABILITY: CONTACT: Ann Preston-jones 07917 642381 TREND: Improving PRINCIPAL VULNERABILITY: No OWNER TYPE: No OWNER TYPE: No OWNER TYPE: Private Private Trend Common barrows, Zennor DESIGNATION: Scheduled Monument USI ENTRY NUMBER: IDON: JOHN ENTRY: No OWNER TYPE: Private Trend Common barrows, Zennor DESIGNATION: Scheduled Monument USI ENTRY NUMBER: JOHN ENTRY: No OWNER TYPE: Private Trend Common barrows, Zennor DESIGNATION: DESIGNATION: Scheduled Monument USI ENTRY NUMBER: JOHN ENTRY: No OWNER TYPE: JOHN ENTRY: No OWNER	SITE NAME:	The Ballast Pond, Torpoint		
PRINCIPAL VULNERABILITY: Coastal erosion NEW ENTRY: No CONTACT: John Ette 0117 975 0687 DYNABEL TYPE: Wheal Martyn china clay works, Treverbyn DESIGNATION: Scheduled Monument UST ENTRY NUMBER: 1003265 CONDITION: Generally unsatisfactory with major localised problems PRINCIPAL VULNERABILITY: Collapse CONNER TYPE: Ann Preston-Jones 07917 642381 SITE NAME: Carne Beacon round barrow 320 metres north of Carne Farm, Veryan DESIGNATION: Scheduled Monument UST ENTRY NUMBER: 1019745 CONNERT TYPE: Charity (heritage) TREND: Improving PRINCIPAL VULNERABILITY: Ann Preston-Jones 07917 642381 SITE NAME: Contact: Ann Preston-Jones 07917 642381 SITE NAME: Contact: Ann Preston-Jones 07917 642381 SITE NAME: Warbstow Bury camp, Warbstow DESIGNATION: Scheduled Monument UST ENTRY NUMBER: 1006710 CONDITION: Generally satisfactory but with significant localised problems PRINCIPAL VULNERABILITY: Ann Preston-Jones 07917 642381 SITE NAME: Warbstow Bury camp, Warbstow DESIGNATION: Scheduled Monument UST ENTRY NUMBER: 1006710 CONDITION: Generally satisfactory but with significant localised problems PRINCIPAL VULNERABILITY: Colla authority Contact: Ann Preston-Jones 07917 642381 SITE NAME: Ancient village south of Carburrow Tor, Warleggan DESIGNATION: Scheduled Monument UST ENTRY NUMBER: 1003073 SITE NAME: Ancient village south of Carburrow Tor, Warleggan DESIGNATION: Scheduled Monument UST ENTRY NUMBER: 1003073 SITE NAME: Ancient village south of Carburrow Tor, Warleggan DESIGNATION: Scheduled Monument UST ENTRY NUMBER: 1003073 STE NAME: Ancient village south of Carburrow Tor, Warleggan DESIGNATION: Scheduled Monument UST ENTRY NUMBER: 1003073 STE NAME: Type: Stable PRINCIPAL VULNERABILITY: Pint growth NEW ENTRY: No DANNER TYPE: Done Common barrows, Zennor DESIGNATION: Scheduled Monument DESIGNATION: Scheduled Mon	DESIGNATION:	Scheduled Monument	LIST ENTRY NUMBER:	1007261
DWINER TYPE Wheal Marryn china clay works, Treverbyn Scheduled Monument Scheduled M	CONDITION:		TREND:	Unknown
THE NAME Wheal Martyn china clay works, Treverbyn DESIGNATIONE Scheduled Monument DESIGNATIONE Scheduled Monument CONDITIONE Generally unsatisfactory with major localised problems PRINCIPAL WUNERABILITY: Collapse NEWENTRY: Collapse NEWENTRY: Mixed, multiple owners CONTACT: Ann Preston-Jones 07917 642381 STENAME Carne Beacon round barrow 320 metres north of Carne Farm, Veryan- DESIGNATIONE Scheduled Monument Scheduled Monument CONDITION: Generally satisfactory but with significant localised problems PRINCIPAL WUNERABILITY: Animal burrowing - extensive New ENTRY: No OWNER TYPE Warbstow Bury camp, Warbstow Scheduled Monument LET ENTRY NUMBER: 1006710 LET ENTRY NUMBER: 1006710 LET ENTRY NUMBER: 1006710 LET ENTRY NUMBER: 1006710 LET ENTRY NUMBER: No OWNER TYPE Ann Preston-Jones 07917 642381 TREND: Improving Improving PRINCIPAL WUNERABILITY: Scheduled Monument LET ENTRY NUMBER: 1003073 Scheduled Monument LET ENTRY NUMBER: 1004473 Designatione Scheduled Monument LET ENTRY NUMBER: 1004473 Declining PRINCIPAL WUNERABILITY: Plant growth NEW ENTRY: No	PRINCIPAL VULNERABILITY:	Coastal erosion	NEW ENTRY?:	No
DESIGNATION: Scheduled Monument LIST ENTRY NUMBER: 1003265 CONDITION: Generally unsatisfactory with major localised problems PRINCIPAL VULNERABILITY: Collapse NEW ENTRY): No OWNER TYPE: Mixed, multiple owners CONTACT: Ann Preston-Jones 07917 642381 STIT NAME: Carne Beacon round barrow 320 metres north of Carne Farm, Veryan DESIGNATION: Scheduled Monument LIST ENTRY NUMBER: 1019745 CONDITION: Generally satisfactory but with significant localised problems PRINCIPAL VULNERABILITY: Animal burrowing - extensive NEW ENTRY): No OWNER TYPE: Charity (heritage) CONTACT: Ann Preston-Jones 07917 642381 STIT NAME: Warbstow Bury camp, Warbstow DESIGNATION: Scheduled Monument LIST ENTRY NUMBER: 1006710 CONDITION: Generally satisfactory but with significant localised problems PRINCIPAL VULNERABILITY: Scrub/tree growth NEW ENTRY): No OWNER TYPE: Local authority CONTACT: Ann Preston-Jones 07917 642381 STIE NAME: Ancient village south of Carburrow Tor, Warleggan DESIGNATION: Scheduled Monument LIST ENTRY NUMBER: 1003073 STIE NAME: Ancient village south of Carburrow Tor, Warleggan DESIGNATION: Scheduled Monument LIST ENTRY NUMBER: 1003073 STIE NAME: Ancient village south of Carburrow Tor, Warleggan DESIGNATION: Scheduled Monument LIST ENTRY NUMBER: 1003073 STIE NAME: Ancient village south of Carburrow Tor, Warleggan DESIGNATION: Scheduled Monument LIST ENTRY NUMBER: 1003073 STIE NAME: Private Common barrows, Zennor DESIGNATION: Scheduled Monument LIST ENTRY NUMBER: 1004473 TREND: Declining PRINCIPAL VULNERABILITY: Plant growth New ENTRY): No DESIGNATION: Scheduled Monument LIST ENTRY NUMBER: 1004473 TREND: Declining PRINCIPAL VULNERABILITY: Plant growth New ENTRY): No DESIGNATION: Scheduled Monument LIST ENTRY NUMBER: 1004473 DESIGNATION: Scheduled Monument LIST ENT	OWNER TYPE:	Private	CONTACT:	John Ette 0117 975 0687
Generally unsatisfactory with major localised problems RENCIPAL VULNERABUTY: Collapse Mixed, multiple owners Contact: Ann Preston-Jones 07917 642381 STENAME: Carne Beacon round barrow 320 metres north of Carne Farm, Veryan DESIGNATION: Scheduled Monument Generally satisfactory but with significant localised problems RENNOPHER TYPE: No OWNER TYPE: Annial burrowing - extensive OWNER TYPE: Charity (heritage) SCHEDULE Marbase Butty: Annial burrowing - extensive OWNER TYPE: Charity (heritage) SCHEDULE Marbase Butty: Annial burrowing - extensive OWNER TYPE: Charity (heritage) SCHEDULE Marbase Butty: No OWNER TYPE: No OWNER TYPE: No OWNER TYPE: No OWNER TYPE: No CONTACT: Ann Preston-Jones 07917 642381 STENAME Warbstow Bury camp, Warbstow DESIGNATION: Scheduled Monument UST ENTRY NUMBER: 1006710 Improving PRENCIPAL VULNERABUTY: No OWNER TYPE: No Scheduled Monument UST ENTRY NUMBER: 1003073 STENAME: Ancient village south of Carburrow Tor, Warleggan DESIGNATION: Scheduled Monument UST ENTRY NUMBER: 1003073 TREND: Stable PRINCIPAL VULNERABUTY: Plant growth New ENTRY: No OWNER TYPE: Private Treen Common barrows, Zennor DESIGNATION: Scheduled Monument UST ENTRY NUMBER: 1004473 TREND: Declining PRINCIPAL VULNERABUTY: Plant growth New ENTRY: No OWNER TYPE: Private Treen Common barrows, Zennor DESIGNATION: Scheduled Monument UST ENTRY NUMBER: 1004473 TREND: Declining PRINCIPAL VULNERABUTY: Plant growth New ENTRY: No OWNER TYPE: No	SITE NAME:	Wheal Martyn china clay works, Treverbyn		
PRINCIPAL VULNERABILITY: Collapse NEW ENTRY: No OWNER TYPE Mixed, multiple owners CONTACT: Ann Preston-Jones 07917 642381 SITE NAME: Carne Beacon round barrow 320 metres north of Carne Farm, Veryan DESIGNATION: Scheduled Monument LIST ENTRY NUMBER: 1019745 CONDITION: Generally satisfactory but with significant localised problems PRINCIPAL VULNERABILITY: Animal burrowing - extensive NEW ENTRY: No OWNER TYPE: Charity (heritage) CONTACT: Ann Preston-Jones 07917 642381 SITE NAME: Warbstow Bury camp, Warbstow DESIGNATION: Scheduled Monument LIST ENTRY NUMBER: 1006710 CONDITION: Generally satisfactory but with significant localised problems PRINCIPAL VULNERABILITY: Scrub/tree growth NEW ENTRY: No OWNER TYPE: Local authority CONTACT: Ann Preston-Jones 07917 642381 SITE NAME: Ancient village south of Carburrow Tor, Warleggan DESIGNATION: Scheduled Monument LIST ENTRY NUMBER: 1003073 STENAME: Ancient village south of Carburrow Tor, Warleggan DESIGNATION: Scheduled Monument LIST ENTRY NUMBER: 1003073 CONDITION: Generally satisfactory but with significant localised problems PRINCIPAL VULNERABILITY: No OWNER TYPE: No OWNER TYPE: No OWNER TYPE: No DESIGNATION: Scheduled Monument LIST ENTRY NUMBER: 1003073 STENAME: Ancient village south of Carburrow Tor, Warleggan DESIGNATION: Scheduled Monument LIST ENTRY NUMBER: 1003073 STENAME: Treen Common barrows, Zennor DESIGNATION: Scheduled Monument LIST ENTRY NUMBER: 1004473 TREND: Declining PRINCIPAL VULNERABILITY: Declining PRINCIPAL VULNERABILITY: Plant growth New ENTRY: No DESIGNATION: Scheduled Monument LIST ENTRY NUMBER: 1004473 TREND: Declining PRINCIPAL VULNERABILITY: Plant growth New ENTRY: No	DESIGNATION:	Scheduled Monument	LIST ENTRY NUMBER:	1003265
OWNER TYPE Mixed, multiple owners Carne Beacon round barrow 320 metres north of Carne Farm, Veryan DESIGNATION: Scheduled Monument Condition: Co	CONDITION:		TREND:	Declining
DESIGNATION: Scheduled Monument UST ENTRY NUMBER: 1019745 CONDITION: Scheduled Monument UST ENTRY NUMBER: 1019745 CONDITION: Generally satisfactory but with significant localised problems PRINCIPAL VULNERABILITY: Animal burrowing - extensive NEW ENTRY: No OWNER TYPE: Charity (heritage) CONTACT: Ann Preston-Jones 07917 642381 SITE NAME: Warbstow Bury camp, Warbstow DESIGNATION: Scheduled Monument UST ENTRY NUMBER: 1006710 CONDITION: Generally satisfactory but with significant localised problems PRINCIPAL VULNERABILITY: Scrub/tree growth NEW ENTRY: No OWNER TYPE: Local authority CONTACT: Ann Preston-Jones 07917 642381 SITE NAME: Ancient village south of Carburrow Tor, Warleggan DESIGNATION: Scheduled Monument UST ENTRY NUMBER: 1003073 SITE NAME: Ancient village south of Carburrow Tor, Warleggan DESIGNATION: Scheduled Monument UST ENTRY NUMBER: 1003073 CONDITION: Generally satisfactory but with significant localised problems PRINCIPAL VULNERABILITY: No OWNER TYPE: Private COMPACT: John Ette 0117 975 0687 SITE NAME: Treen Common barrows, Zennor DESIGNATION: Scheduled Monument UST ENTRY NUMBER: 1004473 SITE NAME: Treen Common barrows, Zennor DESIGNATION: Scheduled Monument UST ENTRY NUMBER: 1004473 SITE NAME: Treen Common barrows, Zennor DESIGNATION: Scheduled Monument UST ENTRY NUMBER: 1004473 SITE NAME: Treen Common barrows, Zennor DESIGNATION: Scheduled Monument UST ENTRY NUMBER: 1004473 CONDITION: Generally satisfactory but with significant localised problems PRINCIPAL VULNERABILITY: Plant growth NEW ENTRY: No	PRINCIPAL VULNERABILITY:	Collapse	NEW ENTRY?:	No
DESIGNATION: Scheduled Monument LIST ENTRY NUMBER: 1019745 CONDITION: Generally satisfactory but with significant localised problems PRINCIPAL VULNERABILITY: Animal burrowing - extensive NEW ENTRY!: No OWNER TYPE: Charity (heritage) CONTACT: Ann Preston-Jones 07917 642381 SITE NAME: Warbstow Bury camp, Warbstow DESIGNATION: Scheduled Monument LIST ENTRY NUMBER: 1006710 CONDITION: Generally satisfactory but with significant localised problems PRINCIPAL VULNERABILITY: Scrub/tree growth NEW ENTRY!: No OWNER TYPE: Local authority CONTACT: Ann Preston-Jones 07917 642381 SITE NAME: Ancient village south of Carburrow Tor, Warleggan DESIGNATION: Scheduled Monument LIST ENTRY NUMBER: 1003073 CONDITION: Generally satisfactory but with significant localised problems PRINCIPAL VULNERABILITY: No OWNER TYPE: No DESIGNATION: Scheduled Monument LIST ENTRY NUMBER: 1004473 SITE NAME: Treen Common barrows, Zennor DESIGNATION: Scheduled Monument LIST ENTRY NUMBER: 1004473 CONDITION: PRINCIPAL VULNERABILITY: Plant growth With significant localised TREND: Declining PRINCIPAL VULNERABILITY: Plant growth NIST Significant localised TREND: Declining	OWNER TYPE:	Mixed, multiple owners	CONTACT:	Ann Preston-Jones 07917 642388
Generally satisfactory but with significant localised problems REINCIPAL VULNERABILITY: Animal burrowing - extensive New Entry: No OWNER TYPE: Charity (heritage) CONTACT: Ann Preston-Jones 07917 642388 SITE NAME: Warbstow Bury camp, Warbstow DESIGNATION: Scheduled Monument LIST ENTRY NUMBER: 1006710 CONDITION: Generally satisfactory but with significant localised problems PRINCIPAL VULNERABILITY: Scrub/tree growth NEW ENTRY: No OWNER TYPE: Local authority CONTACT: Ann Preston-Jones 07917 642388 SITE NAME: Ancient village south of Carburrow Tor, Warleggan DESIGNATION: Scheduled Monument LIST ENTRY NUMBER: 1003073 CONDITION: Generally satisfactory but with significant localised problems PRINCIPAL VULNERABILITY: Plant growth NEW ENTRY: No OWNER TYPE: Private CONTACT: John Ette 0117 975 0687 SITE NAME: Treen Common barrows, Zennor DESIGNATION: Scheduled Monument LIST ENTRY NUMBER: 1004473 SITE NAME: Treen Common barrows, Zennor DESIGNATION: Scheduled Monument LIST ENTRY NUMBER: 1004473 CONDITION: Generally satisfactory but with significant localised problems FINALE: Treen Common barrows, Zennor DESIGNATION: Scheduled Monument LIST ENTRY NUMBER: 1004473 CONDITION: Generally satisfactory but with significant localised problems PRINCIPAL VULNERABILITY: Plant growth with significant localised TREND: Declining PRINCIPAL VULNERABILITY: Plant growth with significant localised PREND: No	SITE NAME:	Carne Beacon round barrow 320 metres north of	Carne Farm, Verya	n
PRINCIPAL VULNERABILITY: Animal burrowing - extensive OWNER TYPE: Charity (heritage) Charity (heritage) Charity (heritage) CONTACT: Ann Preston-Jones 07917 642388 SITE NAME: Warbstow Bury camp, Warbstow DESIGNATION: Scheduled Monument CONDITION: Generally satisfactory but with significant localised problems PRINCIPAL VULNERABILITY: Scrub/tree growth NEW ENTRY?: No OWNER TYPE: Local authority CONTACT: Ann Preston-Jones 07917 642388 SITE NAME: Ancient willage south of Carburrow Tor, Warleggan DESIGNATION: Scheduled Monument UST ENTRY NUMBER: 1003073 CONDITION: Generally satisfactory but with significant localised problems PRINCIPAL VULNERABILITY: No OWNER TYPE: Plant growth NEW ENTRY: No OWNER TYPE: Private CONTACT: John Ette 0117 975 0687 SITE NAME: Treen Common barrows, Zennor DESIGNATION: Scheduled Monument UST ENTRY NUMBER: 1004473 TREND: Declining PRINCIPAL VULNERABILITY: Plant growth with significant localised problems FIRED: Declining PRINCIPAL VULNERABILITY: Plant growth NEW ENTRY: No Declining PRINCIPAL VULNERABILITY: Plant growth NEW ENTRY: No Declining	DESIGNATION:	Scheduled Monument	LIST ENTRY NUMBER:	1019745
OWNER TYPE: Charity (heritage) CONTACT: Ann Preston-Jones 07917 642388 SITE NAME: Warbstow Bury camp, Warbstow DESIGNATION: Scheduled Monument UST ENTRY NUMBER: 1006710 CONDITION: Generally satisfactory but with significant localised problems PRINCIPAL VULNERABILITY: Scrub/tree growth OWNER TYPE: Local authority SITE NAME: Ancient village south of Carburrow Tor, Warleggan DESIGNATION: Scheduled Monument CONDITION: Generally satisfactory but with significant localised problems PRINCIPAL VULNERABILITY: Plant growth OWNER TYPE: No OWNER TYPE: No OWNER TYPE: No OWNER TYPE: Private Treen Common barrows, Zennor DESIGNATION: Scheduled Monument UST ENTRY NUMBER: 1003073 STE NAME: NEW ENTRY: No OWNER TYPE: No OWNER TYPE: Private Treen Common barrows, Zennor DESIGNATION: Scheduled Monument UST ENTRY NUMBER: 1004473 SITE NAME: Treen Common barrows, Zennor DESIGNATION: Scheduled Monument UST ENTRY NUMBER: 1004473 TREND: Declining PRINCIPAL VULNERABILITY: Plant growth with significant localised problems PRINCIPAL VULNERABILITY: Plant growth NEW ENTRY: No	CONDITION:		TREND:	Improving
SITE NAME: Warbstow Bury camp, Warbstow DESIGNATION: Scheduled Monument LIST ENTRY NUMBER: 1006710 CONDITION: Generally satisfactory but with significant localised problems PRINCIPAL VULNERABILITY: Scrub/tree growth NEW ENTRY?: No OWNER TYPE: Local authority CONTACT: Ann Preston-Jones 07917 642388 SITE NAME: Ancient village south of Carburrow Tor, Warleggan DESIGNATION: Scheduled Monument LIST ENTRY NUMBER: 1003073 CONDITION: Generally satisfactory but with significant localised problems PRINCIPAL VULNERABILITY: No OWNER TYPE: Private CONTACT: John Ette 0117 975 0687 SITE NAME: Treen Common barrows, Zennor DESIGNATION: Scheduled Monument LIST ENTRY NUMBER: 1004473 CONDITION: Generally satisfactory but with significant localised problems PRINCIPAL VULNERABILITY: Designation: Scheduled Monument LIST ENTRY NUMBER: 1004473 CONDITION: Generally satisfactory but with significant localised problems PRINCIPAL VULNERABILITY: Declining PRINCIPAL VULNERABILITY: Plant growth NEW ENTRY: No	PRINCIPAL VULNERABILITY:	Animal burrowing - extensive	NEW ENTRY?:	No
DESIGNATION: Scheduled Monument LIST ENTRY NUMBER: 1006710 CONDITION: Generally satisfactory but with significant localised problems PRINCIPAL VULNERABILITY: Scrub/tree growth OWNER TYPE: Local authority Scrub/tree growth Ancient village south of Carburrow Tor, Warleggan DESIGNATION: Scheduled Monument CONDITION: Generally satisfactory but with significant localised problems PRINCIPAL VULNERABILITY: Plant growth NEW ENTRY: No OWNER TYPE: No OWNER TYPE: Private Treen Common barrows, Zennor DESIGNATION: Scheduled Monument LIST ENTRY NUMBER: 1003073 TREND: Stable PRINCIPAL VULNERABILITY: No OWNER TYPE: Private Treen Common barrows, Zennor DESIGNATION: Scheduled Monument LIST ENTRY NUMBER: 1004473 CONDITION: Generally satisfactory but with significant localised problems TREND: Declining PRINCIPAL VULNERABILITY: Plant growth New ENTRY: No Declining	OWNER TYPE:	Charity (heritage)	CONTACT:	Ann Preston-Jones 07917 642388
CONDITION: Generally satisfactory but with significant localised problems PRINCIPAL YULNERABILITY: Scrub/tree growth Ancient village south of Carburrow Tor, Warleggan DESIGNATION: Scheduled Monument CONTACT: Ann Preston-Jones 07917 642386 Stable PRINCIPAL YULNERABILITY: Plant growth DESIGNATION: CONTACT: Ann Preston-Jones 07917 642386 PRINCIPAL YULNERABILITY: Plant growth DESIGNATION: UST ENTRY NUMBER: 1003073 STEENAME: Treen Common barrows, Zennor DESIGNATION: Scheduled Monument UST ENTRY: No OWNER TYPE: Indeed World World With Significant localised Contact: John Ette 0117 975 0687 STEENAME: Treen Common barrows, Zennor DESIGNATION: Scheduled Monument UST ENTRY NUMBER: 1004473 CONDITION: Generally satisfactory but with significant localised problems PRINCIPAL YULNERABILITY: Plant growth New ENTRY: No	SITE NAME:	Warbstow Bury camp, Warbstow		
PRINCIPAL VULNERABILITY: Scrub/tree growth NEW ENTRY?: No OWNER TYPE: Local authority CONTACT: Ann Preston-Jones 07917 642388 SITE NAME: Ancient village south of Carburrow Tor, Warleggan DESIGNATION: Scheduled Monument LIST ENTRY NUMBER: 1003073 CONDITION: Generally satisfactory but with significant localised problems PRINCIPAL VULNERABILITY: Plant growth NEW ENTRY: No OWNER TYPE: Treen Common barrows, Zennor DESIGNATION: Scheduled Monument LIST ENTRY NUMBER: 1004473 CONDITION: Generally satisfactory but with significant localised TREND: Declining PRINCIPAL VULNERABILITY: Plant growth NEW ENTRY: No	DESIGNATION:	Scheduled Monument	LIST ENTRY NUMBER:	1006710
OWNER TYPE: Local authority CONTACT: Ann Preston-Jones 07917 642388 SITE NAME: Ancient village south of Carburrow Tor, Warleggan DESIGNATION: Scheduled Monument LIST ENTRY NUMBER: 1003073 CONDITION: Generally satisfactory but with significant localised problems PRINCIPAL VULNERABILITY: Plant growth NEW ENTRY?: No OWNER TYPE: Private Common barrows, Zennor DESIGNATION: Scheduled Monument LIST ENTRY NUMBER: 1004473 CONDITION: Generally satisfactory but with significant localised problems PRINCIPAL VULNERABILITY: Declining PRINCIPAL VULNERABILITY: Plant growth NEW ENTRY?: No	CONDITION:		TREND:	Improving
SITE NAME: Ancient village south of Carburrow Tor, Warleggan DESIGNATION: Scheduled Monument LIST ENTRY NUMBER: 1003073 CONDITION: Generally satisfactory but with significant localised problems PRINCIPAL VULNERABILITY: Plant growth New ENTRY?: No OWNER TYPE: Treen Common barrows, Zennor DESIGNATION: Scheduled Monument LIST ENTRY NUMBER: 1004473 CONDITION: Generally satisfactory but with significant localised problems PRINCIPAL VULNERABILITY: Plant growth New ENTRY: No	PRINCIPAL VULNERABILITY:	Scrub/tree growth	NEW ENTRY?:	No
DESIGNATION: Scheduled Monument LIST ENTRY NUMBER: 1003073 CONDITION: Generally satisfactory but with significant localised problems PRINCIPAL VULNERABILITY: Plant growth OWNER TYPE: Private Treen Common barrows, Zennor DESIGNATION: Scheduled Monument DESIGNATION: Scheduled Monument CONDITION: Generally satisfactory but with significant localised problems PRINCIPAL VULNERABILITY: Plant growth New ENTRY: 1003073 TREND: Stable No No No No No No No No No N	OWNER TYPE:	Local authority	CONTACT:	Ann Preston-Jones 07917 642388
Generally satisfactory but with significant localised problems PRINCIPAL VULNERABILITY: Plant growth NEW ENTRY?: No CONTACT: John Ette 0117 975 0687 Treen Common barrows, Zennor DESIGNATION: Scheduled Monument CONDITION: Generally satisfactory but with significant localised problems PRINCIPAL VULNERABILITY: Plant growth NEW ENTRY?: No Stable Stable TREND: Stable LIST ENTRY: NO Declining PRINCIPAL VULNERABILITY: No No	SITE NAME:	Ancient village south of Carburrow Tor, Warlegga	n	
PRINCIPAL VULNERABILITY: Plant growth NEW ENTRY?: No OWNER TYPE: Private Common barrows, Zennor DESIGNATION: Scheduled Monument LIST ENTRY NUMBER: 1004473 CONDITION: Generally satisfactory but with significant localised problems PRINCIPAL VULNERABILITY: Plant growth NEW ENTRY?: No	DESIGNATION:	Scheduled Monument	LIST ENTRY NUMBER:	1003073
OWNER TYPE: Private Common barrows, Zennor DESIGNATION: Scheduled Monument LIST ENTRY NUMBER: 1004473 CONDITION: Generally satisfactory but with significant localised problems PRINCIPAL VULNERABILITY: Plant growth New ENTRY?: No	CONDITION:		TREND:	Stable
SITE NAME: Treen Common barrows, Zennor DESIGNATION: Scheduled Monument LIST ENTRY NUMBER: 1004473 CONDITION: Generally satisfactory but with significant localised problems PRINCIPAL VULNERABILITY: Plant growth New ENTRY?: No	PRINCIPAL VULNERABILITY:	Plant growth	NEW ENTRY?:	No
DESIGNATION: Scheduled Monument LIST ENTRY NUMBER: 1004473 CONDITION: Generally satisfactory but with significant localised problems PRINCIPAL VULNERABILITY: Plant growth New ENTRY: No	OWNER TYPE:	Private	CONTACT:	John Ette 0117 975 0687
CONDITION: Generally satisfactory but with significant localised problems PRINCIPAL VULNERABILITY: Plant growth Declining NEW ENTRY?: No	SITE NAME:	Treen Common barrows, Zennor		
problems PRINCIPAL VULNERABILITY: Plant growth NEW ENTRY?: No	DESIGNATION:		LIST ENTRY NUMBER:	1004473
-	CONDITION:		TREND:	Declining
OWNER TYPE: Mixed, multiple owners CONTACT: Ann Preston-Jones 07917 642388	PRINCIPAL VULNERABILITY:	Plant growth	NEW ENTRY?:	No
	OWNER TYPE:	Mixed, multiple owners	CONTACT:	Ann Preston-Jones 07917 642388

- C Slow decay; no solution agreed.
- Immediate risk of further rapid deterioration or loss of fabric; no solution agreed. Immediate risk of further rapid deterioration or loss of fabric; solution agreed but not yet implemented.

 D Slow decay; solution agreed but F not yet implemented. Under repair or in fair to good repair, but no user identified; or under threat of vacancy with no obvious new user (applicable only to buildings capable of beneficial like). use).
 - Repair scheme in progress and (where applicable) end use or user identified; or functionally redundant buildings with new use agreed but not yet implemented.

NOTE Last year's priority category is shown in brackets (otherwise, New Entry is noted).

LIST ENTRY NUMBER:

SITE NAME:	Carclew, Mylor
DESIGNATION:	Registered Park and Garden grade II, 5 LBs, WHS
CONDITION:	Extensive significant problems
VULNERABILITY:	Medium
TREND:	Unknown
NEW ENTRY?:	No
OWNER TYPE:	Private, multiple owners
LIST ENTRY NUMBER:	1000544

Mid-C18 formal terraced and water gardens, together with an C18 landscape park. The main house burned down in 1934 and the site is now in divided ownership. Infill residential development has taken place in the park belts, substantial areas of woodland have been cleared and many individual parkland trees have been lost.

Contact: Kim Auston 0117 975 0696



© Historic England

SITE NAME:	Battle of Braddock Down, Broadoak / St. Pinnock
DESIGNATION:	Registered Battlefield, LB grade II, 2 SMs
CONDITION:	Extensive significant problems
VULNERABILITY:	High
TREND:	Declining
PRIORITY CATEGORY:	A (A)
OWNER TYPE:	Private

1000005

Battle of Braddock Down, 1643. A large proportion of the designated area of the battlefield is under plough, including two of the scheduled barrows. The site is therefore at risk. Geophysical survey work was undertaken in 2015 on two of the barrows within the battlefield, surrounding ditches, and a small area of adjacent ground. If arable reversion follows to protect the barrows, it will also afford protection from further disturbance to the battlefield and any buried deposits, particularly in the barrow ditches. However the battlefield as a whole will still be at risk.

Contact: John Ette 0117 975 0687

SITE NAME:	Bodmin		
DESIGNATION:	Conservation Area, 96 LBs, SM	NEW ENTRY?:	No
CONDITION:	Poor	TREND:	Deteriorating
VULNERABILITY:	Low	CONTACT:	Alyson Cooper (LPA) 01872 323603

DEVON

DARTMOOR (NP)



Higher Sigford, Sweet's Sigford, Ilsington, Teignbridge
Listed Building grade II*
Poor
Vacant/not in use
D (D)
Private

A rare example of a longhouse derivative in a farmstead context which has been used for agricultural storage in more recent years. Conditional consents for reoccupation of the house have been granted. The new owner is negotiating amendments following appeals.

© Historic England

LIST ENTRY NUMBER: 1389617

Contact: Annie Evans 0117 975 1308



© Historic England Archive

SITE NAME:	Gunpowder factory at Powder Mills, a partially enclosed stone hut circle settlement and round
	cairn, Dartmoor Forest, West Devon
DESIGNATION:	Scheduled Monument, 2 LBs
CONDITION:	Poor
OCCUPANCY:	Vacant/not in use
PRIORITY CATEGORY:	D (New entry)
OWNER TYPE:	Crown
LIST ENTRY NUMBER:	1016635

Devon's only C19 gunpowder factory dates to 1844 and comprises at least 18 buildings involved in the production, storage and management of gunpowder. These buildings are now vacant and neglected, and there are unmanaged trees growing across the site. In 2015, a tree fell and knocked down the gable end of one building. Repairs are due to be carried out in 2016.

Contact: Andy Crabb 01626 832093

PRIORITY CATEGORIES

- Immediate risk of further rapid deterioration or loss of fabric; no
- solution agreed. Immediate risk of further rapid deterioration or loss of fabric; solution agreed but not yet implemented.
- Slow decay; no solution agreed.
- Under repair or in fair to good repair, but no user identified; or under threat of vacancy with no obvious new user (applicable only to buildings capable of beneficial
- Repair scheme in progress and (where applicable) end use or user identified; or functionally redundant buildings with new use agreed but not yet implemented.

Last year's priority category is shown in brackets (otherwise. New Entry is noted).

I PA ΝP RPG

ABBREVIATIONS Conservation Area Listed Building Local Planning Authority National Park Registered Park and Garden Scheduled Monument Unitary Authority World Heritage Site

SITE NAME:	Enclosure on the west side of the Erme valley belo	w Stalldown, Corn	wood, South Hams
DESIGNATION:	Scheduled Monument	LIST ENTRY NUMBER:	1012767
CONDITION:	Generally satisfactory but with significant localised problems	TREND:	Declining
PRINCIPAL VULNERABILITY:	Plant growth	NEW ENTRY?:	No
OWNER TYPE:	Private	CONTACT:	Andy Crabb 01626 832093
SITE NAME:	Medieval settlement on Ford Waste, Cornwood, S	outh Hams	
DESIGNATION:	Scheduled Monument	LIST ENTRY NUMBER:	1002627
CONDITION:	Generally satisfactory but with minor localised problems	TREND:	Declining
PRINCIPAL VULNERABILITY:	Scrub/tree growth	NEW ENTRY?:	No
OWNER TYPE:	Private	CONTACT:	Andy Crabb 01626 832093
SITE NAME:	The southern of three enclosures north of Ford W	/aste, Cornwood, S	South Hams
DESIGNATION:	Scheduled Monument	LIST ENTRY NUMBER:	1012700
CONDITION:	Generally satisfactory but with minor localised problems	TREND:	Declining
PRINCIPAL VULNERABILITY:	Plant growth	NEW ENTRY?:	No
OWNER TYPE:	Unknown	CONTACT:	Andy Crabb 01626 832093
SITE NAME:	Three unenclosed stone hut circles on the west sic South Hams	le of the Erme Valle	ey, north of Lower Piles, Cornwood,
DESIGNATION:	Scheduled Monument	LIST ENTRY NUMBER:	1012768
CONDITION:	Generally unsatisfactory with major localised problems	TREND:	Declining
PRINCIPAL VULNERABILITY:	Plant growth	NEW ENTRY?:	No
OWNER TYPE:	Private	CONTACT:	Andy Crabb 01626 832093
SITE NAME:	Two hut circles on the south east slope of Stalldov	vn, Cornwood, Sou	ith Hams
DESIGNATION:	Scheduled Monument	LIST ENTRY NUMBER:	1012766
CONDITION:	Generally satisfactory but with significant localised problems	TREND:	Declining
PRINCIPAL VULNERABILITY:	Plant growth	NEW ENTRY?:	No
OWNER TYPE:	Private, multiple owners	CONTACT:	Andy Crabb 01626 832093
SITE NAME:	Unenclosed stone hut settlement north east of Yadsworthy, Cornwood, South Hams		
DESIGNATION:	Scheduled Monument	LIST ENTRY NUMBER:	1012771
CONDITION:	Generally unsatisfactory with major localised problems	TREND:	Declining
PRINCIPAL VULNERABILITY:	Plant growth	NEW ENTRY?:	No
OWNER TYPE:	Private, multiple owners	CONTACT:	Andy Crabb 01626 832093
SITE NAME:	Enclosure and hut circles east of Huntingdon Ford,	Dean Prior, South	Hams
DESIGNATION:	Scheduled Monument	LIST ENTRY NUMBER:	1002536
CONDITION:	Generally satisfactory but with significant localised problems	TREND:	Declining
	DI	NEW ENTRY?:	No
PRINCIPAL VULNERABILITY:	Plant growth	THE TY EITH THE	INO

- Immediate risk of further rapid deterioration or loss of fabric; no
- B Immediate risk of further rapid deterioration or loss of fabric; solution agreed but not yet implemented.

 C Slow decay; no solution agreed.

- D Slow decay; solution agreed but F not yet implemented.

 E Under repair or in fair to good repair, but no user identified; or under threat of vacancy with no obvious new user (applicable only to buildings capable of beneficial use) use).

Repair scheme in progress and (where applicable) end use or user identified; or functionally redundant buildings with new use agreed but not yet implemented.

NOTE Last year's priority category is shown in brackets (otherwise, New Entry is noted).

ABBREVIATIONS

SITE NAME:	Agglomerated enclosure with hut circles, south of Lower Piles, Harford, South Hams		
DESIGNATION:	Scheduled Monument	LIST ENTRY NUMBER:	1009578
CONDITION:	Generally unsatisfactory with major localised problems	TREND:	Declining
PRINCIPAL VULNERABILITY:	Plant growth	NEW ENTRY?:	No
OWNER TYPE:	Private	CONTACT:	Andy Crabb 01626 832093
SITE NAME:	Blowing house at junction of Hook Lake and River Erme, Harford, South Hams		
DESIGNATION:	Scheduled Monument	LIST ENTRY NUMBER:	1002605
CONDITION:	Generally satisfactory but with significant localised problems	TREND:	Declining
PRINCIPAL VULNERABILITY:	Plant growth	NEW ENTRY?:	No
OWNER TYPE:	Private	CONTACT:	Andy Crabb 01626 832093
SITE NAME:	Blowing house north of Dry Lake, Harford, South	Hams	
DESIGNATION:	Scheduled Monument	LIST ENTRY NUMBER:	1002609
CONDITION:	Generally unsatisfactory with major localised problems	TREND:	Stable
PRINCIPAL VULNERABILITY:	Plant growth	NEW ENTRY?:	No
OWNER TYPE:	Private	CONTACT:	Andy Crabb 01626 832093
SITE NAME:	Enclosure and hut circles at Piles Corner, Harford,	South Hams	
DESIGNATION:	Scheduled Monument	LIST ENTRY NUMBER:	1013108
CONDITION:	Generally unsatisfactory with major localised problems	TREND:	Declining
PRINCIPAL VULNERABILITY:	Plant growth	NEW ENTRY?:	No
OWNER TYPE:	Private	CONTACT:	Andy Crabb 01626 832093
SITE NAME:	Enclosure with hut circles east of Addicombe, Hard	ford, South Hams	
Designation:	Scheduled Monument	LIST ENTRY NUMBER:	1012484
CONDITION:	Generally satisfactory but with significant localised problems	TREND:	Declining
PRINCIPAL VULNERABILITY:	Plant growth	NEW ENTRY?:	No
OWNER TYPE:	Private	CONTACT:	Andy Crabb 01626 832093
SITE NAME:	Enclosure with hut circles east of Addicombe, Hard	ford, South Hams	
DESIGNATION:	Scheduled Monument	LIST ENTRY NUMBER:	1017609
CONDITION:	Generally unsatisfactory with major localised problems	TREND:	Declining
PRINCIPAL VULNERABILITY:	Plant growth	NEW ENTRY?:	No
OWNER TYPE:	Private	CONTACT:	Andy Crabb 01626 832093
SITE NAME:	Enclosure with hut circles in Higher Piles newtake,	Harford, South Ha	ms
DESIGNATION:	Scheduled Monument	LIST ENTRY NUMBER:	1013110
CONDITION:	Generally unsatisfactory with major localised problems	TREND:	Declining
PRINCIPAL VULNERABILITY:	Plant growth	NEW ENTRY?:	No
OWNER TYPE:	Private	CONTACT:	Andy Crabb 01626 832093
OWNER TYPE:	Private	CONTACT:	Andy Crabb 01626 83209

- Immediate risk of further rapid deterioration or loss of fabric; no
- B Immediate risk of further rapid deterioration or loss of fabric; solution agreed but not yet implemented.

 C Slow decay; no solution agreed.

- D Slow decay; solution agreed but F not yet implemented.

 E Under repair or in fair to good repair, but no user identified; or under threat of vacancy with no obvious new user (applicable only to buildings capable of beneficial use) use).

Repair scheme in progress and (where applicable) end use or user identified; or functionally redundant buildings with new use agreed but not yet implemented.

NOTE Last year's priority category is shown in brackets (otherwise, New Entry is noted).

ABBREVIATIONS

SITE NAME:	Enclosure with hut circles to the north east of Piles	s Copse, Harford, S	South Hams
DESIGNATION:	Scheduled Monument	LIST ENTRY NUMBER:	1013106
CONDITION:	Generally satisfactory but with significant localised problems	TREND:	Declining
PRINCIPAL VULNERABILITY:	Plant growth	NEW ENTRY?:	No
OWNER TYPE:	Private	CONTACT:	Andy Crabb 01626 832093
SITE NAME:	Hut circles and enclosure to south of Left Lake, Ha	arford, South Hams	
DESIGNATION:	Scheduled Monument	LIST ENTRY NUMBER:	1004574
CONDITION:	Generally satisfactory but with significant localised problems	TREND:	Declining
PRINCIPAL VULNERABILITY:	Plant growth	NEW ENTRY?:	No
OWNER TYPE:	Private	CONTACT:	Andy Crabb 01626 832093
SITE NAME:	Hut circles in Erme Pound east of River Erme, Har	ford, South Hams	
DESIGNATION:	Scheduled Monument	LIST ENTRY NUMBER:	1002604
CONDITION:	Generally unsatisfactory with major localised problems	TREND:	Declining
PRINCIPAL VULNERABILITY:	Plant growth	NEW ENTRY?:	No
OWNER TYPE:	Crown	CONTACT:	Andy Crabb 01626 832093
SITE NAME:	Stone row, cairn and enclosures near Hook Lane, Erme Valley, Harford, South Hams		
DESIGNATION:	Scheduled Monument	LIST ENTRY NUMBER:	1002493
CONDITION:	Generally unsatisfactory with major localised problems	TREND:	Declining
PRINCIPAL VULNERABILITY:	Plant growth	NEW ENTRY?:	No
OWNER TYPE:	Private	CONTACT:	Andy Crabb 01626 832093
SITE NAME:	Unenclosed stone hut settlement on the east side Hams	of the Erme Valley,	north Harford Moor, Harford, South
DESIGNATION:	Scheduled Monument	LIST ENTRY NUMBER:	1012747
CONDITION:	Generally satisfactory but with significant localised problems	TREND:	Declining
PRINCIPAL VULNERABILITY:	Plant growth	NEW ENTRY?:	No
OWNER TYPE:	Private	CONTACT:	Andy Crabb 01626 832093
SITE NAME:	Unenclosed stone hut settlement with enclosures	north of Piles Cops	e, Harford, South Hams
DESIGNATION:	Scheduled Monument	LIST ENTRY NUMBER:	1012765
CONDITION:	Generally unsatisfactory with major localised problems	TREND:	Declining
PRINCIPAL VULNERABILITY:	Plant growth	NEW ENTRY?:	No
OWNER TYPE:	Private	CONTACT:	Andy Crabb 01626 832093
SITE NAME:	Enclosed prehistoric settlement and three round co	airns 870 metres so	outh east of Horn's Cross, Holne, Sout
DESIGNATION:	Scheduled Monument	LIST ENTRY NUMBER:	1020096
CONDITION:	Generally unsatisfactory with major localised problems	TREND:	Declining
PRINCIPAL VULNERABILITY:	Plant growth	NEW ENTRY?:	No
OWNER TYPE:	Utility	CONTACT:	Andy Crabb 01626 832093

- Immediate risk of further rapid deterioration or loss of fabric; no
- B Immediate risk of further rapid deterioration or loss of fabric; solution agreed but not yet implemented.

 C Slow decay; no solution agreed.

- D Slow decay; solution agreed but F not yet implemented.

 E Under repair or in fair to good repair, but no user identified; or under threat of vacancy with no obvious new user (applicable only to buildings capable of beneficial use) use).

Repair scheme in progress and (where applicable) end use or user identified; or functionally redundant buildings with new use agreed but not yet implemented.

NOTE Last year's priority category is shown in brackets (otherwise, New Entry is noted).

SITE NAME:	Part of the Dartmeet coaxial field system and othe west of Venford Reservoir, Holne, South Hams	r archaeological re	mains on Holne Moor west and north
DESIGNATION:	Scheduled Monument	LIST ENTRY NUMBER:	1020487
CONDITION:	Generally unsatisfactory with major localised problems	TREND:	Declining
PRINCIPAL VULNERABILITY:	Plant growth	NEW ENTRY?:	No
OWNER TYPE:	Mixed, multiple owners	CONTACT:	Andy Crabb 01626 832093
SITE NAME:	Partially enclosed stone hut circle settlement 350 r	metres south west	of Horn's Cross, Holne, South Hams
DESIGNATION:	Scheduled Monument	LIST ENTRY NUMBER:	1019274
CONDITION:	Generally satisfactory but with significant localised problems	TREND:	Declining
PRINCIPAL VULNERABILITY:	Plant growth	NEW ENTRY?:	No
OWNER TYPE:	Local authority	CONTACT:	Andy Crabb 01626 832093
SITE NAME:	Partially enclosed stone hut circle settlement 420 r Holne, South Hams	metres north west	and 440 metres west of Horn's Cros
designation:	Scheduled Monument	LIST ENTRY NUMBER:	1020185
CONDITION:	Generally satisfactory but with significant localised problems	TREND:	Declining
PRINCIPAL VULNERABILITY:	Plant growth	NEW ENTRY?:	No
OWNER TYPE:	Local authority	CONTACT:	Andy Crabb 01626 832093
SITE NAME:	Prehistoric fields and settlements north east of Venford Reservoir forming part of the Dartmeet coaxial fine system, Holne, South Hams		
DESIGNATION:	Scheduled Monument	LIST ENTRY NUMBER:	1020091
CONDITION:	Generally satisfactory but with significant localised problems	TREND:	Declining
PRINCIPAL VULNERABILITY:	Plant growth	NEW ENTRY?:	No
OWNER TYPE:	Local authority	CONTACT:	Andy Crabb 01626 832093
SITE NAME:	Prehistoric fields, settlements and cairn south east field system, Holne, South Hams	of Venford Reserv	oir forming part of the Dartmeet coa
DESIGNATION:	Scheduled Monument	LIST ENTRY NUMBER:	1020092
CONDITION:	Generally satisfactory but with significant localised problems	TREND:	Declining
PRINCIPAL VULNERABILITY:	Plant growth	NEW ENTRY?:	No
OWNER TYPE:	Mixed, multiple owners	CONTACT:	Andy Crabb 01626 832093
SITE NAME:	Medieval farmstead and field system, post-medieva west of Gibby Coombe, Holne / West Buckfastleig	l tinworks, prehisto h, South Hams	oric settlements and cairns north and
DESIGNATION:	Scheduled Monument	LIST ENTRY NUMBER:	1019591
CONDITION:	Generally satisfactory but with significant localised problems	TREND:	Declining
PRINCIPAL VULNERABILITY:	Plant growth	NEW ENTRY?:	No
OWNER TYPE:	Local authority	CONTACT:	Andy Crabb 01626 832093
SITE NAME:	Two ring cairns 330 metres south east of Coldharl	bour Cross, Loddis	well, South Hams
DESIGNATION:	Scheduled Monument	LIST ENTRY NUMBER:	1014244
CONDITION:	Generally unsatisfactory with major localised problems	TREND:	Declining
PRINCIPAL VULNERABILITY:	Dumping	NEW ENTRY?:	No
OWNER TYPE:	Private, multiple owners	CONTACT:	Andy Crabb 01626 832093

- Immediate risk of further rapid deterioration or loss of fabric; no
- B Immediate risk of further rapid deterioration or loss of fabric; solution agreed but not yet implemented.

 C Slow decay; no solution agreed.

- D Slow decay; solution agreed but F not yet implemented.

 E Under repair or in fair to good repair, but no user identified; or under threat of vacancy with no obvious new user (applicable only to buildings capable of beneficial use) use).
 - Repair scheme in progress and (where applicable) end use or user identified; or functionally redundant buildings with new use agreed but not yet implemented.

NOTE Last year's priority category is shown in brackets (otherwise, New Entry is noted).

ABBREVIATIONS

DESIGNATION: CONDITION: PRINCIPAL VULNERABILITY: OWNER TYPE: SITE NAME: DESIGNATION: CONDITION: PRINCIPAL VULNERABILITY: OWNER TYPE: SITE NAME:	Scheduled Monument Generally satisfactory but with significant localised problems Plant growth Commercial company An enclosed settlement, length of reave, two verms Trowlesworthy Warren House, Shaugh Prior, Sout Scheduled Monument Generally satisfactory but with significant localised problems Plant growth Mixed, multiple owners An unenclosed stone hut circle settlement 760 met Prior, South Hams	h Hams LIST ENTRY NUMBER: TREND: NEW ENTRY?: CONTACT:	Declining No Andy Crabb 01626 832093 w mound 770 metres east of 1015748 Declining No Andy Crabb 01626 832093
PRINCIPAL VULNERABILITY: OWNER TYPE: SITE NAME: DESIGNATION: CONDITION: PRINCIPAL VULNERABILITY: OWNER TYPE:	problems Plant growth Commercial company An enclosed settlement, length of reave, two verms Trowlesworthy Warren House, Shaugh Prior, Sout Scheduled Monument Generally satisfactory but with significant localised problems Plant growth Mixed, multiple owners An unenclosed stone hut circle settlement 760 met	NEW ENTRY?: CONTACT: in traps and a pillov h Hams LIST ENTRY NUMBER: TREND: NEW ENTRY?: CONTACT:	No Andy Crabb 01626 832093 v mound 770 metres east of 1015748 Declining No
OWNER TYPE: SITE NAME: DESIGNATION: CONDITION: PRINCIPAL VULNERABILITY: OWNER TYPE:	An enclosed settlement, length of reave, two verms Trowlesworthy Warren House, Shaugh Prior, Sout Scheduled Monument Generally satisfactory but with significant localised problems Plant growth Mixed, multiple owners An unenclosed stone hut circle settlement 760 met	in traps and a pillov h Hams LIST ENTRY NUMBER: TREND: NEW ENTRY?: CONTACT:	Andy Crabb 01626 832093 v mound 770 metres east of 1015748 Declining No
SITE NAME: DESIGNATION: CONDITION: PRINCIPAL VULNERABILITY: OWNER TYPE:	An enclosed settlement, length of reave, two verms Trowlesworthy Warren House, Shaugh Prior, Sout Scheduled Monument Generally satisfactory but with significant localised problems Plant growth Mixed, multiple owners An unenclosed stone hut circle settlement 760 met	in traps and a pillov h Hams LIST ENTRY NUMBER: TREND: NEW ENTRY?: CONTACT:	v mound 770 metres east of 1015748 Declining No
DESIGNATION: CONDITION: PRINCIPAL VULNERABILITY: OWNER TYPE:	Trowlesworthy Warren House, Shaugh Prior, Sout Scheduled Monument Generally satisfactory but with significant localised problems Plant growth Mixed, multiple owners An unenclosed stone hut circle settlement 760 met	h Hams LIST ENTRY NUMBER: TREND: NEW ENTRY?: CONTACT:	1015748 Declining No
CONDITION: PRINCIPAL VULNERABILITY: OWNER TYPE:	Generally satisfactory but with significant localised problems Plant growth Mixed, multiple owners An unenclosed stone hut circle settlement 760 met	TREND: NEW ENTRY?: CONTACT:	Declining No
PRINCIPAL VULNERABILITY: OWNER TYPE:	problems Plant growth Mixed, multiple owners An unenclosed stone hut circle settlement 760 men	NEW ENTRY:: CONTACT:	No
OWNER TYPE:	Mixed, multiple owners An unenclosed stone hut circle settlement 760 met	CONTACT:	
	An unenclosed stone hut circle settlement 760 mer		Andy Crabb 01626 832093
SITE NAME:	An unenclosed stone hut circle settlement 760 met Prior, South Hams	ros north sost of T	
		res north east of 1	rowlesworthy Warren House, Shau
DESIGNATION:	Scheduled Monument	LIST ENTRY NUMBER:	1014656
CONDITION:	Generally satisfactory but with significant localised problems	TREND:	Declining
PRINCIPAL VULNERABILITY:	Plant growth	NEW ENTRY?:	No
OWNER TYPE:	Mixed, multiple owners	CONTACT:	Andy Crabb 01626 832093
SITE NAME:	Barrow near Shaugh Cross, Shaugh Prior, South Ha	ıms	
DESIGNATION:	Scheduled Monument	LIST ENTRY NUMBER:	1003824
CONDITION:	Generally unsatisfactory with major localised problems	TREND:	Declining
PRINCIPAL VULNERABILITY:	Plant growth	NEW ENTRY?:	No
OWNER TYPE:	Private	CONTACT:	Andy Crabb 01626 832093
SITE NAME:	Cairn south of Mill Corner, Shaugh Prior, South Ha	ıms	
DESIGNATION:	Scheduled Monument	LIST ENTRY NUMBER:	1013413
CONDITION:	Generally satisfactory but with significant localised problems	TREND:	Declining
PRINCIPAL VULNERABILITY:	Plant growth	NEW ENTRY?:	No
OWNER TYPE:	Charity (heritage)	CONTACT:	Andy Crabb 01626 832093
SITE NAME:	Cairn with a cist east of Willings Walls Reave, Shau	gh Prior, South Ha	ms
DESIGNATION:	Scheduled Monument	LIST ENTRY NUMBER:	1012209
CONDITION:	Generally satisfactory but with significant localised problems	TREND:	Declining
PRINCIPAL VULNERABILITY:	Plant growth	NEW ENTRY?:	No
OWNER TYPE:	Charity (heritage)	CONTACT:	Andy Crabb 01626 832093
SITE NAME:	Cross Dyke reave, Shaugh Prior, South Hams		
DESIGNATION:	Scheduled Monument	LIST ENTRY NUMBER:	1010811
CONDITION:	Generally satisfactory but with significant localised problems	TREND:	Declining
PRINCIPAL VULNERABILITY:	Plant growth	NEW ENTRY?:	No
OWNER TYPE:	Charity (heritage)	CONTACT:	Andy Crabb 01626 832093

- Immediate risk of further rapid deterioration or loss of fabric; no
- B Immediate risk of further rapid deterioration or loss of fabric; solution agreed but not yet implemented.

 C Slow decay; no solution agreed.

- D Slow decay; solution agreed but F not yet implemented.

 E Under repair or in fair to good repair, but no user identified; or under threat of vacancy with no obvious new user (applicable only to buildings capable of beneficial use) use).
 - Repair scheme in progress and (where applicable) end use or user identified; or functionally redundant buildings with new use agreed but not yet implemented.

NOTE Last year's priority category is shown in brackets (otherwise, New Entry is noted).

ABBREVIATIONS

SITE NAME:	Eight pillow mounds and a vermin trap on the nort Trowlesworthy Warren, Shaugh Prior, South Ham:	nern slope of Little s	e Frowlesworthy For forming part o
DESIGNATION:	Scheduled Monument	LIST ENTRY NUMBER:	1015758
CONDITION:	Generally satisfactory but with significant localised problems	TREND:	Declining
PRINCIPAL VULNERABILITY:	Plant growth	NEW ENTRY?:	No
OWNER TYPE:	Mixed, multiple owners	CONTACT:	Andy Crabb 01626 832093
SITE NAME:	Enclosed stone hut circle settlement and three rou	ınd cairns on Giant	s's Hill, Shaugh Prior, South Hams
DESIGNATION:	Scheduled Monument	LIST ENTRY NUMBER:	1019081
CONDITION:	Generally satisfactory but with significant localised problems	TREND:	Declining
PRINCIPAL VULNERABILITY:	Plant growth	NEW ENTRY?:	No
OWNER TYPE:	Mixed, multiple owners	CONTACT:	Andy Crabb 01626 832093
SITE NAME:	Enclosure with hut circles west of Plym Steps, Shau	ugh Prior, South Ha	ams
DESIGNATION:	Scheduled Monument	LIST ENTRY NUMBER:	1012297
CONDITION:	Generally satisfactory but with significant localised problems	TREND:	Declining
PRINCIPAL VULNERABILITY:	Plant growth	NEW ENTRY?:	No
OWNER TYPE:	Charity (heritage)	CONTACT:	Andy Crabb 01626 832093
SITE NAME:	Hut circles west of Saddlesborough, Shaugh Prior,	South Hams	
DESIGNATION:	Scheduled Monument	LIST ENTRY NUMBER:	1002520
CONDITION:	Generally unsatisfactory with major localised problems	TREND:	Declining
PRINCIPAL VULNERABILITY:	Plant growth	NEW ENTRY?:	No
OWNER TYPE:	Private	CONTACT:	Andy Crabb 01626 832093
SITE NAME:	Multi-period remains at Hentor Warren, Shaugh Pr	rior, South Hams	
DESIGNATION:	Scheduled Monument	LIST ENTRY NUMBER:	1019082
CONDITION:	Generally satisfactory but with minor localised problems	TREND:	Declining
PRINCIPAL VULNERABILITY:	Plant growth	NEW ENTRY?:	No
OWNER TYPE:	Mixed, multiple owners	CONTACT:	Andy Crabb 01626 832093
SITE NAME:	One of a number of cairns with cists south of Shav	ercombe Brook, SI	haugh Prior, South Hams
DESIGNATION:	Scheduled Monument	LIST ENTRY NUMBER:	1012172
CONDITION:	Generally satisfactory but with minor localised problems	TREND:	Declining
PRINCIPAL VULNERABILITY:	Plant growth	NEW ENTRY?:	No
OWNER TYPE:	Charity (heritage)	CONTACT:	Andy Crabb 01626 832093
SITE NAME:	One of a number of cairns with cists south of Shav	ercombe Brook, SI	haugh Prior, South Hams
DESIGNATION:	Scheduled Monument	LIST ENTRY NUMBER:	1012214
CONDITION:	Generally satisfactory but with significant localised problems	TREND:	Declining
PRINCIPAL VULNERABILITY:	Plant growth	NEW ENTRY?:	No
OWNER TYPE:	Charity (heritage)	CONTACT:	Andy Crabb 01626 832093

- Immediate risk of further rapid deterioration or loss of fabric; no
- B Immediate risk of further rapid deterioration or loss of fabric; solution agreed but not yet implemented.

 C Slow decay; no solution agreed.

- D Slow decay; solution agreed but F not yet implemented.

 E Under repair or in fair to good repair, but no user identified; or under threat of vacancy with no obvious new user (applicable only to buildings capable of beneficial use) use).

Repair scheme in progress and (where applicable) end use or user identified; or functionally redundant buildings with new use agreed but not yet implemented.

NOTE Last year's priority category is shown in brackets (otherwise, New Entry is noted).

ABBREVIATIONS

SITE NAME:	One of three stone hut circles 500 metres SSE of L	egis Tor, Shaugh P	rior, South Hams
DESIGNATION:	Scheduled Monument	LIST ENTRY NUMBER:	1012631
CONDITION:	Generally satisfactory but with significant localised problems	TREND:	Declining
PRINCIPAL VULNERABILITY:	Plant growth	NEW ENTRY?:	No
OWNER TYPE:	Charity (heritage)	CONTACT:	Andy Crabb 01626 832093
SITE NAME:	Pillow mound 100 metres south east of Great Tro Shaugh Prior, South Hams	wlesworthy Tor, fo	orming part of Trowlesworthy Warrer
DESIGNATION:	Scheduled Monument	LIST ENTRY NUMBER:	1014666
CONDITION:	Generally satisfactory but with significant localised problems	TREND:	Declining
PRINCIPAL VULNERABILITY:	Plant growth	NEW ENTRY?:	No
OWNER TYPE:	Mixed, multiple owners	CONTACT:	Andy Crabb 01626 832093
SITE NAME:	Pillow mound 160 metres south west of Great Tro Shaugh Prior, South Hams	owlesworthy Tor, for	orming part of Trowlesworthy Warre
DESIGNATION:	Scheduled Monument	LIST ENTRY NUMBER:	1014665
CONDITION:	Generally unsatisfactory with major localised problems	TREND:	Declining
PRINCIPAL VULNERABILITY:	Plant growth	NEW ENTRY?:	No
OWNER TYPE:	Mixed, multiple owners	CONTACT:	Andy Crabb 01626 832093
SITE NAME:	Pillow mound 270 metres south east of Ditsworth Prior, South Hams	y Warren House fo	orming part of Hentor Warren, Shaugh
DESIGNATION:	Scheduled Monument	LIST ENTRY NUMBER:	1014477
CONDITION:	Generally unsatisfactory with major localised problems	TREND:	Declining
PRINCIPAL VULNERABILITY:	Plant growth	NEW ENTRY?:	No
OWNER TYPE:	Commercial company	CONTACT:	Andy Crabb 01626 832093
SITE NAME:	Pillow mound 530 metres ENE of Trowlesworthy Shaugh Prior, South Hams	Warren House for	ming part of Trowlesworthy Warren,
DESIGNATION:	Scheduled Monument	LIST ENTRY NUMBER:	1014462
CONDITION:	Generally satisfactory but with significant localised problems	TREND:	Declining
PRINCIPAL VULNERABILITY:	Plant growth	NEW ENTRY?:	No
OWNER TYPE:	Mixed, multiple owners	CONTACT:	Andy Crabb 01626 832093
SITE NAME:	Pillow mound 610 metres SSW of Ditsworthy War Prior, South Hams	rren House forming	g part of Willings Walls Warren, Shau
DESIGNATION:	Scheduled Monument	LIST ENTRY NUMBER:	1014469
CONDITION:	Generally unsatisfactory with major localised problems	TREND:	Declining
	DI I	NEW ENTRY?:	Na
PRINCIPAL VULNERABILITY:	Plant growth	INLAA EINTIKTE.	No
PRINCIPAL VULNERABILITY: OWNER TYPE:	Plant growth Mixed, multiple owners	CONTACT:	Andy Crabb 01626 832093

- Immediate risk of further rapid deterioration or loss of fabric; no
- B Immediate risk of further rapid deterioration or loss of fabric; solution agreed but not yet implemented.

 C Slow decay; no solution agreed.

- D Slow decay; solution agreed but not yet implemented.

 E Under repair or in fair to good repair, but no user identified; or under threat of vacancy with no obvious new user (applicable only to buildings capable of beneficial use) use).

Repair scheme in progress and (where applicable) end use or user identified; or functionally redundant buildings with new use agreed but not yet implemented.

NOTE Last year's priority category is shown in brackets (otherwise, New Entry is noted).

ABBREVIATIONS

HERITAGE AT RISK 2016 / SOI	UTH WEST / DARTMOOR (NP)		
SITE NAME:	Pillow mound 620 metres ESE of Legis Tor forming	g part of Willings V	Valls Warren, Shaugh Prior, South Hams
DESIGNATION:	Scheduled Monument	LIST ENTRY NUMBER:	1014457
CONDITION:	Generally satisfactory but with significant localised problems	TREND:	Declining
PRINCIPAL VULNERABILITY:	Plant growth	NEW ENTRY?:	No
OWNER TYPE:	Commercial company	CONTACT:	Andy Crabb 01626 832093
SITE NAME:	Pillow mound 630 metres east of Legis Tor formin Hams	g part of Willings V	Valls Warren, Shaugh Prior, South
DESIGNATION:	Scheduled Monument	LIST ENTRY NUMBER:	1015742
CONDITION:	Generally satisfactory but with significant localised problems	TREND:	Declining
PRINCIPAL VULNERABILITY:	Plant growth	NEW ENTRY?:	No
OWNER TYPE:	Commercial company	CONTACT:	Andy Crabb 01626 832093
SITE NAME:	Pillow mound 760 metres ENE of Trowlesworthy Shaugh Prior, South Hams	Warren House, for	ming part of Trowlesworthy Warren,
DESIGNATION:	Scheduled Monument	LIST ENTRY NUMBER:	1014611
CONDITION:	Generally unsatisfactory with major localised problems	TREND:	Declining
PRINCIPAL VULNERABILITY:	Plant growth	NEW ENTRY?:	No
OWNER TYPE:	Mixed, multiple owners	CONTACT:	Andy Crabb 01626 832093
SITE NAME:	Pillow mound 790 metres NNE of Blackaton Cros South Hams	s, forming part of T	rowlesworthy Warren, Shaugh Prior,
DESIGNATION:	Scheduled Monument	LIST ENTRY NUMBER:	1014662
CONDITION:	Generally unsatisfactory with major localised problems	TREND:	Declining
PRINCIPAL VULNERABILITY:	Plant growth	NEW ENTRY?:	No
OWNER TYPE:	Mixed, multiple owners	CONTACT:	Andy Crabb 01626 832093
SITE NAME:	Pillow mound 860 metres NNW of Blackaton Cro South Hams	ss, forming part of	Trowlesworthy Warren, Shaugh Prior,
DESIGNATION:	Scheduled Monument	LIST ENTRY NUMBER:	1014664
CONDITION:	Generally unsatisfactory with major localised problems	TREND:	Declining
PRINCIPAL VULNERABILITY:	Plant growth	NEW ENTRY?:	No
OWNER TYPE:	Mixed, multiple owners	CONTACT:	Andy Crabb 01626 832093
SITE NAME:	Pillow mound 840 metres north east of Trowlesworthy Warren House, forming part of Trowlesworthy Warren, Shaugh Prior, South Hams		
DESIGNATION:	Scheduled Monument	LIST ENTRY NUMBER:	1014658
CONDITION:	Generally satisfactory but with minor localised problems	TREND:	Declining
PRINCIPAL VULNERABILITY:	Plant growth	NEW ENTRY?:	No
OWNER TYPE:	Mixed, multiple owners	CONTACT:	Andy Crabb 01626 832093

- Immediate risk of further rapid deterioration or loss of fabric; no
- B Immediate risk of further rapid deterioration or loss of fabric; solution agreed but not yet implemented.

 C Slow decay; no solution agreed.

- D Slow decay; solution agreed but F not yet implemented.

 E Under repair or in fair to good repair, but no user identified; or under threat of vacancy with no obvious new user (applicable only to buildings capable of beneficial use) use).
 - Repair scheme in progress and (where applicable) end use or user identified; or functionally redundant buildings with new use agreed but not yet implemented.

NOTE Last year's priority category is shown in brackets (otherwise, New Entry is noted).

ABBREVIATIONS

SITE NAME:	Pillow mound 860 metres SSE of Trowlesworthy V Shaugh Prior, South Hams	Varren House, forr	ming part of Trowlesworthy Warrer
DESIGNATION:	Scheduled Monument	LIST ENTRY NUMBER:	1014616
CONDITION:	Generally unsatisfactory with major localised problems	TREND:	Declining
PRINCIPAL VULNERABILITY:	Plant growth	NEW ENTRY?:	No
OWNER TYPE:	Mixed, multiple owners	CONTACT:	Andy Crabb 01626 832093
SITE NAME:	Pillow mound and animal run 830 metres north eas Trowlesworthy Warren, Shaugh Prior, South Ham		ny Warren House, forming part of
DESIGNATION:	Scheduled Monument	LIST ENTRY NUMBER:	1014657
CONDITION:	Generally satisfactory but with significant localised problems	TREND:	Declining
PRINCIPAL VULNERABILITY:	Plant growth	NEW ENTRY?:	No
OWNER TYPE:	Mixed, multiple owners	CONTACT:	Andy Crabb 01626 832093
ITE NAME:	Pound and hut circles north of Hawk's Tor, Shaugh	Prior, South Ham	s
DESIGNATION:	Scheduled Monument	LIST ENTRY NUMBER:	1002516
CONDITION:	Generally unsatisfactory with major localised problems	TREND:	Declining
PRINCIPAL VULNERABILITY:	Plant growth	NEW ENTRY?:	No
OWNER TYPE:	Private	CONTACT:	Andy Crabb 01626 832093
ITE NAME:	Pounds and hut circles north of Saddlesborough, SI	haugh Prior, South	Hams
DESIGNATION:	Scheduled Monument	LIST ENTRY NUMBER:	1002517
CONDITION:	Generally unsatisfactory with major localised problems	TREND:	Declining
PRINCIPAL VULNERABILITY:	Plant growth	NEW ENTRY?:	No
OWNER TYPE:	Private, multiple owners	CONTACT:	Andy Crabb 01626 832093
SITE NAME:	Rectangular building 420 metres north west of Her Prior, South Hams	n Tor, forming an c	outlying part of Hentor Farm, Shaugh
DESIGNATION:	Scheduled Monument	LIST ENTRY NUMBER:	1020011
CONDITION:	Generally satisfactory but with significant localised problems	TREND:	Declining
PRINCIPAL VULNERABILITY:	Plant growth	NEW ENTRY?:	No
OWNER TYPE:	Mixed, multiple owners	CONTACT:	Andy Crabb 01626 832093
SITE NAME:	Round barrow north west of Saddlesborough, Shau	ugh Prior, South Ha	ams
DESIGNATION:	Scheduled Monument	LIST ENTRY NUMBER:	1002519
CONDITION:	Generally satisfactory but with significant localised problems	TREND:	Declining
PRINCIPAL VULNERABILITY:	Plant growth - General	NEW ENTRY?:	Yes
OWNER TYPE:	Private	CONTACT:	Andy Crabb 01626 832093
SITE NAME:	Round cairn on Lee Moor 950 metres south east o	of Great Trowleswo	orthy Tor, Shaugh Prior, South Ham
DESIGNATION:	Scheduled Monument	LIST ENTRY NUMBER:	1015753
CONDITION:	Generally satisfactory but with minor localised problems	TREND:	Declining
PRINCIPAL VULNERABILITY:	Plant growth	NEW ENTRY?:	No
OWNER TYPE:	Mixed, multiple owners	CONTACT:	Andy Crabb 01626 832093

- Immediate risk of further rapid deterioration or loss of fabric; no
- B Immediate risk of further rapid deterioration or loss of fabric; solution agreed but not yet implemented.

 C Slow decay; no solution agreed.

- D Slow decay; solution agreed but F not yet implemented.

 E Under repair or in fair to good repair, but no user identified; or under threat of vacancy with no obvious new user (applicable only to buildings capable of beneficial use) use).

Repair scheme in progress and (where applicable) end use or user identified; or functionally redundant buildings with new use agreed but not yet implemented.

NOTE Last year's priority category is shown in brackets (otherwise, New Entry is noted).

ABBREVIATIONS

SITE NAME:	Stone hut circle north east of Hentor Brook, Shaug	gh Prior, South Har	ms	
DESIGNATION:	Scheduled Monument	LIST ENTRY NUMBER:	1012175	
CONDITION:	Generally satisfactory but with significant localised problems	TREND:	Declining	
PRINCIPAL VULNERABILITY:	Plant growth	NEW ENTRY?:	No	
OWNER TYPE:	Charity (heritage)	CONTACT:	Andy Crabb 01626 832093	
SITE NAME:	Stone hut circle north of Hentor Brook, Shaugh Pr	ior, South Hams		
DESIGNATION:	Scheduled Monument	LIST ENTRY NUMBER:	1012083	
CONDITION:	Generally satisfactory but with significant localised problems	TREND:	Declining	
PRINCIPAL VULNERABILITY:	Plant growth	NEW ENTRY?:	No	
OWNER TYPE:	Charity (heritage)	CONTACT:	Andy Crabb 01626 832093	
SITE NAME:	Stone row north west of Saddlesborough, Shaugh I	Prior, South Hams		
DESIGNATION:	Scheduled Monument	LIST ENTRY NUMBER:	1002518	
CONDITION:	Generally satisfactory but with significant localised problems	TREND:	Declining	
PRINCIPAL VULNERABILITY:	Plant growth - General	NEW ENTRY?:	Yes	
OWNER TYPE:	Private	CONTACT:	Andy Crabb 01626 832093	
SITE NAME:	Three pillow mounds and a linear gully 200 metres north of Great Trowlesworthy Tor forming part of Trowlesworthy Warren, Shaugh Prior, South Hams			
DESIGNATION:	Scheduled Monument	LIST ENTRY NUMBER:	1014481	
CONDITION:	Generally satisfactory but with significant localised problems	TREND:	Declining	
PRINCIPAL VULNERABILITY:	Plant growth	NEW ENTRY?:	No	
OWNER TYPE:	Mixed, multiple owners	CONTACT:	Andy Crabb 01626 832093	
SITE NAME:	Two pillow mounds 640 metres ENE of Trowlesw Warren, Shaugh Prior, South Hams	orthy Warren Hou	se forming part of Trowlesworthy	
DESIGNATION:	Scheduled Monument	LIST ENTRY NUMBER:	1015747	
CONDITION:	Generally satisfactory but with significant localised problems	TREND:	Declining	
PRINCIPAL VULNERABILITY:	Plant growth	NEW ENTRY?:	No	
OWNER TYPE:	Mixed, multiple owners	CONTACT:	Andy Crabb 01626 832093	
SITE NAME:	Two pillow mounds and a small area of tin streams forming part of Willings Walls Warren, Shaugh Pri	work 510 metres so or, South Hams	outh west of Ditsworthy Warren House	
DESIGNATION:	Scheduled Monument	LIST ENTRY NUMBER:	1014467	
CONDITION:	Generally satisfactory but with significant localised problems	TREND:	Declining	
PRINCIPAL VULNERABILITY:	Plant growth	NEW ENTRY?:	No	
OWNER TYPE:	Commercial company	CONTACT:	Andy Crabb 01626 832093	
SITE NAME:	Two pillow mounds and a small area of tin streams forming part of Trowlesworthy Warren, Shaugh Pr		70 metres north of Blackaton Cross,	
DESIGNATION:	Scheduled Monument	LIST ENTRY NUMBER:	1014663	
CONDITION:	Generally satisfactory but with significant localised problems	TREND:	Declining	
PRINCIPAL VULNERABILITY:	Plant growth	NEW ENTRY?:	No	
OWNER TYPE:	Mixed, multiple owners	CONTACT:	Andy Crabb 01626 832093	

- Immediate risk of further rapid deterioration or loss of fabric; no
- solution agreed. Immediate risk of further rapid deterioration or loss of fabric; solution agreed but not yet implemented.
- C Slow decay; no solution agreed.
- D Slow decay; solution agreed but not yet implemented.

 E Under repair or in fair to good repair, but no user identified; or under threat of vacancy with no obvious new user (applicable only to buildings capable of beneficial use) use).

Repair scheme in progress and (where applicable) end use or user identified; or functionally redundant buildings with new use agreed but not yet implemented.

NOTE Last year's priority category is shown in brackets (otherwise, New Entry is noted).

SITE NAME:	Two stone hut circles and an enclosure 680 metre South Hams	s ENE of Trowlesw	orthy Warren House, Shaugh Prior,
DESIGNATION:	Scheduled Monument	LIST ENTRY NUMBER:	1014615
CONDITION:	Generally satisfactory but with significant localised problems	TREND:	Declining
PRINCIPAL VULNERABILITY:	Plant growth	NEW ENTRY?:	No
OWNER TYPE:	Mixed, multiple owners	CONTACT:	Andy Crabb 01626 832093
SITE NAME:	Vermin trap 350 metres south west of Great Trow Shaugh Prior, South Hams	lesworthy Tor for	ming part of Trowlesworthy Warren,
DESIGNATION:	Scheduled Monument	LIST ENTRY NUMBER:	1014475
CONDITION:	Generally unsatisfactory with major localised problems	TREND:	Declining
PRINCIPAL VULNERABILITY:	Plant growth	NEW ENTRY?:	No
OWNER TYPE:	Mixed, multiple owners	CONTACT:	Andy Crabb 01626 832093
SITE NAME:	Vermin trap 510 metres WSW of Great Trowlesw Prior, South Hams	orthy Tor forming	part of Trowlesworthy Warren, Shau
DESIGNATION:	Scheduled Monument	LIST ENTRY NUMBER:	1014465
CONDITION:	Generally unsatisfactory with major localised problems	TREND:	Declining
PRINCIPAL VULNERABILITY:	Bracken	NEW ENTRY?:	No
OWNER TYPE:	Mixed, multiple owners	CONTACT:	Andy Crabb 01626 832093
SITE NAME:	Vermin trap 520 metres SSW of Trowlesworthy V Shaugh Prior, South Hams	Varren House form	ning part of Trowlesworthy Warren,
DESIGNATION:	Scheduled Monument	LIST ENTRY NUMBER:	1014466
CONDITION:	Generally satisfactory but with significant localised problems	TREND:	Declining
PRINCIPAL VULNERABILITY:	Plant growth	NEW ENTRY?:	No
OWNER TYPE:	Mixed, multiple owners	CONTACT:	Andy Crabb 01626 832093
SITE NAME:	Vermin trap 700 metres ENE of Trowlesworthy W Shaugh Prior, South Hams	/arren House, form	ning part of Trowlesworthy Warren,
DESIGNATION:	Scheduled Monument	LIST ENTRY NUMBER:	1014612
CONDITION:	Generally unsatisfactory with major localised problems	TREND:	Declining
PRINCIPAL VULNERABILITY:	Plant growth	NEW ENTRY?:	No
OWNER TYPE:	Mixed, multiple owners	CONTACT:	Andy Crabb 01626 832093
SITE NAME:	Vermin trap 730 metres ENE of Trowlesworthy W Shaugh Prior, South Hams	/arren House, form	ning part of Trowlesworthy Warren,
DESIGNATION:	Scheduled Monument	LIST ENTRY NUMBER:	1014613
CONDITION:	Generally satisfactory but with significant localised problems	TREND:	Declining
PRINCIPAL VULNERABILITY:	Plant growth	NEW ENTRY?:	No
	Mixed, multiple owners	CONTACT:	Andy Crabb 01626 832093

- Immediate risk of further rapid deterioration or loss of fabric; no
- B Immediate risk of further rapid deterioration or loss of fabric; solution agreed but not yet implemented.

 C Slow decay; no solution agreed.

- D Slow decay; solution agreed but F not yet implemented.

 E Under repair or in fair to good repair, but no user identified; or under threat of vacancy with no obvious new user (applicable only to buildings capable of beneficial use) use).

Repair scheme in progress and (where applicable) end use or user identified; or functionally redundant buildings with new use agreed but not yet implemented.

NOTE Last year's priority category is shown in brackets (otherwise, New Entry is noted).

ABBREVIATIONS

SITE NAME:	Vermin trap 800 metres south east of Trowleswor Warren, Shaugh Prior, South Hams	uly Trailell House	Torning part or Trowlesworthy
DESIGNATION:	Scheduled Monument	LIST ENTRY NUMBER:	1014464
CONDITION:	Generally unsatisfactory with major localised problems	TREND:	Declining
PRINCIPAL VULNERABILITY:	Plant growth	NEW ENTRY?:	No
OWNER TYPE:	Mixed, multiple owners	CONTACT:	Andy Crabb 01626 832093
SITE NAME:	Cist with a retaining kerb north west of Corringdo	on Ball, South Brent	t, South Hams
DESIGNATION:	Scheduled Monument	LIST ENTRY NUMBER:	1010180
CONDITION:	Generally satisfactory but with significant localised problems	TREND:	Declining
PRINCIPAL VULNERABILITY:	Plant growth	NEW ENTRY?:	No
OWNER TYPE:	Private	CONTACT:	Andy Crabb 01626 832093
SITE NAME:	Enclosure and hut circle north of Old Hill, South B	rent, South Hams	
DESIGNATION:	Scheduled Monument	LIST ENTRY NUMBER:	1003200
CONDITION:	Generally unsatisfactory with major localised problems	TREND:	Stable
PRINCIPAL VULNERABILITY:	Plant growth	NEW ENTRY?:	No
OWNER TYPE:	Utility	CONTACT:	Andy Crabb 01626 832093
SITE NAME:	Enclosure with hut circles and rectangular pens, so	outh of Bala Brook,	South Brent, South Hams
DESIGNATION:	Scheduled Monument	LIST ENTRY NUMBER:	1012775
CONDITION:	Generally unsatisfactory with major localised problems	TREND:	Declining
PRINCIPAL VULNERABILITY:	Plant growth	NEW ENTRY?:	No
OWNER TYPE:	Mixed, multiple owners	CONTACT:	Andy Crabb 01626 832093
SITE NAME:	Enclosure with hut circles north of Bala Brook inta	ke, South Brent, So	outh Hams
DESIGNATION:	Scheduled Monument	LIST ENTRY NUMBER:	1012776
CONDITION:	Generally unsatisfactory with major localised problems	TREND:	Declining
PRINCIPAL VULNERABILITY:	Plant growth	NEW ENTRY?:	No
OWNER TYPE:	Mixed, multiple owners	CONTACT:	Andy Crabb 01626 832093
SITE NAME:	Enclosure with hut circles north of Bala Brook inta	ke, South Brent, So	outh Hams
DESIGNATION:	Scheduled Monument	LIST ENTRY NUMBER:	1012783
CONDITION:	Generally satisfactory but with significant localised problems	TREND:	Declining
PRINCIPAL VULNERABILITY:	Plant growth	NEW ENTRY?:	No
OWNER TYPE:	Private, multiple owners	CONTACT:	Andy Crabb 01626 832093
SITE NAME:	Enclosures and hut circles at Petre's Pits Bottom, S	South Brent, South	Hams
DESIGNATION:	Scheduled Monument	LIST ENTRY NUMBER:	1004557
CONDITION:	Generally satisfactory but with significant localised problems	TREND:	Declining
PRINCIPAL VULNERABILITY:	Plant growth	NEW ENTRY?:	No
OWNER TYPE:	Mixed, multiple owners	CONTACT:	Andy Crabb 01626 832093

- Immediate risk of further rapid deterioration or loss of fabric; no
- B Immediate risk of further rapid deterioration or loss of fabric; solution agreed but not yet implemented.

 C Slow decay; no solution agreed.

- D Slow decay; solution agreed but F not yet implemented.

 E Under repair or in fair to good repair, but no user identified; or under threat of vacancy with no obvious new user (applicable only to buildings capable of beneficial use) use).

Repair scheme in progress and (where applicable) end use or user identified; or functionally redundant buildings with new use agreed but not yet implemented.

NOTE Last year's priority category is shown in brackets (otherwise, New Entry is noted).

ABBREVIATIONS

SITE NAME:	Hut circle and fields, Bishop's Mead, South Brent, S	outh Hams	
DESIGNATION:	Scheduled Monument	LIST ENTRY NUMBER:	1002537
CONDITION:	Generally satisfactory but with significant localised problems	TREND:	Declining
PRINCIPAL VULNERABILITY:	Plant growth	NEW ENTRY?:	No
OWNER TYPE:	Utility	CONTACT:	Andy Crabb 01626 832093
SITE NAME:	Hut enclosure north of Old Hill, South Brent, Sout	h Hams	
DESIGNATION:	Scheduled Monument	LIST ENTRY NUMBER:	1002664
CONDITION:	Generally satisfactory but with significant localised problems	TREND:	Declining
PRINCIPAL VULNERABILITY:	Plant growth	NEW ENTRY?:	No
OWNER TYPE:	Mixed, multiple owners	CONTACT:	Andy Crabb 01626 832093
SITE NAME:	One of several stone hut circles north of Corringd	on Ball, South Bren	nt, South Hams
DESIGNATION:	Scheduled Monument	LIST ENTRY NUMBER:	1010202
CONDITION:	Generally satisfactory but with significant localised problems	TREND:	Declining
PRINCIPAL VULNERABILITY:	Plant growth	NEW ENTRY?:	No
OWNER TYPE:	Private	CONTACT:	Andy Crabb 01626 832093
SITE NAME:	Three enclosed hut groups, Black Tor, Shipley Brid	lge, South Brent, Sc	outh Hams
DESIGNATION:	Scheduled Monument	LIST ENTRY NUMBER:	1002505
CONDITION:	Generally satisfactory but with significant localised problems	TREND:	Declining
PRINCIPAL VULNERABILITY:	Plant growth	NEW ENTRY?:	No
OWNER TYPE:	Utility	CONTACT:	Andy Crabb 01626 832093
SITE NAME:	Two conjoined huts between two enclosures north	h of Bala Brook inta	ake, South Brent, South Hams
Designation:	Scheduled Monument	LIST ENTRY NUMBER:	1012778
CONDITION:	Generally unsatisfactory with major localised problems	TREND:	Declining
PRINCIPAL VULNERABILITY:	Plant growth	NEW ENTRY?:	No
OWNER TYPE:	Private, multiple owners	CONTACT:	Andy Crabb 01626 832093
SITE NAME:	Two hut circles on the right bank of Red Brook, So	outh Brent, South H	Hams
DESIGNATION:	Scheduled Monument	LIST ENTRY NUMBER:	1013035
CONDITION:	Generally unsatisfactory with major localised problems	TREND:	Declining
PRINCIPAL VULNERABILITY:	Plant growth	NEW ENTRY?:	No
OWNER TYPE:	Private, multiple owners	CONTACT:	Andy Crabb 01626 832093
SITE NAME:	Enclosure with hut circles north of Scad Brook, Ug	borough, South Ha	nms
DESIGNATION:	Scheduled Monument	LIST ENTRY NUMBER:	1012485
CONDITION:	Generally unsatisfactory with major localised problems	TREND:	Declining
PRINCIPAL VULNERABILITY:	Plant growth	NEW ENTRY?:	No
OWNER TYPE:	Private, multiple owners	CONTACT:	Andy Crabb 01626 832093

- C Slow decay; no solution agreed.
- Immediate risk of further rapid deterioration or loss of fabric; no solution agreed. Immediate risk of further rapid deterioration or loss of fabric; solution agreed but not yet implemented.

 D Slow decay; solution agreed but F not yet implemented. Under repair or in fair to good repair, but no user identified; or under threat of vacancy with no obvious new user (applicable only to buildings capable of beneficial like). use).
 - Repair scheme in progress and (where applicable) end use or user identified; or functionally redundant buildings with new use agreed but not yet implemented.

NOTE Last year's priority category is shown in brackets (otherwise, New Entry is noted).

ABBREVIATIONS

STENAME One of a number of cairns at Black Pool, Ugborough, South Hams Scheduled Monument DECENSION Scheduled Monument ONNERTHY Plant growth ONNERTHY Phate, multiple owners ONNERTHY ONNERTHY ONNERTHY ONNERTHY Phate, multiple owners ONNERTHY	HERITAGE AT RISK 2016 / SOU	JTH WEST / DARTMOOR (NP)		
Generally unsatisfactory with major localised problems PRENCIPAL MUNERABILITY: Plant growth Private, multiple owners One of a number of cairns at Black Pool, Ugborough, South Hams DISCRALION Scheduled Monument Generally unsatisfactory with major localised problems PRENCIPAL WULKEABILITY: Plant growth Private, multiple owners One of a number of cairns at Black Pool, Ugborough, South Hams DISCRALION Scheduled Monument Generally unsatisfactory with major localised problems PRENCIPAL WULKEABILITY: Private, multiple owners Stone alignment and cairn south east of Western Beacon, Ugborough, South Hams DISCRALION Scheduled Monument Scheduled Monument Generally satisfactory but with significant localised problems PRENCIPAL WULKEABILITY: Private, multiple owners CONTACT: Andy Crabb 01626 832093 PRENCIPAL WULKEABILITY: Plant growth NEW ONTER: No OWNER TYPE: Private, multiple owners CONTACT: Andy Crabb 01626 832093 PRENCIPAL WULKEABILITY: Plant growth NEW ONTER: Private, multiple owners CONTACT: Andy Crabb 01626 832093 PRENCIPAL WULKEABILITY: Private, multiple owners CONTACT: Andy Crabb 01626 832093 PRENCIPAL WULKEABILITY: Private, multiple owners CONTACT: Andy Crabb 01626 832093 PRENCIPAL WULKEABILITY: Private, multiple owners CONTACT: Andy Crabb 01626 832093 PRENCIPAL WULKEABILITY: Private CONTACT: Andy Crabb 01626 832093 PRENCIPAL WULKEABILITY: Private Private Scheduled Monument LET ENTRY NUMBER: LOCALIDER PRIVATE P	SITE NAME:	One of a number of cairns at Black Pool, Ugborou	gh, South Hams	
Plant growth Private, multiple owners One of a number of cairns at Black Pool, Ugborough, South Hams CERRATION Scheduled Monument DETERMENTATION Scheduled Monument DETERMENTATION CENTRACT: Andy Crabb 01626 832093 Declining PRINCIPLY VALUE ANABUTY: Plant growth Private, multiple owners CONTACT: Andy Crabb 01626 832093 STENAME Stone alignment and cairn south east of Western Beacon, Ugborough, South Hams CERRATION Scheduled Monument UST ENTRY NUMBER LOT CONTACT: Andy Crabb 01626 832093 STENAME Stone alignment and cairn south east of Western Beacon, Ugborough, South Hams CERRATION Scheduled Monument UST ENTRY NUMBER LOT CONTACT: Andy Crabb 01626 832093 STENAME Scheduled Monument UST ENTRY NUMBER LOT CONTACT: Plant growth No NOTHITY: No OVERNALTH: Private, multiple owners CONTACT: Andy Crabb 01626 832093 TRENDIACT: CONTACT: Andy Crabb 01626 832093 TRENDIACT: AND CONTACT: AND CRABBER AND CRABBER Declining TRENDIACT: AND CRABBER TRENDIACT: AND CRABB	DESIGNATION:	Scheduled Monument	LIST ENTRY NUMBER:	1012285
OWNER TYPE One of a number of cairns at Black Pool, Ugborough, South Hams DESCANTION: Scheduled Monument DESCANTION: Scheduled Monument DESCANTION: Scheduled Monument DESCANTION: DESCANT	CONDITION:		TREND:	Declining
One of a number of cairns at Black Pool, Ugborough, South Hams DEAGNATION: Scheduled Monument IST ENTER NAME: 1012232 CONDITION: Generally unsatisfactory with major localised problems RENAME: Private, multiple owners Stename: Stone alignment and cairn south east of Western Beacon, Ugborough, South Hams DEAGNATION: Scheduled Monument Stename: Stone alignment and cairn south east of Western Beacon, Ugborough, South Hams DEAGNATION: Scheduled Monument Stename: Stone alignment and cairn south east of Western Beacon, Ugborough, South Hams DEAGNATION: Scheduled Monument Scheduled Monument Scheduled Monument Scheduled Monument Scheduled Monument Western Parko: Declining Private, multiple owners CONTACT: Andy Crabb 01626 832093 STENAME: Hut circles and fields on Buckland Common, Buckland in the Moor, Teignbridge DEAGNATION: Scheduled Monument Scheduled Monument Scheduled Monument Scheduled Monument Scheduled Monument Scheduled Monument Western Name: Declining Private CONNACT: Andy Crabb 01626 832093 STENAME: Hut circles and fields on Buckland Common, Buckland in the Moor, Teignbridge DEAGNATION: Scheduled Monument Scheduled Monumen	PRINCIPAL VULNERABILITY:	Plant growth	NEW ENTRY?:	No
CONDITION Scheduled Monument	OWNER TYPE:	Private, multiple owners	CONTACT:	Andy Crabb 01626 832093
Generally unsatisfactory with major localised problems PRINCIPAL VILLIERABILITY: Plant growth PRIVATE, multiple owners Stone alignment and cairn south east of Western Beacon, Ugborough, South Hams DESIGNATION Scheduled Monument Scheduled Monument CONTACT: Andy Crabb 01626 832093 STENAME: Stone alignment and cairn south east of Western Beacon, Ugborough, South Hams DESIGNATION Scheduled Monument Scheduled Monument Selection of Private, multiple owners CONTACT: Declining PRINCIPAL VILLIERABILITY: No OWNER TYPE Private, multiple owners CONTACT: Andy Crabb 01626 832093 STENAME: Hut circles and fields on Buckland Common, Buckland in the Moor, Teignbridge DESIGNATION Scheduled Monument Scheduled Monument Scheduled Monument STENAME: Declining PRINCIPAL VILLIERABILITY: No OWNER TYPE Private CONTACT: Andy Crabb 01626 832093 STENAME: Cairn 240 metres north of Crownley Parks, Ilsington, Teignbridge DESIGNATION Scheduled Monument Scrub/Tree Other not for profit group CONTACT: Andy Crabb 01626 832093 STENAME: Pound north east of Holwell Tor, Ilsington, Teignbridge DESIGNATION: Scheduled Monument Scheduled	SITE NAME:	One of a number of cairns at Black Pool, Ugborou	gh, South Hams	
PRINCIPLE VULNERABILITY: Plant growth PRINCIPLE VULNERABILITY: Private, multiple owners CONTACT: Andy Crabb 01626 832093 PRINCIPLE VULNERABILITY: Private, multiple owners CONTACT: Andy Crabb 01626 832093 PRINCIPLE VULNERABILITY: Private, multiple owners CONDITION: Generally unsatisfactory with major localised problems PRINCIPLE VULNERABILITY: Private Private CONTACT: Andy Crabb 01626 832093 PRINCIPLE VULNERABILITY: No CONTACT: Andy Crabb 01626 832093 PRINCIPLE VULNERABILITY: Private Pound north east of Holwell Tor, Ilsington, Teignbridge PRINCIPLE VULNERABILITY: Private Pound north east of Holwell Tor, Ilsington, Teignbridge PRINCIPLE VULNERABILITY: Private Pound north east of Holwell Tor, Ilsington, Teignbridge PRINCIPLE VULNERABILITY: Private Pound north east of Holwell Tor, Ilsington, Teignbridge PRINCIPLE VULNERABILITY: Private Pound north east of Holwell Tor, Ilsington, Teignbridge PRINCIPLE VULNERABILITY: Private Pound north east of Holwell Tor, Ilsington, Teignbridge PRINCIPLE VULNERABILITY: Private Pound north east of Holwell Tor, Ilsington, Teignbridge PRINCIPLE VULNERABILITY: Private Pound north east of Holwell Tor, Ilsington, Teignbridge Private	DESIGNATION:	Scheduled Monument	LIST ENTRY NUMBER:	1012232
OWNER TITE Private, multiple owners Stone alignment and cairn south east of Western Beacon, Ugborough, South Hams DESIGNATION Scheduled Monument DESIGNATION Scheduled Monument DESIGNATION Generally satisfactory but with significant localised problems Private, multiple owners CONTACT: Andy Crabb 01626 832093 Private, multiple owners CONTACT: Andy Crabb 01626 832093 STEENAME Hut circles and fields on Buckland Common, Buckland in the Moor, Teignbridge DESIGNATION Scheduled Monument DESIGNATION Scheduled Monument CONTACT: Plant growth Scheduled Monument Designatione CONTACT: Private CONTACT: Andy Crabb 01626 832093 PRINCIPAL VUINERABILITY: Plant growth New ENTRY: No CONTACT: Andy Crabb 01626 832093 STEENAME Cairn 240 metres north of Crownley Parks, Ilsington, Teignbridge DESIGNATION Scheduled Monument CONDITION: Generally satisfactory but with significant localised problems PRINCIPAL VUINERABILITY: Scheduled Monument CONDITION: Generally satisfactory but with significant localised problems PRINCIPAL VUINERABILITY: Scheduled Monument CONDITION: Generally satisfactory with major localised problems PRINCIPAL VUINERABILITY: Pound north east of Holwell Tor, Ilsington, Teignbridge DESIGNATION: Scheduled Monument EST ENTRY NUMBER: 1002530 Generally unsatisfactory with major localised problems PRINCIPAL VUINERABILITY: Plant growth NEW ENTRY: No OWNER TYPE DESIGNATION: Scheduled Monument LET ENTRY NUMBER: 1002530 TREND: Declining PRINCIPAL VUINERABILITY: Plant growth NEW ENTRY: No OWNER TYPE Local authority Scheduled Monument LET ENTRY NUMBER: 1002531 TREND: Declining PRINCIPAL VUINERABILITY: Plant growth NEW ENTRY: No OWNER TYPE Declining PRINCIPAL VUINERABILITY: Plant growth NEW ENTRY: No OWNER TYPE DESIGNATION: Scheduled Monument LET ENTRY NUMBER: 1002531 TREND: Declining PRINCIPAL VUINERABILITY: Plant growth NEW ENTRY: No OWNER TYPE: Declining PRINCIPAL VUINERABILITY: PLANT TREND: Declining PRINCIPAL VUINERABILITY: P	CONDITION:		TREND:	Declining
Stename: Stename: Stone alignment and cairn south east of Western Beacon, Ugborough, South Hams DESIGNATION Scheduled Monument LIST ENTRY NUMBER: 1017604 CONDITION: Generally satisfactory but with significant localised problems PRENCIPAL VULNERABILITY: Plant growth New Interest and fields on Buckland Common, Buckland in the Moor, Teignbridge DESIGNATION: Scheduled Monument LIST ENTRY NUMBER: 1004589 CONDITION: Generally unsatisfactory with major localised problems PRENCIPAL VULNERABILITY: Plant growth New ENTRY: No OWNER TYPE: Private Contact: Andy Crabb 01626 832093 STE NAME: Cairn 240 metres north of Crownley Parks, Ilsington, Teignbridge DESIGNATION: Scheduled Monument LIST ENTRY NUMBER: 1019588 STE NAME: Cairn 240 metres north of Crownley Parks, Ilsington, Teignbridge DESIGNATION: Scheduled Monument LIST ENTRY NUMBER: 1019588 STE NAME: Cairn 240 metres north of Crownley Parks, Ilsington, Teignbridge DESIGNATION: Scheduled Monument LIST ENTRY NUMBER: 1019588 STE NAME: CONDITION: Generally satisfactory but with significant localised problems PRENCIPAL VULNERABILITY: No OWNER TYPE: Other not for profit group CONTACT: Andy Crabb 01626 832093 STE NAME: Pound north east of Holwell Tor, Ilsington, Teignbridge DESIGNATION: Scheduled Monument LIST ENTRY NUMBER: 1002530 CONDITION: Generally unsatisfactory with major localised problems PRENCIPAL VULNERABILITY: Plant growth NEW ENTRY: No CONTACT: Andy Crabb 01626 832093 STE NAME: Scheduled Monument LIST ENTRY NUMBER: 1002530 CONDITION: Generally unsatisfactory with major localised problems PRENCIPAL VULNERABILITY: Plant growth NEW ENTRY: No CONTACT: Andy Crabb 01626 832093 STE NAME: Settlement on Smallacombe Rocks, Ilsington, Teignbridge DESIGNATION: Scheduled Monument LIST ENTRY NUMBER: 1002531 TREND: Declining PRENCIPAL VULNERABILITY: Plant growth With significant localised problems PRENCIPAL VULNERABILITY: Plant growth New ENTRY: No	PRINCIPAL VULNERABILITY:	Plant growth	NEW ENTRY?:	No
Scheduled Monument Generally satisfactory but with significant localised problems PRINCIPAL VULNERABILITY: Plant growth Hut circles and fields on Buckland Common, Buckland in the Moor, Teignbridge DESIGNATION: Scheduled Monument Generally unsatisfactory with major localised problems Private. Private Monument Generally unsatisfactory with major localised problems Private Private CONTACT: Andy Crabb 01626 832093 TREND: Declining RINICIPAL VULNERABILITY: Plant growth NEW ENTRY: NUMBER: 1004589 CONTACT: Andy Crabb 01626 832093 SITE NAME: Cairn 240 metres north of Crownley Parks, Ilsington, Teignbridge DESIGNATION: Scheduled Monument UST ENTRY NUMBER: 1019588 CONDITION: Generally satisfactory but with significant localised problems PRINCIPAL VULNERABILITY: No OWNER TYPE: Other not for profit group CONTACT: Andy Crabb 01626 832093 TREND: Declining PRINCIPAL VULNERABILITY: No OWNER TYPE: Other not for profit group CONTACT: Andy Crabb 01626 832093 SITE NAME: Pound north east of Holwell Tor, Ilsington, Teignbridge DESIGNATION: Scheduled Monument UST ENTRY NUMBER: 1002530 CONDITION: Generally unsatisfactory with major localised problems PRINCIPAL VULNERABILITY: Plant growth NEW ENTRY: No OWNER TYPE: No OWNER TYPE: No CONTACT: Andy Crabb 01626 832093 SITE NAME: Pound north east of Holwell Tor, Ilsington, Teignbridge DESIGNATION: Scheduled Monument UST ENTRY NUMBER: 1002530 CONDITION: Generally unsatisfactory with major localised problems PRINCIPAL VULNERABILITY: Plant growth NEW ENTRY: No OWNER TYPE: No CONTACT: Andy Crabb 01626 832093 SITE NAME: Settlement on Smallacombe Rocks, Ilsington, Teignbridge DESIGNATION: Scheduled Monument UST ENTRY NUMBER: 1002531 TREND: Declining PRINCIPAL VULNERABILITY: Plant growth NEW ENTRY: No DESIGNATION: Scheduled Monument UST ENTRY NUMBER: 1002531 TREND: Declining PRINCIPAL VULNERABILITY: Plant growth NEW ENTRY: No	OWNER TYPE:	Private, multiple owners	CONTACT:	Andy Crabb 01626 832093
Generally satisfactory but with significant localised problems Plant growth NEW ENTRY: No OWNER TYPE: Private, multiple owners CONTACT: Andy Crabb 01626 832093 STEENAME: Hut circles and fields on Buckland Common, Buckland in the Moor, Teignbridge DESIGNATION: Scheduled Monument LISTENTRY NUMBER: 1004589 CONDITION: Generally unsatisfactory with major localised problems PRINCIPAL VULNERABILITY: Plant growth NEW ENTRY: No OWNER TYPE: Private CONTACT: Andy Crabb 01626 832093 STEENAME: Cairn 240 metres north of Crownley Parks, Ilsington, Teignbridge DESIGNATION: Scheduled Monument LISTENTRY NUMBER: 1019588 CONDITION: Generally satisfactory but with significant localised problems PRINCIPAL VULNERABILITY: No OWNER TYPE: Other not for profit group CONTACT: Andy Crabb 01626 832093 STEENAME: Pound north east of Holwell Tor, Ilsington, Teignbridge DESIGNATION: Scheduled Monument LISTENTRY NUMBER: 1002530 CONDITION: Generally unsatisfactory with major localised problems POUNDER TYPE: Other not for profit group CONTACT: Andy Crabb 01626 832093 STEENAME: Pound north east of Holwell Tor, Ilsington, Teignbridge DESIGNATION: Scheduled Monument LISTENTRY NUMBER: 1002530 CONDITION: Generally unsatisfactory with major localised problems PRINCIPAL VULNERABILITY: Plant growth NEW ENTRY: No OWNER TYPE: Local authority CONTACT: Andy Crabb 01626 832093 STEENAME: Settlement on Smallacombe Rocks, Ilsington, Teignbridge DESIGNATION: Scheduled Monument LISTENTRY NUMBER: 1002531 DESIGNATION: Sche	SITE NAME:	Stone alignment and cairn south east of Western E	Beacon, Ugborough	, South Hams
PRINCIPAL VULNERABILITY: Plant growth Private, multiple owners Private Private, multiple owners Private	DESIGNATION:	Scheduled Monument	LIST ENTRY NUMBER:	1017604
OWNER TYPE Private, multiple owners CONTACT: Andy Crabb 01626 832093 SITE NAME: Hut circles and fields on Buckland Common, Buckland in the Moor, Teignbridge DESIGNATION: Scheduled Monument DESIGNATION: Scheduled Monument DESIGNATION: Scheduled Monument DESIGNATION: Scheduled Monument DESIGNATION: Declining PRINCIPAL VULNERABILITY: Plant growth DESIGNATION: Private CONTACT: Andy Crabb 01626 832093 SITE NAME: Cairn 240 metres north of Crownley Parks, Ilsington, Teignbridge DESIGNATION: Scheduled Monument DESIGNATION: Scheduled Monument DESIGNATION: Scheduled Monument DESIGNATION: Scrub/tree growth DESIGNATION: Scrub/tree growth DESIGNATION: Scrub/tree growth DESIGNATION: Scheduled Monument DESIGNATION: Declining DESIGNATION: Scheduled Monument DESIGNATION: Declining DESIGNATION: Scheduled Monument DESIGNATION: Scheduled Monument DESIGNATION: Scheduled Monument DESIGNATION: Declining DESIGNATION: Scheduled Monument DESIGNATION: Declining DESIGNATIO	CONDITION:		TREND:	Declining
Hut circles and fields on Buckland Common, Buckland in the Moor, Teignbridge DESIGNATION: Scheduled Monument UST ENTRY NUMBER: 1004589 CONDITION: Generally unsatisfactory with major localised problems PRINCIPAL VULNERABILITY: Plant growth NEW ENTRY: No OWNER TYPE: Private CONTACT: Andy Crabb 01626 832093 SITE NAME: Cairn 240 metres north of Crownley Parks, Ilsington, Teignbridge DESIGNATION: Scheduled Monument UST ENTRY NUMBER: 1019588 CONDITION: Generally satisfactory but with significant localised problems PRINCIPAL VULNERABILITY: Scrub/tree growth NEW ENTRY: No OWNER TYPE: Other not for profit group CONTACT: Andy Crabb 01626 832093 SITE NAME: Pound north east of Holwell Tor, Ilsington, Teignbridge DESIGNATION: Scheduled Monument UST ENTRY NUMBER: 1002530 Generally unsatisfactory with major localised problems PRINCIPAL VULNERABILITY: No OWNER TYPE: Local authority CONTACT: Andy Crabb 01626 832093 SITE NAME: Settlement on Smallacombe Rocks, Ilsington, Teignbridge DESIGNATION: Scheduled Monument UST ENTRY NUMBER: 1002531 SITE NAME: Settlement on Smallacombe Rocks, Ilsington, Teignbridge DESIGNATION: Scheduled Monument UST ENTRY NUMBER: 1002531 Generally satisfactory but with significant localised problems PRINCIPAL VULNERABILITY: Plant growth UST ENTRY NUMBER: 1002531 CONDITION: Scheduled Monument UST ENTRY NUMBER: 1002531 CONDITION: Plant growth UST ENTRY: No	PRINCIPAL VULNERABILITY:	Plant growth	NEW ENTRY?:	No
Designation: Scheduled Monument LIST ENTRY NUMBER: 1004589 CONDITION: Generally unsatisfactory with major localised problems PRINCIPAL VULNERABILITY: Plant growth Private Contact: Andy Crabb 01626 832093 SITE NAME: Cairn 240 metres north of Crownley Parks, Ilsington, Teignbridge DESIGNATION: Scheduled Monument LIST ENTRY NUMBER: 1019588 CONDITION: Generally satisfactory but with significant localised problems PRINCIPAL VULNERABILITY: Scrub/tree growth NEW ENTRY: No OWNER TYPE: Other not for profit group CONTACT: Andy Crabb 01626 832093 SITE NAME: Pound north east of Holwell Tor, Ilsington, Teignbridge DESIGNATION: Scheduled Monument LIST ENTRY NUMBER: 1002530 CONDITION: Generally unsatisfactory with major localised problems PRINCIPAL VULNERABILITY: No OWNER TYPE: Local authority REND: ONTACT: Andy Crabb 01626 832093 SITE NAME: Plant growth NEW ENTRY: No OWNER TYPE: Local authority Local authority CONTACT: Andy Crabb 01626 832093 SITE NAME: Settlement on Smallacombe Rocks, Ilsington, Teignbridge DESIGNATION: Scheduled Monument LIST ENTRY NUMBER: 1002531 CONDITION: Plant growth LIST ENTRY NUMBER: 1002531 CONDITION: Plant growth LIST ENTRY NUMBER: No	OWNER TYPE:	Private, multiple owners	CONTACT:	Andy Crabb 01626 832093
Generally unsatisfactory with major localised problems PRINCIPAL VULNERABILITY: Plant growth NEW ENTRY: No OWNER TYPE: Private Cairn 240 metres north of Crownley Parks, Ilsington, Teignbridge DESIGNATION: Scheduled Monument CONDITION: Generally satisfactory but with significant localised problems PRINCIPAL VULNERABILITY: Scrub/tree growth OWNER TYPE: Other not for profit group CONDITION: Scheduled Monument LIST ENTRY NUMBER: 1019588 Declining PRINCIPAL VULNERABILITY: No OWNER TYPE: Other not for profit group CONTACT: Andy Crabb 01626 832093 SITE NAME: Pound north east of Holwell Tor, Ilsington, Teignbridge DESIGNATION: Scheduled Monument LIST ENTRY NUMBER: 1002530 CONDITION: Generally unsatisfactory with major localised problems PRINCIPAL VULNERABILITY: Plant growth NEW ENTRY: No OWNER TYPE: Local authority CONTACT: Andy Crabb 01626 832093 SITE NAME: Settlement on Smallacombe Rocks, Ilsington, Teignbridge DESIGNATION: Scheduled Monument LIST ENTRY NUMBER: 1002531 TREND: Declining PRINCIPAL VULNERABILITY: No Andy Crabb 01626 832093 SITE NAME: Settlement on Smallacombe Rocks, Ilsington, Teignbridge DESIGNATION: Scheduled Monument LIST ENTRY NUMBER: 1002531 CONDITION: Scheduled Monument LIST ENTRY NUMBER: 1002531 CONDITION: Scheduled Monument LIST ENTRY NUMBER: 1002531 TREND: Declining PRINCIPAL VULNERABILITY: Plant growth with significant localised problems PRINCIPAL VULNERABILITY: Plant growth NEW ENTRY: No	SITE NAME:	Hut circles and fields on Buckland Common, Buckl	and in the Moor, T	eignbridge
PRINCIPAL VULNERABILITY: Plant growth New Entry?: No OWNER TYPE: Private Cairn 240 metres north of Crownley Parks, Ilsington, Teignbridge DESIGNATION: Scheduled Monument CONTACT: Andy Crabb 01626 832093 STE NAME: Cairn 240 metres north of Crownley Parks, Ilsington, Teignbridge DESIGNATION: Scheduled Monument CONDITION: Generally satisfactory but with significant localised problems PRINCIPAL VULNERABILITY: Scrub/tree growth NEW ENTRY?: No OWNER TYPE: Other not for profit group CONTACT: Andy Crabb 01626 832093 STE NAME: Pound north east of Holwell Tor, Ilsington, Teignbridge DESIGNATION: Scheduled Monument LIST ENTRY NUMBER: 1002530 CONDITION: Generally unsatisfactory with major localised problems PRINCIPAL VULNERABILITY: No OWNER TYPE: Local authority CONTACT: Andy Crabb 01626 832093 STE NAME: Settlement on Smallacombe Rocks, Ilsington, Teignbridge DESIGNATION: Scheduled Monument LIST ENTRY NUMBER: 1002531 CONDITION: Generally satisfactory but with significant localised problems STE NAME: Settlement on Smallacombe Rocks, Ilsington, Teignbridge DESIGNATION: Scheduled Monument LIST ENTRY NUMBER: 1002531 CONDITION: Generally satisfactory but with significant localised problems PRINCIPAL VULNERABILITY: Plant growth NEW ENTRY: No Declining	DESIGNATION:	Scheduled Monument	LIST ENTRY NUMBER:	1004589
OWNER TYPE: Private CONTACT: Andy Crabb 01626 832093 SITE NAME: Cairn 240 metres north of Crownley Parks, Ilsington, Teignbridge DESIGNATION: Scheduled Monument LIST ENTRY NUMBER: 1019588 CONDITION: Generally satisfactory but with significant localised problems PRINCIPAL VULNERABILITY: Scrub/tree growth NEW ENTRY?: No OWNER TYPE: Other not for profit group CONTACT: Andy Crabb 01626 832093 SITE NAME: Pound north east of Holwell Tor, Ilsington, Teignbridge DESIGNATION: Scheduled Monument LIST ENTRY NUMBER: 1002530 CONDITION: Generally unsatisfactory with major localised problems PRINCIPAL VULNERABILITY: Plant growth NEW ENTRY?: No OWNER TYPE: Local authority CONTACT: Andy Crabb 01626 832093 SITE NAME: Settlement on Smallacombe Rocks, Ilsington, Teignbridge DESIGNATION: Scheduled Monument LIST ENTRY NUMBER: 1002531 SITE NAME: Settlement on Smallacombe Rocks, Ilsington, Teignbridge DESIGNATION: Scheduled Monument LIST ENTRY NUMBER: 1002531 CONDITION: Generally satisfactory but with significant localised problems PRINCIPAL VULNERABILITY: Plant growth NEW ENTRY?: No PRINCIPAL VULNERABILITY: Plant growth NEW ENTRY?: No NEW ENTRY: No	CONDITION:		TREND:	Declining
DESIGNATION: Scheduled Monument LIST ENTRY NUMBER: 1019588 CONDITION: Generally satisfactory but with significant localised problems PRINCIPAL VULNERABILITY: Scrub/tree growth New ENTRY?: No OWNER TYPE: Other not for profit group CONTACT: Andy Crabb 01626 832093 SITE NAME: Pound north east of Holwell Tor, Ilsington, Teignbridge DESIGNATION: Scheduled Monument LIST ENTRY NUMBER: 1002530 CONDITION: Generally unsatisfactory with major localised problems PRINCIPAL VULNERABILITY: Plant growth NEW ENTRY?: No OWNER TYPE: Local authority CONTACT: Andy Crabb 01626 832093 SITE NAME: Settlement on Smallacombe Rocks, Ilsington, Teignbridge DESIGNATION: Scheduled Monument LIST ENTRY NUMBER: 1002530 CONDITION: Generally unsatisfactory with major localised problems SITE NAME: Settlement on Smallacombe Rocks, Ilsington, Teignbridge DESIGNATION: Scheduled Monument LIST ENTRY NUMBER: 1002531 CONDITION: Generally satisfactory but with significant localised problems PRINCIPAL VULNERABILITY: Plant growth NEW ENTRY?: No Declining PRINCIPAL VULNERABILITY: Plant growth NEW ENTRY?: No	PRINCIPAL VULNERABILITY:	Plant growth	NEW ENTRY?:	No
DESIGNATION: Scheduled Monument LIST ENTRY NUMBER: 1019588 CONDITION: Generally satisfactory but with significant localised problems PRINCIPAL VULNERABILITY: Scrub/tree growth Other not for profit group Other not for profit group DESIGNATION: Scheduled Monument CONTACT: Andy Crabb 01626 832093 STE NAME: Pound north east of Holwell Tor, Ilsington, Teignbridge DESIGNATION: Scheduled Monument CONDITION: Generally unsatisfactory with major localised problems PRINCIPAL VULNERABILITY: Plant growth Local authority DESIGNATION: Settlement on Smallacombe Rocks, Ilsington, Teignbridge DESIGNATION: Scheduled Monument LUST ENTRY NUMBER: No CONTACT: Andy Crabb 01626 832093 STE NAME: Settlement on Smallacombe Rocks, Ilsington, Teignbridge DESIGNATION: Scheduled Monument LUST ENTRY NUMBER: 1002531 CONDITION: Generally satisfactory but with significant localised problems PRINCIPAL VULNERABILITY: Declining PRINCIPAL VULNERABILITY: Plant growth New ENTRY: Declining PRINCIPAL VULNERABILITY: Declining PRINCIPAL VULNERABILITY: Plant growth New ENTRY: No	OWNER TYPE:	Private	CONTACT:	Andy Crabb 01626 832093
Generally satisfactory but with significant localised problems Scrub/tree growth Other not for profit group Induction Other not for profit group Other not for profit group Other not for profit group Induction Other entry: No Other not for profit group No Other not for profit group Induction Other not for profit group Induction Other not for profit group Induction Induction Other entry: No Other not for profit group Induction Induction Other entry: No Other not for profit group Induction	SITE NAME:	Cairn 240 metres north of Crownley Parks, llsingt	on, Teignbridge	
problems PRINCIPAL VULNERABILITY: Scrub/tree growth Other not for profit group Other not for profit group Pound north east of Holwell Tor, Ilsington, Teignbridge DESIGNATION: Scheduled Monument CONDITION: Generally unsatisfactory with major localised problems PRINCIPAL VULNERABILITY: Plant growth Local authority Declining Pound north east of Holwell Tor, Ilsington, Teignbridge LIST ENTRY NUMBER: I 002530 TREND: Declining Pound north east of Holwell Tor, Ilsington, Teignbridge DESIGNATION: CONDITION: CONDITION: Declining PRINCIPAL VULNERABILITY: Declining POUNDER TYPE: Local authority CONTACT: Andy Crabb 01626 832093 STE NAME: Settlement on Smallacombe Rocks, Ilsington, Teignbridge DESIGNATION: Scheduled Monument LIST ENTRY NUMBER: I 002531 CONDITION: Generally satisfactory but with significant localised problems PRINCIPAL VULNERABILITY: Plant growth NEW ENTRY?: No	DESIGNATION:	Scheduled Monument	LIST ENTRY NUMBER:	1019588
Other not for profit group CONTACT: Andy Crabb 01626 832093 SITE NAME: Pound north east of Holwell Tor, Ilsington, Teignbridge DESIGNATION: Scheduled Monument LIST ENTRY NUMBER: 1002530 CONDITION: Generally unsatisfactory with major localised problems PRINCIPAL VULNERABILITY: Plant growth NEW ENTRY?: No OWNER TYPE: Local authority CONTACT: Andy Crabb 01626 832093 SITE NAME: Settlement on Smallacombe Rocks, Ilsington, Teignbridge DESIGNATION: Scheduled Monument LIST ENTRY NUMBER: 1002531 CONDITION: Generally satisfactory but with significant localised problems PRINCIPAL VULNERABILITY: Plant growth NEW ENTRY?: No	CONDITION:		TREND:	Declining
Pound north east of Holwell Tor, Ilsington, Teignbridge DESIGNATION: Scheduled Monument LIST ENTRY NUMBER: 1002530 CONDITION: Generally unsatisfactory with major localised problems PRINCIPAL VULNERABILITY: Plant growth Local authority Settlement on Smallacombe Rocks, Ilsington, Teignbridge DESIGNATION: Scheduled Monument LIST ENTRY NUMBER: 1002531 CONDITION: Generally satisfactory but with significant localised problems PRINCIPAL VULNERABILITY: No Declining TREND: Declining Declining NEW ENTRY: No	PRINCIPAL VULNERABILITY:	Scrub/tree growth	NEW ENTRY?:	No
DESIGNATION: Scheduled Monument LIST ENTRY NUMBER: 1002530 CONDITION: Generally unsatisfactory with major localised problems PRINCIPAL VULNERABILITY: Plant growth Local authority No CONTACT: Andy Crabb 01626 832093 SITE NAME: Settlement on Smallacombe Rocks, Ilsington, Teignbridge DESIGNATION: Scheduled Monument LIST ENTRY NUMBER: 100253 I CONDITION: Generally satisfactory but with significant localised problems PRINCIPAL VULNERABILITY: Plant growth New ENTRY?: No	OWNER TYPE:	Other not for profit group	CONTACT:	Andy Crabb 01626 832093
Generally unsatisfactory with major localised problems PRINCIPAL VULNERABILITY: Plant growth Local authority Settlement on Smallacombe Rocks, Ilsington, Teignbridge Designation: Scheduled Monument Generally satisfactory but with significant localised problems PRINCIPAL VULNERABILITY: Plant growth No Declining Declining No No No No Declining No No No No No No No Declining No No No No No No No No No N	SITE NAME:	Pound north east of Holwell Tor, Ilsington, Teignb	ridge	
problems PRINCIPAL VULNERABILITY: Plant growth New Entry?: No CONTACT: Andy Crabb 01626 832093 SITE NAME: Settlement on Smallacombe Rocks, Ilsington, Teignbridge DESIGNATION: Scheduled Monument LIST ENTRY NUMBER: 100253 I CONDITION: Generally satisfactory but with significant localised problems PRINCIPAL VULNERABILITY: Plant growth New Entry?: No	DESIGNATION:	Scheduled Monument	LIST ENTRY NUMBER:	1002530
Local authority Settlement on Smallacombe Rocks, Ilsington, Teignbridge DESIGNATION: Scheduled Monument CONTACT: Andy Crabb 01626 832093 LIST ENTRY NUMBER: 1002531 Generally satisfactory but with significant localised problems PRINCIPAL VULNERABILITY: Plant growth CONTACT: Andy Crabb 01626 832093 Andy Crabb 01626 832093	CONDITION:		TREND:	Declining
SITE NAME: Settlement on Smallacombe Rocks, Ilsington, Teignbridge DESIGNATION: Scheduled Monument LIST ENTRY NUMBER: 100253 CONDITION: Generally satisfactory but with significant localised problems PRINCIPAL VULNERABILITY: Plant growth New Entry: No	PRINCIPAL VULNERABILITY:	Plant growth	NEW ENTRY?:	No
DESIGNATION: Scheduled Monument LIST ENTRY NUMBER: 1002531 CONDITION: Generally satisfactory but with significant localised problems PRINCIPAL VULNERABILITY: Plant growth LIST ENTRY NUMBER: 1002531 TREND: Declining New ENTRY?: No	OWNER TYPE:	Local authority	CONTACT:	Andy Crabb 01626 832093
Generally satisfactory but with significant localised problems PRINCIPAL VULNERABILITY: Plant growth Generally satisfactory but with significant localised TREND: Declining NEW ENTRY: No	SITE NAME:	Settlement on Smallacombe Rocks, Ilsington, Teigr	bridge	
problems PRINCIPAL VULNERABILITY: Plant growth NEW ENTRY?: No	DESIGNATION:	Scheduled Monument	LIST ENTRY NUMBER:	1002531
·	CONDITION:		TREND:	Declining
OWNER TYPE: Mixed, multiple owners CONTACT: Andy Crabb 01626 832093	PRINCIPAL VULNERABILITY:	Plant growth	NEW ENTRY?:	No
	OWNER TYPE:	Mixed, multiple owners	CONTACT:	Andy Crabb 01626 832093

- implemented.

 C Slow decay; no solution agreed.
- Immediate risk of further rapid deterioration or loss of fabric; no solution agreed. Immediate risk of further rapid deterioration or loss of fabric; solution agreed but not yet implemented.

 D Slow decay; solution agreed but F not yet implemented. Under repair or in fair to good repair, but no user identified; or under threat of vacancy with no obvious new user (applicable only to buildings capable of beneficial like). use).

Repair scheme in progress and (where applicable) end use or user identified; or functionally redundant buildings with new use agreed but not yet implemented.

NOTE Last year's priority category is shown in brackets (otherwise, New Entry is noted).

SITE NAME:	Settlement west of Holwell Tor, Ilsington, Teignbri	idge	
DESIGNATION:	Scheduled Monument	LIST ENTRY NUMBER:	1002529
CONDITION:	Generally unsatisfactory with major localised problems	TREND:	Declining
PRINCIPAL VULNERABILITY:	Plant growth	NEW ENTRY?:	No
OWNER TYPE:	Local authority	CONTACT:	Andy Crabb 01626 832093
SITE NAME:	Medieval strip fields, tinworks, prehistoric settleme Down, Manaton, Teignbridge	ents, and a cairn on	the lower western slopes of Hamel
DESIGNATION:	Scheduled Monument	LIST ENTRY NUMBER:	1021394
CONDITION:	Generally unsatisfactory with major localised problems	TREND:	Declining
PRINCIPAL VULNERABILITY:	Plant growth	NEW ENTRY?:	Yes
OWNER TYPE:	Crown	CONTACT:	Andy Crabb 01626 832093
SITE NAME:	Enclosure south west of Hingston Rocks, Moreton	hampstead, Teignbi	ridge
DESIGNATION:	Scheduled Monument	LIST ENTRY NUMBER:	1002496
CONDITION:	Generally unsatisfactory with major localised problems	TREND:	Declining
PRINCIPAL VULNERABILITY:	Scrub/tree growth	NEW ENTRY?:	No
OWNER TYPE:	Private, multiple owners	CONTACT:	Andy Crabb 01626 832093
SITE NAME:	Prehistoric settlement and field system 240 metres	east of Challacom	be Cross, North Bovey, Teignbridge
DESIGNATION:	Scheduled Monument	LIST ENTRY NUMBER:	1020097
CONDITION:	Generally satisfactory but with minor localised problems	TREND:	Declining
PRINCIPAL VULNERABILITY:	Plant growth	NEW ENTRY?:	No
OWNER TYPE:	Crown	CONTACT:	Andy Crabb 01626 832093
SITE NAME:	Foale's Arrishes, huts and fields, Blackslade Down,	Widecombe in the	Moor, Teignbridge
DESIGNATION:	Scheduled Monument	LIST ENTRY NUMBER:	1003283
CONDITION:	Generally satisfactory but with significant localised problems	TREND:	Stable
PRINCIPAL VULNERABILITY:	Plant growth	NEW ENTRY?:	No
OWNER TYPE:	Private	CONTACT:	Andy Crabb 01626 832093
SITE NAME:	Hut circles on Bonehill Down, Widecombe in the	Moor, Teignbridge	
DESIGNATION:	Scheduled Monument	LIST ENTRY NUMBER:	1002619
CONDITION:	Generally satisfactory but with significant localised problems	TREND:	Stable
PRINCIPAL VULNERABILITY:	Plant growth	NEW ENTRY?:	No
OWNER TYPE:	Private	CONTACT:	Andy Crabb 01626 832093
SITE NAME:	Hut circles on Hedge Down, Widecombe in the M	oor, Teignbridge	
DESIGNATION:	Scheduled Monument	LIST ENTRY NUMBER:	1002620
CONDITION:	Generally unsatisfactory with major localised problems	TREND:	Declining
PRINCIPAL VULNERABILITY:	Plant growth	NEW ENTRY?:	No
OWNER TYPE:	Private	CONTACT:	Andy Crabb 01626 832093

- Immediate risk of further rapid deterioration or loss of fabric; no
- B Immediate risk of further rapid deterioration or loss of fabric; solution agreed but not yet implemented.

 C Slow decay; no solution agreed.

- D Slow decay; solution agreed but F not yet implemented.

 E Under repair or in fair to good repair, but no user identified; or under threat of vacancy with no obvious new user (applicable only to buildings capable of beneficial use) use).

Repair scheme in progress and (where applicable) end use or user identified; or functionally redundant buildings with new use agreed but not yet implemented.

NOTE Last year's priority category is shown in brackets (otherwise, New Entry is noted).

ABBREVIATIONS

SITE NAME:	Two cairns on Cator Common, Widecombe in the	e Moor, Teignbridge	2
DESIGNATION:	Scheduled Monument	LIST ENTRY NUMBER:	1003297
CONDITION:	Generally satisfactory but with significant localised problems	TREND:	Declining
PRINCIPAL VULNERABILITY:	Plant growth	NEW ENTRY?:	No
OWNER TYPE:	Private, multiple owners	CONTACT:	Andy Crabb 01626 832093
SITE NAME:	Lizwell Bridge, Widecombe in the Moor / Buckland	d in the Moor, Teigr	nbridge
DESIGNATION:	Scheduled Monument	LIST ENTRY NUMBER:	1003294
CONDITION:	Generally unsatisfactory with major localised problems	TREND:	Declining
PRINCIPAL VULNERABILITY:	Natural erosion - extensive	NEW ENTRY?:	No
OWNER TYPE:	Commercial company	CONTACT:	Andy Crabb 01626 832093
SITE NAME:	A double stone hut circle and enclosure 280 metre	es south of Deadlak	e Foot, Dartmoor Forest, West Devo
DESIGNATION:	Scheduled Monument	LIST ENTRY NUMBER:	1011569
CONDITION:	Generally satisfactory but with significant localised problems	TREND:	Declining
PRINCIPAL VULNERABILITY:	Plant growth	NEW ENTRY?:	No
OWNER TYPE:	Crown	CONTACT:	Andy Crabb 01626 832093
SITE NAME:	Camp 325 yards (300 metres) south east of Arche	rton, Dartmoor Fo	rest, West Devon
DESIGNATION:	Scheduled Monument	LIST ENTRY NUMBER:	1002636
CONDITION:	Generally unsatisfactory with major localised problems	TREND:	Declining
PRINCIPAL VULNERABILITY:	Forestry	NEW ENTRY?:	No
OWNER TYPE:	Crown	CONTACT:	Andy Crabb 01626 832093
SITE NAME:	Coaxial fields, prehistoric settlement, two cairns a metres south east of Stannon Tor, Dartmoor Fore	nd a stone alignmen est, West Devon	t in Little Stannon Newtake, 900
DESIGNATION:	Scheduled Monument	LIST ENTRY NUMBER:	1021339
CONDITION:	Generally satisfactory but with significant localised problems	TREND:	Declining
PRINCIPAL VULNERABILITY:	Plant growth	NEW ENTRY?:	No
OWNER TYPE:	Crown	CONTACT:	Andy Crabb 01626 832093
SITE NAME:	Hut circle and field system north west of Saddle Br	ridge, Dartmoor Fo	rest, West Devon
DESIGNATION:	Scheduled Monument	LIST ENTRY NUMBER:	1002601
CONDITION:	Generally unsatisfactory with major localised problems	TREND:	Stable
PRINCIPAL VULNERABILITY:	Plant growth	NEW ENTRY?:	No
OWNER TYPE:	Crown	CONTACT:	Andy Crabb 01626 832093
SITE NAME:	Medieval settlement 470 metres east of Hartyland,	Dartmoor Forest,	West Devon
DESIGNATION:	Scheduled Monument	LIST ENTRY NUMBER:	1021338
CONDITION:	Generally satisfactory but with significant localised problems	TREND:	Stable
PRINCIPAL VULNERABILITY:	Plant growth	NEW ENTRY?:	No
OWNER TYPE:	Crown	CONTACT:	Andy Crabb 01626 832093

- Immediate risk of further rapid deterioration or loss of fabric; no
- B Immediate risk of further rapid deterioration or loss of fabric; solution agreed but not yet implemented.

 C Slow decay; no solution agreed.

- D Slow decay; solution agreed but F not yet implemented.

 E Under repair or in fair to good repair, but no user identified; or under threat of vacancy with no obvious new user (applicable only to buildings capable of beneficial use) use).

Repair scheme in progress and (where applicable) end use or user identified; or functionally redundant buildings with new use agreed but not yet implemented.

NOTE Last year's priority category is shown in brackets (otherwise, New Entry is noted).

ABBREVIATIONS

SITE NAME:	Prehistoric enclosed settlement 740 metres north	west of Hartland T	or, Dartmoor Forest, West Devon
DESIGNATION:	Scheduled Monument	LIST ENTRY NUMBER:	1021335
CONDITION:	Generally unsatisfactory with major localised problems	TREND:	Declining
PRINCIPAL VULNERABILITY:	Plant growth	NEW ENTRY?:	No
OWNER TYPE:	Crown	CONTACT:	Andy Crabb 01626 832093
SITE NAME:	Prestonbury Castle (hillfort), Drewsteignton, Wes	t Devon	
DESIGNATION:	Scheduled Monument	LIST ENTRY NUMBER:	1003861
CONDITION:	Generally satisfactory but with significant localised problems	TREND:	Declining
PRINCIPAL VULNERABILITY:	Animal burrowing - moderate	NEW ENTRY?:	No
OWNER TYPE:	Private	CONTACT:	Andy Crabb 01626 832093
SITE NAME:	Chambered cairn 430 metres south of Buttern, Gi	dleigh, West Devor	1
DESIGNATION:	Scheduled Monument	LIST ENTRY NUMBER:	1021217
CONDITION:	Generally unsatisfactory with major localised problems	TREND:	Declining
PRINCIPAL VULNERABILITY:	Plant growth	NEW ENTRY?:	No
OWNER TYPE:	Private	CONTACT:	Andy Crabb 01626 832093
SITE NAME:	Chambered cairn 830 metres south of Buttern, Gi	dleigh, West Devor	1
DESIGNATION:	Scheduled Monument	LIST ENTRY NUMBER:	1021216
CONDITION:	Generally satisfactory but with significant localised problems	TREND:	Declining
PRINCIPAL VULNERABILITY:	Plant growth	NEW ENTRY?:	No
OWNER TYPE:	Private	CONTACT:	Andy Crabb 01626 832093
SITE NAME:	Part of a coaxial field system, prehistoric settlemen	nts and cairns on Bu	ittern Hill, Gidleigh, West Devon
DESIGNATION:	Scheduled Monument	LIST ENTRY NUMBER:	1021215
CONDITION:	Generally satisfactory but with significant localised problems	TREND:	Declining
PRINCIPAL VULNERABILITY:	Plant growth	NEW ENTRY?:	No
OWNER TYPE:	Private, multiple owners	CONTACT:	Andy Crabb 01626 832093
SITE NAME:	Stone hut circle 380 metres north west of North (Creaber, Gidleigh, V	West Devon
DESIGNATION:	Scheduled Monument	LIST ENTRY NUMBER:	1021220
CONDITION:	Generally satisfactory but with significant localised problems	TREND:	Declining
PRINCIPAL VULNERABILITY:	Plant growth	NEW ENTRY?:	No
OWNER TYPE:	Private	CONTACT:	Andy Crabb 01626 832093
SITE NAME:	Stone hut circle and field system 580 metres north system on Buttern Hill, Gidleigh, West Devon	west of North Cre	eaber, forming part of a coaxial field
DESIGNATION:	Scheduled Monument	LIST ENTRY NUMBER:	1021219
CONDITION:	Generally satisfactory but with significant localised problems	TREND:	Declining
PRINCIPAL VULNERABILITY:	Plant growth	NEW ENTRY?:	No
OWNER TYPE:	Private	CONTACT:	Andy Crabb 01626 832093

- Immediate risk of further rapid deterioration or loss of fabric; no
- solution agreed. Immediate risk of further rapid deterioration or loss of fabric; solution agreed but not yet implemented.
- C Slow decay; no solution agreed.
- D Slow decay; solution agreed but F not yet implemented.

 E Under repair or in fair to good repair, but no user identified; or under threat of vacancy with no obvious new user (applicable only to buildings capable of beneficial use) use).

Repair scheme in progress and (where applicable) end use or user identified; or functionally redundant buildings with new use agreed but not yet implemented.

NOTE Last year's priority category is shown in brackets (otherwise, New Entry is noted).

ABBREVIATIONS

SITE NAME:	Two stone hut circles and field system, 590 metres Buttern Hill, Gidleigh, West Devon	s south of Buttern,	forming part of a coaxial field system
DESIGNATION:	Scheduled Monument	LIST ENTRY NUMBER:	1021218
CONDITION:	Generally unsatisfactory with major localised problems	TREND:	Declining
PRINCIPAL VULNERABILITY:	Plant growth	NEW ENTRY?:	No
OWNER TYPE:	Private	CONTACT:	Andy Crabb 01626 832093
ITE NAME:	Enclosure, two stone hut circles and an alignment Tor, Lands common to the Parishes of Bridestowe		
DESIGNATION:	Scheduled Monument	LIST ENTRY NUMBER:	1007648
CONDITION:	Generally satisfactory but with significant localised problems	TREND:	Declining
PRINCIPAL VULNERABILITY:	Plant growth	NEW ENTRY?:	No
OWNER TYPE:	Crown	CONTACT:	Andy Crabb 01626 832093
ITE NAME:	Hut circles and a length of enclosure wall, forming Nodden Gate, Lands common to the Parishes of B		
DESIGNATION:	Scheduled Monument	LIST ENTRY NUMBER:	1008638
CONDITION:	Generally satisfactory but with significant localised problems	TREND:	Declining
PRINCIPAL VULNERABILITY:	Plant growth	NEW ENTRY?:	No
OWNER TYPE:	Crown	CONTACT:	Andy Crabb 01626 832093
ITE NAME:	Stone hut circle 530 metres ESE of Nodden Gate f Lydford, West Devon	orming an outlying	part of a stone hut circle settlement
DESIGNATION:	Scheduled Monument	LIST ENTRY NUMBER:	1008639
CONDITION:	Generally satisfactory but with significant localised problems	TREND:	Declining
RINCIPAL VULNERABILITY:	Plant growth	NEW ENTRY?:	No
OWNER TYPE:	Crown	CONTACT:	Andy Crabb 01626 832093
ITE NAME:	Stone hut circle 610 metres ESE of Nodden Gate f Lydford, West Devon	orming an outlying	part of a stone hut circle settlement,
DESIGNATION:	Scheduled Monument	LIST ENTRY NUMBER:	1008656
CONDITION:	Generally satisfactory but with significant localised problems	TREND:	Declining
PRINCIPAL VULNERABILITY:	Plant growth	NEW ENTRY?:	No
OWNER TYPE:	Crown	CONTACT:	Andy Crabb 01626 832093
TE NAME:	Four round barrows on Wigford Down, Meavy, W	'est Devon	
DESIGNATION:	Scheduled Monument	LIST ENTRY NUMBER:	1002522
CONDITION:	Generally satisfactory but with significant localised problems	TREND:	Declining
RINCIPAL VULNERABILITY:	Plant growth	NEW ENTRY?:	No
OWNER TYPE:	Mixed, multiple owners	CONTACT:	Andy Crabb 01626 832093
TE NAME:	Greenwell Girt socket stone 600 metres SSW of L	ovaton hamlet, Me	avy, West Devon
esignation:	Scheduled Monument	LIST ENTRY NUMBER:	1008929
CONDITION:	Unknown	TREND:	Unknown
PRINCIPAL VULNERABILITY:	Other	NEW ENTRY?:	No
OWNER TYPE:	Private	CONTACT:	Andy Crabb 01626 832093

- Immediate risk of further rapid deterioration or loss of fabric; no
- B Immediate risk of further rapid deterioration or loss of fabric; solution agreed but not yet implemented.

 C Slow decay; no solution agreed.

- D Slow decay; solution agreed but F not yet implemented.

 E Under repair or in fair to good repair, but no user identified; or under threat of vacancy with no obvious new user (applicable only to buildings capable of beneficial use) use).

Repair scheme in progress and (where applicable) end use or user identified; or functionally redundant buildings with new use agreed but not yet implemented.

NOTE Last year's priority category is shown in brackets (otherwise, New Entry is noted).

SITE NAME:	Hut circles south east of Brisworthy, Meavy, West	Devon	
DESIGNATION:	Scheduled Monument	LIST ENTRY NUMBER:	1004585
CONDITION:	Generally unsatisfactory with major localised problems	TREND:	Declining
PRINCIPAL VULNERABILITY:	Plant growth	NEW ENTRY?:	No
OWNER TYPE:	Commercial company	CONTACT:	Andy Crabb 01626 832093
SITE NAME:	Prehistoric enclosures on Dewerstone Hill, 500 mo	etres south east of	Dewerstone Cottage, Meavy, West
DESIGNATION:	Scheduled Monument	LIST ENTRY NUMBER:	1020241
CONDITION:	Generally unsatisfactory with major localised problems	TREND:	Declining
PRINCIPAL VULNERABILITY:	Plant growth	NEW ENTRY?:	No
OWNER TYPE:	Charity (heritage)	CONTACT:	Andy Crabb 01626 832093
SITE NAME:	Settlement on Wigford Down, Meavy, West Devo	n	
DESIGNATION:	Scheduled Monument	LIST ENTRY NUMBER:	1002550
CONDITION:	Generally satisfactory but with significant localised problems	TREND:	Declining
PRINCIPAL VULNERABILITY:	Plant growth	NEW ENTRY?:	No
OWNER TYPE:	Private	CONTACT:	Andy Crabb 01626 832093
SITE NAME:	Settlement on Wigford Down south of Durance, N	1eavy, West Devon	1
designation:	Scheduled Monument	LIST ENTRY NUMBER:	1002523
CONDITION:	Generally satisfactory but with significant localised problems	TREND:	Declining
PRINCIPAL VULNERABILITY:	Plant growth	NEW ENTRY?:	No
OWNER TYPE:	Private	CONTACT:	Andy Crabb 01626 832093
SITE NAME:	Three hut circles north west of Cadworthy, Meavy	, West Devon	
DESIGNATION:	Scheduled Monument	LIST ENTRY NUMBER:	1003057
CONDITION:	Generally unsatisfactory with major localised problems	TREND:	Declining
PRINCIPAL VULNERABILITY:	Plant growth	NEW ENTRY?:	No
OWNER TYPE:	Private	CONTACT:	Andy Crabb 01626 832093
SITE NAME:	Two hut circles south of Catstor Down, Meavy, W	est Devon	
DESIGNATION:	Scheduled Monument	LIST ENTRY NUMBER:	1002548
CONDITION:	Generally satisfactory but with significant localised problems	TREND:	Declining
PRINCIPAL VULNERABILITY:	Plant growth	NEW ENTRY?:	No
OWNER TYPE:	Private	CONTACT:	Andy Crabb 01626 832093
SITE NAME:	Cairnfield and two stone hut circles 490 metres an Devon	d 550 metres south	h west of Cox Tor, Peter Tavy, West
DESIGNATION:	Scheduled Monument	LIST ENTRY NUMBER:	1020004
CONDITION:	Generally satisfactory but with significant localised problems	TREND:	Declining
PRINCIPAL VULNERABILITY:	Plant growth	NEW ENTRY?:	No
OWNER TYPE:	Crown	CONTACT:	Andy Crabb 01626 832093

- B Immediate risk of further rapid deterioration or loss of fabric; solution agreed but not yet implemented.

 C Slow decay; no solution agreed.

- A Immediate risk of further rapid deterioration or loss of fabric; no solution agreed.

 B Immediate risk of further rapid deterioration or loss of fabric; solution agreed but not yet implemented.

 C Slow decay; no solution agreed but F not yet implemented.

 Under repair or in fair to good repair, but no user identified; or under threat of vacancy with no obvious new user (applicable only to buildings capable of beneficial lists) use).

Repair scheme in progress and (where applicable) end use or user identified; or functionally redundant buildings with new use agreed but not yet implemented.

NOTE Last year's priority category is shown in brackets (otherwise, New Entry is noted).

ABBREVIATIONS

SITE NAME:	Coaxial field system and prehistoric settlement 410	metres west of C	ox Tor, Peter Tavy, West Devon
DESIGNATION:	Scheduled Monument	LIST ENTRY NUMBER:	1020090
CONDITION:	Generally satisfactory but with significant localised problems	TREND:	Declining
PRINCIPAL VULNERABILITY:	Plant growth	NEW ENTRY?:	No
OWNER TYPE:	Crown	CONTACT:	Andy Crabb 01626 832093
SITE NAME:	Prehistoric settlement 610 metres south west of Cox Tor, Peter Tavy, West Devon		
designation:	Scheduled Monument	LIST ENTRY NUMBER:	1020002
CONDITION:	Generally satisfactory but with significant localised problems	TREND:	Declining
PRINCIPAL VULNERABILITY:	Plant growth	NEW ENTRY?:	No
OWNER TYPE:	Crown	CONTACT:	Andy Crabb 01626 832093
SITE NAME:	Stone hut circle and a short length of boundary wall forming part of an unenclosed stone hut circle settlement on the north east slope of Cox Tor, Peter Tavy, West Devon		
DESIGNATION:	Scheduled Monument	LIST ENTRY NUMBER:	1011432
CONDITION:	Generally satisfactory but with significant localised problems	TREND:	Declining
PRINCIPAL VULNERABILITY:	Plant growth	NEW ENTRY?:	No
OWNER TYPE:	Crown	CONTACT:	Andy Crabb 01626 832093
SITE NAME:	Cairnfield 460 metres south east of Cox Tor, Pete	r Tavy / Whitchurc	h, West Devon
DESIGNATION:	Scheduled Monument	LIST ENTRY NUMBER:	1020005
CONDITION:	Generally satisfactory but with significant localised problems	TREND:	Declining
PRINCIPAL VULNERABILITY:	Plant growth	NEW ENTRY?:	No
OWNER TYPE:	Crown	CONTACT:	Andy Crabb 01626 832093
SITE NAME:	Cairn east of Scout Hut, Sheepstor, West Devon		
DESIGNATION:	Scheduled Monument	LIST ENTRY NUMBER:	1011993
CONDITION:	Generally satisfactory but with significant localised problems	TREND:	Stable
PRINCIPAL VULNERABILITY:	Plant growth	NEW ENTRY?:	No
OWNER TYPE:	Private	CONTACT:	Andy Crabb 01626 832093
SITE NAME:	Cairn south west of Lower Hartor Tor, Sheepstor	, West Devon	
DESIGNATION:	Scheduled Monument	LIST ENTRY NUMBER:	1012293
CONDITION:	Generally satisfactory but with significant localised problems	TREND:	Stable
PRINCIPAL VULNERABILITY:	Plant growth	NEW ENTRY?:	No
OWNER TYPE:	Private	CONTACT:	Andy Crabb 01626 832093
SITE NAME:	Cairn with a cist north of Drizzlecombe stone align	nments, Sheepstor,	
DESIGNATION:	Scheduled Monument	LIST ENTRY NUMBER:	1010654
CONDITION:	Generally satisfactory but with significant localised problems	TREND:	Declining
PRINCIPAL VULNERABILITY:	Plant growth	NEW ENTRY?:	No
OWNER TYPE:	Private	CONTACT:	Andy Crabb 01626 832093

- Immediate risk of further rapid deterioration or loss of fabric; no
- solution agreed. Immediate risk of further rapid deterioration or loss of fabric; solution agreed but not yet implemented.
- C Slow decay; no solution agreed.
- D Slow decay; solution agreed but F not yet implemented.

 E Under repair or in fair to good repair, but no user identified; or under threat of vacancy with no obvious new user (applicable only to buildings capable of beneficial use) use).
 - Repair scheme in progress and (where applicable) end use or user identified; or functionally redundant buildings with new use agreed but not yet implemented.

NOTE Last year's priority category is shown in brackets (otherwise, New Entry is noted).

ABBREVIATIONS

SITE NAME:	Cairn with cist north of Gutter Tor, Sheepstor, W	est Devon	
DESIGNATION:	Scheduled Monument	LIST ENTRY NUMBER:	1012473
CONDITION:	Generally unsatisfactory with major localised problems	TREND:	Declining
PRINCIPAL VULNERABILITY:	Plant growth	NEW ENTRY?:	No
OWNER TYPE:	Private	CONTACT:	Andy Crabb 01626 832093
SITE NAME:	Enclosed stone hut settlement south west of Gutte	er Tor, Sheepstor, \	West Devon
DESIGNATION:	Scheduled Monument	LIST ENTRY NUMBER:	1012251
CONDITION:	Generally satisfactory but with significant localised problems	TREND:	Declining
PRINCIPAL VULNERABILITY:	Plant growth	NEW ENTRY?:	No
OWNER TYPE:	Private	CONTACT:	Andy Crabb 01626 832093
SITE NAME:	Enclosure north west of Gutter Tor, Sheepstor, W	est Devon	
DESIGNATION:	Scheduled Monument	LIST ENTRY NUMBER:	1012032
CONDITION:	Generally satisfactory but with significant localised problems	TREND:	Declining
PRINCIPAL VULNERABILITY:	Plant growth	NEW ENTRY?:	No
OWNER TYPE:	Private	CONTACT:	Andy Crabb 01626 832093
SITE NAME:	Part of Eylesbarrow reave, Sheepstor, West Devor	1	
DESIGNATION:	Scheduled Monument	LIST ENTRY NUMBER:	1011958
CONDITION:	Generally satisfactory but with significant localised problems	TREND:	Declining
PRINCIPAL VULNERABILITY:	Plant growth	NEW ENTRY?:	No
OWNER TYPE:	Private	CONTACT:	Andy Crabb 01626 832093
SITE NAME:	Part of Eylesbarrow watershed reave, Sheepstor, V	Vest Devon	
DESIGNATION:	Scheduled Monument	LIST ENTRY NUMBER:	1010669
CONDITION:	Generally satisfactory but with significant localised problems	TREND:	Declining
PRINCIPAL VULNERABILITY:	Plant growth	NEW ENTRY?:	No
OWNER TYPE:	Private	CONTACT:	Andy Crabb 01626 832093
SITE NAME:	Prehistoric enclosed settlement 950 metres north Devon	east of Ditsworthy	Warren House, Sheepstor, West
DESIGNATION:	Scheduled Monument	LIST ENTRY NUMBER:	1021058
CONDITION:	Generally satisfactory but with significant localised problems	TREND:	Declining
PRINCIPAL VULNERABILITY:	Plant growth	NEW ENTRY?:	No
OWNER TYPE:	Private	CONTACT:	Andy Crabb 01626 832093
SITE NAME:	Prehistoric settlement, three round cairns and a po	ost-medieval rabbit	warren at Legis Tor, Sheepstor, West
DESIGNATION:	Scheduled Monument	LIST ENTRY NUMBER:	1019876
CONDITION:	Generally unsatisfactory with major localised problems	TREND:	Declining
PRINCIPAL VULNERABILITY:	Plant growth	NEW ENTRY?:	No

- Immediate risk of further rapid deterioration or loss of fabric; no
- B Immediate risk of further rapid deterioration or loss of fabric; solution agreed but not yet implemented.

 C Slow decay; no solution agreed.

- D Slow decay; solution agreed but F not yet implemented.

 E Under repair or in fair to good repair, but no user identified; or under threat of vacancy with no obvious new user (applicable only to buildings capable of beneficial use) use).

Repair scheme in progress and (where applicable) end use or user identified; or functionally redundant buildings with new use agreed but not yet implemented.

NOTE Last year's priority category is shown in brackets (otherwise, New Entry is noted).

ABBREVIATIONS

SITE NAME:	Round cairn east of Whittenknowles Rocks, 960 m	etres ENE of Gutte	er Tor, Sheepstor, West Devon
DESIGNATION:	Scheduled Monument	LIST ENTRY NUMBER:	1021052
CONDITION:	Generally satisfactory but with significant localised problems	TREND:	Declining
PRINCIPAL VULNERABILITY:	Plant growth	NEW ENTRY?:	No
OWNER TYPE:	Private	CONTACT:	Andy Crabb 01626 832093
SITE NAME:	Two enclosures and a length of the Eylesbarrow w Sheepstor, West Devon	atershed reave 800	metres WSW of Eylesbarrow,
DESIGNATION:	Scheduled Monument	LIST ENTRY NUMBER:	1013474
CONDITION:	Generally satisfactory but with significant localised problems	TREND:	Declining
PRINCIPAL VULNERABILITY:	Plant growth	NEW ENTRY?:	No
OWNER TYPE:	Utility	CONTACT:	Andy Crabb 01626 832093
SITE NAME:	Unenclosed stone hut settlement south west of Gu	utter Tor, Sheepsto	or, West Devon
DESIGNATION:	Scheduled Monument	LIST ENTRY NUMBER:	1012239
CONDITION:	Generally satisfactory but with significant localised problems	TREND:	Declining
PRINCIPAL VULNERABILITY:	Plant growth	NEW ENTRY?:	No
OWNER TYPE:	Private	CONTACT:	Andy Crabb 01626 832093
SITE NAME:	Warren at Sheeps Tor, 520 metres north of Chub	stone Cottage, She	epstor, West Devon
DESIGNATION:	Scheduled Monument	LIST ENTRY NUMBER:	1021391
CONDITION:	Generally satisfactory but with significant localised problems	TREND:	Stable
PRINCIPAL VULNERABILITY:	Plant growth	NEW ENTRY?:	No
OWNER TYPE:	Mixed, multiple owners	CONTACT:	Andy Crabb 01626 832093
SITE NAME:	Agglomerate enclosure and 15 stone hut circles 56 Devon	0 metres west of C	Cawsand Beacon, South Tawton, West
DESIGNATION:	Scheduled Monument	LIST ENTRY NUMBER:	1010791
CONDITION:	Generally satisfactory but with significant localised problems	TREND:	Declining
PRINCIPAL VULNERABILITY:	Plant growth	NEW ENTRY?:	No
OWNER TYPE:	Crown	CONTACT:	Andy Crabb 01626 832093
SITE NAME:	Agglomerate enclosure and ten stone hut circles 5 Devon	00 metres west of	Cawsand Beacon, South Tawton, Wes
DESIGNATION:	Scheduled Monument	LIST ENTRY NUMBER:	1010790
CONDITION:	Generally satisfactory but with significant localised problems	TREND:	Declining
PRINCIPAL VULNERABILITY:	Plant growth	NEW ENTRY?:	No
OWNER TYPE:	Crown	CONTACT:	Andy Crabb 01626 832093
SITE NAME:	An agglomerated enclosed settlement 480 metres	west of Stoneyhurs	t, South Tawton, West Devon
DESIGNATION:	Scheduled Monument	LIST ENTRY NUMBER:	1017285
CONDITION:	Generally satisfactory but with significant localised problems	TREND:	Declining
PRINCIPAL VULNERABILITY:	Plant growth	NEW ENTRY?:	No
OWNER TYPE:	Crown	CONTACT:	Andy Crabb 01626 832093

- Immediate risk of further rapid deterioration or loss of fabric; no
- B Immediate risk of further rapid deterioration or loss of fabric; solution agreed but not yet implemented.

 C Slow decay; no solution agreed.

- D Slow decay; solution agreed but F not yet implemented.

 E Under repair or in fair to good repair, but no user identified; or under threat of vacancy with no obvious new user (applicable only to buildings capable of beneficial use) use).

Repair scheme in progress and (where applicable) end use or user identified; or functionally redundant buildings with new use agreed but not yet implemented.

NOTE Last year's priority category is shown in brackets (otherwise, New Entry is noted).

ABBREVIATIONS

SITE NAME:	Cairn cemetery and earthwork bank 340 metres so Devon	outh west of Blacka	ton Brook Ford, South Tawton, West
DESIGNATION:	Scheduled Monument	LIST ENTRY NUMBER:	1018906
CONDITION:	Generally satisfactory but with significant localised problems	TREND:	Declining
PRINCIPAL VULNERABILITY:	Plant growth	NEW ENTRY?:	No
OWNER TYPE:	Crown	CONTACT:	Andy Crabb 01626 832093
SITE NAME:	Cairnfield 760 metres west of Stoneyhurst, South	Tawton, West Dev	on
DESIGNATION:	Scheduled Monument	LIST ENTRY NUMBER:	1017287
CONDITION:	Generally satisfactory but with significant localised problems	TREND:	Declining
PRINCIPAL VULNERABILITY:	Plant growth	NEW ENTRY?:	No
OWNER TYPE:	Crown	CONTACT:	Andy Crabb 01626 832093
SITE NAME:	A prehistoric settlement complex, length of reave, Cosdon Hill, South Tawton / Dartmoor Forest, W	tin streamwork an est Devon	d stamping mill on the western slopes
DESIGNATION:	Scheduled Monument	LIST ENTRY NUMBER:	1015760
CONDITION:	Generally satisfactory but with significant localised problems	TREND:	Declining
PRINCIPAL VULNERABILITY:	Plant growth	NEW ENTRY?:	No
OWNER TYPE:	Crown	CONTACT:	Andy Crabb 01626 832093
SITE NAME:	Coaxial field system, associated and later remains a Gidleigh, West Devon	at Throwleigh Com	mon and Kennon Hill, Throwleigh /
designation:	Scheduled Monument	LIST ENTRY NUMBER:	1018916
CONDITION:	Generally unsatisfactory with major localised problems	TREND:	Declining
PRINCIPAL VULNERABILITY:	Plant growth	NEW ENTRY?:	No
OWNER TYPE:	Mixed, multiple owners	CONTACT:	Andy Crabb 01626 832093
SITE NAME:	A length of the Great Western Reave, a prehistori Walkhampton Common, Walkhampton, West De		cairns and two field systems on
DESIGNATION:	Scheduled Monument	LIST ENTRY NUMBER:	1019589
CONDITION:	Generally satisfactory but with significant localised problems	TREND:	Declining
PRINCIPAL VULNERABILITY:	Plant growth	NEW ENTRY?:	No
OWNER TYPE:	Private	CONTACT:	Andy Crabb 01626 832093
SITE NAME:	An enclosed stone hut circle settlement and later to, Walkhampton, West Devon	tin working earthwo	orks, 540 metres south east of Down
designation:	Scheduled Monument	LIST ENTRY NUMBER:	1009088
CONDITION:	Generally satisfactory but with significant localised problems	TREND:	Declining
PRINCIPAL VULNERABILITY:	Plant growth	NEW ENTRY?:	No
OWNER TYPE:	Utility	CONTACT:	Andy Crabb 01626 832093

- B Immediate risk of further rapid deterioration or loss of fabric; solution agreed but not yet implemented.

 C Slow decay; no solution agreed.

- Immediate risk of further rapid deterioration or loss of fabric; no solution agreed. Immediate risk of further rapid deterioration or loss of fabric; solution agreed but not yet implemented.

 Slow decay; solution agreed but for tyet implemented. Under repair or in fair to good repair, but no user identified; or under threat of vacancy with no obvious new user (applicable only to buildings capable of beneficial like) use).

Repair scheme in progress and (where applicable) end use or user identified; or functionally redundant buildings with new use agreed but not yet implemented.

NOTE Last year's priority category is shown in brackets (otherwise, New Entry is noted).

DEGIONATION Scheduled Monument Generally satisfactory but with significant localised problems MINISTRATION Plant growth Dulkry Unitry And Crabb 01626 832093 An enclosure containing one stone hut circle 460 metres west of Cross Gate, Walkhampton, West Devo BERRAMANN Scheduled Monument Scheduled Monument Generally unsatisfactory with major localised problems And Crabb 01626 832093 An enclosure, six stone hut circle, a length of reave and several prospecting pits 170 metres north east of Contract: Andy Crabb 01626 832093 An enclosure, six stone hut circle, a length of reave and several prospecting pits 170 metres north east of Contract: Andy Crabb 01626 832093 An enclosure, six stone hut circle, a length of reave and several prospecting pits 170 metres north east of Contract: CONDITION Scheduled Monument Generally satisfactory but with significant localised problems FIRENDAL VALUESBAUTY Plant growth No CONTRACT: Andy Crabb 01626 832093 BIT NAME Eleven stone hut circle, a length of boundary wall and a field system forming part of an unenclosed settlement on the north east slope of Sharptor, Walkhampton, West Devon CONDITION Scheduled Monument Generally unsatisfactory with major localised problems FIRENDAL VALUESBAUTY: Utility CONTRACT: Andy Crabb 01626 832093 BIT NAME Eleven stone hut circle, a length of boundary wall and a field system forming part of an unenclosed settlement on the north east slope of Sharptor, Walkhampton, West Devon CONDITION Scheduled Monument Generally unsatisfactory with major localised problems FIRENDAL VALUESBAUTY: Utility CONTRACT: Andy Crabb 01626 832093 FIRENDAL VALUESBAUTY: AND CRABBATTY: AND CRABBATTY: AND CRABBATTY: AND CRA	SITE NAME:	An enclosure, attached stone hut circle and length West Devon	of reave 180 metre	es NNE of Leather Tor, Walkhampto
PROCESSIONATION Plant growth Pl	DESIGNATION:	Scheduled Monument	LIST ENTRY NUMBER:	1011248
Utility An enclosure containing one stone hut circle 460 metres west of Cross Gate, Walkhampton, West Devo assistances Scheduled Monument List Halfer Representations Scheduled Monument List Halfer Representations (Scheduled Monument List) Halfer Representations (D00091) Scheduled Monument List Halfer Representations (D00091) Plant growth NEW Devitory No No No North Private Plant growth New Devotors (D00091) An enclosure, six stone hut circles, a length of reave and several prospecting pits 170 metres north east of Leather Tor, Walkhampton, West Devotor (D00091) Scheduled Monument List Halfer Representations (D00091) Generally satisfactory but with significant localised problems (D011247 CONDITION Plant growth New Halfer Representations) Filant growth New Halfer New Halfer No No CONTACT Andy Crabb 01626 832093 And Crabb 01626 832093 LIST NAME Eleven stone hut circles, a length of boundary wall and a field system forming part of an unenclosed settlement on the north east slope of Sharptor, Walkhampton, West Devon Scheduled Monument Eleven stone hut circles, a length of boundary wall and a field system forming part of an unenclosed settlement on the north east slope of Sharptor, Walkhampton, West Devon Scheduled Monument Eleven stone hut circles, a length of boundary wall and a field system forming part of an unenclosed settlement on the north east slope of Sharptor, Walkhampton, West Devon Scheduled Monument Eleven stone hut circles, a length of boundary wall and a field system forming part of an unenclosed settlement on the north east slope of Sharptor, Walkhampton, West Devon Utility Contact: Andy Crabb 01626 832093 HIE NAME Eleven stone hut circle 320 metres north east of Sharptor forming part of a stone hut circle stellement, Walkhampton, West Devon Scheduled Monument LIST HAIRY NAME (LIST NAME (LIS	CONDITION:	,	TREND:	Declining
An enclosure containing one stone hut circle 460 metres west of Cross Gate, Walkhampton, West Devo Scheduled Monument Utility CONTACT: Andy Crabb 01626 832093 An enclosure, six stone hut circles, a length of reave and several prospecting pits 170 metres north east of Leather Tor. Walkhampton, West Devon Scheduled Monument Scheduled Monume	PRINCIPAL VULNERABILITY:	Plant growth	NEW ENTRY?:	No
Scheduled Monument LIST ENTRYNUMBER (1009091) Generally unsatisfactory with major localised problems FRENCIPLY WULNEARABILITY: Plant growth NEW ENTRY: No CONNIACT: Andy Crabb 01626 832093 FRENCIPLY WULNEARABILITY: Plant growth List ENTRYNUMBER (1011247 CONDITION: CONNIACT: Andy Crabb 01626 832093 SITE NAME: An enclosure, six stone but circles, a length of reave and several prospecting pits 170 metres north east of Leather Tor, Walkhampton, West Devon DESIGNATION: Scheduled Monument LIST ENTRYNUMBER (1011247 CONDITION: Generally satisfactory but with significant localised problems FRENCIPLY WULNEARABILITY: Plant growth NEW ENTRY: No CONTRACT: Andy Crabb 01626 832093 BELEVEN STONE HULL CIrcles, a length of boundary wall and a field system forming part of an unenclosed settlement on the north east slope of Sharpitor, Walkhampton, West Devon CONDITION: Scheduled Monument LIST ENTRY NUMBER (1007435) CONDITION: Generally unsatisfactory with major localised problems FRENCIPLY WULNEARABILITY: Plant growth NEW ENTRY: No CONNENT TOTE Utility CONTRACT: Andy Crabb 01626 832093 SITE NAME: Enclosure and stone hut circle 320 metres north east of Sharpitor forming part of a stone hut circle settlement, Walkhampton, West Devon DESIGNATION Scheduled Monument LIST ENTRY NUMBER (1007434 CONDITION: Generally unsatisfactory with major localised problems DESIGNATION Scheduled Monument LIST ENTRY NUMBER (1007434 CONDITION: Generally unsatisfactory with major localised problems FRENCIPLY WULNEARABILITY: No DESIGNATION: Scheduled Monument LIST ENTRY NUMBER (1019590) CONNERT TOTE: Utility CONTRACT: Andy Crabb 01626 832093 SITE NAME: Enclosure and stone hut circle 700 metres west of Sharpitor, Walkhampton, West Devon DESIGNATION: Scheduled Monument LIST ENTRY NUMBER (1019590) CONNIET TOTE Utility CONTRACT: Andy Crabb 01626 832093 FRENCIPLY WULNEARABILITY: Plant growth NEW ENTRY: No CONNIET TOTE ON THE PLANT OF	OWNER TYPE:	Utility	CONTACT:	Andy Crabb 01626 832093
Generally unsatisfactory with major localised problems Plant growth An enclosure, six stone hut circles, a length of reave and several prospecting pits 170 metres north east of Scientarion Scheduled Monument Generally satisfactory but with significant localised problems Generally unsatisfactory with major localised problems Generally unsatisfactory but with significant localised prob	SITE NAME:	An enclosure containing one stone hut circle 460 r	metres west of Cro	ss Gate, Walkhampton, West Devo
Plant growth Plant	DESIGNATION:	Scheduled Monument	LIST ENTRY NUMBER:	1009091
DUNINERT TIPE: Utility CONTACT: Andy Crabb 01626 832093 An enclosure, six stone hut circles, a length of reave and several prospecting pits 170 metres north east of Leather Tor, Walkhampton, West Devon Scheduled Monument LIST ENTRY NUMBER: 1011247 CONDITION: Generally satisfactory but with significant localised problems Plant growth New ENTRY: No CONNECT: Andy Crabb 01626 832093 CHE NAME: Seleven stone hut circles, a length of boundary wall and a field system forming part of an unenclosed settlement on the north east slope of Sharpitor, Walkhampton, West Devon Scheduled Monument LIST ENTRY NUMBER: 1007435 CONDITION: Scheduled Monument LIST ENTRY NUMBER: 1007435 CONDITION: Generally unsatisfactory with major localised problems RINGIPAL VULNERABILITY: Plant growth New SNIRY: No CONTACT: Andy Crabb 01626 832093 CHE NAME: Enclosure and stone hut circle 320 metres north east of Sharpitor forming part of a stone hut circle settlement, Walkhampton, West Devon SCHOOLING: Generally unsatisfactory with major localised problems Enclosure and stone hut circle 320 metres north east of Sharpitor forming part of a stone hut circle settlement, Walkhampton, West Devon SCHOOLING: Scheduled Monument LIST ENTRY NUMBER: 1007434 CONDITION: Scheduled Monument LIST ENTRY NUMBER: 1007434 CONDITION: Plant growth New ENTRY: No CONTACT: Andy Crabb 01626 832093 CHENAME: Enclosure and stone hut circle 700 metres west of Sharpitor, Walkhampton, West Devon SCHOOLING: Scheduled Monument Enclosure and stone hut circle 700 metres west of Sharpitor, Walkhampton, West Devon SCHOOLING: Contract: Andy Crabb 01626 832093 CHENAME: Enclosure and stone hut circle 700 metres west of Sharpitor, Walkhampton, West Devon SCHOOLING: Cenerally satisfactory but with significant localised problems TREND: Declining Private Contract: Andy Crabb 01626 832093 CHENAME: Medieval settlement on Peek Hill, 240 metres and 280 metres north east of Lowery Tor, Walkhampton, West Devon CONDITION: Scheduled Monument Medieval settlement on Peek Hill	CONDITION:		TREND:	Declining
An enclosure, six stone hut circles, a length of reave and several prospecting pits 170 metres north east of cather Tor, Walkhampton, West Devon Scheduled Monument CONDITION Generally satisfactory but with significant localised problems Plant growth MEW ENTRY NUMBER: Utility CONTACT: Andy Crabb 01626 832093 BEVEN STENAME Eleven stone hut circles, a length of boundary wall and a field system forming part of an unenclosed settlement on the north east slope of Sharptor, Walkhampton, West Devon CONDITION Generally unsatisfactory with major localised problems FIRENDEL Utility CONTACT: Andy Crabb 01626 832093 Declining FIRENDEL	PRINCIPAL VULNERABILITY:	Plant growth	NEW ENTRY?:	No
Leather Tor, Walkhampton, West Devon Scheduled Monument UST ENTRY NUMBER: 1011247 Declining Plant growth Utility Plant growth Lest Eleven stone hut circles, a length of boundary wall and a field system forming part of an unenclosed settlement on the north east slope of Sharpitor, Walkhampton, West Devon Scheduled Monument Scheduled Monument Generally unsatisfactory with major localised problems Plant growth Utility CONTACT: No OWNER TYPE: Utility CONTACT: Andy Crabb 01626 832093 Declining Plant growth LIST ENTRY NUMBER: 1007435 Declining PRENCE Devon TREND: Declining PRENCE Devon TREND: Declining PRENCE Devon TREND: Declining TREND: Decl	OWNER TYPE:	Utility	CONTACT:	Andy Crabb 01626 832093
Generally satisfactory but with significant localised problems Plant growth Private Private Private Plant growth Private Plant growth Private Plant growth Private Private Plant growth Plant growth Plant growth Plant growth Private	SITE NAME:		ve and several pros	pecting pits 170 metres north east c
PRINCIPAL VULNERABILITY: Plant growth Private Plant growth Plant grow	designation:	Scheduled Monument	LIST ENTRY NUMBER:	1011247
DESIGNATION: Utility CONTACT: Andy Crabb 01626 832093 STELLAMIE: Eleven stone hut circles, a length of boundary wall and a field system forming part of an unenclosed settlement on the north east slope of Sharpitor, Walkhampton, West Devon Scheduled Monument UST ENTRY NUMBER: 1007435 CONDITION: Scheduled Monument UST ENTRY NUMBER: 1007435 CONDITION: Generally unsatisfactory with major localised problems Plant growth NEW ENTRY: No DESIGNATION: CONTACT: Andy Crabb 01626 832093 STELLAME: Settlement, Walkhampton, West Devon ESTELAME: Settlement, Walkhampton, West Devon Scheduled Monument UST ENTRY NUMBER: 1007434 CONDITION: Scheduled Monument UST ENTRY NUMBER: 1007434 CONDITION: Generally unsatisfactory with major localised problems PRINCIPLA VUINIERABILITY: No DESIGNATION: Utility CONTACT: Andy Crabb 01626 832093 STELLAME: Enclosure and stone hut circle 700 metres west of Sharpitor, Walkhampton, West Devon DESIGNATION: Scheduled Monument UST ENTRY NUMBER: 1019590 CONDITION: Generally satisfactory but with significant localised problems PRINCIPLA VUINIERABILITY: Plant growth NEW ENTRY: No CONDITION: Generally satisfactory but with significant localised problems Private CONTACT: Andy Crabb 01626 832093 STELLAME: Medieval settlement on Peek Hill, 240 metres and 280 metres north east of Lowery Tor, Walkhampton, West Devon DESIGNATION: Scheduled Monument UST ENTRY NUMBER: 1020237 CONDITION: Plant growth NEW ENTRY: No	CONDITION:		TREND:	Declining
Eleven stone hut circles, a length of boundary wall and a field system forming part of an unenclosed settlement on the north east slope of Sharpitor, Walkhampton, West Devon Scheduled Monument Generally unsatisfactory with major localised problems PRINCIPAL VULNERABILITY: Plant growth LUtility Plant growth Principal vulnerability: Declining PRINCIPAL VULNERABILITY: Plant growth Principal vulnerability: Declining PRINCIPAL VULNERABILITY: Plant growth Principal vulnerability: Plant growth Plant growt	PRINCIPAL VULNERABILITY:	Plant growth	NEW ENTRY?:	No
Settlement on the north east slope of Sharpitor, Walkhampton, West Devon Scheduled Monument Generally unsatisfactory with major localised problems PRINCIPAL VULNERABILITY: Plant growth Enclosure and stone hut circle 320 metres north east of Sharpitor forming part of a stone hut circle settlement, Walkhampton, West Devon Scheduled Monument Enclosure and stone hut circle 320 metres north east of Sharpitor forming part of a stone hut circle settlement, Walkhampton, West Devon Scheduled Monument Enclosure and stone hut circle 320 metres north east of Sharpitor forming part of a stone hut circle settlement, Walkhampton, West Devon Scheduled Monument Enclosure and stone hut circle 320 metres north east of Sharpitor forming part of a stone hut circle settlement, Walkhampton, West Devon Scheduled Monument Enclosure and stone hut circle 320 metres north east of Sharpitor forming part of a stone hut circle settlement problems PRINCIPAL VULNERABILITY: Plant growth New ENTRY: No CONTACT: Andy Crabb 01626 832093 STEENAME: Enclosure and stone hut circle 700 metres west of Sharpitor, Walkhampton, West Devon DESIGNATION: Scheduled Monument UST ENTRY NUMBER: 1019590 Declining Private CONDITION: Declining Private Medieval settlement on Peek Hill, 240 metres and 280 metres north east of Lowery Tor, Walkhampton, West Devon Medieval settlement on Peek Hill, 240 metres and 280 metres north east of Lowery Tor, Walkhampton, West Devon DESIGNATION: Scheduled Monument UST ENTRY NUMBER: 1020237 Declining PRINCIPAL VULNERABILITY: Declining Private Medieval settlement on Peek Hill, 240 metres and 280 metres north east of Lowery Tor, Walkhampton, West Devon DESIGNATION: Scheduled Monument Entre NAME: Medieval settlement on Peek Hill, 240 metres and 280 metres north east of Lowery Tor, Walkhampton, West Devon DESIGNATION: Scheduled Monument Entre NAME: Medieval settlement on Peek Hill, 240 metres and 280 metres north east of Lowery Tor, Walkhampton, West Devon DESIGNATION: Scheduled Monument	OWNER TYPE:	Utility	CONTACT:	Andy Crabb 01626 832093
Generally unsatisfactory with major localised problems RENDERINGIPAL VULNERABILITY: Plant growth NEW ENTRY: No OWNER TYPE: Utility CONTACT: Andy Crabb 01626 832093 ETE NAME: Enclosure and stone hut circle 320 metres north east of Sharpitor forming part of a stone hut circle settlement, Walkhampton, West Devon Scheduled Monument LIST ENTRY NUMBER: 1007434 CONDITION: Generally unsatisfactory with major localised problems Plant growth NEW ENTRY: No OWNER TYPE: Utility CONTACT: Andy Crabb 01626 832093 STEENAME: Enclosure and stone hut circle 700 metres west of Sharpitor, Walkhampton, West Devon DESIGNATION: Scheduled Monument LIST ENTRY NUMBER: 1019590 CONDITION: Generally satisfactory but with significant localised problems PRINCIPAL VULNERABILITY: Plant growth NEW ENTRY: No OWNER TYPE: No OWNER TYPE: ON TREND: Declining PRINCIPAL VULNERABILITY: No OWNER TYPE: No OWNER TYPE: ON TREND: Declining PRINCIPAL VULNERABILITY: No OWNER TYPE: No Declining PRINCIPAL VULNERABILITY: NUMBER: 1020237 CONDITION: Scheduled Monument LIST ENTRY NUMBER: 1020237 Andy Crabb 01626 832093 ESTENAME: Medieval settlement on Peek Hill, 240 metres and 280 metres north east of Lowery Tor, Walkhampton, West Devon Scheduled Monument LIST ENTRY NUMBER: 1020237 Andy Crabb 01626 832093 ESTENAME: Medieval settlement on Peek Hill, 240 metres and 280 metres north east of Lowery Tor, Walkhampton, Designation: Scheduled Monument LIST ENTRY NUMBER: 1020237 Declining PRINCIPAL VULNERABILITY: Number: 1020237 CONDITION: Scheduled Monument LIST ENTRY NUMBER: 1020237 Declining PRINCIPAL VULNERABILITY: Number: 1020237 Declining PRINCIPAL VULNERABILITY: Number: No	SITE NAME:			
PRINCIPAL VULNERABILITY: Plant growth Enclosure and stone hut circle 320 metres north east of Sharpitor forming part of a stone hut circle settlement, Walkhampton, West Devon DESIGNATION: Scheduled Monument CONDITION: Generally unsatisfactory with major localised problems Plant growth New Entry: No Declining PRINCIPAL VULNERABILITY: Plant growth Declining DESIGNATION: Scheduled Monument UST ENTRY NUMBER: 1007434 CONTACT: Andy Crabb 01626 832093 DECLINING D	DESIGNATION:	Scheduled Monument	LIST ENTRY NUMBER:	1007435
Utility CONTACT: Andy Crabb 01626 832093 Enclosure and stone hut circle 320 metres north east of Sharpitor forming part of a stone hut circle settlement, Walkhampton, West Devon DESIGNATION: Scheduled Monument LIST ENTRY NUMBER: 1007434 CONDITION: Generally unsatisfactory with major localised problems PRINCIPAL VULNERABILITY: Plant growth NEW ENTRY!: No DOWNER TYPE: Utility CONTACT: Andy Crabb 01626 832093 SETENAME: Enclosure and stone hut circle 700 metres west of Sharpitor, Walkhampton, West Devon DESIGNATION: Scheduled Monument LIST ENTRY NUMBER: 1019590 CONDITION: Generally satisfactory but with significant localised problems PRINCIPAL VULNERABILITY: Plant growth NEW ENTRY!: No DOWNER TYPE: Private CONTACT: Andy Crabb 01626 832093 Medieval settlement on Peek Hill, 240 metres and 280 metres north east of Lowery Tor, Walkhampton, West Devon DESIGNATION: Scheduled Monument LIST ENTRY NUMBER: 1020237 CONDITION: Generally satisfactory but with significant localised problems STEENAME: Medieval settlement on Peek Hill, 240 metres and 280 metres north east of Lowery Tor, Walkhampton, West Devon DESIGNATION: Scheduled Monument LIST ENTRY NUMBER: 1020237 CONDITION: Generally satisfactory but with significant localised problems PRINCIPAL VULNERABILITY: Plant growth NEW ENTRY: No	CONDITION:		TREND:	Declining
Enclosure and stone hut circle 320 metres north east of Sharpitor forming part of a stone hut circle settlement, Walkhampton, West Devon DESIGNATION: Scheduled Monument LIST ENTRY NUMBER: 1007434	PRINCIPAL VULNERABILITY:	Plant growth	NEW ENTRY?:	No
settlement, Walkhampton, West Devon Scheduled Monument Generally unsatisfactory with major localised problems FRINCIPAL VULNERABILITY: Plant growth Villity Plant growth Designation: Enclosure and stone hut circle 700 metres west of Sharpitor, Walkhampton, West Devon Designation: Scheduled Monument LIST ENTRY NUMBER: IO 19590 Generally satisfactory but with significant localised problems FRINCIPAL VULNERABILITY: Plant growth New ENTRY: No CONTACT: Andy Crabb 01626 832093 Declining PRINCIPAL VULNERABILITY: Plant growth New ENTRY: No CONTACT: Andy Crabb 01626 832093 Medieval settlement on Peek Hill, 240 metres and 280 metres north east of Lowery Tor, Walkhampton, West Devon West Devon Designation: Scheduled Monument LIST ENTRY NUMBER: IO 20237 CONDITION: Generally satisfactory but with significant localised problems FIREND: Declining Declining TREND: Declining TREND: Declining Plant growth New ENTRY: No New ENTRY: No Designation: Scheduled Monument LIST ENTRY NUMBER: IO 20237 CONDITION: Plant growth New ENTRY: Plant growth New ENTRY: No	OWNER TYPE:	Utility	CONTACT:	Andy Crabb 01626 832093
Generally unsatisfactory with major localised problems PRINCIPAL VULNERABILITY: Plant growth Utility Power and stone hut circle 700 metres west of Sharpitor, Walkhampton, West Devon DESIGNATION: Scheduled Monument CONDITION: Generally satisfactory but with significant localised problems PRINCIPAL VULNERABILITY: Plant growth Medieval settlement on Peek Hill, 240 metres and 280 metres north east of Lowery Tor, Walkhampton, West Devon DESIGNATION: Scheduled Monument EXTENDE: Declining PRINCIPAL VULNERABILITY: Plant growth Medieval settlement on Peek Hill, 240 metres and 280 metres north east of Lowery Tor, Walkhampton, West Devon DESIGNATION: Scheduled Monument EXTENDE: Declining PRINCIPAL VULNERABILITY: Plant growth UIST ENTRY NUMBER: 1020237 CONDITION: Generally satisfactory but with significant localised problems PRINCIPAL VULNERABILITY: Plant growth NEW ENTRY: No Declining	SITE NAME:		ast of Sharpitor for	ming part of a stone hut circle
problems PRINCIPAL VULNERABILITY: Plant growth Private Pr	designation:	Scheduled Monument	LIST ENTRY NUMBER:	1007434
Designation: Utility CONTACT: Andy Crabb 01626 832093 Enclosure and stone hut circle 700 metres west of Sharpitor, Walkhampton, West Devon Designation: Scheduled Monument LIST ENTRY NUMBER: 1019590 CONDITION: Generally satisfactory but with significant localised problems PRINCIPAL VULNERABILITY: Plant growth Medieval settlement on Peek Hill, 240 metres and 280 metres north east of Lowery Tor, Walkhampton, West Devon West Devon Generally satisfactory but with significant localised problems TREND: Declining Private CONTACT: Andy Crabb 01626 832093 Medieval settlement on Peek Hill, 240 metres and 280 metres north east of Lowery Tor, Walkhampton, West Devon Designation: Scheduled Monument LIST ENTRY NUMBER: 1020237 CONDITION: Generally satisfactory but with significant localised problems PRINCIPAL VULNERABILITY: Plant growth New ENTRYP: No	CONDITION:		TREND:	Declining
Enclosure and stone hut circle 700 metres west of Sharpitor, Walkhampton, West Devon DESIGNATION: Scheduled Monument LIST ENTRY NUMBER: 1019590 CONDITION: Generally satisfactory but with significant localised problems PRINCIPAL VULNERABILITY: Plant growth NEW ENTRY?: No CONTACT: Andy Crabb 01626 832093 Medieval settlement on Peek Hill, 240 metres and 280 metres north east of Lowery Tor, Walkhampton, West Devon DESIGNATION: Scheduled Monument LIST ENTRY NUMBER: 1020237 CONDITION: Generally satisfactory but with significant localised problems PRINCIPAL VULNERABILITY: Plant growth NEW ENTRY?: No	PRINCIPAL VULNERABILITY:	Plant growth	NEW ENTRY?:	No
DESIGNATION: Scheduled Monument LIST ENTRY NUMBER: 1019590 CONDITION: Generally satisfactory but with significant localised problems PRINCIPAL VULNERABILITY: Plant growth Medieval settlement on Peek Hill, 240 metres and 280 metres north east of Lowery Tor, Walkhampton, West Devon DESIGNATION: Scheduled Monument LIST ENTRY NUMBER: 1020237 Generally satisfactory but with significant localised problems PRINCIPAL VULNERABILITY: Plant growth NEW ENTRY: No	OWNER TYPE:	Utility	CONTACT:	Andy Crabb 01626 832093
Generally satisfactory but with significant localised problems PRINCIPAL VULNERABILITY: Plant growth New ENTRY?: No Medieval settlement on Peek Hill, 240 metres and 280 metres north east of Lowery Tor, Walkhampton, West Devon DESIGNATION: Scheduled Monument LIST ENTRY NUMBER: 1020237 Generally satisfactory but with significant localised problems PRINCIPAL VULNERABILITY: Plant growth New ENTRY?: No	SITE NAME:	Enclosure and stone hut circle 700 metres west of	Sharpitor, Walkha	mpton, West Devon
problems PRINCIPAL VULNERABILITY: Plant growth Private Medieval settlement on Peek Hill, 240 metres and 280 metres north east of Lowery Tor, Walkhampton, West Devon DESIGNATION: Scheduled Monument Generally satisfactory but with significant localised problems PRINCIPAL VULNERABILITY: Plant growth New ENTRY: No Declining No New ENTRY: No Declining No No New ENTRY: No No	DESIGNATION:	Scheduled Monument	LIST ENTRY NUMBER:	1019590
Private Medieval settlement on Peek Hill, 240 metres and 280 metres north east of Lowery Tor, Walkhampton, West Devon DESIGNATION: Scheduled Monument LIST ENTRY NUMBER: 1020237 CONDITION: Generally satisfactory but with significant localised problems PRINCIPAL VULNERABILITY: Plant growth Andy Crabb 01626 832093 LUST ENTRY NUMBER: 1020237 Declining NEW ENTRY: No	CONDITION:		TREND:	Declining
Medieval settlement on Peek Hill, 240 metres and 280 metres north east of Lowery Tor, Walkhampton, West Devon DESIGNATION: Scheduled Monument LIST ENTRY NUMBER: 1020237 Generally satisfactory but with significant localised problems PRINCIPAL VULNERABILITY: Plant growth NEW ENTRY: No	PRINCIPAL VULNERABILITY:	Plant growth	NEW ENTRY?:	No
West Devon DESIGNATION: Scheduled Monument Generally satisfactory but with significant localised problems PRINCIPAL VULNERABILITY: Plant growth West Devon LIST ENTRY NUMBER: 1020237 Declining NEW ENTRY: No	OWNER TYPE:	Private	CONTACT:	Andy Crabb 01626 832093
Generally satisfactory but with significant localised problems PRINCIPAL VULNERABILITY: Plant growth Generally satisfactory but with significant localised problems TREND: Declining No	SITE NAME:		280 metres north e	east of Lowery Tor, Walkhampton,
problems problems PRINCIPAL VULNERABILITY: Plant growth NEW ENTRY: No	DESIGNATION:	Scheduled Monument	LIST ENTRY NUMBER:	1020237
·	CONDITION:		TREND:	Declining
OWNER TYPE: Utility CONTACT: Andy Crabb 01626 832093	PRINCIPAL VULNERABILITY:	Plant growth	NEW ENTRY?:	No
	OWNER TYPE:	Utility	CONTACT:	Andy Crabb 01626 832093

- Immediate risk of further rapid deterioration or loss of fabric; no
- B Immediate risk of further rapid deterioration or loss of fabric; solution agreed but not yet implemented.

 C Slow decay; no solution agreed.

- D Slow decay; solution agreed but F not yet implemented.

 E Under repair or in fair to good repair, but no user identified; or under threat of vacancy with no obvious new user (applicable only to buildings capable of beneficial use) use).

Repair scheme in progress and (where applicable) end use or user identified; or functionally redundant buildings with new use agreed but not yet implemented.

NOTE Last year's priority category is shown in brackets (otherwise, New Entry is noted).

SITE NAME:	Prehistoric coaxial field system and cairns, an histo around Peek Hill, Walkhampton, West Devon	ric enclosure and p	art of KAF Sharpitor, situated on and
designation:	Scheduled Monument	LIST ENTRY NUMBER:	1020238
CONDITION:	Generally satisfactory but with significant localised problems	TREND:	Declining
PRINCIPAL VULNERABILITY:	Plant growth	NEW ENTRY?:	No
OWNER TYPE:	Mixed, multiple owners	CONTACT:	Andy Crabb 01626 832093
ITE NAME:	Round cairn 340 metres ESE of Norsworthy Bridge	e, Walkhampton, V	Vest Devon
DESIGNATION:	Scheduled Monument	LIST ENTRY NUMBER:	1008651
CONDITION:	Generally unsatisfactory with major localised problems	TREND:	Declining
PRINCIPAL VULNERABILITY:	Plant growth	NEW ENTRY?:	No
OWNER TYPE:	Utility	CONTACT:	Andy Crabb 01626 832093
ITE NAME:	Stone alignment, two round cairns and a length of Sharpitor and Leeden Tor, Walkhampton, West D	Walkhampton Con evon	nmon reave lying in a valley between
DESIGNATION:	Scheduled Monument	LIST ENTRY NUMBER:	1007433
CONDITION:	Generally satisfactory but with significant localised problems	TREND:	Declining
PRINCIPAL VULNERABILITY:	Plant growth	NEW ENTRY?:	No
OWNER TYPE:	Mixed, multiple owners	CONTACT:	Andy Crabb 01626 832093
ITE NAME:	Stone hut circle 155 metres east of Sharpitor, Wal	khampton, West D	evon
DESIGNATION:	Scheduled Monument	LIST ENTRY NUMBER:	1007421
CONDITION:	Generally satisfactory but with significant localised problems	TREND:	Declining
PRINCIPAL VULNERABILITY:	Plant growth	NEW ENTRY?:	No
OWNER TYPE:	Charity (non-heritage)	CONTACT:	Andy Crabb 01626 832093
ITE NAME:	Stone hut circle 240 metres south of Down Tor, V	Valkhampton, Wes	t Devon
DESIGNATION:	Scheduled Monument	LIST ENTRY NUMBER:	1008641
CONDITION:	Generally satisfactory but with significant localised problems	TREND:	Declining
PRINCIPAL VULNERABILITY:	Plant growth	NEW ENTRY?:	No
OWNER TYPE:	Utility	CONTACT:	Andy Crabb 01626 832093
SITE NAME:	Stone hut circle 315 metres north east of Sharpito Walkhampton, West Devon	r forming part of a	stone hut circle settlement,
DESIGNATION:	Scheduled Monument	LIST ENTRY NUMBER:	1007436
CONDITION:	Generally satisfactory but with significant localised problems	TREND:	Declining
PRINCIPAL VULNERABILITY:	Plant growth	NEW ENTRY?:	No
OWNER TYPE:	Utility	CONTACT:	Andy Crabb 01626 832093
ITE NAME:	Stone hut circle 350 metres north east of Sharpito Walkhampton, West Devon	r forming part of a	stone hut circle settlement,
DESIGNATION:	Scheduled Monument	LIST ENTRY NUMBER:	1007437
CONDITION:	Generally unsatisfactory with major localised problems	TREND:	Declining
PRINCIPAL VULNERABILITY:	Plant growth	NEW ENTRY?:	No
OWNER TYPE:	Utility	CONTACT:	Andy Crabb 01626 832093
OWNER TYPE:	•		

- Immediate risk of further rapid deterioration or loss of fabric; no
- B Immediate risk of further rapid deterioration or loss of fabric; solution agreed but not yet implemented.

 C Slow decay; no solution agreed.

- D Slow decay; solution agreed but F not yet implemented.

 E Under repair or in fair to good repair, but no user identified; or under threat of vacancy with no obvious new user (applicable only to buildings capable of beneficial use) use).

Repair scheme in progress and (where applicable) end use or user identified; or functionally redundant buildings with new use agreed but not yet implemented.

NOTE Last year's priority category is shown in brackets (otherwise, New Entry is noted).

ABBREVIATIONS

SITE NAME:	Stone hut circle 370 metres north east of Sharpito Walkhampton, West Devon	r forming part of a	stone hut circle settlement,
DESIGNATION:	Scheduled Monument	LIST ENTRY NUMBER:	1007438
CONDITION:	Generally unsatisfactory with major localised problems	TREND:	Declining
PRINCIPAL VULNERABILITY:	Plant growth	NEW ENTRY?:	No
OWNER TYPE:	Utility	CONTACT:	Andy Crabb 01626 832093
SITE NAME:	Stone hut circle settlement 250 metres east of Cur	ckoo Rock, Walkha	ımpton, West Devon
DESIGNATION:	Scheduled Monument	LIST ENTRY NUMBER:	1021057
CONDITION:	Generally satisfactory but with significant localised problems	TREND:	Declining
PRINCIPAL VULNERABILITY:	Plant growth	NEW ENTRY?:	No
OWNER TYPE:	Utility	CONTACT:	Andy Crabb 01626 832093
SITE NAME:	Stone hut circle settlement, irregular aggregate field system, two long houses and a medieval and post- medieval field system 700 metres SSW of Black Tor, Walkhampton, West Devon		
DESIGNATION:	Scheduled Monument	LIST ENTRY NUMBER:	1011170
CONDITION:	Generally satisfactory but with significant localised problems	TREND:	Declining
PRINCIPAL VULNERABILITY:	Plant growth	NEW ENTRY?:	No
OWNER TYPE:	Utility	CONTACT:	Andy Crabb 01626 832093
SITE NAME:	Tinworks and other archaeological remains in the Tor, Walkhampton, West Devon	Meavy valley at Star	nlake, Black Tor, Hart Tor and Cram
DESIGNATION:	Scheduled Monument	LIST ENTRY NUMBER:	1020129
CONDITION:	Generally satisfactory but with significant localised problems	TREND:	Declining
PRINCIPAL VULNERABILITY:	Plant growth	NEW ENTRY?:	No
OWNER TYPE:	Utility	CONTACT:	Andy Crabb 01626 832093
SITE NAME:	Two stone hut circles 570 metres south west of Down Tor, Walkhampton, West Devon		
DESIGNATION:	Scheduled Monument	LIST ENTRY NUMBER:	1019572
CONDITION:	Generally unsatisfactory with major localised problems	TREND:	Declining
PRINCIPAL VULNERABILITY:	Plant growth	NEW ENTRY?:	No
OWNER TYPE:	Utility	CONTACT:	Andy Crabb 01626 832093
SITE NAME:	Two stone hut circles, a reave, round cairn and sh	elter south east of	Sharpitor, Walkhampton, West Devo
DESIGNATION:	Scheduled Monument	LIST ENTRY NUMBER:	1011167
CONDITION:	Generally satisfactory but with significant localised problems	TREND:	Declining
PRINCIPAL VULNERABILITY:	Plant growth	NEW ENTRY?:	No
OWNER TYPE:	Utility	CONTACT:	Andy Crabb 01626 832093
SITE NAME:	Unenclosed stone hut circle settlement 370 metre	s south west of Ro	utrundle, Walkhampton, West Devo
DESIGNATION:	Scheduled Monument	LIST ENTRY NUMBER:	1019565
CONDITION:	Generally satisfactory but with significant localised problems	TREND:	Declining
PRINCIPAL VULNERABILITY:	Plant growth	NEW ENTRY?:	No
OWNER TYPE:	Private	CONTACT:	Andy Crabb 01626 832093

- Immediate risk of further rapid deterioration or loss of fabric; no
- B Immediate risk of further rapid deterioration or loss of fabric; solution agreed but not yet implemented.

 C Slow decay; no solution agreed.

- D Slow decay; solution agreed but F not yet implemented.

 E Under repair or in fair to good repair, but no user identified; or under threat of vacancy with no obvious new user (applicable only to buildings capable of beneficial use) use).

Repair scheme in progress and (where applicable) end use or user identified; or functionally redundant buildings with new use agreed but not yet implemented.

NOTE Last year's priority category is shown in brackets (otherwise, New Entry is noted).

SITE NAME:	Enclosure and stone hut circle 770 metres south of Cox Tor, Whitchurch, West Devon		
DESIGNATION:	Scheduled Monument	LIST ENTRY NUMBER:	1020006
CONDITION:	Generally satisfactory but with significant localised problems	TREND:	Declining
PRINCIPAL VULNERABILITY:	Plant growth	NEW ENTRY?:	No
OWNER TYPE:	Crown	CONTACT:	Andy Crabb 01626 832093
SITE NAME:	Eluvial tin streamworks and prehistoric coaxial field system together with other archaeological remains on Whitchurch Common, Whitchurch / Peter Tavy / Sampford Spiney, West Devon		
	Trincerial cir Gorinion, Trincerial cir / Tecci Tavy / C	ampior a spiricy, v	vest Devoil
DESIGNATION:	Scheduled Monument	LIST ENTRY NUMBER:	1020089
DESIGNATION: CONDITION:	,		
	Scheduled Monument Generally satisfactory but with significant localised	LIST ENTRY NUMBER:	1020089

EAST DEVON



SITE NAME: Dunkeswell Abbey, Dunkeswell Scheduled Monument and Listed DESIGNATION: Building grade II, 3 LBs CONDITION: Very bad N/A PRIORITY CATEGORY: A(A)OWNER TYPE: Charity (heritage)

Remains of gatehouse. There is cracking to elevations and failure of mortar pointing. Remains of west range also showing cracking. Mortar failure and instability. Historic England has been monitoring both the gatehouse and west range. Historic England offered grant-aid in 2016.

© Historic England

LIST ENTRY NUMBER: 1009303 and 1098253

Contact: Charlotte Russell 01271 831505



SITE NAME: Poltimore House, Poltimore DESIGNATION: Listed Building grade II* CONDITION: Very bad OCCUPANCY: Vacant/not in use PRIORITY CATEGORY: A (A) OWNER TYPE: Charity (heritage) LIST ENTRY NUMBER: 1098310

C16 country house with later additions. Acquired by a trust with funding from Historic England and the Local Planning Authority in 1997. Urgent works carried out in 1998 to make the building wind/weathertight. Emergency roof cover erected 2006. A feasibility study was undertaken in 2007 with grant from Architectural Heritage Fund and Historic England. Historic England is offering technical advice to the Trust to help find a repair solution for the house but extensive works are still required.

Contact: Annie Evans 0117 975 1308

© Historic England



SITE NAME: Stable block at Bishop's Court, Clyst St Mary, Sowton DESIGNATION: Listed Building grade I CONDITION: Very bad OCCUPANCY: Vacant/not in use PRIORITY CATEGORY: C (C) OWNER TYPE: Private

Large mid-C14 barn with arch-braced base-cruck roof of seven bays, and long early C16 range of stables. The site is unused with a temporary corrugated roof. The owners undertook a Historic England grant-aided feasibility study into potential uses, completed 2011.

LIST ENTRY NUMBER: 1333998 Contact: Sarah Ball 0117 975 0666 © Historic England

PRIORITY CATEGORIES

- Immediate risk of further rapid deterioration or loss of fabric; no
- solution agreed. Immediate risk of further rapid deterioration or loss of fabric; solution agreed but not yet implemented.
- C Slow decay; no solution agreed.
- Under repair or in fair to good repair, but no user identified; or under threat of vacancy with no obvious new user (applicable only to buildings capable of beneficial
- Repair scheme in progress and (where applicable) end use or user identified; or functionally redundant buildings with new use agreed but not yet implemented.

Last year's priority category is shown in brackets (otherwise, New Entry is noted).

ABBREVIATIONS

Conservation Area Listed Building Local Planning Authority National Park I PA ΝP RPG Registered Park and Garden Scheduled Monument Unitary Authority World Heritage Site



0	Historic	England	

SITE NAME:	Tithe barn at Bishop's Court, Sowton
DESIGNATION:	Listed Building grade I
CONDITION:	Very bad
OCCUPANCY:	Vacant/not in use
PRIORITY CATEGORY:	C (C)
OWNER TYPE:	Private

Long early C16 range of stables attached to Bishop's Court tithe barn. Site is not in use. Historic England funded a feasibility study, which was completed in 2011.

Contact: Sarah Ball 0117 975 0666



SITE NAME:	Church of St Michael and All Angels, Awliscombe
DESIGNATION:	Listed Place of Worship grade I
CONDITION:	Poor
PRIORITY CATEGORY:	C (C)
OWNER TYPE:	Religious organisation
LIST ENTRY NUMBER:	1098097

1164637

LIST ENTRY NUMBER:

LIST ENTRY NUMBER:

Parish church. Largely late C15/early C16, mostly rebuilt in 1846 by Robert Medley Fulford. Mostly local flint with Beerstone dressings and a slate roof. A grand church with medieval and C19 features. Tower roof and valley gutter in a poor condition. Some other minor areas of concern.

© Historic England



© Historic England

SITE NAME:	Church of St Andrew, Church Street, Chardstock
DESIGNATION:	Listed Place of Worship grade II*, CA
CONDITION:	Poor
PRIORITY CATEGORY:	C (D)
OWNER TYPE:	Religious organisation

1333540

Large parish church, mainly C19. Rainwater system needs complete overhauling. South-facing gables and valley gutters need work. Green mould in south transept at high level and the building is damp with poor stonework. The building has been a victim of heritage crime.

Contact: Annie Evans 0117 975 1308

Contact: Annie Evans 0117 975 1308



© Historic England

SITE NAME:	Church of Holy Trinity, Dunkeswell
DESIGNATION:	Listed Place of Worship grade II, SM
CONDITION:	Poor
PRIORITY CATEGORY:	C (C)
OWNER TYPE:	Religious organisation
LIST ENTRY NUMBER:	1308999

1308999

Parish church, built on the site of Dunkeswell Abbey Church in 1842. Local stone and flint rubble with Hamstone dressings and detail and a slate roof. The roofs have had substantial leaks which have caused significant water ingress. This has damaged the internal plaster. The congregation reroofed the church in 2015, but in 2016 considerable interior work is still required and glazing is also in poor condition.

Contact: Annie Evans 0117 975 1308



© Historic England

SITE NAME:	Church of St Michael, Honiton
DESIGNATION:	Listed Place of Worship grade II*
CONDITION:	Poor
PRIORITY CATEGORY:	C (C)
OWNER TYPE:	Religious organisation
LIST ENTRY NUMBER:	1306112

Former parish church, now chapel-of-ease. Dates mainly from late C15. Interior destroyed by fire and rebuilt 1912. Metal corroding internally in arcaded capital heads.

Contact: Annie Evans 0117 975 1308

PRIORITY CATEGORIES

- Immediate risk of further rapid deterioration or loss of fabric; no
- solution agreed. Immediate risk of further rapid deterioration or loss of fabric; solution agreed but not yet implemented.
- Slow decay; no solution agreed.
- Under repair or in fair to good repair, but no user identified; or under threat of vacancy with no obvious new user (applicable only to buildings capable of beneficial
- Repair scheme in progress and (where applicable) end use or user identified; or functionally redundant buildings with new use agreed but not yet implemented.

Last year's priority category is shown in brackets (otherwise, New Entry is noted).

ABBREVIATIONS

Conservation Area Listed Building Local Planning Authority National Park I PA ΝP Registered Park and Garden Scheduled Monument RPG UA Unitary Authority
WHS World Heritage Site



© Historic England

© Historic England

SITE NAME:	Church of St Paul, High Street, Honiton
DESIGNATION:	Listed Place of Worship grade I CA
CONDITION	D

PRIORITY CATEGORY: C (D)

OWNER TYPE: Religious organisation

LIST ENTRY NUMBER: 1116954

Parish church. Completed 1838 by Charles Fowler, architect. Romanesque style with apse. Seven bays with round-arched aisle and clerestorey windows. Galleries. Restored 1849. Stone and plaster falling internally. Beerstone hoodmoulds are cement on nails which is causing decay problems. Windows are in need of repair and there are cracks in tower.

Contact: Annie Evans 0117 975 1308

	THE PARTY OF
ZNE	1 1 1

	SIT
	DE
-	CC
	PRI
1	OV
400	

E NAME: Church of St Michael, Church Hill, Otterton Listed Place of Worship grade SIGNATION: II*, CA ONDITION: Poor IORITY CATEGORY: D (C) WNER TYPE: Religious organisation LIST ENTRY NUMBER:

1281083

There are some significant problems with the roofs (many slipped, missing or broken tiles). The design of the gutters has led to widespread saturation of the wall heads, and this in turn has led to large areas of salt presence and mould growth in the interior of the church. The church has been awarded a Heritage Lottery Fund Grant for Places of Worship for project development, and in 2016 is working up proposals for the repairs.

Contact: Annie Evans 0117 975 1308

Newenham Abbey, Axminster		
Scheduled Monument, 3 LBs	LIST ENTRY NUMBER:	1011671
Extensive significant problems	TREND:	Declining
Arable ploughing	NEW ENTRY?:	No
Private, multiple owners	CONTACT:	Charlotte Russell 01271 831505
Trinity Beacon, Axminster		
Scheduled Monument	LIST ENTRY NUMBER:	1017950
Generally satisfactory but with significant localised problems	TREND:	Declining
Scrub/tree growth	NEW ENTRY?:	No
Private, multiple owners	CONTACT:	Charlotte Russell 01271 831505
Hawkesdown Camp and associated outwork, Axmo	outh	
Scheduled Monument	LIST ENTRY NUMBER:	1017775
Generally satisfactory but with significant localised problems	TREND:	Stable
Forestry	NEW ENTRY?:	No
Private	CONTACT:	Charlotte Russell 01271 831505
Bowl barrow 400 metres north east of Common Fa	rm, Aylesbeare	
Scheduled Monument	LIST ENTRY NUMBER:	1017770
Extensive significant problems	TREND:	Declining
Other	NEW ENTRY?:	No
Private	CONTACT:	Charlotte Russell 01271 831505
Private Bowl barrow 210 metres north east of Starved Oak		
	Extensive significant problems Arable ploughing Private, multiple owners Trinity Beacon, Axminster Scheduled Monument Generally satisfactory but with significant localised problems Scrub/tree growth Private, multiple owners Hawkesdown Camp and associated outwork, Axmosociated Monument Generally satisfactory but with significant localised problems Scheduled Monument Generally satisfactory but with significant localised problems Forestry Private Bowl barrow 400 metres north east of Common Factoreduled Monument Extensive significant problems	Extensive significant problems Arable ploughing Private, multiple owners Scheduled Monument Generally satisfactory but with significant localised problems Contact: Contact: Contact: Trend: Trend: Trend: Contact: Trend: Trend: Contact: Trend: Contact: Contact: Trend: Trend: Contact: Trend: Trend:

PRIORITY CATEGORIES

PRINCIPAL VULNERABILITY:

OWNER TYPE:

- Immediate risk of further rapid deterioration or loss of fabric; no
- solution agreed. Immediate risk of further rapid deterioration or loss of fabric; solution agreed but not yet implemented.
- C Slow decay; no solution agreed.
- Slow decay; solution agreed but F not yet implemented.

Private, multiple owners

Arable ploughing

- Under repair or in fair to good repair, but no user identified; or under threat of vacancy with no obvious new user (applicable only to buildings capable of beneficial
- Repair scheme in progress and (where applicable) end use or user identified; or functionally redundant buildings with new use agreed but not yet implemented.

NEW ENTRY?:

CONTACT:

Last year's priority category is shown in brackets (otherwise, New Entry is noted).

No

ABBREVIATIONS

Charlotte Russell 01271 831505

Conservation Area Listed Building Local Planning Authority National Park LPA ΝP RPG Registered Park and Garden Scheduled Monument Unitary Authority World Heritage Site

SITE NAME:	Bowl barrow in Long Plantation, 610 metres north	east of Starved Oa	ık Cross, Brampford Speke
DESIGNATION:	Scheduled Monument	LIST ENTRY NUMBER:	1010636
CONDITION:	Extensive significant problems	TREND:	Declining
PRINCIPAL VULNERABILITY:	Animal burrowing - extensive	NEW ENTRY?:	No
OWNER TYPE:	Private, multiple owners	CONTACT:	Charlotte Russell 01271 831505
SITE NAME:	Bowl barrow in Long Plantation, 680 metres north	east of Starved Oa	ık Cross, Brampford Speke
DESIGNATION:	Scheduled Monument	LIST ENTRY NUMBER:	1010634
CONDITION:	Extensive significant problems	TREND:	Declining
PRINCIPAL VULNERABILITY:	Animal burrowing - extensive	NEW ENTRY?:	No
OWNER TYPE:	Private, multiple owners	CONTACT:	Charlotte Russell 01271 831505
SITE NAME:	Bowl barrow 320 metres north east of Starved Oa	k Cross, Brampfor	d Speke / Upton Pyne
DESIGNATION:	Scheduled Monument	LIST ENTRY NUMBER:	1010632
CONDITION:	Extensive significant problems	TREND:	Declining
PRINCIPAL VULNERABILITY:	Arable ploughing	NEW ENTRY?:	No
OWNER TYPE:	Private, multiple owners	CONTACT:	Charlotte Russell 01271 831505
SITE NAME:	Two bowl barrows at Big Wood, 580 metres sout Exmouth	h west and 470 met	tres south of Moorland Cottage,
DESIGNATION:	Scheduled Monument	LIST ENTRY NUMBER:	1017949
CONDITION:	Generally satisfactory but with significant localised problems	TREND:	Declining
PRINCIPAL VULNERABILITY:	Forestry	NEW ENTRY?:	No
OWNER TYPE:	Mixed, multiple owners	CONTACT:	Charlotte Russell 01271 831505
SITE NAME:	Round barrow cemetery on Broad Down, Farway	/ Southleigh	
DESIGNATION:	Scheduled Monument	LIST ENTRY NUMBER:	1017642
CONDITION:	Extensive significant problems	TREND:	Improving
PRINCIPAL VULNERABILITY:	Deterioration - in need of management	NEW ENTRY?:	No
OWNER TYPE:	Mixed, multiple owners	CONTACT:	Charlotte Russell 01271 831505
SITE NAME:	A bowl barrow 370 metres WNW of Ring-in-the-Gittisham Hill, Gittisham	Mire, forming part o	of a round barrow cemetery on
DESIGNATION:	Scheduled Monument	LIST ENTRY NUMBER:	1014249
CONDITION:	Generally unsatisfactory with major localised problems	TREND:	Declining
PRINCIPAL VULNERABILITY:	Plant growth	NEW ENTRY?:	No
OWNER TYPE:	Private	CONTACT:	Charlotte Russell 01271 831505
SITE NAME:	A bowl barrow 460 metres NNW of Ring-in-the-N Gittisham Hill, Gittisham	lire, forming part o	f a round barrow cemetery on
DESIGNATION:	Scheduled Monument	LIST ENTRY NUMBER:	1014248
CONDITION:	Generally satisfactory but with significant localised problems	TREND:	Declining
PRINCIPAL VULNERABILITY:	Plant growth	NEW ENTRY?:	No
OWNER TYPE:	Private	CONTACT:	Charlotte Russell 01271 831505

- Immediate risk of further rapid deterioration or loss of fabric; no
- B Immediate risk of further rapid deterioration or loss of fabric; solution agreed but not yet implemented.

 C Slow decay; no solution agreed.

- D Slow decay; solution agreed but not yet implemented.

 E Under repair or in fair to good repair, but no user identified; or under threat of vacancy with no obvious new user (applicable only to buildings capable of beneficial use) use).

Repair scheme in progress and (where applicable) end use or user identified; or functionally redundant buildings with new use agreed but not yet implemented.

NOTE Last year's priority category is shown in brackets (otherwise, New Entry is noted).

ABBREVIATIONS

SITE NAME:	A bowl barrow 500 metres WNW of Ring-in-the-I Gittisham Hill, Gittisham	Mire, forming part	of a round barrow cemetery on
DESIGNATION:	Scheduled Monument	LIST ENTRY NUMBER:	1014250
CONDITION:	Extensive significant problems	TREND:	Declining
PRINCIPAL VULNERABILITY:	Plant growth	NEW ENTRY?:	No
OWNER TYPE:	Private	CONTACT:	Charlotte Russell 01271 831505
ITE NAME:	A bowl barrow 570 metres NNE of Putts Corner, Hill, Gittisham	forming part of a r	ound barrow cemetery on Gittisham
DESIGNATION:	Scheduled Monument	LIST ENTRY NUMBER:	1014254
CONDITION:	Generally unsatisfactory with major localised problems	TREND:	Declining
PRINCIPAL VULNERABILITY:	Plant growth	NEW ENTRY?:	No
OWNER TYPE:	Private	CONTACT:	Charlotte Russell 01271 831505
ITE NAME:	A cairn 450 metres WNW of Putts Corner, forming Gittisham	ng part of a round l	parrow cemetery on Gittisham Hill,
DESIGNATION:	Scheduled Monument	LIST ENTRY NUMBER:	1014255
CONDITION:	Generally unsatisfactory with major localised problems	TREND:	Declining
PRINCIPAL VULNERABILITY:	Scrub/tree growth	NEW ENTRY?:	No
OWNER TYPE:	Commercial company	CONTACT:	Charlotte Russell 01271 831505
TE NAME:	A ring cairn and bowl barrow 54 metres NNE of P Gittisham Hill, Gittisham	utts Corner, formi	ng part of a round barrow cemetery o
DESIGNATION:	Scheduled Monument	LIST ENTRY NUMBER:	1014253
CONDITION:	Generally unsatisfactory with major localised problems	TREND:	Declining
RINCIPAL VULNERABILITY:	Scrub/tree growth	NEW ENTRY?:	No
OWNER TYPE:	Private	CONTACT:	Charlotte Russell 01271 831505
ITE NAME:	A bowl barrow 420 metres NNW of Ring-in-the-N Gittisham Hill, Gittisham / Honiton	lire, forming part o	f a round barrow cemetery on
DESIGNATION:	Scheduled Monument	LIST ENTRY NUMBER:	1014247
CONDITION:	Generally unsatisfactory with major localised problems	TREND:	Declining
PRINCIPAL VULNERABILITY:	Scrub/tree growth	NEW ENTRY?:	No
OWNER TYPE:	Private	CONTACT:	Charlotte Russell 01271 831505
ITE NAME:	Two bowl barrows, 220 metres ESE of Putts Corn Hill, Gittisham / Sidmouth	er, forming part of	a round barrow cemetery on Gittisha
DESIGNATION:	Scheduled Monument	LIST ENTRY NUMBER:	1014251
CONDITION:	Generally satisfactory but with significant localised problems	TREND:	Declining
RINCIPAL VULNERABILITY:	Scrub/tree growth	NEW ENTRY?:	No
OWNER TYPE:	Mixed, multiple owners	CONTACT:	Charlotte Russell 01271 831505
ITE NAME:	Membury Castle, Membury		
DESIGNATION:	Scheduled Monument	LIST ENTRY NUMBER:	1017951
CONDITION:	Extensive significant problems	TREND:	Declining
RINCIPAL VULNERABILITY:	Plant growth	NEW ENTRY?:	No
OWNER TYPE:	Mixed, multiple owners	CONTACT:	Charlotte Russell 01271 831505

- Immediate risk of further rapid deterioration or loss of fabric; no
- B Immediate risk of further rapid deterioration or loss of fabric; solution agreed but not yet implemented.

 C Slow decay; no solution agreed.

- D Slow decay; solution agreed but F not yet implemented.

 E Under repair or in fair to good repair, but no user identified; or under threat of vacancy with no obvious new user (applicable only to buildings capable of beneficial use) use).

Repair scheme in progress and (where applicable) end use or user identified; or functionally redundant buildings with new use agreed but not yet implemented.

NOTE Last year's priority category is shown in brackets (otherwise, New Entry is noted).

ABBREVIATIONS

	Two bowl barrows north of Green Lane, 430 metr	res and 330 metres	west of Rewe Cross, Nether Exe
DESIGNATION:	Scheduled Monument	LIST ENTRY NUMBER:	1016565
CONDITION:	Extensive significant problems	TREND:	Declining
PRINCIPAL VULNERABILITY:	Arable ploughing	NEW ENTRY?:	No
OWNER TYPE:	Private	CONTACT:	Charlotte Russell 01271 831505
SITE NAME:	Belbury Castle, Ottery St. Mary		
DESIGNATION:	Scheduled Monument	LIST ENTRY NUMBER:	1017774
CONDITION:	Unknown	TREND:	Unknown
PRINCIPAL VULNERABILITY:	Scrub/tree growth	NEW ENTRY?:	No
OWNER TYPE:	Private	CONTACT:	Charlotte Russell 01271 831505
SITE NAME:	Promontory fort on Seaton Down, Seaton		
DESIGNATION:	Scheduled Monument	LIST ENTRY NUMBER:	1017776
CONDITION:	Generally satisfactory but with significant localised problems	TREND:	Declining
PRINCIPAL VULNERABILITY:	Stock erosion - moderate	NEW ENTRY?:	No
OWNER TYPE:	Utility	CONTACT:	Charlotte Russell 01271 831505
SITE NAME:	A bowl barrow 120 metres south west of Ring-in-t Gittisham Hill, Sidmouth	he-Mire, forming p	art of a round barrow cemetery on
DESIGNATION:	Scheduled Monument	LIST ENTRY NUMBER:	1014246
CONDITION:	Generally unsatisfactory with major localised problems	TREND:	Declining
PRINCIPAL VULNERABILITY:	Plant growth	NEW ENTRY?:	No
OWNER TYPE:	Private	CONTACT:	Charlotte Russell 01271 831505
SITE NAME:	Cross ridge dyke extending north and south of The	e Three Horse Sho	es Inn, Southleigh / Branscombe
DESIGNATION:	Scheduled Monument	LIST ENTRY NUMBER:	1017771
CONDITION:	Extensive significant problems	TREND:	Declining
PRINCIPAL VULNERABILITY:	Arable ploughing	NEW ENTRY?:	No
OWNER TYPE:	Private, multiple owners	CONTACT:	Charlotte Russell 01271 831505
ITE NAME:	Stockland Great Castle, Stockland		
DESIGNATION:	Scheduled Monument	LIST ENTRY NUMBER:	1017952
	Scheduled Monument Extensive significant problems	LIST ENTRY NUMBER:	1017952 Declining
CONDITION:			
CONDITION: PRINCIPAL VULNERABILITY:	Extensive significant problems	TREND:	Declining
CONDITION: PRINCIPAL VULNERABILITY: DWNER TYPE:	Extensive significant problems Arable ploughing	TREND: NEW ENTRY?: CONTACT:	Declining No
CONDITION: PRINCIPAL VULNERABILITY: DWNER TYPE: SITE NAME:	Extensive significant problems Arable ploughing Mixed, multiple owners	TREND: NEW ENTRY?: CONTACT:	Declining No
CONDITION: PRINCIPAL VULNERABILITY: DWNER TYPE: ITE NAME: DESIGNATION:	Extensive significant problems Arable ploughing Mixed, multiple owners Bowl barrow 470 metres east of Fortescue, Stoke	TREND: NEW ENTRY?: CONTACT: Canon	Declining No Charlotte Russell 01271 831505
CONDITION: PRINCIPAL VULNERABILITY: DWNER TYPE: SITE NAME: DESIGNATION: CONDITION:	Extensive significant problems Arable ploughing Mixed, multiple owners Bowl barrow 470 metres east of Fortescue, Stoke Scheduled Monument Extensive significant problems Arable ploughing	TREND: NEW ENTRY?: CONTACT: Canon LIST ENTRY NUMBER:	Declining No Charlotte Russell 01271 831505
CONDITION: PRINCIPAL VULNERABILITY: DWNER TYPE: DESIGNATION: CONDITION: PRINCIPAL VULNERABILITY:	Extensive significant problems Arable ploughing Mixed, multiple owners Bowl barrow 470 metres east of Fortescue, Stoke Scheduled Monument Extensive significant problems	TREND: NEW ENTRY?: CONTACT: Canon LIST ENTRY NUMBER: TREND:	Declining No Charlotte Russell 01271 831505 1016564 Declining
CONDITION: PRINCIPAL VULNERABILITY: DWNER TYPE: SITE NAME: DESIGNATION: CONDITION: PRINCIPAL VULNERABILITY: DWNER TYPE:	Extensive significant problems Arable ploughing Mixed, multiple owners Bowl barrow 470 metres east of Fortescue, Stoke Scheduled Monument Extensive significant problems Arable ploughing	TREND: NEW ENTRY?: CONTACT: Canon LIST ENTRY NUMBER: TREND: NEW ENTRY?: CONTACT:	Declining No Charlotte Russell 01271 831505 1016564 Declining No Charlotte Russell 01271 831505
CONDITION: PRINCIPAL VULNERABILITY: OWNER TYPE: SITE NAME: DESIGNATION: CONDITION: PRINCIPAL VULNERABILITY: OWNER TYPE: SITE NAME:	Extensive significant problems Arable ploughing Mixed, multiple owners Bowl barrow 470 metres east of Fortescue, Stoke Scheduled Monument Extensive significant problems Arable ploughing Mixed, multiple owners	TREND: NEW ENTRY?: CONTACT: Canon LIST ENTRY NUMBER: TREND: NEW ENTRY?: CONTACT:	Declining No Charlotte Russell 01271 831505 1016564 Declining No Charlotte Russell 01271 831505
CONDITION: PRINCIPAL VULNERABILITY: DWNER TYPE: SITE NAME: CONDITION: PRINCIPAL VULNERABILITY: DWNER TYPE: SITE NAME: DESIGNATION:	Extensive significant problems Arable ploughing Mixed, multiple owners Bowl barrow 470 metres east of Fortescue, Stoke of Scheduled Monument Extensive significant problems Arable ploughing Mixed, multiple owners Roman villa 300 yards (270 metres) SSW of Holcon	TREND: NEW ENTRY?: CONTACT: Canon LIST ENTRY NUMBER: TREND: NEW ENTRY?: CONTACT: mbe Farm, Uplyme	Declining No Charlotte Russell 01271 831505 1016564 Declining No Charlotte Russell 01271 831505
DESIGNATION: CONDITION: PRINCIPAL VULNERABILITY: OWNER TYPE: SITE NAME: DESIGNATION: CONDITION: PRINCIPAL VULNERABILITY: OWNER TYPE: SITE NAME: DESIGNATION: CONDITION: PRINCIPAL VULNERABILITY: PRINCIPAL VULNERABILITY:	Extensive significant problems Arable ploughing Mixed, multiple owners Bowl barrow 470 metres east of Fortescue, Stoke Scheduled Monument Extensive significant problems Arable ploughing Mixed, multiple owners Roman villa 300 yards (270 metres) SSW of Holcon Scheduled Monument	TREND: NEW ENTRY?: CONTACT: Canon LIST ENTRY NUMBER: TREND: NEW ENTRY?: CONTACT: mbe Farm, Uplyme LIST ENTRY NUMBER:	Declining No Charlotte Russell 01271 831505 1016564 Declining No Charlotte Russell 01271 831505

- Immediate risk of further rapid deterioration or loss of fabric; no
- B Immediate risk of further rapid deterioration or loss of fabric; solution agreed but not yet implemented.

 C Slow decay; no solution agreed.

- D Slow decay; solution agreed but F not yet implemented.

 E Under repair or in fair to good repair, but no user identified; or under threat of vacancy with no obvious new user (applicable only to buildings capable of beneficial use) use).
 - Repair scheme in progress and (where applicable) end use or user identified; or functionally redundant buildings with new use agreed but not yet implemented.

NOTE Last year's priority category is shown in brackets (otherwise, New Entry is noted).

ABBREVIATIONS

SITE NAME:	Bowl barrow 280 metres NNE of Starved Oak Cro	oss, Upton Pyne	
DESIGNATION:	Scheduled Monument	LIST ENTRY NUMBER:	1010638
CONDITION:	Extensive significant problems	TREND:	Declining
PRINCIPAL VULNERABILITY:	Arable ploughing	NEW ENTRY?:	No
OWNER TYPE:	Private, multiple owners	CONTACT:	Charlotte Russell 01271 831505
SITE NAME:	Bowl barrow 300 metres SSE of Stevenstone Farm	, Upton Pyne	
DESIGNATION:	Scheduled Monument	LIST ENTRY NUMBER:	1015973
CONDITION:	Extensive significant problems	TREND:	Declining
PRINCIPAL VULNERABILITY:	Arable ploughing	NEW ENTRY?:	No
OWNER TYPE:	Private, multiple owners	CONTACT:	Charlotte Russell 01271 831505
SITE NAME:	Bowl barrow 350 metres NNE of Starved Oak Cro	oss, Upton Pyne	
DESIGNATION:	Scheduled Monument	LIST ENTRY NUMBER:	1010639
CONDITION:	Extensive significant problems	TREND:	Declining
PRINCIPAL VULNERABILITY:	Arable ploughing	NEW ENTRY?:	No
OWNER TYPE:	Private, multiple owners	CONTACT:	Charlotte Russell 01271 831505
SITE NAME:	Bowl barrow 450 metres SSE of Stevenstone Farm	, Upton Pyne	
DESIGNATION:	Scheduled Monument	LIST ENTRY NUMBER:	1015974
CONDITION:	Extensive significant problems	TREND:	Declining
PRINCIPAL VULNERABILITY:	Arable ploughing	NEW ENTRY?:	No
OWNER TYPE:	Private, multiple owners	CONTACT:	Charlotte Russell 01271 831505
SITE NAME:	Earthwork enclosure 330 yards (300 metres) south	n west of Three Ho	orse Shoes Inn, Upton Pyne
DESIGNATION:	Scheduled Monument	LIST ENTRY NUMBER:	1002645
CONDITION:	Extensive significant problems	TREND:	Declining
PRINCIPAL VULNERABILITY:	Other	NEW ENTRY?:	No
OWNER TYPE:	Private	CONTACT:	Charlotte Russell 01271 831505
SITE NAME:	Two bowl barrows, 350 metres south of Stevensto	one Farm, Upton Py	vne
DESIGNATION:	Scheduled Monument	LIST ENTRY NUMBER:	1010631
CONDITION:	Extensive significant problems	TREND:	Declining
PRINCIPAL VULNERABILITY:	Arable ploughing	NEW ENTRY?:	No
OWNER TYPE:	Private, multiple owners	CONTACT:	Charlotte Russell 01271 831505
SITE NAME:	Bowl barrow 310 metres south of Widworthy Bar	ton, Widworthy	
DESIGNATION:	Scheduled Monument	LIST ENTRY NUMBER:	1017475
CONDITION:	Extensive significant problems	TREND:	Declining
PRINCIPAL VULNERABILITY:	Scrub/tree growth	NEW ENTRY?:	No
OWNER TYPE:	Private	CONTACT:	Charlotte Russell 01271 831505
SITE NAME:	Castle Hill, Widworthy		
DESIGNATION:	Scheduled Monument	LIST ENTRY NUMBER:	1017477
	Generally satisfactory but with significant localised	TREND:	Declining
CONDITION:		11121121	Deciming
CONDITION: PRINCIPAL VULNERABILITY:	problems Scrub/tree growth	NEW ENTRY?:	No

- Immediate risk of further rapid deterioration or loss of fabric; no
- B Immediate risk of further rapid deterioration or loss of fabric; solution agreed but not yet implemented.

 C Slow decay; no solution agreed.

- D Slow decay; solution agreed but F not yet implemented.

 E Under repair or in fair to good repair, but no user identified; or under threat of vacancy with no obvious new user (applicable only to buildings capable of beneficial use) use).
 - Repair scheme in progress and (where applicable) end use or user identified; or functionally redundant buildings with new use agreed but not yet implemented.

NOTE Last year's priority category is shown in brackets (otherwise, New Entry is noted).

ABBREVIATIONS

SITE NAME:	Woodbury Castle, Woodbury		
DESIGNATION:	Scheduled Monument	LIST ENTRY NUMBER:	1003862
CONDITION:	Extensive significant problems	TREND:	Declining
PRINCIPAL VULNERABILITY:	Visitor erosion - extensive	NEW ENTRY?:	No
OWNER TYPE:	Commercial company	CONTACT:	Charlotte Russell 01271 831505




© Historic England

SITE NAME:	Bicton, Bicton / Colaton Raleigh
DESIGNATION:	Registered Park and Garden grade I, 19 LBs, SM
CONDITION:	Generally unsatisfactory with major localised problems
VULNERABILITY:	High
TREND:	Stable
NEW ENTRY?:	No
OWNER TYPE:	Mixed, multiple owners
LIST ENTRY NUMBER:	1000338

C18 and C19 country house estate developed from earlier manor. Extensive park, important gardens and arboretum. Registered park in three main ownerships. The core of the site, including the principal house, has been developed in the post-war era as a land-based college. Continuous pressure for development as the college has expanded has tended to erode the integrity of the designed landscape. The absence of a masterplan to guide and inform development remains a major cause for concern.

Contact: Kim Auston 0117 975 0696

EXETER



© Historic England

SITE NAME:	The Devon and Exeter Institution, 7 The Close, Exeter
DESIGNATION:	Listed Building grade II*, CA
CONDITION:	Very bad
OCCUPANCY:	Occupied/in use
PRIORITY CATEGORY:	F (F)
OWNER TYPE:	Charity (non-heritage)

1104062

C15 Canon's House, leased as town house from 1672. In 1813 the lease was given to the Devon and Exeter Institution who carried out extensive rebuilding. Since 2009 there has been ongoing cracking to plaster ceilings in the two library ceiling roofs. Investigation has led to major structural deficiencies being revealed and ceilings being scaffolded. Structural repair urgently required. Historic England is grant-aiding a conservation and repair project which is underway in 2016. A Heritage Lottery Fund grant has also been awarded.

© Historic England

SITE NAME:	Church of St Thomas the Apostle, Cowick Street, Exeter
DESIGNATION:	Listed Place of Worship grade I, CA
CONDITION:	Very bad
PRIORITY CATEGORY:	B (B)
OWNER TYPE:	Religious organisation
LIST ENTRY NUMBER:	1169954

The church was largely rebuilt in 1657. The west tower, south aisle and east end of north aisle are C17. Roofs in very bad condition. Due to poor original design and lack of maintenance, rainwater goods had failed and water penetrated parapet walls and gutters causing damage to the structure and decorative detail. A Repair Grant for Places of Worship from Historic England and Heritage Lottery Fund funded a first phase of roof repairs in 2013. The HLF funded a second phase in 2015. A third phase to address some of the interior structural and decorative damage is being developed in 2016.

Contact: Annie Evans 0117 975 1308

Contact: Sarah Ball 0117 975 0666



© Historic England

SITE NAME:	Church of St David, St David's Hill, Exeter
DESIGNATION:	Listed Place of Worship grade I, CA
CONDITION:	Poor
PRIORITY CATEGORY:	D (A)
OWNER TYPE:	Religious organisation
LIST ENTRY NUMBER:	1267226

This highly distinctive church was designed by the architect WD Caroe (1897-9) and is in a freely-treated Gothic style. There have been longstanding issues with the west end of the church, which is moving but has been secured with scaffolding to prevent further cracking. A Heritage Lottery Fund grant for Places of Worship has been offered and repairs are in progress in 2016.

Contact: Annie Evans 0117 975 1308

PRIORITY CATEGORIES

- A Immediate risk of further rapid deterioration or loss of fabric; no
- solution agreed.

 B Immediate risk of further rapid deterioration or loss of fabric; solution agreed but not yet implemented.
- C Slow decay; no solution agreed.
- Slow decay; solution agreed but F not yet implemented.
- E Under repair or in fair to good repair, but no user identified; or under threat of vacancy with no obvious new user (applicable only to buildings capable of beneficial use).
- Repair scheme in progress and (where applicable) end use or user identified; or functionally redundant buildings with new use agreed but not yet implemented.

Last year's priority category is shown in brackets (otherwise, New Entry is noted).

ABBREVIATIONS CA Conservation Area LB Listed Building LPA Local Planning Authority NP National Park RPG Registered Park and Garden SM Scheduled Monument UA Unitary Authority WHS World Heritage Site

LIST ENTRY NUMBER:



© Historic England

SITE NAME:	Church of St Mary Steps, West Street, Exeter
DESIGNATION:	Listed Place of Worship grade I, CA
CONDITION:	Very bad
PRIORITY CATEGORY:	B (B)
OWNER TYPE:	Religious organisation

1224263

C15 fabric. Restored 1868-72 by Edward Ashworth. Chancel re-ordered 1966 by Lawrence King. Nave, chancel, south west tower, south aisle and chapel, north west vestry. The church is very compact, which reflects its constricted site just within the walls of medieval Exeter. Slate roofs. Red Heavitree stone in large blocks with limestone dressings. Scaffolding erected in late 2013/14 following a fall of masonry. A Heritage Lottery Fund Grant for Places of Worship has been awarded to repair the tower and work is expected to start later in 2016. A further phase of work to the roofs will be needed.

Contact: Sarah Ball 0117 975 0666

EXMOOR (NP)			
SITE NAME:	Badgworthy Deserted Medieval Village, Doone's	Houses, Brendon, No	orth Devon
DESIGNATION:	Scheduled Monument	LIST ENTRY NUMBER:	1003886
CONDITION:	Extensive significant problems	TREND:	Declining
PRINCIPAL VULNERABILITY:	Plant growth	NEW ENTRY?:	No
OWNER TYPE:	Commercial company	CONTACT:	Charlotte Russell 01271 831505
SITE NAME:	Two round barrows on Cheriton Ridge, Brendon	n, North Devon	
DESIGNATION:	Scheduled Monument	LIST ENTRY NUMBER:	1002583
CONDITION:	Extensive significant problems	TREND:	Declining
PRINCIPAL VULNERABILITY:	Bracken	NEW ENTRY?:	No
OWNER TYPE:	Commercial company	CONTACT:	Charlotte Russell 01271 831505
SITE NAME:	Earthwork defences of Countisbury Castle promontory fort (Wind Hill), Lynton and Lynmouth, North Devon		
DESIGNATION:	Scheduled Monument	LIST ENTRY NUMBER:	1020807
CONDITION:	Generally satisfactory but with minor localised problems	TREND:	Declining
PRINCIPAL VULNERABILITY:	Plant growth	NEW ENTRY?:	Yes
OWNER TYPE:	Charity (heritage)	CONTACT:	Charlotte Russell 01271 831505
SITE NAME:	Standing stones on eastern edge of Furzehill Con	nmon, Lynton and Ly	nmouth, North Devon
DESIGNATION:	Scheduled Monument	LIST ENTRY NUMBER:	1003300
CONDITION:	Generally unsatisfactory with major localised problems	TREND:	Declining
PRINCIPAL VULNERABILITY:	Bracken	NEW ENTRY?:	Yes
OWNER TYPE:	Private, multiple owners	CONTACT:	Charlotte Russell 01271 831505
SITE NAME:	Two round barrows near Warcombe Water, Lys	nton and Lynmouth, I	North Devon
DESIGNATION:	Scheduled Monument	LIST ENTRY NUMBER:	1003299
CONDITION:	Extensive significant problems	TREND:	Declining
PRINCIPAL VULNERABILITY:	Stock erosion - extensive	NEW ENTRY?:	No

PRIORITY CATEGORIES

OWNER TYPE:

- Immediate risk of further rapid deterioration or loss of fabric; no
- solution agreed. Immediate risk of further rapid deterioration or loss of fabric; solution agreed but not yet implemented.
- C Slow decay; no solution agreed.
- Slow decay; solution agreed but F not yet implemented.

Private

- Under repair or in fair to good repair, but no user identified; or under threat of vacancy with no obvious new user (applicable only to buildings capable of beneficial
- Repair scheme in progress and (where applicable) end use or user identified; or functionally redundant buildings with new use agreed but not yet implemented.

CONTACT:

Last year's priority category is shown in brackets (otherwise, New Entry is noted).

ABBREVIATIONS

Charlotte Russell 01271 831505

Conservation Area Listed Building Local Planning Authority National Park LPA NP RPG Registered Park and Garden Scheduled Monument UA Unitary Authority
WHS World Heritage Site

MID DEVON



© Historic England

SITE NAME:	The Manor House Hotel, 2, Fore Street, Cullompton
DESIGNATION:	Listed Building grade II*, CA
CONDITION:	Poor
OCCUPANCY:	Part occupied/part in use
PRIORITY CATEGORY:	F (B)
OWNER TYPE:	Commercial company

1105901

LIST ENTRY NUMBER:

Contact: Jenny Chesher 0117 975 0686

SITE NAME:	Prescott Baptist Chapel, Culmstock
DESIGNATION:	Listed Building grade II*
CONDITION:	Poor
OCCUPANCY:	Part occupied/part in use
PRIORITY CATEGORY:	C (C)
OWNER TYPE:	Private

Simple C18 church in an isolated rural location. There are two other Baptist churches within a five mile radius which are closer to centres of population. Its physical problems are putting historic fabric at risk in respect of windows, and could rapidly escalate into more serious repair problems if not remedied. The chapel has been sold and is no longer in use as a place of worship. Historic England has had discussions with the owner but work is required.

Hotel in partial use, formerly early C17 merchant's house. Condition had deteriorated to the point where its structural stability caused concern for public safety, and Mid Devon District Council authorised serving a repairs notice. The owner submitted a listed building application for structural repairs to the front corner and return wall, which were largely completed in 2015, but some concerns remain regarding the internal structure and elements of the front elevation. In 2016 discussions with the owner are ongoing regarding wider repairs and refurbishment.

© Historic England LIST ENTRY NUMBER: | | 477 | 4 Contact: Annie Evans 0 | 17 975 | 1308



© Historic England

SITE NAME:	Parish Church of St Mary the Virgin, Willand
DESIGNATION:	Listed Place of Worship grade I, CA
CONDITION:	Poor
PRIORITY CATEGORY:	C (D)
OWNER TYPE:	Religious organisation
LIST ENTRY NUMBER:	1306617

Church of C15 with C16 north aisle and some window tracery renewed in the C19. The fabric of the church is generally well maintained, but the tower suffers from damp problems and the roof and roof structure are in poor condition. The appointed surveyor and a structural engineer inspected the roof in 2013 and a scheme of repair is under consideration.

Contact: Annie Evans 0117 975 1308

SITE NAME:	Roman fort 300 metres north east of Cudmore Farm, Bampton / Clayhanger		
DESIGNATION:	Scheduled Monument	LIST ENTRY NUMBER:	1011251
CONDITION:	Unknown	TREND:	Declining
PRINCIPAL VULNERABILITY:	Arable ploughing	NEW ENTRY?:	No
OWNER TYPE:	Private, multiple owners	CONTACT:	Andy Crabb 01626 832093
SITE NAME:	A henge, two barrows, two ring ditches, two enclosed Lower Hampson, Bow	sures and part of a	linear feature 420 metres north west
DESIGNATION:	Scheduled Monument	LIST ENTRY NUMBER:	1015472
CONDITION:	Generally satisfactory but with significant localised problems	TREND:	Declining
PRINCIPAL VULNERABILITY:	Arable ploughing	NEW ENTRY?:	No
OWNER TYPE:	Private	CONTACT:	Andy Crabb 01626 832093
SITE NAME:	Bowl barrow 80 metres south west of Hampson Co	ottage, Bow	
DESIGNATION:	Scheduled Monument	LIST ENTRY NUMBER:	1016189
CONDITION:	Extensive significant problems	TREND:	Declining
PRINCIPAL VULNERABILITY:	Arable ploughing	NEW ENTRY?:	No
OWNER TYPE:	Private	CONTACT:	Andy Crabb 01626 832093

PRIORITY CATEGORIES

- A Immediate risk of further rapid deterioration or loss of fabric; no solution agreed.
- solution agreed.

 Immediate risk of further rapid deterioration or loss of fabric; solution agreed but not yet implemented.
- C Slow decay; no solution agreed.
- Slow decay; solution agreed but F not yet implemented.

 F. Under repair on in fair to good.
- E Under repair or in fair to good repair, but no user identified; or under threat of vacancy with no obvious new user (applicable only to buildings capable of beneficial use).
- Repair scheme in progress and (where applicable) end use or user identified; or functionally redundant buildings with new use agreed but not yet implemented.

NOTE

Last year's priority category is shown in brackets (otherwise, New Entry is noted).

ABBREVIATIONS

CA Conservation Area
LB Listed Building
LPA Local Planning Authority
NP National Park
RPG Registered Park and Garden
SM Scheduled Monument
UA Unitary Authority
WHS World Heritage Site

SITE NAME:	Bowl barrow 140 metres south east of Burston Cr	oss, Bow	
DESIGNATION:	Scheduled Monument	LIST ENTRY NUMBER:	1015471
CONDITION:	Unknown	TREND:	Unknown
PRINCIPAL VULNERABILITY:	Stock erosion - moderate	NEW ENTRY?:	No
OWNER TYPE:	Private	CONTACT:	Andy Crabb 01626 832093
ITE NAME:	Bowl barrow 220 metres south west of Hampson	Cottage, Bow	
DESIGNATION:	Scheduled Monument	LIST ENTRY NUMBER:	1015474
CONDITION:	Extensive significant problems	TREND:	Declining
PRINCIPAL VULNERABILITY:	Arable ploughing	NEW ENTRY?:	No
OWNER TYPE:	Private, multiple owners	CONTACT:	Andy Crabb 01626 832093
SITE NAME:	Two bowl barrows 180 metres south west of Ham	npson Cottage, Bow	<i>'</i>
DESIGNATION:	Scheduled Monument	LIST ENTRY NUMBER:	1015475
CONDITION:	Unknown	TREND:	Unknown
PRINCIPAL VULNERABILITY:	Arable ploughing	NEW ENTRY?:	No
OWNER TYPE:	Private	CONTACT:	Andy Crabb 01626 832093
SITE NAME:	Two bowl barrows 250 metres north of Natson Fa	arm, Bow	
DESIGNATION:	Scheduled Monument	LIST ENTRY NUMBER:	1015476
CONDITION:	Extensive significant problems	TREND:	Declining
PRINCIPAL VULNERABILITY:	Arable ploughing	NEW ENTRY?:	No
OWNER TYPE:	Private	CONTACT:	Andy Crabb 01626 832093
SITE NAME:	Canonsleigh Abbey, Burlescombe		
DESIGNATION:	Scheduled Monument, LB grade II, CA	LIST ENTRY NUMBER:	1003830
CONDITION:	Generally unsatisfactory with major localised problems	TREND:	Unknown
PRINCIPAL VULNERABILITY:	Other	NEW ENTRY?:	No
OWNER TYPE:	Private, multiple owners	CONTACT:	Andy Crabb 01626 832093
SITE NAME:	Posbury camp, Castle Down, Crediton Hamlets		
DESIGNATION:	Scheduled Monument	LIST ENTRY NUMBER:	1003826
CONDITION:	Generally satisfactory but with significant localised problems	TREND:	Declining
PRINCIPAL VULNERABILITY:	Plant growth	NEW ENTRY?:	No
OWNER TYPE:	Private	CONTACT:	Andy Crabb 01626 832093
SITE NAME:	Romano-British villa, Downes, near Crediton, Cred	diton Hamlets	
DESIGNATION:	Scheduled Monument	LIST ENTRY NUMBER:	1002668
CONDITION:	Extensive significant problems	TREND:	Declining
PRINCIPAL VULNERABILITY:	Other	NEW ENTRY?:	No
OWNER TYPE:	Private	CONTACT:	Andy Crabb 01626 832093
SITE NAME:	Two Roman forts and two Roman camps at St And	drew's Hill, Cullomp	oton
DESIGNATION:	Scheduled Monument	LIST ENTRY NUMBER:	1019543
CONDITION:	Extensive significant problems	TREND:	Declining
PRINCIPAL VULNERABILITY:	Arable ploughing	NEW ENTRY?:	No
OWNER TYPE:	Mixed, multiple owners	CONTACT:	Andy Crabb 01626 832093

- Immediate risk of further rapid deterioration or loss of fabric; no
- B Immediate risk of further rapid deterioration or loss of fabric; solution agreed but not yet implemented.

 C Slow decay; no solution agreed.

- D Slow decay; solution agreed but F not yet implemented.

 E Under repair or in fair to good repair, but no user identified; or under threat of vacancy with no obvious new user (applicable only to buildings capable of beneficial use) use).
 - Repair scheme in progress and (where applicable) end use or user identified; or functionally redundant buildings with new use agreed but not yet implemented.

NOTE Last year's priority category is shown in brackets (otherwise, New Entry is noted).

ABBREVIATIONS

SITE NAME:	Three bowl barrows 250 metres south eas	t of Gibbet Moor Cross, T	empleton	
DESIGNATION:	Scheduled Monument	LIST ENTRY NUMBER:	1017134	
CONDITION:	Extensive significant problems	TREND:	Declining	
PRINCIPAL VULNERABILITY:	Other	NEW ENTRY?:	No	
OWNER TYPE:	Private	CONTACT:	Andy Crabb 01626 832093	
SITE NAME:	Bowl barrow 260 metres north west of Pur	tson Cross, Tiverton		
DESIGNATION:	Scheduled Monument	LIST ENTRY NUMBER:	1017132	
CONDITION:	Extensive significant problems	TREND:	Declining	
PRINCIPAL VULNERABILITY:	Arable ploughing	NEW ENTRY?:	No	
OWNER TYPE:	Mixed, multiple owners	CONTACT:	Andy Crabb 01626 832093	
SITE NAME:	Eggesford Castle, 640 metres north east of	Eggesford House, Wembw	vorthy	
DESIGNATION:	Scheduled Monument	LIST ENTRY NUMBER:	1016208	
CONDITION:	Extensive significant problems	TREND:	Declining	
PRINCIPAL VULNERABILITY:	Plant growth	NEW ENTRY?:	No	
OWNER TYPE:	Private	CONTACT:	Andy Crabb 01626 832093	
SITE NAME:	Bowl barrow 130 metres north east of Bur	Bowl barrow 130 metres north east of Burston Cross, Zeal Monachorum		
DESIGNATION:	Scheduled Monument	LIST ENTRY NUMBER:	1015152	
CONDITION:	Extensive significant problems	TREND:	Declining	
PRINCIPAL VULNERABILITY:	Other	NEW ENTRY?:	No	
OWNER TYPE:	Private	CONTACT:	Andy Crabb 01626 832093	
SITE NAME:	Bow			
DESIGNATION:	Conservation Area, 20 LBs	NEW ENTRY?:	No	
CONDITION:	Very bad	TREND:	Deteriorating	
VULNERABILITY:	Medium	CONTACT:	Sue Warren (LPA) 01884 234264	
SITE NAME:	Cullompton			
DESIGNATION:	Conservation Area, 46 LBs	NEW ENTRY?:	No	
CONDITION:	Very bad	TREND:	No significant change	
VULNERABILITY:	Low	CONTACT:	Sue Warren (LPA) 01884 234264	
SITE NAME:	Tiverton			
DESIGNATION:	Conservation Area, 194 LBs, 2 SMs	NEW ENTRY?:	No	
CONDITION:	Very bad	TREND:	Deteriorating	

NORTH DEVON



SITE NAME: Hall House, Bishop's Tawton

DESIGNATION: Listed Building grade II*

CONDITION: Poor

OCCUPANCY: Part occupied/part in use

PRIORITY CATEGORY: C (C)

OWNER TYPE: Private

LIST ENTRY NUMBER: 1107730

Built circa 1846-50 by Philip Hardwick, with a rear range by RD Gould. The house lies within an estate, and there are several other listed structures within the vicinity. The main range is generally fair. As of 2012 the rear range is in very poor condition, though the roof is now weathertight.

© Historic England Archive

PRIORITY CATEGORIES

- A Immediate risk of further rapid deterioration or loss of fabric; no
- solution agreed.

 B Immediate risk of further rapid deterioration or loss of fabric; solution agreed but not yet implemented.
- C Slow decay; no solution agreed.
- D Slow decay; solution agreed but F not yet implemented.
 - Under repair or in fair to good repair, but no user identified; or under threat of vacancy with no obvious new user (applicable only to buildings capable of beneficial
- Repair scheme in progress and (where applicable) end use or user identified; or functionally redundant buildings with new use agreed but not yet implemented.

NOTE

Last year's priority category is shown in brackets (otherwise, New Entry is noted).

Contact: Annie Evans 0117 975 1308

ABBREVIATIONS

CA Conservation Area
Listed Building
LPA Local Planning Authority
NP National Park
RPG Registered Park and Garden
SM Scheduled Monument
UA Unitary Authority
WHS World Heritage Site



© Historic I	England Archive
--------------	-----------------

© Historic England

© Historic England

SITE NAME:	Broomham Farmhouse, King's Nympton
DESIGNATION:	Listed Building grade II*
CONDITION:	Poor
OCCUPANCY:	Part occupied/part in use
PRIORITY CATEGORY:	F (F)
OWNER TYPE:	Private

Early C16 longhouse with later additions. The roof was rethatched with Historic England grant aid in 2013. Improvements have permitted the family to return to the house, but further structural work is still required.

Contact: Annie Evans 0117 975 1308

	/ handy
M	
ليعق	

SITE NAME:	Church of St James, Arlington
DESIGNATION:	Listed Place of Worship grade II*
CONDITION:	Poor
PRIORITY CATEGORY:	A (A)
OWNER TYPE:	Religious organisation
LIST ENTRY NUMBER:	1106820

1152877

Parish church. Late C15 or early C16 tower with some C19 work. Set in the landscape of Arlington Court, which is owned by the National Trust. Options are being explored by the congregation, possibly in conjunction with the neighbouring National Trust. Damp has caused deterioration of the fabric and significant works are needed.

Contact: Annie Evans 0117 975 1308



SITE NAME: Church of St Brendan, Church Hill, Brendon DESIGNATION: Listed Place of Worship grade II CONDITION: Poor PRIORITY CATEGORY: C (C) OWNER TYPE: Religious organisation LIST ENTRY NUMBER: 1289343

Parish church. Nave, chancel and south porch of 1738, tower rebuilt 1828; the whole restored and north aisle, north transept and vestry added in 1873. Dressed and roughly dressed stone with some brick dressings to vestry, the C19 work snecked with ashlar dressings. There are problems with the foundation beams and dampness in the tower. The gutters and drainage need repair and the external walls need repointing.

Contact: Annie Evans 0117 975 1308

The same of
Part .
10

CITE NIAME.

SITE INAME:	Anstey
DESIGNATION:	Listed Place of Worship grade II*
CONDITION:	Very bad
PRIORITY CATEGORY:	D (New entry)
OWNER TYPE:	Religious organisation
LIST ENTRY NUMBER:	1325768

Church of Ca Michael East

West tower and south porch CI5; nave and chancel rebuilt 1871 by Ashworth. Unrendered stone rubble with ashlar dressings. Slate roof with gables. Most of walls and all of tower pointed in cementicious mix. Widely open joints in stonework of tower. Decay and fracturing to the dressed stone of stringcourses and bell chamber windows. Interior of tower wet and stained with algae. The church has been awarded a first round Heritage Lottery Fund Grant for Places of Worship in 2016.

Contact: Annie Evans 0117 975 1308



© Historic England

© Historic England

SITE NAME:	Church of St John the Baptist, East Down
DESIGNATION:	Listed Place of Worship grade II*
CONDITION:	Poor
PRIORITY CATEGORY:	A (A)
OWNER TYPE:	Religious organisation
LIST ENTRY NUMBER:	1163326

Parish church sited adjacent to the manor house. Surviving C13 fabric to tower, C15 south aisle and some C19 work. The congregation is steadily working through repairs. Roof repairs were completed under the Repair Grants for Places of Worship scheme in 2005, funded by Historic England and the Heritage Lottery Fund. The windows and tower still need significant work.

Contact: Annie Evans 0117 975 1308

PRIORITY CATEGORIES

- Immediate risk of further rapid deterioration or loss of fabric; no
- solution agreed. Immediate risk of further rapid deterioration or loss of fabric; solution agreed but not yet implemented.
- Slow decay; no solution agreed.
- Under repair or in fair to good repair, but no user identified; or under threat of vacancy with no obvious new user (applicable only to buildings capable of beneficial
- Repair scheme in progress and (where applicable) end use or user identified; or functionally redundant buildings with new use agreed but not yet implemented.

Last year's priority category is shown in brackets (otherwise. New Entry is noted).

ABBREVIATIONS Conservation Area Listed Building Local Planning Authority National Park I PA ΝP RPG Registered Park and Garden Scheduled Monument Unitary Authority World Heritage Site



© Historic England

© Historic England

© Historic England

© Historic England

SITE NAME:		rch of F ad, Ilfra	

Listed Place of Worship grade I, DESIGNATION:

CONDITION: Poor PRIORITY CATEGORY:

A (A) OWNER TYPE: Religious organisation

LIST ENTRY NUMBER: 1208207

Large parish church. Early tower with church, enlarged in the 1320s and again in the C15. Problems with roof and gutters led to water penetration and subsequent damage of internal fabric. Congregation has been in discussions with Historic England and hopes to apply for a Heritage Lottery Fund grant in 2016.

Contact: Annie Evans 0117 975 1308



SITE NAME:	Church of St Martin, Martinhoe
DESIGNATION:	Listed Place of Worship grade II*
CONDITION:	Poor
PRIORITY CATEGORY:	D (D)
OWNER TYPE:	Religious organisation
LIST ENTRY NUMBER:	1106778

Small parish church dating from C13 with later additions. Stone rubble, tower roughly coursed, with ashlar dressings and slate roofs. Some slipped slates, cracked cement, ground gutter and rainwater goods in bad condition. Cement pointing round tower arch, blistering paint on north aisle and south chancel.

Contact: Annie Evans 0117 975 1308



SITE NAME:	Church of St Michael, Marwood
DESIGNATION:	Listed Place of Worship grade I, CA
CONDITION:	Poor
PRIORITY CATEGORY:	C (C)
OWNER TYPE:	Religious organisation
LIST ENTRY NUMBER:	1107157

Parish church. C13 fabric to chancel with two lancets to north side and pointed south doorway. South transept with single lancet in east wall and unmoulded pointed arch into nave. Battered plinth in north aisle indicates former north transept and original cruciform plan. Cracked ridge tiles and missing slates. Rainwater goods need overhauling. Internal damp staining to walls. Bench ends with active insect infestation. Vegetation growth on stonework to tower, vestry chimney and north aisle wall.

Contact: Annie Evans 0117 975 1308



SITE NAME:	Church of St John, Satterleigh and Warkleigh
DESIGNATION:	Listed Place of Worship grade II*
CONDITION:	Poor
PRIORITY CATEGORY:	A (A)
OWNER TYPE:	Religious organisation
LIST ENTRY NUMBER:	1258818

Parish church, sited in a farmyard. Damp has caused deterioration of the fabric and significant works are needed. The east end of the south aisle has cracking and there is some structural movement to the fabric.

Contact: Annie Evans 0117 975 1308



© Historic England

SITE NAME:	Church of St Mary Magdalene, The Churchyard, South Molton
DESIGNATION:	Listed Place of Worship grade I, CA
CONDITION:	Poor
PRIORITY CATEGORY:	B (A)
OWNER TYPE:	Religious organisation
LIST ENTRY NUMBER:	1317855

Large parish church mainly C15, restored in C19. The stonework has started to decay and the roofs are in bad condition. Water ingress to the interior is causing continuing damage. In 2016, the congregation applied for a Listed Places of Worship Roof Repairs Fund grant.

Contact: Annie Evans 0117 975 1308

PRIORITY CATEGORIES

- Immediate risk of further rapid deterioration or loss of fabric; no
- solution agreed. Immediate risk of further rapid deterioration or loss of fabric; solution agreed but not yet implemented.
- Slow decay; no solution agreed.
- Slow decay; solution agreed but F not yet implemented.
- Under repair or in fair to good repair, but no user identified; or under threat of vacancy with no obvious new user (applicable only to buildings capable of beneficial
- Repair scheme in progress and (where applicable) end use or user identified; or functionally redundant buildings with new use agreed but not yet implemented.

Last year's priority category is shown in brackets (otherwise. New Entry is noted).

ABBREVIATIONS

Conservation Area Listed Building Local Planning Authority National Park I PA ΝP Registered Park and Garden Scheduled Monument RPG Unitary Authority World Heritage Site



SITE NAME:	Church of St Bartholomew, Stoke Rivers
DESIGNATION:	Listed Place of Worship grade I
CONDITION:	Poor
PRIORITY CATEGORY:	C (C)
OWNER TYPE:	Religious organisation
LIST ENTRY NUMBER:	1107658

Parish church. Mainly late C15 to early C16 but may be some earlier fabric. Some C18 work survives. Main restoration in 1880s and in 1905, but possibly some earlier restoration work of 1831. Stone rubble with stone dressings. Slate roofs with coped gabled ends. West tower, nave, chancel, south aisle and south porch. Rainwater goods need overhauling. Poor drainage. Roofs reported to be in a poor condition and tower internal timbers are also reported to be poor.

Contact: Annie Evans 0117 975 1308

© Hist	toric	Eng	land
--------	-------	-----	------

SITE NAME:	Hillfort on Whitechapel Moors, 640 metres nort	h east of Garliford M	lill, Bishop's Nympton		
DESIGNATION:	Scheduled Monument	LIST ENTRY NUMBER:	1016214		
CONDITION:	Generally satisfactory but with minor localised problems	TREND:	Declining		
PRINCIPAL VULNERABILITY:	Scrub/tree growth	NEW ENTRY?:	Yes		
OWNER TYPE:	Private, multiple owners	CONTACT:	Charlotte Russell 01271 831505		
SITE NAME:	Round barrow cemetery 210 metres south west of Hillcrest, Centery Lane, Bittadon				
DESIGNATION:	Scheduled Monument	LIST ENTRY NUMBER:	1019252		
CONDITION:	Extensive significant problems	TREND:	Declining		
PRINCIPAL VULNERABILITY:	Arable ploughing	NEW ENTRY?:	No		
OWNER TYPE:	Private, multiple owners	CONTACT:	Charlotte Russell 01271 831505		
SITE NAME:	Round barrow cemetery 500 metres east of Little Bray Cross, Bratton Fleming				
DESIGNATION:	Scheduled Monument	LIST ENTRY NUMBER:	1017137		
CONDITION:	Generally unsatisfactory with major localised problems	TREND:	Declining		
PRINCIPAL VULNERABILITY:	Stock erosion - extensive	NEW ENTRY?:	Yes		
OWNER TYPE:	Private, multiple owners	CONTACT:	Charlotte Russell 01271 831505		
SITE NAME:	Bowl barrow 280 metres north east of Beacon M Chulmleigh	loor Cross, forming	part of a round barrow cemetery,		
DESIGNATION:	Scheduled Monument	LIST ENTRY NUMBER:	1015153		
CONDITION:	Extensive significant problems	TREND:	Declining		
PRINCIPAL VULNERABILITY:	Arable ploughing	NEW ENTRY?:	No		
OWNER TYPE:	Private	CONTACT:	Charlotte Russell 01271 831505		
SITE NAME:	Bowl barrow 330 metres east of Beacon Moor C	ross, forming part of	f a round barrow cemetery, Chulmleigh		
DESIGNATION:	Scheduled Monument	LIST ENTRY NUMBER:	1015154		
CONDITION:	Extensive significant problems	TREND:	Declining		
PRINCIPAL VULNERABILITY:	Arable ploughing	NEW ENTRY?:	No		
OWNER TYPE:	Private	CONTACT:	Charlotte Russell 01271 831505		
SITE NAME:	Round barrow cemetery on West Burrow Moor, East Worlington				
DESIGNATION:	Scheduled Monument	LIST ENTRY NUMBER:	1016215		
CONDITION:	Extensive significant problems	TREND:	Declining		
PRINCIPAL VULNERABILITY:	Arable ploughing	NEW ENTRY?:	Yes		
OWNER TYPE:	Private, multiple owners	CONTACT:	Charlotte Russell 01271 831505		

PRIORITY CATEGORIES

- A Immediate risk of further rapid deterioration or loss of fabric; no solution agreed.
- B Immediate risk of further rapid deterioration or loss of fabric; solution agreed but not yet implemented.
- C Slow decay; no solution agreed.
- D Slow decay; solution agreed but F not yet implemented.
 - Under repair or in fair to good repair, but no user identified; or under threat of vacancy with no obvious new user (applicable only to buildings capable of beneficial use).
- Repair scheme in progress and (where applicable) end use or user identified; or functionally redundant buildings with new use agreed but not yet implemented.

NOTE

Last year's priority category is shown in brackets (otherwise, New Entry is noted).

ABBREVIATIONS

CA Conservation Area
LB Listed Building
LPA Local Planning Authority
NP National Park
RPG Registered Park and Garden
SM Scheduled Monument
UA Unitary Authority
WHS World Heritage Site

SITE NAME:	Stone Row on Isley Marsh, Lower Yelland, Freming	gton		
DESIGNATION:	Scheduled Monument	LIST ENTRY NUMBER:	1003847	
CONDITION:	Unknown	TREND:	Unknown	
PRINCIPAL VULNERABILITY:	Other	NEW ENTRY?:	No	
OWNER TYPE:	Charity (non-heritage)	CONTACT:	Charlotte Russell 01271 831505	
SITE NAME:	Castle Roborough, Loxhore			
DESIGNATION:	Scheduled Monument	LIST ENTRY NUMBER:	1002543	
CONDITION:	Extensive significant problems	TREND:	Declining	
PRINCIPAL VULNERABILITY:	Plant growth	NEW ENTRY?:	No	
OWNER TYPE:	Private	CONTACT:	Charlotte Russell 01271 831505	
SITE NAME:	Bowl barrow 320 metres east of New Moor Cross, Molland			
DESIGNATION:	Scheduled Monument	LIST ENTRY NUMBER:	1017136	
CONDITION:	Generally unsatisfactory with major localised problems	TREND:	Declining	
PRINCIPAL VULNERABILITY:	Arable clipping	NEW ENTRY?:	No	
OWNER TYPE:	Private	CONTACT:	Charlotte Russell 01271 831505	
SITE NAME:	Hillfort 400 metres north west of Woodhouse, Queen's Nympton			
DESIGNATION:	Scheduled Monument	LIST ENTRY NUMBER:	1015463	
CONDITION:	Extensive significant problems	TREND:	Declining	
PRINCIPAL VULNERABILITY:	Arable ploughing	NEW ENTRY?:	No	
OWNER TYPE:	Private	CONTACT:	Charlotte Russell 01271 831505	
SITE NAME:	Two bowl barrows 100 metres east of Catkill Cros	ss, Rose Ash		
DESIGNATION:	Scheduled Monument	LIST ENTRY NUMBER:	1015145	
CONDITION:	Generally satisfactory but with significant localised problems	TREND:	Declining	
PRINCIPAL VULNERABILITY:	Animal burrowing - moderate	NEW ENTRY?:	No	
OWNER TYPE:	Private	CONTACT:	Charlotte Russell 01271 831505	
SITE NAME:	Camp in Smay's Wood, Stoke Rivers			
DESIGNATION:	Scheduled Monument	LIST ENTRY NUMBER:	1004586	
CONDITION:	Generally satisfactory but with significant localised problems	TREND:	Declining	
PRINCIPAL VULNERABILITY:	Scrub/tree growth	NEW ENTRY?:	Yes	
OWNER TYPE:	Other not for profit group	CONTACT:	Charlotte Russell 01271 831505	
SITE NAME:	Camp south of Birch Ham Wood, Stoke Rivers			
DESIGNATION:	Scheduled Monument	LIST ENTRY NUMBER:	1002533	
CONDITION:	Generally satisfactory but with minor localised problems	TREND:	Declining	
PRINCIPAL VULNERABILITY:	Other	NEW ENTRY?:	No	
OWNER TYPE:	Private	CONTACT:	Charlotte Russell 01271 831505	

- A Immediate risk of further rapid deterioration or loss of fabric; no
- B Immediate risk of further rapid deterioration or loss of fabric; solution agreed but not yet implemented.

 C Slow decay; no solution agreed.

- D Slow decay; solution agreed but F not yet implemented.

 E Under repair or in fair to good repair, but no user identified; or under threat of vacancy with no obvious new user (applicable only to buildings capable of beneficial use) use).
 - Repair scheme in progress and (where applicable) end use or user identified; or functionally redundant buildings with new use agreed but not yet implemented.

NOTE Last year's priority category is shown in brackets (otherwise, New Entry is noted).

ABBREVIATIONS

SITE NAME:	Bowl barrow 225 metres south east of Elworthy	Cross, Witheridge		
DESIGNATION:	Scheduled Monument	LIST ENTRY NUMBER:	1016650	
CONDITION:	Generally satisfactory but with minor localised problems	TREND:	Declining	
PRINCIPAL VULNERABILITY:	Scrub/tree growth	NEW ENTRY?:	Yes	
OWNER TYPE:	Private	CONTACT:	Charlotte Russell 01271 831505	
SITE NAME:	Bowl barrow 300 metres north west of Witheridge Moor Cross (west), Witheridge			
DESIGNATION:	Scheduled Monument	LIST ENTRY NUMBER:	1016652	
CONDITION:	Extensive significant problems	TREND:	Declining	
PRINCIPAL VULNERABILITY:	Bracken	NEW ENTRY?:	No	
OWNER TYPE:	Private, multiple owners	CONTACT:	Charlotte Russell 01271 831505	
SITE NAME:	Bowl barrow 610 metres south east of Elworthy	Cross, Witheridge		
DESIGNATION:	Scheduled Monument	LIST ENTRY NUMBER:	1016651	
CONDITION:	Extensive significant problems	TREND:	Declining	
PRINCIPAL VULNERABILITY:	Bracken	NEW ENTRY?:	No	
OWNER TYPE:	Private, multiple owners	CONTACT:	Charlotte Russell 01271 831505	
SITE NAME:	Bowl barrow on Dart Raffe Moor lying 550 metr	es south west of Bro	adridge Farm, Witheridge	
DESIGNATION:	Scheduled Monument	LIST ENTRY NUMBER:	1015150	
CONDITION:	Extensive significant problems	TREND:	Declining	
PRINCIPAL VULNERABILITY:	Other	NEW ENTRY?:	Yes	
OWNER TYPE:	Private	CONTACT:	Charlotte Russell 01271 831505	
SITE NAME:	llfracombe			
DESIGNATION:	Conservation Area, 117 LBs	NEW ENTRY?:	No	
CONDITION:	Poor	TREND:	No significant change	
VULNERABILITY:	High	CONTACT:	Collette Hall (LPA) 01271 388352	

SOUTH HAMS

© Historic England



SITE NAME:	Deer Park wall at Berry Pomeroy Castle, Berry Pomeroy
DESIGNATION:	Listed Building grade II*
CONDITION:	Poor
OCCUPANCY:	N/A
PRIORITY CATEGORY:	F (F)
OWNER TYPE:	Private

1108572

Medieval deer park wall, extended in the C16. Neglected, heavily overgrown with ivy and partially collapsed in places. The Estate has prepared a condition survey in order to understand and monitor mechanisms of decay and to prioritise repairs, some of which have qualified for funding from Natural England. A pilot repair scheme was undertaken in 2013/14 with funding from Natural England. This was extended in 2014/15 with good progress made on the repair of further lengths, although work is still required to stabilise other sections.

Contact: Annie Evans 0117 975 1308

© South	Hams	District	Council

SITE NAME:	Warleigh House, Tamerton Foliot, Bickleigh
DESIGNATION:	Listed Building grade II*
CONDITION:	Poor
OCCUPANCY:	Vacant/not in use
PRIORITY CATEGORY:	B (B)
OWNER TYPE:	Commercial company

1162274

Medieval site. The present C16 house incorporates late medieval roof structures and was remodelled in the mid C18 and again, importantly, by John Foulston of Plymouth from 1825-31. The local authority did serve an Urgent Works Notice which has now been complied with including Conditional Listed Building Consent for reinstatement of significant features, however the condition of all of the building as of 2016 is unclear.

Contact: Annie Evans 0117 975 1308

PRIORITY CATEGORIES

- A Immediate risk of further rapid deterioration or loss of fabric; no solution agreed.
- solution agreed.

 Immediate risk of further rapid deterioration or loss of fabric; solution agreed but not yet implemented.
- C Slow decay; no solution agreed.
- D Slow decay; solution agreed but F not yet implemented.

LIST ENTRY NUMBER:

LIST ENTRY NUMBER:

- Under repair or in fair to good repair, but no user identified; or under threat of vacancy with no obvious new user (applicable only to buildings capable of beneficial
- Repair scheme in progress and (where applicable) end use or user identified; or functionally redundant buildings with new use agreed but not yet implemented.

NOTE

Last year's priority category is shown in brackets (otherwise, New Entry is noted).

ABBREVIATIONS

CA Conservation Area
Listed Building
LPA Local Planning Authority
NP National Park
RPG Registered Park and Garden
SM Scheduled Monument
UA Unitary Authority
WHS World Heritage Site

LIST ENTRY NUMBER



© South Hams District Council

SITE NAME:	Yarde Farmhouse, Malborough
DESIGNATION:	Listed Building grade I
CONDITION:	Fair
OCCUPANCY:	Part occupied/part in use
PRIORITY CATEGORY:	C (C)
OWNER TYPE:	Private

1108479

Late C16 evolved manor house. The house, its detached kitchen and also the early C18 chamber block are now wind and weathertight externally. The greatest area of uncertainty remains the interior of the lodging range and the important painted hangings whose conservation and future display are not resolved.

Contact: Annie Evans 0117 975 1308

III	

© Historic England Archive

SITE NAME:	39, The High Street, Totnes	Fine C17 plasterwork and interior threatened by poor
DESIGNATION:	Listed Building grade II*	condition of roof and opening up of floor on the second floor. Ground floor is a shop. Upper floors are unoccupied
CONDITION:	Poor	and in need of repair and new services.
OCCUPANCY:	Part occupied/part in use	
PRIORITY CATEGORY:	C (C)	
OWNER TYPE:	Private	
LIST ENTRY NUMBER:	1236133	Contact: Annie Evans 0117 975 1308



© Historic England Archive

SITE NAME:	Fort Bovisand, Wembury
DESIGNATION:	Scheduled Monument, 2 LBs
CONDITION:	Poor
OCCUPANCY:	Vacant/not in use
PRIORITY CATEGORY:	C (C)
OWNER TYPE:	Charity (heritage)
LIST ENTRY NUMBER:	1002584

Major C19 fort complex forming part of the ring of defences around Plymouth. Most recently used as a base for training divers, it is now disused. Most of the site and buildings are leased by a trust and a scheme was agreed in 2016 for an enabling development for mixed residential and heritage use. HLF funding for this scheme has been turned down, however, and the trust is now considering how it could take the project forward without substantial grant

Contact: Simon Hickman 0117 975 0717



© Historic England

SITE NAME:	Garden wall, steps and gate piers south of Langdon Court Hotel, Langdon, Wembury
DESIGNATION:	Listed Building grade II*, RPG grade II
CONDITION:	Poor
OCCUPANCY:	N/A
PRIORITY CATEGORY:	F (F)
OWNER TYPE:	Private

1169143

Late C17 to early C18 formal terraced garden, the layout little altered since the early C18. Terraces extend south from the house on rising ground, with central axial path and connecting steps. Enclosed by walls to the east, south and west. The northern (larger) terrace has C17 gate piers and gates in the east and west walls and a central pool. The present owner has instigated a programme of phased repair, which is partially completed.

© Historic England

SITE NAME:	Pair of garden houses south of Langdon Court Hotel, Langdon, Wembury
DESIGNATION:	Listed Building grade II*, RPG grade II
CONDITION:	Fair
OCCUPANCY:	Vacant/not in use
PRIORITY CATEGORY:	F (F)
OWNER TYPE:	Private

1108587

Early C18 gazebos standing at the junction of the northern and southern terraces in the late C17 to early C18 formal terraced garden to the south of the house. Extensive repairs have been undertaken to the building exteriors and an application was made in 2014 for their use as ancillary accommodation to the hotel in the main house. That was withdrawn whilst further details of the conversion were discussed with the local planning authority, and Historic England has continued to provide advice in order to secure the most sympathetic scheme.

Contact: Jenny Chesher 0117 975 0686

Contact: Jenny Chesher 0117 975 0686

PRIORITY CATEGORIES

- Immediate risk of further rapid deterioration or loss of fabric; no
- solution agreed. Immediate risk of further rapid deterioration or loss of fabric; solution agreed but not yet implemented.
- Slow decay; no solution agreed.
- Slow decay; solution agreed but F not yet implemented.

LIST ENTRY NUMBER:

LIST ENTRY NUMBER:

- Under repair or in fair to good repair, but no user identified; or under threat of vacancy with no obvious new user (applicable only to buildings capable of beneficial
- Repair scheme in progress and (where applicable) end use or user identified; or functionally redundant buildings with new use agreed but not yet implemented.

Last year's priority category is shown in brackets (otherwise.

New Entry is noted).

ABBREVIATIONS Conservation Area Listed Building Local Planning Authority National Park I PA ΝP Registered Park and Garden Scheduled Monument RPG Unitary Authority World Heritage Site

LIST ENTRY NUMBER:



© Historic England

SITE NAME:	Watch House battery and ditch, Wembury
DESIGNATION:	Scheduled Monument, LB grade II
CONDITION:	Very bad
OCCUPANCY:	Vacant/not in use
PRIORITY CATEGORY:	A (A)
OWNER TYPE:	Government or agency

Constructed 1904 but utilising an 1860s ditch system, with First and Second World War additions. The site was leased to a private company until 2009, and since then has been vacant and subject to vandalism. Recording has been put in hand but no options for repair/reuse have been agreed.

Contact: Annie Evans 0117 975 1308

The same			
		命	
**			- 4
*		A Ton	
	1		
	7		1

© Historic England

SITE NAME:	Church of St Mary, Berry Pomeroy
DESIGNATION:	Listed Place of Worship grade I
CONDITION:	Poor
PRIORITY CATEGORY:	C (D)
OWNER TYPE:	Religious organisation
LIST ENTRY NUMBER:	1108535

1002585

Parish church. Rebuilt in C15 restored circa late C17 and 1878-79. Tower has CI3 or CI4 west doorway. Stone rubble with freestone dressings and slate roofs, tower rendered. Nave and chancel in one. The church is generally very well maintained and a number of significant repairs have been undertaken. Despite this, the tower remains damp with problems with the render and the main roofs also need work. Discussions ongoing with Heritage Lottery Fund with a view to submitting a grant application.

Contact: Annie Evans 0117 975 1308



SITE NAME Church of St Lawrence, Bigbury DESIGNATION: Listed Place of Worship grade II* CONDITION: Poor PRIORITY CATEGORY: D (D) OWNER TYPE: Religious organisation LIST ENTRY NUMBER 1325078

A CI4 and CI5 church much rebuilt by Sedding in the CI9. Nave, chancel, north aisle, south transept, south porch, west tower with spire. Though the congregation have done a lot of work including undertaking works to the rainwater goods there is still a notice in the church that the plaster is dangerous. Damp tower. Ringing chamber has little ventilation.

Contact: Annie Evans 0117 975 1308



SITE NAME:	Church of St Michael, Main Street, Blackawton
DESIGNATION:	Listed Place of Worship grade I
CONDITION:	Poor
PRIORITY CATEGORY:	C (C)
OWNER TYPE:	Religious organisation
LIST ENTRY NUMBER:	1108023

Parish church. C14 chancel and possibly tower; nave and aisle rebuilt in circa later C15 or early C16. Restored in 1887, 1893, 1895 and 1898. Local shale rubble with granite and some red sandstone dressings slate roof. The church is generally well-maintained and the roofs are all in good condition. However the tower masonry is damp and friable. Steeplejacks have undertaken emergency tower repairs but it still needs further work.

Contact: Annie Evans 0117 975 1308



© Historic England

SITE NAME:	Church of St Mary, Charleton
DESIGNATION:	Listed Place of Worship grade II
CONDITION:	Poor
PRIORITY CATEGORY:	C (C)
OWNER TYPE:	Religious organisation
LIST ENTRY NUMBER:	1108510

Parish church. C15 heavily restored in 1849-50. Slatestone rubble walls; windows largely of Caen stone, slate roofs. The fittings are all Victorian and the octagonal font, pulpit and desk are also of Caen stone. High level tower repointed. Rainwater goods rusting and undersized and failing to get the water away from the church resulting in cracking and staining to the interior. Internal decorations poor. The church is generally well maintained and slate roof repairs have been completed. However, significant repairs will need to be undertaken.

Contact: Annie Evans 0117 975 1308

PRIORITY CATEGORIES

- Immediate risk of further rapid deterioration or loss of fabric; no
- solution agreed. Immediate risk of further rapid deterioration or loss of fabric; solution agreed but not yet implemented.
- C Slow decay; no solution agreed.
- Under repair or in fair to good repair, but no user identified; or under threat of vacancy with no obvious new user (applicable only to buildings capable of beneficial
- Repair scheme in progress and (where applicable) end use or user identified; or functionally redundant buildings with new use agreed but not yet implemented.

Last year's priority category is shown in brackets (otherwise. New Entry is noted).

ABBREVIATIONS Conservation Area Listed Building Local Planning Authority National Park I PA ΝP RPG Registered Park and Garden Scheduled Monument Unitary Authority World Heritage Site



SITE NAME:	Church of St Sylvester, Chivelstone
DESIGNATION:	Listed Place of Worship grade II*
CONDITION:	Poor
PRIORITY CATEGORY:	C (C)
OWNER TYPE:	Religious organisation
LIST ENTRY NUMBER:	1108470

Parish church. C15 restored in late C19 or early C20. Slatestone rubble walls. Gabled slate roofs. Good collection of medieval joinery. Small, rural parish church with a number of problems which add up to a significant amount of work: roofs, rainwater goods, damp ingress and structural movement all need addressing.

Contact: Annie Evans 0117 975 1308

Contact: Annie Evans 0117 975 1308

© Historic England



SITE NAME:	Baptist Church, Baptist Lane, Kingsbridge
designation:	Listed Place of Worship grade II
CONDITION:	Poor
PRIORITY CATEGORY:	C (C)
OWNER TYPE:	Religious organisation
I IST FNTRY NUMBER:	1107546

Previous problems with ivy are under control as of 2016. Stonework fair but condition of roof still of some concern.

© Historic England



SITE NAME:	Church of St Edmund, Fore Street, Kingsbridge
DESIGNATION:	Listed Place of Worship grade I
CONDITION:	Poor
PRIORITY CATEGORY:	C (C)
OWNER TYPE:	Religious organisation
LIST ENTRY NUMBER:	1165559

Large parish church of cruciform plan with transepts, north and south aisles to nave, chancel aisles and two storey south porch. The CI3 tower remains, church was rebuilt and dedicated 1414. Restored and extended 1849 and 1896. Internal decorations are in poor condition and have staining in numerous places. Staining below valley gutters that may be failing. Windows and stonework problems urgent.

Contact: Annie Evans 0117 975 1308

© Historic England

© Historic England



SITE NAME:	St George, Church Lane, Modbury
DESIGNATION:	Listed Place of Worship grade I
CONDITION:	Poor
PRIORITY CATEGORY:	D (D)
OWNER TYPE:	Religious organisation
LIST ENTRY NUMBER:	1108059

Large, mainly C14 church, C15 refenestration. Tower struck by lightning in 1621 and rebuilt in its original form. C19 baptistery to the south aisle west end. Damp tower with water ingress to ringing chamber. Roofs in poor condition, cracking internally and other damp areas. Congregation applied for Heritage Lottery Fund Grant for Places of Worship in 2015 for the repairs to the roofs and rainwater goods. The development stage was completed in 2016. Works to the tower remain necessary.

Contact: Annie Evans 0117 975 1308

	À	
	,	4
T A	m	7

Á		
	4	

SITE NAME:	Church of the Blessed Virgin Mary, Rattery
DESIGNATION:	Listed Place of Worship grade I
CONDITION:	Poor
PRIORITY CATEGORY:	C (C)
OWNER TYPE:	Religious organisation
LIST ENTRY NUMBER:	1147626

Parish church. C13, enlarged in C15 by addition of aisles and enlargement of transepts. Restored probably c1860s. Roughcast stone with slate roofs. Internally the walls are entirely plastered with unique incised and painted decoration. This has been affected by previous high level roof leaks and more so from rising damp retained by hard cementitious external pointing which is causing significant salt damage internally.

Contact: Annie Evans 0117 975 1308

© Historic England

PRIORITY CATEGORIES

- Immediate risk of further rapid deterioration or loss of fabric; no
- solution agreed. Immediate risk of further rapid deterioration or loss of fabric; solution agreed but not yet implemented.
- Slow decay; no solution agreed.
- Under repair or in fair to good repair, but no user identified; or under threat of vacancy with no obvious new user (applicable only to buildings capable of beneficial
- Repair scheme in progress and (where applicable) end use or user identified; or functionally redundant buildings with new use agreed but not yet implemented.

Last year's priority category is shown in brackets (otherwise. New Entry is noted).

ABBREVIATIONS Conservation Area Listed Building Local Planning Authority National Park I PA ΝP Registered Park and Garden Scheduled Monument RPG Unitary Authority World Heritage Site



(C)	Historic	England

© Historic England

© Historic England

© Historic England

SITE NAME:	Church of St Edward, Shaugh Prior
DESIGNATION:	Listed Place of Worship grade I
CONDITION:	Poor
PRIORITY CATEGORY:	C (C)
OWNER TYPE:	Religious organisation
LIST ENTRY NUMBER:	1162816

Contact: Annie Evans 0117 975 1308

SITE NAME:	Church of St Petrock, Church Street, South Brent
DESIGNATION:	Listed Place of Worship grade I, CA
CONDITION:	Poor
PRIORITY CATEGORY:	D (D)
OWNER TYPE:	Religious organisation

1147794

LIST ENTRY NUMBER:

C12 parish church of which the west tower (formerly at the crossing) of the originally cruciform church survives. The west end was demolished circa early C14 when the present nave was rebuilt with two transepts. North and south aisles of early C15, restored late C19. Tower stonework in need of pointing and grouting as evidenced by significant water ingress. Vestry roof in need of repair and south nave roof also needs work. The congregation has been awarded a Heritage Lottery Fund Grant for Places of Worship and it is anticpiated that work will be carried out in 2016.

C15 parish church, rubble with granite dressings and tower and slate roofs. Long north and south aisles. Vegetation in upper tower masonry, large areas of cement repointing to walls. Cracks above windows and cement in granite surrounds. A number of broken roof tiles. Lots of green algae at west end of south aisle and around tower window. Paint peeling everywhere. Active decay due to insects in

Contact: Annie Evans 0117 975 1308

The last of the la	
	di di

SITE NAME:	Church of St Paul, Staverton
DESIGNATION:	Listed Place of Worship grade I
CONDITION:	Poor
PRIORITY CATEGORY:	C (C)
OWNER TYPE:	Religious organisation
LIST ENTRY NUMBER:	1108524

Early C14 church, largely rebuilt in the C15, with north and south aisles, western tower and two storey porch. Rainwater goods rusty. Vestry roof poor. Cement render. Very damp at low level with damage to tile floors and evidence of beetle in pew platforms and white salts. Crack in cement render. In need of stonework repair and repointing.

Contact: Annie Evans 0117 975 1308



SITE NAME:	Church of St Michael, Strete
DESIGNATION:	Listed Place of Worship grade II
CONDITION:	Poor
PRIORITY CATEGORY:	C (C)
OWNER TYPE:	Religious organisation
LIST ENTRY NUMBER:	1165589

Parish church in Perpendicular Gothic style built in 1836 with older tower. Cementitious render over local slate rubble. Single span Welsh slate roof over nave and aisles with gabled ends and eaves brackets to moulded cast-iron gutters. Very damp tower. High level water penetration with salts and damage to interior plaster and decorations.

Contact: Annie Evans 0117 975 1308

			L	•
		# .	To last	
	1			
1				

© Historic England

SITE NAME:	Church of St John, Totnes
DESIGNATION:	Listed Place of Worship grade II
CONDITION:	Poor
PRIORITY CATEGORY:	C (C)
OWNER TYPE:	Religious organisation
LIST ENTRY NUMBER:	1325376

A 1980s church within 1830s shell following fire. Five-bay nave built of coursed grey limestone, with shallow rectangular apse and western tower. The sides of the nave have tall windows divided by buttresses, their mullions and tracery replaced c1980 with steel frames. Interior not inspected. Tower sprouting vegetation and rainwater goods in poor condition. Re-roofed within last 15 years but fibreglass windows deteriorating. The congregation was unsuccessful in a bid for a Heritage Lottery Fund Grant for Places of Worship in 2016.

Contact: Annie Evans 0117 975 1308

PRIORITY CATEGORIES

- A Immediate risk of further rapid deterioration or loss of fabric; no solution agreed.
- solution agreed.

 Immediate risk of further rapid deterioration or loss of fabric; solution agreed but not yet implemented.
- C Slow decay; no solution agreed.
- Slow decay; solution agreed but F not yet implemented.

 F. Under repair or in fair to good.
- E Under repair or in fair to good repair, but no user identified; or under threat of vacancy with no obvious new user (applicable only to buildings capable of beneficial use).
- Repair scheme in progress and (where applicable) end use or user identified; or functionally redundant buildings with new use agreed but not yet implemented.

Last year's priority category is shown in brackets (otherwise, New Entry is noted).

ABBREVIATIONS CA Conservation Area LB Listed Building LPA Local Planning Authority NP National Park RPG Registered Park and Garden SM Scheduled Monument UA Unitary Authority WHS World Heritage Site



© Historic	England

SITE NAME:	Church of St Mary, High Street, Totnes
DESIGNATION:	Listed Place of Worship grade I
CONDITION:	Poor
PRIORITY CATEGORY:	C (D)
OWNER TYPE:	Religious organisation
LIST ENTRY NUMBER:	1236065

1236065

SITE NAME: Church of St Peter, The Square, Ugborough

CONDITION: Poor

OWNER TYPE: Religious organisation

C (D)

LIST ENTRY NUMBER: 1168309

DESIGNATION:

PRIORITY CATEGORY:

Large parish church, dubbed "The Cathedral of the South Hams". The north aisle roof has become porous allowing significant water ingress, threatening the integrity of Listed Place of Worship grade I medieval carved roof bosses. The congregation has completed a phase of repair with a Heritage Lottery Fund

Grant for Places of Worship but the church remains very damp and as of 2016 further works are being planned.

Former priory church rebuilt 1430-60. Random Devonian rubble with red sandstone dressings, some pale limestone dressings and parapets, and sandstone tower. Tower stonework poor needing repointing and vegetation removal. North aisle parapet and stonework decaying. Ground gutters poor with north side broken. Rainwater goods need painting and vegetation removed. Internal damage to windows from rusty ferramenta (iron work) and damaged paint to north aisle east end on chancel south

Contact: Annie Evans 0117 975 1308

Contact: Annie Evans 0117 975 1308

□ I	١.	Dago	A	hitact	_

SITE NAME:	Hilltop enclosure known as Maristow Camp, 240 metres east of Middle Park House, Bickleigh			
DESIGNATION:	Scheduled Monument	LIST ENTRY NUMBER:	1019784	
CONDITION:	Generally unsatisfactory with major localised problems	TREND:	Declining	
PRINCIPAL VULNERABILITY:	Forestry	NEW ENTRY?:	No	
OWNER TYPE:	Private	CONTACT:	John Ette 0117 975 0687	
SITE NAME:	Long barrow and two bowl barrows, 200 metres	s south east of Chape	Icombe, Bigbury	
DESIGNATION:	Scheduled Monument	LIST ENTRY NUMBER:	1019239	
CONDITION:	Extensive significant problems	TREND:	Declining	
PRINCIPAL VULNERABILITY:	Arable ploughing	NEW ENTRY?:	No	
OWNER TYPE:	Private	CONTACT:	John Ette 0117 975 0687	
SITE NAME:	Iron Age hillfort known as Wasteberry Camp, m north west of Lyneham House, Brixton / Yealmp		l post-medieval warren, 800 metres	
DESIGNATION:	Scheduled Monument	LIST ENTRY NUMBER:	1020160	
CONDITION:	Generally unsatisfactory with major localised problems	TREND:	Declining	
PRINCIPAL VULNERABILITY:	Collapse	NEW ENTRY?:	No	
OWNER TYPE:	Private	CONTACT:	John Ette 0117 975 0687	
SITE NAME:	Two round barrows on Ridding Down, Cornwo	od		
DESIGNATION	Scheduled Monument	LIST ENTRY NUMBER:	1002586	
DESIGNATION:	ochedated i fortament			
CONDITION:	Extensive significant problems	TREND:	Unknown	
DESIGNATION: CONDITION: PRINCIPAL VULNERABILITY:		TREND: NEW ENTRY?:	Unknown No	

PRIORITY CATEGORIES

- Immediate risk of further rapid deterioration or loss of fabric; no
- solution agreed. Immediate risk of further rapid deterioration or loss of fabric; solution agreed but not yet implemented.
- C Slow decay; no solution agreed.
- Slow decay; solution agreed but F not yet implemented. D
- Under repair or in fair to good repair, but no user identified; or under threat of vacancy with no obvious new user (applicable only to buildings capable of beneficial
- Repair scheme in progress and (where applicable) end use or user identified; or functionally redundant buildings with new use agreed but not yet implemented.

Last year's priority category is shown in brackets (otherwise, New Entry is noted).

ABBREVIATIONS

Conservation Area Listed Building Local Planning Authority National Park LPA ΝP RPG Registered Park and Garden Scheduled Monument

SITE NAME:	Deer park north and north west of Dartington Hal	l, Dartington	
DESIGNATION:	Scheduled Monument, 2 LBs, part in RPG grade II*	LIST ENTRY NUMBER:	1020870
CONDITION:	Generally satisfactory but with significant localised problems	TREND:	Declining
PRINCIPAL VULNERABILITY:	Collapse	NEW ENTRY?:	No
OWNER TYPE:	Charity (non-heritage)	CONTACT:	John Ette 0117 975 0687
SITE NAME:	Hilltop enclosure and woodbanks in Chacegrove W Dartington	/ood, 540 metres i	north west of Dartington Hall,
DESIGNATION:	Scheduled Monument	LIST ENTRY NUMBER:	1020553
CONDITION:	Generally satisfactory but with significant localised problems	TREND:	Declining
PRINCIPAL VULNERABILITY:	Collapse	NEW ENTRY?:	No
OWNER TYPE:	Charity (non-heritage)	CONTACT:	John Ette 0117 975 0687
SITE NAME:	Hilltop enclosures in North Wood, 780 metres NN	NW of Old Parson	age Farm, Dartington
DESIGNATION:	Scheduled Monument	LIST ENTRY NUMBER:	1020381
CONDITION:	Extensive significant problems	TREND:	Declining
PRINCIPAL VULNERABILITY:	Forestry	NEW ENTRY?:	No
OWNER TYPE:	Charity (non-heritage)	CONTACT:	John Ette 0117 975 0687
SITE NAME:	Four bowl barrows at Bickleigh Brake 540 metres s barrow cemetery, Halwell and Moreleigh	outh west of Bickl	eigh, forming part of a linear round
designation:	Scheduled Monument	LIST ENTRY NUMBER:	1019238
CONDITION:	Generally satisfactory but with significant localised problems	TREND:	Declining
PRINCIPAL VULNERABILITY:	Arable clipping	NEW ENTRY?:	No
OWNER TYPE:	Private, multiple owners	CONTACT:	John Ette 0117 975 0687
SITE NAME:	Hillfort and two bowl barrows at Halwell Camp, H	alwell and Moreleig	gh
DESIGNATION:	Scheduled Monument	LIST ENTRY NUMBER:	1019237
CONDITION:	Generally unsatisfactory with major localised problems	TREND:	Declining
PRINCIPAL VULNERABILITY:	Arable ploughing	NEW ENTRY?:	No
OWNER TYPE:	Private, multiple owners	CONTACT:	John Ette 0117 975 0687
SITE NAME:	Bowl barrow 470 metres south of Borough Farm, H	Holbeton	
DESIGNATION:	Scheduled Monument	LIST ENTRY NUMBER:	1019316
CONDITION:	Extensive significant problems	TREND:	Declining
PRINCIPAL VULNERABILITY:	Arable ploughing	NEW ENTRY?:	No
OWNER TYPE:	Private	CONTACT:	John Ette 0117 975 0687
SITE NAME:	Three bowl barrows 140 metres west of Borough	Farm, Holbeton	
DESIGNATION:	Scheduled Monument	LIST ENTRY NUMBER:	1019317
CONDITION:	Extensive significant problems	TREND:	Declining
PRINCIPAL VULNERABILITY:	Arable ploughing	NEW ENTRY?:	No
OWNER TYPE:	Private	CONTACT:	John Ette 0117 975 0687

- Immediate risk of further rapid deterioration or loss of fabric; no
- solution agreed. Immediate risk of further rapid deterioration or loss of fabric; solution agreed but not yet
- implemented.

 C Slow decay; no solution agreed.
- D Slow decay; solution agreed but F not yet implemented.

 E Under repair or in fair to good repair, but no user identified; or under threat of vacancy with no obvious new user (applicable only to buildings capable of beneficial use) use).

Repair scheme in progress and (where applicable) end use or user identified; or functionally redundant buildings with new use agreed but not yet implemented.

NOTE Last year's priority category is shown in brackets (otherwise, New Entry is noted).

ABBREVIATIONS

HERITAGE AT RISK 2016 / SOL	JTH WEST / SOUTH HAMS		
SITE NAME:	D-Day landing craft maintenance site on the River Kingswear	Dart immediately t	o the south of Lower Noss Point,
DESIGNATION:	Scheduled Monument	LIST ENTRY NUMBER:	1021076
CONDITION:	Generally unsatisfactory with major localised problems	TREND:	Declining
PRINCIPAL VULNERABILITY:	Development requiring planning permission	NEW ENTRY?:	No
OWNER TYPE:	Private	CONTACT:	John Ette 0117 975 0687
SITE NAME:	Gomerock Tower, Kingswear		
designation:	Scheduled Monument	LIST ENTRY NUMBER:	1003852
CONDITION:	Generally satisfactory but with significant localised problems	TREND:	Stable
PRINCIPAL VULNERABILITY:	Other	NEW ENTRY?:	No
OWNER TYPE:	Private	CONTACT:	John Ette 0117 975 0687
SITE NAME:	Field systems, hut circles and four beacons, 510 me	etres south of Mido	lle Soar, Malborough
DESIGNATION:	Scheduled Monument	LIST ENTRY NUMBER:	1020574
CONDITION:	Generally satisfactory but with significant localised problems	TREND:	Stable
PRINCIPAL VULNERABILITY:	Plant growth	NEW ENTRY?:	No
OWNER TYPE:	Charity (heritage)	CONTACT:	John Ette 0117 975 0687
SITE NAME:	Hilltop enclosure 380 metres east of Middle Soar,	Malborough	
DESIGNATION:	Scheduled Monument	LIST ENTRY NUMBER:	1019533
CONDITION:	Extensive significant problems	TREND:	Declining
PRINCIPAL VULNERABILITY:	Arable ploughing	NEW ENTRY?:	No
OWNER TYPE:	Private	CONTACT:	John Ette 0117 975 0687
SITE NAME:	Two hut circles and associated field systems and er	nclosure at Mouseh	nill Brake, Malborough
DESIGNATION:	Scheduled Monument	LIST ENTRY NUMBER:	1020573
CONDITION:	Generally satisfactory but with significant localised problems	TREND:	Declining
PRINCIPAL VULNERABILITY:	Plant growth	NEW ENTRY?:	No
OWNER TYPE:	Charity (heritage)	CONTACT:	John Ette 0117 975 0687
SITE NAME:	Two bowl barrows at Beacon Hill, 120 metres sou	th of The Beacon,	Marldon
DESIGNATION:	Scheduled Monument	LIST ENTRY NUMBER:	1020164
CONDITION:	Generally unsatisfactory with major localised problems	TREND:	Declining
PRINCIPAL VULNERABILITY:	Digging	NEW ENTRY?:	No
OWNER TYPE:	Mixed, multiple owners	CONTACT:	John Ette 0117 975 0687
SITE NAME:	Fort Charles, Salcombe		
DESIGNATION:	Scheduled Monument, LB grade II	LIST ENTRY NUMBER:	1020165
CONDITION:	Extensive significant problems	TREND:	Declining
PRINCIPAL VULNERABILITY:	Coastal erosion	NEW ENTRY?:	No
OWNER TYPE:	Private	CONTACT:	John Ette 0117 975 0687

- Immediate risk of further rapid deterioration or loss of fabric; no
- solution agreed. Immediate risk of further rapid deterioration or loss of fabric; solution agreed but not yet
- implemented.

 C Slow decay; no solution agreed.
- D Slow decay; solution agreed but F not yet implemented.

 E Under repair or in fair to good repair, but no user identified; or under threat of vacancy with no obvious new user (applicable only to buildings capable of beneficial use) use).

Repair scheme in progress and (where applicable) end use or user identified; or functionally redundant buildings with new use agreed but not yet implemented.

NOTE Last year's priority category is shown in brackets (otherwise, New Entry is noted).

ABBREVIATIONS

SITE NAME:	Hut circle 1000 yards (915 metres) east of Coleland	Bridge, Sparkwel	
DESIGNATION:	Scheduled Monument	LIST ENTRY NUMBER:	1002596
CONDITION:	Generally satisfactory but with significant localised problems	TREND:	Declining
PRINCIPAL VULNERABILITY:	Plant growth	NEW ENTRY?:	No
OWNER TYPE:	Mixed, multiple owners	CONTACT:	John Ette 0117 975 0687
SITE NAME:	Post-medieval deer park, medieval fishpond, and a C Park, Sparkwell	19 lead mine, ore	works and smelt mill at Boringdon
DESIGNATION:	Scheduled Monument and Listed Building grade II*, 2 LBs	LIST ENTRY NUMBER:	1020565 and 1386330
CONDITION:	Extensive significant problems	TREND:	Improving
PRINCIPAL VULNERABILITY:	Collapse	NEW ENTRY?:	No
OWNER TYPE:	Mixed, multiple owners	CONTACT:	John Ette 0117 975 0687
SITE NAME:	Boringdon Camp hillfort and associated remains, Spa	arkwell / Shaugh P	rior
DESIGNATION:	Scheduled Monument	LIST ENTRY NUMBER:	1019946
CONDITION:	Generally satisfactory but with significant localised problems	TREND:	Declining
PRINCIPAL VULNERABILITY:	Scrub/tree growth	NEW ENTRY?:	Yes
OWNER TYPE:	Local authority	CONTACT:	John Ette 0117 975 0687
SITE NAME:	Woodbury Camp, Stoke Fleming		
DESIGNATION:	Scheduled Monument	LIST ENTRY NUMBER:	1019783
CONDITION:	Extensive significant problems	TREND:	Stable
PRINCIPAL VULNERABILITY:	Arable ploughing	NEW ENTRY?:	No
OWNER TYPE:	Private	CONTACT:	John Ette 0117 975 0687
SITE NAME:	Hillfort known as Slapton Castle, Stokenham		
DESIGNATION:	Scheduled Monument	LIST ENTRY NUMBER:	1019236
CONDITION:	Extensive significant problems	TREND:	Declining
PRINCIPAL VULNERABILITY:	Arable ploughing	NEW ENTRY?:	No
OWNER TYPE:	Mixed, multiple owners	CONTACT:	John Ette 0117 975 0687
SITE NAME:	Roman settlement site at Bantham Ham, Thurleston	e	
DESIGNATION:	Scheduled Monument	LIST ENTRY NUMBER:	1019322
CONDITION:	Generally satisfactory but with significant localised problems	TREND:	Declining
PRINCIPAL VULNERABILITY:	Visitor erosion - moderate	NEW ENTRY?:	No
OWNER TYPE:	Private, multiple owners	CONTACT:	John Ette 0117 975 0687
SITE NAME:	Hilltop enclosure at Yellowberries Copse, 430 metr	es west of Higher	Turtley, Ugborough
DESIGNATION:	Scheduled Monument	LIST ENTRY NUMBER:	1019325
CONDITION:	Generally satisfactory but with significant localised problems	TREND:	Declining
PRINCIPAL VULNERABILITY:	Other	NEW ENTRY?:	No
OWNER TYPE:	Private, multiple owners	CONTACT:	John Ette 0117 975 0687

- Immediate risk of further rapid deterioration or loss of fabric; no
- B Immediate risk of further rapid deterioration or loss of fabric; solution agreed but not yet implemented.

 C Slow decay; no solution agreed.

- D Slow decay; solution agreed but F not yet implemented.

 E Under repair or in fair to good repair, but no user identified; or under threat of vacancy with no obvious new user (applicable only to buildings capable of beneficial use) use).

Repair scheme in progress and (where applicable) end use or user identified; or functionally redundant buildings with new use agreed but not yet implemented.

NOTE Last year's priority category is shown in brackets (otherwise, New Entry is noted).

ABBREVIATIONS

TEIGNBRIDGE



© Teignbridge District Council

SITE NAME:	Former stables to Stover House, Stover, Kingsteignton
DESIGNATION:	Listed Building grade II*, RPG grade II

CONDITION: Very bad

OCCUPANCY: Vacant/not in use

PRIORITY CATEGORY: D (D)

OWNER TYPE: Commercial company

LIST ENTRY NUMBER: 1308968

LIST ENTRY NUMBER:

LIST ENTRY NUMBER:

Built as stables, 1779. The stables were stripped out when they were superseded by a larger stable block in 1843, and were converted to a magnificent backdrop to the newly laid out gardens for the 11th Duke of Somerset. It is a key feature of the Stover's grade II designed landscape. Now in very bad condition due to the spread and distortion of single ashlar front, rusting cramps, and water and vegetation damage. Currently fenced off. Repairs have been agreed under a Natural England Higher Level Stewardship scheme.

Contact: Annie Evans 0117 975 1308



© Historic England Archive

SITE NAME:	The Belvedere, Powderham
DESIGNATION:	Listed Building grade II*, RPG grade II*
CONDITION:	Poor
OCCUPANCY:	N/A
PRIORITY CATEGORY:	D (C)
OWNER TYPE:	Private

1306164

Gothick Belvedere, 1771-1774, situated 600 metres north west of Powderham Castle on the north east fringe of Powderham Old Plantation within the C18 park. Damaged by fire after the war and now a roofless shell. Historic England grant aided the first phase of repairs which were completed in 2009. A condition survey and historic appraisal are being proposed in 2016 as part of a Higher Level Stewardship Agreement from Natural England.

Contact: Annie Evans 0117 975 1308



© Historic England

SITE NAME:	The Granite Lodge adjacent A38 approx 1550 metres North-North-West of Stover House, Teigngrace
DESIGNATION:	Listed Building grade II*, RPG grade II
CONDITION:	Poor
OCCUPANCY:	Vacant/not in use
PRIORITY CATEGORY:	C (New entry)
OWNER TYPE:	Local authority

1308943

Disused pedimented lodges, with linking screen, gates, and flank walls to former drive to Stover House. Likely c1830, possibly by Philip Hardwick. Banded rusticated granite ashlar with slate roofs. Single windows front and rear and doors with steps flanking the drive. South west lodge in extremely poor condition and open to the weather, with a collapsed roof and collapsed suspended timber floor. North east lodge in better condition, but vacant with graffiti on the internal plaster wall. Connecting portico appears to be in reasonable condition but has not been closely inspected.

Contact: Annie Evans 0117 975 1308



© Historic England

SITE NAME:	Church of St Mary the Virgin, Bickington
DESIGNATION:	Listed Place of Worship grade I
CONDITION:	Poor
PRIORITY CATEGORY:	C (C)
OWNER TYPE:	Religious organisation
LIST ENTRY NUMBER:	1097150

Parish church. C15 Nave, chancel, with early C16 north aisle, west tower restored in 1883-4 when the south wall, south porch, and east and west gables of north aisle were rebuilt. Devonian limestone, with granite detail in the medieval work and Ham stone used in the C19. Slated roofs with lots of tingles. Tall tower with cementitious pointing and vegetation growth. Black and green staining to east end at high level.

Contact: Annie Evans 0117 975 1308



ı

SITE NAME:	Church of St Thomas à Becket, Bridford
DESIGNATION:	Listed Place of Worship grade I
CONDITION:	Poor
PRIORITY CATEGORY:	C (C)
OWNER TYPE:	Religious organisation
LIST ENTRY NUMBER:	1097825

A medieval granite church in an exposed location on the southern fringe of Dartmoor National Park. The pointing on the tower is failing and falling, and this is allowing water ingress into the fabric, while rainwater disposal is inadequate.

Contact: Annie Evans 0117 975 1308

PRIORITY CATEGORIES

- Immediate risk of further rapid deterioration or loss of fabric; no
- solution agreed. Immediate risk of further rapid deterioration or loss of fabric; solution agreed but not yet implemented.
- Slow decay; no solution agreed.
- Slow decay; solution agreed but F not yet implemented.
- Under repair or in fair to good repair, but no user identified; or under threat of vacancy with no obvious new user (applicable only to buildings capable of beneficial
- Repair scheme in progress and (where applicable) end use or user identified; or functionally redundant buildings with new use agreed but not yet implemented.

Last year's priority category is shown in brackets (otherwise.

I PA ΝP New Entry is noted). RPG

ABBREVIATIONS

Conservation Area Listed Building Local Planning Authority National Park Registered Park and Garden Scheduled Monument Unitary Authority World Heritage Site



SITE NAME:	Parish Church of Holy Trinity, Church Hill, Buckfastleigh	
DESIGNATION:	Listed Place of Worship grade II*	
CONDITION:	Poor	
PRIORITY CATEGORY:	C (C)	
OWNER TYPE:	Religious organisation	
LIST ENTRY NUMBER:	1209920	

Former parish church. Spectacularly sited on a high hill. C13 tower; chancel and transepts possibly also C13 in origin; C15 aisles and chancel chapels. Thorough restoration in 1844 to 1845. Left gutted and roofless after fire on 20 July 1992. The stonework, especially the window tracery, needs further repair. Despite the fire damage, services are still held at the church.

Contact: Annie Evans 0117 975 1308

© Historic England



SITE NAME:	Church of St Thomas, Mamhead
DESIGNATION:	Listed Place of Worship grade II*
CONDITION:	Poor
PRIORITY CATEGORY:	C (C)
OWNER TYPE:	Religious organisation
LIST ENTRY NUMBER:	1170048

Parish church. Probably C13 or earlier in origin with surviving early windows in the chancel, C15 three-bay north aisle, south transept (now the baptistery) probably CI3 or CI4 but much altered, CI5 tower. CI9 restorations including one attributable to Anthony Salvin. Red sandstone and grey limestone rubble and red sandstone dressings and slate roofs. The high level stonework is in poor condition.

Contact: Annie Evans 0117 975 1308

© Historic England

© Historic England

CONDITION:

PRINCIPAL VULNERABILITY:

PRINCIPAL VULNERABILITY:



SITE NAME:	St Michael the Archangel, Den Promenade, Teignmouth
DESIGNATION:	Listed Place of Worship grade II, CA
CONDITION:	Poor
PRIORITY CATEGORY:	C (F)
OWNER TYPE:	Religious organisation
LIST ENTRY NUMBER:	1269103

Generally satisfactory but with significant localised

The church dates from 1821 in neo-Norman style by Andrew Patley. In 1875 the Chancel by Fredric Deshom was added, followed by the Vestry in 1885. The Early English style West Tower by Fulford was added in 1887-9; it has five stages with a distinctive castellated parapet with pierced panels and octagonal corner towers with spirelets. The roofs were repaired in 2011/12. Many of the windows are in poor condition, some requiring urgent conservation work. An application was made in 2016 to the Heritage Lottery Fund Grants for Places of Worship.

Contact: Sarah Ball 0117 975 0666

SITE NAME:	Earthwork (possibly civil war) on Bovey Heath, Bov	ey Tracey
DESIGNATION:	Scheduled Monument	LIST ENTRY N

Other

LIST ENTRY NUMBER: 1002657

NEW ENTRY?:

Declining problems NEW ENTRY?: Νo Scrub/tree growth

OWNER TYPE: Private, multiple owners CONTACT: John Ette 0117 975 0687

SITE NAME:	Bishop's Palace, Chudleigh		
DESIGNATION:	Scheduled Monument, LB grade II*	LIST ENTRY NUMBER:	1008679
CONDITION:	Generally satisfactory but with significant localised problems	TREND:	Declining

OWNER TYPE: CONTACT: John Ette 0117 975 0687 Private

DESIGNATION:	Scheduled Monument	LIST ENTRY NUMBER:	1003178
CONDITION:	Generally satisfactory but with significant localised problems	TREND:	Declining
PRINCIPAL VULNERABILITY:	Scrub/tree growth	NEW ENTRY?:	Yes
OWNER TYPE:	Mixed, multiple owners	CONTACT:	John Ette 0117 975 0687

PRIORITY CATEGORIES

- Immediate risk of further rapid deterioration or loss of fabric; no
- solution agreed. Immediate risk of further rapid deterioration or loss of fabric; solution agreed but not yet implemented.
- Slow decay; no solution agreed.
- Under repair or in fair to good repair, but no user identified; or under threat of vacancy with no obvious new user (applicable only to buildings capable of beneficial
- Repair scheme in progress and (where applicable) end use or user identified; or functionally redundant buildings with new use agreed but not yet implemented.

Last year's priority category is shown in brackets (otherwise, New Entry is noted).

ABBREVIATIONS Conservation Area Listed Building Local Planning Authority National Park LPA ΝP RPG Registered Park and Garden Scheduled Monument Unitary Authority World Heritage Site

HERITAGE AT RISK 2016 / SOL	UTH WEST / TEIGNBRIDG	E		
SITE NAME:	Denbury camp, I	Denbury and Torbryan		
DESIGNATION:	Scheduled Monu	ment	LIST ENTRY NUMBER:	1003857
CONDITION:	Extensive significa	ant problems	TREND:	Declining
PRINCIPAL VULNERABILITY:	Scrub/tree grow	th	NEW ENTRY?:	Yes
OWNER TYPE:	Local authority		CONTACT:	John Ette 0117 975 0687
SITE NAME:	Earthwork enclo	sure south of Blackall's Copse, Ex	minster	
DESIGNATION:	Scheduled Monu	ment	LIST ENTRY NUMBER:	1004579
CONDITION:	Generally unsatis problems	factory with major localised	TREND:	Declining
PRINCIPAL VULNERABILITY:	Arable ploughing		NEW ENTRY?:	No
OWNER TYPE:	Private		CONTACT:	John Ette 0117 975 0687
SITE NAME:	Linear round bar	row cemetery at Castle Park, Alp	hington, Exminster	
DESIGNATION:	Scheduled Monu	ment	LIST ENTRY NUMBER:	1012347
CONDITION:	Extensive significa	ant problems	TREND:	Declining
PRINCIPAL VULNERABILITY:	Arable ploughing		NEW ENTRY?:	No
OWNER TYPE:	Private		CONTACT:	John Ette 0117 975 0687
SITE NAME:	Kingskerswell M	anor House, Kingskerswell		
DESIGNATION:	Scheduled Monu	ment, LB grade II, CA	LIST ENTRY NUMBER:	1020875
CONDITION:	Extensive significa	ant problems	TREND:	Declining
PRINCIPAL VULNERABILITY:	Collapse		NEW ENTRY?:	No
OWNER TYPE:	Private, multiple	owners	CONTACT:	John Ette 0117 975 0687
SITE NAME:	Prehistoric field	system and settlements on Kersw	ell Down and Whil	borough Common, Kingskerswell
DESIGNATION:	Scheduled Monu	ment	LIST ENTRY NUMBER:	1021377
CONDITION:	Extensive significa	ant problems	TREND:	Declining
PRINCIPAL VULNERABILITY:	Scrub/tree grow	th	NEW ENTRY?:	No
OWNER TYPE:	Mixed, multiple o	owners	CONTACT: John Ette 0117 975 0687	
	SITE NAME:	Oxton House, Kenton	In the mid-C19 t	the picturesque grounds comprised lawns,
	DESIGNATION:	Registered Park and Garden grade II, 7 LBs	parterres, shrubberies, parkland and a lake. In the property was occupied by a school before being into apartments. The pleasure grounds are negle much of the park is ploughed, with considerable parkland planting.	cupied by a school before being divided
	CONDITION:	Generally satisfactory but with significant localised problems		k is ploughed, with considerable loss of
	VULNERABILITY:	Medium		
	TREND:	Declining		
	NEW ENTRY?:	No		
	OWNER TYPE:	Private, multiple owners		
	LIST ENTRY NUMBER:	1001269	Contact: Kim Au	uston 0117 975 0696

- Immediate risk of further rapid deterioration or loss of fabric; no
- solution agreed. Immediate risk of further rapid deterioration or loss of fabric; solution agreed but not yet implemented.
- C Slow decay; no solution agreed.
- D Slow decay; solution agreed but not yet implemented.

 E Under repair or in fair to good repair, but no user identified; or under threat of vacancy with no obvious new user (applicable only to buildings capable of beneficial use) use).

Repair scheme in progress and (where applicable) end use or user identified; or functionally redundant buildings with new use agreed but not yet implemented.

NOTE Last year's priority category is shown in brackets (otherwise, New Entry is noted).

ABBREVIATIONS



© Historic England

SITE NAME:	Stover Park, Teigngrace
DESIGNATION:	Registered Park and Garden grade II, 7 LBs
CONDITION:	Generally unsatisfactory with major localised problems
VULNERABILITY:	High
TREND:	Stable
NEW ENTRY?:	No
OWNER TYPE:	Mixed, multiple owners

1001268

Late C18 gardens, pleasure grounds and park in divided ownership. A large area of the park is run by the County Council as a country park and other parts developed as mineral workings. The main house and environs are in use as a school. The setting is under threat from development, including road widening and housing allocation. A parkland plan was produced with Environmental Stewardship in 2014 and a bid to the Heritage Lottery Fund is being prepared (summer 2016) to implement the plan's recommendations. During 2016 Historic England grant aided a condition survey of a listed bridge.

Contact: Kim Auston 0117 975 0696

SITE NAME:	Bovey Tracey, Pottery Road, Bovey Tracey		
DESIGNATION:	Conservation Area, SM	NEW ENTRY?:	No
CONDITION:	Very bad	TREND:	No significant change
VULNERABILITY:	Low	CONTACT:	Maureen Pearce (LPA) 01626 215705
SITE NAME:	Chudleigh		
SITE NAME: DESIGNATION:	Chudleigh Conservation Area, 38 LBs	NEW ENTRY?:	No
	· · ·	NEW ENTRY?: TREND:	No Improving
DESIGNATION:	Conservation Area, 38 LBs		

TORRIDGE

© Historic England



SITE NAME:	Ric
DESIGNATION:	Lis
CONDITION:	Fai
OCCUPANCY:	0
PRIORITY CATEGORY:	С
OWNER TYPE:	Co

LIST ENTRY NUMBER

Richmond Dock, Appledore
Listed Building grade II*

Fair
Occupied/in use

GORY: C (C)

Commercial company

Dry dock, 1856. It is said to have been the largest dry dock in the Bristol Channel at the time it was built. Now reoccupied and in use. In 2015 the condition of the gates remained poor and as of 2016 no repair proposals have been made to Historic England.



(C)	Historic	England
0		

SITE NAME:	Winsford Hospital, Halwill Junction, Halwill
DESIGNATION:	Listed Building grade II*
CONDITION:	Fair
OCCUPANCY:	Part occupied/part in use
PRIORITY CATEGORY:	D (D)
OWNER TYPE:	Charity (heritage)
LIST ENTRY NUMBER:	1105657

Winsford Centre was built as a cottage hospital in 1899, designed by Charles Voysey and founded by a local landowner. The NHS closed the hospital in 1998 and it was bought by the Winsford Trust. Since then it has been run as a day centre and community resource. Historic England grant aid led to the production of a Conservation Management Plan, options appraisal and costed condition survey in 2012.

Contact: Chris Miners 0117 975 1308

PRIORITY CATEGORIES

- A Immediate risk of further rapid deterioration or loss of fabric; no solution agreed.
- solution agreed.

 B Immediate risk of further rapid deterioration or loss of fabric; solution agreed but not yet implemented.
- C Slow decay; no solution agreed.
- Slow decay; solution agreed but F not yet implemented.

 F. Under repair or in fair to good.
- E Under repair or in fair to good repair, but no user identified; or under threat of vacancy with no obvious new user (applicable only to buildings capable of beneficial use).
- Repair scheme in progress and (where applicable) end use or user identified; or functionally redundant buildings with new use agreed but not yet implemented.

NOTE

Last year's priority category is shown in brackets (otherwise, New Entry is noted).

ABBREVIATIONS

CA Conservation Area
Listed Building
LPA Local Planning Authority
NP National Park
RPG Registered Park and Garden
SM Scheduled Monument
UA Unitary Authority
WHS World Heritage Site



© Historic England Archive

SITE NAME: World War II air traffic control building 400 metres north west of Seckington Cross, on the former airfield of RAF Winkleigh, Winkleigh

DESIGNATION: Scheduled Monument

CONDITION: Poor

OCCUPANCY: Vacant/not in use

PRIORITY CATEGORY: A (A)

OWNER TYPE: Commercial company

LIST ENTRY NUMBER: 1020765 The monument is a World War II brick and concrete control tower. Although structurally sound it has suffered from vandalism and lack of maintenance, and has failing concrete as a result of oxidising steel reinforcement.

Contact: Charlotte Russell 01271 831505



© Historic England

SITE NAME:	Church of St Peter ad Vincula, Ashwater
DESIGNATION:	Listed Place of Worship grade I
CONDITION:	Poor
PRIORITY CATEGORY:	D (D)
OWNER TYPE:	Religious organisation
LIST ENTRY NUMBER:	1164568

Large parish church. Parts C14, C15 and substantial restoration in the 1880s. Problems with damp: tower, stair turret and nave. Tower needs some repointing. Some minor problems with the roof coverings: broken ridge tiles, tingles and slipped slates. Rainwater goods all need overhauling and enlarging. The congregation has been awarded a Heritage Lottery Fund Grant for Places of Worship and a scheme has been developed with repairs expected to proceed in 2016.

Contact: Annie Evans 0117 975 1308



SITE NAME-Church of All Saints, Bradford Listed Place of Worship grade II* DESIGNATION: CONDITION: Poor PRIORITY CATEGORY: C (C) OWNER TYPE: Religious organisation LIST ENTRY NUMBER: 1105088

Parish church with Norman origins, C14 chancel, C15 north aisle and porch, restored from a ruinous state in 1869 and 1875-89. The tower suffers from water ingress and damp and the bell ropes drip with water. The rest of the church is damp. The gutters and downpipes need overhauling.

Contact: Annie Evans 0117 975 1308



© Historic England

© Historic England



SITE NAME:	Church of St Bridget, Bridgerule
DESIGNATION:	Listed Place of Worship grade I
CONDITION:	Poor
PRIORITY CATEGORY:	C (C)
OWNER TYPE:	Religious organisation
LIST ENTRY NUMBER:	1104976

Externally the tower has black staining, indicating that it is a damp tower. There are no rainwater goods and areas of cement ribbon pointing. The church is in need of patch repointing. This has contributed to some paint blistering internally, such as in the east end of the south aisle.

Contact: Annie Evans 0117 975 1308



© Historic England

SITE NAME:	Church of St Peter and St James, Halwill, Broadwoodwidger
DESIGNATION:	Listed Place of Worship grade II*
CONDITION:	Poor
PRIORITY CATEGORY:	C (C)
OWNER TYPE:	Religious organisation
LIST ENTRY NUMBER:	1104639

Parish church. C14 or earlier west tower and north nave wall, the rest rebuilt 1870-9 in the Decorated style. Coursed stonework to tower and remainder rubble. Slate roofs with crested ridge tiles and bargeboards, over C19 arch-braced roof structures. Roofs repaired in 2009-10 with a joint Historic England and Heritage Lottery Fund Repair Grant for Places of Worship. Cracks through west and south walls of tower have had some temporary work but appear to be progressive. A 2016 application for a Heritage Lottery Fund Grant for Places of Worship is being assessed.

Contact: Annie Evans 0117 975 1308

PRIORITY CATEGORIES

- Immediate risk of further rapid deterioration or loss of fabric; no
- solution agreed. Immediate risk of further rapid deterioration or loss of fabric; solution agreed but not yet implemented.
- Slow decay; no solution agreed.
- Slow decay; solution agreed but F not yet implemented.
- Under repair or in fair to good repair, but no user identified; or under threat of vacancy with no obvious new user (applicable only to buildings capable of beneficial
- Repair scheme in progress and (where applicable) end use or user identified; or functionally redundant buildings with new use agreed but not yet implemented.

Last year's priority category is shown in brackets (otherwise, New Entry is noted).

ABBREVIATIONS Conservation Area Listed Building Local Planning Authority National Park I PA ΝP Registered Park and Garden Scheduled Monument RPG Unitary Authority World Heritage Site



SITE NAME:	Church of St Swithun, Littleham
DESIGNATION:	Listed Place of Worship grade I
CONDITION:	Poor
PRIORITY CATEGORY:	C (C)
OWNER TYPE:	Religious organisation
LIST ENTRY NUMBER:	1105152

Parish church. Mid C13 nave and chancel; late C13 north transept; early C15 south aisle and west tower which was restored in 1892. Rainwater goods do not appear to be installed. The tower shows signs of damp.

Contact: Annie Evans 0117 975 1308

© Historic England

© Historic England



SITE NAME:	Church of St Michael, Great Torrington
DESIGNATION:	Listed Place of Worship grade II*
CONDITION:	Very bad
PRIORITY CATEGORY:	D (New entry)
OWNER TYPE:	Religious organisation
LIST ENTRY NUMBER:	1104787

Mainly Perpendicular with some fabric C13. Western end rebuilt 1646-51 following an explosion in the Civil War. Tower 1828, by WB Cock. Chancel with flanking vestries, nave with aisles, south west porch, west tower with spire. Mixed local rubble stones, limestone dressings with slate roofs. Lias stonework of tower very poor with fractures through buttresses. Leadwork poorly detailed and leaking. Straight joints to arrises of spire, and rusting iron beams within. Counterweight structure rotting. The church was awarded a first round Heritage Lottery Fund Grant for Places of Woship in 2016.

Contact: Annie Evans 0117 975 1308

11

Church of St Mary and St Gregory, Frithelstock

DESIGNATION: Listed Place of Worship grade I, SM

CONDITION: Poor

PRIORITY CATEGORY: C (C)

OWNER TYPE: Religious organisation

LIST ENTRY NUMBER: 1105177

Parish church. C13 north wall; chancel rebuilt and south aisle built in early C14; c1500 south-east chapel and roofs, and west tower rebuilt in C15. Coursed slatestone rubble; squared and coursed stone to tower; ashlar dressings. Stone-gabled and gabled slate roofs. This church is in need of external patch repointing and the overhaul and renewal of all of the rainwater goods is required.

© Historic England

© Historic England



SITE NAME:	Church of St Helena, Lundy
DESIGNATION:	Listed Place of Worship grade II
CONDITION:	Very bad
PRIORITY CATEGORY:	B (B)
OWNER TYPE:	Religious organisation
LIST ENTRY NUMBER:	1104955

Small parish church in a very exposed position on the top of the cliffs. South tower, south porch nave and lower east chancel. Granite ashlar walls and sized slates. Slate roofs are poor, the walls are damp and support vegetation growth and need repointing. Floors damaged by salt expansion. Some of the rainwater goods have been blown

Contact: Chris Miners 0117 975 1308

Contact: Annie Evans 0117 975 1308

		Se M	
14	-		24
		}	
		400	
1 1 1 1 1 1 1 1 1 1 1 1 1 1 1 1 1 1 1			

0	Historic	Eng	land

SITE NAME:	Church of Holy Trinity, Milton Damerel
DESIGNATION:	Listed Place of Worship grade II*
CONDITION:	Poor
PRIORITY CATEGORY:	C (C)
OWNER TYPE:	Religious organisation
LIST ENTRY NUMBER:	1162778

Parish church. Late C13 origins with C14 fabric, remodelled in C16 restored c1900-1910. Stone rubble walls. Gable-ended slate roof. Tower destroyed by lightning in 1879. For 20 years the church was in ruins but was reopened in 1904. The tower was partly re-erected in 1892 and rebuilt in 1910-11. The church is generally well maintained, but it needs a significant project to secure loose stones on top of the tower and tackle the damp problems. The roofs will need recovering in the medium term

Contact: Annie Evans 0117 975 1308

PRIORITY CATEGORIES

- A Immediate risk of further rapid deterioration or loss of fabric; no solution agreed.
- solution agreed.

 B Immediate risk of further rapid deterioration or loss of fabric; solution agreed but not yet implemented.
- C Slow decay; no solution agreed.
- D Slow decay; solution agreed but F not yet implemented.
- E Under repair or in fair to good repair, but no user identified; or under threat of vacancy with no obvious new user (applicable only to buildings capable of beneficial use).
- Repair scheme in progress and (where applicable) end use or user identified; or functionally redundant buildings with new use agreed but not yet implemented.

NOTE
Last year's priority category is shown in brackets (otherwise, New Entry is noted).

ABBREVIATIONS

CA Conservation Area
LB Listed Building
LPA Local Planning Authority
NP National Park
RPG Registered Park and Garden
SM Scheduled Monument
UA Unitary Authority
WHS World Heritage Site



SITE NAME:	Church of St Margaret, Northam
DESIGNATION:	Listed Place of Worship grade I
CONDITION:	Poor
PRIORITY CATEGORY:	C (C)
OWNER TYPE:	Religious organisation
LIST ENTRY NUMBER:	1169270

Large parish church. Mainly C15 although lower part of tower is older. Thoroughly restored between 1849 and 1865. The roofs are nearing the end of their life, and the ceilings are plastered to the underside of roofing battens.

Contact: Annie Evans 0117 975 1308

© Historic England



SITE NAME:	Church of St Pancras, Village Centre, Pancrasweek
DESIGNATION:	Listed Place of Worship grade II*
CONDITION:	Poor
PRIORITY CATEGORY:	C (C)
OWNER TYPE:	Religious organisation
LIST ENTRY NUMBER:	1164477

Parish church. Chancel C13 in part, church rebuilt and enlarged C15, restored 1894-8 and 1927. Squared and coursed local stone, granite dressings, slate roofs. There are issues with the tower masonry with cracking and bulging. The church's inspecting architect has advised that the bells are not rung to prevent further movement. There are also holes in the roof and fallen slates in the churchyard. The rainwater goods need overhauling.

Contact: Annie Evans 0117 975 1308

© Historic England

© Historic England



SITE NAME:	Church of St Petrock, Petrockstow
DESIGNATION:	Listed Place of Worship grade II*
CONDITION:	Poor
PRIORITY CATEGORY:	C (C)
OWNER TYPE:	Religious organisation
LIST ENTRY NUMBER:	1333084

Parish church. C14 aisle and C15 tower, the rest rebuilt in 1878-80. There are some problems with the roof covering, especially verges and eaves, parapets and flashings. The rainwater goods and drainage need repair and overhauling. This has led to water ingress and salt damage to the interior.

Contact: Annie Evans 0117 975 1308

SITE NAME:	Church of St Michael, Shebbear		
DESIGNATION:	Listed Place of Worship grade II*		
CONDITION:	Poor		
PRIORITY CATEGORY:	C (C)		
OWNER TYPE:	Religious organisation		
LIST ENTRY NUMBER:	1309558		

Rural Devon church. Most significant feature is mid-C12 south doorway. Plain nave and south aisle; simple rendered tower. Damp interior with carpet hiding salt damage to floor. Vegetation needs to be removed from the external ground gutter and there is a poor vestry valley gutter arrangement, worsening the internal problems.

Contact: Annie Evans 0117 975 1308

© Historic England

© Historic England



	DESIG
	CON
	PRIO
	OWN
1000	LIST E

SITE NAME: Church of the Holy Cross, GNATION: Listed Place of Worship grade I IDITION: Poor RITY CATEGORY: C (C) VER TYPE Religious organisation ENTRY NUMBER: 1252173

Parish church. Fabric of nave and chancel C13, south transept C13 or C14, tower C15, vestry probably C19. Stone rubble with granite dressings, the tower ashlar masonry with granite quoins and lacing, slate roofs. Fittings including several good C18 wall monuments. The church forms part of an important group including Tetcott Manor and associated buildings. The north wall is still moving even after works to stop the roof spreading. Tower masonry needs repointing and the roof re-covering to prevent water ingress to the belfry and ringing chamber.

Contact: Annie Evans 0117 975 1308

PRIORITY CATEGORIES

- Immediate risk of further rapid deterioration or loss of fabric; no
- solution agreed. Immediate risk of further rapid deterioration or loss of fabric; solution agreed but not yet implemented.
- Slow decay; no solution agreed.
- Slow decay; solution agreed but F not yet implemented.
- Under repair or in fair to good repair, but no user identified; or under threat of vacancy with no obvious new user (applicable only to buildings capable of beneficial
- Repair scheme in progress and (where applicable) end use or user identified; or functionally redundant buildings with new use agreed but not yet implemented.

Last year's priority category is shown in brackets (otherwise. New Entry is noted).

ABBREVIATIONS Conservation Area Listed Building Local Planning Authority National Park I PA ΝP Registered Park and Garden Scheduled Monument RPG Unitary Authority World Heritage Site

SITE NAME:	Bowl barrow 250 metres north east of Oak Cot	age, forming part of	a round barrow cemetery, Ashwater
DESIGNATION:	Scheduled Monument	LIST ENTRY NUMBER:	1020079
CONDITION:	Extensive significant problems	TREND:	Declining
PRINCIPAL VULNERABILITY:	Other	NEW ENTRY?:	No
OWNER TYPE:	Private	CONTACT:	Charlotte Russell 01271 831505
SITE NAME:	Bowl barrow 540 metres south east of Sandymo Ashwater	or Cross, forming pa	rt of a round barrow cemetery,
DESIGNATION:	Scheduled Monument	LIST ENTRY NUMBER:	1020080
CONDITION:	Extensive significant problems	TREND:	Declining
PRINCIPAL VULNERABILITY:	Other	NEW ENTRY?:	No
OWNER TYPE:	Private	CONTACT:	Charlotte Russell 01271 831505
SITE NAME:	Bowl barrow 770 metres south east of Sandymo Ashwater	or Cross, forming pa	rt of a round barrow cemetery,
DESIGNATION:	Scheduled Monument	LIST ENTRY NUMBER:	1020081
CONDITION:	Extensive significant problems	TREND:	Declining
PRINCIPAL VULNERABILITY:	Other	NEW ENTRY?:	No
OWNER TYPE:	Private	CONTACT:	Charlotte Russell 01271 831505
ITE NAME:	Hillfort known as Castle Hill Settlement, 350 me	res south of Woolle	igh Bridge, Beaford
DESIGNATION:	Scheduled Monument	LIST ENTRY NUMBER:	1021417
CONDITION:	Generally unsatisfactory with major localised problems	TREND:	Stable
PRINCIPAL VULNERABILITY:	Scrub/tree growth	NEW ENTRY?:	No
OWNER TYPE:	Mixed, multiple owners	CONTACT:	Charlotte Russell 01271 831505
SITE NAME:	Holy well 480 metres north west of Beaford Mill	Beaford	
DESIGNATION:	Scheduled Monument	LIST ENTRY NUMBER:	1015142
CONDITION:	Generally unsatisfactory with major localised problems	TREND:	Declining
PRINCIPAL VULNERABILITY:	Collapse	NEW ENTRY?:	Yes
OWNER TYPE:	Private	CONTACT:	Charlotte Russell 01271 831505
SITE NAME:	Hallsannery limekiln, Bideford		
DESIGNATION:	Scheduled Monument	LIST ENTRY NUMBER:	1004578
CONDITION:	Generally satisfactory but with significant localised problems	TREND:	Improving
PRINCIPAL VULNERABILITY:	Other	NEW ENTRY?:	No
OWNER TYPE:	Private	CONTACT:	Charlotte Russell 01271 831505
SITE NAME:	Bowl barrow 420 metres north west of Dural C	oss, Bradworthy	
DESIGNATION:	Scheduled Monument	LIST ENTRY NUMBER:	1016643
CONDITION:	Extensive significant problems	TREND:	Declining
PRINCIPAL VULNERABILITY:	Arable ploughing	NEW ENTRY?:	No
OWNER TYPE:	Private	CONTACT:	Charlotte Russell 01271 831505

- Immediate risk of further rapid deterioration or loss of fabric; no
- B Immediate risk of further rapid deterioration or loss of fabric; solution agreed but not yet implemented.

 C Slow decay; no solution agreed.

- D Slow decay; solution agreed but not yet implemented.

 E Under repair or in fair to good repair, but no user identified; or under threat of vacancy with no obvious new user (applicable only to buildings capable of beneficial use) use).

Repair scheme in progress and (where applicable) end use or user identified; or functionally redundant buildings with new use agreed but not yet implemented.

NOTE Last year's priority category is shown in brackets (otherwise, New Entry is noted).

ABBREVIATIONS

SITE NAME:	Bowl barrow 280 metres south west of Upcott Cr	oss, Broadwoodwi	dger
DESIGNATION:	Scheduled Monument	LIST ENTRY NUMBER:	1019546
CONDITION:	Generally unsatisfactory with major localised problems	TREND:	Declining
PRINCIPAL VULNERABILITY:	Other	NEW ENTRY?:	No
OWNER TYPE:	Private	CONTACT:	Charlotte Russell 01271 831505
SITE NAME:	Thorn Barrow 520 metres south east of Coop, in	Highermoor Planta	tions, Broadwoodwidger
DESIGNATION:	Scheduled Monument	LIST ENTRY NUMBER:	1017144
CONDITION:	Generally satisfactory but with significant localised problems	TREND:	Declining
PRINCIPAL VULNERABILITY:	Animal burrowing - extensive	NEW ENTRY?:	No
OWNER TYPE:	Government or agency	CONTACT:	Charlotte Russell 01271 831505
SITE NAME:	Two bowl barrows 690 metres and 760 metres so	uth west of Lewort	thy, Clawton
DESIGNATION:	Scheduled Monument	LIST ENTRY NUMBER:	1017974
CONDITION:	Generally unsatisfactory with major localised problems	TREND:	Declining
PRINCIPAL VULNERABILITY:	Scrub/tree growth	NEW ENTRY?:	No
OWNER TYPE:	Private	CONTACT:	Charlotte Russell 01271 831505
SITE NAME:	Clovelly Dykes hillfort, Clovelly		
DESIGNATION:	Scheduled Monument	LIST ENTRY NUMBER:	1018522
CONDITION:	Generally unsatisfactory with major localised problems	TREND:	Declining
PRINCIPAL VULNERABILITY:	Scrub/tree growth	NEW ENTRY?:	No
OWNER TYPE:	Mixed, multiple owners	CONTACT:	Charlotte Russell 01271 831505
SITE NAME:	Four bowl barrows 110 metres and 360 metres we cemetery, East Putford	est of Wrangworth	y Cross forming part of a round barro
DESIGNATION:	Scheduled Monument	LIST ENTRY NUMBER:	1018526
CONDITION:	Generally unsatisfactory with major localised problems	TREND:	Declining
PRINCIPAL VULNERABILITY:	Other	NEW ENTRY?:	No
OWNER TYPE:	Private, multiple owners	CONTACT:	Charlotte Russell 01271 831505
SITE NAME:	Three fishponds at Winslade, East Putford		
DESIGNATION:	Scheduled Monument	LIST ENTRY NUMBER:	1017979
CONDITION:	Generally satisfactory but with significant localised problems	TREND:	Declining
PRINCIPAL VULNERABILITY:	Scrub/tree growth	NEW ENTRY?:	No
OWNER TYPE:	Private	CONTACT:	Charlotte Russell 01271 831505
SITE NAME:	Two bowl barrows 600 metres and 750 metres we cemetery, East Putford	est of Wrangworth	y Cross forming part of a round barro
DESIGNATION:	Scheduled Monument	LIST ENTRY NUMBER:	1018515
CONDITION:	Extensive significant problems	TREND:	Declining
PRINCIPAL VULNERABILITY:	Other	NEW ENTRY?:	No
OWNER TYPE:	Mixed, multiple owners	CONTACT:	Charlotte Russell 01271 831505

- Immediate risk of further rapid deterioration or loss of fabric; no
- solution agreed.
 Immediate risk of further rapid deterioration or loss of fabric; solution agreed but not yet
- implemented.

 C Slow decay; no solution agreed.
- D Slow decay; solution agreed but F not yet implemented.

 E Under repair or in fair to good repair, but no user identified; or under threat of vacancy with no obvious new user (applicable only to buildings capable of beneficial use) use).

Repair scheme in progress and (where applicable) end use or user identified; or functionally redundant buildings with new use agreed but not yet implemented.

NOTE Last year's priority category is shown in brackets (otherwise, New Entry is noted).

ABBREVIATIONS

SITE NAME:	Two bowl barrows one immediately north and one	e 100 metres south	of Commonmoor Cottage forming
DESIGNATION !	part of a round barrow cemetery, Éast Putford		1010514
DESIGNATION:	Scheduled Monument	LIST ENTRY NUMBER:	1018516
CONDITION:	Extensive significant problems	TREND:	Declining
PRINCIPAL VULNERABILITY:	Gardening	NEW ENTRY?:	No
OWNER TYPE:	Private, multiple owners	CONTACT:	Charlotte Russell 01271 831505
SITE NAME:	Round barrow on south east of Darracott Moor, C	Great Torrington	
DESIGNATION:	Scheduled Monument	LIST ENTRY NUMBER:	1012444
CONDITION:	Generally satisfactory but with significant localised problems	TREND:	Declining
PRINCIPAL VULNERABILITY:	Vehicle damage/erosion - extensive	NEW ENTRY?:	No
OWNER TYPE:	Private	CONTACT:	Charlotte Russell 01271 831505
SITE NAME:	Hender Barrow, Halwill		
DESIGNATION:	Scheduled Monument	LIST ENTRY NUMBER:	1019727
CONDITION:	Extensive significant problems	TREND:	Declining
PRINCIPAL VULNERABILITY:	Scrub/tree growth	NEW ENTRY?:	No
OWNER TYPE:	Private	CONTACT:	Charlotte Russell 01271 831505
SITE NAME:	Bowl barrow 520 metres west of Higher Welsford	, Hartland	
DESIGNATION:	Scheduled Monument	LIST ENTRY NUMBER:	1017138
CONDITION:	Extensive significant problems	TREND:	Declining
PRINCIPAL VULNERABILITY:	Arable ploughing	NEW ENTRY?:	No
OWNER TYPE:	Private	CONTACT:	Charlotte Russell 01271 831505
SITE NAME:	Ring cairn and bowl barrow 540 metres south wes	t of Higher Welsfo	rd, Hartland
DESIGNATION:	Scheduled Monument	LIST ENTRY NUMBER:	1017139
CONDITION:	Generally unsatisfactory with major localised problems	TREND:	Declining
PRINCIPAL VULNERABILITY:	Stock erosion - extensive	NEW ENTRY?:	Yes
OWNER TYPE:	Private	CONTACT:	Charlotte Russell 01271 831505
SITE NAME:	Bowl barrow on Ugworthy Moor 510 metres sout	h of West Ugworth	ny House, Holsworthy Hamlets
DESIGNATION:	Scheduled Monument	LIST ENTRY NUMBER:	1017977
CONDITION:	Extensive significant problems	TREND:	Declining
PRINCIPAL VULNERABILITY:	Arable clipping	NEW ENTRY?:	No
OWNER TYPE:	Private	CONTACT:	Charlotte Russell 01271 831505
SITE NAME:	Bowl barrow 60 metres west of St James's Church	, Luffincott	
DESIGNATION:	Scheduled Monument	LIST ENTRY NUMBER:	1020476
CONDITION:	Extensive significant problems	TREND:	Declining
PRINCIPAL VULNERABILITY:	Arable ploughing	NEW ENTRY?:	No
OWNER TYPE:	Private	CONTACT:	Charlotte Russell 01271 831505

- Immediate risk of further rapid deterioration or loss of fabric; no
- B Immediate risk of further rapid deterioration or loss of fabric; solution agreed but not yet implemented.

 C Slow decay; no solution agreed.

- D Slow decay; solution agreed but not yet implemented.

 E Under repair or in fair to good repair, but no user identified; or under threat of vacancy with no obvious new user (applicable only to buildings capable of beneficial use) use).

Repair scheme in progress and (where applicable) end use or user identified; or functionally redundant buildings with new use agreed but not yet implemented.

NOTE Last year's priority category is shown in brackets (otherwise, New Entry is noted).

ABBREVIATIONS

SITE NAME:	Cairn 325 metres north west of Tibbett's Lookout	, Lundy	
DESIGNATION:	Scheduled Monument	LIST ENTRY NUMBER:	1016019
CONDITION:	Generally satisfactory but with significant localised problems	TREND:	Improving
PRINCIPAL VULNERABILITY:	Bracken	NEW ENTRY?:	No
OWNER TYPE:	Mixed, multiple owners	CONTACT:	Charlotte Russell 01271 831505
SITE NAME:	Cairn 530 metres west of Quarterwall Cottages, L	undy	
designation:	Scheduled Monument	LIST ENTRY NUMBER:	1016012
CONDITION:	Unknown	TREND:	Unknown
PRINCIPAL VULNERABILITY:	Bracken	NEW ENTRY?:	No
OWNER TYPE:	Charity (heritage)	CONTACT:	Charlotte Russell 01271 831505
SITE NAME:	Chambered tomb 165 metres north east of the Ro	cket Pole Pond, Lu	ndy
Designation:	Scheduled Monument	LIST ENTRY NUMBER:	1015931
CONDITION:	Generally satisfactory but with significant localised problems	TREND:	Declining
PRINCIPAL VULNERABILITY:	Bracken	NEW ENTRY?:	No
OWNER TYPE:	Mixed, multiple owners	CONTACT:	Charlotte Russell 01271 831505
SITE NAME:	Chapel remains, cemetery and prehistoric settlement on Beacon Hill, Lundy		
DESIGNATION:	Scheduled Monument	LIST ENTRY NUMBER:	1016040
CONDITION:	Extensive significant problems	TREND:	Declining
PRINCIPAL VULNERABILITY:	Animal burrowing - extensive	NEW ENTRY?:	No
OWNER TYPE:	Mixed, multiple owners	CONTACT:	Charlotte Russell 01271 831505
SITE NAME:	Coastal defence platforms at the Mousehole and T	rap, Lundy	
DESIGNATION:	Scheduled Monument	LIST ENTRY NUMBER:	1016031
CONDITION:	Unknown	TREND:	Unknown
PRINCIPAL VULNERABILITY:	Bracken	NEW ENTRY?:	No
OWNER TYPE:	Mixed, multiple owners	CONTACT:	Charlotte Russell 01271 831505
SITE NAME:	Fog battery at Battery Point, Lundy		
DESIGNATION:	Scheduled Monument, 4 LBs	LIST ENTRY NUMBER:	1016038
CONDITION:	Extensive significant problems	TREND:	Declining
PRINCIPAL VULNERABILITY:	Visitor erosion - moderate	NEW ENTRY?:	No
OWNER TYPE:	Mixed, multiple owners	CONTACT:	Charlotte Russell 01271 831505
SITE NAME:	Granite quarry on East Sidelands, Lundy		
DESIGNATION:	Scheduled Monument	LIST ENTRY NUMBER:	1016041
CONDITION:	Generally unsatisfactory with major localised problems	TREND:	Declining
PRINCIPAL VULNERABILITY:	Collapse	NEW ENTRY?:	No
OWNER TYPE:	Mixed, multiple owners	CONTACT:	Charlotte Russell 01271 831505

- Immediate risk of further rapid deterioration or loss of fabric; no
- deterioration or loss of labric; is solution agreed. Immediate risk of further rapid deterioration or loss of fabric; solution agreed but not yet implemented.
- C Slow decay; no solution agreed.
- D Slow decay; solution agreed but not yet implemented.

 E Under repair or in fair to good repair, but no user identified; or under threat of vacancy with no obvious new user (applicable only to buildings capable of beneficial use) use).

Repair scheme in progress and (where applicable) end use or user identified; or functionally redundant buildings with new use agreed but not yet implemented.

NOTE Last year's priority category is shown in brackets (otherwise, New Entry is noted).

ABBREVIATIONS

HERITAGE AT RISK 2016 / SOU				
SITE NAME:	Gun battery at Brazen Ward, Lundy			
DESIGNATION:	Scheduled Monument	LIST ENTRY NUMBER:	1016030	
CONDITION:	Generally unsatisfactory with major localised problems	TREND:	Declining	
PRINCIPAL VULNERABILITY:	Coastal erosion	NEW ENTRY?:	No	
OWNER TYPE:	Mixed, multiple owners	CONTACT:	Charlotte Russell 01271 831505	
SITE NAME:	Hut circle and small enclosure 270 metres north w	est of The Old Ligi	hthouse, Lundy	
DESIGNATION:	Scheduled Monument	LIST ENTRY NUMBER:	1016014	
CONDITION:	Extensive significant problems	TREND:	Declining	
PRINCIPAL VULNERABILITY:	Bracken	NEW ENTRY?:	No	
OWNER TYPE:	Charity (heritage)	CONTACT:	Charlotte Russell 01271 831505	
SITE NAME:	Long house and enclosure 160 metres north of W	idow's Tenement, L	_undy	
DESIGNATION:	Scheduled Monument	LIST ENTRY NUMBER:	1018547	
CONDITION:	Extensive significant problems	TREND:	Declining	
PRINCIPAL VULNERABILITY:	Bracken	NEW ENTRY?:	No	
OWNER TYPE:	Charity (heritage)	CONTACT:	Charlotte Russell 01271 831505	
SITE NAME:	Medieval settlement immediately south of Halfway Wall, Lundy			
DESIGNATION:	Scheduled Monument	LIST ENTRY NUMBER:	1017647	
CONDITION:	Generally satisfactory but with significant localised problems	TREND:	Declining	
PRINCIPAL VULNERABILITY:	Bracken	NEW ENTRY?:	No	
OWNER TYPE:	Mixed, multiple owners	CONTACT:	Charlotte Russell 01271 831505	
SITE NAME:	Ruined cottages and well 190 metres north west o	f Quarterwall Cott	ages, Lundy	
DESIGNATION:	Scheduled Monument	LIST ENTRY NUMBER:	1016027	
CONDITION:	Generally unsatisfactory with major localised problems	TREND:	Declining	
PRINCIPAL VULNERABILITY:	Bracken	NEW ENTRY?:	No	
OWNER TYPE:	Mixed, multiple owners	CONTACT:	Charlotte Russell 01271 831505	
SITE NAME:	The Widow's Tenement medieval settlement and prehistoric settlement sites, Lundy			
DESIGNATION:	Scheduled Monument	LIST ENTRY NUMBER:	1017646	
CONDITION:	Generally satisfactory but with significant localised problems	TREND:	Improving	
PRINCIPAL VULNERABILITY:	Bracken	NEW ENTRY?:	No	
OWNER TYPE:	Mixed, multiple owners	CONTACT:	Charlotte Russell 01271 831505	
SITE NAME:	Moated site at Grange Farm, Merton			
DESIGNATION:	Scheduled Monument	LIST ENTRY NUMBER:	1017867	
CONDITION:	Extensive significant problems	TREND:	Declining	
PRINCIPAL VULNERABILITY:	Arable ploughing	NEW ENTRY?:	No	
OWNER TYPE:	Commercial company	CONTACT:	Charlotte Russell 01271 831505	

- A Immediate risk of further rapid deterioration or loss of fabric; no
- B Immediate risk of further rapid deterioration or loss of fabric; solution agreed but not yet implemented.

 C Slow decay; no solution agreed.

- D Slow decay; solution agreed but F not yet implemented.

 E Under repair or in fair to good repair, but no user identified; or under threat of vacancy with no obvious new user (applicable only to buildings capable of beneficial use) use).

Repair scheme in progress and (where applicable) end use or user identified; or functionally redundant buildings with new use agreed but not yet implemented.

NOTE Last year's priority category is shown in brackets (otherwise, New Entry is noted).

ABBREVIATIONS

SITE NAME:	Cross ridge dyke on Godborough Castle earthw	ork north west of Tu	rner's Wood, Northam	
DESIGNATION:	Scheduled Monument	LIST ENTRY NUMBER:	1002640	
CONDITION:	Unknown	TREND:	Stable	
PRINCIPAL VULNERABILITY:	Scrub/tree growth	NEW ENTRY?:	No	
OWNER TYPE:	Mixed, multiple owners	CONTACT:	Charlotte Russell 01271 831505	
SITE NAME:	Earthwork east of Buck's Mills, Parkham			
designation:	Scheduled Monument	LIST ENTRY NUMBER:	1002527	
CONDITION:	Generally unsatisfactory with major localised problems	TREND:	Declining	
PRINCIPAL VULNERABILITY:	Scrub/tree growth	NEW ENTRY?:	No	
OWNER TYPE:	Charity (heritage)	CONTACT:	Charlotte Russell 01271 831505	
SITE NAME:	Bowl barrow 685 metres NNE of Moorfield, Shebbear / Peters Marland			
DESIGNATION:	Scheduled Monument	LIST ENTRY NUMBER:	1017963	
CONDITION:	Extensive significant problems	TREND:	Declining	
PRINCIPAL VULNERABILITY:	Arable ploughing	NEW ENTRY?:	No	
OWNER TYPE:	Private	CONTACT:	Charlotte Russell 01271 831505	
SITE NAME:	World War II air traffic control building 400 me of RAF Winkleigh, Winkleigh	cres north west of Sec	ckington Cross, on the former airfield	
DESIGNATION:	Scheduled Monument	LIST ENTRY NUMBER:	1020765	
CONDITION:	Generally unsatisfactory with major localised problems	TREND:	Declining	
PRINCIPAL VULNERABILITY:	Deterioration - in need of management	NEW ENTRY?:	No	
OWNER TYPE:	Commercial company	CONTACT:	Charlotte Russell 01271 831505	
SITE NAME:	Northam			
designation:	Conservation Area	NEW ENTRY?:	No	
CONDITION:	Poor	TREND:	Deteriorating	
VULNERABILITY:	Medium	CONTACT:	Sarah Chappell (LPA) 01237 42874	

WEST DEVON



SITE NAME:	Gawton Mine complex, Gulworthy / Bere Ferrers
DESIGNATION:	Scheduled Monument, WHS
CONDITION:	Very bad
OCCUPANCY:	N/A
PRIORITY CATEGORY:	A (A)
OWNER TYPE:	Private

Former copper and arsenic mine and processing complex, comprising a full range of buildings from cooperage to engine houses. The site has suffered damage from vehicles. Despite recent extensive clearance and emergency support works the structures remain at risk.

© Historic England LIST ENTRY NUMBER: 1002667 Contact: Nick Russell 0117 975 0671



SITE NAME:	Kelly House, Kelly
DESIGNATION:	Listed Building grade I
CONDITION:	Poor
OCCUPANCY:	Part occupied/part in use
PRIORITY CATEGORY:	C (C)
OWNER TYPE:	Private
LIST ENTRY NILIMBER:	1310104

C18 house with serious maintenance issues. Roof is in need of renewal, rear medieval wing is partly propped. Main house is weathertight and maintenance is gradually being addressed.

LIST ENTRY NUMBER: 1318194 Contact: Annie Evans 0117 975 1308

PRIORITY CATEGORIES

© Historic England

- A Immediate risk of further rapid deterioration or loss of fabric; no solution agreed.
- solution agreed.

 Immediate risk of further rapid deterioration or loss of fabric; solution agreed but not yet implemented.
- C Slow decay; no solution agreed.
- D Slow decay; solution agreed but F not yet implemented.
 - In the implementation.

 Under repair or in fair to good repair, but no user identified; or under threat of vacancy with no obvious new user (applicable only to buildings capable of beneficial use).
- Repair scheme in progress and (where applicable) end use or user identified; or functionally redundant buildings with new use agreed but not yet implemented.

NOTE

Last year's priority category is shown in brackets (otherwise, New Entry is noted).

ABBREVIATIONS

CA Conservation Area
LB Listed Building
LPA Local Planning Authority
NP National Park
RPG Registered Park and Garden
SM Scheduled Monument
UA Unitary Authority
WHS World Heritage Site

LIST ENTRY NUMBER:



© Historic England

SITE NAME:	Stable block north of Kelly House, Kelly
DESIGNATION:	Listed Building grade II*
CONDITION:	Very bad
OCCUPANCY:	Part occupied/part in use
PRIORITY CATEGORY:	A (A)
OWNER TYPE:	Private

Contact: Annie Evans 0117 975 1308 1104813



© South Hams District Council

	cob walls adjoining to north west and south west, Sessland Lane, South Tawton
DESIGNATION:	Listed Building grade II*
CONDITION:	Very bad
OCCUPANCY:	Part occupied/part in use
PRIORITY CATEGORY:	C (C)
OWNER TYPE:	Private

Lower Sessland Farm including

Late medieval thatched farmhouse with later additions, including C17 hall bay and parlour wing. Further C17 addition to north west has been used as a separate cottage and since 2012 has been vacant and in very poor condition, with severe water penetration and decay of thatch and roof timbers. Temporary protection was erected in 2006 following an Urgent Works Notice.

Stables, 1740. Partly used, part collapsed.

LIST ENTRY NUMBER: 1170877 Contact: Annie Evans 0117 975 1308



© Historic England

SITE NAME:	Tavistock Abbey, Tavistock
DESIGNATION:	Scheduled Monument, 16 LBs, CA, WHS
CONDITION:	Poor
OCCUPANCY:	N/A
PRIORITY CATEGORY:	C (New entry)
OWNER TYPE:	Mixed, multiple owners
LIST ENTRY NUMBER:	1020401

Tavistock Abbey is central to the history and character of the medieval town which developed around it. The Saxon foundation of the abbey places it amongst the earliest of the medieval religious houses founded in Britain. Its occupation from 974 to 1579 included continuous use by the same Benedictine order for over five and a half centuries. The ruins are suffering from water ingress and damaging vegetation growth. Historic England has offered a grant to carry out a full condition survey and conservation management plan for the West Gate House (Betsy Grimbals Tower) and the Still Tower.

Contact: Andy Crabb 01626 832093



© West Devon Borough Council

SITE NAME:	Guildhall and police station, Abbey Place, Guildhall Square, Tavistock
DESIGNATION:	Listed Building grade II*, SM, CA, WHS
CONDITION:	Poor
OCCUPANCY:	Vacant/not in use
PRIORITY CATEGORY:	D (D)

Local authority

Completed 1848, incorporating medieval fabric in part. Court use ended 1997 and police station now relocated. The first known example of a combined police station and magistrates' court. Roof is in very poor condition and fabric in general urgently needs attention. Devon Historic Buildings Trust has recently sold the building to the Town Council, who made a Heritage Lottery Fund bid in 2015.

1309358 Contact: Annie Evans 0117 975 1308

OWNER TYPE:

LIST ENTRY NUMBER

© Historic England

SITE NAME:	Church of St Albans, Beaworthy
DESIGNATION:	Listed Place of Worship grade II
CONDITION:	Poor
PRIORITY CATEGORY:	C (C)
OWNER TYPE:	Religious organisation
LIST ENTRY NUMBER:	1326286

Parish church. The main fabric dates from a rebuild of 1871, although the base of the tower is medieval. The congregation has managed to repair the tower but the roof needs attention. An overhaul of the rainwater goods needs to be included as part of these works. In 2016 an application for a Listed Places of Worship Roof Fund Grant was made.

Contact: Annie Evans 0117 975 1308

PRIORITY CATEGORIES

- Immediate risk of further rapid deterioration or loss of fabric; no
- solution agreed. Immediate risk of further rapid deterioration or loss of fabric; solution agreed but not yet implemented.
- Slow decay; no solution agreed.
- Slow decay; solution agreed but F not yet implemented.
- Under repair or in fair to good repair, but no user identified; or under threat of vacancy with no obvious new user (applicable only to buildings capable of beneficial
- Repair scheme in progress and (where applicable) end use or user identified; or functionally redundant buildings with new use agreed but not yet implemented.

Last year's priority category is shown in brackets (otherwise, New Entry is noted).

ABBREVIATIONS Conservation Area Listed Building Local Planning Authority National Park I PA ΝP Registered Park and Garden Scheduled Monument RPG Unitary Authority World Heritage Site



_		_	
(C)	Historic	⊢ng	land

SITE NAME:	Church of St Mary, Bratton Clovelly
DESIGNATION:	Listed Place of Worship grade I, CA
CONDITION:	Poor
PRIORITY CATEGORY:	C (C)
OWNER TYPE:	Religious organisation
LIST ENTRY NUMBER:	1326312

may be earlier, porch probably early C15; various repairs made in C19 and restored in 1891-2. Granite and slate rubble walls with granite dressings, tower is constructed of coursed dressed granite blocks of irregular sizes. Medieval structure enhanced by the remarkable survival of a large number of wall paintings. The church suffers from water ingress and there is some structural movement at the east end.

Parish church. Mainly mid to late C14 although the chancel

Contact: Annie Evans 0117 975 1308

N

SITE NAME:	Church of Holy Cross, Highampton
DESIGNATION:	Listed Place of Worship grade II*
CONDITION:	Poor
PRIORITY CATEGORY:	C (C)
OWNER TYPE:	Religious organisation
LIST ENTRY NUMBER:	1165844

Parish church. C12 origins with circa late C15 tower and the rest of the church rebuilt in 1837. Restored in 1876. The church suffers from water ingress and damp possibly associated with its very exposed position. The tower walls are damp; the parish and appointed architect are investigating the causes. Active insect infestation to ceiling timber ribs. Some roof slates cracked and missing. Northwest window buckled and missing glass.

Contact: Annie Evans 0117 975 1308

©	Н	list	or	ic	۲ı	ng	ar	nd
---	---	------	----	----	----	----	----	----

SITE NAME:	Iron Age defended settlement in Dunterue Wood,	570 metres south	of Castle Head, Dunterton
DESIGNATION:	Scheduled Monument, RPG grade I	LIST ENTRY NUMBER:	1020273
CONDITION:	Generally satisfactory but with significant localised problems	TREND:	Stable
PRINCIPAL VULNERABILITY:	Scrub/tree growth	NEW ENTRY?:	No
OWNER TYPE:	Commercial company	CONTACT:	Andy Crabb 01626 832093
SITE NAME:	Bowl barrow 375 metres north east of Higher Ewo	orthy, Germanswee	k
DESIGNATION:	Scheduled Monument	LIST ENTRY NUMBER:	1020084
CONDITION:	Generally satisfactory but with significant localised problems	TREND:	Declining
PRINCIPAL VULNERABILITY:	Arable ploughing	NEW ENTRY?:	No
OWNER TYPE:	Private	CONTACT:	Andy Crabb 01626 832093
SITE NAME:	Bowl barrow 620 metres north of Higher Eworthy	, Germansweek	
DESIGNATION:	Scheduled Monument	LIST ENTRY NUMBER:	1017971
CONDITION:	Generally unsatisfactory with major localised problems	TREND:	Declining
PRINCIPAL VULNERABILITY:	Animal burrowing - extensive	NEW ENTRY?:	No
OWNER TYPE:	Private	CONTACT:	Andy Crabb 01626 832093
	M III 0	6.1	
SITE NAME:	Morwellham Quay: transport infrastructure, part o Gulworthy	if the water control	system and a manganese mill,
		LIST ENTRY NUMBER:	1021461
DESIGNATION:	Gulworthy		•
SITE NAME: DESIGNATION: CONDITION: PRINCIPAL VULNERABILITY:	Gulworthy Scheduled Monument, 5 LBs, WHS Generally satisfactory but with significant localised	LIST ENTRY NUMBER:	1021461

PRIORITY CATEGORIES

- A Immediate risk of further rapid deterioration or loss of fabric; no solution agreed.
- solution agreed.

 B Immediate risk of further rapid deterioration or loss of fabric; solution agreed but not yet implemented.
- C Slow decay; no solution agreed.
- Slow decay; solution agreed but F not yet implemented.

 F. Under repair on in fair to good.

 F. Under repair on in fair to good.
- E Under repair or in fair to good repair, but no user identified; or under threat of vacancy with no obvious new user (applicable only to buildings capable of beneficial use).
- Repair scheme in progress and (where applicable) end use or user identified; or functionally redundant buildings with new use agreed but not yet implemented.

NOTE

Last year's priority category is shown in brackets (otherwise, New Entry is noted).

ABBREVIATIONS

CA Conservation Area
LBA Listed Building
LPA Local Planning Authority
NP National Park
RPG Registered Park and Garden
SM Scheduled Monument
UA Unitary Authority
WHS World Heritage Site

SITE NAME:	Gawton arsenic mine and flue, Gulworthy / Bere F	errers	
DESIGNATION:	Scheduled Monument, WHS	LIST ENTRY NUMBER:	1002667
CONDITION:	Extensive significant problems	TREND:	Declining
PRINCIPAL VULNERABILITY:	Vehicle damage/erosion - extensive	NEW ENTRY?:	No
OWNER TYPE:	Private, multiple owners	CONTACT:	Nick Russell 0117 975 0671
SITE NAME:	Round barrow cemetery and beacon at Heathfield, / Brentor	650 metres west o	of Moorlands, Lamerton / Milton Abb
DESIGNATION:	Scheduled Monument	LIST ENTRY NUMBER:	1020075
CONDITION:	Generally unsatisfactory with major localised problems	TREND:	Declining
PRINCIPAL VULNERABILITY:	Plant growth	NEW ENTRY?:	No
OWNER TYPE:	Private, multiple owners	CONTACT:	Andy Crabb 01626 832093
SITE NAME:	Roman forts, marching camps and associated monu	ıments, North Taw	ton
DESIGNATION:	Scheduled Monument	LIST ENTRY NUMBER:	1021151
CONDITION:	Generally satisfactory but with significant localised problems	TREND:	Declining
PRINCIPAL VULNERABILITY:	Arable ploughing	NEW ENTRY?:	No
OWNER TYPE:	Private, multiple owners	CONTACT:	Andy Crabb 01626 832093
SITE NAME:	Guide post at Place Cross, Okehampton Hamlets		
DESIGNATION:	Scheduled Monument	LIST ENTRY NUMBER:	1020069
CONDITION:	Extensive significant problems	TREND:	Declining
PRINCIPAL VULNERABILITY:	Other	NEW ENTRY?:	No
OWNER TYPE:	Local authority	CONTACT:	Andy Crabb 01626 832093
DORSET			
CHRISTCHURCH			
SITE NAME:	Bowl barrow on East Parley Common 610 metres	south west of Fir C	Grove Farm, Hurn
DESIGNATION:	Scheduled Monument	LIST ENTRY NUMBER:	1016092
CONDITION:	Extensive significant problems	TREND:	Declining
PRINCIPAL VULNERABILITY:	Animal burrowing - extensive	NEW ENTRY?:	No
OWNER TYPE:	Local authority	CONTACT:	Katy Hoskyn 0117 975 1311
SITE NAME:	Two bowl barrows at Gibbet Firs, 950 metres sou Works, Hurn	th west and 1080 m	netres south west of Palmers Ford
DESIGNATION:	Scheduled Monument	LIST ENTRY NUMBER:	1016091
CONDITION:	Generally unsatisfactory with major localised problems	TREND:	Declining
	Arable clipping	NEW ENTRY?:	No
PRINCIPAL VULNERABILITY:	Arable clipping		140
PRINCIPAL VULNERABILITY: OWNER TYPE:	Private Private	CONTACT:	Katy Hoskyn 0117 975 1311

- Immediate risk of further rapid deterioration or loss of fabric; no
- solution agreed. Immediate risk of further rapid deterioration or loss of fabric; solution agreed but not yet implemented.
- C Slow decay; no solution agreed.

D Slow decay; solution agreed but F not yet implemented.

E Under repair or in fair to good repair, but no user identified; or under threat of vacancy with no obvious new user (applicable only to buildings capable of beneficial use)

Repair scheme in progress and (where applicable) end use or user identified; or functionally redundant buildings with new use agreed but not yet implemented.

NOTE Last year's priority category is shown in brackets (otherwise, New Entry is noted).

ABBREVIATIONS

EAST DORSET



© Historic England

SITE NAME Grotto 250 metres south east of St Giles House, Wimborne St. Giles Listed Building grade II*, RPG DESIGNATION: grade II* CONDITION: Poor OCCUPANCY: N/A PRIORITY CATEGORY: E (E) OWNER TYPE: Private

LIST ENTRY NUMBER:

the house, at the east end of a winding channel of water running westwards for 300 metres to the northern extremity of the lake (which lies 150 metres to the south of the house). One of several garden buildings situated in the C17 and Ć18 landscape. The Grotto was subject to a major programme of repair during 2014, with grant from Natural England Higher Level Stewardship. External consolidation and much of the internal shell decoration reinstated. A further and final phase of repair is anticipated.

Grotto c1751-53, located 250 metres to the south east of

Contact: Sarah Ball 0117 975 0666

© Historic England

SITE NAME: Remains of medieval manor house buildings, Witchampton Scheduled Monument and Listed DESIGNATION: Building grade II CONDITION: Fair OCCUPANCY: N/A PRIORITY CATEGORY: F (D) OWNER TYPE:

Private

1120131

On the southern side of the village of Witchampton lie the ruins of a substantial domestic medieval building. It was used as an agricultural building in C19 but subsequently fell into disrepair. Following a change of ownership in 2013, scrub and vegetation has been cleared from the site and a major scheme is now underway for the repair of the ruins and their incorporation into the garden of Abbey House.

LIST ENTRY NUMBER: 1002720 and 1155113 Contact: Keith Miller 0117 975 0670

SITE NAME: Length of deer park bank and ditch at Alderholt, Alderholt DESIGNATION LIST ENTRY NUMBER: Scheduled Monument 1002394 Generally unsatisfactory with major localised CONDITION: TREND: Declining problems PRINCIPAL VUI NERABILITY: Animal burrowing - extensive NEW ENTRY?: Mixed, multiple owners OWNER TYPE: CONTACT: Katy Hoskyn 0117 975 1311 SITE NAME Section of Roman road 150 metres south of Park Farm Cottages, Colehill DESIGNATION: LIST ENTRY NUMBER: Scheduled Monument 1018028 TREND: CONDITION: Extensive significant problems Unknown PRINCIPAL VULNERABILITY: NEW ENTRY?: Arable ploughing No OWNER TYPE: CONTACT: Katy Hoskyn 0117 975 1311 Private SITE NAME: Bell barrow 500 metres north east of Beacon Farm, Ferndown Town LIST ENTRY NUMBER: DESIGNATION Scheduled Monument 1015995 Generally unsatisfactory with major localised CONDITION: TREND: Declining problems PRINCIPAL VULNERABILITY: NEW ENTRY?: Animal burrowing - extensive No OWNER TYPE: CONTACT: Private Katy Hoskyn 0117 975 1311 Bell barrow known as Belle Vue Barrow and a bowl barrow 250 metres north east of Hillamsland, Ferndown SITE NAME DESIGNATION: LIST ENTRY NUMBER: 1015994 Scheduled Monument Generally unsatisfactory with major localised CONDITION: TREND: Unknown problems PRINCIPAL VULNERABILITY: NEW ENTRY?: Scrub/tree growth Nο Katy Hoskyn 0117 975 1311 OWNER TYPE: CONTACT: Mixed, multiple owners

PRIORITY CATEGORIES

- Immediate risk of further rapid deterioration or loss of fabric; no
- solution agreed. Immediate risk of further rapid deterioration or loss of fabric: solution agreed but not yet implemented.
- Slow decay; no solution agreed.
- Slow decay; solution agreed but not yet implemented.
- Under repair or in fair to good repair, but no user identified; or under threat of vacancy with no obvious new user (applicable only to buildings capable of beneficial
- Repair scheme in progress and (where applicable) end use or user identified; or functionally redundant buildings with new use agreed but not yet implemented.

Last year's priority category is shown in brackets (otherwise. New Entry is noted).

ABBREVIATIONS

Conservation Area Listed Building Local Planning Authority National Park I PA ΝP RPG Registered Park and Garden Scheduled Monument Unitary Authority World Heritage Site

SITE NAME:	Bowl barrow 250 metres west of Ferndown Upper	School, Ferndown	Town
DESIGNATION:	Scheduled Monument	LIST ENTRY NUMBER:	1015791
CONDITION:	Generally unsatisfactory with major localised problems	TREND:	Declining
PRINCIPAL VULNERABILITY:	Deterioration - in need of management	NEW ENTRY?:	No
OWNER TYPE:	Utility	CONTACT:	Katy Hoskyn 0117 975 1311
SITE NAME:	Part of Ackling Dyke (Roman road), including Rom Michael / Pentridge / Wimborne St. Giles	an road on Oakley	Down, Gussage All Saints / Gussage S
DESIGNATION:	Scheduled Monument, part in RPG grade II*	LIST ENTRY NUMBER:	1003309
CONDITION:	Extensive significant problems	TREND:	Declining
PRINCIPAL VULNERABILITY:	Arable ploughing	NEW ENTRY?:	No
OWNER TYPE:	Private, multiple owners	CONTACT:	Katy Hoskyn 0117 975 1311
ITE NAME:	Barrow on Parsonage Hill, Gussage St. Michael		
DESIGNATION:	Scheduled Monument	LIST ENTRY NUMBER:	1002783
CONDITION:	Extensive significant problems	TREND:	Declining
PRINCIPAL VULNERABILITY:	Arable ploughing	NEW ENTRY?:	No
OWNER TYPE:	Commercial company	CONTACT:	Katy Hoskyn 0117 975 1311
ITE NAME:	Long mound 1500 yards (1370 metres) east of High	her Farm, Gussage	St. Michael
DESIGNATION:	Scheduled Monument	LIST ENTRY NUMBER:	1002784
CONDITION:	Generally satisfactory but with significant localised problems	TREND:	Declining
PRINCIPAL VULNERABILITY:	Arable ploughing	NEW ENTRY?:	No
OWNER TYPE:	Commercial company	CONTACT:	Katy Hoskyn 0117 975 1311
SITE NAME:	Two barrows near Ackling Dyke, Gussage St. Mich	ael	
DESIGNATION:	Scheduled Monument	LIST ENTRY NUMBER:	1002786
CONDITION:	Extensive significant problems	TREND:	Declining
PRINCIPAL VULNERABILITY:	Arable ploughing	NEW ENTRY?:	No
OWNER TYPE:	Private	CONTACT:	Katy Hoskyn 0117 975 1311
ITE NAME:	Two long barrows on Gussage Hill, Gussage St. Mi	chael	
DESIGNATION:	Scheduled Monument	LIST ENTRY NUMBER:	1002707
CONDITION:	Generally satisfactory but with significant localised problems	TREND:	Declining
PRINCIPAL VULNERABILITY:	Arable clipping	NEW ENTRY?:	No
OWNER TYPE:	Commercial company	CONTACT:	Katy Hoskyn 0117 975 1311
ITE NAME:	Two round barrows on Gussage Down, Gussage S	t. Michael	
DESIGNATION:	Scheduled Monument	LIST ENTRY NUMBER:	1002741
CONDITION:	Extensive significant problems	TREND:	Declining
PRINCIPAL VULNERABILITY:	Arable ploughing	NEW ENTRY?:	No
OWNER TYPE:	Private	CONTACT:	Katy Hoskyn 0117 975 1311

- A Immediate risk of further rapid deterioration or loss of fabric; no
- B Immediate risk of further rapid deterioration or loss of fabric; solution agreed but not yet implemented.

 C Slow decay; no solution agreed.

- D Slow decay; solution agreed but F not yet implemented.

 E Under repair or in fair to good repair, but no user identified; or under threat of vacancy with no obvious new user (applicable only to buildings capable of beneficial use) use).

Repair scheme in progress and (where applicable) end use or user identified; or functionally redundant buildings with new use agreed but not yet implemented.

NOTE Last year's priority category is shown in brackets (otherwise, New Entry is noted).

ABBREVIATIONS

Scheduled Monument DOTOMIN MUNICAL DOCATOR Scheduled Monument DOTOMIN MUNICAL DOCATOR Stressive significant problems TRAPP Declining Mixed, multiple owners COTACT Katy Hoskyn 0117 975 1311 DOCATOR Scheduled Monument DOTOMIN MUNICAL DOCATOR MUNICAL	SITE NAME:		and / City Llaw II	
Extensive significant problems MeMail Movement Mo				
Arable ploughing NEW PRINTERS NO Mixed, multiple owners CDM ACT: Katy Hoskyn 0117 975 1311 ATT NAME: Round barrows near Thickthorn Farm, Gussage St. Michael / Tarrant Hinton Printers of the property of th				
Mixed, multiple owners Contract: Katy Hoskyn 0117 975 1311				
REVINEE ROund barrows near Thickthorn Farm, Gussage St. Michael / Tarrant Hinton DESGNATION Scheduled Monument UPT ONTY NUMBER 1002816 ZENERATION EXERCITY Analysis grifficant problems IRNAID REVINEE Mixed, multiple owners CONTACT: Kay Hoskyn 0117 975 1311 Arabie ploughing New York NUMBER 1004552 ZENERATION Scheduled Monument UPT ONTY NUMBER 1004552 CONTINCT: ROUND SCHEDUL PROBLEM NO. CONTINCT NUMBER NO. CONTI				
Scheduled Monument UST ENTER NUMBER 1002816 CENDRICHE EXCESSIVE SIgnificant problems TRANS: Declining Mixed, multiple owners CONTACT: Katy Hoskyn 0117 975 1311 DECLINION Scheduled Monument UST ENTER NUMBER 1004552 CONTACT: CONTACT: Katy Hoskyn 0117 975 1311 DECLINION Scheduled Monument UST ENTER NUMBER 1004552 CONDITION: Declining Number 1004552 CONDITION: Development Number 1004552 CONDITION: Development Number 1004552 CONDITION: Declining Number 1004552 CONDITION: Declining Number 1004552 CONDITION: Declining Number 1004554 CONDITION: Declining Number 1004555 CONDITION: Condition: Condition Number 1004555 CONDITION: Declining Number 1004555 CONDITION: Declining Number 1004555 CONDITION: Condition: Condition Number 1004555 CONDITION: Condition: Condition Number 1004555 CONDITION: Condition: Condition Number 1004555 CONDITION: Condi	OWNER TIPE:	Mixea, multiple owners	CONTACT:	Katy Hoskyn 0117 975 1311
Extensive significant problems IRAND: Declining RRICHAULREARBUITY: Arabie ploughing NEW NOTON INTERNATION (NOTON INTERNATION) RRICHAULREARBUITY: Arabie ploughing NEW RITH NOTON INTERNATION (NOTON INTERNATION) RESEGNATION: Scheduled Monument UST SHIRTH NUMBER: 1004552 RRICHAULREARBUITY: Arabie ploughing NEW RITHS NO Declining RRICHAULREARBUITY: Arabie ploughing NEW RITHS NO NOTON INTERNATION INTERNATION INTERNATION INTERNATION INTERNATIONAL INTERNATION I	SITE NAME:	Round barrows near Thickthorn Farm, Gussage	St. Michael / Tarrant	Hinton
Mixed, multiple owners CONTACT: Katy Hoskyn 0117 975 1311 TENAME: Round barrow north west of High Lea Farm, Hinton Martell Scheduled Monument UST BYRIN NAMES Doclining SIRKOPAN ULUSREABILITY: Arable ploughing NEW BYRIN NAMES DOCLIN NAMES DOCLIN NAMES SCHOOLIN NAMES Bowl barrow cemetery and a cross dyke on Horton Common 800 metres south of Bridge Farm, Horton SIRKOPAN ULUSREABILITY: Scrub/tree growth NEW BYRIN NAMES DOCLIN NAMES SCHOOLIN NAMES DOCLIN NAMES DOCLIN NAMES SCHOOLIN NAMES DOCLIN NAMES DOCLIN NAMES SCHOOLIN NAMES Bowl barrow 250 metres north west of Veiny Cheese Pond, Long Crichel SIRKOPAN ULUSREABILITY: Arable ploughing NEW BYRIN NAMES DOCLIN NAMES SCHOOLIN NAMES BOWL barrows 165 metres west of Veiny Cheese Pond, Long Crichel SIRKOPAN ULUSREABILITY: Arable ploughing NEW BYRIN NAMES DOCLIN NAMES SCHOOLIN NAMES DOCLIN NAMES DOCLIN NAMES SCHOOLIN	DESIGNATION:	Scheduled Monument	LIST ENTRY NUMBER:	1002816
Mixed, multiple owners Round barrow north west of High Lea Farm, Hinton Martell Designation Scheduled Monument Extensive significant problems TREND Declining MIXED Declining No. CONTACT: Raty Hoskyn 0117 975 1311 Declining No. CONTACT: Raty Hoskyn 0117 975 1311 TREND Declining No. CONTACT: Raty Hoskyn 0117 975 1311 TREND Declining MIXED DECLINION Scheduled Monument Designation Scheduled Monument Declining MIXED DECLIN	CONDITION:	Extensive significant problems	TREND:	Declining
Round barrow north west of High Lea Farm, Hinton Martell Scheduled Monument Scheduled Monument Extensive significant problems Extensive significant problems TRAND: Declining New PRINT: No Nower TYPE: Private Bowl barrow cemetery and a cross dyke on Horton Common 800 metres south of Bridge Farm, Horton Description Scheduled Monument Ust ENTRY NUMBER: 1018411 Generally unsatisfactory with major localised problems Private Bowl barrow 250 metres north west of Veiny Cheese Pond, Long Crick Scheduled Monument Extensive significant problems TRAND: Description Scheduled Monument Extensive significant problems TRAND: Description Extensive significant problems TRAND: Develining New ENTRY: No Develining New ENTRY: No Develining New ENTRY: No Develining New ENTRY: No Develining TRANDE: Develining New ENTRY: No Develining TRANDE: Develining	PRINCIPAL VULNERABILITY:	Arable ploughing	NEW ENTRY?:	No
RESIGNATION: Scheduled Monument UST ENTRY NUMBER: 1004552 CONDITION: A rable ploughing NEW DITRY: NO CONNEX TYTE: Private Bowl barrow cemetery and a cross dyke on Horton Common 800 metres south of Bridge Farm, Horton BESIGNATION: Scheduled Monument UST ENTRY NUMBER: 1018411 CONDITION: Generally unsatisfactory with major localised problems (CONNEX TYTE) No CONNEX TYTE: Private CONNEX TYTE: Katy Hoskyn 0117 975 1311 Bowl barrow cemetery and a cross dyke on Horton Common 800 metres south of Bridge Farm, Horton BESIGNATION: Scheduled Monument UST ENTRY NUMBER: 1018411 CONDITION: Generally unsatisfactory with major localised problems (CONNEX TYTE) No CONNEX TYTE: No CONNEX TYTE: No CONNEX TYTE: Katy Hoskyn 0117 975 1311 Bowl barrow 250 metres north west of Veiny Cheese Pond, Long Crit-bellessonation Scheduled Monument UST ENTRY NUMBER: 1015191 CONDITION: Extensive significant problems (PRIVA) CONNEX TYTE: No CONDITION: Extensive significant problems (UST ENTRY NUMBER: 1015785) CONDITION: Extensive significant problems (UST ENTRY NUMBER: 1015785) CONDITION: Extensive significant problems (UST ENTRY NUMBER: 1015785) CONDITION: Extensive significant problems (UST ENTRY NUMBER: No) CONDITION: Extensive significant problems (UST ENTRY NUMBER: No) CONDITION: Extensive significant problems (UST ENTRY NUMBER: NO) CONDITION: CONTACT: Katy Hoskyn 0117 975 1311 CONTACT: CONTACT: Katy Hoskyn 0117 975 1311 CONDITION:	OWNER TYPE:	Mixed, multiple owners	CONTACT:	Katy Hoskyn 0117 975 1311
Extensive significant problems TREND Declining NEW EXTENSE Private CONTACT: Katy Hoskyn 0117 975 1311 TRENAME: Bowl barrow cemetery and a cross dyke on Horton Common 800 metres south of Bridge Farm, Horton SEGNATION: Scheduled Monument UST ENTRY NUMBER 1018411 TRENAME: Bowl barrow cemetery with major localised problems RENDELINATION: Scheduled Monument UST ENTRY NUMBER 1018411 TRENAME: Bowl barrow 250 metres north west of Veiny Cheese Pond, Long Crickel SEGNATION: Scheduled Monument UST ENTRY NUMBER 1015191 TRENAME: Bowl barrow 250 metres north west of Veiny Cheese Pond, Long Crickel SEGNATION: Scheduled Monument UST ENTRY NUMBER 1015191 TRENAME: Bowl barrows 165 metres west of Veiny Cheese Pond, Long Crickel SEGNATION: Arable ploughing NEW ENTRY: No SCHEDULE Private CONTACT: Katy Hoskyn 0117 975 1311 TRENAME: Two bowl barrows 165 metres west of Veiny Cheese Pond, Long Crickel SEGNATION: Scheduled Monument UST ENTRY NUMBER 1015785 SCHEDITION: Extensive significant problems TREND Declining RINGRAL VULNERABUTY: Arable ploughing NEW ENTRY: No SCHEDITION: Extensive significant problems TREND Declining RINGRAL VULNERABUTY: Arable ploughing NEW ENTRY: No SCHEDITION: Extensive significant problems TREND Declining RINGRAL VULNERABUTY: Arable ploughing NEW ENTRY: No SCHEDITION: Extensive significant problems TREND Declining RINGRAL VULNERABUTY: Arable ploughing NEW ENTRY: No SCHEDITION: Extensive significant problems TREND Declining RINGRAL VULNERABUTY: Arable ploughing NEW ENTRY: No SCHEDITION: Extensive significant problems TREND Declining RINGRAL VULNERABUTY: Arable ploughing NEW ENTRY: No SCHEDULE PRIVATE DECLINING NE	SITE NAME:	Round barrow north west of High Lea Farm, Hi	nton Martell	
New PATRYPE Private Pr	DESIGNATION:	Scheduled Monument	LIST ENTRY NUMBER:	1004552
New PATRYPE Private Pr	CONDITION:	Extensive significant problems	TREND:	Declining
Private Bowl barrow cemetery and a cross dyke on Horton Common 800 metres south of Bridge Farm, Horton Edgenations: Scheduled Monument Let Enter Number: 1018411 Conditions: Generally unsatisfactory with major localised problems Strikichal Vulnerability: Scrub/tree growth New Enterty: No SCHOOLIGON: Extensive significant problems New Enterty: No SCHOOLIGON: Extensive significant problems New Enterty: No SWINKENTYE: Private CONTACT: Katy Hoskyn 0117 975 1311 SEGNATION: Scheduled Monument LIST ENTERY NUMBER: 1015191 SEGNATION: Scheduled Monument New Enterty: No SCHOOLIGON: Extensive significant problems New Enterty: No SCHOOLIGON: Extensive significant problems TREND: Declining RINGIPAL VULNERABILITY: Arable ploughing New Enterty: No SCHOOLIGON: Extensive significant problems TREND: Declining RINGIPAL VULNERABILITY: Arable ploughing New Enterty: No SCHOOLIGON: Extensive significant problems TREND: Declining RINGIPAL VULNERABILITY: Arable ploughing New Enterty: No SCHOOLIGON: Extensive significant problems TREND: Declining RINGIPAL VULNERABILITY: Arable ploughing New Enterty: No SCHOOLIGON: Extensive significant problems TREND: Declining RINGIPAL VULNERABILITY: Arable ploughing New Enterty: No SCHOOLIGON: Extensive significant problems TREND: Declining RINGIPAL VULNERABILITY: Arable ploughing New Enterty: No SCHOOLIGON: Extensive significant problems TREND: Declining RINGIPAL VULNERABILITY: Arable ploughing New Enterty: No SCHOOLIGON: Extensive significant problems TREND: Declining RINGIPAL VULNERABILITY: Arable ploughing New Enterty: No SCHOOLIGON: Extensive significant problems TREND: Declining RINGIPAL VULNERABILITY: Animal burrowing - extensive New Enterty: No SCHOOLIGON: No Enterty Number: No SCHOOLI	PRINCIPAL VULNERABILITY:		NEW ENTRY?:	No
Scheduled Monument Generally unsatisfactory with major localised problems RIBACIDAL VALINEBABILITY: SCRIDITION: Generally unsatisfactory with major localised problems RIBACIDAL VALINEBABILITY: SCRIDITION: S	OWNER TYPE:		CONTACT:	Katy Hoskyn 0117 975 1311
Scheduled Monument Generally unsatisfactory with major localised problems RIBACIDAL VALINEBABILITY: SCRIDITION: Generally unsatisfactory with major localised problems RIBACIDAL VALINEBABILITY: SCRIDITION: S	SITE NAME:	Bowl barrow cemetery and a cross dyke on Ho	ton Common 800 me	etres south of Bridge Farm, Horton
Problems RINCIPAL VALNERABILITY: Scrub/tree growth NEW ENTRYP: No DOWNER TYPE Private CONTACT: Katy Hoskyn 0117 975 1311 ITE NAME: Bowl barrow 250 metres north west of Veiny Cheese Pond, Long Crichel DESIGNATION: Scheduled Monument UST ENTRY NUMBER: 1015191 CONDITION: Extensive significant problems TREND: Declining RINCIPAL VALNERABILITY: Arable ploughing NEW ENTRYP: No DOWNER TYPE: Private CONTACT: Katy Hoskyn 0117 975 1311 ITE NAME: Two bowl barrows 165 metres west of Veiny Cheese Pond, Long Crichel DESIGNATION: Scheduled Monument UST ENTRY NUMBER: 1015785 CONTACT: Katy Hoskyn 0117 975 1311 ITE NAME: Two bowl barrows 165 metres west of Veiny Cheese Pond, Long Crichel DESIGNATION: Scheduled Monument UST ENTRY NUMBER: 1015785 CONDITION: Extensive significant problems TREND: Declining RINCIPAL VALNERABILITY: Arable ploughing NEW ENTRYP: No DOWNER TYPE: Private CONTACT: Katy Hoskyn 0117 975 1311 ATE NAME: Disc barrow and a bowl barrow 640 metres south west of Veiny Cheese Pond, Long Crichel / Tarrant Launceston Scheduled Monument UST ENTRY NUMBER: 1020444 CONDITION: Extensive significant problems TREND: Declining RINCIPAL VALNERABILITY: Arable ploughing NEW ENTRYP: No DOWNER TYPE: Private CONTACT: Katy Hoskyn 0117 975 1311 THE NAME: Bradford Barrow, Pamphill DESIGNATION: Scheduled Monument UST ENTRY NUMBER: 1002713 Generally unsatisfactory with major localised problems RINCIPAL VALNERABILITY: Animal burrowing - extensive NEW ENTRYP: No	DESIGNATION:			
Private Bowl barrow 250 metres north west of Veiny Cheese Pond, Long Crichel DESIGNATION: Scheduled Monument LISTENTRY NUMBER: 1015191 Declining RINCIPAL VULNERABILITY: Arable ploughing NEW ENTRY: No DWNER TYPE: Private CONTACT: Katy Hoskyn 0117 975 1311 THE NAME: Two bowl barrows 165 metres west of Veiny Cheese Pond, Long Crichel DESIGNATION: Scheduled Monument LISTENTRY NUMBER: 1015785 DONNER TYPE: Private LISTENTRY NUMBER: 1015785 DONNER TYPE: Private LISTENTRY NUMBER: 1015785 DONNER TYPE: Private CONTACT: Katy Hoskyn 0117 975 1311 THE NAME: Arable ploughing NEW ENTRY: No DWNER TYPE: Private CONTACT: Katy Hoskyn 0117 975 1311 THE NAME: Disc barrow and a bowl barrow 640 metres south west of Veiny Cheese Pond, Long Crichel / Tarrant Launceston DESIGNATION: Scheduled Monument LISTENTRY NUMBER: 1020444 DONNER TYPE: Private CONTACT: Katy Hoskyn 0117 975 1311 THE NAME: Bradford Barrow, Pamphill DESIGNATION: Scheduled Monument LISTENTRY NUMBER: 1002713 THE NAME: Bradford Barrow, Pamphill DESIGNATION: Scheduled Monument LISTENTRY NUMBER: 1002713	CONDITION:		TREND:	Unknown
INTENAME: Bowl barrow 250 metres north west of Veiny Cheese Pond, Long Crichel 255GNATION: Scheduled Monument Extensive significant problems TREND: Declining RENCIPAL VULNERABILITY: Arable ploughing NEW ENTRY: Private Two bowl barrows 165 metres west of Veiny Cheese Pond, Long Crichel 255GNATION: Scheduled Monument Extensive significant problems TREND: Declining RENCIPAL VULNERABILITY: Arable ploughing NEW ENTRY: No Declining RENCIPAL VULNERABILITY: Arable ploughing NEW ENTRY: No DENTACT: Katy Hoskyn 0117 975 1311 DESCENDATION: Scheduled Monument LIST ENTRY NUMBER: Disc barrow and a bowl barrow 640 metres south west of Veiny Cheese Pond, Long Crichel / Tarrant Launceston DESGRATION: Scheduled Monument LIST ENTRY NUMBER: Declining RENCIPAL VULNERABILITY: Arable ploughing NEW ENTRY: No DESGRATION: Scheduled Monument LIST ENTRY NUMBER: Declining RENCIPAL VULNERABILITY: Arable ploughing NEW ENTRY: No DECLINING DECLINING	PRINCIPAL VULNERABILITY:	Scrub/tree growth	NEW ENTRY?:	No
Scheduled Monument Extensive significant problems TREND: Declining No No No No No No No No No N	OWNER TYPE:	Private	CONTACT:	Katy Hoskyn 0117 975 1311
Extensive significant problems TREND: Declining RINCIPAL VULNERABILITY: Arable ploughing NEW ENTRY): No DOWNER TYPE: Private CONTACT: Katy Hoskyn 0117 975 1311 ITE NAME: Two bowl barrows 165 metres west of Veiny Cheese Pond, Long Crichel DESIGNATION: Scheduled Monument LIST ENTRY NUMBER: 1015785 CONDITION: Extensive significant problems TREND: Declining RINCIPAL VULNERABILITY: Arable ploughing NEW ENTRY): No DISC barrow and a bowl barrow 640 metres south west of Veiny Cheese Pond, Long Crichel / Tarrant Launceston CONTACT: Katy Hoskyn 0117 975 1311 DISC barrow and a bowl barrow 640 metres south west of Veiny Cheese Pond, Long Crichel / Tarrant Launceston Launceston Launceston Launceston TREND: Declining RINCIPAL VULNERABILITY: Arable ploughing NEW ENTRY): No DOWNER TYPE: Private CONTACT: Katy Hoskyn 0117 975 1311 DESIGNATION: Scheduled Monument LIST ENTRY NUMBER: 1020444 CONDITION: Extensive significant problems TREND: Declining RINCIPAL VULNERABILITY: No DESIGNATION: Scheduled Monument LIST ENTRY NUMBER: 1002713 CONTACT: Katy Hoskyn 0117 975 1311 DESIGNATION: Scheduled Monument LIST ENTRY NUMBER: 1002713 CONDITION: Scheduled Monument LIST ENTRY NUMBER: 1002713 CONDITION: Generally unsatisfactory with major localised problems RINCIPAL VULNERABILITY: Animal burrowing - extensive NEW ENTRY): No	SITE NAME:	Bowl barrow 250 metres north west of Veiny C	heese Pond, Long Cri	ichel
RINCIPAL VULNERABILITY: Arable ploughing NEW ENTRY?: No DWNER TYPE: Private CONTACT: Katy Hoskyn 0117 975 1311 Two bowl barrows 165 metres west of Veiny Cheese Pond, Long Crichel DESIGNATION: Scheduled Monument LIST ENTRY NUMBER: 1015785 CONDITION: Extensive significant problems TREND: Declining RINCIPAL VULNERABILITY: Arable ploughing NEW ENTRY?: No DWNER TYPE: Private CONTACT: Katy Hoskyn 0117 975 1311 Disc barrow and a bowl barrow 640 metres south west of Veiny Cheese Pond, Long Crichel / Tarrant Launceston Scheduled Monument LIST ENTRY NUMBER: 1020444 CONDITION: Scheduled Monument LIST ENTRY NUMBER: 1020444 CONDITION: Extensive significant problems TREND: Declining RINCIPAL VULNERABILITY: No DWNER TYPE: Private CONTACT: Katy Hoskyn 0117 975 1311 THE NAME: Bradford Barrow, Pamphill DESIGNATION: Scheduled Monument LIST ENTRY NUMBER: 1002713 CONDITION: Generally unsatisfactory with major localised problems RINCIPAL VULNERABILITY: Animal burrowing - extensive NEW ENTRY?: No	DESIGNATION:	Scheduled Monument	LIST ENTRY NUMBER:	1015191
Private CONTACT: Katy Hoskyn 0117 975 1311 Two bowl barrows 165 metres west of Veiny Cheese Pond, Long Crichel DESIGNATION: Scheduled Monument LIST ENTRY NUMBER: 1015785 CONDITION: Extensive significant problems TREND: Declining RINCIPAL VULNERABILITY: Arable ploughing NEW ENTRY?: No DWNER TYPE: Private CONTACT: Katy Hoskyn 0117 975 1311 DISC barrow and a bowl barrow 640 metres south west of Veiny Cheese Pond, Long Crichel / Tarrant Launceston Launceston LIST ENTRY NUMBER: 1020444 CONDITION: Extensive significant problems TREND: Declining RINCIPAL VULNERABILITY: Arable ploughing NEW ENTRY?: No DWNER TYPE: Private CONTACT: Katy Hoskyn 0117 975 1311 TREND: Declining RINCIPAL VULNERABILITY: Arable ploughing NEW ENTRY?: No DWNER TYPE: Private CONTACT: Katy Hoskyn 0117 975 1311 TREND: Declining RINCIPAL VULNERABILITY: Animal burrowing - extensive NEW ENTRY?: No RINCIPAL VULNERABILITY: Animal burrowing - extensive NEW ENTRY?: No RINCIPAL VULNERABILITY: Animal burrowing - extensive NEW ENTRY?: No RINCIPAL VULNERABILITY: No RINCIPAL VULNERABILITY: Animal burrowing - extensive NEW ENTRY?: No	CONDITION:	Extensive significant problems	TREND:	Declining
Two bowl barrows 165 metres west of Veiny Cheese Pond, Long Crichel DESIGNATION: Scheduled Monument LIST ENTRY NUMBER: 1015785 CONDITION: Extensive significant problems TREND: Declining RINCIPAL VULNERABILITY: Arable ploughing NEW ENTRY?: No DISC barrow and a bowl barrow 640 metres south west of Veiny Cheese Pond, Long Crichel / Tarrant Launceston DESIGNATION: Scheduled Monument LIST ENTRY NUMBER: 1020444 CONDITION: Extensive significant problems TREND: Declining RINCIPAL VULNERABILITY: Arable ploughing NEW ENTRY?: No DWNER TYPE: Private CONTACT: Katy Hoskyn 0117 975 1311 DESIGNATION: Scheduled Monument LIST ENTRY NUMBER: 1020444 CONDITION: Extensive significant problems NEW ENTRY?: No DWNER TYPE: Private CONTACT: Katy Hoskyn 0117 975 1311 DESIGNATION: Scheduled Monument LIST ENTRY NUMBER: 1002713 CONDITION: Generally unsatisfactory with major localised problems Declining RINCIPAL VULNERABILITY: Animal burrowing - extensive NEW ENTRY?: No	PRINCIPAL VULNERABILITY:	Arable ploughing	NEW ENTRY?:	No
Designation: Scheduled Monument LIST ENTRY NUMBER: 1015785 CONDITION: Extensive significant problems TREND: Declining PRINCIPAL VULNERABILITY: Arable ploughing NEW ENTRY): No CONTACT: Katy Hoskyn 0117 975 1311 Disc barrow and a bowl barrow 640 metres south west of Veiny Cheese Pond, Long Crichel / Tarrant Launceston Disc barrow and a bowl barrow 640 metres south west of Veiny Cheese Pond, Long Crichel / Tarrant Launceston Disc barrow and a bowl barrow 640 metres south west of Veiny Cheese Pond, Long Crichel / Tarrant Launceston Designation: Scheduled Monument LIST ENTRY NUMBER: 1020444 CONDITION: Extensive significant problems TREND: Declining PRINCIPAL VULNERABILITY: Arable ploughing NEW ENTRY): No DOWNER TYPE: Private CONTACT: Katy Hoskyn 0117 975 1311 DESIGNATION: Scheduled Monument LIST ENTRY NUMBER: 1002713 CONDITION: Generally unsatisfactory with major localised problems CONDITION: NEW ENTRY): No	OWNER TYPE:	Private	CONTACT:	Katy Hoskyn 0117 975 1311
Extensive significant problems Reincipal vulnerability: Arable ploughing Private Contact: Contact: Katy Hoskyn 0117 975 1311 Disc barrow and a bowl barrow 640 metres south west of Veiny Cheese Pond, Long Crichel / Tarrant Disc barrow and a bowl barrow 640 metres south west of Veiny Cheese Pond, Long Crichel / Tarrant Designation: Scheduled Monument List entry number: Declining Reincipal vulnerability: Arable ploughing New Entry?: No Declining New Entry?: No Declining Rincipal vulnerability: Arable ploughing Declining New Entry?: No Declining Rincipal vulnerability: Designation: Scheduled Monument List entry number: Designation: Scheduled Monument List entry number: Declining Rincipal vulnerability: Declining Rincipal vulnerability: Animal burrowing - extensive New Entry?: No	SITE NAME:	Two bowl barrows 165 metres west of Veiny C	heese Pond, Long Cri	chel
Arable ploughing Private Disc barrow and a bowl barrow 640 metres south west of Veiny Cheese Pond, Long Crichel / Tarrant Launceston DESIGNATION: Scheduled Monument Extensive significant problems Private Declining REND: Declining	DESIGNATION:	Scheduled Monument	LIST ENTRY NUMBER:	1015785
Disc barrow and a bowl barrow 640 metres south west of Veiny Cheese Pond, Long Crichel / Tarrant Launceston Scheduled Monument Extensive significant problems RINGIPAL VULNERABILITY: Arable ploughing Private Bradford Barrow, Pamphill DESIGNATION: Scheduled Monument LIST ENTRY NUMBER: I 020444 Declining NEW ENTRY?: No CONTACT: Katy Hoskyn 0117 975 1311 LIST ENTRY NUMBER: I 002713 Declining RINGIPAL VULNERABILITY: Designation: Scheduled Monument LIST ENTRY NUMBER: I 002713 Declining TREND: Declining NEW ENTRY?: No	CONDITION:	Extensive significant problems	TREND:	Declining
Disc barrow and a bowl barrow 640 metres south west of Veiny Cheese Pond, Long Crichel / Tarrant Launceston Scheduled Monument Extensive significant problems FRINCIPAL VULNERABILITY: Arable ploughing Private Bradford Barrow, Pamphill Designation: Scheduled Monument LIST ENTRY NUMBER: I 020444 LIST ENTRY NUMBER: Declining NEW ENTRY?: No CONTACT: Katy Hoskyn 0117 975 1311 LIST ENTRY NUMBER: I 002713 CONDITION: Generally unsatisfactory with major localised problems FRINCIPAL VULNERABILITY: Animal burrowing - extensive NEW ENTRY?: No	PRINCIPAL VULNERABILITY:	Arable ploughing	NEW ENTRY?:	No
Launceston DESIGNATION: Scheduled Monument Extensive significant problems PRINCIPAL VULNERABILITY: Arable ploughing PRINCIPAL VULNERABILITY: Arable ploughing PRINCIPAL VULNERABILITY: Arable ploughing Designation: Scheduled Monument DESIGNATION: Scheduled Monument DESIGNATION: Scheduled Monument DESIGNATION: Generally unsatisfactory with major localised problems Designation: New Entry: Declining Declining Declining Declining New Entry: No	OWNER TYPE:		CONTACT:	Katy Hoskyn 0117 975 1311
Extensive significant problems TREND: Declining NEW ENTRYP: No CONTACT: Katy Hoskyn 0117 975 1311 EXTENAME: Bradford Barrow, Pamphill DESIGNATION: Scheduled Monument CONDITION: Generally unsatisfactory with major localised problems PRINCIPAL VULNERABILITY: Animal burrowing - extensive TREND: Declining No No NEW ENTRYP: No No New ENTRYP: No	SITE NAME:		th west of Veiny Che	ese Pond, Long Crichel / Tarrant
Arable ploughing NEW ENTRY?: No CONTACT: Katy Hoskyn 0117 975 1311 Bradford Barrow, Pamphill DESIGNATION: Scheduled Monument CONDITION: Generally unsatisfactory with major localised problems PRINCIPAL VULNERABILITY: Animal burrowing - extensive NEW ENTRY?: No	DESIGNATION:	Scheduled Monument	LIST ENTRY NUMBER:	1020444
Private Private CONTACT: Katy Hoskyn 0117 975 1311 Bradford Barrow, Pamphill DESIGNATION: Scheduled Monument CONTACT: Katy Hoskyn 0117 975 1311 DESIGNATION: LIST ENTRY NUMBER: 1002713 CONDITION: Generally unsatisfactory with major localised problems PRINCIPAL VULNERABILITY: Animal burrowing - extensive NEW ENTRY?: No	CONDITION:	Extensive significant problems	TREND:	Declining
Bradford Barrow, Pamphill DESIGNATION: Scheduled Monument LIST ENTRY NUMBER: 1002713 CONDITION: Generally unsatisfactory with major localised problems PRINCIPAL VULNERABILITY: Animal burrowing - extensive NEW ENTRY?: No	PRINCIPAL VULNERABILITY:	Arable ploughing	NEW ENTRY?:	No
DESIGNATION: Scheduled Monument LIST ENTRY NUMBER: 1002713 Generally unsatisfactory with major localised problems PRINCIPAL VULNERABILITY: Animal burrowing - extensive LIST ENTRY NUMBER: 1002713 TREND: Declining NEW ENTRY?: No	OWNER TYPE:	Private	CONTACT:	Katy Hoskyn 0117 975 1311
Generally unsatisfactory with major localised problems PRINCIPAL VULNERABILITY: Animal burrowing - extensive NEW ENTRY?: No	SITE NAME:	Bradford Barrow, Pamphill		
problems PRINCIPAL VULNERABILITY: Animal burrowing - extensive NEW ENTRY?: No	designation:	Scheduled Monument	LIST ENTRY NUMBER:	1002713
-	CONDITION:		TREND:	Declining
DWNER TYPE: Private CONTACT: Katy Hoskyn 0117 975 1311	PRINCIPAL VULNERABILITY:	Animal burrowing - extensive	NEW ENTRY?:	No
	OWNER TYPE:	Private	CONTACT:	Katy Hoskyn 0117 975 1311

- Immediate risk of further rapid deterioration or loss of fabric; no
- B Immediate risk of further rapid deterioration or loss of fabric; solution agreed but not yet implemented.

 C Slow decay; no solution agreed.

- D Slow decay; solution agreed but F not yet implemented.

 E Under repair or in fair to good repair, but no user identified; or under threat of vacancy with no obvious new user (applicable only to buildings capable of beneficial use) use).
 - Repair scheme in progress and (where applicable) end use or user identified; or functionally redundant buildings with new use agreed but not yet implemented.

NOTE Last year's priority category is shown in brackets (otherwise, New Entry is noted).

ABBREVIATIONS

HERITAGE AT RISK 2016 / SOU	UTH WEST / EAST DORSET		
SITE NAME:	Celtic fields on Pentridge Down, Pentridge		
DESIGNATION:	Scheduled Monument	LIST ENTRY NUMBER:	1002796
CONDITION:	Generally unsatisfactory with major localised problems	TREND:	Declining
PRINCIPAL VULNERABILITY:	Arable clipping	NEW ENTRY?:	No
OWNER TYPE:	Private	CONTACT:	Katy Hoskyn 0117 975 1311
SITE NAME:	Long barrows and group of round barrows on B	okerley Down, Pentri	idge
DESIGNATION:	Scheduled Monument	LIST ENTRY NUMBER:	1002722
CONDITION:	Extensive significant problems	TREND:	Declining
PRINCIPAL VULNERABILITY:	Arable ploughing	NEW ENTRY?:	No
OWNER TYPE:	Private	CONTACT:	Katy Hoskyn 0117 975 1311
SITE NAME:	Part of Dorset Cursus, Pentridge / Wimborne S	t. Giles	
DESIGNATION:	Scheduled Monument	LIST ENTRY NUMBER:	1003222
CONDITION:	Extensive significant problems	TREND:	Declining
PRINCIPAL VULNERABILITY:	Arable ploughing	NEW ENTRY?:	No
OWNER TYPE:	Private	CONTACT:	Katy Hoskyn 0117 975 1311
SITE NAME:	Roman fort at Crab Farm, Shapwick		
DESIGNATION:	Scheduled Monument	LIST ENTRY NUMBER:	1002372
CONDITION:	Extensive significant problems	TREND:	Declining
PRINCIPAL VULNERABILITY:	Arable ploughing	NEW ENTRY?:	No
OWNER TYPE:	Charity (heritage)	CONTACT:	Katy Hoskyn 0117 975 1311
SITE NAME:	Camp in Mistlebury Wood, Sixpenny Handley		
DESIGNATION:	Scheduled Monument	LIST ENTRY NUMBER:	1002455
CONDITION:	Generally unsatisfactory with major localised problems	TREND:	Declining
PRINCIPAL VULNERABILITY:	Animal burrowing - extensive	NEW ENTRY?:	No
OWNER TYPE:	Charity (non-heritage)	CONTACT:	Katy Hoskyn 0117 975 1311
SITE NAME:	Enclosure south of Humby's Stock Coppice, Sixp	enny Handley	
DESIGNATION:	Scheduled Monument	LIST ENTRY NUMBER:	1005575
CONDITION:	Extensive significant problems	TREND:	Declining
PRINCIPAL VULNERABILITY:	Arable ploughing	NEW ENTRY?:	No
OWNER TYPE:	Commercial company	CONTACT:	Katy Hoskyn 0117 975 1311
SITE NAME:	Three bowl barrows in Avon Heath Country Pa Matcham's House, St. Leonards and St. Ives	rk, two 620 metres ar	nd one 700 metres north west of
DESIGNATION:	Scheduled Monument	LIST ENTRY NUMBER:	1016095
CONDITION:	Generally unsatisfactory with major localised problems	TREND:	Improving
PRINCIPAL VULNERABILITY:	Scrub/tree growth	NEW ENTRY?:	No
OWNER TYPE:	Local authority	CONTACT:	Katy Hoskyn 0117 975 1311

- Immediate risk of further rapid deterioration or loss of fabric; no
- solution agreed. Immediate risk of further rapid deterioration or loss of fabric; solution agreed but not yet
- implemented.

 C Slow decay; no solution agreed.
- D Slow decay; solution agreed but not yet implemented.

 E Under repair or in fair to good repair, but no user identified; or under threat of vacancy with no obvious new user (applicable only to buildings capable of beneficial use) use).

Repair scheme in progress and (where applicable) end use or user identified; or functionally redundant buildings with new use agreed but not yet implemented.

NOTE Last year's priority category is shown in brackets (otherwise, New Entry is noted).

ABBREVIATIONS

SITE NAME:	Stephen's Castle, a bowl barrow 720 metres east of	of Eastworth Farm,	Verwood
DESIGNATION:	Scheduled Monument	LIST ENTRY NUMBER:	1021148
CONDITION:	Generally satisfactory but with significant localised problems	TREND:	Improving
PRINCIPAL VULNERABILITY:	Scrub/tree growth	NEW ENTRY?:	No
OWNER TYPE:	Local authority	CONTACT:	Katy Hoskyn 0117 975 1311
SITE NAME:	Parley Barrow, a bowl barrow on the corner of Ell	esfield Drive and D	ruid's Close, West Parley
DESIGNATION:	Scheduled Monument	LIST ENTRY NUMBER:	1015792
CONDITION:	Generally unsatisfactory with major localised problems	TREND:	Declining
PRINCIPAL VULNERABILITY:	Animal burrowing - extensive	NEW ENTRY?:	No
OWNER TYPE:	Private, multiple owners	CONTACT:	Katy Hoskyn 0117 975 1311
SITE NAME:	Two round barrows south of Cranborne Farm, W	imborne St. Giles	
DESIGNATION:	Scheduled Monument	LIST ENTRY NUMBER:	1002459
CONDITION:	Generally unsatisfactory with major localised problems	TREND:	Declining
PRINCIPAL VULNERABILITY:	Arable clipping	NEW ENTRY?:	No
OWNER TYPE:	Private	CONTACT:	Katy Hoskyn 0117 975 1311
SITE NAME:	Barrows in and near St Giles Park, Wimborne St. C	Giles / Edmondsham	1
DESIGNATION:	Scheduled Monument, part in RPG grade II*	LIST ENTRY NUMBER:	1002782
CONDITION:	Generally satisfactory but with significant localised problems	TREND:	Declining
PRINCIPAL VULNERABILITY:	Animal burrowing - extensive	NEW ENTRY?:	No
OWNER TYPE:	Private	CONTACT:	Katy Hoskyn 0117 975 1311
SITE NAME:	Barrows in and near The Drive Plantation, Wimbo	rne St. Giles / Guss	sage All Saints
DESIGNATION:	Scheduled Monument, part in RPG grade II*	LIST ENTRY NUMBER:	1002788
CONDITION:	Extensive significant problems	TREND:	Declining
PRINCIPAL VULNERABILITY:	Arable ploughing	NEW ENTRY?:	No
OWNER TYPE:	Private	CONTACT:	Katy Hoskyn 0117 975 1311
SITE NAME:	Barrows in Salisbury Plantation, Wimborne St. Gile	es / Pentridge	
DESIGNATION:	Scheduled Monument	LIST ENTRY NUMBER:	1002817
CONDITION:	Generally unsatisfactory with major localised problems	TREND:	Declining
PRINCIPAL VULNERABILITY:	Arable clipping	NEW ENTRY?:	No
OWNER TYPE:	Private	CONTACT:	Katy Hoskyn 0117 975 1311
SITE NAME:	Group of henge monuments, an associated group of at Knowlton, Woodlands	of round barrows, a	a Saxon cemetery and a Norman chur
DESIGNATION:	Scheduled Monument, LB grade II*	LIST ENTRY NUMBER:	1020580
CONDITION:	Extensive significant problems	TREND:	Declining
PRINCIPAL VULNERABILITY:	Arable ploughing	NEW ENTRY?:	No
OWNER TYPE:	Mixed, multiple owners	CONTACT:	Katy Hoskyn 0117 975 1311

- Immediate risk of further rapid deterioration or loss of fabric; no
- solution agreed. Immediate risk of further rapid deterioration or loss of fabric; solution agreed but not yet
- implemented.

 C Slow decay; no solution agreed.
- D Slow decay; solution agreed but F not yet implemented.

 E Under repair or in fair to good repair, but no user identified; or under threat of vacancy with no obvious new user (applicable only to buildings capable of beneficial use) use).


Repair scheme in progress and (where applicable) end use or user identified; or functionally redundant buildings with new use agreed but not yet implemented.

NOTE Last year's priority category is shown in brackets (otherwise, New Entry is noted).

ABBREVIATIONS

SITE NAME:	Round barrow cemetery south of New Barn Farm	n, associated with th	e Knowlton Circles, Woodlands
DESIGNATION:	Scheduled Monument	LIST ENTRY NUMBER:	1020582
CONDITION:	Extensive significant problems	TREND:	Declining
PRINCIPAL VULNERABILITY:	Arable ploughing	NEW ENTRY?:	No
OWNER TYPE:	Private, multiple owners	CONTACT:	Katy Hoskyn 0117 975 1311

NORTH DORSET



© Historic England

SITE NAME:	Abbey Church of St Mary, St Sansom and St Branwalader, Milton Abbas
DESIGNATION:	Listed Building grade I, RPG grade II*
CONDITION:	Very bad
OCCUPANCY:	Occupied/in use
PRIORITY CATEGORY:	B (B)
OWNER TYPE:	Religious organisation

Religious organisation

LIST ENTRY NUMBER: 1304822 Formerly church of a Benedictine abbey now used as a school chapel. Mainly C14, upper part of tower and north transept C15. Restored c1790 by Wyatt and 1865 by Sir Gilbert Scott. Walls of stone and flint with ashlar dressings. Nave and aisles not rebuilt after fire in C14. Rainwater goods (downpipes and gutters) are failing causing water to penetrate the walls and vaults which is damaging the stonework, including the internal vaults. Heritage Lottery Fund Stage I grant awarded in 2014. Repairs to roofs, windows and drainage underway in 2016 with Viridor funding.

Ruins of C14 stone built manor house within Sturminster Newton Castle, a probable Iron Age promontory fort overlooking the River Stour. Upstanding remains are in a very precarious position and a considerable amount of consolidation work is urgently required to avoid significant areas of collapse. Historic England architectural survey team has recorded the structure. Despite the 2015 change of ownership, there is as yet no repairs scheme proposed.

C15 barn with C18 outbuildings and alterations. No longer

in agricultural use. Works have been undertaken to support the structure but deterioration is on-going and

part of the roof has collapsed.

Contact: Sarah Ball 0117 975 0666



© Historic England

SITE NAME:	Sturminster Newton Castle, Sturminster Newton
DESIGNATION:	Scheduled Monument and Listed Building grade II*
CONDITION:	Very bad
OCCUPANCY:	N/A
PRIORITY CATEGORY:	A (C)
OWNER TYPE:	Private

LIST ENTRY NUMBER: 1002719 and 1324461 Contact: Katy Hoskyn 0117 975 1311



© Historic England

SITE NAME:	Barn and outbuilding range, Tarrant Abbey Farm, Tarrant Crawford
DESIGNATION:	Scheduled Monument and Listed Building grade II*
CONDITION:	Very bad
OCCUPANCY:	N/A
PRIORITY CATEGORY:	C (C)
OWNER TYPE:	Private, multiple owners

Private, multiple owners

1002715 and 1110841 Contact: Nick Croxson 07795 665645



© Historic England

SITE NAME:	Manor Farm Barn, Winterborne Clenston
DESIGNATION:	Scheduled Monument and Listed Building grade I
CONDITION:	Very bad
OCCUPANCY:	N/A
PRIORITY CATEGORY:	C (C)
OWNER TYPE:	Mixed, multiple owners
LIST ENTRY NUMBER:	1003215 and 1110166

Huge late C16 tithe barn part used for storage. The hammerbeam roof may have been reused from a monastic building at Milton Abbey. Partial roof collapse resulted in Historic England funding the erection of scaffolding as a temporary roof support. These repair works were completed in 2008, but there has been no further progress and the building is slowly deteriorating.

Contact: Nick Croxson 07795 665645

PRIORITY CATEGORIES

- Immediate risk of further rapid deterioration or loss of fabric; no
- solution agreed. Immediate risk of further rapid deterioration or loss of fabric; solution agreed but not yet implemented.
- C Slow decay; no solution agreed.

LIST ENTRY NUMBER:

- Under repair or in fair to good repair, but no user identified; or under threat of vacancy with no obvious new user (applicable only to buildings capable of beneficial
- Repair scheme in progress and (where applicable) end use or user identified; or functionally redundant buildings with new use agreed but not yet implemented.

Last year's priority category is shown in brackets (otherwise. New Entry is noted).

ABBREVIATIONS Conservation Area Listed Building Local Planning Authority National Park I PA

ΝP RPG Registered Park and Garden Scheduled Monument Unitary Authority World Heritage Site



(C)	Historia	·Fnσ	land

© Historic England

SITE NAME:	Church of St Peter and St Paul, Market Place, Blandford Forum
DESIGNATION:	Listed Place of Worship grade I
CONDITION:	Poor
PRIORITY CATEGORY:	F(D)
OWNER TYPE:	Religious organisation
LIST ENTRY NUMBER:	1251913

1251913

This church is a notable example of Georgian church architecture outside London. İt was rebuilt after a fire between 1732 and 1739 to designs by John and William Bastard. The external stonework is in poor condition and there is water ingress to the interior causing damage to the plaster work. The cupola is in very poor condition and held in place with a temporary supporting structure. The tower and cupola are undergoing repair work with a Heritage Lottery Fund Grant for Places of Worship, due for completion Autumn 2016. A further phase of works to the roofs will be required.

Contact: Sarah Ball 0117 975 0666



SITE NAME:	Church of St Simon and St Jude, Gillingham
DESIGNATION:	Listed Place of Worship grade II
CONDITION:	Poor
PRIORITY CATEGORY:	D (New entry)
OWNER TYPE:	Religious organisation
LIST ENTRY NUMBER:	1110302

Built in 1868 by Slater and Carpenter as a Chapel of Ease. Consists of nave, apsidal chancel, north and south aisles, south porch, north vestry/organ chamber and three-stage west tower with broached spire. Built in the early 'Decorated' style of the Gothic revival. Spire was added to the tower in 1892. The floor has subsided over its entire area. A Heritage Lottery Fund grant for Places of Worship was offered in 2015 and project development work is underway. Repair works anticipated to start in 2016.

Contact: Sarah Ball 0117 975 0666



SITE NAME:	Church of All Saints, Church Hill, Kington Magna
DESIGNATION:	Listed Place of Worship grade II*
CONDITION:	Poor
PRIORITY CATEGORY:	F (C)
OWNER TYPE:	Religious organisation
LIST ENTRY NUMBER:	1324579

Parish church consisting of nave, chancel, north and south aisles, west tower and north vestry and south porch. The tower dates from the late C15, largely constructed in the Perpendicular style, with the remainder rebuilt in 1862. It is built of coursed rubble (mainly the tower) and coursed squared rubble (mainly C19), both with ashlar dressings. The tower roof is leaking and the stonework to the parapets is cracking. Repairs are being carried out with a Heritage Lottery Fund grant for Places of Worship, due for completion in summer 2016

Contact: Sarah Ball 0117 975 0666

©	Historic	Eng	and

SITE NAME:	Linear boundary 870 metres south west of Spring I	arm, Ashmore	
DESIGNATION:	Scheduled Monument	LIST ENTRY NUMBER:	1020729
CONDITION:	Extensive significant problems	TREND:	Declining
PRINCIPAL VULNERABILITY:	Arable ploughing	NEW ENTRY?:	No
OWNER TYPE:	Private	CONTACT:	Nick Croxson 07795 665645
SITE NAME:	Linear boundary and section of Roman road, 550 n Royal	netres south east o	f Ashmore Farm, Ashmore / Tollard
DESIGNATION:	Scheduled Monument	LIST ENTRY NUMBER:	1020728
CONDITION:	Extensive significant problems	TREND:	Declining
PRINCIPAL VULNERABILITY:	Arable ploughing	NEW ENTRY?:	No
OWNER TYPE:	Private, multiple owners	CONTACT:	Nick Croxson 07795 665645
SITE NAME:	St Leonard's Chapel, Blandford Forum		
DESIGNATION:	Scheduled Monument, LB grade II	LIST ENTRY NUMBER:	1002726
CONDITION:	Generally satisfactory but with significant localised problems	TREND:	Declining
PRINCIPAL VULNERABILITY:	Deterioration - in need of management	NEW ENTRY?:	No
OWNER TYPE:	Local authority	CONTACT:	Nick Croxson 07795 665645

PRIORITY CATEGORIES

- Immediate risk of further rapid deterioration or loss of fabric; no
- solution agreed. Immediate risk of further rapid deterioration or loss of fabric; solution agreed but not yet implemented.
- C Slow decay; no solution agreed.
- Slow decay; solution agreed but F not yet implemented.
- Under repair or in fair to good repair, but no user identified; or under threat of vacancy with no obvious new user (applicable only to buildings capable of beneficial
- Repair scheme in progress and (where applicable) end use or user identified; or functionally redundant buildings with new use agreed but not yet implemented.

Last year's priority category is shown in brackets (otherwise. New Entry is noted).

ABBREVIATIONS

Conservation Area Listed Building Local Planning Authority National Park I PA ΝP RPG Registered Park and Garden Scheduled Monument Unitary Authority World Heritage Site

TIERTITIGE / TITISIN 2010 / 300	- The state of the		
SITE NAME:	Field system in Old Park, Bryanston		
DESIGNATION:	Scheduled Monument	LIST ENTRY NUMBER:	1002427
CONDITION:	Extensive significant problems	TREND:	Declining
PRINCIPAL VULNERABILITY:	Arable ploughing	NEW ENTRY?:	No
OWNER TYPE:	Crown	CONTACT:	Nick Croxson 07795 665645
SITE NAME:	Bowl barrow 350 metres south of Gorcombe Farr	m, Charlton Marsha	II
DESIGNATION:	Scheduled Monument	LIST ENTRY NUMBER:	1014848
CONDITION:	Extensive significant problems	TREND:	Declining
PRINCIPAL VULNERABILITY:	Arable ploughing	NEW ENTRY?:	No
OWNER TYPE:	Private	CONTACT:	Nick Croxson 07795 665645
SITE NAME:	Bowl barrow 500 metres south west of Gorcombo	e Farm, Charlton M	arshall
DESIGNATION:	Scheduled Monument	LIST ENTRY NUMBER:	1014847
CONDITION:	Extensive significant problems	TREND:	Declining
PRINCIPAL VULNERABILITY:	Arable ploughing	NEW ENTRY?:	No
OWNER TYPE:	Private	CONTACT:	Nick Croxson 07795 665645
SITE NAME:	Bowl barrow 650 metres south west of Gorcombo	e Farm, Charlton M	arshall
DESIGNATION:	Scheduled Monument	LIST ENTRY NUMBER:	1014849
CONDITION:	Extensive significant problems	TREND:	Declining
PRINCIPAL VULNERABILITY:	Arable ploughing	NEW ENTRY?:	No
OWNER TYPE:	Private	CONTACT:	Nick Croxson 07795 665645
SITE NAME:	Bowl barrow 1020 metres south east of Chariswo	rth Cottages, Char	lton Marshall
DESIGNATION:	Scheduled Monument	LIST ENTRY NUMBER:	1014846
CONDITION:	Generally unsatisfactory with major localised problems	TREND:	Declining
PRINCIPAL VULNERABILITY:	Arable clipping	NEW ENTRY?:	No
OWNER TYPE:	Private	CONTACT:	Nick Croxson 07795 665645
SITE NAME:	Long barrow 360 metres SSW of Chettle House, 0	Chettle	
DESIGNATION:	Scheduled Monument	LIST ENTRY NUMBER:	1013792
CONDITION:	Generally unsatisfactory with major localised problems	TREND:	Declining
PRINCIPAL VULNERABILITY:	Arable clipping	NEW ENTRY?:	No
OWNER TYPE:	Private	CONTACT:	Nick Croxson 07795 665645
SITE NAME:	Three bowl barrows 380 metres west of West En	d Barn, Dewlish / M	1ilborne St. Andrew
DESIGNATION:	Scheduled Monument	LIST ENTRY NUMBER:	1015031
CONDITION:	Extensive significant problems	TREND:	Declining
PRINCIPAL VULNERABILITY:	Arable ploughing	NEW ENTRY?:	No
OWNER TYPE:	Private	CONTACT:	Nick Croxson 07795 665645
SITE NAME:	Longbury long barrow 600 metres north west of S	Slaughtergate Farm,	Gillingham
DESIGNATION:	Scheduled Monument	LIST ENTRY NUMBER:	1013680
CONDITION:	Generally satisfactory but with significant localised problems	TREND:	Declining
PRINCIPAL VULNERABILITY:	Deterioration - in need of management	NEW ENTRY?:	No
OWNER TYPE:	Private, multiple owners	CONTACT:	Nick Croxson 07795 665645

- Immediate risk of further rapid deterioration or loss of fabric; no
- solution agreed. Immediate risk of further rapid deterioration or loss of fabric; solution agreed but not yet
- implemented.

 C Slow decay; no solution agreed.
- D Slow decay; solution agreed but F not yet implemented.

 E Under repair or in fair to good repair, but no user identified; or under threat of vacancy with no obvious new user (applicable only to buildings capable of beneficial use) use).
 - Repair scheme in progress and (where applicable) end use or user identified; or functionally redundant buildings with new use agreed but not yet implemented.

NOTE Last year's priority category is shown in brackets (otherwise, New Entry is noted).

ABBREVIATIONS

SITE NAME:	Causewayed camp on Hambledon Hill, Iwerne C	Courtney or Shroton /	Child Okeford / Hanford
designation:	Scheduled Monument	LIST ENTRY NUMBER:	1002767
CONDITION:	Extensive significant problems	TREND:	Declining
PRINCIPAL VULNERABILITY:	Arable ploughing	NEW ENTRY?:	No
OWNER TYPE:	Mixed, multiple owners	CONTACT:	Nick Croxson 07795 665645
SITE NAME:	Bowl barrow known as Folly Barrow, Iwerne Mi	nster	
DESIGNATION:	Scheduled Monument	LIST ENTRY NUMBER:	1020030
CONDITION:	Generally unsatisfactory with major localised problems	TREND:	Declining
PRINCIPAL VULNERABILITY:	Scrub/tree growth	NEW ENTRY?:	No
OWNER TYPE:	Commercial company	CONTACT:	Nick Croxson 07795 665645
SITE NAME:	Two bowl barrows 350 metres south west of Ke	eeper's Lodge, south	east of Bareden Down, Iwerne Minst
DESIGNATION:	Scheduled Monument	LIST ENTRY NUMBER:	1013745
CONDITION:	Extensive significant problems	TREND:	Declining
PRINCIPAL VULNERABILITY:	Arable ploughing	NEW ENTRY?:	No
OWNER TYPE:	Private	CONTACT:	Nick Croxson 07795 665645
SITE NAME:	Bowl barrow 70 metres south east of West End	Barn, Milborne St. A	ndrew
DESIGNATION:	Scheduled Monument	LIST ENTRY NUMBER:	1014854
CONDITION:	Extensive significant problems	TREND:	Declining
PRINCIPAL VULNERABILITY:	Arable ploughing	NEW ENTRY?:	No
OWNER TYPE:	Private	CONTACT:	Nick Croxson 07795 665645
SITE NAME:	Bowl barrow 480 metres south east of West En	d Barn, Milborne St. A	Andrew
DESIGNATION:	Scheduled Monument	LIST ENTRY NUMBER:	1014855
CONDITION:	Extensive significant problems	TREND:	Declining
PRINCIPAL VULNERABILITY:	Arable ploughing	NEW ENTRY?:	No
OWNER TYPE:	Private, multiple owners	CONTACT:	Nick Croxson 07795 665645
SITE NAME:	Three bowl barrows on Milborne Down 520 me Castle hillfort, Milborne St. Andrew	etres and 585 metres	north east of obelisk on Weatherby
DESIGNATION:	Scheduled Monument	LIST ENTRY NUMBER:	1019364
CONDITION:	Extensive significant problems	TREND:	Declining
PRINCIPAL VULNERABILITY:	Arable ploughing	NEW ENTRY?:	No
OWNER TYPE:	Private	CONTACT:	Nick Croxson 07795 665645
ITE NAME:	Two bowl barrows and two ring ditches 450 me	tres north west of Ha	aywards Farm, Milborne St. Andrew
DESIGNATION:	Scheduled Monument	LIST ENTRY NUMBER:	1019365
CONDITION:	Extensive significant problems	TREND:	Declining
PRINCIPAL VULNERABILITY:	Arable ploughing	NEW ENTRY?:	No
OWNER TYPE:	Private	CONTACT:	Nick Croxson 07795 665645
SITE NAME:	Weatherby Castle, an Iron Age hillfort 1020 me	tres north west of As	hley Barn Farm, Milborne St. Andrev
DESIGNATION:	Scheduled Monument, LB grade II	LIST ENTRY NUMBER:	1019360
	Generally unsatisfactory with major localised	TREND:	Declining
CONDITION:	problems	meno.	Deciming
CONDITION: PRINCIPAL VULNERABILITY:		NEW ENTRY?:	No

Immediate risk of further rapid deterioration or loss of fabric; no

solution agreed. Immediate risk of further rapid deterioration or loss of fabric; solution agreed but not yet

implemented.

C Slow decay; no solution agreed.

D Slow decay; solution agreed but F not yet implemented.

E Under repair or in fair to good repair, but no user identified; or under threat of vacancy with no obvious new user (applicable only to buildings capable of beneficial use) use).

Repair scheme in progress and (where applicable) end use or user identified; or functionally redundant buildings with new use agreed but not yet implemented.

NOTE Last year's priority category is shown in brackets (otherwise, New Entry is noted).

ABBREVIATIONS

	JTH WEST / NORTH DORSET		
SITE NAME:	Stable Barrow 230 metres NNE of Frogmore Farm	, Milborne St. Andı	rew / Milton Abbas
DESIGNATION:	Scheduled Monument	LIST ENTRY NUMBER:	1014761
CONDITION:	Generally unsatisfactory with major localised problems	TREND:	Declining
PRINCIPAL VULNERABILITY:	Arable ploughing	NEW ENTRY?:	No
OWNER TYPE:	Private, multiple owners	CONTACT:	Nick Croxson 07795 665645
ITE NAME:	Enclosure south of Pimperne Down, Pimperne		
DESIGNATION:	Scheduled Monument	LIST ENTRY NUMBER:	1002860
CONDITION:	Extensive significant problems	TREND:	Declining
PRINCIPAL VULNERABILITY:	Arable ploughing	NEW ENTRY?:	No
OWNER TYPE:	Commercial company	CONTACT:	Nick Croxson 07795 665645
ITE NAME:	Castle Hill, Shaftesbury		
DESIGNATION:	Scheduled Monument	LIST ENTRY NUMBER:	1002724
CONDITION:	Generally unsatisfactory with major localised problems	TREND:	Declining
PRINCIPAL VULNERABILITY:	Scrub/tree growth	NEW ENTRY?:	No
OWNER TYPE:	Local authority	CONTACT:	Nick Croxson 07795 665645
SITE NAME:	Crawford Castle (or Spetisbury Rings), Spetisbury		
DESIGNATION:	Scheduled Monument	LIST ENTRY NUMBER:	1004563
CONDITION:	Generally satisfactory but with significant localised problems	TREND:	Declining
PRINCIPAL VULNERABILITY:	Animal burrowing - extensive	NEW ENTRY?:	No
OWNER TYPE:	Private	CONTACT:	Nick Croxson 07795 665645
SITE NAME:	Hod Hill camp and Lydsbury Rings, Stourpaine / Ha	ınford	
DESIGNATION:	Scheduled Monument	LIST ENTRY NUMBER:	1002678
CONDITION:	Generally unsatisfactory with major localised problems	TREND:	Declining
PRINCIPAL VULNERABILITY:	Scrub/tree growth	NEW ENTRY?:	No
OWNER TYPE:	Charity (heritage)	CONTACT:	Keith Miller 0117 975 0670
SITE NAME:	Chapel west of Manor Farm, Stourton Caundle		
DESIGNATION:	Scheduled Monument, LB grade II*	LIST ENTRY NUMBER:	1002857
CONDITION:	Generally satisfactory but with significant localised problems	TREND:	Declining
PRINCIPAL VULNERABILITY:	Deterioration - in need of management	NEW ENTRY?:	No
OWNER TYPE:	Private	CONTACT:	Nick Croxson 07795 665645
SITE NAME:	Slight univallate hillfort 850 metres north east of Bu	usseys Stool Farm,	Tarrant Gunville
DESIGNATION:	Scheduled Monument	LIST ENTRY NUMBER:	1020611
CONDITION:	Generally satisfactory but with significant localised problems	TREND:	Declining
PRINCIPAL VULNERABILITY:	Animal burrowing - moderate	NEW ENTRY?:	No
OWNER TYPE:	Private	CONTACT:	Nick Croxson 07795 665645

- Immediate risk of further rapid deterioration or loss of fabric; no
- B Immediate risk of further rapid deterioration or loss of fabric; solution agreed but not yet implemented.

 C Slow decay; no solution agreed.

- D Slow decay; solution agreed but not yet implemented.

 E Under repair or in fair to good repair, but no user identified; or under threat of vacancy with no obvious new user (applicable only to buildings capable of beneficial use) use).

Repair scheme in progress and (where applicable) end use or user identified; or functionally redundant buildings with new use agreed but not yet implemented.

NOTE Last year's priority category is shown in brackets (otherwise, New Entry is noted).

Extensive significant problems TREND Declining Private CONTACT Nick Crosson 07795 665645 STENANCE Roman villa on Little Barton Hill, Tarrant Hinton / Tarrant Curville CONTACT NICK Crosson 07795 665645 STENANCE Roman villa on Little Barton Hill, Tarrant Hinton / Tarrant Curville CONTACT NICK Crosson 07795 665645 STENANCE Scheduled Monument UST EXTRIVIANISTIC 1002424 CONTACT NICK Crosson 07795 665645 STENANCE Bowl barrow 350 metres south west of Buzbury Rings, Tarrant Keyneston CONTACT NICK Crosson 07795 665645 STENANCE Bowl barrow 350 metres south west of Buzbury Rings, Tarrant Keyneston CONTACT NICK Crosson 07795 665645 STENANCE Bowl barrow 350 metres south west of Buzbury Rings, Tarrant Keyneston CONTACT NICK Crosson 07795 665645 STENANCE Bowl barrow 850 metres ESE of Hill Farm, Tarrant Keyneston CONTACT NICK Crosson 07795 665645 STENANCE Bowl barrow 850 metres ESE of Hill Farm, Tarrant Keyneston CONTACT NICK Crosson 07795 665645 STENANCE Bowl barrow 850 metres ESE of Hill Farm, Tarrant Keyneston CONTACT NICK Crosson 07795 665645 STENANCE Bowl barrow 850 metres ESE of Hill Farm, Tarrant Keyneston CONTACT NICK Crosson 07795 665645 STENANCE Bowl barrow 850 metres ESE of Hill Farm, Tarrant Keyneston CONTACT NICK Crosson 07795 665645 STENANCE Buzbury Rings, Tarrant Keyneston / Tarrant Rawston / Langton Long Blandford CONTACT NICK Crosson 07795 665645 STENANCE Buzbury Rings, Tarrant Keyneston / Tarrant Rawston / Langton Long Blandford CONTACT NICK Crosson 07795 665645 STENANCE Buzbury Rings, Tarrant Keyneston / Tarrant Rawston / Langton Long Blandford CONTACT NICK Crosson 07795 665645 STENANCE Buzbury Rings, Tarrant Keyneston / Tarrant Rawston / Langton Long Blandford CONTACT NICK Crosson 07795 665645 STENANCE Buzbury Rings, Tarrant Keyneston / Tarrant Rawston / Langton Long Blandford CONTACT NICK Crosson 07795 665645 STENANCE Buzbury Rings, Tarrant Keyneston / Tarrant Rawston / Langton Long Blandford CONTACT NICK Crosson 07795 665645 STENANCE Buzbury Rings (Tarrant Rayston / Tarrant Rawston / TE	SITE NAME:	Bowl barrow 200 metres south east of Pimperne Long Barrow, Tarrant Hinton				
problems problems Debutting DESIGNATION:	Scheduled Monument	LIST ENTRY NUMBER:	1013794			
Private Private CONTACT: Nick Crosson 07795 665645 Prehistoric habitation site between north and south Hinton Downs, Tarrant Hinton Sackensions Scheduled Monument Iss Existence Number 1003235 CONTACT: Nick Crosson 07795 665645 Private Contact	CONDITION:		TREND:	Declining		
Prehistoric habitation site between north and south Hinton Downs, Tarrant Hinton Scheduled Monument ESTERNAMER Extensive significant problems RECOMMENTATE Private ROMAN VILLERAMENTY ROMAN VILLERAMENTY RECOMMENTATE ROMAN VILLERAMENTY RECOMMENTATE ROMAN VILLERAMENTY RECOMMENTATE ROMAN VILLERAMENTY RECOMMENTATE RECOMME	PRINCIPAL VULNERABILITY:	Arable clipping	NEW ENTRY?:	No		
Scheduled Monument UST ENTRYNUMBER 1003235 CONDITION Extensive significant problems NEW DITTY: No Conditions Arable ploughing NEW DITTY: No Conditions CONDITION: Private CONDITION: Nick Crosson 07795 665645 Arable ploughing NEW DITTY: Nick Crosson 07795 665645 Arable Ditty Nick Crosson 07795 665645 Arable Dipling New DITTY: Nick Crosson 07795 665645 Arable Diplin	OWNER TYPE:	Private	CONTACT:	Nick Croxson 07795 665645		
Extensive significant problems TRING: Declining Arable ploughing NEW ENTRY: No DATABLE Ploughing NEW ENTRY: No Scheduled Monument INTERNAMER: 1002424 DECLINION Extensive significant problems TRING: Declining DECLINION Extensive significant problems TRING: Declining DATABLE Ploughing NEW ENTRY: No DECLINION Extensive significant problems TRING: Declining DECLINION DECLI	SITE NAME:	Prehistoric habitation site between north and so	uth Hinton Downs, T	arrant Hinton		
PRINCIPAL VULNESABILITY: Arable ploughing NoW ENTENT: No CONTACT: Nick Crosson 07795 665645 Private CONTACT: Nick Crosson 07795 665645 Private Roman villa on Little Barton Hill, Tarrant Hinton / Tarrant Gunville Extensive significant problems TIRND: Declining Private CONTACT: Nick Crosson 07795 665645 Private Bowl barrow 350 metres south west of Buzbury Rings, Tarrant Keyneston Extensive significant problems TIRND: Declining Private Declining Private CONTACT: Nick Crosson 07795 665645 Private Declining Private Declining Private CONTACT: Nick Crosson 07795 665645 Private Declining Private CONTACT: Nick Crosson 07795 665645 Private Declining Private CONTACT: Nick Crosson 07795 665645 Private Declining Private De	DESIGNATION:	Scheduled Monument	LIST ENTRY NUMBER:	1003235		
DEMONDRY THE Private CONTACT: Nick Crosson 07795 665645 SITE NAME: Roman villa on Little Barton Hill, Tarrant Hinton / Tarrant Gunville DESIGNATION Scheduled Monument INST RUTRY NUMBERS 1002424 DESIGNATION Extensive significant problems TERNO. Declining RUNDRULLUNERBIBLITY: No ONNER THE Private CONTACT: Nick Crosson 07795 665645 DESIGNATION Scheduled Monument UST RUTRY NUMBERS 1013789 DECINITION: Extensive significant problems TERNO. Declining RUNDRULLUNERBIBLITY: No DECISIONAL VULNERBIBLITY: No DESIGNATIONS Scheduled Monument UST RUTRY NUMBERS 1015182 DECISIONAL VULNERBIBLITY: No DECISIONA	CONDITION:	Extensive significant problems	TREND:	Declining		
Roman villa on Little Barton Hill, Tarrant Hinton / Tarrant Gunville Scheduled Monument LIST ENTRY NUMBER: 1002424 CONDITION: Extensive significant problems READ Declining READ DECLININ	PRINCIPAL VULNERABILITY:	Arable ploughing	NEW ENTRY?:	No		
SESGNATION Scheduled Monument LIST ENTRY NUMBER: 1002424 CONDITION Extensive significant problems TREND: Declining RENCIPAL QUARRENGENTY: Arable ploughing NEW ENTRY: No CONNER TYPE: Private CONTACT: Nick Croxson 07795 665645 SESGNATION Scheduled Monument UST ENTRY NUMBER: 1013789 CONDITION Extensive significant problems TREND: Declining RENCIPAL QUARRENGENTY: Arable ploughing NEW ENTRY: No CONTACT: Nick Croxson 07795 665645 SET NAME: Bowl barrow 850 metres ESE of Hill Farm, Tarrant Keyneston DESIGNATION: Scheduled Monument UST ENTRY NUMBER: 1015182 CONDITION: Generally unsatisfactory with major localised Private CONTACT: Nick Croxson 07795 665645 SET NAME: Buzbury Rings, Tarrant Keyneston / Tarrant Rawston / Langton Long Blandford DESIGNATION: Scheduled Monument UST ENTRY NUMBER: 1002718 CONDITION: Private CONTACT: Nick Croxson 07795 665645 SET NAME: Buzbury Rings, Tarrant Keyneston / Tarrant Rawston / Langton Long Blandford DESIGNATION: Scheduled Monument UST ENTRY NUMBER: 1002718 DESIGNATION: Scheduled Monument UST ENTRY NUMBER: 1015190 DECINING CONTACT: Nick Croxson 07795 665645 DESIGNATION: Scheduled Monument UST ENTRY NUMBER: 1015190 DECINING CONTACT: Nick Croxson 07795 665645 DECINING CONTACT: Nick Crox	OWNER TYPE:	Private	CONTACT:	Nick Croxson 07795 665645		
Extensive significant problems TREND: Declining RINCIPAL VULNERABILITY: Arable ploughing NEW ENTRY: No Devents TYPE: Private Bowl barrow 350 metres south west of Buzbury Rings, Tarrant Keyneston DESIGNATION: Scheduled Monument UST ENTRY NUMBER: 1013789 Declining RINCIPAL VULNERABILITY: Arable ploughing NEW ENTRY: No Declining RINCIPAL VULNERABILITY: Arable ploughing NEW ENTRY: No Declining RINCIPAL VULNERABILITY: No Declining RINCIPAL VULNERABILITY: Arable ploughing Declining RINCIPAL VULNERABILITY: Arable ploughing RINCIPAL VULNERABILITY: Arable ploughing RINCIPAL VULNERABILITY: Arable ploughing RINCIPAL VULNERABILITY: Animal burrow 850 metres ESE of Hill Farm, Tarrant Keyneston Generally unsatisfactory with major localised problems RINCIPAL VULNERABILITY: Animal burrowing - extensive RINCIPAL VULNERABILITY: No Declining RINCIPAL VULNERABILITY: No Declining RINCIPAL VULNERABILITY: No Declining RINCIPAL VULNERABILITY: No RINCIPAL VULNERABILITY: No Declining RINCIPAL VULNERABILITY: No RINCIPAL VULNERABILITY: No Declining RINCIPAL VULNERABILIT	SITE NAME:	Roman villa on Little Barton Hill, Tarrant Hinton / Tarrant Gunville				
Arable ploughing NEW ENTRY: No OWNERTYPE: Private CONTACT: Nick Croxson 07795 665645 STENAME: Bowl barrow 350 metres south west of Buzbury Rings, Tarrant Keyneston Scheduled Monument UST ENTRY: No OWNERTYPE: Private CONTACT: Nick Croxson 07795 665645 Scheduled Monument UST ENTRY: No OWNERTYPE: No OWNERTYPE: Private CONTACT: Nick Croxson 07795 665645 STENAME: Bowl barrow 850 metres ESE of Hill Farm, Tarrant Keyneston Scheduled Monument UST ENTRY NUMBER: 1015182 CONTACT: Nick Croxson 07795 665645 STENAME: Bowl barrow 850 metres ESE of Hill Farm, Tarrant Keyneston Scheduled Monument UST ENTRY NUMBER: 1015182 CONTACT: Nick Croxson 07795 665645 STENAME: Bowl barrow 850 metres ESE of Hill Farm, Tarrant Keyneston Scheduled Monument UST ENTRY NUMBER: 105182 CONTACT: Nick Croxson 07795 665645 STENAME: Buzbury Rings, Tarrant Keyneston / Tarrant Rawston / Langton Long Blandford SCHEDITION: Private CONTACT: Nick Croxson 07795 665645 STENAME: Buzbury Rings, Tarrant Keyneston / Tarrant Rawston / Langton Long Blandford SCHEDITION: Extensive significant problems IREND: Declining STENAME: Buzbury Rings, Tarrant Keyneston / Tarrant Rawston / Langton Long Blandford SCHEDITION: Extensive significant problems IREND: Declining STENAME: Bowl barrow 600 metres south of Plantation Farm, Tarrant Launceston DESIGNATION: Scheduled Monument UST ENTRY NUMBER: 1015190 DENTACT: Nick Croxson 07795 665645 STENAME: Bowl barrow 600 metres south of Plantation Farm, Tarrant Launceston DESIGNATION: Scheduled Monument UST ENTRY NUMBER: 1015190 DENTACT: Nick Croxson 07795 665645 STENAME: Bowl barrow on The Cliff 680 metres east of Luton Farm, Tarrant Rawston DESIGNATION: Scheduled Monument UST ENTRY: No DESIGNATION:	Scheduled Monument	LIST ENTRY NUMBER:	1002424			
Designation Scheduled Monument Set entry: Nick Croxson 07795 665645 Site NAME: Bowl barrow 350 metres south west of Buzbury Rings, Tarrant Keyneston Scheduled Monument Set entry: No Designation Scheduled Monument Set entry: No CONDITION Extensive significant problems TREND: Declining RRINGIPAL VULNERABILITY: Arable ploughing NEW ENTRY: No DESIGNATION Scheduled Monument Set entry: Nick Croxson 07795 665645 SITE NAME Bowl barrow 850 metres ESE of Hill Farm, Tarrant Keyneston DESIGNATION Scheduled Monument Set entry: No DESIGNATION Scheduled Monument Set entry: No CONDITION: Generally unsatisfactory with major localised problems RRINGIPAL VULNERABILITY: Animal burrowing - extensive NEW ENTRY: No DEVINER TYPE: Private CONTACT: Nick Croxson 07795 665645 SITE NAME Buzbury Rings, Tarrant Keyneston / Tarrant Rawston / Langton Long Blandford DESIGNATION: Scheduled Monument Set entry: No DESIGNATION: Scheduled Monument Set entry: No DESIGNATION: Extensive significant problems TREND: Declining RRINGIPAL VULNERABILITY: Arable clipping NEW ENTRY: No DOWNER TYPE Mixed, multiple owners CONTACT: Nick Croxson 07795 665645 SITE NAME Bowl barrow 600 metres south of Plantation Farm, Tarrant Launceston DESIGNATION: Scheduled Monument Set ENTRY NUMBER: 1015 190 CONDITION: Generally unsatisfactory with major localised problems RRINGIPAL VULNERABILITY: No CONDITION: Generally unsatisfactory with major localised problems RRINGIPAL VULNERABILITY: No Declining WEW ENTRY: No D	CONDITION:	Extensive significant problems	TREND:	Declining		
Bowl barrow 350 metres south west of Buzbury Rings, Tarrant Keyneston Scheduled Monument Extensive significant problems Firename: Arable ploughing NIW INTRY: Arable ploughing NIW INTRY: No Declining Private CONTACT: Nick Croxson 07795 665645 STENAME: Bowl barrow 850 metres ESE of Hill Farm, Tarrant Keyneston Scheduled Monument Generally unsatisfactory with major localised problems Firename: Buzbury Rings, Tarrant Keyneston Scheduled Monument Septendative: Animal burrowing - extensive Private CONTACT: Nick Croxson 07795 665645 STENAME: Buzbury Rings, Tarrant Keyneston / Tarrant Rawston / Langton Long Blandford DESIGNATION: Scheduled Monument UST ENTRY NUMBER: 1002718 SCHOOLITON: Extensive significant problems FIRIND: Declining PRINCIPAL VULNERABILITY: Arable clipping NIW ENTRY: No OWNER TYPE: Mixed, multiple owners CONTACT: Nick Croxson 07795 665645 STENAME: Bowl barrow 600 metres south of Plantation Farm, Tarrant Launceston DESIGNATION: Scheduled Monument UST ENTRY NUMBER: No OWNER TYPE: Mixed, multiple owners Scheduled Monument UST ENTRY NUMBER: No OWNER TYPE: No OWNER TY	PRINCIPAL VULNERABILITY:	Arable ploughing	NEW ENTRY?:	No		
Scheduled Monument LIST ENTRY NUMBER: 1013789 Declining RRINGIPAL VULNERABILITY: Arable ploughing RRINGIPAL VULNERABILITY: Animal burrow 850 metres ESE of Hill Farm, Tarrant Keyneston DESIGNATION: Scheduled Monument LIST ENTRY NUMBER: 1015182 Declining RRINGIPAL VULNERABILITY: Animal burrowing - extensive RRINGIPAL VULNERABILITY: Animal burrowing - extensive RRINGIPAL VULNERABILITY: Animal burrowing - extensive RIVE ENTRY NUMBER: 1002718 DESIGNATION: Scheduled Monument LIST ENTRY NUMBER: 1002718 DECINION DEVINE Scheduled Monument LIST ENTRY NUMBER: 1002718 DECINION DEVENOR DEVENO	OWNER TYPE:	Private	CONTACT:	Nick Croxson 07795 665645		
Extensive significant problems TREND: Declining RINCIPAL VULNERABILITY: Arable ploughing NEW ENTRY: No CONTACT: Nick Croxson 07795 665645 THE NAME: Bowl barrow 850 metres ESE of Hill Farm, Tarrant Keyneston Scheduled Monument Generally unsatisfactory with major localised problems RINCIPAL VULNERABILITY: Animal burrowing - extensive NEW ENTRY: No Declining RINCIPAL VULNERABILITY: Animal burrowing - extensive NEW ENTRY: No Declining RINCIPAL VULNERABILITY: Animal burrowing - extensive NEW ENTRY: No Declining RINCIPAL VULNERABILITY: No DECLINING RINCIPAL VULNERABILITY: No DECLINING RINCIPAL VULNERABILITY: Arable clipping NEW ENTRY: No DECLINING RINCIPAL VULNERABILITY: No DECLINING DECLINING DECLINING RINCIPAL VULNERABILITY: No DECLINING DECLINING DECLINING DECLINING DECLINING DECLINING RINCIPAL VULNERABILITY: No DECLINING D	SITE NAME:	Bowl barrow 350 metres south west of Buzbury	Rings, Tarrant Keyne	eston		
Arable ploughing New Entrey: No OWNER TYPE: Private CONTACT: Nick Croxson 07795 665645 STEINAME: Bowl barrow 850 metres ESE of Hill Farm, Tarrant Keyneston DESIGNATION: Scheduled Monument LIST ENTRY NUMBER: 1015182 CONDITION: Generally unsatisfactory with major localised problems Private CONTACT: Nick Croxson 07795 665645 STEINAME: Buzbury Rings, Tarrant Keyneston / Tarrant Rawston / Langton Long Blandford DESIGNATION: Scheduled Monument LIST ENTRY NUMBER: 1002718 SERINCIPAL VULNERABILITY: No DESIGNATION: Scheduled Monument LIST ENTRY NUMBER: 1002718 DESIGNATION: Extensive significant problems TREND: Declining PRINCIPAL VULNERABILITY: No DEVENTRY: No DESIGNATION: Scheduled Monument LIST ENTRY NUMBER: 1015190 DESIGNATION: Scheduled Monument LIST ENTRY NUMBER: 1015190 DESIGNATION: Scheduled Monument LIST ENTRY NUMBER: No DEVENTRY: No DESIGNATION: Scheduled Monument LIST ENTRY NUMBER: 1015187 DEVENTRY NUMBER: NOR NUMBER: NOR NUMBER: NOR NUMBER:	DESIGNATION:	Scheduled Monument	LIST ENTRY NUMBER:	1013789		
Private Bowl barrow 850 metres ESE of Hill Farm, Tarrant Keyneston DESIGNATION: Scheduled Monument LIST ENTRY NUMBER: 1015182 CONDITION: Generally unsatisfactory with major localised problems PRINCIPAL VULNERABILITY: Animal burrowing - extensive NEW ENTRY?: No DOWNER TYPE: Private CONTACT: Nick Croxson 07795 665645 SETENAME Buzbury Rings, Tarrant Keyneston / Tarrant Rawston / Langton Long Blandford DESIGNATION: Scheduled Monument LIST ENTRY NUMBER: 1002718 CONDITION: Extensive significant problems TREND: Declining PRINCIPAL VULNERABILITY: Arable clipping NEW ENTRY: No DOWNER TYPE: Mixed, multiple owners CONTACT: Nick Croxson 07795 665645 SETENAME Bowl barrow 600 metres south of Plantation Farm, Tarrant Launceston DESIGNATION: Scheduled Monument LIST ENTRY NUMBER: 1015190 CONDITION: Generally unsatisfactory with major localised problems PRINCIPAL VULNERABILITY: Arable clipping NEW ENTRY: NO DESIGNATION: Scheduled Monument LIST ENTRY NUMBER: 1015190 CONDITION: Generally unsatisfactory with major localised problems PRINCIPAL VULNERABILITY: Arable clipping NEW ENTRY: No DOWNER TYPE: Private CONTACT: Nick Croxson 07795 665645 SETENAME Bowl barrow on The Cliff 680 metres east of Luton Farm, Tarrant Rawston DESIGNATION: Scheduled Monument LIST ENTRY NUMBER: 1015187 CONDITION: Scheduled Monument LIST ENTRY NUMBER: 1015187 CONDITION: Extensive significant problems TREND: Declining PRINCIPAL VULNERABILITY: Arable ploughing NEW ENTRY: No	CONDITION:	Extensive significant problems	TREND:	Declining		
Bowl barrow 850 metres ESE of Hill Farm, Tarrant Keyneston Scheduled Monument Condition: Scheduled Monument Condition: Generally unsatisfactory with major localised problems RINCIPAL VULNERABILITY: Animal burrowing - extensive Private Buzbury Rings, Tarrant Keyneston / Tarrant Rawston / Langton Long Blandford Contact: Nick Croxson 07795 665645 Stename: Buzbury Rings, Tarrant Keyneston / Tarrant Rawston / Langton Long Blandford Consider the Contact: Scheduled Monument List entrey number: 10027 18 Condition: Extensive significant problems Trend: Declining Reincipal Vulnerability: Arable clipping New Entrey: No Contact: Nick Croxson 07795 665645 Stename: Bowl barrow 600 metres south of Plantation Farm, Tarrant Launceston Condition: Scheduled Monument List entrey number: 1015 190 Condition: Generally unsatisfactory with major localised problems Reincipal Vulnerability: Arable clipping New Entrey: No Contact: Nick Croxson 07795 665645 Trend: Condition: Condition: Scheduled Monument List entrey number: No Contact: Nick Croxson 07795 665645 Trend: Contact: Nick Croxson 07795 665645 Trend: Contact: Nick Croxson 07795 665645 Contact: Contact: Nick Croxson 07795 665645 Contact: Contact: Nick Croxson 07795 665645 Contact: Contac	PRINCIPAL VULNERABILITY:	· ·	NEW ENTRY?:	•		
Scheduled Monument UST ENTRY NUMBER: 1015182 CONDITION: Generally unsatisfactory with major localised problems RENICIPAL VULNERABILITY: Animal burrowing - extensive Private CONTACT: Nick Croxson 07795 665645 ATENAME: Buzbury Rings, Tarrant Keyneston / Tarrant Rawston / Langton Long Blandford DESIGNATION: Scheduled Monument UST ENTRY NUMBER: 1002718 CONDITION: Extensive significant problems RENICIPAL VULNERABILITY: Arable clipping RENICIPAL VULNERABILITY: Arable clipping Mixed, multiple owners CONTACT: Nick Croxson 07795 665645 ATENAME: Bowl barrow 600 metres south of Plantation Farm, Tarrant Launceston DESIGNATION: Scheduled Monument UST ENTRY NUMBER: 1015190 CONDITION: Generally unsatisfactory with major localised problems Private Declining RENICIPAL VULNERABILITY: No Declining Private Bowl barrow on The Cliff 680 metres east of Luton Farm, Tarrant Rawston DESIGNATION: Scheduled Monument UST ENTRY NUMBER: 1015187 CONTACT: Nick Croxson 07795 665645 TREND: Declining Private Bowl barrow on The Cliff 680 metres east of Luton Farm, Tarrant Rawston DESIGNATION: Scheduled Monument UST ENTRY NUMBER: 1015187 CONTITION: Extensive significant problems TREND: Declining REND: Declining	OWNER TYPE:	Private	CONTACT:	Nick Croxson 07795 665645		
Generally unsatisfactory with major localised problems Animal burrowing - extensive NEW ENTRY!: No OWNER TYPE: Private Buzbury Rings, Tarrant Keyneston / Tarrant Rawston / Langton Long Blandford DESIGNATION: Scheduled Monument LIST ENTRY NUMBER: Declining PRINCIPAL VULNERABILITY: Arable clipping Mixed, multiple owners DESIGNATION: Scheduled Monument LIST ENTRY NUMBER: OONTACT: Nick Croxson 07795 665645 TREND: Declining PRINCIPAL VULNERABILITY: Arable clipping Mixed, multiple owners DESIGNATION: Scheduled Monument LIST ENTRY NUMBER: I 002718 CONTACT: Nick Croxson 07795 665645 TREND: Declining PRINCIPAL VULNERABILITY: Arable clipping NEW ENTRY: Declining PRINCIPAL VULNERABILITY: Arable clipping NEW ENTRY: No OWNER TYPE: Private CONTACT: Nick Croxson 07795 665645 TREND: Declining PRINCIPAL VULNERABILITY: Arable clipping NEW ENTRY: No OWNER TYPE: Private CONTACT: Nick Croxson 07795 665645 TREND: Declining PRINCIPAL VULNERABILITY: Arable clipping NEW ENTRY: No OWNER TYPE: Private CONTACT: Nick Croxson 07795 665645 TREND: DESIGNATION: Scheduled Monument LIST ENTRY NUMBER: I 015187 CONDITION: Scheduled Monument LIST ENTRY NUMBER: I 015187 DESIGNATION: Scheduled Monument LIST ENTRY NUMBER: I 015187 DESIGNATION: Scheduled Monument LIST ENTRY NUMBER: I 015187 DECINING PRINCIPAL VULNERABILITY: Arable clipping NEW ENTRY: No DESIGNATION: Scheduled Monument LIST ENTRY NUMBER: I 015187 DECINING PRINCIPAL VULNERABILITY: Arable ploughing NEW ENTRY: No	SITE NAME:	Bowl barrow 850 metres ESE of Hill Farm, Tarrant Keyneston				
problems Problems Animal burrowing - extensive New Entry: No OWNER TYPE: Private Buzbury Rings, Tarrant Keyneston / Tarrant Rawston / Langton Long Blandford Designation: Scheduled Monument LIST ENTRY NUMBER: I 002718 Extensive significant problems TREND: Declining RINICIPAL VULNERABILITY: Arable clipping New Entry: Mixed, multiple owners CONTACT: Nick Croxson 07795 665645 ITE NAME: Bowl barrow 600 metres south of Plantation Farm, Tarrant Launceston Designation: Scheduled Monument LIST ENTRY NUMBER: I 002718 Declining RINICIPAL VULNERABILITY: Arable clipping New Entry: No Declining RINICIPAL VULNERABILITY: Arable clipping New Entry: No Declining RINICIPAL VULNERABILITY: Arable clipping New Entry: No Devent Type: Private CONTACT: Nick Croxson 07795 665645 TREND: Declining RINICIPAL VULNERABILITY: No Devent Type: Private CONTACT: Nick Croxson 07795 665645 TREND: Declining RINICIPAL VULNERABILITY: No Designation: Scheduled Monument LIST ENTRY NUMBER: I 015187 Declining RINICIPAL VULNERABILITY: No New Entry: No	DESIGNATION:	Scheduled Monument	LIST ENTRY NUMBER:	1015182		
Private CONTACT: Nick Croxson 07795 665645 Buzbury Rings, Tarrant Keyneston / Tarrant Rawston / Langton Long Blandford Designation: Scheduled Monument LIST entry NUMBER: 1002718 CONDITION: Extensive significant problems TREND: Declining PRINCIPAL VULNERABILITY: Arable clipping NEW ENTRYP: No DOWNER TYPE: Bowl barrow 600 metres south of Plantation Farm, Tarrant Launceston DESIGNATION: Scheduled Monument LIST entry NUMBER: 1015190 CONDITION: Generally unsatisfactory with major localised problems PRINCIPAL VULNERABILITY: Arable clipping NEW ENTRYP: No DOWNER TYPE: Private CONTACT: Nick Croxson 07795 665645 Bowl barrow on The Cliff 680 metres east of Luton Farm, Tarrant Rawston DESIGNATION: Scheduled Monument LIST entry NUMBER: 1015187 CONTACT: District Nick Croxson 07795 665645 Bowl barrow on The Cliff 680 metres east of Luton Farm, Tarrant Rawston DESIGNATION: Scheduled Monument LIST entry NUMBER: 1015187 CONDITION: Designation: Scheduled Monument LIST entry NUMBER: 1015187 CONDITION: Scheduled Monument LIST entry NUMBER: 1015187 CONDITION: Scheduled Monument LIST entry NUMBER: 1015187 CONDITION: Extensive significant problems TREND: Declining PRINCIPAL VULNERABILITY: Arable ploughing NEW ENTRYP: No	CONDITION:		TREND:	Declining		
Buzbury Rings, Tarrant Keyneston / Tarrant Rawston / Langton Long Blandford Scheduled Monument LIST ENTRY NUMBER: 1002718 CONDITION: Extensive significant problems TREND: Declining PRINCIPAL VULNERABILITY: Arable clipping NEW ENTRYP: No OWNER TYPE: Bowl barrow 600 metres south of Plantation Farm, Tarrant Launceston DESIGNATION: Scheduled Monument LIST ENTRY NUMBER: 1015190 CONDITION: Generally unsatisfactory with major localised problems PRINCIPAL VULNERABILITY: Arable clipping NEW ENTRYP: No OWNER TYPE: Private CONTACT: Nick Croxson 07795 665645 Bowl barrow on The Cliff 680 metres east of Luton Farm, Tarrant Rawston DESIGNATION: Scheduled Monument LIST ENTRY NUMBER: 1015187 CONDITION: Scheduled Monument LIST ENTRY NUMBER: 1015187 CONDITION: Scheduled Monument LIST ENTRY NUMBER: 1015187 CONDITION: Extensive significant problems TREND: Declining PRINCIPAL VULNERABILITY: Arable ploughing NEW ENTRYP: No	PRINCIPAL VULNERABILITY:	Animal burrowing - extensive	NEW ENTRY?:	No		
Scheduled Monument Extensive significant problems TREND: Declining PRINCIPAL VULNERABILITY: Arable clipping Mixed, multiple owners Designation:	OWNER TYPE:	Private	CONTACT:	Nick Croxson 07795 665645		
Extensive significant problems TREND: Declining Arable clipping NEW ENTRY?: No Declining Mixed, multiple owners CONTACT: Nick Croxson 07795 665645 Bowl barrow 600 metres south of Plantation Farm, Tarrant Launceston DESIGNATION: Scheduled Monument CONDITION: Generally unsatisfactory with major localised problems PRINCIPAL VULNERABILITY: Arable clipping NEW ENTRY?: No Declining NEW ENTRY?: No Declining NEW ENTRY?: No Declining No Declining NEW ENTRY?: No Declining No Declining No Declining Private Declining No Declining	SITE NAME:	Buzbury Rings, Tarrant Keyneston / Tarrant Raw	ston / Langton Long	Blandford		
Arable clipping Mixed, multiple owners Bowl barrow 600 metres south of Plantation Farm, Tarrant Launceston Scheduled Monument UST ENTRY NUMBER: 1015190 CONDITION: Generally unsatisfactory with major localised problems RINCIPAL VULNERABILITY: Arable clipping NEW ENTRY?: No CONTACT: Nick Croxson 07795 665645 New ENTRY?: No Declining NEW ENTRY?: No CONTACT: Nick Croxson 07795 665645 Declining TREND: Declining NEW ENTRY?: No CONTACT: Nick Croxson 07795 665645 DESIGNATION: Scheduled Monument UST ENTRY NUMBER: 1015187 CONDITION: Scheduled Monument UST ENTRY NUMBER: 1015187 CONDITION: Extensive significant problems TREND: Declining NEW ENTRY?: No	DESIGNATION:	Scheduled Monument	LIST ENTRY NUMBER:	1002718		
Mixed, multiple owners CONTACT: Nick Croxson 07795 665645 Bowl barrow 600 metres south of Plantation Farm, Tarrant Launceston Designation: Scheduled Monument List entry number: 1015190 Generally unsatisfactory with major localised problems PRINCIPAL VULNERABILITY: Arable clipping New Entry?: No OWNER TYPE: Private CONTACT: Nick Croxson 07795 665645 Bowl barrow on The Cliff 680 metres east of Luton Farm, Tarrant Rawston Designation: Scheduled Monument List entry number: 1015187 CONDITION: Extensive significant problems TREND: Declining New Entry?: No	CONDITION:	Extensive significant problems	TREND:	Declining		
Bowl barrow 600 metres south of Plantation Farm, Tarrant Launceston DESIGNATION: Scheduled Monument LIST ENTRY NUMBER: 1015190 CONDITION: Generally unsatisfactory with major localised problems PRINCIPAL VULNERABILITY: Arable clipping NEW ENTRY?: No Declining Private CONTACT: Nick Croxson 07795 665645 SITE NAME: Bowl barrow on The Cliff 680 metres east of Luton Farm, Tarrant Rawston DESIGNATION: Scheduled Monument LIST ENTRY NUMBER: 1015187 CONDITION: Extensive significant problems TREND: Declining New ENTRY?: No	PRINCIPAL VULNERABILITY:	Arable clipping	NEW ENTRY?:	No		
Scheduled Monument Generally unsatisfactory with major localised problems PRINCIPAL VULNERABILITY: Arable clipping Private Bowl barrow on The Cliff 680 metres east of Luton Farm, Tarrant Rawston Scheduled Monument LIST ENTRY NUMBER: 1015190 Declining No No Nick Croxson 07795 665645 Designation: Scheduled Monument LIST ENTRY NUMBER: 1015187 CONDITION: Extensive significant problems PRINCIPAL VULNERABILITY: Arable ploughing NEW ENTRY?: No	OWNER TYPE:	Mixed, multiple owners	CONTACT:	Nick Croxson 07795 665645		
Generally unsatisfactory with major localised problems PRINCIPAL VULNERABILITY: Arable clipping Bowl barrow on The Cliff 680 metres east of Luton Farm, Tarrant Rawston Designation: Scheduled Monument Extensive significant problems PRINCIPAL VULNERABILITY: Arable ploughing TREND: Declining No Declining No No Nick Croxson 07795 665645 Nick Croxson 07795 665645 Declining No New Entry: No	SITE NAME:	Bowl barrow 600 metres south of Plantation Far	m, Tarrant Launcesto	on		
problems PRINCIPAL VULNERABILITY: Arable clipping NEW ENTRY?: No OWNER TYPE: Private CONTACT: Nick Croxson 07795 665645 SITE NAME: Bowl barrow on The Cliff 680 metres east of Luton Farm, Tarrant Rawston DESIGNATION: Scheduled Monument LIST ENTRY NUMBER: 1015187 CONDITION: Extensive significant problems TREND: Declining PRINCIPAL VULNERABILITY: No	DESIGNATION:	Scheduled Monument	LIST ENTRY NUMBER:	1015190		
Private Bowl barrow on The Cliff 680 metres east of Luton Farm, Tarrant Rawston Designation: Scheduled Monument Extensive significant problems PRINCIPAL VULNERABILITY: Arable ploughing CONTACT: Nick Croxson 07795 665645 Nick Croxson 07795 665645 Nick Croxson 07795 665645 Nick Croxson 07795 665645 Parm, Tarrant Rawston LIST ENTRY NUMBER: 1015187 TREND: Declining NEW ENTRY?: No	CONDITION:		TREND:	Declining		
Bowl barrow on The Cliff 680 metres east of Luton Farm, Tarrant Rawston Scheduled Monument LIST ENTRY NUMBER: 1015187 CONDITION: Extensive significant problems TREND: Declining PRINCIPAL VULNERABILITY: New ENTRY?: No	PRINCIPAL VULNERABILITY:	Arable clipping	NEW ENTRY?:	No		
DESIGNATION: Scheduled Monument LIST ENTRY NUMBER: 1015187 CONDITION: Extensive significant problems TREND: Declining PRINCIPAL VULNERABILITY: Arable ploughing NEW ENTRY?: No	OWNER TYPE:	Private	CONTACT:	Nick Croxson 07795 665645		
Extensive significant problems PRINCIPAL VULNERABILITY: Arable ploughing TREND: Declining No No	SITE NAME:	Bowl barrow on The Cliff 680 metres east of Lu	on Farm, Tarrant Ra	wston		
PRINCIPAL VULNERABILITY: Arable ploughing NEW ENTRY?: No	DESIGNATION:	Scheduled Monument	LIST ENTRY NUMBER:	1015187		
PRINCIPAL VULNERABILITY: Arable ploughing NEW ENTRY?: No	CONDITION:	Extensive significant problems	TREND:	Declining		
· · · ·	PRINCIPAL VULNERABILITY:	Arable ploughing	NEW ENTRY?:	No		
	OWNER TYPE:	, , ,	CONTACT:	Nick Croxson 07795 665645		

Immediate risk of further rapid deterioration or loss of fabric; no

B Immediate risk of further rapid deterioration or loss of fabric; solution agreed but not yet implemented.

C Slow decay; no solution agreed.

D Slow decay; solution agreed but F not yet implemented.

E Under repair or in fair to good repair, but no user identified; or under threat of vacancy with no obvious new user (applicable only to buildings capable of beneficial use) use).

Repair scheme in progress and (where applicable) end use or user identified; or functionally redundant buildings with new use agreed but not yet implemented.

NOTE Last year's priority category is shown in brackets (otherwise, New Entry is noted).

ABBREVIATIONS

SITE NAME:	Bowl barrow on The Cliff 680 metres NNW of Sm	nith's Cottages, Tar	rant Rawston
DESIGNATION:	Scheduled Monument	LIST ENTRY NUMBER:	1015186
CONDITION:	Extensive significant problems	TREND:	Declining
PRINCIPAL VULNERABILITY:	Arable ploughing	NEW ENTRY?:	No
OWNER TYPE:	Commercial company	CONTACT:	Nick Croxson 07795 665645
SITE NAME:	Long barrow and two bowl barrows 140 metres no	orth west of Dorm	y House, Tarrant Rawston
DESIGNATION:	Scheduled Monument	LIST ENTRY NUMBER:	1014572
CONDITION:	Generally unsatisfactory with major localised problems	TREND:	Declining
PRINCIPAL VULNERABILITY:	Scrub/tree growth	NEW ENTRY?:	No
OWNER TYPE:	Commercial company	CONTACT:	Nick Croxson 07795 665645
SITE NAME:	Roman enclosure on Keyneston Down, Tarrant Ra	wston	
DESIGNATION:	Scheduled Monument	LIST ENTRY NUMBER:	1002373
CONDITION:	Extensive significant problems	TREND:	Declining
PRINCIPAL VULNERABILITY:	Arable ploughing	NEW ENTRY?:	No
OWNER TYPE:	Commercial company	CONTACT:	Nick Croxson 07795 665645
SITE NAME:	Bowl barrow 150 metres north east of Dunbury, Winterborne Houghton		
DESIGNATION:	Scheduled Monument	LIST ENTRY NUMBER:	1014758
CONDITION:	Generally unsatisfactory with major localised problems	TREND:	Declining
PRINCIPAL VULNERABILITY:	Scrub/tree growth	NEW ENTRY?:	No
OWNER TYPE:	Private	CONTACT:	Nick Croxson 07795 66564
SITE NAME:	Bowl barrow 500 metres south of West Down Bar	rn, Winterborne K	ingston
DESIGNATION:	Scheduled Monument	LIST ENTRY NUMBER:	1020986
CONDITION:	Generally satisfactory but with significant localised problems	TREND:	Declining
PRINCIPAL VULNERABILITY:	Arable ploughing	NEW ENTRY?:	No
OWNER TYPE:	Private	CONTACT:	Nick Croxson 07795 665645
SITE NAME:	Bowl barrow 900 metres north west of Pond Dow	n Buildings, Winter	rborne Stickland
DESIGNATION:	Scheduled Monument	LIST ENTRY NUMBER:	1013749
CONDITION:	Generally unsatisfactory with major localised problems	TREND:	Declining
PRINCIPAL VULNERABILITY:	Arable clipping	NEW ENTRY?:	No
OWNER TYPE:	Unknown	CONTACT:	Nick Croxson 07795 665645
SITE NAME:	Bowl barrow 25 metres south of Whitechurch Hill	Barn, Winterborn	e Whitechurch
DESIGNATION:	Scheduled Monument	LIST ENTRY NUMBER:	1013788
CONDITION:	Extensive significant problems	TREND:	Declining
PRINCIPAL VULNERABILITY:	Arable ploughing	NEW ENTRY?:	No
OWNER TYPE:	Private	CONTACT:	Nick Croxson 07795 665645

- Immediate risk of further rapid deterioration or loss of fabric; no
- B Immediate risk of further rapid deterioration or loss of fabric; solution agreed but not yet implemented.

 C Slow decay; no solution agreed.

- D Slow decay; solution agreed but not yet implemented.

 E Under repair or in fair to good repair, but no user identified; or under threat of vacancy with no obvious new user (applicable only to buildings capable of beneficial use) use).

Repair scheme in progress and (where applicable) end use or user identified; or functionally redundant buildings with new use agreed but not yet implemented.

NOTE Last year's priority category is shown in brackets (otherwise, New Entry is noted).

ABBREVIATIONS

SITE NAME:	Milling House, West Farm, Winterborne Whitechurch		
DESIGNATION:	Scheduled Monument, LB grade II	LIST ENTRY NUMBER:	1002396
CONDITION:	Generally satisfactory but with significant localised problems	TREND:	Declining
PRINCIPAL VULNERABILITY:	Deterioration - in need of management	NEW ENTRY?:	No
OWNER TYPE:	Commercial company, multiple owners	CONTACT:	Nick Croxson 07795 665645
SITE NAME:	Bowl barrow 120 metres south of the southern ex / Bere Regis	tent of Horse Clos	e Plantation, Winterborne Whitechur
DESIGNATION:	Scheduled Monument	LIST ENTRY NUMBER:	1015387
CONDITION:	Generally unsatisfactory with major localised problems	TREND:	Declining
PRINCIPAL VULNERABILITY:	Arable clipping	NEW ENTRY?:	No
OWNER TYPE:	Private	CONTACT:	Nick Croxson 07795 665645
SITE NAME:	Bul Barrow, 750 metres east of Rawlsbury Camp, \	Voolland	
DESIGNATION:	Scheduled Monument	LIST ENTRY NUMBER:	1013787
CONDITION:	Generally unsatisfactory with major localised problems	TREND:	Declining
PRINCIPAL VULNERABILITY:	Scrub/tree growth	NEW ENTRY?:	No
OWNER TYPE:	Commercial company	CONTACT:	Nick Croxson 07795 665645
SITE NAME:	Blandford Forum, North Dorset		
DESIGNATION:	Conservation Area	NEW ENTRY?:	No
CONDITION:	Very bad	TREND:	Deteriorating
VULNERABILITY:	Low	CONTACT:	Kevin Morris (LPA) 01258 484276
SITE NAME:	Gillingham, North Dorset		
DESIGNATION:	Conservation Area	NEW ENTRY?:	No
CONDITION:	Very bad	TREND:	Deteriorating
VULNERABILITY:	Low	CONTACT:	Kevin Morris (LPA) 01258 484276
SITE NAME:	Sturminster Newton, North Dorset		
DESIGNATION:	Conservation Area	NEW ENTRY?:	Yes
CONDITION:	Very bad	TREND:	Deteriorating
VULNERABILITY:	Medium	CONTACT:	Kevin Morris (LPA) 01258 484276

PURBECK



SITE NAME:	North Lodges, Lulworth Castle, Coombe Keynes
DESIGNATION:	Scheduled Monument and Listed Building grade II*, part in RPG grade II
CONDITION:	Poor
OCCUPANCY:	Vacant/not in use
PRIORITY CATEGORY:	C (C)
OWNER TYPE:	Private
LIST ENTRY NUMBER:	1016685 and 1323333

Ornamental gate lodges and gateway to Lulworth Castle, 1785. The lodges and gates are stable but the flank walls and mock-fortifications are in poor condition. A bid for Natural England Countrysidel Stewardship funding (July 2015) was unsuccessful and the estate is exploring other possible funding for the repair of the lodges.

Contact: Jacqueline Martinez 0117 975 2232

PRIORITY CATEGORIES

- Immediate risk of further rapid deterioration or loss of fabric; no
- solution agreed. Immediate risk of further rapid deterioration or loss of fabric; solution agreed but not yet implemented.
- C Slow decay; no solution agreed.
- D Slow decay; solution agreed but not yet implemented.

 E Under repair or in fair to good repair, but no user identified; or under threat of vacancy with no obvious new user (applicable only to buildings capable of beneficial
 - Repair scheme in progress and (where applicable) end use or user identified; or functionally redundant buildings with new use agreed but not yet implemented.

Last year's priority category is shown in brackets (otherwise, New Entry is noted).

ABBREVIATIONS Conservation Area Listed Building Local Planning Authority National Park LPA NP RPG SM Registered Park and Garden Scheduled Monument UA Unitary Authority WHS World Heritage Site

OWNER TYPE:

LIST ENTRY NUMBER:



© Historic England

SITE NAME:	Royal Naval Cordite Factory at Holton Heath, Wareham St. Martin
DESIGNATION:	Scheduled Monument, LB grade II
CONDITION:	Very bad
OCCUPANCY:	Vacant/not in use
PRIORITY CATEGORY:	A (New entry)

Mixed, multiple owners

The cordite factory was built in 1916, and continued to produce explosives until 1945. It covers a large area of land, with lots of small workshops surrounded by earth banks, to contain any accidental blasts. A large number of individual buildings and structures still remain, now in varying degrees of collapse, and a programme of works to identify and repair the most significant of these is urgently needed. Much of the site is within a nature reserve and only open to the public by prior arrangement.

Contact: Katy Hoskyn 0117 975 1311

	December 1 and 1 and 1

SITE NAME: Bindon Abbey (site), Wool Scheduled Monument, LB grade DESIGNATION: CONDITION: Very bad OCCUPANCY: N/A PRIORITY CATEGORY: A (New entry - re-assessed) OWNER TYPE: Private

1019151

Bindon Abbey was founded as a Cistercian monastic house in 1172 and converted to a fine house in 1539 following the Dissolution. Much of the building was burnt down during the English Civil War but some of the structure survives as a standing ruin of up to 7 metres high. The tallest part, once the outer wall of the monastic church, is now supported by scaffolding. The masonry is very precarious and has suffered several recent falls of stone. Consolidation of the site is urgently needed and Historic England is working with the estate to shape a repair scheme.

LIST ENTRY NUMBER: 1002703 Contact: Katy Hoskyn 0117 975 1311 © Historic England

SITE NAME:	The Double Barrow, a bowl barrow in Kite Hill Affpuddle	Plantation 250 metres	s south east of Roger's Hill Cottages,
DESIGNATION:	Scheduled Monument	LIST ENTRY NUMBER:	1015900
CONDITION:	Generally unsatisfactory with major localised problems	TREND:	Declining
PRINCIPAL VULNERABILITY:	Forestry	NEW ENTRY?:	No
OWNER TYPE:	Commercial company	CONTACT:	Katy Hoskyn 0117 975 1311
SITE NAME:	Bowl barrow on Worgret Heath, 320 metres north west of High Tor, Arne		
DESIGNATION:	Scheduled Monument	LIST ENTRY NUMBER:	1018190
CONDITION:	Extensive significant problems	TREND:	Declining
PRINCIPAL VULNERABILITY:	Animal burrowing - extensive	NEW ENTRY?:	No
OWNER TYPE:	Private	CONTACT:	Katy Hoskyn 0117 975 1311
SITE NAME:	Bowl barrow 515 metres south of the southern	extent of Horse Clos	e Plantation, Bere Regis
DESIGNATION:	Scheduled Monument	LIST ENTRY NUMBER:	1015386
CONDITION:	Extensive significant problems	TREND:	Declining
PRINCIPAL VULNERABILITY:	Arable ploughing	NEW ENTRY?:	No
OWNER TYPE:	Private	CONTACT:	Katy Hoskyn 0117 975 1311
SITE NAME:	Bowl barrow 590 metres north east of Bere Do	wn Farm, Bere Regis	
DESIGNATION:	Scheduled Monument	LIST ENTRY NUMBER:	1015378
CONDITION:	Extensive significant problems	TREND:	Declining
PRINCIPAL VULNERABILITY:	Arable ploughing	NEW ENTRY?:	No
OWNER TYPE:	Private	CONTACT:	Katy Hoskyn 0117 975 1311

PRIORITY CATEGORIES

- Immediate risk of further rapid deterioration or loss of fabric; no
- solution agreed. Immediate risk of further rapid deterioration or loss of fabric; solution agreed but not yet implemented.
- C Slow decay; no solution agreed.
- Slow decay; solution agreed but F not yet implemented.
- Under repair or in fair to good repair, but no user identified; or under threat of vacancy with no obvious new user (applicable only to buildings capable of beneficial
- Repair scheme in progress and (where applicable) end use or user identified; or functionally redundant buildings with new use agreed but not yet implemented.

Last year's priority category is shown in brackets (otherwise. New Entry is noted).

ABBREVIATIONS

Conservation Area Listed Building Local Planning Authority National Park I PA ΝP Registered Park and Garden Scheduled Monument RPG Unitary Authority World Heritage Site

Scheduled Monument is THETE TRANSPORT 1015365 CONDITION Generally unsatisfactory with major localised problems RECEASE VALUE PRABELLY: Animal burrowing - extensive NEW WATER: No CONTRACT: Government or agency CONTRACT: Katy Hoskyn 0117 975 131 TECHNIC: Bowl barrow 790 metres north east of Haywards Farm, Bere Regis BERGERALLIUS Scheduled Monument TECH: Declining NEW WATER THE DECINITION Extensive significant problems TECH: RECONTRACT: Katy Hoskyn 0117 975 131 TECHNIC: Private CONTRACT: Katy Hoskyn 0117 975 131 TECHNIC: CONTRACT: CONTRACT: CONTRACT: Katy Hoskyn 0117 975 131 TECHNIC: CONTRACT: CONTRACT: Contractive Private CONTRACT: CONTRACT: Contractive Private CONTRACT: CONTRACT: Contractive Private CONTRACT: Contractive Pr	HERITAGE AT RISK 2016 / SOU			
Generally unsatisfactory with major localised problems RINCIPAL MUNICIPAL DISTRICT Animal burrowing - extensive NOW DATAYS: No Now DATAYS: Animal burrowing - extensive NOW DATAYS: No CONTACT: Katy Hoskyn 0117 975 131 171 171 171 171 171 171 171 171 171	SITE NAME:			1015375
problems problems problems problems problems problems problems problems problems Animal burrowing - extensive Construct:	DESIGNATION:		LIST ENTRY NUMBER:	1015365
REVENUE TYPE Government or agency CONTACT: Katy Hoskyn 0117 975 131 INTENDED. Bowl barrow 790 metres north east of Haywards Farm, Bere Regis (1953ANTON). Scheduled Monument (1975 TATE) Declining (1975 TATE). Declining (1975 TATE) Declining (1975 TATE). No (1975 TATE) Declining (1975 TATE). Declining (1975	CONDITION:		TREND:	Declining
Bowl barrow 790 metres north east of Haywards Farm, Bere Regis BERICHANICION Scheduled Monument UST INITER NUMBER 1015330 Declining RINCIPRA UNDERSEUTY: Arabie ploughing NEW DATATE: No Private CONTACT: Katy Hoskyn 0117 975 131 FIRANSI: Bowl barrow on Warren Heath, 350 metres south west of Warren House, Bere Regis BOWL BATTON: Scheduled Monument UST ENTRY NUMBER: 1019367 CONTACT: Katy Hoskyn 0117 975 131 FIRANSI: Bowl barrow on Warren Heath, 350 metres south west of Warren House, Bere Regis BEGIONATION: Scheduled Monument UST ENTRY NUMBER: 1019367 CONTACT: Katy Hoskyn 0117 975 131 FIRANSI: CONTACT: Katy Hoskyn 0117 975 131 FIRANSI: Four bowl barrows 240 metres east of Oak Cottage, Bere Regis ESSIGNATION: Scheduled Monument UST ENTRY NUMBER: 1015369 Generally unsatisfactory with major localised problems SIRICIPA WAINSRABILITY: Forestry Now MENTATE: No Decilning SIRICIPA WAINSRABILITY: Forestry Now Firansi: No CONTACT: Katy Hoskyn 0117 975 131 FIRANSI: Private CONTACT: Katy Hoskyn 0117 975 131 FIRANSI: Private UST ENTRY NUMBER: 1015329 ENTRANSIC DATE OF THE NUMBER: 1015323 ENT	PRINCIPAL VULNERABILITY:	Animal burrowing - extensive	NEW ENTRY?:	No
REMONATION Extensive significant problems TRADE Declining National Problems TRADE Declining National Problems No Declining National Problems No Declining National Problems No Declining National Private CONTACT: Katy Hoskyn 0117 975 131 (2015) (201	OWNER TYPE:	Government or agency	CONTACT:	Katy Hoskyn 0117 975 1311
Extensive significant problems Private Contract: Katy Hoskyn 0117 975 131 FERNAME: Bowl barrow on Warren Heath, 350 metres south west of Warren House, Bere Regis Bisconation: Scheduled Monument Interview No Contract: Katy Hoskyn 0117 975 131 Extensive significant problems Private Uniform No Commercial company Contract: Katy Hoskyn 0117 975 131 FERNAME: Four bowl barrows 240 metres east of Oak Cottage, Bere Regis Estimation: Scheduled Monument Uniform No Commercial company Contract: Katy Hoskyn 0117 975 131 FERNAME: Four bowl barrows 240 metres east of Oak Cottage, Bere Regis Estimation: Scheduled Monument Uniform No Contract: Katy Hoskyn 0117 975 131 FERNAME: Forestry No F	SITE NAME:	Bowl barrow 790 metres north east of Hayward	ls Farm, Bere Regis	
RENCIPAL VALIABRABILITY: Arable ploughing NEW ENTRY: No CONTACT: Katy Hoskyn 0117 975 131 METERAME: Bowl barrow on Warren Heath, 350 metres south west of Warren House, Bere Regis BESCHARTONE Scheduled Monument Late NEW NAMES: 1019367 DUNKNOWN Extensive significant problems TREND. Unknown RENCIPAL VALIABRE PLOUGhing NEW ENTRY: No CONTACT: Katy Hoskyn 0117 975 131 METERAME: Four bowl barrows 240 metres east of Oak Cottage, Bere Regis RESCHARTONE Scheduled Monument LIST ENTRY NAMES: 1015369 Declining Problems Problems Private Contact: Katy Hoskyn 0117 975 131 METERAME: Four bowl barrows 240 metres east of Oak Cottage, Bere Regis RESCHARTONE Scheduled Monument LIST ENTRY NAMES: 1015369 Declining Problems Private Contact: Katy Hoskyn 0117 975 131 METERAME: Declining Problems RENCIPAL VALUESABELITY: Forestry NEW ENTRY: No CONTACT: Katy Hoskyn 0117 975 131 METERAME: Long barrow on Bere Down, 1100 metres north east of Roke Barn, Bere Regis RESCHARTONE Scheduled Monument LIST ENTRY NAMES: 1015329 Declining NEW ENTRY: No CONTACT: Katy Hoskyn 0117 975 131 METERAME: Long barrow on Bere Down, 1100 metres north east of Roke Barn, Bere Regis RESCHARTONE Scheduled Monument LIST ENTRY NAMES: No CONTACT: Katy Hoskyn 0117 975 131 METERAME: Arable ploughing New ENTRY: No CONTACT: Katy Hoskyn 0117 975 131 METERAME: The End Barrow, a bowl barrow 320 metres south west of White House, Bere Regis RESCHARTONE Scheduled Monument LIST ENTRY NAMES: No CONTACT: Katy Hoskyn 0117 975 131 METERAME: The End Barrow, a bowl barrow 320 metres south west of White House, Bere Regis RESCHARTONE Scheduled Monument LIST ENTRY NAMES: No Declining NEW ENTRY: No CONTACT: Katy Hoskyn 0117 975 131 METERAME: Three bowl barrows 230 metres south west of Haywards Farm, Bere Regis RESCHARTONE Scheduled Monument LIST ENTRY NAMES: No Declining NEW ENTRY: No CONTACT: Katy Hoskyn 0117 975 131 METERAME: Three bowl barrows 230 metres south west of Haywards Farm, Bere Regis RESCHARTONE Scheduled Monument LIST ENTRY NAMES: No Declining NAMES TITLE RANGE: Declining NAMES	DESIGNATION:	Scheduled Monument	LIST ENTRY NUMBER:	1015330
DEVINER TYPE: Private Bowl barrow on Warren Heath, 350 metres south west of Warren House, Bere Regis DESIGNATION Scheduled Monument Scheduled Monument Scheduled Monument DISTENSIFY: Arable ploughing New ENTRY: Commercial company CONTACT: Katy Hoskyn 0117 975 131 TREND: Unknown New ENTRY: No Commercial company CONTACT: Katy Hoskyn 0117 975 131 TREND: Commercial company CONTACT: Katy Hoskyn 0117 975 131 TREND: Declining Declining NEW ENTRY: No CONTACT: Katy Hoskyn 0117 975 131 TREND: Declining NEW ENTRY: No CONTACT: Katy Hoskyn 0117 975 131 TREND: Declining NEW ENTRY: No CONTACT: Katy Hoskyn 0117 975 131 TREND: Declining NEW ENTRY: No CONTACT: Katy Hoskyn 0117 975 131 TREND: Declining NEW ENTRY: No CONTACT: Katy Hoskyn 0117 975 131 TREND: Declining NEW ENTRY: No CONTACT: Katy Hoskyn 0117 975 131 TREND: Declining NEW ENTRY: No CONTACT: Katy Hoskyn 0117 975 131 TREND: Declining NEW ENTRY: No CONTACT: Katy Hoskyn 0117 975 131 TREND: Declining TREND: Declining NEW ENTRY: No CONTACT: Katy Hoskyn 0117 975 131 TREND: Declining TREND: Declining NEW ENTRY: No CONTACT: Katy Hoskyn 0117 975 131 TREND: Declining NEW ENTRY: No CONTACT: CONTACT: Katy Hoskyn 0117 975 131 TREND: Declining NEW ENTRY: No CONTACT: CONTACT: Katy Hoskyn 0117 975 131 TREND: Declining NEW ENTRY: No CONTACT: CONTACT: Katy Hoskyn 0117 975 131 TREND: Declining NEW ENTRY: No CONTACT: CONTACT: Compension TREND: Declining NEW ENTRY: No CONTACT: Compension TREND: Declining CONDITION:	Extensive significant problems	TREND:	Declining	
Bowl barrow on Warren Heath, 350 metres south west of Warren House, Bere Regis Scheduled Monument Extensive significant problems TREND: Unknown RINCIPAL YULNERABILITY: Arable ploughing NEW ENTRY: No COMMERCIAL COMMERCIAL COMMER	PRINCIPAL VULNERABILITY:	Arable ploughing	NEW ENTRY?:	No
ESSIGNATION: Scheduled Monument LEST ENTRY NUMBER: 1019367 EXCENDITION: Extensive significant problems TILEND: Unknown RENEMBRY NO CONTACT: Katy Hoskyn 0117 975 131 TITE NAME: Four bowl barrows 240 metres east of Oak Cottage, Bere Regis ESSIGNATION: Scheduled Monument CONDITION: Generally unsatisfactory with major localised problems RENORMENTED: Private CONTACT: Katy Hoskyn 0117 975 131 TITE NAME: Four bowl barrows 240 metres east of Oak Cottage, Bere Regis ESSIGNATION: Scheduled Monument CONTACT: Katy Hoskyn 0117 975 131 TITE NAME: Long barrow on Bere Down, 1100 metres north east of Roke Barn, Bere Regis ESSIGNATION: Scheduled Monument LIST ENTRY NUMBER: 1015329 EXTENSIVE Declining RENORMENTED: Declining RENORMENTED: Declining RENORMENTED: No Declining TITE NAME: Long barrow on Bere Down, 1100 metres north east of Roke Barn, Bere Regis ESSIGNATION: Scheduled Monument LIST ENTRY NUMBER: 1015329 TITE NAME: Private CONTACT: Katy Hoskyn 0117 975 131 TITE NAME: The End Barrow, a bowl barrow 320 metres south west of White House, Bere Regis ESSIGNATION: Scheduled Monument LIST ENTRY NUMBER: 1017462 CONDITION: Scheduled Monument Declining RENORMENTED: No OWNER TYPE: No CONTACT: Katy Hoskyn 0117 975 131 TIE NAME: The End Barrow, a bowl barrow 320 metres south west of White House, Bere Regis ESSIGNATION: Scheduled Monument LIST ENTRY NUMBER: 1017462 CONDITION: Scheduled Monument ESSIGNATION: Scheduled Monument ESSIGNATION: No OWNER TYPE: Private CONTACT: Katy Hoskyn 0117 975 131 TIE NAME: Three bowl barrows 230 metres south west of Haywards Farm, Bere Regis ESSIGNATION: Scheduled Monument LIST ENTRY NUMBER: 1015333 Declining RENORMENTED: Declining RENORMENTED: No OWNER TYPE: Private CONTACT: Katy Hoskyn 0117 975 131 TIE NAME: Three bowl barrows and a bowl barrow, 200 metres north east of Haywards Farm, Bere Regis ESSIGNATION: Scheduled Monument LIST ENTRY NUMBER: 1015332 Declining RENORMENTED: No OWNER T	OWNER TYPE:	Private	CONTACT:	Katy Hoskyn 0117 975 1311
Extensive significant problems RINGPAL VULNERABULTY: Arable ploughing NEW ENTRY: No OWNER TYPE: Commercial company CONTACT: Katy Hoskyn 0117 975 131 TENAME Four bowl barrows 240 metres east of Oak Cottage, Bere Regis RESIGNATION: Scheduled Monument LEST ENTRY NUMBER: 1015369 Generally unsatisfactory with major localised problems RINGPAL VULNERABULTY: Forestry NEW ENTRY: No OWNER TYPE: Private CONTACT: Katy Hoskyn 0117 975 131 TENAME: Long barrow on Bere Down, 1100 metres north east of Roke Barn, Bere Regis RESIGNATION: Scheduled Monument LIST ENTRY NUMBER: 1015329 TENAME: Long barrow on Bere Down, 1100 metres north east of Roke Barn, Bere Regis RESIGNATION: Scheduled Monument LIST ENTRY NUMBER: 1015329 TENAME: RINGPAL VULNERABULTY: Arable ploughing NEW ENTRY: No OWNER TYPE: Private CONTACT: Katy Hoskyn 0117 975 131 TENAME The End Barrow, a bowl barrow 320 metres south west of White House, Bere Regis RESIGNATION: Scheduled Monument LIST ENTRY NUMBER: 1017462 CONDITION: Generally unsatisfactory with major localised problems Scheduled Monument LIST ENTRY NUMBER: 1017462 CONDITION: Generally unsatisfactory with major localised problems RESIGNATION: Scheduled Monument LIST ENTRY NUMBER: 1017462 CONTACT: Katy Hoskyn 0117 975 131 TENAME Three bowl barrows 230 metres south west of Haywards Farm, Bere Regis RESIGNATION: Scheduled Monument LIST ENTRY NUMBER: 1015333 CONDITION: Extensive significant problems REVENUMERABULTY: Arable ploughing NEW ENTRY: No OWNER TYPE: Private CONTACT: Katy Hoskyn 0117 975 131 TENAME Three bowl barrows 230 metres south west of Haywards Farm, Bere Regis RESIGNATION: Scheduled Monument LIST ENTRY NUMBER: 1015333 CONDITION: Extensive significant problems REVENUMERABULTY: No OWNER TYPE: Private CONTACT: Katy Hoskyn 0117 975 131 TENAME Three bowl barrows and a bowl barrow, 200 metres north east of Haywards Farm, Bere Regis RESIGNATION: Scheduled Monument LIST ENTRY NUMBER: 1015332 CONDITION: Extensive significant problems REVENUMERABULTY: No	SITE NAME:	Bowl barrow on Warren Heath, 350 metres sou	uth west of Warren H	ouse, Bere Regis
Arable ploughing NEW ENTRY: No WINER TYPE: Commercial company CONTACT: Katy Hoskyn 0117 975 131 TITE NAME: Four bowl barrows 240 metres east of Oak Cottage, Bere Regis SISSENATION: Scheduled Monument LIST INTRY NUMBER: 1015369 CONDITION: Generally unsatisfactory with major localised problems RINCHIPAL VULNERABILITY: Forestry New ENTRY: No WINER TYPE: No WINER TYPE: Long barrow on Bere Down, 1100 metres north east of Roke Barn, Bere Regis SEGIONATION: Scheduled Monument LIST ENTRY NUMBER: 1015329 CONTACT: Katy Hoskyn 0117 975 131 TIE NAME: Long barrow on Bere Down, 1100 metres north east of Roke Barn, Bere Regis SEGIONATION: Scheduled Monument LIST ENTRY NUMBER: 1015329 CONDITION: Extensive significant problems TREND: Declining RINCHEAL VULNERABILITY: Arable ploughing NEW ENTRY: No WINER TYPE: Private CONTACT: Katy Hoskyn 0117 975 131 TIE NAME: The End Barrow, a bowl barrow 320 metres south west of White House, Bere Regis SEGIONATION: Scheduled Monument LIST ENTRY NUMBER: 1017462 CONDITION: Generally unsatisfactory with major localised problems RINCHEAL VULNERABILITY: Arable clipping NEW ENTRY: No CONTACT: Katy Hoskyn 0117 975 131 TIE NAME: There bowl barrows 230 metres south west of Haywards Farm, Bere Regis SCHEDION: Scheduled Monument LIST ENTRY NUMBER: 1015333 TIE NAME: Three bowl barrows 230 metres south west of Haywards Farm, Bere Regis SCHEDION: Extensive significant problems RINCHEAL VULNERABILITY: No WINER TYPE: Private CONTACT: Katy Hoskyn 0117 975 131 TIE NAME: Three bowl barrows and a bowl barrow, 200 metres north east of Haywards Farm, Bere Regis SESSIONATION: Scheduled Monument LIST ENTRY NUMBER: 1015332 CONDITION: Extensive significant problems TIEND: Declining NEW ENTRY: Number: 1015332 CONDITION: Extensive significant problems TIEND: Declining NEW ENTRY: Number: 1015332 CONDITION: Extensive significant problems TIEND: Declining NEW ENTRY: Number: 1015332	DESIGNATION:	Scheduled Monument	LIST ENTRY NUMBER:	1019367
CONTACT: Katy Hoskyn 0117 975 131 Four bowl barrows 240 metres east of Oak Cottage, Bere Regis Scheduled Monument Generally unsatisfactory with major localised problems RINCIPAL VULNERABILITY: Forestry Private CONTACT: Katy Hoskyn 0117 975 131 TITE NAME: Long barrow on Bere Down, 1100 metres north east of Roke Barn, Bere Regis BESIGNATION: Scheduled Monument LIST ENTRY NUMBER: 1015329 CONDITION: Extensive significant problems TREND: Declining RINCIPAL VULNERABILITY: A rable ploughing The End Barrow, a bowl barrow 320 metres south west of White House, Bere Regis Scheduled Monument LIST ENTRY NUMBER: 1017462 CONTACT: Katy Hoskyn 0117 975 131 The End Barrow, a bowl barrow 320 metres south west of White House, Bere Regis Scheduled Monument LIST ENTRY NUMBER: 1017462 Generally unsatisfactory with major localised problems RINCIPAL VULNERABILITY: A rable clipping NEW ENTRYD: No Declining RINCIPAL VULNERABILITY: A rable clipping NEW ENTRYD: No Declining RINCIPAL VULNERABILITY: A rable ploughing NEW ENTRYD: No Declining RINCIPAL VULNERABILITY: A rable ploughing NEW ENTRYD: No Declining RINCIPAL VULNERABILITY: A rable ploughing NEW ENTRYD: No Declining RINCIPAL VULNERABILITY: A rable ploughing NEW ENTRYD: No Declining RINCIPAL VULNERABILITY: A rable ploughing NEW ENTRYD: No Declining RINCIPAL VULNERABILITY: A rable ploughing NEW ENTRYD: No Declining RINCIPAL VULNERABILITY: A rable ploughing NEW ENTRYD: No Declining RINCIPAL VULNERABILITY: A rable ploughing NEW ENTRYD: No Declining RINCIPAL VULNERABILITY: A rable ploughing NEW ENTRYD: No Declining RINCIPAL VULNERABILITY: A rable ploughing NEW ENTRYD: No Declining RINCIPAL VULNERABILITY: A rable ploughing NEW ENTRYD: No Declining RINCIPAL VULNERABILITY: A rable ploughing NEW ENTRYD: No	CONDITION:	Extensive significant problems	TREND:	Unknown
Four bowl barrows 240 metres east of Oak Cottage, Bere Regis Scheduled Monument Generally unsatisfactory with major localised problems RINCIPAL VULNERABILITY: Forestry NEW ENTRY: No CONTACT: Katy Hoskyn 0117 975 131 THE NAME: Long barrow on Bere Down, 1100 metres north east of Roke Barn, Bere Regis SESGNATION: Scheduled Monument LIST ENTRY NUMBER: 1015329 CONDITION: Extensive significant problems TREND: Declining RINCIPAL VULNERABILITY: Arable ploughing THE NAME: The End Barrow, a bowl barrow 320 metres south west of White House, Bere Regis SESGNATION: Scheduled Monument LIST ENTRY NUMBER: 1017462 CONTACT: Katy Hoskyn 0117 975 131 THE NAME: The End Barrow, a bowl barrow 320 metres south west of White House, Bere Regis SESGNATION: Scheduled Monument LIST ENTRY NUMBER: 1017462 CONDITION: Generally unsatisfactory with major localised problems RINCIPAL VULNERABILITY: Arable clipping NEW ENTRYP: No CONTACT: Katy Hoskyn 0117 975 131 THE NAME: Three bowl barrows 230 metres south west of Haywards Farm, Bere Regis SESGNATION: Scheduled Monument LIST ENTRY NUMBER: 1015333 THE NAME: Three bowl barrows 230 metres south west of Haywards Farm, Bere Regis SESGNATION: Scheduled Monument LIST ENTRY NUMBER: 1015333 THE NAME: Three bowl barrows 230 metres south west of Haywards Farm, Bere Regis SESGNATION: Scheduled Monument LIST ENTRY NUMBER: 1015333 THE NAME: Three bowl barrows 230 metres south west of Haywards Farm, Bere Regis SESGNATION: Scheduled Monument LIST ENTRY NUMBER: 1015333 THE NAME: Two bell barrows and a bowl barrow, 200 metres north east of Haywards Farm, Bere Regis SESGNATION: Scheduled Monument LIST ENTRY NUMBER: 1015332 CONDITION: Extensive significant problems TREND: Declining RINCIPAL VULNERABILITY: Arable ploughing NEW ENTRYP: No Declining RINCIPAL VULNERABILITY: Arable ploughing NEW ENTRYP: No Declining RINCIPAL VULNERABILITY: Arable ploughing NEW ENTRYP: No	PRINCIPAL VULNERABILITY:	Arable ploughing	NEW ENTRY?:	No
Scheduled Monument UST ENTRY NUMBER 1015369 CONDITION: Generally unsatisfactory with major localised problems RINCIPAL VULNERABILITY: Forestry NEW ENTRYP: No Declining RINCIPAL VULNERABILITY: Forestry NEW ENTRYP: No DWNER TYPE: Private CONTACT: Katy Hoskyn 0117 975 131 ITE NAME: Long barrow on Bere Down, 1100 metres north east of Roke Barn, Bere Regis SESIGNATION: Scheduled Monument UST ENTRY NUMBER: 1015329 CONDITION: Extensive significant problems TRIND: Declining RINCIPAL VULNERABILITY: Arable ploughing NEW ENTRYP: No DWNER TYPE: Private CONTACT: Katy Hoskyn 0117 975 131 ITE NAME: The End Barrow, a bowl barrow 320 metres south west of White House, Bere Regis SESIGNATION: Scheduled Monument UST ENTRY NUMBER: 1017462 CONDITION: Generally unsatisfactory with major localised problems RINCIPAL VULNERABILITY: Arable clipping NEW ENTRYP: No DWNER TYPE: Commercial company CONTACT: Katy Hoskyn 0117 975 131 ITE NAME: Three bowl barrows 230 metres south west of Haywards Farm, Bere Regis SESIGNATION: Scheduled Monument UST ENTRY NUMBER: 1015333 ITE NAME: Three bowl barrows 230 metres south west of Haywards Farm, Bere Regis SESIGNATION: Scheduled Monument UST ENTRY NUMBER: 1015333 THE NAME: Three bowl barrows 230 metres south west of Haywards Farm, Bere Regis SESIGNATION: Scheduled Monument UST ENTRY NUMBER: 1015333 EXTENSIFY NUMBER: 1015333 THE NAME: Three bowl barrows and a bowl barrow, 200 metres north east of Haywards Farm, Bere Regis SESIGNATION: Scheduled Monument UST ENTRY NUMBER: 1015332 DECLINING DECLINING EXTENSIFY NUMBER: 1015332 DECLINING	OWNER TYPE:	Commercial company	CONTACT:	Katy Hoskyn 0117 975 1311
Generally unsatisfactory with major localised problems RINCIPAL VULNERABILITY: Forestry Forest	SITE NAME:	Four bowl barrows 240 metres east of Oak Cot	tage, Bere Regis	
Problems Problems Provide Private P	DESIGNATION:	Scheduled Monument	LIST ENTRY NUMBER:	1015369
RENCIPAL VULNERABILITY: Forestry Private CONTACT: Katy Hoskyn 0117 975 131 THE NAME: Long barrow on Bere Down, 1100 metres north east of Roke Barn, Bere Regis Scheduled Monument LIST ENTRY NUMBER: 1015329 Declining RENCIPAL VULNERABILITY: Declining RENCIPAL VULNERABILITY: NO DEVINER TYPE: NO DEVINER TYPE: NO Private CONTACT: Katy Hoskyn 0117 975 131 THE NAME: The End Barrow, a bowl barrow 320 metres south west of White House, Bere Regis DESIGNATION: Scheduled Monument LIST ENTRY NUMBER: 1017462 CONDITION: Generally unsatisfactory with major localised problems RENCIPAL VULNERABILITY: NO DEVINER TYPE: Commercial company CONTACT: Katy Hoskyn 0117 975 131 THE NAME: Three bowl barrows 230 metres south west of Haywards Farm, Bere Regis DESIGNATION: Scheduled Monument LIST ENTRY NUMBER: 1015333 THE NAME: Three bowl barrows 230 metres south west of Haywards Farm, Bere Regis DESIGNATION: Scheduled Monument LIST ENTRY NUMBER: 1015333 THE NAME: Three bowl barrows 230 metres south west of Haywards Farm, Bere Regis DESIGNATION: Scheduled Monument LIST ENTRY NUMBER: 1015333 THE NAME: Three bowl barrows 230 metres south west of Haywards Farm, Bere Regis DESIGNATION: Scheduled Monument LIST ENTRY NUMBER: 1015333 THE NAME: Three bowl barrows and a bowl barrow, 200 metres north east of Haywards Farm, Bere Regis DESIGNATION: Scheduled Monument LIST ENTRY NUMBER: 1015332	CONDITION:		TREND:	Declining
Long barrow on Bere Down, 1100 metres north east of Roke Barn, Bere Regis Scheduled Monument LIST ENTRY NUMBER: 1015329 CONTROT: Extensive significant problems TREND: Declining RINCIPAL VULNERABILITY: Arable ploughing NEW ENTRY?: No CONTACT: Katy Hoskyn 0117 975 131 THE NAME: The End Barrow, a bowl barrow 320 metres south west of White House, Bere Regis DESIGNATION: Scheduled Monument LIST ENTRY NUMBER: 1017462 CONDITION: Generally unsatisfactory with major localised problems RINCIPAL VULNERABILITY: Arable clipping NEW ENTRY?: No CONTACT: Katy Hoskyn 0117 975 131 THE NAME: Three bowl barrows 230 metres south west of Haywards Farm, Bere Regis DESIGNATION: Scheduled Monument LIST ENTRY NUMBER: 1015333 CONDITION: Extensive significant problems TREND: Declining RINCIPAL VULNERABILITY: Arable ploughing NEW ENTRY?: No Declining RINCIPAL VULNERABILITY: Arable ploughing NEW ENTRY?: No DECLINING Scheduled Monument LIST ENTRY NUMBER: 1015333 THE NAME: Two bell barrows and a bowl barrow, 200 metres north east of Haywards Farm, Bere Regis SESIGNATION: Scheduled Monument LIST ENTRY NUMBER: 1015332 DONDITION: Extensive significant problems TREND: Declining RINCIPAL VULNERABILITY: No NEW ENTRY?: No	PRINCIPAL VULNERABILITY:	Forestry	NEW ENTRY?:	No
Scheduled Monument LIST ENTRY NUMBER: 1015329 Declining RINCIPAL VULNERABILITY: Arable ploughing RINCIPAL VULNERABILITY: Arable clipping RINCIPAL VULNERABILITY: Arable ploughing RINCIPAL VULNERABILITY: No Declining RINCIPAL VU	OWNER TYPE:	Private	CONTACT:	Katy Hoskyn 0117 975 1311
Extensive significant problems TREND: Declining RINCIPAL VULNERABILITY: Arable ploughing Private The End Barrow, a bowl barrow 320 metres south west of White House, Bere Regis ESGIGNATION: Scheduled Monument EIST ENTRY NUMBER: 1017462 CONDITION: Generally unsatisfactory with major localised problems RINCIPAL VULNERABILITY: Arable clipping NEW ENTRYP: No CONTACT: Katy Hoskyn 0117 975 131 THE NAME: Three bowl barrows 230 metres south west of Haywards Farm, Bere Regis ESGIGNATION: Scheduled Monument EIST ENTRY NUMBER: 1015333 CONDITION: Extensive significant problems TREND: Declining RINCIPAL VULNERABILITY: Arable ploughing NEW ENTRYP: No CONTACT: Katy Hoskyn 0117 975 131 THE NAME: Three bowl barrows 230 metres south west of Haywards Farm, Bere Regis EXESSIGNATION: Scheduled Monument EXTEND: Declining RINCIPAL VULNERABILITY: Arable ploughing NEW ENTRYP: No CONTACT: Katy Hoskyn 0117 975 131 THE NAME: Two bell barrows and a bowl barrow, 200 metres north east of Haywards Farm, Bere Regis ESGIGNATION: Scheduled Monument EXTEND: Declining RINCIPAL VULNERABILITY: NUMBER: 1015332 CONDITION: Extensive significant problems TREND: Declining RINCIPAL VULNERABILITY: Number: 1015332 CONDITION: Extensive significant problems RINCIPAL VULNERABILITY: New Extensive Significant problems RINCI	SITE NAME:	Long barrow on Bere Down, 1100 metres north east of Roke Barn, Bere Regis		
RINCIPAL VULNERABILITY: Arable ploughing NEW ENTRY): No DWNER TYPE: Private CONTACT: Katy Hoskyn 0117 975 131 THE NAME: The End Barrow, a bowl barrow 320 metres south west of White House, Bere Regis DESIGNATION: Scheduled Monument LIST ENTRY NUMBER: 1017462 CONDITION: Generally unsatisfactory with major localised problems RINCIPAL VULNERABILITY: Arable clipping NEW ENTRY): No DWNER TYPE: Commercial company CONTACT: Katy Hoskyn 0117 975 131 THE NAME: Three bowl barrows 230 metres south west of Haywards Farm, Bere Regis DESIGNATION: Scheduled Monument LIST ENTRY NUMBER: 1015333 CONDITION: Extensive significant problems TREND: Declining RINCIPAL VULNERABILITY: Arable ploughing NEW ENTRY): No DWNER TYPE: Two bell barrows and a bowl barrow, 200 metres north east of Haywards Farm, Bere Regis DESIGNATION: Scheduled Monument LIST ENTRY NUMBER: 1015332 THE NAME: Two bell barrows and a bowl barrow, 200 metres north east of Haywards Farm, Bere Regis DESIGNATION: Scheduled Monument LIST ENTRY NUMBER: 1015332 THE NAME: Two bell barrows and a bowl barrow, 200 metres north east of Haywards Farm, Bere Regis DESIGNATION: Scheduled Monument LIST ENTRY NUMBER: 1015332 DECINITION: Extensive significant problems TREND: Declining RINCIPAL VULNERABILITY: Arable ploughing NEW ENTRY): No	designation:	Scheduled Monument	LIST ENTRY NUMBER:	1015329
Private CONTACT: Katy Hoskyn 0117 975 131 The End Barrow, a bowl barrow 320 metres south west of White House, Bere Regis Scheduled Monument LIST ENTRY NUMBER: 1017462 CONDITION: Generally unsatisfactory with major localised problems RINCIPAL VULNERABILITY: Arable clipping NEW ENTRY: No COMMERTYPE: Commercial company CONTACT: Katy Hoskyn 0117 975 131 Three bowl barrows 230 metres south west of Haywards Farm, Bere Regis Scheduled Monument LIST ENTRY NUMBER: 1015333 CONDITION: Extensive significant problems TREND: Declining RINCIPAL VULNERABILITY: Arable ploughing NEW ENTRY: No CONTACT: Katy Hoskyn 0117 975 131 THE NAME: Three bowl barrows 200 metres north east of Haywards Farm, Bere Regis CONDITION: Extensive significant problems TREND: No CONTACT: Katy Hoskyn 0117 975 131 THE NAME: Two bell barrows and a bowl barrow, 200 metres north east of Haywards Farm, Bere Regis DESIGNATION: Scheduled Monument LIST ENTRY NUMBER: 1015332 CONDITION: Extensive significant problems TWO bell barrows and a bowl barrow, 200 metres north east of Haywards Farm, Bere Regis DESIGNATION: Scheduled Monument LIST ENTRY NUMBER: 1015332 CONDITION: Extensive significant problems TREND: Declining RINCIPAL VULNERABILITY: No	CONDITION:	Extensive significant problems	TREND:	Declining
The End Barrow, a bowl barrow 320 metres south west of White House, Bere Regis DESIGNATION: Scheduled Monument LIST ENTRY NUMBER: 1017462 CONDITION: Generally unsatisfactory with major localised problems RINCIPAL VULNERABILITY: Arable clipping NEW ENTRYP: No CONTACT: Katy Hoskyn 0117 975 131 Three bowl barrows 230 metres south west of Haywards Farm, Bere Regis DESIGNATION: Scheduled Monument LIST ENTRY NUMBER: 1015333 CONDITION: Extensive significant problems TREND: Declining RINCIPAL VULNERABILITY: Arable ploughing NEW ENTRYP: No DOWNER TYPE: Private CONTACT: Katy Hoskyn 0117 975 131 THE NAME: Two bell barrows and a bowl barrow, 200 metres north east of Haywards Farm, Bere Regis DESIGNATION: Scheduled Monument LIST ENTRY NUMBER: 1015332 THE NAME: Two bell barrows and a bowl barrow, 200 metres north east of Haywards Farm, Bere Regis DESIGNATION: Scheduled Monument LIST ENTRY NUMBER: 1015332 EXTENDIE: Declining RINCIPAL VULNERABILITY: Arable ploughing NEW ENTRYP: No CONDITION: Extensive significant problems TREND: Declining RINCIPAL VULNERABILITY: Arable ploughing NEW ENTRYP: No	PRINCIPAL VULNERABILITY:	Arable ploughing	NEW ENTRY?:	No
Scheduled Monument Generally unsatisfactory with major localised problems RINCIPAL VULNERABILITY: Arable clipping New Entry?: Commercial company Contact: Katy Hoskyn 0117 975 131 Three bowl barrows 230 metres south west of Haywards Farm, Bere Regis SESIGNATION: Scheduled Monument LIST ENTRY NUMBER: IT hree bowl barrows 230 metres south west of Haywards Farm, Bere Regis SESIGNATION: Scheduled Monument LIST ENTRY NUMBER: 1015333 CONDITION: Extensive significant problems TREND: Declining RINCIPAL VULNERABILITY: Arable ploughing NEW ENTRY?: No DEVENTACT: Katy Hoskyn 0117 975 131 Two bell barrows and a bowl barrow, 200 metres north east of Haywards Farm, Bere Regis DESIGNATION: Scheduled Monument LIST ENTRY NUMBER: 1015332 CONDITION: Extensive significant problems TREND: Declining RINCIPAL VULNERABILITY: Arable ploughing NEW ENTRY?: No	OWNER TYPE:	Private	CONTACT:	Katy Hoskyn 0117 975 1311
Generally unsatisfactory with major localised problems RINCIPAL VULNERABILITY: Arable clipping New ENTRY?: No OWNER TYPE: Commercial company CONTACT: Katy Hoskyn 0117 975 131 Three bowl barrows 230 metres south west of Haywards Farm, Bere Regis DESIGNATION: Scheduled Monument LIST ENTRY NUMBER: 1015333 CONDITION: Extensive significant problems TREND: Declining RINCIPAL VULNERABILITY: Arable ploughing NEW ENTRY?: No OWNER TYPE: Private CONTACT: Katy Hoskyn 0117 975 131 TWO bell barrows and a bowl barrow, 200 metres north east of Haywards Farm, Bere Regis DESIGNATION: Scheduled Monument LIST ENTRY NUMBER: 1015332 DESIGNATION: Scheduled Monument LIST ENTRY NUMBER: 1015332 DESIGNATION: Scheduled Monument LIST ENTRY NUMBER: 1015332 DECONDITION: Extensive significant problems TREND: Declining RINCIPAL VULNERABILITY: Arable ploughing NEW ENTRY?: No	SITE NAME:	The End Barrow, a bowl barrow 320 metres sou	uth west of White Ho	use, Bere Regis
problems RINCIPAL VULNERABILITY: Arable clipping RINCIPAL VULNERABILITY: Arable clipping RINCIPAL VULNERABILITY: Arable clipping RINCIPAL VULNERABILITY: Arable ploughing RINCIPAL VULNERABILITY: Arable ploughing Three bowl barrows 230 metres south west of Haywards Farm, Bere Regis CONDITION: Extensive significant problems TREND: Declining RINCIPAL VULNERABILITY: Arable ploughing RINCIPAL VULNERABILITY: Robell barrows and a bowl barrow, 200 metres north east of Haywards Farm, Bere Regis DESIGNATION: Scheduled Monument LIST ENTRY NUMBER: 1015332 EXTENDED: Declining RINCIPAL VULNERABILITY: Arable ploughing RINCIPAL VULNERABILITY: No RINCIPAL VULNERABILITY: No RINCIPAL VULNERABILITY: No RINCIPAL VULNERABILITY: No	designation:	Scheduled Monument	LIST ENTRY NUMBER:	1017462
Commercial company Contact: Katy Hoskyn 0117 975 131 Three bowl barrows 230 metres south west of Haywards Farm, Bere Regis Scheduled Monument LIST ENTRY NUMBER: 1015333 CONDITION: Extensive significant problems RINCIPAL VULNERABILITY: Arable ploughing Private Contact: Katy Hoskyn 0117 975 131 Two bell barrows and a bowl barrow, 200 metres north east of Haywards Farm, Bere Regis CESIGNATION: Scheduled Monument LIST ENTRY NUMBER: 1015332 CONDITION: Extensive significant problems TREND: Declining NEW ENTRY: No	CONDITION:		TREND:	Declining
Three bowl barrows 230 metres south west of Haywards Farm, Bere Regis Scheduled Monument LIST ENTRY NUMBER: 1015333 CONDITION: Extensive significant problems TREND: Declining RINCIPAL VULNERABILITY: Arable ploughing NEW ENTRY?: NO CONTACT: Katy Hoskyn 0117 975 131 Two bell barrows and a bowl barrow, 200 metres north east of Haywards Farm, Bere Regis Scheduled Monument LIST ENTRY NUMBER: 1015332 Extensive significant problems TREND: Declining NEW ENTRY?: NO NEW ENTRY?: NO	PRINCIPAL VULNERABILITY:	Arable clipping	NEW ENTRY?:	No
DESIGNATION: Scheduled Monument LIST ENTRY NUMBER: 1015333 CONDITION: Extensive significant problems TREND: Declining RINCIPAL VULNERABILITY: Arable ploughing NEW ENTRY?: No DWNER TYPE: Private CONTACT: Katy Hoskyn 0117 975 131 TWO bell barrows and a bowl barrow, 200 metres north east of Haywards Farm, Bere Regis DESIGNATION: Scheduled Monument LIST ENTRY NUMBER: 1015332 CONDITION: Extensive significant problems TREND: Declining RINCIPAL VULNERABILITY: Arable ploughing NEW ENTRY?: No	OWNER TYPE:	Commercial company	CONTACT:	Katy Hoskyn 0117 975 1311
Extensive significant problems TREND: Declining NEW ENTRY?: No CONTACT: Katy Hoskyn 0117 975 131 Two bell barrows and a bowl barrow, 200 metres north east of Haywards Farm, Bere Regis DESIGNATION: Scheduled Monument LIST ENTRY NUMBER: LONDITION: Extensive significant problems TREND: Declining No	SITE NAME:	Three bowl barrows 230 metres south west of	Haywards Farm, Bere	Regis
RINCIPAL VULNERABILITY: Arable ploughing NEW ENTRY?: No OWNER TYPE: Private CONTACT: Katy Hoskyn 0117 975 131 ITE NAME: Two bell barrows and a bowl barrow, 200 metres north east of Haywards Farm, Bere Regis DESIGNATION: Scheduled Monument LIST ENTRY NUMBER: 1015332 CONDITION: Extensive significant problems TREND: Declining RINCIPAL VULNERABILITY: Arable ploughing NEW ENTRY?: No	DESIGNATION:	Scheduled Monument	LIST ENTRY NUMBER:	1015333
Private CONTACT: Katy Hoskyn 0117 975 131 Two bell barrows and a bowl barrow, 200 metres north east of Haywards Farm, Bere Regis DESIGNATION: Scheduled Monument LIST ENTRY NUMBER: 1015332 CONDITION: Extensive significant problems RINCIPAL VULNERABILITY: Arable ploughing NEW ENTRY: No	CONDITION:	Extensive significant problems	TREND:	Declining
Two bell barrows and a bowl barrow, 200 metres north east of Haywards Farm, Bere Regis DESIGNATION: Scheduled Monument LIST ENTRY NUMBER: 1015332 DECONDITION: Extensive significant problems TREND: Declining RINCIPAL VULNERABILITY: Arable ploughing NEW ENTRY?: No	PRINCIPAL VULNERABILITY:	Arable ploughing	NEW ENTRY?:	No
DESIGNATION: Scheduled Monument LIST ENTRY NUMBER: 1015332 CONDITION: Extensive significant problems TREND: Declining RINCIPAL VULNERABILITY: Arable ploughing NEW ENTRY: No	OWNER TYPE:	Private	CONTACT:	Katy Hoskyn 0117 975 1311
Extensive significant problems TREND: Declining RINCIPAL VULNERABILITY: Arable ploughing NEW ENTRY?: No	SITE NAME:	Two bell barrows and a bowl barrow, 200 metro	es north east of Hayw	ards Farm, Bere Regis
RINCIPAL VULNERABILITY: Arable ploughing NEW ENTRY: No	DESIGNATION:	Scheduled Monument	LIST ENTRY NUMBER:	1015332
1 0 0	CONDITION:	Extensive significant problems	TREND:	Declining
OWNER TYPE: Private CONTACT: Katy Hoskyn 0117 975 131	PRINCIPAL VULNERABILITY:	Arable ploughing	NEW ENTRY?:	No
	OWNER TYPE:	Private	CONTACT:	Katy Hoskyn 0117 975 1311

- Immediate risk of further rapid deterioration or loss of fabric; no
- B Immediate risk of further rapid deterioration or loss of fabric; solution agreed but not yet implemented.

 C Slow decay; no solution agreed.

- D Slow decay; solution agreed but not yet implemented.

 E Under repair or in fair to good repair, but no user identified; or under threat of vacancy with no obvious new user (applicable only to buildings capable of beneficial use) use).
 - Repair scheme in progress and (where applicable) end use or user identified; or functionally redundant buildings with new use agreed but not yet implemented.

NOTE Last year's priority category is shown in brackets (otherwise, New Entry is noted).

ABBREVIATIONS

SITE NAME:	Two bowl barrows on South Heath, 900 metres	SSE of The Bungalow	, Bere Regis
DESIGNATION:	Scheduled Monument	LIST ENTRY NUMBER:	1017694
CONDITION:	Generally unsatisfactory with major localised problems	TREND:	Declining
PRINCIPAL VULNERABILITY:	Scrub/tree growth	NEW ENTRY?:	No
OWNER TYPE:	Commercial company	CONTACT:	Katy Hoskyn 0117 975 1311
ITE NAME:	Bell barrow on Blackhill Clump 470 metres nort	h of Mintern's Ferry, l	Bere Regis / Turners Puddle
DESIGNATION:	Scheduled Monument	LIST ENTRY NUMBER:	1015899
CONDITION:	Generally unsatisfactory with major localised problems	TREND:	Declining
PRINCIPAL VULNERABILITY:	Forestry	NEW ENTRY?:	No
OWNER TYPE:	Private, multiple owners	CONTACT:	Katy Hoskyn 0117 975 1311
ITE NAME:	Two bowl barrows both 350 metres north east	of Spring Garden Barı	n, Bere Regis / Turners Puddle
ESIGNATION:	Scheduled Monument	LIST ENTRY NUMBER:	1015898
CONDITION:	Generally unsatisfactory with major localised problems	TREND:	Declining
PRINCIPAL VULNERABILITY:	Plant growth	NEW ENTRY?:	No
OWNER TYPE:	Private, multiple owners	CONTACT:	Katy Hoskyn 0117 975 1311
ITE NAME:	Bowl barrow 470 metres south east of Down Ba	arn: an outlier of the (Chaldon Down barrow group, Chaldo
DESIGNATION:	Scheduled Monument	LIST ENTRY NUMBER:	1008146
CONDITION:	Extensive significant problems	TREND:	Declining
PRINCIPAL VULNERABILITY:	Arable ploughing	NEW ENTRY?:	No
OWNER TYPE:	Private	CONTACT:	Katy Hoskyn 0117 975 1311
SITE NAME:	Bowl barrow 650 metres south of Chaldon Dow cemetery, Chaldon Herring	n Buildings: part of th	ne Chaldon Down round barrow
DESIGNATION:	Scheduled Monument	LIST ENTRY NUMBER:	1008523
CONDITION:	Generally unsatisfactory with major localised problems	TREND:	Declining
PRINCIPAL VULNERABILITY:	Scrub/tree growth	NEW ENTRY?:	No
OWNER TYPE:	Private	CONTACT:	Katy Hoskyn 0117 975 1311
ITE NAME:	The Round Pound, an enclosure on Chaldon Do	wn, Chaldon Herring	
DESIGNATION:	Scheduled Monument	LIST ENTRY NUMBER:	1018436
CONDITION:	Generally unsatisfactory with major localised problems	TREND:	Declining
PRINCIPAL VULNERABILITY:	Arable clipping	NEW ENTRY?:	No
OWNER TYPE:	Private	CONTACT:	Katy Hoskyn 0117 975 1311
ITE NAME:	Two bowl barrows 200 metres south east of Hi	l Barn: two of a group	o of three barrows, Chaldon Herring
DESIGNATION:	Scheduled Monument	LIST ENTRY NUMBER:	1008162
CONDITION:	Extensive significant problems	TREND:	Declining
PRINCIPAL VULNERABILITY:	Arable ploughing	NEW ENTRY?:	No
OWNER TYPE:	Private	CONTACT:	Katy Hoskyn 0117 975 1311
	Tittace		Racy 1103Ry11 0117 773 1311

- C Slow decay; no solution agreed.
- Immediate risk of further rapid deterioration or loss of fabric; no solution agreed. Immediate risk of further rapid deterioration or loss of fabric; solution agreed but not yet implemented.

 D Slow decay; solution agreed but F not yet implemented. Under repair or in fair to good repair, but no user identified; or under threat of vacancy with no obvious new user (applicable only to buildings capable of beneficial like). use).

Repair scheme in progress and (where applicable) end use or user identified; or functionally redundant buildings with new use agreed but not yet implemented.

NOTE Last year's priority category is shown in brackets (otherwise, New Entry is noted).

ABBREVIATIONS

SITE NAME:	Wardstone Barrow: a bowl barrow on the Dors Chaldon Herring	et coastal ridge 300 i	metres south of Chideock Farm,
DESIGNATION:	Scheduled Monument	LIST ENTRY NUMBER:	1008676
CONDITION:	Generally unsatisfactory with major localised problems	TREND:	Declining
PRINCIPAL VULNERABILITY:	Arable clipping	NEW ENTRY?:	No
OWNER TYPE:	Private	CONTACT:	Katy Hoskyn 0117 975 1311
TE NAME:	Bowl barrow on Creech Barrow Hill, Church Kr	nowle / Steeple	
DESIGNATION:	Scheduled Monument, part in CA	LIST ENTRY NUMBER:	1014830
CONDITION:	Generally unsatisfactory with major localised problems	TREND:	Declining
RINCIPAL VULNERABILITY:	Plant growth	NEW ENTRY?:	No
OWNER TYPE:	Commercial company	CONTACT:	Katy Hoskyn 0117 975 1311
ITE NAME:	The Rings: a ringwork and bailey and a Civil War Castle	battery 400 metres	south west of Corfe Castle, Corfe
DESIGNATION:	Scheduled Monument, part in CA	LIST ENTRY NUMBER:	1011479
CONDITION:	Extensive significant problems	TREND:	Declining
RINCIPAL VULNERABILITY:	Animal burrowing - extensive	NEW ENTRY?:	No
OWNER TYPE:	Charity (heritage)	CONTACT:	Katy Hoskyn 0117 975 1311
ITE NAME:	Three bowl barrows in Holme Lane Plantation, 2	200 metres south we	st of Squirrel's Cottages, East Holme
DESIGNATION:	Scheduled Monument	LIST ENTRY NUMBER:	1016728
CONDITION:	Generally unsatisfactory with major localised problems	TREND:	Declining
PRINCIPAL VULNERABILITY:	Plant growth	NEW ENTRY?:	No
OWNER TYPE:	Private	CONTACT:	Katy Hoskyn 0117 975 1311
ITE NAME:	Two barrows known as 'Water Barrows' 650 m cemetery to the south east of East Lulworth, East		eway Farm: part of a round barrow
DESIGNATION:	Scheduled Monument	LIST ENTRY NUMBER:	1008144
CONDITION:	Extensive significant problems	TREND:	Declining
PRINCIPAL VULNERABILITY:	Animal burrowing - extensive	NEW ENTRY?:	No
OWNER TYPE:	Government or agency	CONTACT:	Katy Hoskyn 0117 975 1311
ITE NAME:	Flower's Barrow: a small multivallate hillfort and	associated outwork	on Rings Hill, East Lulworth / Tynehar
DESIGNATION:	Scheduled Monument, WHS	LIST ENTRY NUMBER:	1008141
CONDITION:	Extensive significant problems	TREND:	Declining
PRINCIPAL VULNERABILITY:	Coastal erosion	NEW ENTRY?:	No
OWNER TYPE:	Government or agency	CONTACT:	Katy Hoskyn 0117 975 1311
ITE NAME:	Bowl barrow 60 metres north east of Hethfelton	n Farm, East Stoke	
DESIGNATION:	Scheduled Monument	LIST ENTRY NUMBER:	1018192
CONDITION:	Generally unsatisfactory with major localised problems	TREND:	Declining
PRINCIPAL VULNERABILITY:	Scrub/tree growth	NEW ENTRY?:	No
OWNER TYPE:	Private	CONTACT:	Katy Hoskyn 0117 975 1311

- Immediate risk of further rapid deterioration or loss of fabric; no
- B Immediate risk of further rapid deterioration or loss of fabric; solution agreed but not yet implemented.

 C Slow decay; no solution agreed.

- D Slow decay; solution agreed but F not yet implemented.

 E Under repair or in fair to good repair, but no user identified; or under threat of vacancy with no obvious new user (applicable only to buildings capable of beneficial use) use).

Repair scheme in progress and (where applicable) end use or user identified; or functionally redundant buildings with new use agreed but not yet implemented.

NOTE Last year's priority category is shown in brackets (otherwise, New Entry is noted).

ABBREVIATIONS

SITE NAME:	Bowl barrow on Farm Heath, 470 metres south	east of Hill Cottages,	East Stoke
DESIGNATION:	Scheduled Monument	LIST ENTRY NUMBER:	1016272
CONDITION:	Generally unsatisfactory with major localised problems	TREND:	Declining
PRINCIPAL VULNERABILITY:	Scrub/tree growth	NEW ENTRY?:	No
OWNER TYPE:	Private	CONTACT:	Katy Hoskyn 0117 975 1311
SITE NAME:	Bowl barrow on Farm Heath, 480 metres south east of Hill Cottages, East Stoke		
DESIGNATION:	Scheduled Monument	LIST ENTRY NUMBER:	1016271
CONDITION:	Generally unsatisfactory with major localised problems	TREND:	Declining
PRINCIPAL VULNERABILITY:	Animal burrowing - extensive	NEW ENTRY?:	No
OWNER TYPE:	Private	CONTACT:	Katy Hoskyn 0117 975 1311
SITE NAME:	Section of Battery Bank on Binnegar Plain, 830 n	netres north east of S	tokeford Farm, East Stoke
DESIGNATION:	Scheduled Monument	LIST ENTRY NUMBER:	1018189
CONDITION:	Extensive significant problems	TREND:	Declining
PRINCIPAL VULNERABILITY:	Vehicle damage/erosion - extensive	NEW ENTRY?:	No
OWNER TYPE:	Private	CONTACT:	Katy Hoskyn 0117 975 1311
SITE NAME:	Section of Battery Bank on South Heath, East St	oke	
DESIGNATION:	Scheduled Monument	LIST ENTRY NUMBER:	1016273
CONDITION:	Generally unsatisfactory with major localised problems	TREND:	Declining
PRINCIPAL VULNERABILITY:	Forestry	NEW ENTRY?:	No
OWNER TYPE:	Private	CONTACT:	Katy Hoskyn 0117 975 1311
SITE NAME:	Two bowl barrows on South Heath, 290 metres	and 370 metres east	of Binnegar Hall, East Stoke
DESIGNATION:	Scheduled Monument	LIST ENTRY NUMBER:	1016276
CONDITION:	Generally unsatisfactory with major localised problems	TREND:	Declining
PRINCIPAL VULNERABILITY:	Forestry	NEW ENTRY?:	No
OWNER TYPE:	Private	CONTACT:	Katy Hoskyn 0117 975 1311
SITE NAME:	Alum works, other multi-period industrial remai Kimmeridge Bay, Kimmeridge	ns and an associated g	group of jetties and breakwaters,
designation:	Scheduled Monument, WHS	LIST ENTRY NUMBER:	1017307
CONDITION:	Generally unsatisfactory with major localised problems	TREND:	Declining
PRINCIPAL VULNERABILITY:	Vandalism	NEW ENTRY?:	No
OWNER TYPE:	Private	CONTACT:	Katy Hoskyn 0117 975 1311
SITE NAME:	Bowl barrow in Morden Park 350 metres south	west of Hunting Bridg	ge, Morden
DESIGNATION:	Scheduled Monument	LIST ENTRY NUMBER:	1016281
CONDITION:	Generally unsatisfactory with major localised problems	TREND:	Unknown
PRINCIPAL VULNERABILITY:	Scrub/tree growth	NEW ENTRY?:	No
OWNER TYPE:	Private	CONTACT:	Katy Hoskyn 0117 975 1311

- Immediate risk of further rapid deterioration or loss of fabric; no
- solution agreed.
 Immediate risk of further rapid deterioration or loss of fabric; solution agreed but not yet implemented.
- C Slow decay; no solution agreed.
- D Slow decay; solution agreed but F not yet implemented.

 E Under repair or in fair to good repair, but no user identified; or under threat of vacancy with no obvious new user (applicable only to buildings capable of beneficial use) use).

Repair scheme in progress and (where applicable) end use or user identified; or functionally redundant buildings with new use agreed but not yet implemented.

NOTE Last year's priority category is shown in brackets (otherwise, New Entry is noted).

ABBREVIATIONS

SITE NAME:	Two bowl barrows 760 metres north east of Miller	r's Farm, Morden	
DESIGNATION:	Scheduled Monument, RPG grade II*	LIST ENTRY NUMBER:	1016283
CONDITION:	Extensive significant problems	TREND:	Declining
PRINCIPAL VULNERABILITY:	Arable ploughing	NEW ENTRY?:	No
OWNER TYPE:	Private	CONTACT:	Katy Hoskyn 0117 975 1311
SITE NAME:	Obelisk on Fir Hill, Moreton		
DESIGNATION:	Scheduled Monument, LB grade II	LIST ENTRY NUMBER:	1002425
CONDITION:	Generally unsatisfactory with major localised problems	TREND:	Declining
PRINCIPAL VULNERABILITY:	Deterioration - in need of management	NEW ENTRY?:	No
OWNER TYPE:	Private	CONTACT:	Katy Hoskyn 0117 975 1311
SITE NAME:	Group of three bell barrows and a bowl barrow or	n Godlingston Heat	h, Studland
DESIGNATION:	Scheduled Monument	LIST ENTRY NUMBER:	1014291
CONDITION:	Generally satisfactory but with significant localised problems	TREND:	Improving
PRINCIPAL VULNERABILITY:	Animal burrowing - extensive	NEW ENTRY?:	No
OWNER TYPE:	Charity (heritage)	CONTACT:	Katy Hoskyn 0117 975 1311
SITE NAME:	Bowl barrow in Piddle Wood, 530 metres north ea	ast of Gate Barn, T	urners Puddle
DESIGNATION:	Scheduled Monument	LIST ENTRY NUMBER:	1015901
CONDITION:	Extensive significant problems	TREND:	Declining
PRINCIPAL VULNERABILITY:	Forestry	NEW ENTRY?:	No
OWNER TYPE:	Commercial company	CONTACT:	Katy Hoskyn 0117 975 1311
SITE NAME:	Group of six bowl barrows, forming a round barro	w cemetery on Bla	ck Hill, Turners Puddle / Bere Regis
DESIGNATION:	Scheduled Monument	LIST ENTRY NUMBER:	1015897
CONDITION:	Generally unsatisfactory with major localised problems	TREND:	Declining
PRINCIPAL VULNERABILITY:	Plant growth	NEW ENTRY?:	No
OWNER TYPE:	Private, multiple owners	CONTACT:	Katy Hoskyn 0117 975 1311
SITE NAME:	Decoy pond and associated overnight shelter on D	ecoy Heath, Ware	ham St. Martin
DESIGNATION:	Scheduled Monument	LIST ENTRY NUMBER:	1016916
CONDITION:	Generally unsatisfactory with major localised problems	TREND:	Declining
PRINCIPAL VULNERABILITY:	Scrub/tree growth	NEW ENTRY?:	No
OWNER TYPE:	Mixed, multiple owners	CONTACT:	Katy Hoskyn 0117 975 1311
SITE NAME:	Light Anti-aircraft battery on Holton Heath, 210 m	etres west of Sand	ford House, Wareham St. Martin
DESIGNATION:	Scheduled Monument	LIST ENTRY NUMBER:	1019153
CONDITION:	Extensive significant problems	TREND:	Declining
PRINCIPAL VULNERABILITY:	Collapse	NEW ENTRY?:	No
OWNER TYPE:	Private	CONTACT:	Katy Hoskyn 0117 975 1311

- A Immediate risk of further rapid deterioration or loss of fabric; no
- B Immediate risk of further rapid deterioration or loss of fabric; solution agreed but not yet implemented.

 C Slow decay; no solution agreed.

- D Slow decay; solution agreed but F not yet implemented.

 E Under repair or in fair to good repair, but no user identified; or under threat of vacancy with no obvious new user (applicable only to buildings capable of beneficial use) use).

Repair scheme in progress and (where applicable) end use or user identified; or functionally redundant buildings with new use agreed but not yet implemented.

NOTE Last year's priority category is shown in brackets (otherwise, New Entry is noted).

ABBREVIATIONS

SITE NAME:	Light Anti-aircraft battery on Holton Heath, 650 m	etres south east of	Sandford House, Wareham St. Mart
DESIGNATION:	Scheduled Monument	LIST ENTRY NUMBER:	1019152
CONDITION:	Generally unsatisfactory with major localised problems	TREND:	Declining
PRINCIPAL VULNERABILITY:	Deterioration - in need of management	NEW ENTRY?:	No
OWNER TYPE:	Commercial company	CONTACT:	Katy Hoskyn 0117 975 1311
SITE NAME:	Royal Naval Cordite Factory at Holton Heath, Wa	reham St. Martin	
DESIGNATION:	Scheduled Monument, LB grade II	LIST ENTRY NUMBER:	1019151
CONDITION:	Generally unsatisfactory with major localised problems	TREND:	Declining
PRINCIPAL VULNERABILITY:	Scrub/tree growth	NEW ENTRY?:	No
OWNER TYPE:	Mixed, multiple owners	CONTACT:	Katy Hoskyn 0117 975 1311
ITE NAME:	Four bowl barrows 150 metres north east of Sever	n Barrows Farm, W	areham Town
DESIGNATION:	Scheduled Monument	LIST ENTRY NUMBER:	1015373
CONDITION:	Generally satisfactory but with significant localised problems	TREND:	Declining
PRINCIPAL VULNERABILITY:	Stock erosion - extensive	NEW ENTRY?:	Yes
OWNER TYPE:	Private	CONTACT:	Katy Hoskyn 0117 975 1311
ITE NAME:	Bindon Hill camp, West Lulworth		
DESIGNATION:	Scheduled Monument, part in CA, WHS	LIST ENTRY NUMBER:	1002705
CONDITION:	Generally unsatisfactory with major localised problems	TREND:	Declining
PRINCIPAL VULNERABILITY:	Coastal erosion	NEW ENTRY?:	No
OWNER TYPE:	Private	CONTACT:	Katy Hoskyn 0117 975 1311
SITE NAME:	Drove Hill round barrows, Winfrith Newburgh		
DESIGNATION:	Scheduled Monument	LIST ENTRY NUMBER:	1002765
CONDITION:	Generally unsatisfactory with major localised problems	TREND:	Declining
PRINCIPAL VULNERABILITY:	Animal burrowing - extensive	NEW ENTRY?:	No
OWNER TYPE:	Mixed, multiple owners	CONTACT:	Katy Hoskyn 0117 975 1311
ITE NAME:	Bowl barrow 300 metres south east of Hyford Cor	ttage, Wool	
DESIGNATION:	Scheduled Monument	LIST ENTRY NUMBER:	1015894
CONDITION:	Generally unsatisfactory with major localised problems	TREND:	Declining
PRINCIPAL VULNERABILITY:	Scrub/tree growth	NEW ENTRY?:	No
OWNER TYPE:	Private	CONTACT:	Katy Hoskyn 0117 975 1311
SITE NAME:	Bowl barrow 380 metres north west of Hyford Co	ttage, Wool	
DESIGNATION:	Scheduled Monument	LIST ENTRY NUMBER:	1015895
CONDITION:	Generally unsatisfactory with major localised problems	TREND:	Declining
PRINCIPAL VULNERABILITY:	Scrub/tree growth	NEW ENTRY?:	No
OWNER TYPE:	Private	CONTACT:	Katy Hoskyn 0117 975 1311

- Immediate risk of further rapid deterioration or loss of fabric; no
- B Immediate risk of further rapid deterioration or loss of fabric; solution agreed but not yet implemented.

 C Slow decay; no solution agreed.

- D Slow decay; solution agreed but F not yet implemented.

 E Under repair or in fair to good repair, but no user identified; or under threat of vacancy with no obvious new user (applicable only to buildings capable of beneficial use) use).

Repair scheme in progress and (where applicable) end use or user identified; or functionally redundant buildings with new use agreed but not yet implemented.

NOTE Last year's priority category is shown in brackets (otherwise, New Entry is noted).

ABBREVIATIONS

SITE NAME:	Bowl barrow on Emmett's Hill, Worth Matravers		
DESIGNATION:	Scheduled Monument, WHS	LIST ENTRY NUMBER:	1017268
CONDITION:	Extensive significant problems	TREND:	Declining
PRINCIPAL VULNERABILITY:	Coastal erosion	NEW ENTRY?:	No
OWNER TYPE:	Private	CONTACT:	Katy Hoskyn 0117 975 1311
SITE NAME:	Lytchett Minster, Lytchett Minster and Upton		
DESIGNATION:	Conservation Area, 12 LBs	NEW ENTRY?:	No
CONDITION:	Poor	TREND:	Deteriorating
VULNERABILITY:	Low	CONTACT:	Benjamin Webb (LPA) 01929 557388
SITE NAME:	Swanage		
DESIGNATION:	Conservation Area, 86 LBs, SM, WHS	NEW ENTRY?:	No
CONDITION:	Very bad	TREND:	Deteriorating
VULNERABILITY:	Low	CONTACT:	Benjamin Webb (LPA) 01929 557388

WEST DORSET



© Historic England

SITE NAME: The dovecote, malthouse, outer gatehouse and walling, gateway, granary and precinct walls, St Peter's Abbey, Abbotsbury Scheduled Monument and Listed Buildings - 5 grade I; 5 grade II*; 4 grade II, LB grade II, CA DESIGNATION: CONDITION: Very bad OCCUPANCY: Vacant/not in use PRIORITY CATEGORY: C (B)

OWNER TYPE: Mixed, multiple owners 1015693 and 1305224;

LIST ENTRY NUMBER: 1172220; 1324227; 1118741; 1118742; 1118744; 1118745;

1118748

This large scheduled site contains 12 individually listed buildings, five of which are in poor or very bad condition, and are therefore assessed as being at risk. Several of the buildings were included in a 2013/14 condition survey to inform a future repair strategy. The published photo shows the dovecote, which is disused and unstable due to burrowing animals and settlement of the foundations. It has potential for low-key use in conjunction with a visitor attraction centred on the nearby Tithe Barn complex. A meeting is to be arranged to discuss a timetable for conservation of the buildings.

Contact: Keith Miller 0117 975 0670



© Historic England

SITE NAME:	Literary and Scientific Institute, East Street, Bridport
DESIGNATION:	Listed Building grade II*, CA
CONDITION:	Poor
OCCUPANCY:	Vacant/not in use
PRIORITY CATEGORY:	D (D)
OWNER TYPE:	Charity (non-heritage)

1118999

Founded 1835 as Mechanics Institute and reconstituted 1855 as Literary and Scientific Institute. Since 2012 a local trust has carried out project development work, grant aided by Historic England, which included a conservation management plan, a condition survey and feasibility study exploring the viability of using the building for community purposes. The trust completed this work in March 2014. Ownership of building transferred to trust in March 2015. Heritage Lottery Fund Stage 2 funding in place and Historic England grant offered in December 2014 with works due to begin in 2016.

Contact: Sarah Ball 0117 975 0666

PRIORITY CATEGORIES

- Immediate risk of further rapid deterioration or loss of fabric; no
- solution agreed. Immediate risk of further rapid deterioration or loss of fabric: solution agreed but not yet implemented.
- C Slow decay; no solution agreed.
- Slow decay; solution agreed but F not yet implemented.

LIST ENTRY NUMBER:

- Under repair or in fair to good repair, but no user identified; or under threat of vacancy with no obvious new user (applicable only to buildings capable of beneficial
- Repair scheme in progress and (where applicable) end use or user identified; or functionally redundant buildings with new use agreed but not yet implemented.

Last year's priority category is shown in brackets (otherwise. New Entry is noted).

ABBREVIATIONS

Conservation Area Listed Building Local Planning Authority National Park I PA ΝP RPG Registered Park and Garden Scheduled Monument Unitary Authority World Heritage Site



© Historic England

SITE NAME:	Messrs Norman goods warehouse, Station Road, West Bay, Bridport
DESIGNATION:	Listed Building grade II*, CA
CONDITION:	Fair

E (E)

LIST ENTRY NUMBER:

LIST ENTRY NUMBER:

LIST ENTRY NUMBER:

Private

1228722

Part occupied/part in use

C18, possibly older. Former bonded stores. In 2015 the yard was being used as an antiques market. Discussions are ongoing with the Local Planning Authority, the head lessee and Historic England.

Contact: Jacqueline Martinez 0117 975 2232

© Historic England

SITE NAME:	Wolfeton Riding House, Wolfeton House, Charminster
DESIGNATION:	Listed Building grade II*, CA
CONDITION:	Good
OCCUPANCY:	Vacant/not in use
PRIORITY CATEGORY:	E (E)
OWNER TYPE:	Private

1119102

One of the oldest surviving riding schools in England, late C16. Used as an agricultural barn for a long period and now in trust ownership. Repairs have been on-going since 2007. Two phases of major repairs grant aided by Historic England to stabilise the walls and repair the roofs are now complete. In March 2016 the trust applied for consent to change use to wedding and function venue and proposed further internal alterations.

Contact: |acqueline Martinez 0117 975 2232

Contact: Katy Hoskyn 0117 975 1311

Contact: Katy Hoskyn 0117 975 1311



SITE NAME:	Marshwood Castle, Marshwood
DESIGNATION:	Scheduled Monument and Listed Building grade II*, LB grade II
CONDITION:	Poor
OCCUPANCY:	N/A
PRIORITY CATEGORY:	C (C)
OWNER TYPE:	Private
LIST ENTRY NUMBER:	1002836 and 1324105

The site comprises a rectangular earthwork enclosure with a moat (partly filled). There are substantial remains of the internal ramparts and the motte. These masonry structures require consolidation and careful on-going management. The masonry is precarious, and currently being eroded by both stock and vegetation

© Historic England

© Historic England

Icehouse at Ringstead, 660 metres south west of Pit House, Osmington
Scheduled Monument
Very bad
Vacant/not in use
C (C)
Private

1020358

A small C19 icehouse, built to serve the needs of the local fishing community. It is now in unmanaged woodland, with trees and ivy growing over it. The roots will have weakened the roof and there is a high risk of damage from falling trees.



© Historic England

SITE NAME:	Cart shed and stables 10 metres south of Waddon House, Portesham
DESIGNATION:	Listed Building grade II*
CONDITION:	Fair
OCCUPANCY:	Vacant/not in use
PRIORITY CATEGORY:	D (D)
OWNER TYPE:	Private

Former stables and cart shed, dated 1702. Application for repair and conversion to holiday let use has been approved. The roof has been re-thatched, but other works still needed.

LIST ENTRY NUMBER: 1152606 Contact: Sarah Ball 0117 975 0666

PRIORITY CATEGORIES

- Immediate risk of further rapid deterioration or loss of fabric; no
- solution agreed. Immediate risk of further rapid deterioration or loss of fabric; solution agreed but not yet implemented.
- C Slow decay; no solution agreed.
- Slow decay; solution agreed but F not yet implemented.
- Under repair or in fair to good repair, but no user identified; or under threat of vacancy with no obvious new user (applicable only to buildings capable of beneficial
- Repair scheme in progress and (where applicable) end use or user identified; or functionally redundant buildings with new use agreed but not yet implemented.

Last year's priority category is shown in brackets (otherwise, New Entry is noted).

ABBREVIATIONS Conservation Area Listed Building Local Planning Authority National Park I PA ΝP RPG Registered Park and Garden Scheduled Monument Unitary Authority World Heritage Site



© Historic England Archive

SITE NAME:	Sherborne House, Newland, Sherborne
DESIGNATION:	Listed Building grade I, CA
CONDITION:	Fair
OCCUPANCY:	Vacant/not in use
PRIORITY CATEGORY:	E (E)
OWNER TYPE:	Local authority

Local authority

1110694

included the installation of a lift/stair core at the rear of the house.

Contact: Jacqueline Martinez 0117 975 2232

13	SITE NAME:
	DESIGNATION:
	CONDITION:
11	OCCUPANCY:
1	PRIORITY CATEGORY:

LIST ENTRY NUMBER:

LIST ENTRY NUMBER:

© Historic England

SITE NAME:	Tithe Barn, Church Lane, Sydling St. Nicholas
DESIGNATION:	Scheduled Monument and Listed Building grade II*, CA
CONDITION:	Very bad
OCCUPANCY:	Vacant/not in use

OWNER TYPE: Private 1003209 and 1119426 LIST ENTRY NUMBER:

A(A)

Impressive C16 barn. It has an interesting constructional history and is part of an important complex of historic buildings. Its gradual deterioration has recently shown signs of accelerating with the loss of an area of roof covering. Progress on finding a suitable use has stalled and part of the protective roof covering has become dislodged.

House circa 1720. Former girls' school. An application for Planning Permission for gallery/office use has been approved and proposed new development at the rear has been subject to a Section 106 agreement, securing repairs to Sherborne House. External repairs are complete but internal refurbishment is still awaited and the building remains unoccupied. Enabling development works have



© Historic England

SITE NAME:	Holditch Court Tower, Thorncombe
DESIGNATION:	Scheduled Monument, LB grade I
CONDITION:	Poor
OCCUPANCY:	N/A
PRIORITY CATEGORY:	C (New entry)

Private

1002835

This monument includes part of a fortified house situated within a farmyard. The part of the fortified house survives as a three storied roofless rectangular plan tower with a projecting circular stair-turret in the south west angle and stands to a height of approximately 8m. The tower is covered in ivy. There have been some falls of masonry into the interior. The corework in the former stair scar is exposed and decaying. Structural repairs may also be required. A Project Development Grant is under discussion with the owner.

Grade II* Farmhouse attributed to John Samways of Winterborne St Martin in C16 but may include earlier fabric. The building is part of a very interesting complex of buildings including the Grade II* Stable block. The building was damaged by fire in July 2015 resulting in significant damage to the roof structure and first floor and water damage has caused further issues. Works for repair and restoration are currently at an early stage and a temporary

Contact: John Ette 0117 975 0687

roof has been erected (May 2016).

Contact: Sarah Ball 0117 975 0666



© Historic England

SITE NAME:	Little Toller Farmhouse, Toller Fratrum
DESIGNATION:	Listed Building grade II*
CONDITION:	Poor
OCCUPANCY:	Vacant/not in use
PRIORITY CATEGORY:	C (New entry)
OWNER TYPE:	Private
LIST ENTRY NUMBER:	1228875

Contact: Jacqueline Martinez 0117 975 2232



© Historic England

SITE NAME:	Stable Block immediately south east of Little Toller Farm, Toller Fratrum
DESIGNATION:	Listed Building grade II*
CONDITION:	Very bad
OCCUPANCY:	Vacant/not in use
PRIORITY CATEGORY:	C (A)
OWNER TYPE:	Private
LIST ENTRY NUMBER:	1228876

Mid C16 stable building, forming part of a working farm but currently disused. The thatch is in a very degraded state leading to partial collapse of the roof and rear wall structure at the end of 2011. The stable building has been scaffolded with a temporary roof structure which is protecting the collapsed historic fabric. The long term repair of the structure needs to be explored along with possible funding sources.

Contact: Sarah Ball 0117 975 0666

PRIORITY CATEGORIES

- Immediate risk of further rapid deterioration or loss of fabric; no
- solution agreed. Immediate risk of further rapid deterioration or loss of fabric; solution agreed but not yet implemented.
- Slow decay; no solution agreed.
- Slow decay; solution agreed but F not yet implemented.
- Under repair or in fair to good repair, but no user identified; or under threat of vacancy with no obvious new user (applicable only to buildings capable of beneficial
- Repair scheme in progress and (where applicable) end use or user identified; or functionally redundant buildings with new use agreed but not yet implemented.

Last year's priority category is shown in brackets (otherwise, New Entry is noted).

ABBREVIATIONS Conservation Area Listed Building Local Planning Authority National Park I PA ΝP Registered Park and Garden Scheduled Monument RPG Unitary Authority World Heritage Site



© Historic England

SITE NAME:	Former Methodist Chapel, Dorchester Road, Tolpuddle
DESIGNATION:	Listed Building grade II*, CA
CONDITION:	Poor
OCCUPANCY:	N/A
PRIORITY CATEGORY:	D (C)

OWNER TYPE: Charity (heritage) LIST ENTRY NUMBER: 1119849

Former Methodist church, circa 1818, and the meeting place of the Tolpuddle Martyrs. Building bought by Tolpuddle Old Chapel Trust at beginning of 2015. Trust obtained Project Viability Grant from Architectural Heritage Fund in 2014. Historic England grant awarded in 2014 to carry out emergency works and undertake project development work and these works were completed in spring 2015. Awarded further project development grant by Architectural Heritage Fund and Start-Up grant by Heritage Lottery Fund early 2015. On going discussions with Historic England during 2015/16 about proposed

Contact: Sarah Ball 0117 975 0666



© Historic England

SITE NAME:	Church of St John, The Harbour, West Bay, Bridport
DESIGNATION:	Listed Place of Worship grade II, CA
CONDITION:	Poor
PRIORITY CATEGORY:	A (A)
OWNER TYPE:	Religious organisation
LIST ENTRY NUMBER:	1279418

This 1930s Arts and Crafts church is a simple, low building on the quayside, built to serve the local fishing community. The concrete vestry roof is in a very bad state, and is letting water into the vestry. The main body of the roof is also poor, with nail sickness and water penetration through the copings and kneelers. The congregation has begun the process of fundraising to repair the roof.

Contact: Katy Hoskyn 0117 975 1311



© Historic England

SITE NAME:	Parish Church of St Andrew, Trent
DESIGNATION:	Listed Place of Worship grade I, CA
CONDITION:	Poor
PRIORITY CATEGORY:	B (B)
OWNER TYPE:	Religious organisation
LIST ENTRY NUMBER:	1323927

Medieval church with a richly decorated interior. There is internal damp and structural work to the tower and spire is needed. The church also has important and high quality medieval and Victorian window glass, some of which is showing signs of structural instability and paint detachment. A trial of isothermal glazing has taken place with positive results and advice has been provided by Historic England in 2015 regarding formal application of this approach to create a more controlled and stable climate.

Contact: Jacqueline Martinez 0117 975 2232

SITE NAME:	Abbotsbury Castle (camp), Abbotsbury		
DESIGNATION:	Scheduled Monument	LIST ENTRY NUMBER:	1002710
CONDITION:	Generally satisfactory but with significant localised problems	TREND:	Declining
PRINCIPAL VULNERABILITY:	Visitor erosion - extensive	NEW ENTRY?:	No
OWNER TYPE:	Private	CONTACT:	Keith Miller 0117 975 0670
SITE NAME:	Four bowl barrows 725 metres ESE of Wears Farm	, Abbotsbury	
DESIGNATION:	Scheduled Monument	LIST ENTRY NUMBER:	1002825
CONDITION:	Generally satisfactory but with significant localised problems	TREND:	Declining
PRINCIPAL VULNERABILITY:	Scrub/tree growth	NEW ENTRY?:	No
OWNER TYPE:	Private	CONTACT:	Keith Miller 0117 975 0670
SITE NAME:	Group of five round barrows on White Hill, Abbots	sbury	
DESIGNATION:	Scheduled Monument	LIST ENTRY NUMBER:	1003213
CONDITION:	Generally satisfactory but with significant localised problems	TREND:	Declining
PRINCIPAL VULNERABILITY:	Scrub/tree growth	NEW ENTRY?:	No
OWNER TYPE:	Private	CONTACT:	Keith Miller 0117 975 0670

PRIORITY CATEGORIES

- Immediate risk of further rapid deterioration or loss of fabric; no
- solution agreed. Immediate risk of further rapid deterioration or loss of fabric; solution agreed but not yet implemented.
- C Slow decay; no solution agreed.
- Slow decay; solution agreed but F not yet implemented.
- Under repair or in fair to good repair, but no user identified; or under threat of vacancy with no obvious new user (applicable only to buildings capable of beneficial
- Repair scheme in progress and (where applicable) end use or user identified; or functionally redundant buildings with new use agreed but not yet implemented.

Last year's priority category is shown in brackets (otherwise. New Entry is noted).

ΝP

ABBREVIATIONS Conservation Area Listed Building Local Planning Authority National Park I PA Registered Park and Garden Scheduled Monument RPG Unitary Authority World Heritage Site

HERITAGE AT RISK 2016 / SOU	DIH WESI / WESI DOKSEI		
ITE NAME:	Round barrow 230 yards (210 metres) east of Wh	ite Hill Plantation, A	Abbotsbury
DESIGNATION:	Scheduled Monument	LIST ENTRY NUMBER:	1002824
CONDITION:	Extensive significant problems	TREND:	Declining
PRINCIPAL VULNERABILITY:	Arable ploughing	NEW ENTRY?:	No
OWNER TYPE:	Private	CONTACT:	Keith Miller 0117 975 0670
SITE NAME:	Two fishponds in Oddens Wood, Abbotsbury		
DESIGNATION:	Scheduled Monument	LIST ENTRY NUMBER:	1015696
CONDITION:	Generally satisfactory but with significant localised problems	TREND:	Declining
PRINCIPAL VULNERABILITY:	Scrub/tree growth	NEW ENTRY?:	No
OWNER TYPE:	Private	CONTACT:	Keith Miller 0117 975 0670
SITE NAME:	Two round barrows on Wears Hill, Abbotsbury		
DESIGNATION:	Scheduled Monument	LIST ENTRY NUMBER:	1002731
CONDITION:	Generally satisfactory but with significant localised problems	TREND:	Declining
PRINCIPAL VULNERABILITY:	Scrub/tree growth	NEW ENTRY?:	No
OWNER TYPE:	Private	CONTACT:	Keith Miller 0117 975 0670
SITE NAME:	Barrow east of Burnt House Bottom, Alton Pancra	ıs	
DESIGNATION:	Scheduled Monument	LIST ENTRY NUMBER:	1002862
CONDITION:	Generally unsatisfactory with major localised problems	TREND:	Declining
PRINCIPAL VULNERABILITY:	Arable clipping	NEW ENTRY?:	No
OWNER TYPE:	Private	CONTACT:	Katy Hoskyn 0117 975 1311
SITE NAME:	Earthwork 80 yards (70 metres) long, north west of	of Coombe Bottom	, Askerswell
DESIGNATION:	Scheduled Monument	LIST ENTRY NUMBER:	1002734
CONDITION:	Extensive significant problems	TREND:	Declining
PRINCIPAL VULNERABILITY:	Deterioration - in need of management	NEW ENTRY?:	No
OWNER TYPE:	Private	CONTACT:	Katy Hoskyn 0117 975 1311
SITE NAME:	Round barrow north west of Coombe Bottom, As	kerswell	
DESIGNATION:	Scheduled Monument	LIST ENTRY NUMBER:	1003061
CONDITION:	Generally unsatisfactory with major localised problems	TREND:	Declining
PRINCIPAL VULNERABILITY:	Vehicle damage/erosion - extensive	NEW ENTRY?:	No
OWNER TYPE:	Private	CONTACT:	Katy Hoskyn 0117 975 1311
ITE NAME:	Bowl barrow on Beaminster Down 530 metres so	uth east of East Ax	noller Farm, Beaminster
DESIGNATION:	Scheduled Monument	LIST ENTRY NUMBER:	1015049
CONDITION:	Generally unsatisfactory with major localised problems	TREND:	Declining
PRINCIPAL VULNERABILITY:	Arable clipping	NEW ENTRY?:	No
OWNER TYPE:	Mixed, multiple owners	CONTACT:	Katy Hoskyn 0117 975 1311

- Immediate risk of further rapid deterioration or loss of fabric; no
- deterioration or loss of labric; is solution agreed. Immediate risk of further rapid deterioration or loss of fabric; solution agreed but not yet implemented.
- C Slow decay; no solution agreed.
- D Slow decay; solution agreed but not yet implemented.

 E Under repair or in fair to good repair, but no user identified; or under threat of vacancy with no obvious new user (applicable only to buildings capable of beneficial use) use).

Repair scheme in progress and (where applicable) end use or user identified; or functionally redundant buildings with new use agreed but not yet implemented.

NOTE Last year's priority category is shown in brackets (otherwise, New Entry is noted).

ABBREVIATIONS

SITE NAME:	Bowl barrow on Beaminster Down 770 metres	orth east of Higher I	Meerhay Farm, Beaminster
DESIGNATION:	Scheduled Monument	LIST ENTRY NUMBER:	1015050
CONDITION:	Generally unsatisfactory with major localised problems	TREND:	Declining
PRINCIPAL VULNERABILITY:	Arable clipping	NEW ENTRY?:	No
OWNER TYPE:	Mixed, multiple owners	CONTACT:	Katy Hoskyn 0117 975 1311
SITE NAME:	Roman villa south east of East Farm, Bradford Abbas		
DESIGNATION:	Scheduled Monument	LIST ENTRY NUMBER:	1002414
CONDITION:	Generally satisfactory but with minor localised problems	TREND:	Declining
PRINCIPAL VULNERABILITY:	Arable ploughing	NEW ENTRY?:	No
OWNER TYPE:	Educational (independent)	CONTACT:	Katy Hoskyn 0117 975 1311
SITE NAME:	Bell barrow in Highfield Plantation and two bowl barrows immediately north west of Forty Acre Plantation, Bradford Peverell		
DESIGNATION:	Scheduled Monument	LIST ENTRY NUMBER:	1019415
CONDITION:	Generally unsatisfactory with major localised problems	TREND:	Declining
PRINCIPAL VULNERABILITY:	Arable ploughing	NEW ENTRY?:	No
OWNER TYPE:	Private	CONTACT:	Katy Hoskyn 0117 975 1311
SITE NAME:	Bowl barrow 380 metres west of Whitfield Farm	, Bradford Peverell	
DESIGNATION:	Scheduled Monument	LIST ENTRY NUMBER:	1019639
CONDITION:	Generally unsatisfactory with major localised problems	TREND:	Declining
PRINCIPAL VULNERABILITY:	Arable clipping	NEW ENTRY?:	No
OWNER TYPE:	Crown	CONTACT:	Katy Hoskyn 0117 975 1311
ITE NAME:	Group of barrows in Seven Barrow Plantation, Bradford Peverell		
DESIGNATION:	Scheduled Monument	LIST ENTRY NUMBER:	1002812
CONDITION:	Generally unsatisfactory with major localised problems	TREND:	Declining
PRINCIPAL VULNERABILITY:	Animal burrowing - extensive	NEW ENTRY?:	No
OWNER TYPE:	Private	CONTACT:	Katy Hoskyn 0117 975 1311
SITE NAME:	Long barrow and four bowl barrows 500 metres	north west of Whitf	ield Farm, Bradford Peverell
DESIGNATION:	Scheduled Monument	LIST ENTRY NUMBER:	1019416
CONDITION:	Extensive significant problems	TREND:	Declining
PRINCIPAL VULNERABILITY:	Arable ploughing	NEW ENTRY?:	No
OWNER TYPE:	Private	CONTACT:	Katy Hoskyn 0117 975 1311
SITE NAME:	Discontinuous surviving sections of Roman aque	duct, Bradford Pevere	ell / Dorchester
DESIGNATION:	Scheduled Monument	LIST ENTRY NUMBER:	1002730
CONDITION:	Extensive significant problems	TREND:	Declining
PRINCIPAL VULNERABILITY:	Arable clipping	NEW ENTRY?:	No

- Immediate risk of further rapid deterioration or loss of fabric; no
- solution agreed. Immediate risk of further rapid deterioration or loss of fabric; solution agreed but not yet
- implemented.

 C Slow decay; no solution agreed.
- D Slow decay; solution agreed but F not yet implemented.

 E Under repair or in fair to good repair, but no user identified; or under threat of vacancy with no obvious new user (applicable only to buildings capable of beneficial use) use).

Repair scheme in progress and (where applicable) end use or user identified; or functionally redundant buildings with new use agreed but not yet implemented.

NOTE Last year's priority category is shown in brackets (otherwise, New Entry is noted).

ABBREVIATIONS

SITE NAME:	Culliford Tree long barrow and group of round	harrows Broadmayna	/ Whitcombe
DESIGNATION:	Scheduled Monument	LIST ENTRY NUMBER:	1003304
JESIGI WITHOUT.	Generally unsatisfactory with major localised	EIST EINTRI NOTIBER	
CONDITION:	problems	TREND:	Declining
PRINCIPAL VULNERABILITY:	Arable ploughing	NEW ENTRY?:	No
OWNER TYPE:	Mixed, multiple owners	CONTACT:	Katy Hoskyn 0117 975 1311
SITE NAME:	Two bowl barrows on Lord's Down 580 metres	south east of Crawth	norne Farm, Burleston
DESIGNATION:	Scheduled Monument	LIST ENTRY NUMBER:	1017277
CONDITION:	Extensive significant problems	TREND:	Declining
PRINCIPAL VULNERABILITY:	Arable ploughing	NEW ENTRY?:	No
OWNER TYPE:	Private, multiple owners	CONTACT:	Katy Hoskyn 0117 975 1311
SITE NAME:	Bowl barrow on Wood Hill 310 metres north ea	ast of Cowden, Charn	ninster
DESIGNATION:	Scheduled Monument	LIST ENTRY NUMBER:	1019395
CONDITION:	Extensive significant problems	TREND:	Declining
PRINCIPAL VULNERABILITY:	Arable ploughing	NEW ENTRY?:	No
OWNER TYPE:	Private	CONTACT:	Katy Hoskyn 0117 975 1311
SITE NAME:	Round barrow east of Forston Farm, Charminsto	er	
DESIGNATION:	Scheduled Monument	LIST ENTRY NUMBER:	1002851
CONDITION:	Extensive significant problems	TREND:	Declining
PRINCIPAL VULNERABILITY:	Arable ploughing	NEW ENTRY?:	No
OWNER TYPE:	Private	CONTACT:	Katy Hoskyn 0117 975 1311
SITE NAME:	Group of round barrows north east of Hog Leaz	ze, Cheselbourne	
DESIGNATION:	Scheduled Monument	LIST ENTRY NUMBER:	1002877
CONDITION:	Extensive significant problems	TREND:	Declining
PRINCIPAL VULNERABILITY:	Arable ploughing	NEW ENTRY?:	No
OWNER TYPE:	Private	CONTACT:	Katy Hoskyn 0117 975 1311
SITE NAME:	Round barrow on Cheselbourne West Down, Cheselbourne		
DESIGNATION:	Scheduled Monument	LIST ENTRY NUMBER:	1002878
CONDITION:	Extensive significant problems	TREND:	Declining
PRINCIPAL VULNERABILITY:	Arable ploughing	NEW ENTRY?:	No
OWNER TYPE:	Private	CONTACT:	Katy Hoskyn 0117 975 1311
SITE NAME:	Bowl barrow 360 metres south of Compton Bar	n, Compton Valence	
DESIGNATION:	Scheduled Monument	LIST ENTRY NUMBER:	1019741
CONDITION:	Extensive significant problems	TREND:	Declining
PRINCIPAL VULNERABILITY:	Arable ploughing	NEW ENTRY?:	No
OWNER TYPE:	Private	CONTACT:	Katy Hoskyn 0117 975 1311
SITE NAME:	Settlement south east of Soaper's Hill Plantation	, Compton Valence	
DESIGNATION:	Scheduled Monument	LIST ENTRY NUMBER:	1003234
CONDITION:	Extensive significant problems	TREND:	Declining
CONDITION.			
PRINCIPAL VULNERABILITY:	Arable ploughing	NEW ENTRY?:	No

- B Immediate risk of further rapid deterioration or loss of fabric; solution agreed but not yet implemented.

 C Slow decay; no solution agreed.

- Immediate risk of further rapid deterioration or loss of fabric; no solution agreed. Immediate risk of further rapid deterioration or loss of fabric; solution agreed but not yet implemented.

 Slow decay; solution agreed but for tyet implemented. Under repair or in fair to good repair, but no user identified; or under threat of vacancy with no obvious new user (applicable only to buildings capable of beneficial like) use).

Repair scheme in progress and (where applicable) end use or user identified; or functionally redundant buildings with new use agreed but not yet implemented.

NOTE Last year's priority category is shown in brackets (otherwise, New Entry is noted).

ABBREVIATIONS

SITE NAME:	Bowl barrow 450 metres east of Dennet's Botto	om Barn, Dewlish	
DESIGNATION:	Scheduled Monument	LIST ENTRY NUMBER:	1015427
CONDITION:	Extensive significant problems	TREND:	Declining
PRINCIPAL VULNERABILITY:	Arable ploughing	NEW ENTRY?:	No
OWNER TYPE:	Private	CONTACT:	Katy Hoskyn 0117 975 1311
SITE NAME:	Bowl barrow 550 metres WNW of West End B	Barn, Dewlish	
DESIGNATION:	Scheduled Monument	LIST ENTRY NUMBER:	1015032
CONDITION:	Extensive significant problems	TREND:	Declining
PRINCIPAL VULNERABILITY:	Arable ploughing	NEW ENTRY?:	No
OWNER TYPE:	Commercial company	CONTACT:	Katy Hoskyn 0117 975 1311
SITE NAME:	Earthwork east of Stake Farm, East Chelboroug	h	
DESIGNATION:	Scheduled Monument	LIST ENTRY NUMBER:	1002845
CONDITION:	Generally unsatisfactory with major localised problems	TREND:	Declining
PRINCIPAL VULNERABILITY:	Animal burrowing - extensive	NEW ENTRY?:	No
OWNER TYPE:	Private	CONTACT:	Katy Hoskyn 0117 975 1311
SITE NAME:	Bowl barrow 810 metres NNE of Whatcombe south western part of Black Down, Kingston Ru		f the round barrow cemetery on the
DESIGNATION:	Scheduled Monument	LIST ENTRY NUMBER:	1013845
CONDITION:	Generally unsatisfactory with major localised problems	TREND:	Declining
PRINCIPAL VULNERABILITY:	Animal burrowing - extensive	NEW ENTRY?:	No
OWNER TYPE:	Private	CONTACT:	Katy Hoskyn 0117 975 1311
SITE NAME:	Bell barrow and five bowl barrows 1000 metres round barrow cemetery, Kingston Russell / Littl	south east of Kingsto ebredy	n Russell Farm, part of the Black Dowr
DESIGNATION:	Scheduled Monument	LIST ENTRY NUMBER:	1011693
CONDITION:	Extensive significant problems	TREND:	Declining
PRINCIPAL VULNERABILITY:	Arable ploughing	NEW ENTRY?:	No
OWNER TYPE:	Private, multiple owners	CONTACT:	Katy Hoskyn 0117 975 1311
SITE NAME:	Lime kiln 800 feet (245 metres) north west of L	angton Cross, Langtor	n Herring
DESIGNATION:	Scheduled Monument	LIST ENTRY NUMBER:	1002387
CONDITION:	Generally satisfactory but with minor localised problems	TREND:	Declining
PRINCIPAL VULNERABILITY:	Plant growth	NEW ENTRY?:	No
OWNER TYPE:	Private	CONTACT:	Katy Hoskyn 0117 975 1311
SITE NAME:	Bowl barrow 500 metres west of Well Bottom cemetery, Littlebredy	Wood, forming part o	of the Pitcombe Down round barrow
DESIGNATION:	Scheduled Monument	LIST ENTRY NUMBER:	1013250
CONDITION:	Generally unsatisfactory with major localised problems	TREND:	Declining
PRINCIPAL VULNERABILITY:	Stock erosion - moderate	NEW ENTRY?:	No
OWNER TYPE:	Private	CONTACT:	Katy Hoskyn 0117 975 1311

- implemented.

 C Slow decay; no solution agreed.
- Immediate risk of further rapid deterioration or loss of fabric; no solution agreed. Immediate risk of further rapid deterioration or loss of fabric; solution agreed but not yet implemented.

 D Slow decay; solution agreed but F not yet implemented. Under repair or in fair to good repair, but no user identified; or under threat of vacancy with no obvious new user (applicable only to buildings capable of beneficial like). use).
 - Repair scheme in progress and (where applicable) end use or user identified; or functionally redundant buildings with new use agreed but not yet implemented.

NOTE Last year's priority category is shown in brackets (otherwise, New Entry is noted).

ABBREVIATIONS

SITE NAME:	Bowl barrow 600 metres west of Well Bottom Wocemetery, Littlebredy	ood, forming part o	of the Pitcombe Down round barrow
DESIGNATION:	Scheduled Monument	LIST ENTRY NUMBER:	1013249
CONDITION:	Generally unsatisfactory with major localised problems	TREND:	Declining
PRINCIPAL VULNERABILITY:	Stock erosion - moderate	NEW ENTRY?:	No
OWNER TYPE:	Private	CONTACT:	Katy Hoskyn 0117 975 1311
SITE NAME:	Bowl barrow on Black Down, 870 metres north w	est of the Hardy M	onument, Littlebredy
DESIGNATION:	Scheduled Monument	LIST ENTRY NUMBER:	1019030
CONDITION:	Generally satisfactory but with significant localised problems	TREND:	Declining
PRINCIPAL VULNERABILITY:	Arable clipping	NEW ENTRY?:	No
OWNER TYPE:	Private	CONTACT:	Katy Hoskyn 0117 975 1311
SITE NAME:	Three bowl barrows 300 metres south west of We round barrow cemetery, Littlebredy	ell Bottom Wood,	forming part of the Pitcombe Down
DESIGNATION:	Scheduled Monument	LIST ENTRY NUMBER:	1013251
CONDITION:	Extensive significant problems	TREND:	Declining
PRINCIPAL VULNERABILITY:	Arable ploughing	NEW ENTRY?:	No
OWNER TYPE:	Private	CONTACT:	Katy Hoskyn 0117 975 1311
SITE NAME:	Bowl barrow 550 metres north east of Pitcombe F Littlebredy / Kingston Russell	arm, part of the Bla	ack Down round barrow cemetery,
DESIGNATION:	Scheduled Monument	LIST ENTRY NUMBER:	1011694
CONDITION:	Generally unsatisfactory with major localised problems	TREND:	Declining
PRINCIPAL VULNERABILITY:	Arable clipping	NEW ENTRY?:	No
OWNER TYPE:	Private	CONTACT:	Katy Hoskyn 0117 975 1311
SITE NAME:	Barrow 650 yards (600 metres) north of North Ba	rn Farm, Long Bred	dy
DESIGNATION:	Scheduled Monument	LIST ENTRY NUMBER:	1002798
CONDITION:	Generally unsatisfactory with major localised problems	TREND:	Declining
PRINCIPAL VULNERABILITY:	Arable ploughing	NEW ENTRY?:	No
OWNER TYPE:	Charity (non-heritage)	CONTACT:	Katy Hoskyn 0117 975 1311
SITE NAME:	Lambert's Castle: an Iron Age hillfort 425 metres w post-medieval fair and a telegraph station, Marshwo	vest of Nash Farm, ood	with a bowl barrow, and the sites of
DESIGNATION:	Scheduled Monument	LIST ENTRY NUMBER:	1017035
CONDITION:	Generally satisfactory but with significant localised problems	TREND:	Declining
PRINCIPAL VULNERABILITY:	Scrub/tree growth	NEW ENTRY?:	No
OWNER TYPE:	Charity (heritage)	CONTACT:	Keith Miller 0117 975 0670
ITE NAME:	Earthwork and ancient fields south east of Lyscomb	oe Bottom, Melcon	nbe Horsey / Cheselbourne
DESIGNATION:	Scheduled Monument	LIST ENTRY NUMBER:	1002456
CONDITION:	Generally unsatisfactory with major localised problems	TREND:	Declining
PRINCIPAL VULNERABILITY:	Animal burrowing - extensive	NEW ENTRY?:	No
PRINCIPAL VULNERABILITY: OWNER TYPE:	Animal burrowing - extensive Private	NEW ENTRY?: CONTACT:	No Katy Hoskyn 0117 975 1311

- Immediate risk of further rapid deterioration or loss of fabric; no
- B Immediate risk of further rapid deterioration or loss of fabric; solution agreed but not yet implemented.

 C Slow decay; no solution agreed.

- D Slow decay; solution agreed but F not yet implemented.

 E Under repair or in fair to good repair, but no user identified; or under threat of vacancy with no obvious new user (applicable only to buildings capable of beneficial use) use).

Repair scheme in progress and (where applicable) end use or user identified; or functionally redundant buildings with new use agreed but not yet implemented.

NOTE Last year's priority category is shown in brackets (otherwise, New Entry is noted).

SITE NAME:	Ancient settlement south west of Incombe Wood,	Nether Cerne	
esignation:	Scheduled Monument	LIST ENTRY NUMBER:	1002438
CONDITION:	Generally unsatisfactory with major localised problems	TREND:	Declining
PRINCIPAL VULNERABILITY:	Arable ploughing	NEW ENTRY?:	No
OWNER TYPE:	Commercial company	CONTACT:	Keith Miller 0117 975 0670
ITE NAME:	Bowl barrow 230 metres north east of Great Strode House, Netherbury		
DESIGNATION:	Scheduled Monument	LIST ENTRY NUMBER:	1016372
CONDITION:	Generally unsatisfactory with major localised problems	TREND:	Declining
PRINCIPAL VULNERABILITY:	Arable clipping	NEW ENTRY?:	No
OWNER TYPE:	Private, multiple owners	CONTACT:	Katy Hoskyn 0117 975 1311
SITE NAME:	Upton Fort, a coastal artillery battery and two sea	rchlight emplaceme	nts, Osmington
DESIGNATION:	Scheduled Monument, LB grade II	LIST ENTRY NUMBER:	1021435
CONDITION:	Generally unsatisfactory with major localised problems	TREND:	Declining
PRINCIPAL VULNERABILITY:	Collapse	NEW ENTRY?:	No
OWNER TYPE:	Private, multiple owners	CONTACT:	Katy Hoskyn 0117 975 1311
SITE NAME:	Four barrows on Moigns Down, Owermoigne		
DESIGNATION:	Scheduled Monument	LIST ENTRY NUMBER:	1002774
CONDITION:	Generally unsatisfactory with major localised problems	TREND:	Declining
PRINCIPAL VULNERABILITY:	Arable clipping	NEW ENTRY?:	No
OWNER TYPE:	Private, multiple owners	CONTACT:	Katy Hoskyn 0117 975 1311
SITE NAME:	Round barrow south west of Bourne Farm, Piddlel	hinton	
DESIGNATION:	Scheduled Monument	LIST ENTRY NUMBER:	1004550
CONDITION:	Extensive significant problems	TREND:	Declining
PRINCIPAL VULNERABILITY:	Arable ploughing	NEW ENTRY?:	No
OWNER TYPE:	Commercial company	CONTACT:	Katy Hoskyn 0117 975 1311
SITE NAME:	Two barrows on Little Puddle Hill, Piddlehinton		
DESIGNATION:	Scheduled Monument	LIST ENTRY NUMBER:	1003224
CONDITION:	Generally satisfactory but with significant localised problems	TREND:	Declining
PRINCIPAL VULNERABILITY:	Arable clipping	NEW ENTRY?:	No
OWNER TYPE:	Private	CONTACT:	Katy Hoskyn 0117 975 1311
SITE NAME:	Two barrows west of Little Piddle Down, Piddlehi	nton	
DESIGNATION:	Scheduled Monument	LIST ENTRY NUMBER:	1002805
CONDITION:	Extensive significant problems	TREND:	Declining
PRINCIPAL VULNERABILITY:	Arable ploughing	NEW ENTRY?:	No
OWNER TYPE:	Private	CONTACT:	Katy Hoskyn 0117 975 1311

- Immediate risk of further rapid deterioration or loss of fabric; no
- B Immediate risk of further rapid deterioration or loss of fabric; solution agreed but not yet implemented.

 C Slow decay; no solution agreed.

- D Slow decay; solution agreed but not yet implemented.

 E Under repair or in fair to good repair, but no user identified; or under threat of vacancy with no obvious new user (applicable only to buildings capable of beneficial use) use).

Repair scheme in progress and (where applicable) end use or user identified; or functionally redundant buildings with new use agreed but not yet implemented.

NOTE Last year's priority category is shown in brackets (otherwise, New Entry is noted).

ABBREVIATIONS

TE NAME:	Bowl barrow on Plush Hill 600 metres ESE of Lowe		
esignation:	Scheduled Monument	LIST ENTRY NUMBER:	1015037
CONDITION:	Generally satisfactory but with significant localised problems	TREND:	Declining
PRINCIPAL VULNERABILITY:	Arable clipping	NEW ENTRY?:	No
WNER TYPE:	Private	CONTACT:	Katy Hoskyn 0117 975 131
TE NAME:	Bowl barrow on Pond Eweleaze 500 metres north	east of Dole's Ash	Farm, Piddletrenthide
DESIGNATION:	Scheduled Monument	LIST ENTRY NUMBER:	1015035
CONDITION:	Extensive significant problems	TREND:	Declining
PRINCIPAL VULNERABILITY:	Arable ploughing	NEW ENTRY?:	No
OWNER TYPE:	Commercial company	CONTACT:	Katy Hoskyn 0117 975 131
SITE NAME:	Round barrow on Hog Leaze, Piddletrenthide		
DESIGNATION:	Scheduled Monument	LIST ENTRY NUMBER:	1003238
CONDITION:	Generally unsatisfactory with major localised problems	TREND:	Declining
PRINCIPAL VULNERABILITY:	Arable clipping	NEW ENTRY?:	No
OWNER TYPE:	Private	CONTACT:	Katy Hoskyn 0117 975 131
SITE NAME:	Pilsdon Pen hillfort and associated remains, Pilsdon		
DESIGNATION:	Scheduled Monument	LIST ENTRY NUMBER:	1019394
CONDITION:	Generally unsatisfactory with major localised problems	TREND:	Declining
PRINCIPAL VULNERABILITY:	Scrub/tree growth	NEW ENTRY?:	No
OWNER TYPE:	Charity (heritage)	CONTACT:	Keith Miller 0117 975 0670
SITE NAME:	Bowl barrow on Black Down, 80 metres south east	t of the Hardy Mor	nument, Portesham
DESIGNATION:	Scheduled Monument	LIST ENTRY NUMBER:	1017374
CONDITION:	Generally satisfactory but with significant localised problems	TREND:	Declining
PRINCIPAL VULNERABILITY:	Animal burrowing - extensive	NEW ENTRY?:	No
OWNER TYPE:	Charity (heritage)	CONTACT:	Katy Hoskyn 0117 975 131
SITE NAME:	Helstone burial chamber, Portesham		
DESIGNATION:	Scheduled Monument	LIST ENTRY NUMBER:	1002693
CONDITION:	Generally unsatisfactory with major localised problems	TREND:	Declining
PRINCIPAL VULNERABILITY:	Stock erosion - extensive	NEW ENTRY?:	Yes
OWNER TYPE:	Private	CONTACT:	Katy Hoskyn 0117 975 131
SITE NAME:	Round barrow north east of Friar Waddon, Portes	ham	
DESIGNATION:	Scheduled Monument	LIST ENTRY NUMBER:	1002488
CONDITION:	Generally unsatisfactory with major localised problems	TREND:	Declining
	F		
PRINCIPAL VULNERABILITY:	Arable clipping	NEW ENTRY?:	No

- B Immediate risk of further rapid deterioration or loss of fabric; solution agreed but not yet implemented.

 C Slow decay; no solution agreed.

- Immediate risk of further rapid deterioration or loss of fabric; no solution agreed.

 Immediate risk of further rapid deterioration or loss of fabric; solution agreed but not yet implemented.

 Slow decay; solution agreed but not yet implemented.

 Under repair or in fair to good repair, but no user identified; or under threat of vacancy with no obvious new user (applicable only to buildings capable of beneficial lise) use).

Repair scheme in progress and (where applicable) end use or user identified; or functionally redundant buildings with new use agreed but not yet implemented.

NOTE Last year's priority category is shown in brackets (otherwise, New Entry is noted).

ABBREVIATIONS

SITE NAME:	Two bowl barrows on Black Down immediately	east of the Hardy Mo	onument, Portesham
DESIGNATION:	Scheduled Monument	LIST ENTRY NUMBER:	1016729
CONDITION:	Generally unsatisfactory with major localised problems	TREND:	Declining
PRINCIPAL VULNERABILITY:	Scrub/tree growth	NEW ENTRY?:	No
OWNER TYPE:	Charity (heritage)	CONTACT:	Katy Hoskyn 0117 975 131
SITE NAME:	Two round barrows on Ridgeway, Portesham		
DESIGNATION:	Scheduled Monument	LIST ENTRY NUMBER:	1002758
CONDITION:	Generally unsatisfactory with major localised problems	TREND:	Declining
PRINCIPAL VULNERABILITY:	Arable clipping	NEW ENTRY?:	No
OWNER TYPE:	Mixed, multiple owners	CONTACT:	Katy Hoskyn 0117 975 131
SITE NAME:	Barrow near east boundary of parish, Powerstoo	ck	
DESIGNATION:	Scheduled Monument	LIST ENTRY NUMBER:	1002809
CONDITION:	Generally unsatisfactory with major localised problems	TREND:	Declining
PRINCIPAL VULNERABILITY:	Arable clipping	NEW ENTRY?:	No
OWNER TYPE:	Private	CONTACT:	Katy Hoskyn 0117 975 131
SITE NAME:	Group of barrows east of Northdown Barn, Pox	well	
DESIGNATION:	Scheduled Monument	LIST ENTRY NUMBER:	1002770
CONDITION:	Extensive significant problems	TREND:	Declining
PRINCIPAL VULNERABILITY:	Arable ploughing	NEW ENTRY?:	No
OWNER TYPE:	Commercial company	CONTACT:	Katy Hoskyn 0117 975 131
ITE NAME:	Round barrow west of Druce Higher Barn, Pudo	lletown	
DESIGNATION:	Scheduled Monument	LIST ENTRY NUMBER:	1002874
CONDITION:	Extensive significant problems	TREND:	Declining
PRINCIPAL VULNERABILITY:	Arable ploughing	NEW ENTRY?:	No
OWNER TYPE:	Private	CONTACT:	Katy Hoskyn 0117 975 131
ITE NAME:	Three round barrows on Puddletown Down, Pu	ddletown	
DESIGNATION:	Scheduled Monument	LIST ENTRY NUMBER:	1002450
CONDITION:	Extensive significant problems	TREND:	Declining
PRINCIPAL VULNERABILITY:	Arable ploughing	NEW ENTRY?:	No
OWNER TYPE:	Private	CONTACT:	Katy Hoskyn 0117 975 131
SITE NAME:	Two round barrows south west of Well House	Cottage, Puddletown	
DESIGNATION:	Scheduled Monument	LIST ENTRY NUMBER:	1002875
CONDITION:	Extensive significant problems	TREND:	Declining
PRINCIPAL VULNERABILITY:	Arable ploughing	NEW ENTRY?:	No
OWNER TYPE:	Private	CONTACT:	Katy Hoskyn 0117 975 131

- Immediate risk of further rapid deterioration or loss of fabric; no
- B Immediate risk of further rapid deterioration or loss of fabric; solution agreed but not yet implemented.

 C Slow decay; no solution agreed.

- D Slow decay; solution agreed but not yet implemented.

 E Under repair or in fair to good repair, but no user identified; or under threat of vacancy with no obvious new user (applicable only to buildings capable of beneficial use) use).

Repair scheme in progress and (where applicable) end use or user identified; or functionally redundant buildings with new use agreed but not yet implemented.

NOTE Last year's priority category is shown in brackets (otherwise, New Entry is noted).

ABBREVIATIONS

SITE NAME:	Bowl barrow 400 metres north east of Look Farm,	Puncknowle	
DESIGNATION:	Scheduled Monument	LIST ENTRY NUMBER:	1016370
CONDITION:	Generally unsatisfactory with major localised problems	TREND:	Declining
PRINCIPAL VULNERABILITY:	Animal burrowing - extensive	NEW ENTRY?:	No
OWNER TYPE:	Private	CONTACT:	Katy Hoskyn 0117 975 1311
ITE NAME:	Bell barrow 70 metres west of Fidler's Green, Stins	sford	
DESIGNATION:	Scheduled Monument	LIST ENTRY NUMBER:	1017262
CONDITION:	Generally unsatisfactory with major localised problems	TREND:	Declining
PRINCIPAL VULNERABILITY:	Animal burrowing - extensive	NEW ENTRY?:	No
OWNER TYPE:	Commercial company	CONTACT:	Katy Hoskyn 0117 975 1311
SITE NAME:	Roman fort on Waddon Hill, Stoke Abbott		
DESIGNATION:	Scheduled Monument	LIST ENTRY NUMBER:	1002410
CONDITION:	Generally unsatisfactory with major localised problems	TREND:	Declining
PRINCIPAL VULNERABILITY:	Digging	NEW ENTRY?:	No
OWNER TYPE:	Private	CONTACT:	Katy Hoskyn 0117 975 1311
SITE NAME:	Round barrow north east of Hog Hill Barn, Stratto	n	
DESIGNATION:	Scheduled Monument	LIST ENTRY NUMBER:	1003237
CONDITION:	Generally unsatisfactory with major localised problems	TREND:	Declining
PRINCIPAL VULNERABILITY:	Dumping	NEW ENTRY?:	No
OWNER TYPE:	Private	CONTACT:	Katy Hoskyn 0117 975 1311
SITE NAME:	Round barrow north west of Jackman's Cross, Stra	itton	
DESIGNATION:	Scheduled Monument	LIST ENTRY NUMBER:	1002470
CONDITION:	Extensive significant problems	TREND:	Declining
PRINCIPAL VULNERABILITY:	Arable ploughing	NEW ENTRY?:	No
OWNER TYPE:	Private	CONTACT:	Katy Hoskyn 0117 975 131
SITE NAME:	Round barrow on Stratton Down, Stratton		
DESIGNATION:	Scheduled Monument	LIST ENTRY NUMBER:	1002871
CONDITION:	Generally satisfactory but with significant localised problems	TREND:	Unknown
PRINCIPAL VULNERABILITY:	Scrub/tree growth	NEW ENTRY?:	No
OWNER TYPE:	Private	CONTACT:	Katy Hoskyn 0117 975 1311
SITE NAME:	Bowl barrow on Eype Down 275 metres east of Fr	ogmore Farm, Sym	ondsbury
DESIGNATION:	Scheduled Monument	LIST ENTRY NUMBER:	1016100
CONDITION:	Generally unsatisfactory with major localised problems	TREND:	Declining
PRINCIPAL VULNERABILITY:	Plant growth	NEW ENTRY?:	No
OWNER TYPE:	Private	CONTACT:	Katy Hoskyn 0117 975 1311

- Immediate risk of further rapid deterioration or loss of fabric; no
- deterioration or loss of labric; is solution agreed. Immediate risk of further rapid deterioration or loss of fabric; solution agreed but not yet implemented.
- C Slow decay; no solution agreed.
- D Slow decay; solution agreed but not yet implemented.

 E Under repair or in fair to good repair, but no user identified; or under threat of vacancy with no obvious new user (applicable only to buildings capable of beneficial use) use).

Repair scheme in progress and (where applicable) end use or user identified; or functionally redundant buildings with new use agreed but not yet implemented.

NOTE Last year's priority category is shown in brackets (otherwise, New Entry is noted).

ABBREVIATIONS

- Immediate risk of further rapid deterioration or loss of fabric; no
- B Immediate risk of further rapid deterioration or loss of fabric; solution agreed but not yet implemented.

 C Slow decay; no solution agreed.

- D Slow decay; solution agreed but F not yet implemented.

 E Under repair or in fair to good repair, but no user identified; or under threat of vacancy with no obvious new user (applicable only to buildings capable of beneficial use) use).

Repair scheme in progress and (where applicable) end use or user identified; or functionally redundant buildings with new use agreed but not yet implemented.

NOTE Last year's priority category is shown in brackets (otherwise, New Entry is noted).

ABBREVIATIONS

HERITAGE AT RISK 2016 / SOU				
SITE NAME:	Three bowl barrows 530 metres and 350 metres	s north east of White	ombe Barn, Whitcombe	
DESIGNATION:	Scheduled Monument	LIST ENTRY NUMBER:	1019413	
CONDITION:	Extensive significant problems	TREND:	Declining	
PRINCIPAL VULNERABILITY:	Arable ploughing	NEW ENTRY?:	No	
OWNER TYPE:	Private	CONTACT:	Katy Hoskyn 0117 975 1311	
SITE NAME:	Oval barrow and three bowl barrows 250 metres and 330 metres south of Whitcombe Barn, Whitcombe Broadmayne			
designation:	Scheduled Monument	LIST ENTRY NUMBER:	1019414	
CONDITION:	Extensive significant problems	TREND:	Declining	
PRINCIPAL VULNERABILITY:	Arable ploughing	NEW ENTRY?:	No	
OWNER TYPE:	Private	CONTACT:	Katy Hoskyn 0117 975 1311	
ITE NAME:	Two round barrows north of Came Farm, Wint	erborne Came		
DESIGNATION:	Scheduled Monument	LIST ENTRY NUMBER:	1002828	
CONDITION:	Extensive significant problems	TREND:	Declining	
PRINCIPAL VULNERABILITY:	Arable ploughing	NEW ENTRY?:	No	
OWNER TYPE:	Private	CONTACT:	Katy Hoskyn 0117 975 1311	
SITE NAME:	Long barrow immediately north west of Maiden	Castle, Winterborne	Monkton	
DESIGNATION:	Scheduled Monument	LIST ENTRY NUMBER:	1015779	
CONDITION:	Extensive significant problems	TREND:	Declining	
PRINCIPAL VULNERABILITY:	Arable ploughing	NEW ENTRY?:	No	
OWNER TYPE:	Crown	CONTACT:	Katy Hoskyn 0117 975 1311	
OWNER TYPE: SITE NAME:	Crown Long barrow, three bell barrows, fancy barrow a Winterborne Monkton			
SITE NAME:	Long barrow, three bell barrows, fancy barrow a			
SITE NAME: DESIGNATION:	Long barrow, three bell barrows, fancy barrow a Winterborne Monkton	and a linear earthwork	x 800 metres north of Maiden Castle,	
DESIGNATION: CONDITION:	Long barrow, three bell barrows, fancy barrow a Winterborne Monkton Scheduled Monument	and a linear earthwork	800 metres north of Maiden Castle,	
DESIGNATION: CONDITION: PRINCIPAL VULNERABILITY:	Long barrow, three bell barrows, fancy barrow a Winterborne Monkton Scheduled Monument Extensive significant problems	and a linear earthwork LIST ENTRY NUMBER: TREND:	800 metres north of Maiden Castle, 1015783 Declining	
ITE NAME: DESIGNATION: CONDITION: PRINCIPAL VULNERABILITY: DWNER TYPE:	Long barrow, three bell barrows, fancy barrow a Winterborne Monkton Scheduled Monument Extensive significant problems Arable ploughing	LIST ENTRY NUMBER: TREND: NEW ENTRY?: CONTACT:	0 800 metres north of Maiden Castle, 1015783 Declining No Katy Hoskyn 0117 975 1311	
DESIGNATION: CONDITION: PRINCIPAL VULNERABILITY: DWNER TYPE: SITE NAME:	Long barrow, three bell barrows, fancy barrow a Winterborne Monkton Scheduled Monument Extensive significant problems Arable ploughing Crown	LIST ENTRY NUMBER: TREND: NEW ENTRY?: CONTACT:	0 800 metres north of Maiden Castle, 1015783 Declining No Katy Hoskyn 0117 975 1311	
DESIGNATION: CONDITION: PRINCIPAL VULNERABILITY: DWNER TYPE: SITE NAME: DESIGNATION:	Long barrow, three bell barrows, fancy barrow a Winterborne Monkton Scheduled Monument Extensive significant problems Arable ploughing Crown Round barrow cemetery immediately south east	LIST ENTRY NUMBER: TREND: NEW ENTRY?: CONTACT: of Maiden Castle, Wi	0 800 metres north of Maiden Castle, 1015783 Declining No Katy Hoskyn 0117 975 1311	
DESIGNATION: CONDITION: PRINCIPAL VULNERABILITY: DWNER TYPE: SITE NAME: DESIGNATION: CONDITION:	Long barrow, three bell barrows, fancy barrow a Winterborne Monkton Scheduled Monument Extensive significant problems Arable ploughing Crown Round barrow cemetery immediately south east Scheduled Monument	LIST ENTRY NUMBER: TREND: NEW ENTRY?: CONTACT: of Maiden Castle, Wi	No Katy Hoskyn 0117 975 1311 interborne Monkton 1015778	
DESIGNATION: CONDITION: PRINCIPAL VULNERABILITY: DWNER TYPE: ITE NAME: DESIGNATION: CONDITION:	Long barrow, three bell barrows, fancy barrow a Winterborne Monkton Scheduled Monument Extensive significant problems Arable ploughing Crown Round barrow cemetery immediately south east Scheduled Monument Extensive significant problems	LIST ENTRY NUMBER: TREND: NEW ENTRY?: CONTACT: Of Maiden Castle, William Castl	No Katy Hoskyn 0117 975 1311 interborne Monkton 1015778 Declining	
DESIGNATION: CONDITION: PRINCIPAL VULNERABILITY: DWNER TYPE: DESIGNATION: CONDITION: PRINCIPAL VULNERABILITY: DWNER TYPE:	Long barrow, three bell barrows, fancy barrow a Winterborne Monkton Scheduled Monument Extensive significant problems Arable ploughing Crown Round barrow cemetery immediately south east Scheduled Monument Extensive significant problems Arable ploughing	LIST ENTRY NUMBER: TREND: NEW ENTRY?: CONTACT: of Maiden Castle, William Entry Number: TREND: NEW ENTRY?: CONTACT:	No Katy Hoskyn 0117 975 1311 Declining No Katy Hoskyn 0117 975 1311 Interborne Monkton 1015778 Declining No Katy Hoskyn 0117 975 1311	
DESIGNATION: CONDITION: PRINCIPAL VULNERABILITY: DWNER TYPE: DESIGNATION: CONDITION: PRINCIPAL VULNERABILITY: DWNER TYPE:	Long barrow, three bell barrows, fancy barrow a Winterborne Monkton Scheduled Monument Extensive significant problems Arable ploughing Crown Round barrow cemetery immediately south east Scheduled Monument Extensive significant problems Arable ploughing Private, multiple owners	LIST ENTRY NUMBER: TREND: NEW ENTRY?: CONTACT: of Maiden Castle, William Entry Number: TREND: NEW ENTRY?: CONTACT:	No Katy Hoskyn 0117 975 1311 Declining No Katy Hoskyn 0117 975 1311 Interborne Monkton 1015778 Declining No Katy Hoskyn 0117 975 1311	
DESIGNATION: DESIGNATION: DESIGNATION: DEVINCIPAL VULNERABILITY: DESIGNATION: DESIGNATION: DESIGNATION: DEVINCIPAL VULNERABILITY: DWNER TYPE: DESIGNATION: DWNER TYPE:	Long barrow, three bell barrows, fancy barrow a Winterborne Monkton Scheduled Monument Extensive significant problems Arable ploughing Crown Round barrow cemetery immediately south east Scheduled Monument Extensive significant problems Arable ploughing Private, multiple owners Settlement remains north of Maiden Castle, Win	LIST ENTRY NUMBER: TREND: NEW ENTRY?: CONTACT: Of Maiden Castle, Willist ENTRY NUMBER: TREND: NEW ENTRY?: CONTACT:	No Katy Hoskyn 0117 975 1311 Declining No Katy Hoskyn 0117 975 1311 Mo Katy Hoskyn 0117 975 1311 Mo Katy Hoskyn 0117 975 1311	
DESIGNATION: CONDITION: PRINCIPAL VULNERABILITY: DESIGNATION: CONDITION: PRINCIPAL VULNERABILITY: DESIGNATION: CONDITION: PRINCIPAL VULNERABILITY: DWNER TYPE: SITE NAME: DESIGNATION: CONDITION:	Long barrow, three bell barrows, fancy barrow a Winterborne Monkton Scheduled Monument Extensive significant problems Arable ploughing Crown Round barrow cemetery immediately south east Scheduled Monument Extensive significant problems Arable ploughing Private, multiple owners Settlement remains north of Maiden Castle, Win Scheduled Monument Generally unsatisfactory with major localised	LIST ENTRY NUMBER: TREND: NEW ENTRY?: CONTACT: Of Maiden Castle, Willist ENTRY NUMBER: TREND: NEW ENTRY?: CONTACT: Atterborne Monkton / I	No Katy Hoskyn 0117 975 1311 Interborne Monkton 1015778 Declining No Katy Hoskyn 0117 975 1311 Corchester 1002409	
DESIGNATION: DESIGNATION: DESIGNATION: DEVINCIPAL VULNERABILITY: DESIGNATION: DESIGNATION: DESIGNATION: DEVINCIPAL VULNERABILITY: DESIGNATION:	Long barrow, three bell barrows, fancy barrow a Winterborne Monkton Scheduled Monument Extensive significant problems Arable ploughing Crown Round barrow cemetery immediately south east Scheduled Monument Extensive significant problems Arable ploughing Private, multiple owners Settlement remains north of Maiden Castle, Win Scheduled Monument Generally unsatisfactory with major localised problems	LIST ENTRY NUMBER: TREND: NEW ENTRY?: CONTACT: Of Maiden Castle, Willist ENTRY NUMBER: TREND: NEW ENTRY?: CONTACT: Iterborne Monkton / I	No Katy Hoskyn 0117 975 1311 Interborne Monkton 1015778 Declining No Katy Hoskyn 0117 975 1311 Interborne Monkton 1015778 Declining No Katy Hoskyn 0117 975 1311 Dorchester 1002409 Declining	
DESIGNATION: CONDITION: PRINCIPAL VULNERABILITY: DWNER TYPE: DESIGNATION: CONDITION: PRINCIPAL VULNERABILITY: DWNER TYPE: DESIGNATION: CONDITION: CONDITION: PRINCIPAL VULNERABILITY: DESIGNATION: CONDITION: PRINCIPAL VULNERABILITY: DWNER TYPE:	Long barrow, three bell barrows, fancy barrow a Winterborne Monkton Scheduled Monument Extensive significant problems Arable ploughing Crown Round barrow cemetery immediately south east Scheduled Monument Extensive significant problems Arable ploughing Private, multiple owners Settlement remains north of Maiden Castle, Win Scheduled Monument Generally unsatisfactory with major localised problems Arable ploughing	LIST ENTRY NUMBER: TREND: NEW ENTRY?: CONTACT: Of Maiden Castle, Wi LIST ENTRY NUMBER: TREND: NEW ENTRY?: CONTACT: INTERPORTE MONKTON / I LIST ENTRY NUMBER: TREND: NEW ENTRY NUMBER: TREND: NEW ENTRY NUMBER: CONTACT:	A 800 metres north of Maiden Castle, 1015783 Declining No Katy Hoskyn 0117 975 1311 Interborne Monkton 1015778 Declining No Katy Hoskyn 0117 975 1311 Dorchester 1002409 Declining No Katy Hoskyn 0117 975 1311	
DESIGNATION: CONDITION: PRINCIPAL VULNERABILITY: DESIGNATION: CONDITION: PRINCIPAL VULNERABILITY: DESIGNATION: CONDITION: PRINCIPAL VULNERABILITY: DESIGNATION: CONDITION: DESIGNATION: CONDITION: DESIGNATION: DESIGNATION: CONDITION: DESIGNATION: DESIGNA	Long barrow, three bell barrows, fancy barrow a Winterborne Monkton Scheduled Monument Extensive significant problems Arable ploughing Crown Round barrow cemetery immediately south east Scheduled Monument Extensive significant problems Arable ploughing Private, multiple owners Settlement remains north of Maiden Castle, Winderstelled Monument Generally unsatisfactory with major localised problems Arable ploughing Crown	LIST ENTRY NUMBER: TREND: NEW ENTRY?: CONTACT: Of Maiden Castle, Wi LIST ENTRY NUMBER: TREND: NEW ENTRY?: CONTACT: INTERPORTE MONKTON / I LIST ENTRY NUMBER: TREND: NEW ENTRY NUMBER: TREND: NEW ENTRY NUMBER: CONTACT:	A 800 metres north of Maiden Castle, 1015783 Declining No Katy Hoskyn 0117 975 1311 Interborne Monkton 1015778 Declining No Katy Hoskyn 0117 975 1311 Dorchester 1002409 Declining No Katy Hoskyn 0117 975 1311	
DESIGNATION: CONDITION: PRINCIPAL VULNERABILITY: DWNER TYPE: DESIGNATION: CONDITION: PRINCIPAL VULNERABILITY: DWNER TYPE: DESIGNATION: CONDITION: CONDITION: DESIGNATION: CONDITION: PRINCIPAL VULNERABILITY: DWNER TYPE: DESIGNATION: CONDITION: PRINCIPAL VULNERABILITY: DWNER TYPE:	Long barrow, three bell barrows, fancy barrow a Winterborne Monkton Scheduled Monument Extensive significant problems Arable ploughing Crown Round barrow cemetery immediately south east Scheduled Monument Extensive significant problems Arable ploughing Private, multiple owners Settlement remains north of Maiden Castle, Win Scheduled Monument Generally unsatisfactory with major localised problems Arable ploughing Crown Group of barrows south of Goldsmith's Plantation	LIST ENTRY NUMBER: TREND: NEW ENTRY?: CONTACT: Of Maiden Castle, William Entry Number: TREND: NEW ENTRY?: CONTACT: Interborne Monkton / Interborne / In	R 800 metres north of Maiden Castle, 1015783 Declining No Katy Hoskyn 0117 975 1311 Interborne Monkton 1015778 Declining No Katy Hoskyn 0117 975 1311 Dorchester 1002409 Declining No Katy Hoskyn 0117 975 1311	
	Long barrow, three bell barrows, fancy barrow a Winterborne Monkton Scheduled Monument Extensive significant problems Arable ploughing Crown Round barrow cemetery immediately south east Scheduled Monument Extensive significant problems Arable ploughing Private, multiple owners Settlement remains north of Maiden Castle, Winderstelled Monument Generally unsatisfactory with major localised problems Arable ploughing Crown Group of barrows south of Goldsmith's Plantation Scheduled Monument	LIST ENTRY NUMBER: TREND: NEW ENTRY?: CONTACT: Of Maiden Castle, Wi LIST ENTRY NUMBER: TREND: NEW ENTRY?: CONTACT: INTERPOOR MONKTON / I LIST ENTRY NUMBER: TREND: NEW ENTRY?: CONTACT: NEW ENTRY?: CONTACT: NEW ENTRY?: CONTACT:	A 800 metres north of Maiden Castle, 1015783 Declining No Katy Hoskyn 0117 975 1311 Interborne Monkton 1015778 Declining No Katy Hoskyn 0117 975 1311 Dorchester 1002409 Declining No Katy Hoskyn 0117 975 1311 Interborne Monkton Int	

- Immediate risk of further rapid deterioration or loss of fabric; no
- B Immediate risk of further rapid deterioration or loss of fabric; solution agreed but not yet implemented.

 C Slow decay; no solution agreed.

- D Slow decay; solution agreed but F not yet implemented.

 E Under repair or in fair to good repair, but no user identified; or under threat of vacancy with no obvious new user (applicable only to buildings capable of beneficial use) use).
 - Repair scheme in progress and (where applicable) end use or user identified; or functionally redundant buildings with new use agreed but not yet implemented.

NOTE Last year's priority category is shown in brackets (otherwise, New Entry is noted).

ABBREVIATIONS

SITE NAME:	Group of round barrows near Eweleaze Barn, Win	terborne St. Martir	า
DESIGNATION:	Scheduled Monument	LIST ENTRY NUMBER:	1002756
CONDITION:	Extensive significant problems	TREND:	Declining
PRINCIPAL VULNERABILITY:	Animal burrowing - extensive	NEW ENTRY?:	No
OWNER TYPE:	Mixed, multiple owners	CONTACT:	Katy Hoskyn 0117 975 1311
ITE NAME:	Group of round barrows on and to east of Great H	Hill, Winterborne S	t. Martin
DESIGNATION:	Scheduled Monument	LIST ENTRY NUMBER:	1004564
CONDITION:	Generally unsatisfactory with major localised problems	TREND:	Declining
PRINCIPAL VULNERABILITY:	Animal burrowing - extensive	NEW ENTRY?:	No
OWNER TYPE:	Commercial company, multiple owners	CONTACT:	Katy Hoskyn 0117 975 1311
SITE NAME:	Round barrow north of Ridgeway, Winterborne St	. Martin	
DESIGNATION:	Scheduled Monument	LIST ENTRY NUMBER:	1002759
CONDITION:	Extensive significant problems	TREND:	Declining
RINCIPAL VULNERABILITY:	Arable ploughing	NEW ENTRY?:	No
OWNER TYPE:	Crown	CONTACT:	Katy Hoskyn 0117 975 1311
ITE NAME:	Round barrows on Four Barrow Hill, Winterborne	St. Martin	
DESIGNATION:	Scheduled Monument	LIST ENTRY NUMBER:	1002755
CONDITION:	Extensive significant problems	TREND:	Declining
PRINCIPAL VULNERABILITY:	Animal burrowing - extensive	NEW ENTRY?:	No
OWNER TYPE:	Private, multiple owners	CONTACT:	Katy Hoskyn 0117 975 1311
SITE NAME:	Round barrows on Grove Hill, Winterborne St. Martin		
DESIGNATION:	Scheduled Monument	LIST ENTRY NUMBER:	1002757
CONDITION:	Extensive significant problems	TREND:	Declining
PRINCIPAL VULNERABILITY:	Arable ploughing	NEW ENTRY?:	No
OWNER TYPE:	Mixed, multiple owners	CONTACT:	Katy Hoskyn 0117 975 1311
SITE NAME:	Three barrows south of Hart Hill Plantation, Winte	erborne St. Martin	
DESIGNATION:	Scheduled Monument	LIST ENTRY NUMBER:	1002814
CONDITION:	Extensive significant problems	TREND:	Declining
PRINCIPAL VULNERABILITY:	Arable ploughing	NEW ENTRY?:	No
OWNER TYPE:	Private	CONTACT:	Katy Hoskyn 0117 975 1311
ITE NAME:	Two barrows at Rew, Winterborne St. Martin		
DESIGNATION:	Scheduled Monument	LIST ENTRY NUMBER:	1002811
CONDITION:	Generally unsatisfactory with major localised problems	TREND:	Declining
PRINCIPAL VULNERABILITY:	Arable clipping	NEW ENTRY?:	No
OWNER TYPE:	Private	CONTACT:	Katy Hoskyn 0117 975 1311
ITE NAME:	Group of round barrows on Shorn Hill and Bronkh	nam Hill, Winterbo	rne St. Martin / Portesham
DESIGNATION:	Scheduled Monument	LIST ENTRY NUMBER:	1002699
CONDITION:	Generally satisfactory but with significant localised problems	TREND:	Declining
PRINCIPAL VULNERABILITY:	Dumping	NEW ENTRY?:	No
OWNER TYPE:	Mixed, multiple owners	CONTACT:	Katy Hoskyn 0117 975 1311

- Immediate risk of further rapid deterioration or loss of fabric; no
- B Immediate risk of further rapid deterioration or loss of fabric; solution agreed but not yet implemented.

 C Slow decay; no solution agreed.

- D Slow decay; solution agreed but F not yet implemented.

 E Under repair or in fair to good repair, but no user identified; or under threat of vacancy with no obvious new user (applicable only to buildings capable of beneficial use) use).

Repair scheme in progress and (where applicable) end use or user identified; or functionally redundant buildings with new use agreed but not yet implemented.

NOTE Last year's priority category is shown in brackets (otherwise, New Entry is noted).

ABBREVIATIONS

SITE NAME:	Bell barrow 100 metres south of Winterbourne Poor Lot, part of the Winterbourne Poor Lot round barrow cemetery, Winterbourne Abbas			
DESIGNATION:	Scheduled Monument	LIST ENTRY NUMBER:	1012027	
CONDITION:	Generally unsatisfactory with major localised problems	TREND:	Declining	
PRINCIPAL VULNERABILITY:	Arable clipping	NEW ENTRY?:	No	
OWNER TYPE:	Private	CONTACT:	Katy Hoskyn 0117 975 1311	
SITE NAME:	Bowl barrow 400 metres north east of Manor Fart Winterbourne Abbas	m, part of the Poun	d Hill round barrow cemetery,	
DESIGNATION:	Scheduled Monument	LIST ENTRY NUMBER:	1011692	
CONDITION:	Generally unsatisfactory with major localised problems	TREND:	Declining	
PRINCIPAL VULNERABILITY:	Arable clipping	NEW ENTRY?:	No	
OWNER TYPE:	Unknown	CONTACT:	Katy Hoskyn 0117 975 1311	
SITE NAME:	Bowl barrow 450 metres north east of Manor Fare Winterbourne Abbas	m, part of the Poun	d Hill round barrow cemetery,	
DESIGNATION:	Scheduled Monument	LIST ENTRY NUMBER:	1011691	
CONDITION:	Generally unsatisfactory with major localised problems	TREND:	Declining	
PRINCIPAL VULNERABILITY:	Arable clipping	NEW ENTRY?:	No	
OWNER TYPE:	Unknown	CONTACT:	Katy Hoskyn 0117 975 1311	
SITE NAME:	Triple barrow and bowl barrow forming part of a barrow cemetery and part of an associated field system 2 metres north east of Winterbourne Poor Lot, Winterbourne Abbas			
DESIGNATION:	Scheduled Monument	LIST ENTRY NUMBER:	1012030	
CONDITION:	Generally satisfactory but with significant localised problems	TREND:	Declining	
PRINCIPAL VULNERABILITY:	Animal burrowing - extensive	NEW ENTRY?:	No	
OWNER TYPE:	Unknown	CONTACT:	Katy Hoskyn 0117 975 1311	
SITE NAME:	Two bell barrows 15 metres north of Well Bottor Winterbourne Abbas	m Wood, part of th	e Poor Lot round barrow cemetery,	
DESIGNATION:	Scheduled Monument	LIST ENTRY NUMBER:	1012029	
CONDITION:	Generally unsatisfactory with major localised problems	TREND:	Declining	
PRINCIPAL VULNERABILITY:	Scrub/tree growth	NEW ENTRY?:	No	
OWNER TYPE:	Unknown	CONTACT:	Katy Hoskyn 0117 975 1311	
SITE NAME:	Four round barrows north west of Blagdon Barn,	Winterbourne Stee	pleton	
DESIGNATION:	Scheduled Monument	LIST ENTRY NUMBER:	1002750	
CONDITION:	Extensive significant problems	TREND:	Declining	
PRINCIPAL VULNERABILITY:	Arable ploughing	NEW ENTRY?:	No	
OWNER TYPE:	Commercial company	CONTACT:	Katy Hoskyn 0117 975 1311	
SITE NAME:	Long barrow on Pound Hill, Winterbourne Steeple	eton		
DESIGNATION:	Scheduled Monument	LIST ENTRY NUMBER:	1002687	
CONDITION:	Extensive significant problems	TREND:	Declining	
PRINCIPAL VULNERABILITY:	Arable ploughing	NEW ENTRY?:	No	
OWNER TYPE:	Private	CONTACT:	Katy Hoskyn 0117 975 1311	

- Immediate risk of further rapid deterioration or loss of fabric; no
- B Immediate risk of further rapid deterioration or loss of fabric; solution agreed but not yet implemented.

 C Slow decay; no solution agreed.

- D Slow decay; solution agreed but F not yet implemented.

 E Under repair or in fair to good repair, but no user identified; or under threat of vacancy with no obvious new user (applicable only to buildings capable of beneficial use) use).

Repair scheme in progress and (where applicable) end use or user identified; or functionally redundant buildings with new use agreed but not yet implemented.

NOTE Last year's priority category is shown in brackets (otherwise, New Entry is noted).

ABBREVIATIONS

SITE NAME:	Round barrow on Pound Hill, Winterbourne Steep	leton		
DESIGNATION:	Scheduled Monument	LIST ENTRY NUMBER:	1002870	
CONDITION:	Extensive significant problems	TREND:	Declining	
PRINCIPAL VULNERABILITY:	Arable ploughing	NEW ENTRY?:	No	
OWNER TYPE:	Private	CONTACT:	Katy Hoskyn 0117 975 1311	
SITE NAME:	Round barrow south west of village, Winterbourne Steepleton			
DESIGNATION:	Scheduled Monument	LIST ENTRY NUMBER:	1002751	
CONDITION:	Generally unsatisfactory with major localised problems	TREND:	Declining	
PRINCIPAL VULNERABILITY:	Animal burrowing - moderate	NEW ENTRY?:	No	
OWNER TYPE:	Commercial company	CONTACT:	Katy Hoskyn 0117 975 1311	
SITE NAME:	Round barrows on Sheep Down, Winterbourne St	eepleton		
DESIGNATION:	Scheduled Monument	LIST ENTRY NUMBER:	1003306	
CONDITION:	Extensive significant problems	TREND:	Declining	
PRINCIPAL VULNERABILITY:	Arable ploughing	NEW ENTRY?:	No	
OWNER TYPE:	Private	CONTACT:	Katy Hoskyn 0117 975 1311	
SITE NAME:	Three round barrows east of Smitten Corner, Winterbourne Steepleton			
DESIGNATION:	Scheduled Monument	LIST ENTRY NUMBER:	1003308	
CONDITION:	Generally satisfactory but with significant localised problems	TREND:	Declining	
PRINCIPAL VULNERABILITY:	Scrub/tree growth	NEW ENTRY?:	No	
OWNER TYPE:	Commercial company	CONTACT:	Katy Hoskyn 0117 975 131	
SITE NAME:	Two round barrows on North Hill, Winterbourne	Steepleton		
DESIGNATION:	Scheduled Monument	LIST ENTRY NUMBER:	1002865	
CONDITION:	Generally unsatisfactory with major localised problems	TREND:	Declining	
PRINCIPAL VULNERABILITY:	Arable clipping	NEW ENTRY?:	No	
OWNER TYPE:	Commercial company	CONTACT:	Katy Hoskyn 0117 975 131	
SITE NAME:	Group of barrows near Big Wood, Winterbourne	Steepleton / Winte	rbourne Abbas	
DESIGNATION:	Scheduled Monument, part in RPG grade II	LIST ENTRY NUMBER:	1002696	
CONDITION:	Extensive significant problems	TREND:	Declining	
PRINCIPAL VULNERABILITY:	Arable ploughing	NEW ENTRY?:	No	
OWNER TYPE:	Private	CONTACT:	Katy Hoskyn 0117 975 131	
SITE NAME:	Bowl barrow one kilometre south west of Manor I	Farm, Wraxall		
DESIGNATION:	Scheduled Monument	LIST ENTRY NUMBER:	1015051	
CONDITION:	Generally satisfactory but with significant localised problems	TREND:	Declining	
PRINCIPAL VULNERABILITY:	Arable ploughing	NEW ENTRY?:	No	
OWNER TYPE:	Private	CONTACT:	Katy Hoskyn 0117 975 131	

- A Immediate risk of further rapid deterioration or loss of fabric; no
- B Immediate risk of further rapid deterioration or loss of fabric; solution agreed but not yet implemented.

 C Slow decay; no solution agreed.

- D Slow decay; solution agreed but F not yet implemented.

 E Under repair or in fair to good repair, but no user identified; or under threat of vacancy with no obvious new user (applicable only to buildings capable of beneficial use) use).

Repair scheme in progress and (where applicable) end use or user identified; or functionally redundant buildings with new use agreed but not yet implemented.

NOTE Last year's priority category is shown in brackets (otherwise, New Entry is noted).

ABBREVIATIONS

OWNER TYPE:

OWNER TYPE:

LIST ENTRY NUMBER:

LIST ENTRY NUMBER:

LIST ENTRY NUMBER:



© Historic England

SITE NAME:

Kingston Maurward, Stinsford

Registered Park and Garden grade II*, 8 LBs, part in SM, part in CA

CONDITION:

Generally satisfactory but with minor localised problems

VULNERABILITY:

High

TREND:

Stable

NEW ENTRY?:

No

1000719

Educational (state sector)

Designed landscape around early C18 house with notable Edwardian gardens open to the public. House forms nucleus of expanding land-based college. Many post-war buildings which impact on view lines and appreciation of designed landscape. In 2011 Natural England grant aided a restoration plan for part of the park. However, further development proposals have had the potential to cause harm to the integrity of the heritage asset and Historic England is of the view that a masterplan is required to guide future development.

Contact: Kim Auston 0117 975 0696

WEYMOUTH AND PORTLAND



© Historic England Archive

SITE NAME:	Rufus Castle, Church Ope Road, Easton, Portland
DESIGNATION:	Scheduled Monument and Listed Buildings - I grade I; I grade II*, LB grade II, WHS
CONDITION:	Poor
OCCUPANCY:	N/A
PRIORITY CATEGORY:	C (C)

LIST ENTRY NUMBER: 1002698 and 1280727; 1205384

Private

Present structure probably late C15, on site of earlier building captured in 1142 by Earl Robert of Gloucester. Ruinous and in need of conservative repair and consolidation. Scheme of repair and urgent works carried out in 2010 with Historic England grant. Historic England notified early 2016 that site is to be sold.

Contact: Sarah Ball 0117 975 0666



© Historic England Archive

SITE NAME:	Church of St Peter, Grove Road, Grove, Portland
DESIGNATION:	Listed Building grade II*
CONDITION:	Poor
OCCUPANCY:	Vacant/not in use
PRIORITY CATEGORY:	C (C)
OWNER TYPE:	Private

1205607

style, erected in 1872. Designed by Major General Edmund du Cane, built by convict labour from Portland's prison and later transferred to the parish. No longer used for worship and in poor condition. Vulnerability increased by period of ownership by a scrap merchant. Relatively complete interior of interest as an undivided space and with robust contemporary fittings. Condition survey commissioned (May 2015) and West Dorset District Council in discussions with current owners.

Former Church of England church in robust Romanesque

Contact: Jacqueline Martinez 0117 975 2232



© Historic England

SITE NAME:	Maiden Street Methodist Church, Maiden Street, Weymouth
DESIGNATION:	Listed Building grade II*
CONDITION:	Very bad
OCCUPANCY:	Vacant/not in use
PRIORITY CATEGORY:	C (C)
OWNER TYPE:	Private

1142294

Former Methodist church. Fire in January 2002 left the church a gutted, roofless ruin. Subsequent health and safety works completely cleared the interior. Consent has been granted but not implemented for conversion / reconstruction to a mixed residential and commercial use. An application was submitted for restoration of part of the building. The site changed hands in early 2016 and Historic England is working to move discussions forward with the new owner.

Contact: Sarah Ball 0117 975 0666

SITE NAME:	Group of round barrows on Ridgeway		
DESIGNATION:	Scheduled Monument	LIST ENTRY NUMBER:	1002760
CONDITION:	Extensive significant problems	TREND:	Declining
PRINCIPAL VULNERABILITY:	Arable ploughing	NEW ENTRY?:	No
OWNER TYPE:	Mixed, multiple owners	CONTACT:	Katy Hoskyn 0117 975 1311

PRIORITY CATEGORIES

- A Immediate risk of further rapid deterioration or loss of fabric; no solution agreed.
- solution agreed.

 B Immediate risk of further rapid deterioration or loss of fabric; solution agreed but not yet implemented.
- C Slow decay; no solution agreed.
- Slow decay; solution agreed but F not yet implemented.
- E Under repair or in fair to good repair, but no user identified; or under threat of vacancy with no obvious new user (applicable only to buildings capable of beneficial use).
- Repair scheme in progress and (where applicable) end use or user identified; or functionally redundant buildings with new use agreed but not yet implemented.

Last year's priority category is shown in brackets (otherwise, New Entry is noted).

ABBREVIATIONS CA Conservation Area LB Listed Building LOCAL Planning Authority NP National Park RPG Registered Park and Garden SM Scheduled Monument UA Unitary Authority WHS World Heritage Site

SITE NAME:	Battery 200 yards (180 metres) east of the Naval of	emetery, Portland	
DESIGNATION:	Scheduled Monument	LIST ENTRY NUMBER:	1002412
CONDITION:	Generally unsatisfactory with major localised problems	TREND:	Declining
PRINCIPAL VULNERABILITY:	Scrub/tree growth	NEW ENTRY?:	No
OWNER TYPE:	Government or agency	CONTACT:	Katy Hoskyn 0117 975 1311
SITE NAME:	RAF Portland, site of Rotor early warning radar sta	ation, Portland	
DESIGNATION:	Scheduled Monument	LIST ENTRY NUMBER:	1021302
CONDITION:	Extensive significant problems	TREND:	Declining
PRINCIPAL VULNERABILITY:	Other	NEW ENTRY?:	No
OWNER TYPE:	Commercial company	CONTACT:	Katy Hoskyn 0117 975 1311
SITE NAME:	The Verne Citadel, Portland		
DESIGNATION:	Scheduled Monument, 4 LBs	LIST ENTRY NUMBER:	1002411
CONDITION:	Generally satisfactory but with significant localised problems	TREND:	Improving
PRINCIPAL VULNERABILITY:	Deterioration - in need of management	NEW ENTRY?:	No
OWNER TYPE:	Mixed, multiple owners	CONTACT:	Katy Hoskyn 0117 975 1311
SITE NAME:	Lodmoor Hill		
DESIGNATION:	Conservation Area	NEW ENTRY?:	No
CONDITION:	Fair	TREND:	Deteriorating
VULNERABILITY:	Medium	CONTACT:	Colin Ellis (LPA) 01305 838334

GLOUCESTERSHIRE

CHELTENHAM



SITE NAME: Church of St Mark, Church Road, Cheltenham Listed Place of Worship grade II DESIGNATION: CONDITION: Poor PRIORITY CATEGORY: C (C) Religious organisation OWNER TYPE: LIST ENTRY NUMBER: 1386790

Parish church built in 1860-66 by John Middleton, with transepts of 1888, Drilled Cotswold stone with Bath stone quoins and dressings, Forest of Dean stone forming alternating polychromy in voussoirs (wedge shaped stones); red tile roof. Gothic Revival, Decorated style. Nave roof is in poor condition. Plain clay tile loss on the north vestry and chancel roofs were repaired in 2015. Water ingress in some areas is exacerbating the poor condition of the interior.

Contact: Chris Miners 0117 975 1308

© Historic England



© Historic England

SITE NAME:	Church of St Luke, College Road, Cheltenham
DESIGNATION:	Listed Place of Worship grade II, CA
CONDITION:	Poor
PRIORITY CATEGORY:	D (C)
OWNER TYPE:	Religious organisation
LIST ENTRY NUMBER:	1387880

Church built in 1853-54 by Frederick W Ordish, partly intended for schoolboys from nearby Cheltenham College. Drilled Cotswold stone with ashlar quoins and dressings and with plain tile roof. Middle Pointed style. Cruciform plan with west tower; four-bay aisled nave with clerestory and south porch, crossing with north and south transepts, four-bay chancel with south Lady Chapel, north vestry. West tower has heavily broached spire. The roof covering is in poor condition and the interior is damaged by water ingress. The rainwater goods have been repaired by 2016.

Contact: Chris Miners 0117 975 1308

PRIORITY CATEGORIES

- Immediate risk of further rapid deterioration or loss of fabric; no
- solution agreed. Immediate risk of further rapid deterioration or loss of fabric; solution agreed but not yet implemented.
- C Slow decay; no solution agreed.
- Slow decay; solution agreed but F not yet implemented.
- Under repair or in fair to good repair, but no user identified; or under threat of vacancy with no obvious new user (applicable only to buildings capable of beneficial
- Repair scheme in progress and (where applicable) end use or user identified; or functionally redundant buildings with new use agreed but not yet implemented.

Last year's priority category is shown in brackets (otherwise. New Entry is noted).

ABBREVIATIONS

Conservation Area Listed Building Local Planning Authority National Park I PA ΝP RPG Registered Park and Garden Scheduled Monument Unitary Authority World Heritage Site

COTSWOLD



CONDITION:

SITE NAME:

Listed Building grade I, RPG DESIGNATION: grade II*, CA

Barrington Park, Barrington

Fair


OCCUPANCY: Vacant/not in use

PRIORITY CATEGORY: F (F) OWNER TYPE: Private

LIST ENTRY NUMBER: 1172292

Country house built circa 1736-38, extended late C19. Full repair works began in 2010 and are nearing completion.

Contact: Alessandra Perrone 0117 975 1345



© Historic England

© Historic England

SITE NAME: Dovecote, Barrington Park, Barrington Listed Building grade II*, RPG

DESIGNATION: grade II*, CA

Private

CONDITION: Poor

OCCUPANCY: N/A PRIORITY CATEGORY: D (D)

OWNER TYPE:

LIST ENTRY NUMBER: 1340832

C18 domed dovecote with Ionic portico on east side, located approximately 500 metres north west of the house in open parkland. Emergency works to arrest further decay have been undertaken and full repairs will start when the house repairs are completed.

Contact: Alessandra Perrone 0117 975 1345



© Historic England

SITE NAME: Gothick Seat (Temple), Barrington Park, Barrington Listed Building grade II*, RPG DESIGNATION: grade II*, CA CONDITION: Very bad OCCUPANCY: N/A PRIORITY CATEGORY: D (D) OWNER TYPE:

Mid C18 garden temple, situated 100 metres to south west of the house in the gardens. Emergency works to arrest further decay have been undertaken and full repairs will start when the house repairs are completed.

Private LIST ENTRY NUMBER: 1340831

Contact: Alessandra Perrone 0117 975 1345



© Historic England

SITE NAME: Roman Doric Temple, Barrington Park, Barrington Listed Building grade II*, RPG DESIGNATION: grade II*, CA CONDITION: Poor OCCUPANCY: N/A PRIORITY CATEGORY: D (D) OWNER TYPE:

Mid C18 garden temple located in the C18 gardens of Barrington Park. Emergency works to arrest further decay have been undertaken and full repairs will start when the house repairs are completed.



Contact: Alessandra Perrone 0117 975 1345



© Historic England Archive

SITE NAME: Elizabeth Pengree Memorial, The Square, Blockley DESIGNATION: Listed Building grade II*, CA CONDITION: Poor OCCUPANCY: N/A PRIORITY CATEGORY: C (C) OWNER TYPE: Unknown

Commemorative monument (1770s) decaying on one side and the railings are displaced and in poor condition. Basic maintenance has been undertaken, but no significant repairs.

LIST ENTRY NUMBER: 1341728 Contact: Chris Miners 0117 975 1308

PRIORITY CATEGORIES

- Immediate risk of further rapid deterioration or loss of fabric; no
- solution agreed. Immediate risk of further rapid deterioration or loss of fabric: solution agreed but not yet implemented.
- Slow decay; no solution agreed.
- Slow decay; solution agreed but not yet implemented.
- Under repair or in fair to good repair, but no user identified; or under threat of vacancy with no obvious new user (applicable only to buildings capable of beneficial
- Repair scheme in progress and (where applicable) end use or user identified; or functionally redundant buildings with new use agreed but not yet implemented.

Last year's priority category is shown in brackets (otherwise. New Entry is noted).

ABBREVIATIONS Conservation Area Listed Building Local Planning Authority National Park I PA ΝP RPG Registered Park and Garden Scheduled Monument Unitary Authority World Heritage Site



© Historic England

SITE NAME:	Alfreds Hall, Cirencester Park, Cirencester
DESIGNATION:	Listed Building grade II*, RPG grade I
CONDITION:	Very bad
OCCUPANCY:	N/A
PRIORITY CATEGORY:	A (A)
OWNER TYPE:	Private

1298719

LIST ENTRY NUMBER:

LIST ENTRY NUMBER:

LIST ENTRY NUMBER:

--

Folly, begun 1721, designed by Lord Bathurst with Alexander Pope's advice, completed 1732. Probably the earliest C18 mock-Gothic castle; part former house, part banqueting house and part mock ruin. Located in Oakley Wood, with rides radiating from it through the wood. Building is in a poor state of repair.

C16 bell tower in a prominent town centre corner site. A limestone two-storey structure with a stone slate monopitch roof and gabled turret with a doorway to each storey on the east side. The tower contains a bell and clock dated to 1633 and 1648 respectively. Next to the bell is a pulley wheel and there is a weather vane in the form of a cockerel above the bell. We are actively assisting the owners in improving the condition of this asset and anticipate removing it from the register by the end of 2016.

Contact: Chris Miners 0117 975 1308

Poilty iiii

© Historic England

SITE NAME:	Curfew Tower, Moreton-in- Marsh
DESIGNATION:	Scheduled Monument, CA
CONDITION:	Poor
OCCUPANCY:	Vacant/not in use
PRIORITY CATEGORY:	F (New entry)
OWNER TYPE:	Private

1018450

Contact: Melanie Barge 0117 9751300



© Historic England

SITE NAME:	Church of St Peter, Daylesford, Adlestrop
DESIGNATION:	Listed Place of Worship grade I, CA
CONDITION:	Very bad
PRIORITY CATEGORY:	A (A)
OWNER TYPE:	Religious organisation

1341122

Architecturally distinctive parish church in the high Gothic style by JL Pearson 1863. Cruciform plan with a pyramidal spire. Limestone with red sandstone features, stone slate roofs. The stone slates are slipping or fractured and need renewal. The sandstone colonettes are heavily eroded on the outside and are structurally unsafe. The building is closed pending repairs to make it safe.

Contact: Chris Miners 0117 975 1308



© Historic England

SITE NAME:	Church of the Holy Rood, Ampney Crucis
DESIGNATION:	Listed Place of Worship grade I, CA
CONDITION:	Poor
PRIORITY CATEGORY:	F (B)
OWNER TYPE:	Religious organisation
LIST ENTRY NUMBER:	1172051

Large parish church in centre of village. Saxon foundation, with some Norman work and elements from all periods including C15 tower and re-roofing of nave, up to restoration of 1870. Mostly coursed limestone with some random walling, ashlar tower. Roofs of mixed materials. Basically cruciform plan with west tower, nave with south porch and transepts, chancel with north vestry. Leaking roof of the nave has been patched for decades but needs complete renewal. Heritage Lottery Fund grant for Places of Worship has been applied for. Roof repair commenced in 2016, with completion also due in 2016.

Contact: Chris Miners 0117 975 1308



© Historic England

SITE NAME:	Parish Church of St Peter and St Paul, The Square, Blockley
DESIGNATION:	Listed Place of Worship grade II*, CA
CONDITION:	Fair
PRIORITY CATEGORY:	F (D)
OWNER TYPE:	Religious organisation
LIST ENTRY NUMBER:	1153981

Large parish church in the centre of large village. Nave, chancel and flanking north aisle with a west tower. C12 origins still evident on the north side of the chancel but mostly C16 limestone ashlar work visible. A grant was offered through the Listed Places of Worship Roof Repair Fund in 2015 and repairs have now been carried out.

Contact: Chris Miners 0117 975 1308

PRIORITY CATEGORIES

- A Immediate risk of further rapid deterioration or loss of fabric; no solution agreed.
- solution agreed.

 B Immediate risk of further rapid deterioration or loss of fabric; solution agreed but not yet implemented.
- C Slow decay; no solution agreed.
- Slow decay; solution agreed but F not yet implemented.

 F. Under repair or in fair to good.
- E Under repair or in fair to good repair, but no user identified; or under threat of vacancy with no obvious new user (applicable only to buildings capable of beneficial use).
- Repair scheme in progress and (where applicable) end use or user identified; or functionally redundant buildings with new use agreed but not yet implemented.

Last year's priority category is shown in brackets (otherwise, New Entry is noted).

ABBREVIATIONS CA Conservation Area LB Listed Building LPA Local Planning Authority NP National Park RPG Registered Park and Garden SM Scheduled Monument UA Unitary Authority WHS World Heritage Site



© Historic England

© Historic England

© Historic England

ITE NAME:	Church of St James, Colesbourne
DESIGNATION:	Listed Place of Wors


ship grade II, CA CONDITION:

Poor PRIORITY CATEGORY: C (C)

OWNER TYPE: Religious organisation

LIST ENTRY NUMBER: 1341787 Small parish church adjacent to Colesbourne Park. C12 with C15 tower and chancel; largely rebuilt 1851-53 by David Brandon. Random rubble limestone with ashlar tower; stone slate roof. Nave with north and south transept; west tower; south porch; and chancel. The roof slates have slipped or fallen and need repair especially on the north nave roof.

Contact: Chris Miners 0117 975 1308



SITE NAME:	Church of St Edward, Evenlode
DESIGNATION:	Listed Place of Worship grade II*, CA
CONDITION:	Poor
PRIORITY CATEGORY:	C (C)
OWNER TYPE:	Religious organisation
LIST ENTRY NUMBER:	1089794

Parish church. C12, C14, C19 vestry and porch, restoration by JEK Cutts 1879. Coursed squared and dressed limestone and sandstone. Stone slate roof. Plan: nave with north vestry, south aisle, projecting porch from west end of south aisle, west tower, chancel. The stone slate roofs, especially on the south side have reached the end of their life and need renewal.

Contact: Chris Miners 0117 975 1308



4	SITE NAME:
	DESIGNATION
III	CONDITIO
	PRIORITY C
	OWNER TY

SITE NAME:	Church of St Nicholas, Oddington
DESIGNATION:	Listed Place of Worship grade I, CA
CONDITION:	Very bad
PRIORITY CATEGORY:	B (New entry)
OWNER TYPE:	Religious organisation
LIST ENTRY NUMBER:	1155273

Large parish church detached to the south of the village of Oddington. Large nave with parapet walled eaves and lower east chancel with projecting south tower and north porch. Rain ingress into the church damaged a very important wall painting. A temporary roof covering has been erected, but the congregation is awaiting funding for a more permanent roof finish. Meanwhile the church is closed and the wall painting is slowly drying out. The building has been a victim of heritage crime.

Contact: Chris Miners 0117 975 1308

SITE NAME:	Two bowl barrows 690 metres and 790 metres r	north of The Manor F	arm, Avening
DESIGNATION:	Scheduled Monument	LIST ENTRY NUMBER:	1017337
CONDITION:	Extensive significant problems	TREND:	Unknown
PRINCIPAL VULNERABILITY:	Arable ploughing	NEW ENTRY?:	No
OWNER TYPE:	Private	CONTACT:	Alessandra Perrone 0117 975 1345
SITE NAME:	Perrott's Brook dykes, Bagendon / North Cerney	y	
DESIGNATION:	Scheduled Monument	LIST ENTRY NUMBER:	1003436
CONDITION:	Generally unsatisfactory with major localised problems	TREND:	Declining
PRINCIPAL VULNERABILITY:	Animal burrowing - extensive	NEW ENTRY?:	No
OWNER TYPE:	Private, multiple owners	CONTACT:	Alessandra Perrone 0117 975 1345
SITE NAME:	Long barrow 800 metres north east of Oldwalls	Farm, Bibury	
DESIGNATION:	Scheduled Monument	LIST ENTRY NUMBER:	1018163
CONDITION:	Extensive significant problems	TREND:	Declining
PRINCIPAL VULNERABILITY:	Arable ploughing	NEW ENTRY?:	No
OWNER TYPE:	Private	CONTACT:	Alessandra Perrone 0117 975 1345

PRIORITY CATEGORIES

- Immediate risk of further rapid deterioration or loss of fabric; no
- solution agreed. Immediate risk of further rapid deterioration or loss of fabric; solution agreed but not yet implemented.
- C Slow decay; no solution agreed.
- Under repair or in fair to good repair, but no user identified; or under threat of vacancy with no obvious new user (applicable only to buildings capable of beneficial
- Repair scheme in progress and (where applicable) end use or user identified; or functionally redundant buildings with new use agreed but not yet implemented.

Last year's priority category is shown in brackets (otherwise. New Entry is noted).

ABBREVIATIONS

Conservation Area Listed Building Local Planning Authority National Park I PA ΝP RPG Registered Park and Garden Scheduled Monument Unitary Authority World Heritage Site

SITE NAME:	West Barrow: a long barrow 200 metres west of L	eighterton School,	Boxwell with Leighterton
DESIGNATION:	Scheduled Monument	LIST ENTRY NUMBER:	1013590
CONDITION:	Generally satisfactory but with significant localised problems	TREND:	Unknown
PRINCIPAL VULNERABILITY:	Animal burrowing - localised/limited	NEW ENTRY?:	No
OWNER TYPE:	Private	CONTACT:	Alessandra Perrone 0117 975 1345
SITE NAME:	Chedworth Roman villa, Chedworth		
DESIGNATION:	Scheduled Monument	LIST ENTRY NUMBER:	1003324
CONDITION:	Generally satisfactory but with significant localised problems	TREND:	Declining
PRINCIPAL VULNERABILITY:	Rain entry	NEW ENTRY?:	No
OWNER TYPE:	Charity (heritage)	CONTACT:	Melanie Barge 0117 9751300
ITE NAME:	Tar barrows, Cirencester		
DESIGNATION:	Scheduled Monument	LIST ENTRY NUMBER:	1003418
CONDITION:	Generally unsatisfactory with major localised problems	TREND:	Declining
PRINCIPAL VULNERABILITY:	Arable ploughing	NEW ENTRY?:	No
OWNER TYPE:	Private	CONTACT:	Alessandra Perrone 0117 975 1345
ITE NAME:	Settlement south east of Chesterton Farm, Cirence	ester / Siddington	
DESIGNATION:	Scheduled Monument	LIST ENTRY NUMBER:	1003444
CONDITION:	Extensive significant problems	TREND:	Declining
PRINCIPAL VULNERABILITY:	Arable ploughing	NEW ENTRY?:	No
OWNER TYPE:	Mixed, multiple owners	CONTACT:	Alessandra Perrone 0117 975 1345
ITE NAME:	Three bowl barrows, known as Emma's Grove rou	ınd barrows, Cobe	rley
DESIGNATION:	Scheduled Monument	LIST ENTRY NUMBER:	1017079
CONDITION:	Generally satisfactory but with significant localised problems	TREND:	Declining
PRINCIPAL VULNERABILITY:	Forestry	NEW ENTRY?:	Yes
OWNER TYPE:	Private	CONTACT:	Alessandra Perrone 0117 975 1345
ITE NAME:	Two bowl barrows, known as Crippet's Wood round barrows, 560 metres and 590 metres north east of Dryhill Farm, Coberley		
DESIGNATION:	Scheduled Monument	LIST ENTRY NUMBER:	1017041
CONDITION:	Extensive significant problems	TREND:	Declining
RINCIPAL VULNERABILITY:	Arable ploughing	NEW ENTRY?:	No
OWNER TYPE:	Private, multiple owners	CONTACT:	Alessandra Perrone 0117 975 1345
TE NAME:	Norbury Camp hillfort, Colesbourne		
DESIGNATION:	Scheduled Monument	LIST ENTRY NUMBER:	1018167
CONDITION:	Extensive significant problems	TREND:	Declining
PRINCIPAL VULNERABILITY:	Arable ploughing	NEW ENTRY?:	No
OWNER TYPE:	Private	CONTACT:	Alessandra Perrone 0117 975 1345

- Immediate risk of further rapid deterioration or loss of fabric; no
- deterioration or loss of labric; is solution agreed. Immediate risk of further rapid deterioration or loss of fabric; solution agreed but not yet implemented.
- C Slow decay; no solution agreed.
- D Slow decay; solution agreed but F not yet implemented.

 E Under repair or in fair to good repair, but no user identified; or under threat of vacancy with no obvious new user (applicable only to buildings capable of beneficial use) use).

Repair scheme in progress and (where applicable) end use or user identified; or functionally redundant buildings with new use agreed but not yet implemented.

NOTE Last year's priority category is shown in brackets (otherwise, New Entry is noted).

ABBREVIATIONS

DESIGNATION Scheduled Monument, part in CA ILST ENTRY NUMBER: 1003321 CONDITIONE Extensive significant problems IREND: Declining PRINCIPAL VULNERABILITY: Arable ploughing NEW ENTRY: NO OWNER TYPE: Mixed, multiple owners CONTACT: Alessandra Perrone 011 SITE NAME Hoar Stone long barrow, Duntisbourne Abbots DESIGNATION: Scheduled Monument ILST ENTRY NUMBER: 1018161 CONDITION Generally unsatisfactory with major localised problems PRINCIPAL VULNERABILITY: Arable ploughing NEW ENTRY: Yes OWNER TYPE: Private CONTACT: Alessandra Perrone 011 SITE NAME Bowl barrow in Three Ash Belt, 460 metres north east of Westwood Farm, Edgeworth DESIGNATION: Scheduled Monument ILST ENTRY NUMBER: 1016840 CONDITION Generally unsatisfactory with major localised problems PRINCIPAL VULNERABILITY: Arable ploughing NEW ENTRY: No CONDITION Generally unsatisfactory with major localised problems PRINCIPAL VULNERABILITY: Arable ploughing NEW ENTRY: No CONDITION Generally unsatisfactory with major localised problems PRINCIPAL VULNERABILITY: Arable ploughing NEW ENTRY: No OWNER TYPE: Private CONTACT: Alessandra Perrone 011 SITE NAME: Settlement site south of Claydon Cottages, Fairford DESIGNATION: Scheduled Monument UST ENTRY NUMBER: 1003443 CONDITION: Extensive significant problems REND: Declining PRINCIPAL VULNERABILITY: Mineral extraction/related subsidence NEW ENTRY: No OWNER TYPE: Commercial company, multiple owners CONTACT: Alessandra Perrone 011 SITE NAME: Loomb camp, Icomb DESIGNATION: Scheduled Monument LIST ENTRY NUMBER: 1003342 CONDITION: Extensive significant problems REND: Declining PRINCIPAL VULNERABILITY: Arable ploughing NEW ENTRY: No OWNER TYPE: NO OWNER TYPE		TH WEST / COTSWOLD		
Generally unsatisfactory with major localised problems REPRICIPAL VILLIA PRABBILITY: Animal burrowing - extensive NEW RATERY: No CONTRACT: Alessandra Perrone 011 SITE NAME: Camp at Upper Dowdeswell, Dowdeswell DESIGNATION: Scheduled Monument, part in CA LIST ENTRY NUMBER: 1003321 CONDITION: Scheduled Monument, part in CA LIST ENTRY NUMBER: 1003321 CONDITION: Arable ploughing NEW RATERY: No CONTRACT: Alessandra Perrone 011 SITE NAME: Arable ploughing NEW CONTRACT: Alessandra Perrone 011 SITE NAME: Hoar Stone long barrow, Duntisbourne Abbots Scheduled Monument CONDITION: Scheduled Monument CONDITION: Generally unsatisfactory with major localised problems REPRICIPAL VILLIA PRABBILITY: Arable ploughing NEW ENTRY: Yes CONTRACT: Alessandra Perrone 011 SITE NAME: Bowl barrow in Three Ash Belt, 460 metres north east of Westwood Farm, Edgeworth DESIGNATION: Scheduled Monument LIST ENTRY NUMBER: 1016840 CONDITION: Scheduled Monument CONDITION: Scheduled Monument LIST ENTRY NUMBER: 1016840 CONDITION: Scheduled Monument CONDITION: Alessandra Perrone 011 SITE NAME: Scheduled Monument CONDITION: Alessandra Perrone 011 SITE NAME: Scheduled Monument CONDITION: Alessandra Perrone 011 SITE NAME: Scheduled Monument CONDITION: Contract: Alessandra Perrone 011 SITE NAME: Scheduled Monument CONDITION: Contract: Alessandra Perrone 011 SITE NAME: Scheduled Monument CONDITION: Contract: Alessandra Perrone 011 SITE NAME:	TE NAME:	Tump Barn bowl barrow, Didmarton		
problems problems problems Animal burrowing - extensive Animal burrowing -	esignation:	Scheduled Monument	LIST ENTRY NUMBER:	1016077
DOWNER TYPE Private CONTACT: Alessandra Perrone 011 att NAME Camp at Upper Dowdeswell, Dowdeswell DESIGNATION Scheduled Monument, part in CA LIST ENTRY NUMBER: 1003321 DONORTON Extensive significant problems TREND: Declining PRINCIPAL YUNERABUTY: Arable ploughing NEW ENTRY: No DOWNER TYPE: Mixed, multiple owners CONTACT: Alessandra Perrone 011 att NAME Hoar Stone long barrow, Duntisbourne Abbots DESIGNATION: Scheduled Monument LIST ENTRY NUMBER: 1018161 Declining PRINCIPAL YUNERABUTY: Arable ploughing NEW ENTRY: Yes DOWNER TYPE: Private CONTACT: Alessandra Perrone 011 att NAME BOWNER TYPE: Private CONTACT: Alessandra Perrone 011 att NAME DESIGNATION: Scheduled Monument LIST ENTRY NUMBER: 1016840 Declining Private CONTACT: Alessandra Perrone 011 att NAME DESIGNATION: Scheduled Monument LIST ENTRY NUMBER: 1016840 Declining Private CONTACT: Alessandra Perrone 011 att NAME DESIGNATION: Arable ploughing NEW ENTRY: No DOWNER TYPE: Private CONTACT: Alessandra Perrone 011 att NAME DESIGNATION: Arable ploughing NEW ENTRY: No DOWNER TYPE: Declining Private Scheduled Monument LIST ENTRY NUMBER: 1003443 DESIGNATION: Scheduled Monument DESIGNATION: Arable ploughing DESIGNATION: Scheduled Monument DESIGNATION: Declining DESIGNATION: Scheduled Monument DESIGNATION: Arable ploughing DESIGNATION: Scheduled Monument DESIGNATION: Declining DESIGNATION: Scheduled Monument DESIGNATION: Declining DESIGNATION: DESIGNATION: Arable ploughing DESIGNATION: DECLINITY NUMBER	ONDITION:		TREND:	Declining
SCHEMATION Scheduled Monument, part in CA UST ENTRY NUMBER: 1003321 CONDITION: Extensive significant problems TREND: Declining RENCIPIAL YULINERABILITY: Arable ploughing NEW ENTRY): No CONTACT: Alessandra Perrone 011 STENAME: Hoar Stone long barrow, Duntisbourne Abbots SCHEMICH VULNERABILITY: Arable ploughing NEW ENTRY): No CONDITION: Generally unsatisfactory with major localised problems TREND: Declining TREND: De	RINCIPAL VULNERABILITY:	Animal burrowing - extensive	NEW ENTRY?:	No
DESIGNATION: Scheduled Monument, part in CA LIST ENTRY NUMBER: 1003321 EXTENSIVE Significant problems REINCE Arable ploughing NEW ENTRY? No DEVENTIFY: Arable ploughing NEW ENTRY? No Alessandra Perrone 011 STENAME: Hoar Stone long barrow, Duntisbourne Abbots DESIGNATION: Scheduled Monument LIST ENTRY NUMBER: 1018161 CONDITION: Generally unsatisfactory with major localised problems PRINCIPLA VULNERABILITY: Arable ploughing NEW ENTRY? Yes DOWNER TYPE: Private CONTACT: Alessandra Perrone 011 STENAME: Bowl barrow in Three Ash Belt, 460 metres north east of Westwood Farm, Edgeworth DESIGNATION: Scheduled Monument LIST ENTRY NUMBER: 1016840 CONTROL VULNERABILITY: Arable ploughing NEW ENTRY? NUMBER: 1016840 CONTROL VULNERABILITY: Arable ploughing NEW ENTRY? NO DEVENTION: Private CONTACT: Alessandra Perrone 011 STENAME: Bowl barrow in Three Ash Belt, 460 metres north east of Westwood Farm, Edgeworth DESIGNATION: Scheduled Monument LIST ENTRY NUMBER: 1016840 CONTROL VULNERABILITY: Arable ploughing NEW ENTRY? No DOWNER TYPE: Private CONTACT: Alessandra Perrone 011 STENAME: Settlement site south of Claydon Cottages, Fairford DESIGNATION: Scheduled Monument LIST ENTRY NUMBER: 1003443 DESIGNATION: Scheduled Monument LIST ENTRY NUMBER: 1003342 DEVENTIFY: No DEVENTIFY:	WNER TYPE:	Private	CONTACT:	Alessandra Perrone 0117 975 1345
Extensive significant problems TREND: Declining NEW ENTRYTE: No OWNER TYPE: Mixed, multiple owners CONTACT: Alessandra Perrone 011 i ITE NAME: Hoar Stone long barrow, Duntisbourne Abbots DESIGNATION: Scheduled Monument LIST ENTRY NUMBER: 1018161 CONDITION: Generally unsatisfactory with major localised problems PRINCIPLA VULNERABILITY: Arable ploughing NEW ENTRY: Yes CONTACT: Alessandra Perrone 011 i ITE NAME: Bowl barrow in Three Ash Belt, 460 metres north east of Westwood Farm, Edgeworth Scheduled Monument LIST ENTRY NUMBER: 1016840 CONDITION: Scheduled Monument LIST ENTRY NUMBER: 1016840 CONDITION: Generally unsatisfactory with major localised problems PRINCIPAL VULNERABILITY: Arable ploughing NEW ENTRY: No CONTACT: Alessandra Perrone 011 i STE NAME: Settlement site south of Claydon Cottages, Fairford DESIGNATION: Scheduled Monument LIST ENTRY NUMBER: 1003443 CONDITION: Extensive significant problems TREND: Declining PRINCIPAL VULNERABILITY: Mineral extraction/related subsidence NEW ENTRY: No CONNER TYPE: Commercial company, multiple owners CONTACT: Alessandra Perrone 011 i STE NAME: Settlement Scheduled Monument LIST ENTRY NUMBER: 1003443 CONDITION: Extensive significant problems TREND: Declining PRINCIPAL VULNERABILITY: Mineral extraction/related subsidence NEW ENTRY: No CONTACT: Alessandra Perrone 011 i STE NAME: Scheduled Monument LIST ENTRY NUMBER: 1003342 CONTACT: Alessandra Perrone 011 i STE NAME: Scheduled Monument LIST ENTRY NUMBER: 1003342 CONTACT: Alessandra Perrone 011 i STE NAME: Scheduled Monument LIST ENTRY NUMBER: 1003342 CONTACT: Alessandra Perrone 011 i STE NAME: Scheduled Monument LIST ENTRY NUMBER: 1009349 CONTACT: Alessandra Perrone 011 i STE NAME: Bowl barrow 450 metres west of Lasborough, Kingscote DESIGNATION: Scheduled Monument LIST ENTRY NUMBER: 1009159 CONTACT: Alessandra Perrone 011 i STE NAME: Bowl barrow 450 metres west of Lasborough, Kingscote DESIGNATION: Scheduled Monument LIST ENTRY NUMBER: 1009159 DEClining DECLINING DECLINING DECLIN	TE NAME:	Camp at Upper Dowdeswell, Dowdeswell		
REPRINCIPAL VULNERABILITY: Arable ploughing NEW ENTRY: No OWNER TYPE Mixed, multiple owners CONTACT: Alessandra Perrone 011 SITE NAME: Hoar Stone long barrow, Duntisbourne Abbots DESIGNATION: Scheduled Monument UST ENTRY NUMBER: 1018161 CONDITION: Generally unsatisfactory with major localised problems PRINCIPAL VULNERABILITY: Arable ploughing NEW ENTRY: Yes OWNER TYPE: Private CONTACT: Alessandra Perrone 011 SETENAME: Bowl barrow in Three Ash Belt, 460 metres north east of Westwood Farm, Edgeworth DESIGNATION: Scheduled Monument UST ENTRY NUMBER: 1016840 CONDITION: Generally unsatisfactory with major localised problems PRINCIPAL VULNERABILITY: Arable ploughing NEW ENTRY: No OWNER TYPE: Private CONTACT: Alessandra Perrone 011 STEENAME: Settlement site south of Claydon Cottages, Fairford DESIGNATION: Scheduled Monument UST ENTRY NUMBER: 1003443 CONDITION: Extensive significant problems TREND: Declining PRINCIPAL VULNERABILITY: Mineral extraction/related subsidence NEW ENTRY: No OWNER TYPE: CONTACT: Alessandra Perrone 011 STEENAME: Icomb camp, Icomb DESIGNATION: Scheduled Monument UST ENTRY NUMBER: 1003342 CONDITION: Extensive significant problems TREND: Declining PRINCIPAL VULNERABILITY: Mineral extraction/related subsidence CONTACT: Alessandra Perrone 011 STEENAME: Icomb camp, Icomb DESIGNATION: Scheduled Monument UST ENTRY NUMBER: 1003342 CONTACT: Alessandra Perrone 011 STEENAME: Bowl barrow 450 metres west of Lasborough, Kingscote DESIGNATION: Scheduled Monument UST ENTRY NUMBER: 1009159 DESIGNATION: Scheduled Monument UST ENTRY NUM	esignation:	Scheduled Monument, part in CA	LIST ENTRY NUMBER:	1003321
Mixed, multiple owners CONTACT: Alessandra Perrone 011 STETNAME: Hoar Stone long barrow, Duntisbourne Abbots Scheduled Monument CONDITION: Scheduled Monument CONDITION: Generally unsatisfactory with major localised problems PRINCIPAL WUNERABILITY: Arable ploughing NEW ENTRY: Yes CONTACT: Alessandra Perrone 011 STETNAME: Bowl barrow in Three Ash Belt, 460 metres north east of Westwood Farm, Edgeworth DESIGNATION: Scheduled Monument CONDITION: Generally unsatisfactory with major localised problems PRINCIPAL WUNERABILITY: Arable ploughing PRINCIPAL WUNERABILITY: Arable ploughing Private CONTACT: Alessandra Perrone 011 STETNAME: Settlement site south of Claydon Cottages, Fairford CONDITION: Scheduled Monument CONDITION: Scheduled Monument CONDITION: Scheduled Monument CONDITION: Scheduled Monument CONTACT: Alessandra Perrone 011 STETNAME: Settlement site south of Claydon Cottages, Fairford CONDITION: Extensive significant problems TREND: Declining PRINCIPAL WUNERABILITY: Mineral extraction/related subsidence NEW ENTRY: No DOWNER TYPE: Commercial company, multiple owners CONTACT: Alessandra Perrone 011 STETNAME: Lomb camp, Lomb DESIGNATION: Scheduled Monument LIST ENTRY NUMBER: 1003443 TREND: Declining PRINCIPAL WUNERABILITY: No DECINING STETNAME: Lomb camp, Lomb DESIGNATION: Scheduled Monument LIST ENTRY NUMBER: 1003342 CONTACT: Alessandra Perrone 011 STETNAME: Lomb camp, Lomb DESIGNATION: Scheduled Monument LIST ENTRY NUMBER: No DECINING STETNAME: Mixed, multiple owners CONTACT: Alessandra Perrone 011 STETNAME: Bowl barrow 450 metres west of Lasborough, Kingscote DESIGNATION: Scheduled Monument LIST ENTRY NUMBER: 1009159 DECINITION: Extensive significant problems TREND: Declining NEW ENTRY: Number: 1009159 DECINITION: Extensive significant problems TREND: Declining NEW ENTRY: Number: 1009159 DECINITION: Extensive significant problems TREND: Declining NEW ENTRY: Number: 1009159 DECINITION: Declining NEW ENTRY: Number: No	ONDITION:	Extensive significant problems	TREND:	Declining
STEENAME Settlement site south of Claydon Cottages, Fairford DESIGNATION: Scheduled Monument UST ENTRY NUMBER: 1018161 STEENAME Bowl barrow in Three Ash Belt, 460 metres north east of Westwood Farm, Edgeworth DESIGNATION: CONDITION: Declining PRINCIPAL VULNERABILITY: Arable ploughing NEW ENTRY: Yes DESIGNATION: Scheduled Monument UST ENTRY NUMBER: 1016840 CONDITION: Generally unsatisfactory with major localised problems PRINCIPAL VULNERABILITY: Arable ploughing NEW ENTRY: No CONDITION: Declining PRINCIPAL VULNERABILITY: Arable ploughing NEW ENTRY: No OWNER TYPE: Private CONTACT: Alessandra Perrone 011 STEE NAME Settlement site south of Claydon Cottages, Fairford DESIGNATION: Scheduled Monument UST ENTRY NUMBER: 1003443 CONDITION: Declining PRINCIPAL VULNERABILITY: Mineral extraction/related subsidence NEW ENTRY: No OWNER TYPE: Commercial company, multiple owners CONTACT: Alessandra Perrone 011 STEE NAME: Loomb camp, Loomb DESIGNATION: Scheduled Monument UST ENTRY NUMBER: 1003342 CONDITION: Extensive significant problems TREND: Declining PRINCIPAL VULNERABILITY: Mineral extraction/related subsidence NEW ENTRY: No OWNER TYPE: Commercial company, multiple owners CONTACT: Alessandra Perrone 011 STEE NAME: Loomb camp, Loomb DESIGNATION: Scheduled Monument UST ENTRY NUMBER: 1003342 CONDITION: Extensive significant problems TREND: Declining NEW ENTRY: No OWNER TYPE: Mixed, multiple owners CONTACT: Alessandra Perrone 011 STEENAME: Bowl barrow 450 metres west of Lasborough, Kings-cote DESIGNATION: Scheduled Monument UST ENTRY NUMBER: 1009159 ESTENAME: Bowl barrow 450 metres west of Lasborough, Kings-cote DESIGNATION: Scheduled Monument UST ENTRY NUMBER: 1009159 DECIDING EXTENAME: Bowl barrow 450 metres west of Lasborough, Kings-cote DESIGNATION: Scheduled Monument UST ENTRY NUMBER: 1009159 DECIDING EXTENAME: Bowl barrow 450 metres west of Lasborough, Kings-cote DESIGNATION: Scheduled Monument UST ENTRY NUMBER: 1009159 DECIDING	RINCIPAL VULNERABILITY:	Arable ploughing	NEW ENTRY?:	No
Scheduled Monument LIST ENTRY NUMBER: 1018161 CONDITION: Generally unsatisfactory with major localised problems PRINCIPAL VULNERABILITY: Arable ploughing NEW ENTRY: Yes CONTACT: Alessandra Perrone 0117 STENAME: Bowl barrow in Three Ash Belt, 460 metres north east of Westwood Farm, Edgeworth DESIGNATION: Scheduled Monument LIST ENTRY NUMBER: 1016840 CONDITION: Generally unsatisfactory with major localised problems PRINCIPAL VULNERABILITY: Arable ploughing NEW ENTRY: No CONTACT: Alessandra Perrone 0117 STENAME: Settlement site south of Claydon Cottages, Fairford STENAME: Settlement site south of Claydon Cottages, Fairford SCHOULTION: Extensive significant problems TREND: Declining NEW ENTRY: NO CONTACT: Alessandra Perrone 0117 STENAME: Settlement site south of Claydon Cottages, Fairford SCHOULTION: Extensive significant problems TREND: Declining Mineral extraction/related subsidence NEW ENTRY: No CONDITION: Commercial company, multiple owners CONTACT: Alessandra Perrone 0117 STENAME: Loomb camp, Loomb STENAME: Loomb camp, Loomb STENAME: Loomb camp, Loomb SCHEDITION: Extensive significant problems TREND: Declining PRINCIPAL VULNERABILITY: Arable ploughing NEW ENTRY: No Mixed, multiple owners CONTACT: Alessandra Perrone 0117 STENAME: Bowl barrow 450 metres west of Lasborough, Kings-cote DESIGNATION: Scheduled Monument LIST ENTRY NUMBER: 1009159 DECLINING	WNER TYPE:	Mixed, multiple owners	CONTACT:	Alessandra Perrone 0117 975 1345
Generally unsatisfactory with major localised problems RINCIPAL VULNERABILITY: Arable ploughing NEW ENTRY: Yes Arable ploughing NEW ENTRY: Yes Arable ploughing NEW ENTRY: Yes Alessandra Perrone 0117 Arable ploughing NEW ENTRY: Alessandra Perrone 0117 Arable ploughing NEW ENTRY NUMBER: 1016840 CONDITION: Generally unsatisfactory with major localised problems RINCIPAL VULNERABILITY: Arable ploughing NEW ENTRY: No Declining Arable ploughing NEW ENTRY: No Declining Arable ploughing NEW ENTRY: No DESIGNATION: Scheduled Monument LIST ENTRY NUMBER: 1003443 CONDITION: Extensive significant problems TREND: Declining RINCIPAL VULNERABILITY: Mineral extraction/related subsidence NEW ENTRY: No DEVENER TYPE: Commercial company, multiple owners CONTACT: Alessandra Perrone 0117 Arable ploughing New ENTRY: No DESIGNATION: Scheduled Monument LIST ENTRY NUMBER: 1003342 DESIGNATION: Scheduled Monument LIST ENTRY NUMBER: 1003342 EXEMPLIFY: No DESIGNATION: Scheduled Monument LIST ENTRY NUMBER: 1003342 DESIGNATION: Scheduled Monument LIST ENTRY NUMBER: 1003342 DESIGNATION: Scheduled Monument LIST ENTRY NUMBER: Declining RINCIPAL VULNERABILITY: Arable ploughing NEW ENTRY: No DEVENTED: Alessandra Perrone 0117 DEVENTED: Alessandra Perrone 0117 DEVENTED: DEClining RINCIPAL VULNERABILITY: Arable ploughing NEW ENTRY: No DEVENTED: Alessandra Perrone 0117 DEVENTED: DECLINING DEVENTED: Alessandra Perrone 0117 DEVENTED: DECLINING DEVENTED: No DEVENTED: No DEVENTED: No DEVENTED: No DEVENTED: No DEVENTED: DECLINING DEVENTED: No DEVENTED: No DEVENTED: No DEVENTED: DECLINING DEVENTED: No DEV	TE NAME:	Hoar Stone long barrow, Duntisbourne Abbots		
problems Principal, VULNERABILITY: Arable ploughing NEW ENTRYP: Yes Private CONTACT: Alessandra Perrone 011 Private Bowl barrow in Three Ash Belt, 460 metres north east of Westwood Farm, Edgeworth Designation: Scheduled Monument UST ENTRY NUMBER: 1016840 CONDITION: Generally unsatisfactory with major localised problems PRINCIPAL VULNERABILITY: Arable ploughing NEW ENTRYP: No Devent Type: Private CONTACT: Alessandra Perrone 011 PRINCIPAL VULNERABILITY: As a period of Claydon Cottages, Fairford Designation: Scheduled Monument UST ENTRY NUMBER: 1003443 DESIGNATION: Scheduled Monument UST ENTRY NUMBER: 1003443 DENDITION: Extensive significant problems TREND: Declining PRINCIPAL VULNERABILITY: Mineral extraction/related subsidence NEW ENTRYP: No DOWNER TYPE: Commercial company, multiple owners CONTACT: Alessandra Perrone 011 DESIGNATION: Scheduled Monument UST ENTRY NUMBER: 1003342 DESIGNATION: Scheduled Monument UST ENTRY NUMBER: No DOWNER TYPE: Mixed, multiple owners CONTACT: Alessandra Perrone 011 DEVENTE TYPE: Mixed, multiple owners CONTACT: Alessandra Perrone 011 DEVENTE TYPE: No Mixed, multiple owners CONTACT: Alessandra Perrone 011 DESIGNATION: Scheduled Monument UST ENTRY NUMBER: 1009159 DESIGNATION: Arable ploughing NEW ENTRYP: No	esignation:	Scheduled Monument	LIST ENTRY NUMBER:	1018161
DWNER TYPE: Bowl barrow in Three Ash Belt, 460 metres north east of Westwood Farm, Edgeworth DESIGNATION: Scheduled Monument LIST ENTRY NUMBER: 1016840 CONDITION: Generally unsatisfactory with major localised problems Private CONTACT: Arable ploughing NEW ENTRY: No DOWNER TYPE: Private Settlement site south of Claydon Cottages, Fairford DESIGNATION: Scheduled Monument UST ENTRY NUMBER: 1003443 CONDITION: Extensive significant problems TREND: Declining PRINCIPAL VULNERABILITY: Mineral extraction/related subsidence NEW ENTRY: No DOWNER TYPE: Commercial company, multiple owners CONTACT: Alessandra Perrone 011 STENAME: Loomb camp, Icomb DESIGNATION: Scheduled Monument LIST ENTRY NUMBER: 1003342 CONDITION: Scheduled Monument LIST ENTRY NUMBER: 1003342 CONDITION: Scheduled Monument LIST ENTRY NUMBER: 1003342 CONDITION: Scheduled Monument LIST ENTRY NUMBER: No DOWNER TYPE: Mixed, multiple owners CONTACT: Alessandra Perrone 011 STEND: Declining PRINCIPAL VULNERABILITY: Arable ploughing NEW ENTRY: No DOWNER TYPE: Mixed, multiple owners CONTACT: Alessandra Perrone 011 STEND: Declining PRINCIPAL VULNERABILITY: Arable ploughing NEW ENTRY: No Declining NEW ENTRY: No Declining PRINCIPAL VULNERABILITY: Alessandra Perrone 011 STEND: Declining PRINCIPAL VULNERABILITY: Alessandra Perrone 011 DECLINING DE	ONDITION:		TREND:	Declining
Bowl barrow in Three Ash Belt, 460 metres north east of Westwood Farm, Edgeworth DESIGNATION: Scheduled Monument UST ENTRY NUMBER: 1016840 CONDITION: Generally unsatisfactory with major localised problems PRINCIPAL VULNERABILITY: Arable ploughing NEW ENTRY: No Alessandra Perrone 011 STE NAME: Settlement site south of Claydon Cottages, Fairford DESIGNATION: Scheduled Monument UST ENTRY NUMBER: 1003443 CONDITION: Extensive significant problems TREND: Declining PRINCIPAL VULNERABILITY: Mineral extraction/related subsidence NEW ENTRY: No DESIGNATION: COMMERTYPE: Commercial company, multiple owners CONTACT: Alessandra Perrone 011 STE NAME: Icomb camp, Icomb DESIGNATION: Scheduled Monument UST ENTRY NUMBER: 1003342 CONDITION: Extensive significant problems TREND: Declining PRINCIPAL VULNERABILITY: Arable ploughing NEW ENTRY: No OWNER TYPE: Mixed, multiple owners CONTACT: Alessandra Perrone 011 STE NAME: Bowl barrow 450 metres west of Lasborough, Kingscote DESIGNATION: Scheduled Monument UST ENTRY NUMBER: 1009159 CONDITION: Extensive significant problems TREND: Declining PRINCIPAL VULNERABILITY: Arable ploughing NEW ENTRY: No DESIGNATION: Scheduled Monument UST ENTRY NUMBER: 1009159 CONDITION: Extensive significant problems TREND: Declining PRINCIPAL VULNERABILITY: Arable ploughing NEW ENTRY: No	RINCIPAL VULNERABILITY:	Arable ploughing	NEW ENTRY?:	Yes
Designation: Scheduled Monument LIST ENTRY NUMBER: 1016840 Generally unsatisfactory with major localised problems REND: Declining REND: Declining REND: Declining REND: Declining REND: No CONTACT: Alessandra Perrone 011 in in interest in its south of Claydon Cottages, Fairford SETE NAME: Settlement site south of Claydon Cottages, Fairford SETE NAME: Settlement site south of Claydon Cottages, Fairford SETE NAME: Settlement site south of Claydon Cottages, Fairford SETE NAME: Settlement site south of Claydon Cottages, Fairford SETE NAME: LIST ENTRY NUMBER: 1003443 CONDITION: Extensive significant problems TREND: Declining REND: Declining REND: No CONTACT: Alessandra Perrone 011 in	WNER TYPE:	Private	CONTACT:	Alessandra Perrone 0117 975 1345
Generally unsatisfactory with major localised problems Generally unsatisfactory with major localised problems New ENTRY: No OWNER TYPE: Private CONTACT: Alessandra Perrone 011 internate: Settlement site south of Claydon Cottages, Fairford Setsionation: Scheduled Monument Ust Entry Number: 1003443 CONDITION: Extensive significant problems TREND: Declining Reincipal vulnerability: Mineral extraction/related subsidence New Entry: No OWNER TYPE: Commercial company, multiple owners CONTACT: Alessandra Perrone 011 internate: Icomb camp, Icomb Setsionation: Scheduled Monument Ust Entry Number: 1003342 CONDITION: Extensive significant problems TREND: Declining Reincipal vulnerability: Arable ploughing New Entry: No OWNER TYPE: Mixed, multiple owners CONTACT: Alessandra Perrone 011 internate: Bowl barrow 450 metres west of Lasborough, Kingscote Setsionation: Scheduled Monument Ust Entry Number: 1009159 Extensive significant problems TREND: Declining Reincipal vulnerability: Alessandra Perrone 011 internate: Bowl barrow 450 metres west of Lasborough, Kingscote Setsionation: Scheduled Monument Ust Entry Number: 1009159 Extensive significant problems TREND: Declining Reincipal vulnerability: Arable ploughing New Entry: No Scheduled Monument Ust Entry Number: 1009159 Extensive significant problems TREND: Declining Reincipal vulnerability: Arable ploughing New Entry: No	TE NAME:	Bowl barrow in Three Ash Belt, 460 metres nor	th east of Westwood	Farm, Edgeworth
problems Problems Arable ploughing New Entry?: No OWNER TYPE: Private Settlement site south of Claydon Cottages, Fairford DESIGNATION: Scheduled Monument Extensive significant problems Private: Contact: Alessandra Perrone 011 in in items in i	esignation:	Scheduled Monument	LIST ENTRY NUMBER:	1016840
DWNER TYPE: Private CONTACT: Alessandra Perrone 011 intername: Settlement site south of Claydon Cottages, Fairford DESIGNATION: Scheduled Monument LIST ENTRY NUMBER: 1003443 DECONDITION: Extensive significant problems TREND: Declining PRINCIPAL VULNERABILITY: Mineral extraction/related subsidence NEW ENTRY?: No DWNER TYPE: Commercial company, multiple owners CONTACT: Alessandra Perrone 011 intername: Icomb camp, Icomb DESIGNATION: Scheduled Monument LIST ENTRY NUMBER: 1003342 DONDITION: Extensive significant problems TREND: Declining PRINCIPAL VULNERABILITY: Arable ploughing NEW ENTRY?: No DWNER TYPE: Mixed, multiple owners CONTACT: Alessandra Perrone 011 intername: Bowl barrow 450 metres west of Lasborough, Kingscote DESIGNATION: Scheduled Monument LIST ENTRY NUMBER: 1009159 DECONDITION: Extensive significant problems TREND: Declining DECONDITION: DECONDITION: DECINING NEW ENTRY): No	ONDITION:		TREND:	Declining
Settlement site south of Claydon Cottages, Fairford DESIGNATION: Scheduled Monument LIST ENTRY NUMBER: 1003443 CONDITION: Extensive significant problems TREND: Declining PRINCIPAL VULNERABILITY: Mineral extraction/related subsidence NEW ENTRY?: No COMMERT TYPE: Commercial company, multiple owners CONTACT: Alessandra Perrone 011 SITE NAME: Icomb camp, Icomb DESIGNATION: Scheduled Monument LIST ENTRY NUMBER: 1003342 CONDITION: Extensive significant problems TREND: Declining PRINCIPAL VULNERABILITY: Arable ploughing NEW ENTRY?: No DOWNER TYPE: Mixed, multiple owners DESIGNATION: Scheduled Monument LIST ENTRY NUMBER: 1009159 DECONDITION: Extensive significant problems TREND: Declining PRINCIPAL VULNERABILITY: Arable ploughing NEW ENTRY?: No Declining NEW ENTRY?: No	RINCIPAL VULNERABILITY:	Arable ploughing	NEW ENTRY?:	No
Scheduled Monument Extensive significant problems TREND: Declining Mineral extraction/related subsidence Deventry?: Commercial company, multiple owners CONTACT: Alessandra Perrone 011 Extensive significant problems CONTACT: Alessandra Perrone 011 Extensive significant problems Extensive significant problems TREND: Declining CONTACT: Alessandra Perrone 011 Extensive significant problems TREND: Declining RINCIPAL VULNERABILITY: Arable ploughing NEW ENTRY?: No CONTACT: Alessandra Perrone 011 Extensive significant problems TREND: Declining NEW ENTRY?: No CONTACT: Alessandra Perrone 011 Extensive significant problems TREND: Declining Declining Extensive significant problems TREND: Declining NEW ENTRY?: No	WNER TYPE:	Private	CONTACT:	Alessandra Perrone 0117 975 1345
Extensive significant problems TREND: Declining Mineral extraction/related subsidence NEW ENTRY?: No COMMERTYPE: Commercial company, multiple owners CONTACT: Alessandra Perrone 011 STE NAME: Icomb camp, Icomb DESIGNATION: Scheduled Monument Extensive significant problems TREND: Declining NEW ENTRY?: No CONTACT: Alessandra Perrone 011 TREND: Declining NEW ENTRY: No CONTACT: Alessandra Perrone 011 TREND: Declining NEW ENTRY: No CONTACT: Alessandra Perrone 011 TREND: Declining NEW ENTRY: No CONTACT: Alessandra Perrone 011 TREND: Declining NEW ENTRY: No DESIGNATION: Scheduled Monument Extensive significant problems TREND: Declining NEW ENTRY: No CONTACT: Alessandra Perrone 011 TREND: Declining NEW ENTRY: No CONDITION: Extensive significant problems TREND: Declining NEW ENTRY: No	TE NAME:	Settlement site south of Claydon Cottages, Fairfo	ord	
Mineral extraction/related subsidence New Entry?: No Commercial company, multiple owners CONTACT: Alessandra Perrone 011 Icomb camp, Icomb Designation: Scheduled Monument Extensive significant problems PRINCIPAL VULNERABILITY: Arable ploughing Mixed, multiple owners Designation: Scheduled Monument Extensive significant problems New Entry?: No Contact: Alessandra Perrone 011 Alessandra Perrone 011 Designation: Scheduled Monument Extensive significant problems New Entry?: No Contact: Alessandra Perrone 011 Extensive Scheduled Monument Extensive significant problems TREND: Declining PRINCIPAL VULNERABILITY: Arable ploughing New Entry?: No	esignation:	Scheduled Monument	LIST ENTRY NUMBER:	1003443
COMMERTYPE: Commercial company, multiple owners CONTACT: Alessandra Perrone 011 in the company of the name: Icomb camp, Icomb DESIGNATION: Scheduled Monument LIST ENTRY NUMBER: 1003342 CONDITION: Extensive significant problems TREND: Declining PRINCIPAL VULNERABILITY: Arable ploughing NEW ENTRY?: No DWNER TYPE: Mixed, multiple owners CONTACT: Alessandra Perrone 011 in the company of the co	ONDITION:	Extensive significant problems	TREND:	Declining
Icomb camp, Icomb DESIGNATION: Scheduled Monument LIST ENTRY NUMBER: 1003342 CONDITION: Extensive significant problems TREND: Declining PRINCIPAL VULNERABILITY: Arable ploughing NEW ENTRY): No DESIGNATION: CONTACT: Alessandra Perrone 011 SITE NAME: Bowl barrow 450 metres west of Lasborough, Kingscote DESIGNATION: Scheduled Monument LIST ENTRY NUMBER: 1009159 CONDITION: Extensive significant problems TREND: Declining PRINCIPAL VULNERABILITY: Arable ploughing NEW ENTRY): No	RINCIPAL VULNERABILITY:	Mineral extraction/related subsidence	NEW ENTRY?:	No
DESIGNATION: Scheduled Monument LIST ENTRY NUMBER: 1003342 CONDITION: Extensive significant problems TREND: Declining PRINCIPAL VULNERABILITY: Arable ploughing NEW ENTRY?: No DWNER TYPE: Mixed, multiple owners CONTACT: Alessandra Perrone 011 SITE NAME: Bowl barrow 450 metres west of Lasborough, Kingscote DESIGNATION: Scheduled Monument LIST ENTRY NUMBER: 1009159 CONDITION: Extensive significant problems TREND: Declining PRINCIPAL VULNERABILITY: Arable ploughing NEW ENTRY?: No	WNER TYPE:	Commercial company, multiple owners	CONTACT:	Alessandra Perrone 0117 975 1345
Extensive significant problems TREND: Declining NEW ENTRY?: No Mixed, multiple owners Designation: Bowl barrow 450 metres west of Lasborough, Kingscote DESIGNATION: Scheduled Monument Extensive significant problems TREND: Declining No LIST ENTRY NUMBER: Declining No RINCIPAL VULNERABILITY: Arable ploughing NEW ENTRY?: No	TE NAME:	Icomb camp, Icomb		
PRINCIPAL VULNERABILITY: Arable ploughing NEW ENTRY?: No DWNER TYPE: Mixed, multiple owners CONTACT: Alessandra Perrone 011 BITE NAME: Bowl barrow 450 metres west of Lasborough, Kingscote DESIGNATION: Scheduled Monument LIST ENTRY NUMBER: 1009159 CONDITION: Extensive significant problems TREND: Declining PRINCIPAL VULNERABILITY: Arable ploughing NEW ENTRY?: No	esignation:	Scheduled Monument	LIST ENTRY NUMBER:	1003342
Mixed, multiple owners CONTACT: Alessandra Perrone 011 Bowl barrow 450 metres west of Lasborough, Kingscote DESIGNATION: Scheduled Monument Extensive significant problems TREND: Declining PRINCIPAL VULNERABILITY: Arable ploughing CONTACT: Alessandra Perrone 011	ONDITION:	Extensive significant problems	TREND:	Declining
Bowl barrow 450 metres west of Lasborough, Kingscote DESIGNATION: Scheduled Monument LIST ENTRY NUMBER: 1009 59 CONDITION: Extensive significant problems TREND: Declining PRINCIPAL VULNERABILITY: Arable ploughing NEW ENTRY?: No	RINCIPAL VULNERABILITY:	Arable ploughing	NEW ENTRY?:	No
DESIGNATION: Scheduled Monument LIST ENTRY NUMBER: 1009159 CONDITION: Extensive significant problems TREND: Declining PRINCIPAL VULNERABILITY: Arable ploughing NEW ENTRY: No	WNER TYPE:	Mixed, multiple owners	CONTACT:	Alessandra Perrone 0117 975 1345
CONDITION: Extensive significant problems TREND: Declining PRINCIPAL VULNERABILITY: Arable ploughing NEW ENTRY?: No	TE NAME:	Bowl barrow 450 metres west of Lasborough, K	ingscote	
PRINCIPAL VULNERABILITY: Arable ploughing NEW ENTRY: No	esignation:	Scheduled Monument	LIST ENTRY NUMBER:	1009159
1 5 5	ONDITION:	Extensive significant problems	TREND:	Declining
DWNER TYPE: Private CONTACT: Alessandra Perrone 011	RINCIPAL VULNERABILITY:	Arable ploughing	NEW ENTRY?:	No
	WNER TYPE:	Private	CONTACT:	Alessandra Perrone 0117 975 1345
The Chessalls Roman town, Kingscote / Wotton-under-Edge	TE NAME:	The Chessalls Roman town, Kingscote / Wotton	-under-Edge	
DESIGNATION: Scheduled Monument LIST ENTRY NUMBER: 1018607		Scheduled Monument	LIST ENTRY NUMBER:	1018607
CONDITION: Extensive significant problems TREND: Declining	esignation:			
PRINCIPAL VULNERABILITY: Metal detecting - unlicensed NEW ENTRY:: No		Extensive significant problems	TREND:	Declining
OWNER TYPE: Private, multiple owners CONTACT: Alessandra Perrone 011	ONDITION:	· · · · · · · · · · · · · · · · · · ·		Ţ

- Immediate risk of further rapid deterioration or loss of fabric; no
- B Immediate risk of further rapid deterioration or loss of fabric; solution agreed but not yet implemented.

 C Slow decay; no solution agreed.

- D Slow decay; solution agreed but not yet implemented.

 E Under repair or in fair to good repair, but no user identified; or under threat of vacancy with no obvious new user (applicable only to buildings capable of beneficial use) use).
 - Repair scheme in progress and (where applicable) end use or user identified; or functionally redundant buildings with new use agreed but not yet implemented.

NOTE Last year's priority category is shown in brackets (otherwise, New Entry is noted).

ABBREVIATIONS

SITE NAME:	Roman villa 600 yards (550 metres) north east o	f Groot Lombill Earn	Lachlada / Southran
	· · ·		·
DESIGNATION:	Scheduled Monument	LIST ENTRY NUMBER:	1003420
CONDITION:	Extensive significant problems	TREND:	Declining
PRINCIPAL VULNERABILITY:	Animal burrowing - extensive	NEW ENTRY?:	No
OWNER TYPE:	Private, multiple owners	CONTACT:	Alessandra Perrone 0117 975 1345
SITE NAME:	Summerhill prehistoric site, Naunton		
DESIGNATION:	Scheduled Monument	LIST ENTRY NUMBER:	1003339
CONDITION:	Extensive significant problems	TREND:	Declining
PRINCIPAL VULNERABILITY:	Arable ploughing	NEW ENTRY?:	No
OWNER TYPE:	Mixed, multiple owners	CONTACT:	Alessandra Perrone 0117 975 1345
SITE NAME:	Bowl barrow in Inlands Plantation, 650 metres so	outh of Hazleton Man	or Farm, Rodmarton
DESIGNATION:	Scheduled Monument	LIST ENTRY NUMBER:	1008788
CONDITION:	Extensive significant problems	TREND:	Declining
PRINCIPAL VULNERABILITY:	Animal burrowing - extensive	NEW ENTRY?:	No
OWNER TYPE:	Private	CONTACT:	Alessandra Perrone 0117 975 1345
SITE NAME:	Bowl barrow 120 metres north of Home Farm,	Sherborne	
DESIGNATION:	Scheduled Monument, RPG grade II, CA	LIST ENTRY NUMBER:	1017082
CONDITION:	Extensive significant problems	TREND:	Unknown
PRINCIPAL VULNERABILITY:	Arable ploughing	NEW ENTRY?:	No
OWNER TYPE:	Charity (heritage)	CONTACT:	Alessandra Perrone 0117 975 1345
SITE NAME:	South Cerney castle, South Cerney		
DESIGNATION:	Scheduled Monument	LIST ENTRY NUMBER:	1003422
	Generally unsatisfactory with major localised		
CONDITION:	problems	TREND:	Declining
PRINCIPAL VULNERABILITY:	Animal burrowing - extensive	NEW ENTRY?:	No
OWNER TYPE:	Private	CONTACT:	Alessandra Perrone 0117 975 1345
SITE NAME:	Earthwork north of Lyne's Barn, Temple Guiting		
DESIGNATION:	Scheduled Monument	LIST ENTRY NUMBER:	1003328
CONDITION:	Extensive significant problems	TREND:	Improving
PRINCIPAL VULNERABILITY:	Stock erosion - moderate	NEW ENTRY?:	No
OWNER TYPE:	Private	CONTACT:	Alessandra Perrone 0117 975 1345
SITE NAME:	Bowl barrow 335 metres south east of Broadfield Farm, Tetbury Upton		
DESIGNATION:	Scheduled Monument	LIST ENTRY NUMBER:	1016838
CONDITION:	Generally unsatisfactory with major localised problems	TREND:	Declining
PRINCIPAL VULNERABILITY:	Animal burrowing - extensive	NEW ENTRY?:	No
OWNER TYPE:	Crown	CONTACT:	Alessandra Perrone 0117 975 1345
OWNER THE.	Crown	CONTACT.	Alessandra Ferrone 0117 973 1343
SITE NAME:	Four bowl barrows forming part of a round barr Hill Farm, Upper Slaughter	Four bowl barrows forming part of a round barrow cemetery, and a long barrow 550 metres NNE of Eyfor Hill Farm, Upper Slaughter	
DESIGNATION:	Scheduled Monument	LIST ENTRY NUMBER:	1020987
CONDITION:	Extensive significant problems	TREND:	Declining
PRINCIPAL VULNERABILITY:	Arable ploughing	NEW ENTRY?:	No

- Immediate risk of further rapid deterioration or loss of fabric; no
- B Immediate risk of further rapid deterioration or loss of fabric; solution agreed but not yet implemented.

 C Slow decay; no solution agreed.

- D Slow decay; solution agreed but not yet implemented.

 E Under repair or in fair to good repair, but no user identified; or under threat of vacancy with no obvious new user (applicable only to buildings capable of beneficial use) use).
 - Repair scheme in progress and (where applicable) end use or user identified; or functionally redundant buildings with new use agreed but not yet implemented.

NOTE Last year's priority category is shown in brackets (otherwise, New Entry is noted).

ABBREVIATIONS

W	

© Historic England

THEST TO COTOTTO ED THOREST OF DELICE		
SITE NAME:	Hatherop Castle, Hatherop / Quenington	
DESIGNATION:	Registered Park and Garden grade II, 2 LBs, part in SM, 2 CAs	
CONDITION:	Generally unsatisfactory with major localised problems	
VULNERABILITY:	Medium	
TREND:	Stable	
NEW ENTRY?:	No	
OWNER TYPE:	Mixed, multiple owners	
LIST ENTRY NUMBER:	1000767	

Hatherop is thought to have been landscaped by Capability Brown's contemporary Richard Woods and then reworked extensively in the C19. The main house is occupied by a school with an adjacent area of new build. The wider parkland, in separate ownership, is neglected: many parkland trees have gone, clumps and ornamental woodland are over-mature and decaying, and sections of park wall and estate railings are in very poor condition.

Contact: Kim Auston 0117 975 0696

FOREST OF DEAN



© Historic England Archive

SITE NAME:	Blakeney United Reformed Church, Cinderford Road, Blakeney, Awre
DESIGNATION:	Listed Building grade II*
CONDITION:	Poor
OCCUPANCY:	N/A
PRIORITY CATEGORY:	C (C)
OWNER TYPE:	Private

LIST ENTRY NUMBER: 1186386 Former non-conformist chapel, dated 1849. Remarkably complete and architecturally distinctive example of its type. Stonework repairs required.

Contact: Alessandra Perrone 0117 975 1345



© Historic England Archive

SITE NAME:	Gunns Mill Furnace, Littledean
DESIGNATION:	Scheduled Monument and Listed Building grade II*
CONDITION:	Very bad
OCCUPANCY:	Vacant/not in use
PRIORITY CATEGORY:	B (B)
OWNER TYPE:	Charity (heritage)

1002080 and 1186479 LIST ENTRY NUMBER:

Formerly a C17 charcoal blast furnace and later an C18 paper mill. Now unused and in perilous condition, despite some emergency holding repairs. The site is now owned by the Forest of Dean Building Preservation Trust and they are working with Historic England and local funders to secure the future of the building. Funding to date has completed surveys and improved the landscape and setting.

Contact: Chris Miners 0117 975 1308



SITE NAME:	Lydney Docks and Harbour, Naas Lane, Lydney
DESIGNATION:	Scheduled Monument and Listed Building grade II
CONDITION:	Poor
OCCUPANCY:	N/A
PRIORITY CATEGORY:	C (C)
OWNER TYPE:	Government or agency

© Historic England LIST ENTRY NUMBER: 1002079 and 1338556

The docks and harbour date from c1810 to 1821 and were once the main commercial port serving industry in the district. The docks area has public access and is used for recreation. The Inner Basin is still in poor condition and needs extensive repairs. The Environment Agency has been tasked by Government to dispose of the site and are currently looking at a range of options to achieve this.

Contact: Melanie Barge 0117 9751300

PRIORITY CATEGORIES

- Immediate risk of further rapid deterioration or loss of fabric; no
- solution agreed. Immediate risk of further rapid deterioration or loss of fabric; solution agreed but not yet implemented.
- Slow decay; no solution agreed.
- Slow decay; solution agreed but F not yet implemented.
- Under repair or in fair to good repair, but no user identified; or under threat of vacancy with no obvious new user (applicable only to buildings capable of beneficial
- Repair scheme in progress and (where applicable) end use or user identified; or functionally redundant buildings with new use agreed but not yet implemented.

Last year's priority category is shown in brackets (otherwise. New Entry is noted).

ABBREVIATIONS

Conservation Area Listed Building Local Planning Authority National Park I PA ΝP Registered Park and Garden Scheduled Monument RPG Unitary Authority World Heritage Site



© Historic England Archive

© Historic England

© Historic England

SITE NAME:	Tithe Barn, Highleadon Court, Rudford and Highleadon
DESIGNATION:	Listed Building grade II*
CONDITION:	Poor
OCCUPANCY:	Part occupied/part in use
PRIORITY CATEGORY:	C (C)
OWNER TYPE:	Private

C15 or early C16 tithe barn built for the Abbey of St Peter, Gloucester. The roof is sound, but the framing and infill panels are deteriorating. Used for agricultural storage. Some maintenance has been undertaken.

Contact: Chris Miners 0117 975 1308



SITE NAME: Church of St Mary the Virgin, Flaxley, Blaisdon DESIGNATION: Listed Place of Worship grade II* CONDITION: Poor PRIORITY CATEGORY: C (C) OWNER TYPE: Religious organisation LIST ENTRY NUMBER: 1186458

1152574

Parish church, 1856, by Sir George Gilbert Scott. Red sandstone ashlar, with grey sandstone ashlar dressings, timber porch, tiled roof with crested ridge, shingles to spire. Nave, north aisle, with tower at its west end, chancel, organ chamber and south porch. The nave roofs have had repairs, however the chancel and organ chamber roofs need urgent re-tiling. The spire shingling needs renewing following woodpecker damage.

Contact: Chris Miners 0117 975 1308

SITE NAME:	Church of St Michael and All Angels, Blaisdon
DESIGNATION:	Listed Place of Worship grade II
CONDITION:	Poor
PRIORITY CATEGORY:	C (C)
OWNER TYPE:	Religious organisation
LIST ENTRY NUMBER:	1299195

Parish church, C15 tower, the rest rebuilt 1867-9; by FR Kempson of Hereford in the Early English style. Tower thin coursed rubble, church squared red Forest stone with Bath stone ashlar dressings: slate roof. West tower four-bay nave, with north aisle, chancel with vestry, south entrance porch. The damp penetration into the church stonework at both high and low level puts the building at risk. A Listed Places of Worship Roof Repair grant has been awarded for repairs.

Contact: Chris Miners 0117 975 1308



© Historic England

SITE IVANIE.	Evangelist, Boxbush Road, Coleford
DESIGNATION:	Listed Place of Worship grade II
CONDITION:	Poor
PRIORITY CATEGORY:	A (A)
OWNER TYPE:	Religious organisation
LIST ENTRY NUMBER:	1211330

Chunch of Ct John the

A late Victorian parish church overlooking the centre of Coleford, the last phase of which was completed in 1907. The roof has been partly repaired but the remainder is leaking badly, which has damaged the interior of the church.

Contact: Chris Miners 0117 975 1308



© Historic England

SITE NAME:	Church of St Mary, Dymock
DESIGNATION:	Listed Place of Worship grade I, CA
CONDITION:	Poor
PRIORITY CATEGORY:	D (D)
OWNER TYPE:	Religious organisation
LIST ENTRY NUMBER:	1303073

Large parish church. CII, CI2, CI4, CI5, probably CI8, Cl9 restoration. Tower, well squared coursed stone; west end nave and east end chancel random rubble with ashlar dressings; transepts and vestry roughly squared, coursed stone with ashlar dressings; squared, coursed stone to east end nave, and bottom part west end, also west part of chancel. Tiled roofs, shingled spire. The stonework of the tower and buttresses is heavily eroded and a repair scheme is planned. The tiled roof pitches have been repaired.

Contact: Chris Miners 0117 975 1308

PRIORITY CATEGORIES

- Immediate risk of further rapid deterioration or loss of fabric; no
- solution agreed. Immediate risk of further rapid deterioration or loss of fabric; solution agreed but not yet implemented.
- Slow decay; no solution agreed.
- Under repair or in fair to good repair, but no user identified; or under threat of vacancy with no obvious new user (applicable only to buildings capable of beneficial
- Repair scheme in progress and (where applicable) end use or user identified; or functionally redundant buildings with new use agreed but not yet implemented.

Last year's priority category is shown in brackets (otherwise. New Entry is noted).

ABBREVIATIONS Conservation Area Listed Building I PA

Local Planning Authority National Park ΝP Registered Park and Garden Scheduled Monument RPG Unitary Authority World Heritage Site



© Historic England

SITE NAME:	Church of St Michael, High Street, Mitcheldean
DESIGNATION:	Listed Place of Worship grade I, CA
CONDITION:	Poor
PRIORITY CATEGORY:	B (B)
OWNER TYPE:	Religious organisation
LIST ENITRY NILIMBER	1100286

Large parish church; C14, 15, 18, 19; coursed squared stone tower, top stage and spire ashlar; south aisle squared rubble; chancel squared stone approaching ashlar north aisle; large, squared stone in end bays. Slate roofs, south aisle flat roof. A Repair Grant for Places of Worship from Historic England and Heritage Lottery Fund remedied the structural problems of the spire and the high level west aisle gables in 2012, however, there are further problems of rain ingress and instability in the spire. A Listed Places of Worship Roof Repair grant was offered in 2015.

Contact: Chris Miners 0117 975 1308



© Historic England

SITE NAME:	Church of All Saints, Newland
DESIGNATION:	Listed Place of Worship grade I, CA
CONDITION:	Poor
PRIORITY CATEGORY:	A (A)
OWNER TYPE:	Religious organisation
LIST ENTRY NUMBER:	1212955

Large late medieval parish church known as the 'cathedral of the forest'. The plan consists of nave, north and south aisles, chancel, north and south chancel chapels, a south porch and adjoining chantry chapel. At the west end is the massive tower with a semi-octagonal south-east stair turret, terminating in a striking corner pinnacle. The issues with the tower are those of sandstone masonry delamination, loose cement pointing and repairs on all elevation walls and buttresses. Minor stone falls are a risk with ever-increasing potential costs and dangers to the public.

Contact: Chris Miners 0117 975 1308



SITE NAME:	Church of St Saviour, Redbrook, Newland
DESIGNATION:	Listed Place of Worship grade II
CONDITION:	Very bad
PRIORITY CATEGORY:	A (A)
OWNER TYPE:	Religious organisation
LIST ENTRY NUMBER:	1212814

Small parish church, now sharing community hall uses, by JP Seddon in 1873. Nave with south porch and chancel with south chapel and bellcote; in red sandstone with buff limestone dressings. The limestone and sandstone mix has been auto-destructive with severe erosion of the sandstone on the north wall and to the limestone on the dressings on the south side. The tiled roof on the south nave pitch has slipped or missing tiles.

Contact: Chris Miners 0117 975 1308



© Historic England

© Historic England

SITE NAME:	Church of St Bartholomew, The Causeway, Redmarley D'abitot
DESIGNATION:	Listed Place of Worship grade II, CA
CONDITION:	Poor
PRIORITY CATEGORY:	A (New entry)
OWNER TYPE:	Religious organisation
LIST ENTRY NUMBER:	1341976

Large parish church of sandstone ashlar with tiled roofs. C13, and part of the tower probably dates from that time; but the majority of the building goes back only to 1855 when most of the church was in serious disrepair, demolished and rebuilt. The stonework of the tower is seriously eroded with open jointing and structural cracking and rainwater disposal problems. Some falls of stone have been reported.

Contact: Chris Miners 0117 975 1308



© Historic England

SITE NAME:	Church of St Mary, Upleadon
DESIGNATION:	Listed Place of Worship grade I
CONDITION:	Poor
PRIORITY CATEGORY:	C (C)
OWNER TYPE:	Religious organisation
LIST ENTRY NUMBER:	1153374

Small parish church; C12, C15, C18, restored 1850, 1879 by Ewan Christian; vestry added 1884. West tower is close-studded timber-framed tower, brick nogged, on squared, coursed stone plinth: with pyramidal slate roof. Nave sandstone ashlar with south entrance porch, lower east chancel with projecting north vestry. All with graduated stone slate roofs, The timber frame has patches of decay and the stone slates are slipping.

Contact: Chris Miners 0117 975 1308

PRIORITY CATEGORIES

- Immediate risk of further rapid deterioration or loss of fabric; no
- solution agreed. Immediate risk of further rapid deterioration or loss of fabric; solution agreed but not yet implemented.
- Slow decay; no solution agreed.
- Slow decay; solution agreed but F not yet implemented.
- Under repair or in fair to good repair, but no user identified; or under threat of vacancy with no obvious new user (applicable only to buildings capable of beneficial
- Repair scheme in progress and (where applicable) end use or user identified; or functionally redundant buildings with new use agreed but not yet implemented.

Last year's priority category is shown in brackets (otherwise. New Entry is noted).

ABBREVIATIONS I PA ΝP RPG

Conservation Area Listed Building Local Planning Authority National Park Registered Park and Garden Scheduled Monument Unitary Authority World Heritage Site



© Historic England

SITE NAME:	Church of St Peter and St Paul, Westbury-on-Severn
DESIGNATION:	Listed Place of Worship grade

CONDITION: Very bad

PRIORITY CATEGORY: F (B)

OWNER TYPE: Religious organisation

LIST ENTRY NUMBER: | | 101724

This church's tower with its tall shingled spire is an exceptional landmark on the Severn estuary; the tower dates from c1270, the timber-framed spire was added C14. Spire needs re-covering. Many shingles have fallen and fixings have failed so that the steeplejacks can no longer safely carry out repairs. The weathervane has had to be removed. Rainwater damage to the historic timber frame is therefore a risk. Repair Grant for Places of Worship funding from Historic England and Heritage Lottery Fund awarded in December 2012, with development work complete in 2014. Repairs commenced in 2016.

Contact: Chris Miners 0117 975 1308

SITE NAME:	Whitecliff Iron Works, Coleford		
DESIGNATION:	Scheduled Monument	LIST ENTRY NUMBER:	1021420
CONDITION:	Extensive significant problems	TREND:	Declining
PRINCIPAL VULNERABILITY:	Deterioration - in need of management	NEW ENTRY?:	No
OWNER TYPE:	Charity (heritage)	CONTACT:	Melanie Barge 0117 9751300
SITE NAME:	Offa's Dyke: section in Caswell Wood, 280 metres west of Beeches Farm, Tidenham		
DESIGNATION:	Scheduled Monument	LIST ENTRY NUMBER:	1020601
CONDITION:	Generally satisfactory but with significant localised problems	TREND:	Declining
PRINCIPAL VULNERABILITY:	Visitor erosion - extensive	NEW ENTRY?:	No
OWNER TYPE:	Mixed, multiple owners	CONTACT:	Alessandra Perrone 0117 975 1345
SITE NAME:	Offa's Dyke: section in Chapelhouse Wood, 240 m	etres west of the R	Recreation Ground, Tidenham
DESIGNATION:	Scheduled Monument	LIST ENTRY NUMBER:	1020639
CONDITION:	Generally unsatisfactory with major localised problems	TREND:	Declining
PRINCIPAL VULNERABILITY:	Scrub/tree growth	NEW ENTRY?:	No
OWNER TYPE:	Private, multiple owners	CONTACT:	Alessandra Perrone 0117 975 1345
Offa's Dyke: section in Lippets Grove, 680 metres WSW of Beeches Farm, Tidenham			
SITE NAME:	Offa's Dyke: section in Lippets Grove, 680 metres	WSW of Beeches I	-arm, Tidenham
DESIGNATION:	Offa's Dyke: section in Lippets Grove, 680 metres Scheduled Monument	WSW of Beeches I	rarm, Tidenham 1020602
DESIGNATION:	Scheduled Monument Generally unsatisfactory with major localised	LIST ENTRY NUMBER:	1020602
DESIGNATION: CONDITION:	Scheduled Monument Generally unsatisfactory with major localised problems	LIST ENTRY NUMBER: TREND:	1020602 Declining
DESIGNATION: CONDITION: PRINCIPAL VULNERABILITY:	Scheduled Monument Generally unsatisfactory with major localised problems Animal burrowing - Badger - moderate	LIST ENTRY NUMBER: TREND: NEW ENTRY?: CONTACT:	Declining Yes Alessandra Perrone 0117 975 1345
DESIGNATION: CONDITION: PRINCIPAL VULNERABILITY: OWNER TYPE:	Scheduled Monument Generally unsatisfactory with major localised problems Animal burrowing - Badger - moderate Government or agency	LIST ENTRY NUMBER: TREND: NEW ENTRY?: CONTACT:	Declining Yes Alessandra Perrone 0117 975 1345
DESIGNATION: CONDITION: PRINCIPAL VULNERABILITY: OWNER TYPE: SITE NAME:	Scheduled Monument Generally unsatisfactory with major localised problems Animal burrowing - Badger - moderate Government or agency Offa's Dyke: section in Passage Grove, 660 metres	LIST ENTRY NUMBER: TREND: NEW ENTRY?: CONTACT: west of Sheepcot,	1020602 Declining Yes Alessandra Perrone 0117 975 1345 Tidenham
DESIGNATION: CONDITION: PRINCIPAL VULNERABILITY: OWNER TYPE: SITE NAME: DESIGNATION:	Scheduled Monument Generally unsatisfactory with major localised problems Animal burrowing - Badger - moderate Government or agency Offa's Dyke: section in Passage Grove, 660 metres Scheduled Monument Generally satisfactory but with significant localised	LIST ENTRY NUMBER: TREND: NEW ENTRY?: CONTACT: west of Sheepcot, LIST ENTRY NUMBER:	1020602 Declining Yes Alessandra Perrone 0117 975 1345 Tidenham 1020603
DESIGNATION: CONDITION: PRINCIPAL VULNERABILITY: OWNER TYPE: SITE NAME: DESIGNATION: CONDITION:	Scheduled Monument Generally unsatisfactory with major localised problems Animal burrowing - Badger - moderate Government or agency Offa's Dyke: section in Passage Grove, 660 metres Scheduled Monument Generally satisfactory but with significant localised problems	LIST ENTRY NUMBER: TREND: NEW ENTRY?: CONTACT: west of Sheepcot, LIST ENTRY NUMBER: TREND:	Declining Yes Alessandra Perrone 0117 975 1345 Tidenham 1020603 Declining
DESIGNATION: CONDITION: PRINCIPAL VULNERABILITY: OWNER TYPE: SITE NAME: DESIGNATION: CONDITION: PRINCIPAL VULNERABILITY:	Scheduled Monument Generally unsatisfactory with major localised problems Animal burrowing - Badger - moderate Government or agency Offa's Dyke: section in Passage Grove, 660 metres Scheduled Monument Generally satisfactory but with significant localised problems Animal burrowing - extensive	LIST ENTRY NUMBER: TREND: NEW ENTRY?: CONTACT: west of Sheepcot, LIST ENTRY NUMBER: TREND: NEW ENTRY?: CONTACT:	Declining Yes Alessandra Perrone 0117 975 1345 Tidenham 1020603 Declining No Alessandra Perrone 0117 975 1345
DESIGNATION: CONDITION: PRINCIPAL VULNERABILITY: OWNER TYPE: SITE NAME: DESIGNATION: CONDITION: PRINCIPAL VULNERABILITY: OWNER TYPE:	Scheduled Monument Generally unsatisfactory with major localised problems Animal burrowing - Badger - moderate Government or agency Offa's Dyke: section in Passage Grove, 660 metres Scheduled Monument Generally satisfactory but with significant localised problems Animal burrowing - extensive Mixed, multiple owners	LIST ENTRY NUMBER: TREND: NEW ENTRY?: CONTACT: west of Sheepcot, LIST ENTRY NUMBER: TREND: NEW ENTRY?: CONTACT:	Declining Yes Alessandra Perrone 0117 975 1345 Tidenham 1020603 Declining No Alessandra Perrone 0117 975 1345
DESIGNATION: CONDITION: PRINCIPAL VULNERABILITY: OWNER TYPE: SITE NAME: DESIGNATION: CONDITION: PRINCIPAL VULNERABILITY: OWNER TYPE: SITE NAME:	Scheduled Monument Generally unsatisfactory with major localised problems Animal burrowing - Badger - moderate Government or agency Offa's Dyke: section in Passage Grove, 660 metres Scheduled Monument Generally satisfactory but with significant localised problems Animal burrowing - extensive Mixed, multiple owners Offa's Dyke: section in Worgan's Wood, 800 metres	LIST ENTRY NUMBER: TREND: NEW ENTRY?: CONTACT: west of Sheepcot, LIST ENTRY NUMBER: TREND: NEW ENTRY?: CONTACT: es west of Chase Face	Declining Yes Alessandra Perrone 0117 975 1345 Tidenham 1020603 Declining No Alessandra Perrone 0117 975 1345
DESIGNATION: CONDITION: PRINCIPAL VULNERABILITY: OWNER TYPE: SITE NAME: DESIGNATION: CONDITION: PRINCIPAL VULNERABILITY: OWNER TYPE: SITE NAME: DESIGNATION:	Scheduled Monument Generally unsatisfactory with major localised problems Animal burrowing - Badger - moderate Government or agency Offa's Dyke: section in Passage Grove, 660 metres Scheduled Monument Generally satisfactory but with significant localised problems Animal burrowing - extensive Mixed, multiple owners Offa's Dyke: section in Worgan's Wood, 800 metro Scheduled Monument Generally satisfactory but with significant localised	LIST ENTRY NUMBER: TREND: NEW ENTRY?: CONTACT: west of Sheepcot, LIST ENTRY NUMBER: TREND: NEW ENTRY?: CONTACT: es west of Chase Foundary Number:	Declining Yes Alessandra Perrone 0117 975 1345 Tidenham 1020603 Declining No Alessandra Perrone 0117 975 1345 arm, Tidenham 1020605

PRIORITY CATEGORIES

- A Immediate risk of further rapid deterioration or loss of fabric; no solution agreed.
- solution agreed.

 B Immediate risk of further rapid deterioration or loss of fabric; solution agreed but not yet implemented.
- C Slow decay; no solution agreed.
- D Slow decay; solution agreed but F not yet implemented.
- Under repair or in fair to good repair, but no user identified; or under threat of vacancy with no obvious new user (applicable only to buildings capable of beneficial use).
- Repair scheme in progress and (where applicable) end use or user identified; or functionally redundant buildings with new use agreed but not yet implemented.

NOTE

Last year's priority category is shown in brackets (otherwise, New Entry is noted).

ABBREVIATIONS

ABBREVIATIONS

CA Conservation Area
Listed Building
LPA Local Planning Authority
NP National Park
RPG Registered Park and Garden
SM Scheduled Monument
UA Unitary Authority
WHS World Heritage Site

LIST ENTRY NUMBER:

LIST ENTRY NUMBER:

LIST ENTRY NUMBER:

SITE NAME:	Roman villa 600 yards (550 metres) south west of Woolaston Station, Woolaston		
DESIGNATION:	Scheduled Monument	LIST ENTRY NUMBER:	1004860
CONDITION:	Extensive significant problems	TREND:	Declining
PRINCIPAL VULNERABILITY:	Arable ploughing	NEW ENTRY?:	No
OWNER TYPE:	Mixed, multiple owners	CONTACT:	Alessandra Perrone 0117 975 1345

GLOUCESTER



© Historic England

SITE NAME:	Llanthony Priory, range between Outer and Inner Courts, Llanthony Road, Gloucester
DESIGNATION:	Scheduled Monument and Listed Buildings - 6 grade I, LB grade II, part in CA
CONDITION:	Very bad
OCCLIPANICY:	Vacant/not in use

Vacant/not in use PRIORITY CATEGORY: B (B) Charity (heritage)

> 1002091 and 1271693; 1271697; 1271694; 1271696; 1271695; 1271698

Remains of the range between the Outer and Inner Courts of the Augustinian Priory of Llanthony Secunda. Late C14 and early C16. Vacant buildings subject to vandalism. Timber frame decaying; brick and stonework eroded. Holding repairs were carried out in March 2012 to make the Priory Lodgings wind and weather proof and to eradicate dry rot. Heritage Lottery Fund funding bid has been successful and a project for the whole site is now in the development stage for major works.

Contact: Chris Miners 0117 975 1308



© Gloucester City Council

SITE NAME:	precinct wall north of Inner Gatehouse, Llanthony Road, Gloucester
DESIGNATION:	Scheduled Monument and Listed Buildings - 6 grade I, LB grade II, part in CA
CONDITION:	Poor
OCCUPANCY:	N/A
PRIORITY CATEGORY:	C (C)
OWNER TYPE:	Charity (heritage)

1002091 and 1271693;

1271697; 1271694; 1271696; 1271695; 1271698

Llanthony Priory, remains of

Stone and brick wall on the west and north sides of the Outer Court of the former Augustinian Priory. Built in the CI5, it was rebuilt or extended in the CI7 and CI8. The Llanthony Priory Trust has successfully bid for Heritage Lottery Fund grant and a project is now in development stage for a solution for the whole Priory site.

Remains of the range on the south side of the Inner Court of the Augustinian Priory of Llanthony Secunda. Early C16. Subject to vandalism. The Llanthony Secunda Priory Trust has successfully bid for Heritage Lottery Funding and a project is now in the development stage for a solution to



© Historic England

	range on south side of Inner Court, Llanthony Road, Gloucester
DESIGNATION:	Scheduled Monument and Listed Buildings - 6 grade I, LB grade II, part in CA
CONDITION:	Very bad
OCCUPANCY:	N/A
PRIORITY CATEGORY:	B (B)
OWNER TYPE:	Charity (heritage)
	1002001 and 1271/02.

1271695; 1271698

1002091 and 1271693: 1271697; 1271694; 1271696;

Contact: Chris Miners 0117 975 1308

Contact: Chris Miners 0117 975 1308

the whole surviving Priory site.

PRIORITY CATEGORIES

- Immediate risk of further rapid deterioration or loss of fabric; no
- solution agreed. Immediate risk of further rapid deterioration or loss of fabric; solution agreed but not yet implemented.
- C Slow decay; no solution agreed.
- Under repair or in fair to good repair, but no user identified; or under threat of vacancy with no obvious new user (applicable only to buildings capable of beneficial
- Repair scheme in progress and (where applicable) end use or user identified; or functionally redundant buildings with new use agreed but not yet implemented.

Last year's priority category is shown in brackets (otherwise, New Entry is noted).

ABBREVIATIONS

Conservation Area Listed Building Local Planning Authority National Park I PA ΝP Registered Park and Garden Scheduled Monument RPG Unitary Authority World Heritage Site



© Historic England

SITE NAME:	Llanthony Priory, remains of the Tythe Barn on north side of Inner Court, Llanthony Road
DESIGNATION:	Scheduled Monument and Listed Buildings - 6 grade I, LB grade II, part in CA
CONDITION:	Poor
OCCUPANCY:	N/A
PRIORITY CATEGORY:	D (B)

OWNER TYPE: Charity (heritage)

1002091 and 1271693; 1271697; 1271694; 1271696; LIST ENTRY NUMBER:

1271695; 1271698

The unroofed remains of a CI5 tithe barn of the Augustinian Priory of Llanthony Secunda, located on the north side of the Inner Court. An imposing, symmetrical, double entry threshing barn of ten bays. The Llanthony Secunda Priory Trust has successfully applied for grant aid to the Heritage Lottery Fund to implement a program of repair and conservation of all of the buildings at the Priory. In the short term the Gloucestershire Environmental Trust Co. Ltd has grant aided some emergency repairs which were carried out in the summer of 2014 and then Historic England has done the same in 2016.

Contact: Chris Miners 0117 975 1308



© Historic England

SITE NAME: The Fleece Hotel, 19, Westgate Street, Gloucester DESIGNATION: Listed Building grade I, CA CONDITION: Poor OCCUPANCY: Vacant/not in use PRIORITY CATEGORY: D (C) OWNER TYPE: Local authority

LIST ENTRY NUMBER: 1245447

LIST ENTRY NUMBER:

C15 timber-framed range most recently occupied as the Fleece Hotel. The building has been vacant for some time. It is in poor repair, with some internal decay. A series of opening up works were carried out early summer 2010 to provide more information on the condition. Ownership has passed to Gloucester City Council who have done some emergency repairs. The council have commissioned consultants to undertake condition survey work and produce a conservation plan.

Contact: Simon Robertshaw 0117 975 0742



© Historic England

SITE NAME:	Old Judges House, 26, Westgate Street, Gloucester
DESIGNATION:	Listed Building grade I, CA
CONDITION:	Poor
OCCUPANCY:	Part occupied/part in use
PRIORITY CATEGORY:	D (C)
OWNER TYPE:	Commercial company

1245450

Late C15 timber-framed merchant house, greatly enlarged and remodelled in late C16/early C17. Refronted and altered internally c1815. Operated as seed merchant for c100 years until 1989, then partly occupied as bookshop, but vacant for last five years. Whilst some repairs have been undertaken, there are many areas which require attention relating to general decay, water ingress and previous use of cement for repairs. The ground and first floors are now occupied and condition survey work has been undertaken.

Contact: Simon Robertshaw 0117 975 0742

SITE NAME:	Barton Street, Gloucester		
DESIGNATION:	Conservation Area, 5 LBs	NEW ENTRY?:	No
CONDITION:	Very bad	TREND:	Deteriorating
VULNERABILITY:	Low	CONTACT:	Charlotte Bowles-Lewis (LPA) 01452 396855
SITE NAME:	Southgate Street		
DESIGNATION:	Conservation Area, 31 LBs	NEW ENTRY?:	No
CONDITION:	Very bad	TREND:	Improving significantly
VULNERABILITY:	Low	CONTACT:	Charlotte Bowles-Lewis (LPA) 01452

PRIORITY CATEGORIES

- Immediate risk of further rapid deterioration or loss of fabric; no
- solution agreed. Immediate risk of further rapid deterioration or loss of fabric; solution agreed but not yet implemented.
- Slow decay; no solution agreed.
- Under repair or in fair to good repair, but no user identified; or under threat of vacancy with no obvious new user (applicable only to buildings capable of beneficial
- Repair scheme in progress and (where applicable) end use or user identified; or functionally redundant buildings with new use agreed but not yet implemented.

Last year's priority category is shown in brackets (otherwise. New Entry is noted).

ABBREVIATIONS

Conservation Area Listed Building Local Planning Authority National Park I PA ΝP Registered Park and Garden Scheduled Monument RPG Unitary Authority World Heritage Site

STROUD



© Historic England Archive

SITE NAME: St Mary's House, London Road, Chalford

DESIGNATION: Listed Building grade II*, CA

CONDITION: Poor

OCCUPANCY: Part occupied/part in use

PRIORITY CATEGORY: A(A)

OWNER TYPE: Private

LIST ENTRY NUMBER: 1091156 Former mill owner's house and weaver's cottages, late C16 and late C17. Roof in exceptionally poor condition and is covered with tarpaulin.

Contact: Chris Miners 0117 975 1308



© Historic England

Main building at Stanley Mills, SITE NAME: Ryeford, King's Stanley

DESIGNATION: Listed Building grade I, CA

CONDITION: Fair

OCCUPANCY: Part occupied/part in use

PRIORITY CATEGORY: D (D)

OWNER TYPE: Commercial company

LIST ENTRY NUMBER: 1171285 Woollen mill, 1813. Ancillary building (grade II) is in poor condition and part occupied. Roof repaired with Historic England grant. A proposal for repair and conservation was granted consent in 2011. The planning permission has been implemented by a commencement on the factory building. Main works to the mill are yet to begin and condition is deteriorating.

Contact: Simon Robertshaw 0117 975 0742



© Historic England

SITE NAME: Former Saxon church to west of Priory House, Leonard Stanley Scheduled Monument and Listed DESIGNATION: Buildings - I grade II*; I grade II, 4 LBs CONDITION: Very bad

OCCUPANCY: Vacant/not in use

PRIORITY CATEGORY: D (C)

OWNER TYPE: Private LIST ENTRY NUMBER: 1018606 and 1171503; 1090737 Former Saxon and medieval chapel within core of former priory of St Leonard. Later converted to agricultural use including dovecotes and forge. A major collapse of the east end of the north wall occurred in the winter of 2010-11. The rebuilding of this wall has been grant aided and was completed in 2014. A second phase to repair all other features of the building and bring it into low key use has been developed and a scheme is soon to start.

Contact: Chris Miners 0117 975 1308



© Historic England

SITE NAME: Old Mill Building at Longfords Mills, Avening Valley, Minchinhampton DESIGNATION: Listed Building grade II*, CA CONDITION: Fair OCCUPANCY: Vacant/not in use PRIORITY CATEGORY: D(D)OWNER TYPE: Commercial company

LIST ENTRY NUMBER: 1305339

Centrepiece of an extensive industrial complex, from 1766. This is one of two buildings on site to remain vacant after a residential redevelopment that has refurbished and re-used the rest of the complex. It is currently not accessible due to the presence of asbestos.

Contact: Alessandra Perrone 0117 975 1345



© Historic England

SITE NAME: Woodchester Mansion, Woodchester Listed Building grade I, RPG DESIGNATION: grade II CONDITION: Very bad OCCUPANCY: Vacant/not in use PRIORITY CATEGORY: A(A)OWNER TYPE:

Charity (heritage) LIST ENTRY NUMBER: 1340703

Mansion c1854-68 incorporating a magnificent private chapel. The Woodchester Mansion Trust was formed in 1989 to do a continuous programme of conservation and display of the uncompleted Gothic-style masterpiece. In 1991 a protective scaffold was built to cover the leaking roof of the chapel. The scaffold is now decaying and unsafe. Repairs are immediately needed to the scaffold or, ideally, the roof underneath. Other adjacent roofs are now developing serious faults. Development work is being organised in order to apply for the large grant funding now needed.

Contact: Chris Miners 0117 975 1308

PRIORITY CATEGORIES

- Immediate risk of further rapid deterioration or loss of fabric; no
- solution agreed. Immediate risk of further rapid deterioration or loss of fabric: solution agreed but not yet implemented.
- Slow decay; no solution agreed.
- Slow decay; solution agreed but not yet implemented.
- Under repair or in fair to good repair, but no user identified; or under threat of vacancy with no obvious new user (applicable only to buildings capable of beneficial
- Repair scheme in progress and (where applicable) end use or user identified; or functionally redundant buildings with new use agreed but not yet implemented.

Last year's priority category is shown in brackets (otherwise.

ABBREVIATIONS Conservation Area Listed Building Local Planning Authority National Park I PA ΝP New Entry is noted). Registered Park and Garden Scheduled Monument RPG Unitary Authority World Heritage Site



© Historic England

SITE NAME:	Church of St Mary the Virgin, Church Lane, Berkeley
DESIGNATION:	Listed Place of Worship grade I CA
CONDITION:	Very bad
DDIODITY CATEGORY	A (A)

PRIORITY CATEGORY: A (A)

OWNER TYPE: Religious organisation

LIST ENTRY NUMBER 1304581

LIST ENTRY NUMBER:

Parish church. C12 foundation on probable site of important early medieval minster church, altered in C13 and C15, and in C19. Random coursed rubblestone, roofs with coped verges and cross finials. Nave and aisles of seven bays with clerestory windows to south only, north porch, lower chancel with flanking chapels. The roof has been extensively repaired. The extensive interior wall paintings are at significant risk of decay.

Contact: Chris Miners 0117 975 1308



© Historic England

© Historic England

SITE NAME:	Church of St James, Fretherne with Saul
DESIGNATION:	Listed Place of Worship grade II*, CA
CONDITION:	Very bad
PRIORITY CATEGORY:	C (C)
OWNER TYPE:	Religious organisation

1090510

from C15 and C16. Enlarged and restored at different times in C19. Roof coverings, which vary from stone slate on some areas to concrete tiles on others, are in very bad condition. The rainwater goods need repairing and replacing where previous patch repairs have failed. The stonework of the tower is delaminated in places.

Church said to date originally from 1140, with elements

Contact: Chris Miners 0117 975 1308



SITE NAME:	Church of St Giles, High Street, Hillesley, Hillesley and Tresham
DESIGNATION:	Listed Place of Worship grade II
CONDITION:	Poor
PRIORITY CATEGORY:	A (A)
OWNER TYPE:	Religious organisation

1129364

Church, 1851 by Reverend B Perkins, Vicar of Wotton Under Edge, in Éarly English style. Coursed rubble with freestone dressing; Cotswold stone slate roofs. Nave with clerestory, north and south aisles, chancel and south porch. The roofs at east end of the church have stone slates in bad condition.

Contact: Chris Miners 0117 975 1308



SITE NAME:	Church of St John the Baptist, B4072, Edge, Painswick
DESIGNATION:	Listed Place of Worship grade II
CONDITION:	Poor
PRIORITY CATEGORY:	C (C)
OWNER TYPE:	Religious organisation
LIST ENTRY NUMBER:	1172665

Small Victorian rural church. Cotswold stone walls, roof tiles and tower with a squat spire. The spire has opening joints due to rusting cramps. The congregation has completed a repair scheme to the tower and spire. However the stone slate roofs are in a poor condition especially the north slopes with numbers of missing slates.

Contact: Chris Miners 0117 975 1308



© Historic England

© Historic England

SITE NAME:	Church of St Mary Magdalene, Church Place, Rodborough, Stroud
DESIGNATION:	Listed Place of Worship grade II*
CONDITION:	Poor
PRIORITY CATEGORY:	C (C)
OWNER TYPE:	Religious organisation
LIST ENITRY NILIMBER:	1340959

St Mary Magdalene is a parish church with an early C16 west tower. The body of the church dates largely from 1842, to a design by Thomas Foster and Son of Bristol, with 1895 additions by FS and FW Waller all in the Decorated style. The roof pitches have some missing or fractured stone slates and the rainwater goods need an urgent overhaul.

Contact: Chris Miners 0117 975 1308

PRIORITY CATEGORIES

- Immediate risk of further rapid deterioration or loss of fabric; no
- solution agreed. Immediate risk of further rapid deterioration or loss of fabric; solution agreed but not yet implemented.
- Slow decay; no solution agreed.
- Slow decay; solution agreed but F not yet implemented.
- Under repair or in fair to good repair, but no user identified; or under threat of vacancy with no obvious new user (applicable only to buildings capable of beneficial
- Repair scheme in progress and (where applicable) end use or user identified; or functionally redundant buildings with new use agreed but not yet implemented.

Last year's priority category is shown in brackets (otherwise. New Entry is noted).

ABBREVIATIONS Conservation Area Listed Building Local Planning Authority National Park I PA ΝP Registered Park and Garden Scheduled Monument RPG Unitary Authority World Heritage Site



© Historic England

SITE NAME:	Church of St Andrew, Whitminster
DESIGNATION:	Listed Place of Worship g II*, CA

grade CONDITION: Poor

OWNER TYPE: Religious organisation

A (A)

LIST ENTRY NUMBER: 1303052 Small church. Cll foundation, earliest work probably of C14, altered and tower added late C15/early C16, north aisle added 1842, restored c1884-5 by Sir Arthur Blomfield. Random coursed and dressed stone, ashlar tower and part ashlar walls, stone slate roof with coped east verges with saddle stones and cross finials. West tower, nave with south porch and north aisle, chancel, with north vestry of 1880s. The stone slates have slipped or fallen on the nave and north aisle pitches and the porch.

Contact: Chris Miners 0117 975 1308

SITE NAME:	Bowl barrow 450 metres south east of Upper H	lyde Farm, Minchinhar	mpton
DESIGNATION:	Scheduled Monument	LIST ENTRY NUMBER:	1008626
CONDITION:	Extensive significant problems	TREND:	Declining
PRINCIPAL VULNERABILITY:	Arable ploughing	NEW ENTRY?:	No
OWNER TYPE:	Commercial company	CONTACT:	Alessandra Perrone 0117 975 1345
SITE NAME:	Gatcombe long barrow, 400 metres east of Gate	combe Farm, Minchin	hampton
DESIGNATION:	Scheduled Monument	LIST ENTRY NUMBER:	1008623
CONDITION:	Generally unsatisfactory with major localised problems	TREND:	Declining
PRINCIPAL VULNERABILITY:	Animal burrowing - extensive	NEW ENTRY?:	No
OWNER TYPE:	Commercial company	CONTACT:	Alessandra Perrone 0117 975 1345
SITE NAME:	Bowl barrow 720 metres south east of Longwood	od Farm, Woodcheste	er
DESIGNATION:	Scheduled Monument	LIST ENTRY NUMBER:	1017084
CONDITION:	Extensive significant problems	TREND:	Declining
PRINCIPAL VULNERABILITY:	Arable ploughing	NEW ENTRY?:	No
OWNER TYPE:	Private	CONTACT:	Alessandra Perrone 0117 975 1345
SITE NAME:	Bowl barrow 330 metres north of Symonds' Ha	ll Farm, Wotton-unde	r-Edge
DESIGNATION:	Scheduled Monument	LIST ENTRY NUMBER:	1017083
CONDITION:	Extensive significant problems	TREND:	Declining
PRINCIPAL VULNERABILITY:	Arable ploughing	NEW ENTRY?:	No
OWNER TYPE:	Private	CONTACT:	Alessandra Perrone 0117 975 1345
SITE NAME:	Stanley Mills, Kings Stanley, King's Stanley / Ston	ehouse	
DESIGNATION:	Conservation Area, 7 LBs	NEW ENTRY?:	Yes
CONDITION:	Very bad	TREND:	Deteriorating
VULNERABILITY:	High	CONTACT:	Kate Russell (LPA) 01453 766321
SITE NAME:	Stroud Industrial Heritage (IHCA), Multiple paris Bisley-with-Lypiatt / Brimscombe and Thrupp / G Fretherne with Saul / King's Stanley / Leonard		
DESIGNATION:	Conservation Area, 185 LBs	NEW ENTRY?:	Yes
CONDITION:	Poor	TREND:	Deteriorating
VULNERABILITY:	Medium	CONTACT:	Kate Russell (LPA) 01453 766321

PRIORITY CATEGORIES

- Immediate risk of further rapid deterioration or loss of fabric; no
- solution agreed. Immediate risk of further rapid deterioration or loss of fabric; solution agreed but not yet implemented.
- C Slow decay; no solution agreed.
- Slow decay; solution agreed but F not yet implemented.
- Under repair or in fair to good repair, but no user identified; or under threat of vacancy with no obvious new user (applicable only to buildings capable of beneficial
- Repair scheme in progress and (where applicable) end use or user identified; or functionally redundant buildings with new use agreed but not yet implemented.

Last year's priority category is shown in brackets (otherwise, New Entry is noted).

ABBREVIATIONS

Conservation Area Listed Building Local Planning Authority National Park LPA NP RPG Registered Park and Garden Scheduled Monument Unitary Authority World Heritage Site

TEWKESBURY



© Historic England

Dovecote three metres north of Bridge House, Bentham, Badgeworth

DESIGNATION: Listed Building grade II*

CONDITION: Poor

OCCUPANCY: N/A

PRIORITY CATEGORY: C (C)

OWNER TYPE: Private

LIST ENTRY NUMBER: 1304753

Dovecote, C17. Movement of structural timbers on south east and north east walls has caused joints to pull apart, leading to brick panels falling out. Wattle and daub panels are also fragmenting. Some timber decay on the west side and cement repairs to the roof are also of concern.

Dovecote, 1637. Pointing eroded particularly on the north

face. Occasional missing roof tiles, although some roofing

Contact: Chris Miners 0117 975 1308

works have taken place.



© Mr John Brookes. Source Historic England Archive.

Dovecote approximately 75 metres south east of Manor Farm, Ashchurch, Fiddington

DESIGNATION: Listed Building grade II*

CONDITION: Poor

OCCUPANCY: N/A

PRIORITY CATEGORY: C (C)

OWNER TYPE: Private

LIST ENTRY NUMBER: 1091923 Contact: Alessandra Perrone 0117 975 1345



© Historic England

SITE NAME:

Mythe Bridge, A438,
Tewkesbury

DESIGNATION:

Listed Building grade II*

CONDITION:

Poor

OCCUPANCY:

N/A

PRIORITY CATEGORY:

C (C)

OWNER TYPE:

Local authority, multiple owners

1282810

LIST ENTRY NUMBER:

LIST ENTRY NUMBER:

ironwork filling the spandrels. Each abutment has outer and inner sandstone piers separated by six brick arched tunnel vaults with cast iron colonettes. Cast iron roadway balustrade between piers. Ironwork of the balustrades is rusting at connections. Sandstone piers, especially above roadway level, are severely fractured and eroded, some covered in excessive and harmful ivy growth. Also in West Midlands Heritage at Risk Register.

Road bridge over the River Severn. Built 1823-26 by

latticed beams, latticed roadway beam with latticed

Workshop, former malthouse. C17. Building has been

unoccupied for some time. Listed Building Consent was approved in 2016 for conversion from a workshop to a

Thomas Telford, cast iron bridge of six segmental arched

Contact: John Ette 0117 975 0687

dwelling.



© Tewkesbury Borough Council

SITE NAME:

Malthouse to the rear of 23,
Barton Street, Tewkesbury

DESIGNATION:

Listed Building grade II*, CA

CONDITION:

Poor

OCCUPANCY:

Vacant/not in use

PRIORITY CATEGORY:

D (C)

OWNER TYPE:

Private

1281018

Contact: Simon Robertshaw 0117 975 0742

with broken windows on second floor.

Late C15 town house, altered C16 and C19, with shop under. Building only partly occupied and in poor condition



© Tewkesbury Borough Council

SITE NAME:	88, Church Street, Tewkesbury
DESIGNATION:	Listed Building grade II*, CA
CONDITION:	Poor
OCCUPANCY:	Part occupied/part in use
PRIORITY CATEGORY:	C (C)
OWNER TYPE:	Private, multiple owners
LIST ENTRY NUMBER:	1205905

Contact: Alessandra Perrone 0117 975 1345

PRIORITY CATEGORIES

- A Immediate risk of further rapid deterioration or loss of fabric; no solution agreed.
- solution agreed.

 B Immediate risk of further rapid deterioration or loss of fabric; solution agreed but not yet implemented.
- C Slow decay; no solution agreed.
- Slow decay; solution agreed but F not yet implemented.

 F. Under repair or in fair to good.
- Under repair or in fair to good repair, but no user identified; or under threat of vacancy with no obvious new user (applicable only to buildings capable of beneficial use).
- Repair scheme in progress and (where applicable) end use or user identified; or functionally redundant buildings with new use agreed but not yet implemented.

Last year's priority category is shown in brackets (otherwise, New Entry is noted).

ABBREVIATIONS CA Conservation Area LB Listed Building LPA Local Planning Authority NP National Park RPG Registered Park and Garden SM Scheduled Monument

Unitary Authority World Heritage Site LIST ENTRY NUMBER:



© Historic England Archive

SITE NAME:	Toddington Manor, Toddington
DESIGNATION:	Listed Building grade I, RPG grade II
CONDITION:	Fair
OCCUPANCY:	Vacant/not in use
PRIORITY CATEGORY:	E (E)
OWNER TYPE:	Private

1340101

Manor house, 1820-35, set in C19 formal gardens, on the east side of a late C18 landscape park. The house has been mothballed for more than 15 years, but has been purchased by a new owner who has installed a temporary roof and is engaging in an extensive programme of urgent works and repairs in consultation with the Local Planning Authority and Historic England. Following extensive stabilisation work the protective roof is in good order. There is no apparent further deterioration to the fabric. Future restoration is planned though there is no set time

Contact: Simon Robertshaw 0117 975 0742



© Historic England

© Historic England

© Historic England

SITE NAME:	Church of St Nicholas, Ashchurch Rural
DESIGNATION:	Listed Place of Worship grade II*
CONDITION:	Poor
PRIORITY CATEGORY:	A (A)
OWNER TYPE:	Religious organisation
LIST ENTRY NUMBER:	1153103

Parish church. C12, C13, late C14, and C15, restored 1889 and 1931, small mid-late C20 extension. Nave; random limestone. Clerestory; coursed squared and finely dressed limestone and sandstone. South porch and tower; large blocks coursed finely dressed limestone. Artificial stone slate roof to chancel. Red tile roof to C12 nave with C15 clerestory. Nave south wall; two raking buttresses (possibly added C14). The roof is in bad condition masked behind the nave parapet. The chancel north pitch has slipped

Contact: Chris Miners 0117 975 1308



SITE NAME:	Church of St Mary Magdalene, Boddington
DESIGNATION:	Listed Place of Worship grade I
CONDITION:	Poor
PRIORITY CATEGORY:	A (A)
OWNER TYPE:	Religious organisation
LIST ENTRY NUMBER:	1172312

Small parish church. C12, C13, C14, possibly early C17, C18, restored late C19, mid C20 vestry. Random rubble stone, larger quoins, ashlar buttresses; north and east walls rendered; stone slate roof, band of concrete tiles to north slope nave; concrete tiles to vestry. Nave, west tower, south porch, chancel, vestry. There are structural problems with the nave that put this church at risk.

Contact: Chris Miners 0117 975 1308



SITE NAME:	Church of St John the Baptist, Oxenton
DESIGNATION:	Listed Place of Worship grade I
CONDITION:	Poor
PRIORITY CATEGORY:	C (C)
OWNER TYPE:	Religious organisation
LIST ENTRY NUMBER:	1303393

Parish church. C13, C14 and C15, restored 1905. Nave and chancel, except the south wall, coursed limestone rubble; south wall of chancel porch and north aisle coursed squared and dressed limestone; tower and mortuary chapel: ashlar; stone slate roof. Nave with north aisle with mortuary chapel at right angles, chancel and west tower. The key issue is the decay of the interior plaster and the threat that this poses to the wall paintings.

Contact: Chris Miners 0117 975 1308

	31	" [
Andre			

© Historic England

SITE NAME:	Church of St Martin, Charlton Abbotts, Sudeley
DESIGNATION:	Listed Place of Worship grade II
CONDITION:	Poor
PRIORITY CATEGORY:	C (C)
OWNER TYPE:	Religious organisation
LIST ENTRY NUMBER:	1340100

Tiny parish church in a small hillside churchyard. Nave with south porch and north vestry and lower chancel all in limestone ashlar. All from an 1887 rebuild of a ruin, incorporating medieval features, except for the vestry added in 1933. Graduated limestone slate roofs which are in need of repair especially on the north side.

Contact: Chris Miners 0117 975 1308

PRIORITY CATEGORIES

- Immediate risk of further rapid deterioration or loss of fabric; no
- solution agreed. Immediate risk of further rapid deterioration or loss of fabric: solution agreed but not yet implemented.
- Slow decay; no solution agreed.
- Under repair or in fair to good repair, but no user identified; or under threat of vacancy with no obvious new user (applicable only to buildings capable of beneficial
- Repair scheme in progress and (where applicable) end use or user identified; or functionally redundant buildings with new use agreed but not yet implemented.

Last year's priority category is shown in brackets (otherwise. New Entry is noted).

ABBREVIATIONS Conservation Area Listed Building Local Planning Authority National Park I PA ΝP

Registered Park and Garden Scheduled Monument RPG Unitary Authority World Heritage Site

HERITAGE AT RISK 2016 / SOU	ITH WEST / TEWKESBURY		
SITE NAME:	Great Witcombe Romano-British villa, Great W	tcombe / Brockwort	h
DESIGNATION:	Scheduled Monument	LIST ENTRY NUMBER:	1014826
CONDITION:	Generally unsatisfactory with major localised problems	TREND:	Declining
PRINCIPAL VULNERABILITY:	Deterioration - in need of management	NEW ENTRY?:	No
OWNER TYPE:	Mixed, multiple owners	CONTACT:	Alessandra Perrone 0117 975 1345
SITE NAME:	Over earthwork, Highnam		
DESIGNATION:	Scheduled Monument	LIST ENTRY NUMBER:	1002092
CONDITION:	Generally unsatisfactory with major localised problems	TREND:	Declining
PRINCIPAL VULNERABILITY:	Scrub/tree growth	NEW ENTRY?:	No
OWNER TYPE:	Mixed, multiple owners	CONTACT:	Alessandra Perrone 0117 975 1345
SITE NAME:	Hailes Wood camp, Hailes, Stanway		
DESIGNATION:	Scheduled Monument	LIST ENTRY NUMBER:	1004843
CONDITION:	Generally unsatisfactory with major localised problems	TREND:	Declining
PRINCIPAL VULNERABILITY:	Scrub/tree growth	NEW ENTRY?:	No
OWNER TYPE:	Private	CONTACT:	Alessandra Perrone 0117 975 1345
SITE NAME:	Milhampost Roman site, Stanway		
DESIGNATION:	Scheduled Monument	LIST ENTRY NUMBER:	1004844
CONDITION:	Extensive significant problems	TREND:	Declining
PRINCIPAL VULNERABILITY:	Arable ploughing	NEW ENTRY?:	No
OWNER TYPE:	Private	CONTACT:	Alessandra Perrone 0117 975 1345
SITE NAME:	Wadfield Roman villa, Sudeley		
DESIGNATION:	Scheduled Monument	LIST ENTRY NUMBER:	1004846
CONDITION:	Extensive significant problems	TREND:	Declining
PRINCIPAL VULNERABILITY:	Scrub/tree growth	NEW ENTRY?:	No
OWNER TYPE:	Private, multiple owners	CONTACT:	Alessandra Perrone 0117 975 1345
SITE NAME:	Romano-British villa 170 metres south west of V	Vinchcombe School, (Greet Road, Winchcombe
DESIGNATION:	Scheduled Monument	LIST ENTRY NUMBER:	1021449
CONDITION:	Extensive significant problems	TREND:	Unknown
PRINCIPAL VULNERABILITY:	Arable ploughing	NEW ENTRY?:	No
OWNER TYPE:	Commercial company	CONTACT:	Alessandra Perrone 0117 975 1345
SITE NAME:	Woodmancote		
DESIGNATION:	Conservation Area, 10 LBs	NEW ENTRY?:	No
CONDITION:	Poor	TREND:	No significant change
VULNERABILITY:	High	CONTACT:	Siân Hughes (LPA) 01684 272060

- Immediate risk of further rapid deterioration or loss of fabric; no
- B Immediate risk of further rapid deterioration or loss of fabric; solution agreed but not yet implemented.

 C Slow decay; no solution agreed.

- D Slow decay; solution agreed but not yet implemented.

 E Under repair or in fair to good repair, but no user identified; or under threat of vacancy with no obvious new user (applicable only to buildings capable of beneficial use) use).
 - Repair scheme in progress and (where applicable) end use or user identified; or functionally redundant buildings with new use agreed but not yet implemented.

NOTE Last year's priority category is shown in brackets (otherwise, New Entry is noted).

ABBREVIATIONS

OWNER TYPE:

LIST ENTRY NUMBER:

LIST ENTRY NUMBER:

ISLES OF SCILLY (UA)



© Historic England Archive


SITE NAME: Late C19-early C20 Woolpack Battery on The Garrison, St. Mary's Scheduled Monument, LB grade DESIGNATION: II, CA CONDITION: Poor OCCUPANCY: Vacant/not in use PRIORITY CATEGORY: C (New entry)

Crown

1014783

Late C19/early C20 battery. Generally good condition and secure but currently (May 2016) unoccupied. Converted to volunteer hostel accommodation in late C20/early C21 but now suffering from problems with water ingress into the former magazines, now dormitories. Discussions regarding repair and potential new uses are underway with the site owner, Historic England, and the Local Authority.

Contact: Simon Hickman 0117 975 0717



© Historic England Archive

SITE NAME:	Post-medieval cottages, Samson, Tresco
DESIGNATION:	Scheduled Monument, part in CA
CONDITION:	Poor
OCCUPANCY:	N/A
PRIORITY CATEGORY:	C (C)
OWNER TYPE:	Crown

1016509

Fossilised C18/C19 landscape. The remains of the buildings are at risk from natural weathering, vegetation and erosion caused by visitors. A management plan has been devised and initial phase of consolidation grant aided by Historic England is now complete. The results of the consolidation trials are being studied to inform a wider programme of repair.

Contact: Ann Preston-Jones 07917 642388

SITE NAME:	Civil War battery on The Green, Bryher		
DESIGNATION:	Scheduled Monument, CA	LIST ENTRY NUMBER:	1010176
CONDITION:	Generally unsatisfactory with major localised problems	TREND:	Declining
PRINCIPAL VULNERABILITY:	Vehicle damage/erosion - moderate	NEW ENTRY?:	No
OWNER TYPE:	Crown	CONTACT:	Ann Preston-Jones 07917 642388
SITE NAME:	Gig shed on the north coast of Great Porth, Bryhe	r	
DESIGNATION:	Scheduled Monument, CA	LIST ENTRY NUMBER:	1016173
CONDITION:	Extensive significant problems	TREND:	Declining
PRINCIPAL VULNERABILITY:	Dumping	NEW ENTRY?:	No
OWNER TYPE:	Crown	CONTACT:	Ann Preston-Jones 07917 642388
SITE NAME:	Prehistoric enclosure south east of The Brow, Bryl	her	
SITE NAME: DESIGNATION:	Prehistoric enclosure south east of The Brow, Bryl Scheduled Monument, CA	her LIST ENTRY NUMBER:	1015649
	• ,		1015649 Declining
DESIGNATION:	Scheduled Monument, CA Generally satisfactory but with significant localised	LIST ENTRY NUMBER:	
DESIGNATION: CONDITION:	Scheduled Monument, CA Generally satisfactory but with significant localised problems	LIST ENTRY NUMBER: TREND:	Declining
DESIGNATION: CONDITION: PRINCIPAL VULNERABILITY:	Scheduled Monument, CA Generally satisfactory but with significant localised problems Other	LIST ENTRY NUMBER: TREND: NEW ENTRY?: CONTACT:	Declining No Ann Preston-Jones 07917 642388
DESIGNATION: CONDITION: PRINCIPAL VULNERABILITY: OWNER TYPE:	Scheduled Monument, CA Generally satisfactory but with significant localised problems Other Crown	LIST ENTRY NUMBER: TREND: NEW ENTRY?: CONTACT:	Declining No Ann Preston-Jones 07917 642388
DESIGNATION: CONDITION: PRINCIPAL VULNERABILITY: OWNER TYPE: SITE NAME:	Scheduled Monument, CA Generally satisfactory but with significant localised problems Other Crown Prehistoric field system and post-medieval quay in	LIST ENTRY NUMBER: TREND: NEW ENTRY?: CONTACT: Great Porth, Bryhe	Declining No Ann Preston-Jones 07917 642388
DESIGNATION: CONDITION: PRINCIPAL VULNERABILITY: OWNER TYPE: SITE NAME: DESIGNATION:	Scheduled Monument, CA Generally satisfactory but with significant localised problems Other Crown Prehistoric field system and post-medieval quay in Scheduled Monument, part in CA Generally satisfactory but with significant localised	LIST ENTRY NUMBER: TREND: NEW ENTRY?: CONTACT: Great Porth, Bryhe LIST ENTRY NUMBER:	Declining No Ann Preston-Jones 07917 642388 r 1014987

PRIORITY CATEGORIES

- Immediate risk of further rapid deterioration or loss of fabric; no
- solution agreed. Immediate risk of further rapid deterioration or loss of fabric; solution agreed but not yet implemented.
- C Slow decay; no solution agreed.
- Slow decay; solution agreed but F not yet implemented.
- Under repair or in fair to good repair, but no user identified; or under threat of vacancy with no obvious new user (applicable only to buildings capable of beneficial
- Repair scheme in progress and (where applicable) end use or user identified; or functionally redundant buildings with new use agreed but not yet implemented.

Last year's priority category is shown in brackets (otherwise, New Entry is noted).

ABBREVIATIONS

Conservation Area Listed Building Local Planning Authority National Park I PA ΝP RPG Registered Park and Garden Scheduled Monument Unitary Authority World Heritage Site

SITE NAME:	Prehistoric field system and Romano-British cist in	Green Bay, Bryher	
DESIGNATION:	Scheduled Monument, CA	LIST ENTRY NUMBER:	1014989
CONDITION:	Generally satisfactory but with significant localised problems	TREND:	Declining
PRINCIPAL VULNERABILITY:	Collapse	NEW ENTRY?:	No
OWNER TYPE:	Crown	CONTACT:	Ann Preston-Jones 07917 642388
SITE NAME:	Prehistoric hut circle south of The Brow, Bryher		
DESIGNATION:	Scheduled Monument, CA	LIST ENTRY NUMBER:	1014990
CONDITION:	Generally satisfactory but with significant localised problems	TREND:	Declining
PRINCIPAL VULNERABILITY:	Other	NEW ENTRY?:	No
OWNER TYPE:	Crown	CONTACT:	Ann Preston-Jones 07917 642388
SITE NAME:	Prehistoric linear boundary and cairns south west	of The Bar, Bryher	
DESIGNATION:	Scheduled Monument, CA	LIST ENTRY NUMBER:	1016170
CONDITION:	Generally satisfactory but with significant localised problems	TREND:	Declining
PRINCIPAL VULNERABILITY:	Other	NEW ENTRY?:	No
OWNER TYPE:	Crown	CONTACT:	Ann Preston-Jones 07917 642388
SITE NAME:	Prehistoric linear boundary SSE of The Island, Bryh	er	
DESIGNATION:	Scheduled Monument, CA	LIST ENTRY NUMBER:	1014991
CONDITION:	Generally satisfactory but with significant localised problems	TREND:	Declining
PRINCIPAL VULNERABILITY:	Other	NEW ENTRY?:	No
OWNER TYPE:	Crown	CONTACT:	Ann Preston-Jones 07917 642388
SITE NAME:	Civil War battery and prehistoric entrance grave o	n the Carn of Wor	ks, Gugh, St. Agnes
DESIGNATION:	Scheduled Monument, CA	LIST ENTRY NUMBER:	1008323
CONDITION:	Generally satisfactory but with significant localised problems	TREND:	Declining
PRINCIPAL VULNERABILITY:	Plant growth	NEW ENTRY?:	Yes
OWNER TYPE:	Crown	CONTACT:	Phil McMahon 0117 975 0699
SITE NAME:	Prehistoric cairns, entrance graves, field system and Gugh, St. Agnes	d settlements and p	oost-medieval kelp pits on Kittern Hill
DESIGNATION:	Scheduled Monument, CA	LIST ENTRY NUMBER:	1014792
CONDITION:	Generally unsatisfactory with major localised problems	TREND:	Declining
PRINCIPAL VULNERABILITY:	Scrub/tree growth	NEW ENTRY?:	Yes
OWNER TYPE:	Crown	CONTACT:	Nick Russell 0117 975 0671
SITE NAME:	Prehistoric field system and post-medieval breastw	ork and maze on C	Castella Down, St. Agnes
DESIGNATION:	Scheduled Monument, CA	LIST ENTRY NUMBER:	1015697
CONDITION:	Generally unsatisfactory with major localised problems	TREND:	Declining
PRINCIPAL VULNERABILITY:	Visitor erosion - extensive	NEW ENTRY?:	No
OWNER TYPE:	Crown	CONTACT:	Ann Preston-Jones 07917 642388

- Immediate risk of further rapid deterioration or loss of fabric; no
- B Immediate risk of further rapid deterioration or loss of fabric; solution agreed but not yet implemented.

 C Slow decay; no solution agreed.

- D Slow decay; solution agreed but F not yet implemented.

 E Under repair or in fair to good repair, but no user identified; or under threat of vacancy with no obvious new user (applicable only to buildings capable of beneficial use) use).

Repair scheme in progress and (where applicable) end use or user identified; or functionally redundant buildings with new use agreed but not yet implemented.

NOTE Last year's priority category is shown in brackets (otherwise, New Entry is noted).

DESIGNATION: CONDITION:	Scheduled Monument, CA	LIST ENTRY NUMBER:	1014998
CONDITION:	C II		
	Generally unsatisfactory with major localised problems	TREND:	Stable
PRINCIPAL VULNERABILITY:	Coastal erosion	NEW ENTRY?:	No
OWNER TYPE:	Crown	CONTACT:	Ann Preston-Jones 07917 642388
SITE NAME:	Platform cairn on Cruther's Neck, St. Martin's		
DESIGNATION:	Scheduled Monument, CA	LIST ENTRY NUMBER:	1013806
CONDITION:	Generally satisfactory but with significant localised problems	TREND:	Declining
PRINCIPAL VULNERABILITY:	Plant growth	NEW ENTRY?:	No
OWNER TYPE:	Crown	CONTACT:	Ann Preston-Jones 07917 642388
SITE NAME:	Prehistoric cairn cemetery and field system on Tinl	der's Hill, St. Marti	n's
designation:	Scheduled Monument, CA	LIST ENTRY NUMBER:	1018109
CONDITION:	Generally satisfactory but with significant localised problems	TREND:	Declining
PRINCIPAL VULNERABILITY:	Scrub/tree growth	NEW ENTRY?:	No
OWNER TYPE:	Crown	CONTACT:	Ann Preston-Jones 07917 642388
SITE NAME:	Prehistoric field system and kerbed cairn, with pos- Island, St. Martin's	t-medieval kelp pit	and linear boundary on southern Wh
DESIGNATION:	Scheduled Monument, CA	LIST ENTRY NUMBER:	1014789
CONDITION:	Generally unsatisfactory with major localised problems	TREND:	Declining
PRINCIPAL VULNERABILITY:	Plant growth	NEW ENTRY?:	Yes
OWNER TYPE:	Crown	CONTACT:	Nick Russell 0117 975 0671
SITE NAME:	Prehistoric house platform settlement south west	of English Island Ca	rn, St. Martin's
DESIGNATION:	Scheduled Monument, CA	LIST ENTRY NUMBER:	1018115
CONDITION:	Generally satisfactory but with significant localised problems	TREND:	Declining
PRINCIPAL VULNERABILITY:	Plant growth	NEW ENTRY?:	No
OWNER TYPE:	Crown	CONTACT:	Ann Preston-Jones 07917 642388
SITE NAME:	Prehistoric to Romano-British ritual, funerary and s	settlement remains	on Par Beach, St. Martin's
DESIGNATION:	Scheduled Monument, CA	LIST ENTRY NUMBER:	1018116
CONDITION:	Generally satisfactory but with significant localised problems	TREND:	Declining
PRINCIPAL VULNERABILITY:	Coastal erosion	NEW ENTRY?:	No
OWNER TYPE:	Crown	CONTACT:	Ann Preston-Jones 07917 642388
SITE NAME:	Ennor Castle, Old Town, St. Mary's		
DESIGNATION:	Scheduled Monument, CA	LIST ENTRY NUMBER:	1014994
CONDITION:	Generally unsatisfactory with major localised problems	TREND:	Improving
PRINCIPAL VULNERABILITY:	Scrub/tree growth	NEW ENTRY?:	No
OWNER TYPE:	Private	CONTACT:	Ann Preston-Jones 07917 642388

- Immediate risk of further rapid deterioration or loss of fabric; no
- B Immediate risk of further rapid deterioration or loss of fabric; solution agreed but not yet implemented.

 C Slow decay; no solution agreed.

- D Slow decay; solution agreed but F not yet implemented.

 E Under repair or in fair to good repair, but no user identified; or under threat of vacancy with no obvious new user (applicable only to buildings capable of beneficial use) use).

Repair scheme in progress and (where applicable) end use or user identified; or functionally redundant buildings with new use agreed but not yet implemented.

NOTE Last year's priority category is shown in brackets (otherwise, New Entry is noted).

ABBREVIATIONS

SITE NAME:	Hut circle settlement in Pendrathen, St. Mary's		
DESIGNATION:	Scheduled Monument, CA	LIST ENTRY NUMBER:	1015663
CONDITION:	Extensive significant problems	TREND:	Declining
PRINCIPAL VULNERABILITY:	Coastal erosion	NEW ENTRY?:	No
OWNER TYPE:	Crown	CONTACT:	Ann Preston-Jones 07917 642388
SITE NAME:	Iron Age to Romano-British fogou on northern Pe Mary's	ninnis Head, 170 m	etres south of Carn Gwavel Farm, St.
DESIGNATION:	Scheduled Monument, CA	LIST ENTRY NUMBER:	1020142
CONDITION:	Generally satisfactory but with significant localised problems	TREND:	Unknown
PRINCIPAL VULNERABILITY:	Collapse	NEW ENTRY?:	No
OWNER TYPE:	Crown	CONTACT:	Ann Preston-Jones 07917 642388
SITE NAME:	Kerbed platform cairn on Helvear Hill, 210 metres	ENE of Helvear Fa	ırm, St. Mary's
DESIGNATION:	Scheduled Monument, CA	LIST ENTRY NUMBER:	1010168
CONDITION:	Generally unsatisfactory with major localised problems	TREND:	Declining
PRINCIPAL VULNERABILITY:	Collapse	NEW ENTRY?:	No
OWNER TYPE:	Crown	CONTACT:	Ann Preston-Jones 07917 642388
SITE NAME:	Post-medieval breastwork, curtain wall and associa St. Mary's	ited defensive struc	tures on the periphery of The Garriso
DESIGNATION:	Scheduled Monument, LB grade I, CA	LIST ENTRY NUMBER:	1018370
CONDITION:	Generally unsatisfactory with major localised problems	TREND:	Declining
PRINCIPAL VULNERABILITY:	Coastal erosion	NEW ENTRY?:	No
OWNER TYPE:	Mixed, multiple owners	CONTACT:	Ann Preston-Jones 07917 642388
SITE NAME:	Prehistoric settlement, Romano-British cist cemete Mary's	ery and Civil War b	attery in northern Toll's Porth, St.
DESIGNATION:	Scheduled Monument, CA	LIST ENTRY NUMBER:	1015664
CONDITION:	Extensive significant problems	TREND:	Declining
PRINCIPAL VULNERABILITY:	Coastal erosion	NEW ENTRY?:	No
OWNER TYPE:	Crown	CONTACT:	Ann Preston-Jones 07917 642388
SITE NAME:	Round cairn 137 metres east of Helvear Farm, St.	Mary's	
DESIGNATION:	Scheduled Monument, CA	LIST ENTRY NUMBER:	1010167
CONDITION:	Generally unsatisfactory with major localised problems	TREND:	Declining
PRINCIPAL VULNERABILITY:	Collapse	NEW ENTRY?:	No
OWNER TYPE:	Crown	CONTACT:	Ann Preston-Jones 07917 642388
SITE NAME:	The Giant's Castle cliff castle, St. Mary's		
DESIGNATION:	Scheduled Monument, CA	LIST ENTRY NUMBER:	1011935
CONDITION:	Generally unsatisfactory with major localised problems	TREND:	Declining
PRINCIPAL VULNERABILITY:	Other	NEW ENTRY?:	No
OWNER TYPE:	Crown	CONTACT:	Ann Preston-Jones 07917 642388

- Immediate risk of further rapid deterioration or loss of fabric; no
- B Immediate risk of further rapid deterioration or loss of fabric; solution agreed but not yet implemented.

 C Slow decay; no solution agreed.

- D Slow decay; solution agreed but F not yet implemented.

 E Under repair or in fair to good repair, but no user identified; or under threat of vacancy with no obvious new user (applicable only to buildings capable of beneficial use) use).

Repair scheme in progress and (where applicable) end use or user identified; or functionally redundant buildings with new use agreed but not yet implemented.

NOTE Last year's priority category is shown in brackets (otherwise, New Entry is noted).

ABBREVIATIONS

SITE NAME:	The Old Quay, Old Town Bay, St. Mary's		
DESIGNATION:	Scheduled Monument, CA	LIST ENTRY NUMBER:	1015656
CONDITION:	Generally satisfactory but with significant localised problems	TREND:	Declining
PRINCIPAL VULNERABILITY:	Coastal erosion	NEW ENTRY?:	No
OWNER TYPE:	Crown	CONTACT:	Ann Preston-Jones 07917 642388
SITE NAME:	World War II pillbox between Thomas' Porth and	Porthaloo, St. Mary	y's
DESIGNATION:	Scheduled Monument, CA	LIST ENTRY NUMBER:	1016517
CONDITION:	Generally satisfactory but with significant localised problems	TREND:	Declining
PRINCIPAL VULNERABILITY:	Collapse	NEW ENTRY?:	No
OWNER TYPE:	Crown	CONTACT:	Ann Preston-Jones 07917 642388
SITE NAME:	World War II pillbox west of Porth Hellick, 90 me	tres north of Drum	n Rock, St. Mary's
DESIGNATION:	Scheduled Monument, CA	LIST ENTRY NUMBER:	1016516
CONDITION:	Extensive significant problems	TREND:	Declining
PRINCIPAL VULNERABILITY:	Plant growth	NEW ENTRY?:	No
OWNER TYPE:	Crown	CONTACT:	Ann Preston-Jones 07917 642388
SITE NAME:	Post-medieval animal-driven crushing mill 270 metr	res south west of B	lockhouse Cottage, Tresco
DESIGNATION:	Scheduled Monument, CA	LIST ENTRY NUMBER:	1016186
CONDITION:	Generally satisfactory but with significant localised problems	TREND:	Declining
PRINCIPAL VULNERABILITY:	Scrub/tree growth	NEW ENTRY?:	No
OWNER TYPE:	Crown	CONTACT:	Ann Preston-Jones 07917 642388
SITE NAME:	Prehistoric field system and settlement in Bathingh	ouse Porth, Tresco)
DESIGNATION:	Scheduled Monument, CA	LIST ENTRY NUMBER:	1016423
CONDITION:	Generally satisfactory but with significant localised problems	TREND:	Declining
PRINCIPAL VULNERABILITY:	Coastal erosion	NEW ENTRY?:	No
OWNER TYPE:	Crown	CONTACT:	Ann Preston-Jones 07917 642388
SITE NAME:	Prehistoric field system and settlement north of Ap	ppletree Point, Tres	sco
DESIGNATION:	Scheduled Monument, CA	LIST ENTRY NUMBER:	1016182
CONDITION:	Unknown	TREND:	Declining
PRINCIPAL VULNERABILITY:	Coastal erosion	NEW ENTRY?:	No
OWNER TYPE:	Crown	CONTACT:	Ann Preston-Jones 07917 642388
SITE NAME:	Prehistoric round cairn 255 metres south west of	Blockhouse Cottag	es, Tresco
DESIGNATION:	Scheduled Monument, CA	LIST ENTRY NUMBER:	1016187
CONDITION:	Generally satisfactory but with significant localised problems	TREND:	Declining
PRINCIPAL VULNERABILITY:	Plant growth	NEW ENTRY?:	No
OWNER TYPE:	Crown	CONTACT:	Ann Preston-Jones 07917 642388

- Immediate risk of further rapid deterioration or loss of fabric; no
- B Immediate risk of further rapid deterioration or loss of fabric; solution agreed but not yet implemented.

 C Slow decay; no solution agreed.

- D Slow decay; solution agreed but F not yet implemented.

 E Under repair or in fair to good repair, but no user identified; or under threat of vacancy with no obvious new user (applicable only to buildings capable of beneficial use) use).

Repair scheme in progress and (where applicable) end use or user identified; or functionally redundant buildings with new use agreed but not yet implemented.

NOTE Last year's priority category is shown in brackets (otherwise, New Entry is noted).

ABBREVIATIONS

SITE NAME:	Prehistoric to post-medieval funerary, field system a deer park on and adjacent to Samson, Tresco	and settlement ren	nains, with post-medieval kelp pit and
DESIGNATION:	Scheduled Monument, part in CA	LIST ENTRY NUMBER:	1016509
CONDITION:	Extensive significant problems	TREND:	Declining
PRINCIPAL VULNERABILITY:	Collapse	NEW ENTRY?:	No
OWNER TYPE:	Crown	CONTACT:	Ann Preston-Jones 07917 642388
SITE NAME:	St Nicholas' Priory, Tresco		
SITE NAME: DESIGNATION:	St Nicholas' Priory, Tresco Scheduled Monument, LB grade II, RPG grade I, CA	LIST ENTRY NUMBER:	1016184
	,	LIST ENTRY NUMBER: TREND:	1016184 Declining
DESIGNATION:	Scheduled Monument, LB grade II, RPG grade I, CA Generally satisfactory but with significant localised		

ISLES OF SCILLY (UA) (OFF)



© CISMAS

SITE NAME:	HMS Colossus, Southward Wells, Samson Island
DESIGNATION:	Protected Wreck Site
CONDITION:	Generally unsatisfactory with major localised problems
VULNERABILITY:	High
TREND:	Declining
PRIORITY CATEGORY:	E (New entry)
OWNER TYPE:	Government or agency
LIST ENTRY NUMBER:	1000078

HMS Colossus was a 74-gun third rate ship-of-the-line built at Gravesend, and launched in 1787. Her last naval engagement was at the Battle of Cape St Vincent (1797), during the course of which she was badly damaged. The Colossus was stripped of her stores to repair the serving ships, and ordered to return to England, carrying wounded from the battle, along with prize items and part of a collection of Greek antiquities amassed by Sir William Hamilton. The site is high risk due to the exposed nature of the site and the continued dispersal of the collection on the seabed.

Contact: John Ette 0117 975 0687

NORTH SOMERSET (UA)



SITE NAME: Ashton Court, Long Ashton Listed Building grade I, RPG DESIGNATION: grade II* CONDITION: Very bad OCCUPANCY: Part occupied/part in use PRIORITY CATEGORY: C (C) OWNER TYPE: Local authority LIST ENTRY NUMBER: 1129841

Large country house with various elements dating from C15, C17, C18 and C19. House partly used but large part remains derelict and subject to slow but ongoing decay. The house has been the subject of negotiations between owners, Local Planning Authority, Historic England and other interested parties for many years. Historic England grant offered 2011; project development works for Conservation Management Plan, condition survey and business plan nearing completion in 2016.

Contact: Sarah Ball 0117 975 0666



© Historic England

© Historic England

SITE NAME:	Elms Colliery, Nailsea
DESIGNATION:	Scheduled Monument and Listed Building grade II
CONDITION:	Very bad
OCCUPANCY:	Vacant/not in use
PRIORITY CATEGORY:	A (A)
OWNER TYPE:	Local authority
LIST ENTRY NUMBER:	1004533 and 1320976

1004533 and 1320976

Known locally as Middle Engine Pit, this is one of the most complete examples of an early C19 colliery in England, however the surviving structures are in a poor and vulnerable condition. Since 2015 Historic England has been working with the owners and other stakeholders to help improve its condition, and have recently grant aided repairs to the boundary wall to make the site safe and secure. As of 2016 conservation proposals are in the process of being developed.

Contact: Nick Croxson 07795 665645

PRIORITY CATEGORIES

- Immediate risk of further rapid deterioration or loss of fabric; no
- solution agreed. Immediate risk of further rapid deterioration or loss of fabric; solution agreed but not yet implemented.
- C Slow decay; no solution agreed.
- Under repair or in fair to good repair, but no user identified; or under threat of vacancy with no obvious new user (applicable only to buildings capable of beneficial
- Repair scheme in progress and (where applicable) end use or user identified; or functionally redundant buildings with new use agreed but not yet implemented.

Last year's priority category is shown in brackets (otherwise. New Entry is noted).

ABBREVIATIONS

Conservation Area Listed Building Local Planning Authority National Park I PA ΝP Registered Park and Garden Scheduled Monument RPG Unitary Authority World Heritage Site



© Historic England

SITE NAME:	Birnbeck Pier, Weston-Super- Mare
DESIGNATION:	Listed Building grade II*, CA
CONDITION:	Very bad
OCCUPANCY:	Unknown
PRIORITY CATEGORY:	A (A)
OWNER TYPE:	Commercial company
LIST ENTRY NUMBER:	1129718

Main pier which connects Birnbeck Island to the mainland below the Prince Consort Gardens. Dated 1862, opened 1867. Disused apart from the lifeboat station on the island. Negotiations ongoing between the Local Planning Authority, owner, Historic England and other interested parties about repair of pier and development of island. Trial repairs grant aided by Historic England in 2009-10 to help establish likely total repair costs. Storm damage occurred at the close of 2015 to the North Jetty.

Contact: Simon Robertshaw 0117 975 0742



© Historic England

SITE NAME:	Church of St Michael, Church Road, Dundry
DESIGNATION:	Listed Place of Worship grade I
CONDITION:	Poor
PRIORITY CATEGORY:	B (B)
OWNER TYPE:	Religious organisation
LIST ENITRY NILIMBER:	1129079

Church dominated by its very fine tower which is dated 1484. Built in Dundry stone by the Merchant Venturers of Bristol, it is a notable landmark. Consists of nave, north and south aisles, south porch, chancel, south chapel, north vestry, and north organ chamber. Ashlar tower, snecked rubble elsewhere, freestone dressings, slate roofs. Damp problems. Plaster falls have occurred at the east end of the north and south aisles. The roof and slates are in poor condition. A Heritage Lottery Fund grant for Places of Worship was offered in 2015 for works to the roof.

Contact: Sarah Ball 0117 975 0666



SITE NAME:	St Mary's Church, Church Lane, Portbury
DESIGNATION:	Listed Place of Worship grade I
CONDITION:	Poor
PRIORITY CATEGORY:	C (D)
OWNER TYPE:	Religious organisation
LIST ENTRY NUMBER:	1311826

C12 parish church, altered and extended early C13 and C14/C15, and restored 1870-5. The stone slate roofs of the chancel, vestry and associated lean-to roofs have come to the end of their life. Water has been getting in causing ceiling plaster falls. A Heritage Lottery Fund Grant for Places of Worship enabled roof repairs to be completed in 2014. However, further problems with the poor state of the sandstone wall especially on the south transept keeps the church at risk. The aisle wall has major structural voids and will be the subject of another Heritage Lottery Fund application in 2016.

Contact: Chris Miners 0117 975 1308



© Historic England

© Historic England

SITE NAME:	Christ Church, Montpelier, Weston-Super-Mare
DESIGNATION:	Listed Place of Worship grade II, CA
CONDITION:	Poor
PRIORITY CATEGORY:	D (New entry)
OWNER TYPE:	Religious organisation

1137768

The church is said to date from 1855 with a number of extensions and alterations in the late C19. These include the building of the chancel and installation of clerestory windows. The list description refers to an enlargement in 1878 by Hans Price. In 2006 the Spire Centre extension was built on the north side. The three-stage tower is 19.7 metres high and the spire is 15.9 metres high. The high level stonework to the tower and spire is eroding and there is corroding embedded ironwork.

Contact: Sarah Ball 0117 975 0666

SITE NAME:	Slight univallate hillfort on Conygar Hill, Portbury		
DESIGNATION:	Scheduled Monument	LIST ENTRY NUMBER:	1007918
CONDITION:	Generally satisfactory but with significant localised problems	TREND:	Declining
PRINCIPAL VULNERABILITY:	Scrub/tree growth	NEW ENTRY?:	No
OWNER TYPE:	Private	CONTACT:	Alessandra Perrone 0117 975 1345
SITE NAME:	Clevedon Triangle, Clevedon		
	<u> </u>		
DESIGNATION:	Conservation Area, 4 LBs	NEW ENTRY?:	No
DESIGNATION: CONDITION:	Conservation Area, 4 LBs Very bad	NEW ENTRY?: TREND:	No Deteriorating

PRIORITY CATEGORIES

- Immediate risk of further rapid deterioration or loss of fabric; no
- solution agreed. Immediate risk of further rapid deterioration or loss of fabric; solution agreed but not yet implemented.
- Slow decay; no solution agreed.
- Under repair or in fair to good repair, but no user identified; or under threat of vacancy with no obvious new user (applicable only to buildings capable of beneficial
- Repair scheme in progress and (where applicable) end use or user identified; or functionally redundant buildings with new use agreed but not yet implemented.

Last year's priority category is shown in brackets (otherwise. New Entry is noted).

ABBREVIATIONS

Conservation Area Listed Building Local Planning Authority National Park I PA ΝP Registered Park and Garden Scheduled Monument RPG Unitary Authority World Heritage Site

SITE NAME:	Birnbeck, Weston-Super-Mare		
DESIGNATION:	Conservation Area, 29 LBs, part in SM	NEW ENTRY?:	No
CONDITION:	Very bad	TREND:	Deteriorating
VULNERABILITY:	Medium	CONTACT:	Kate Hudson-McAulay (LPA) 01275 888169
SITE NAME:	Boulevard/Montpelier, Weston-Super-Mare		
DESIGNATION:	Conservation Area, 4 LBs	NEW ENTRY?:	No
CONDITION:	Poor	TREND:	Deteriorating
VULNERABILITY:	Medium	CONTACT:	Kate Hudson-McAulay (LPA) 01275 888169
SITE NAME:	Melrose/Grove Park, Weston-Super-Mare		
DESIGNATION:	Conservation Area, 20 LBs, RPG grade II, SM	NEW ENTRY?:	No
CONDITION:	Poor	TREND:	Deteriorating
VULNERABILITY:	Medium	CONTACT:	Kate Hudson-McAulay (LPA) 01275 888169

PLYMOUTH, CITY OF (UA)



© Historic England Archive

,	
SITE NAME:	Mount Batten Tower, Mount Batten Point
DESIGNATION:	Scheduled Monument, LB grade II*
CONDITION:	Fair
OCCUPANCY:	Vacant/not in use
PRIORITY CATEGORY:	F (C)
OWNER TYPE:	Local authority

LIST ENTRY NUMBER: 1017599

The monument includes a C17 artillery tower and a Civil War breastwork as well as sundry World War II remains. It is suffering from lack of maintenance, occasional vandalism, water ingress and lack of a use. In 2015 Historic England grant funded a survey of the tower and vegetation clearance. Repairs and regeneration work is underway in 2016 with funding from Historic England and the Coastal Revival Fund.

Contact: Simon Hickman 0117 975 0717



© Historic England

SITE NAME:	Woodland Fort, Crownhill Road, Crownhill
DESIGNATION:	Scheduled Monument
CONDITION:	Very bad
OCCUPANCY:	Part occupied/part in use
PRIORITY CATEGORY:	C (C)
OWNER TYPE:	Local authority
	1000415

LIST ENTRY NUMBER: 1002615

Palmerston Fort, built between 1863 and 1869. Part of barrack block in use as a social club, but the rest is empty. Remedial repairs have been undertaken and some of the heavy vegetation has recently been cleared. Site is prone to vandalism and rubbish dumping. Historic England has grant aided repair works in 2016 but considerable further work is still required.

Contact: Annie Evans 0117 975 1308



© Historic England

SITE NAME:	Oddfellows Hall, Ker Street, Devonport
DESIGNATION:	Listed Building grade I, CA
CONDITION:	Poor
OCCUPANCY:	Occupied/in use
PRIORITY CATEGORY:	C (C)
OWNER TYPE:	Private
LIST ENTRY NUMBER	1322006

Hall built by John Foulston, 1823, in the Egyptian style. Part of a group with the Guildhall and Devonport Column. Egyptian columns flank a central, recessed porch. Currently used as a social club and in poor repair. Historic England grant-aided a feasibility study and emergency repairs to the roof, completed in 2007. It is understood the building has been acquired by a new owner, with whom Historic England and Plymouth City Council hope to meet in the near future.

Contact: Annie Evans 0117 975 1308

PRIORITY CATEGORIES

- A Immediate risk of further rapid deterioration or loss of fabric; no solution agreed.
- solution agreed.

 B Immediate risk of further rapid deterioration or loss of fabric; solution agreed but not yet implemented.
- C Slow decay; no solution agreed.
- Slow decay; solution agreed but F not yet implemented.

 F. Under repair or in fair to good.
- Under repair or in fair to good repair, but no user identified; or under threat of vacancy with no obvious new user (applicable only to buildings capable of beneficial use).
- Repair scheme in progress and (where applicable) end use or user identified; or functionally redundant buildings with new use agreed but not yet implemented.

Last year's priority category is shown in brackets (otherwise, New Entry is noted).

CA ory is LB wise, LPA NP RPG SM

ABBREVIATIONS

CA Conservation Area
LB Listed Building
LPA Local Planning Authority
NP National Park
RPG Registered Park and Garden
SM Scheduled Monument
UA Unitary Authority
WHS World Heritage Site



© Plymouth City Council

SITE NAME:	Efford Fort and Emplacement, Military Road, Efford
DESIGNATION:	Scheduled Monument
CONDITION:	Very bad
OCCUPANCY:	Part occupied/part in use
PRIORITY CATEGORY:	A (A)
OWNER TYPE:	Mixed, multiple owners

Palmerston Fort built between 1863 and 1869. Partially occupied, as the parade ground is used for seasonal accommodation whilst buildings are vacant or used for storage. Buildings are suffering from benign neglect with heavy vegetation growth on the ramparts which may lead to water penetration and structural problems. No solution agreed as of 2016.

Contact: Annie Evans 0117 975 1308

i min
· ·

© Historic England

SITE NAME:	South Saw Mills, South Yard, HM Naval Base, Plymouth
DESIGNATION:	Listed Building grade II*
CONDITION:	Fair

Vacant/not in use

1021135

PRIORITY CATEGORY: E (E)

LIST ENTRY NUMBER:

OCCUPANCY:

OWNER TYPE: Government or agency

LIST ENTRY NUMBER: | 3884|3

Sawmill built between 1856 and 1859. The saw mills ceased to be used as such in 1987 but the ground floor remained in light industrial use and for storage until 1997. An options report was issued in 2010, but the building remains vacant with no identifiable use.

Contact: Simon Hickman 0117 975 0717

SITE NAME:	South Smithery, South Yard, HM Naval Base, Plymouth
DESIGNATION:	Listed Building grade II*
CONDITION:	Very bad
OCCUPANCY:	Vacant/not in use
PRIORITY CATEGORY:	A (A)
OWNER TYPE:	Government or agency
LIST ENTRY NUMBER:	1392692

Dockyard smithery built 1771, modified in the C19 and reconstructed c1897. It remained in use until 1987 when structural faults were discovered. There is continued deterioration of the roof, masonry and interiors. An options report was issued in 2010, but a repair strategy has not yet been put in place. Historic England provided advice in November 2015 in response to a request from the owner to remove the building's roof.

Contact: Simon Hickman 0117 975 0717



© Historic England Archive

SITE NAME:	Agaton Fort, Plymouth
DESIGNATION:	Scheduled Monument
CONDITION:	Fair
OCCUPANCY:	Vacant/not in use
PRIORITY CATEGORY:	C (C)
OWNER TYPE:	Government or agency
LIST ENTRY NUMBER:	1002613

One of the ring of C19 land forts built to defend Plymouth. Overlooks river Tamar. Irregular pentagonal plan, with deep ditch on four sides protected by caponiers and a counterscarp gallery. Internally the officer's quarters, cookhouse and barracks, seven of twenty open gun positions, one Haxo casement, five expense magazines and two of previous six mortar batteries survive. Ceased military use in 1958 but was used as Heavy Goods Vehicle testing centre (partly in a modern building) until 2015. Vacancy is concerning and there are significant problems with dry rot and vegetation management.

Contact: Annie Evans 0117 975 1308



© Historic England

SITE NAME:	The coastal fortifications of Drake's Island, Plymouth
DESIGNATION:	Scheduled Monument, 4 LBs
CONDITION:	Poor
OCCUPANCY:	Vacant/not in use
PRIORITY CATEGORY:	D (D)
OWNER TYPE:	Mixed, multiple owners

1010910

The Island incorporates numerous defences/military monuments from 1549 to C20. It was held for Parliament during the Civil War and used for defence purposes until 1958. All buildings and structures are in a derelict condition. A planning application for conversion to hotel use was made in 2015 which was supported in principle by Historic England, but planning permission was subsequently refused due to concerns about wildlife habitat.

Contact: Simon Hickman 0117 975 0717

PRIORITY CATEGORIES

- A Immediate risk of further rapid deterioration or loss of fabric; no solution agreed.
- solution agreed.

 B Immediate risk of further rapid deterioration or loss of fabric; solution agreed but not yet implemented.
- C Slow decay; no solution agreed.
- Slow decay; solution agreed but F not yet implemented.

LIST ENTRY NUMBER:

- E Under repair or in fair to good repair, but no user identified; or under threat of vacancy with no obvious new user (applicable only to buildings capable of beneficial use).
- Repair scheme in progress and (where applicable) end use or user identified; or functionally redundant buildings with new use agreed but not yet implemented.

NOTE Last year's priority category is shown in brackets (otherwise, New Entry is noted).

egory is LI erwise, LI N R

ABBREVIATIONS

CA Conservation Area
LB Listed Building
LPA Local Planning Authority
NP National Park
RPG Registered Park and Garden
SM Scheduled Monument



© Historic England

Amphitheatre in grounds of SITE NAME: Saltram House, Merafield Road, Listed Building grade II*, RPG DESIGNATION:

grade II*

CONDITION: Poor OCCUPANCY: N/A

PRIORITY CATEGORY: C(C)

OWNER TYPE: Charity (heritage)

LIST ENTRY NUMBER: 1386231

Late C18 screen wall fronting rock-cut grottos overlooking the River Plym. Surrounding rock faces have become unstable and are subject to collapse. Repair of the amphitheatre has been identified as a key objective in a draft landscape masterplan for the Saltram area and a condition survey of the structure has recently been undertaken. The relationship between the amphitheatre and Boringdon Arch may be threatened by a proposal to construct a housing estate on the hillside beneath the arch.

Contact: Annie Evans 0117 975 1308



© Historic England

SITE NAME: Boringdon Arch, Plymbridge Road, Plymouth Listed Building grade II* and DESIGNATION: Scheduled Monument CONDITION: Poor OCCUPANCY: N/A PRIORITY CATEGORY: C (C)

OWNER TYPE: Private, multiple owners LIST ENTRY NUMBER: 1386330 and 1020565

Designed by Robert Adam and built in 1783, it is believed the arch was built as a triumphal arch and eye-catcher to be viewed from Saltram House. The arch was advertised for sale in 2014, which included approximately two acres of associated woodland. There has been no further interest in the arch and it is unclear if the arch was successfully sold (2016).

Contact: Simon Hickman 0117 975 0717



© Historic England

Melville Building, Royal William SITE NAME: Yard, Plymouth DESIGNATION: Listed Building grade I, CA CONDITION: Poor OCCUPANCY: Part occupied/part in use PRIORITY CATEGORY: D (D) OWNER TYPE:

Local authority LIST ENTRY NUMBER: 1378531

The Melville building was constructed c1826 to 1932 as stores and offices for the Victualling Board to the design of Sir John Rennie Jnr, and forms part of the impressive Royal William Yard. Whilst the majority of the Yard has been successfully developed, with a combination of public and private finance, a sustainable future for the whole of Melville has yet to be implemented. Planning permission was granted in 2014 for the repair of Melville and conversion of most of the building for use as a hotel but work has not yet started.

Contact: Sarah Ball 0117 975 0666



© Historic England

Old Cooperage, Royal William Yard, Plymouth DESIGNATION: Listed Building grade I, CA CONDITION: Poor OCCUPANCY: Vacant/not in use PRIORITY CATEGORY: A(D) OWNER TYPE: Local authority LIST ENTRY NUMBER: 1378536

The Cooperage was built c1826 to 1832 for the Victualling Board, to the design of Sir John Rennie Jnr and forms part of the impressive Royal William Yard. Whilst the majority of the Yard has been successfully developed, with a combination of public and private finance, a sustainable future for the whole of the Cooperage has yet to be secured. Part of this building has been successfully converted into artists' studios by Ocean Studios. Historic England grant aided the stone conservation works. The condition of the rest of the building is very bad and potential uses need to be found.

Contact: Sarah Ball 0117 975 0666



© Historic England Archive

Academy Theatre and Great Western Hotel (Palace Theatre), Union Street, Stonehouse, Plymouth DESIGNATION: Listed Building grade II*, CA CONDITION: Very bad OCCUPANCY: Vacant/not in use PRIORITY CATEGORY: A(A)OWNER TYPE: Private

1386483

Former variety theatre and hotel, built 1898. A significant building in an area where major regeneration is underway. Historic England has offered grant aid in the past, which was not taken up. Temporary repairs were undertaken in 2013 and 2015 to make the theatre weather tight. As of 2016 the building has been leased to a trust which aims to repair it and put it back into use. A full condition report and a detailed scheme of repairs are required.

Contact: Annie Evans 0117 975 1308

PRIORITY CATEGORIES

- Immediate risk of further rapid deterioration or loss of fabric; no
- solution agreed. Immediate risk of further rapid deterioration or loss of fabric: solution agreed but not yet implemented.
- Slow decay; no solution agreed.
- Slow decay; solution agreed but not yet implemented.

LIST ENTRY NUMBER:

SITE NAME:


- Under repair or in fair to good repair, but no user identified; or under threat of vacancy with no obvious new user (applicable only to buildings capable of beneficial
- Repair scheme in progress and (where applicable) end use or user identified; or functionally redundant buildings with new use agreed but not yet implemented.

Last year's priority category is shown in brackets (otherwise,

I PA ΝP New Entry is noted). RPG

ABBREVIATIONS

Conservation Area Listed Building Local Planning Authority National Park Registered Park and Garden Scheduled Monument Unitary Authority World Heritage Site



SITE NAME:	Church of St Mary and All Saints, Church Road, Plymouth
DESIGNATION:	Listed Place of Worship grade II*
CONDITION:	Poor
PRIORITY CATEGORY:	D (D)
OWNER TYPE:	Religious organisation
LIST ENTRY NUMBER:	1330541

Roof coverings, particularly the nave and inner slopes of north and south aisle, are desperately in need of renewal. Slates to these areas have previously been covered with bitumen-coated hessian and will not be reusable for repairs. Valley gutter also needs renewing. Interior suffers from condensation and poor ventilation. Gullies need clearing out. Downpipe to tower leaking or blocked. Some ivy growth to masonry. Buttresses need repointing. Excessive tree growth near north wall.

Contact: Annie Evans 0117 975 1308

(C)	Historic	Fngl:	and

SITE NAME:	Austin Fort and section of military road		
DESIGNATION:	Scheduled Monument	LIST ENTRY NUMBER:	1021380
CONDITION:	Generally satisfactory but with significant localised problems	TREND:	Stable
PRINCIPAL VULNERABILITY:	Scrub/tree growth	NEW ENTRY?:	No
OWNER TYPE:	Local authority	CONTACT:	John Ette 0117 975 0687
SITE NAME:	Crownhill Fort		
DESIGNATION:	Scheduled Monument	LIST ENTRY NUMBER:	1020571
CONDITION:	Generally satisfactory but with significant localised problems	TREND:	Declining
PRINCIPAL VULNERABILITY:	Scrub/tree growth	NEW ENTRY?:	Yes
OWNER TYPE:	Mixed, multiple owners	CONTACT:	John Ette 0117 975 0687
SITE NAME:	Egg Buckland keep		
DESIGNATION:	Scheduled Monument, LB grade II*	LIST ENTRY NUMBER:	1020543
CONDITION:	Generally satisfactory but with significant localised problems	TREND:	Unknown
PRINCIPAL VULNERABILITY:	Development requiring planning permission	NEW ENTRY?:	No
OWNER TYPE:	Private	CONTACT:	John Ette 0117 975 0687
SITE NAME:	Fort Stamford		
DESIGNATION:	Scheduled Monument	LIST ENTRY NUMBER:	1002544
CONDITION:	Generally unsatisfactory with major localised problems	TREND:	Declining
PRINCIPAL VULNERABILITY:	Permitted development	NEW ENTRY?:	No
OWNER TYPE:	Private	CONTACT:	John Ette 0117 975 0687
SITE NAME:	Knowle Battery		
DESIGNATION:	Scheduled Monument	LIST ENTRY NUMBER:	1002614
CONDITION:	Extensive significant problems	TREND:	Improving
PRINCIPAL VULNERABILITY:	Rain entry	NEW ENTRY?:	No
OWNER TYPE:	Local authority	CONTACT:	Annie Evans 0117 975 1308
SITE NAME:	Laira Battery		
DESIGNATION:	Scheduled Monument	LIST ENTRY NUMBER:	1021134
CONDITION:	Generally satisfactory but with significant localised problems	TREND:	Improving
PRINCIPAL VULNERABILITY:	Deterioration - in need of management	NEW ENTRY?:	No
THE VOLUME TO ELECT TO LETT THE	Beterioration in need of management		

PRIORITY CATEGORIES

- Immediate risk of further rapid deterioration or loss of fabric; no
- solution agreed. Immediate risk of further rapid deterioration or loss of fabric; solution agreed but not yet implemented.
- C Slow decay; no solution agreed.
- Slow decay; solution agreed but F not yet implemented.
- Under repair or in fair to good repair, but no user identified; or under threat of vacancy with no obvious new user (applicable only to buildings capable of beneficial
- Repair scheme in progress and (where applicable) end use or user identified; or functionally redundant buildings with new use agreed but not yet implemented.

Last year's priority category is shown in brackets (otherwise, New Entry is noted).

ABBREVIATIONS

Conservation Area Listed Building Local Planning Authority National Park LPA NP RPG Registered Park and Garden Scheduled Monument UA Unitary Authority
WHS World Heritage Site

SITE NAME:	Laira Emplacement, immediately south west of Lair	a Battery	
DESIGNATION:	Scheduled Monument	LIST ENTRY NUMBER:	1020686
CONDITION:	Generally unsatisfactory with major localised problems	TREND:	Declining
PRINCIPAL VULNERABILITY:	Development requiring planning permission	NEW ENTRY?:	No
OWNER TYPE:	Private	CONTACT:	John Ette 0117 975 0687
SITE NAME:	Lee Moor Tramway Bridge		
DESIGNATION:	Scheduled Monument	LIST ENTRY NUMBER:	1002637
CONDITION:	Generally satisfactory but with significant localised problems	TREND:	Stable
PRINCIPAL VULNERABILITY:	Collapse	NEW ENTRY?:	No
OWNER TYPE:	Mixed, multiple owners	CONTACT:	John Ette 0117 975 0687
SITE NAME:	Plympton Priory		
DESIGNATION:	Scheduled Monument	LIST ENTRY NUMBER:	1017594
CONDITION:	Extensive significant problems	TREND:	Declining
PRINCIPAL VULNERABILITY:	Development requiring planning permission	NEW ENTRY?:	No
OWNER TYPE:	Mixed, multiple owners	CONTACT:	John Ette 0117 975 0687
SITE NAME:	Mount Batten: C17 artillery tower, Civil War breastwork, and World War II remains		War II remains
DESIGNATION:	Scheduled Monument, LB grade II*	LIST ENTRY NUMBER:	1017599
CONDITION:	Generally unsatisfactory with major localised problems	TREND:	Declining
PRINCIPAL VULNERABILITY:	Scrub/tree growth	NEW ENTRY?:	No
OWNER TYPE:	Local authority	CONTACT:	Simon Hickman 0117 975 0717
SITE NAME:	Stonehouse Manor wall		
DESIGNATION:	Scheduled Monument, part in CA	LIST ENTRY NUMBER:	1003850
CONDITION:	Generally unsatisfactory with major localised problems	TREND:	Declining
PRINCIPAL VULNERABILITY:	Collapse	NEW ENTRY?:	No
OWNER TYPE:	Local authority	CONTACT:	John Ette 0117 975 0687
SITE NAME:	Woodland Fort		
DESIGNATION:	Scheduled Monument	LIST ENTRY NUMBER:	1002615
CONDITION:	Generally unsatisfactory with major localised problems	TREND:	Stable
PRINCIPAL VULNERABILITY:	Deterioration - in need of management	NEW ENTRY?:	No
OWNER TYPE:	Local authority	CONTACT:	Annie Evans 0117 975 1308
SITE NAME:	Efford Fort and Efford Emplacement, Military Road	, Efford	
DESIGNATION:	Scheduled Monument	LIST ENTRY NUMBER:	1021135
CONDITION:	Generally satisfactory but with significant localised problems	TREND:	Declining
PRINCIPAL VULNERABILITY:	Deterioration - in need of management	NEW ENTRY?:	No
OWNER TYPE:	Charity (non-heritage)	CONTACT:	Annie Evans 0117 975 1308
	, (3 ,		

- Immediate risk of further rapid deterioration or loss of fabric; no
- solution agreed. Immediate risk of further rapid deterioration or loss of fabric; solution agreed but not yet implemented.
- C Slow decay; no solution agreed.
- D Slow decay; solution agreed but not yet implemented.

 E Under repair or in fair to good repair, but no user identified; or under threat of vacancy with no obvious new user (applicable only to buildings capable of beneficial use) use).

Repair scheme in progress and (where applicable) end use or user identified; or functionally redundant buildings with new use agreed but not yet implemented.

NOTE Last year's priority category is shown in brackets (otherwise, New Entry is noted).

ABBREVIATIONS

OWNER TYPE:

LIST ENTRY NUMBER:

SITE NAME:	The coastal fortifications of Drake's Island		
DESIGNATION:	Scheduled Monument, 4 LBs	LIST ENTRY NUMBER:	1010910
CONDITION:	Generally satisfactory but with significant localised problems	TREND:	Declining
PRINCIPAL VULNERABILITY:	Development requiring planning permission	NEW ENTRY?:	No
OWNER TYPE:	Mixed, multiple owners	CONTACT:	Simon Hickman 0117 975 0717

POOLE (UA)



Church of St Dunstan (formerly St Osmund), Bournemouth Road, Poole

DESIGNATION: Listed Place of Worship grade II*

CONDITION: Poor

PRIORITY CATEGORY: C (C)

1273602

Barlinch Priory, Brompton Regis, West Somerset

Religious organisation

The former parish church is now used for worship by a Greek Orthodox congregation. It was constructed largely of red brick in 1904 by GAB Livesay in the free Byzantine style. It was completed by Professor ES Prior in partnership with Arthur Grove between 1913 and 1914 and the dome partially rebuilt in 1922-4 by Sidney Tugwell. Suffering extensively from the failure of guttering, drainage and roof maintenance, there has been a substantial impact on the internal decoration and integrity of the brick work.

© Borough of Poole Council

Contact: Jacqueline Martinez 0117 975 2232

SITE NAME:	Round barrow cemetery on Barrow Hill 150 metres south west of Brookvale Farm		
DESIGNATION:	Scheduled Monument	LIST ENTRY NUMBER:	1018029
CONDITION:	Generally unsatisfactory with major localised problems	TREND:	Declining
PRINCIPAL VULNERABILITY:	Deterioration - in need of management	NEW ENTRY?:	No
OWNER TYPE:	Mixed, multiple owners	CONTACT:	Katy Hoskyn 0117 975 1311
SITE NAME:	Town Centre, Poole		
DESIGNATION:	Conservation Area, 19 LBs, 2 SMs	NEW ENTRY?:	No
CONDITION:	Very bad	TREND:	Improving
VULNERABILITY:	Medium	CONTACT:	Nick Perrins (LPA) 01202 633328

SOMERSET

SITE NAME:

EXMOOR (NP)

DESIGNATION:	Scheduled Monument	LIST ENTRY NUMBER:	1006213
CONDITION:	Generally satisfactory but with significant localised problems	TREND:	Declining
PRINCIPAL VULNERABILITY:	Collapse	NEW ENTRY?:	No
OWNER TYPE:	Mixed, multiple owners	CONTACT:	Charlotte Russell 01271 831505
OUTE NAME	D C D D N/ C		
SITE NAME:	Bury Castle, Brompton Regis, West Somerset		
DESIGNATION:	Scheduled Monument	LIST ENTRY NUMBER:	1006170
	, , , , , , , , , , , , , , , , , , , ,	LIST ENTRY NUMBER:	1006170 Declining
DESIGNATION:	Scheduled Monument Generally satisfactory but with significant localised		

PRIORITY CATEGORIES

- A Immediate risk of further rapid deterioration or loss of fabric; no solution agreed.
- solution agreed.

 B Immediate risk of further rapid deterioration or loss of fabric; solution agreed but not yet implemented.
- C Slow decay; no solution agreed.
- D Slow decay; solution agreed but F not yet implemented.
- E Under repair or in fair to good repair, but no user identified; or under threat of vacancy with no obvious new user (applicable only to buildings capable of beneficial use).
- Repair scheme in progress and (where applicable) end use or user identified; or functionally redundant buildings with new use agreed but not yet implemented.

Last year's priority category is shown in brackets (otherwise, New Entry is noted).

ABBREVIATIONS

CA Conservation Area
Listed Building
LPA Local Planning Authority
NP National Park
RPG Registered Park and Garden
SM Scheduled Monument
UA Unitary Authority
WHS World Heritage Site

SITE NAME:	Bat's Castle: a small multivallate hillfort and associa	ted outwork, Carh	ampton, West Somerset
DESIGNATION:	Scheduled Monument, RPG grade II*	LIST ENTRY NUMBER:	1007667
CONDITION:	Generally unsatisfactory with major localised problems	TREND:	Declining
RINCIPAL VULNERABILITY:	Bracken	NEW ENTRY?:	Yes
OWNER TYPE:	Crown	CONTACT:	Charlotte Russell 01271 831505
ITE NAME:	Later prehistoric defended enclosure, Long Wood,	Carhampton, Wes	st Somerset
DESIGNATION:	Scheduled Monument	LIST ENTRY NUMBER:	1008255
CONDITION:	Extensive significant problems	TREND:	Declining
PRINCIPAL VULNERABILITY:	Scrub/tree growth	NEW ENTRY?:	No
OWNER TYPE:	Crown	CONTACT:	Charlotte Russell 01271 831505
ITE NAME:	Mounsey Castle, Dulverton, West Somerset		
DESIGNATION:	Scheduled Monument	LIST ENTRY NUMBER:	1021357
CONDITION:	Generally unsatisfactory with major localised problems	TREND:	Declining
PRINCIPAL VULNERABILITY:	Bracken	NEW ENTRY?:	No
OWNER TYPE:	Private	CONTACT:	Charlotte Russell 01271 831505
ITE NAME:	Black Ball Camp: a later prehistoric defended settle	ement on Gallox Hi	II, Dunster, West Somerset
DESIGNATION:	Scheduled Monument, RPG grade II*	LIST ENTRY NUMBER:	1007668
CONDITION:	Extensive significant problems	TREND:	Declining
PRINCIPAL VULNERABILITY:	Bracken	NEW ENTRY?:	Yes
OWNER TYPE:	Crown	CONTACT:	Charlotte Russell 01271 831505
ITE NAME:	Hillfort on Grabbist Hill, 275 metres south west of	St Leonard's Well,	Dunster, West Somerset
DESIGNATION:	Scheduled Monument	LIST ENTRY NUMBER:	1021060
CONDITION:	Extensive significant problems	TREND:	Declining
PRINCIPAL VULNERABILITY:	Bracken	NEW ENTRY?:	Yes
OWNER TYPE:	Charity (heritage)	CONTACT:	Charlotte Russell 01271 831505
ITE NAME:	St Leonard's Well, Dunster, West Somerset		
DESIGNATION:	Scheduled Monument, LB grade II	LIST ENTRY NUMBER:	1021154
CONDITION:	Generally satisfactory but with significant localised problems	TREND:	Declining
PRINCIPAL VULNERABILITY:	Plant growth	NEW ENTRY?:	No
OWNER TYPE:	Private	CONTACT:	Charlotte Russell 01271 831505
ITE NAME:	Almsworthy Common: a stone alignment 560 metr Somerset	es south west of C	hetsford Bridge, Exford, West
DESIGNATION:	Scheduled Monument	LIST ENTRY NUMBER:	1015017
CONDITION:	Generally satisfactory but with minor localised problems	TREND:	Declining
PRINCIPAL VULNERABILITY:	Stock erosion - localised/limited	NEW ENTRY?:	No
	Charity (heritage)	CONTACT:	Charlotte Russell 01271 831505

- Immediate risk of further rapid deterioration or loss of fabric; no
- B Immediate risk of further rapid deterioration or loss of fabric; solution agreed but not yet implemented.

 C Slow decay; no solution agreed.

- D Slow decay; solution agreed but F not yet implemented.

 E Under repair or in fair to good repair, but no user identified; or under threat of vacancy with no obvious new user (applicable only to buildings capable of beneficial use) use).

Repair scheme in progress and (where applicable) end use or user identified; or functionally redundant buildings with new use agreed but not yet implemented.

NOTE Last year's priority category is shown in brackets (otherwise, New Entry is noted).

ABBREVIATIONS

SITE NAME:	Chains Valley stone alignment 400 metres north w	est of Exe Head, Ex	moor, West Somerset
DESIGNATION:	Scheduled Monument	LIST ENTRY NUMBER:	1014278
CONDITION:	Extensive significant problems	TREND:	Declining
PRINCIPAL VULNERABILITY:	Plant growth - General	NEW ENTRY?:	Yes
OWNER TYPE:	Local authority	CONTACT:	Charlotte Russell 01271 831505
SITE NAME:	Cow Castle, Exmoor, West Somerset		
DESIGNATION:	Scheduled Monument	LIST ENTRY NUMBER:	1002955
CONDITION:	Generally satisfactory but with significant localised problems	TREND:	Improving
PRINCIPAL VULNERABILITY:	Bracken	NEW ENTRY?:	No
OWNER TYPE:	Private	CONTACT:	Charlotte Russell 01271 831505
SITE NAME:	Kittuck stone setting and cairn, 200 metres south	west of Three Com	bes Foot, Exmoor, West Somerset
DESIGNATION:	Scheduled Monument	LIST ENTRY NUMBER:	1014284
CONDITION:	Extensive significant problems	TREND:	Declining
PRINCIPAL VULNERABILITY:	Vehicle damage/erosion - extensive	NEW ENTRY?:	Yes
OWNER TYPE:	Local authority	CONTACT:	Charlotte Russell 01271 831505
SITE NAME:	Sweetworthy deserted medieval settlement, Luccombe, West Somerset		et
DESIGNATION:	Scheduled Monument	LIST ENTRY NUMBER:	1008469
CONDITION:	Generally unsatisfactory with major localised problems	TREND:	Declining
PRINCIPAL VULNERABILITY:	Bracken	NEW ENTRY?:	No
OWNER TYPE:	Charity (heritage)	CONTACT:	Charlotte Russell 01271 831505
SITE NAME:	Bowl barrow 610 metres ESE of the fire tower on	Monkham Hill, Lux	borough, West Somerset
Designation:	Scheduled Monument	LIST ENTRY NUMBER:	1021227
CONDITION:	Generally unsatisfactory with major localised problems	TREND:	Declining
PRINCIPAL VULNERABILITY:	Bracken	NEW ENTRY?:	Yes
OWNER TYPE:	Government or agency	CONTACT:	Charlotte Russell 01271 831505
SITE NAME:	Bowl barrow 780 metres ESE of the fire tower on Monkham Hill, Luxborough, West Somerset		borough, West Somerset
DESIGNATION:	Scheduled Monument	LIST ENTRY NUMBER:	1021231
CONDITION:	Extensive significant problems	TREND:	Declining
PRINCIPAL VULNERABILITY:	Forestry	NEW ENTRY?:	Yes
OWNER TYPE:	Government or agency	CONTACT:	Charlotte Russell 01271 831505
SITE NAME:	Berry Castle, Iron Age enclosure in Berry Castle V	Vood, Porlock / Luc	ccombe, West Somerset
DESIGNATION:	Scheduled Monument	LIST ENTRY NUMBER:	1006204
CONDITION:	Generally unsatisfactory with major localised problems	TREND:	Declining
PRINCIPAL VULNERABILITY:	Bracken	NEW ENTRY?:	No
OWNER TYPE:	Local authority	CONTACT:	Charlotte Russell 01271 831505

- A Immediate risk of further rapid deterioration or loss of fabric; no
- B Immediate risk of further rapid deterioration or loss of fabric; solution agreed but not yet implemented.

 C Slow decay; no solution agreed.

- D Slow decay; solution agreed but F not yet implemented.

 E Under repair or in fair to good repair, but no user identified; or under threat of vacancy with no obvious new user (applicable only to buildings capable of beneficial use) use).

Repair scheme in progress and (where applicable) end use or user identified; or functionally redundant buildings with new use agreed but not yet implemented.

NOTE Last year's priority category is shown in brackets (otherwise, New Entry is noted).

ABBREVIATIONS

HERITAGE AT RISK 2016 / SOL	JTH WEST / EXMOOR (NP)		
SITE NAME:	Allerford packhorse bridge, immediately north of G	Cross Lane Farm, S	elworthy, West Somerset
DESIGNATION:	Scheduled Monument, CA	LIST ENTRY NUMBER:	1020776
CONDITION:	Generally satisfactory but with significant localised problems	TREND:	Declining
PRINCIPAL VULNERABILITY:	Deterioration - in need of management	NEW ENTRY?:	No
OWNER TYPE:	Mixed, multiple owners	CONTACT:	Charlotte Russell 01271 831505
ITE NAME:	Bury Castle, an Iron Age defended settlement, Selv	worthy, West Some	erset
DESIGNATION:	Scheduled Monument	LIST ENTRY NUMBER:	1008808
CONDITION:	Generally unsatisfactory with major localised problems	TREND:	Declining
PRINCIPAL VULNERABILITY:	Scrub/tree growth	NEW ENTRY?:	No
OWNER TYPE:	Charity (heritage)	CONTACT:	Charlotte Russell 01271 831505
ITE NAME:	Earthwork enclosure on Rodhuish Common, 300 i	metres west of Moo	or Barn, Withycombe, West Somerse
DESIGNATION:	Scheduled Monument	LIST ENTRY NUMBER:	1021122
CONDITION:	Generally unsatisfactory with major localised problems	TREND:	Declining
PRINCIPAL VULNERABILITY:	Bracken	NEW ENTRY?:	Yes
OWNER TYPE:	Crown	CONTACT:	Charlotte Russell 01271 831505
SITE NAME:	Brewer's Castle, Withypool and Hawkridge, West	Somerset	
DESIGNATION:	Scheduled Monument	LIST ENTRY NUMBER:	1021358
CONDITION:	Generally unsatisfactory with major localised problems	TREND:	Declining
PRINCIPAL VULNERABILITY:	Scrub/tree growth	NEW ENTRY?:	Yes
OWNER TYPE:	Private	CONTACT:	Charlotte Russell 01271 831505
ITE NAME:	Brightworthy Barrows on Withypool Common, W	ithypool and Hawk	kridge, West Somerset
DESIGNATION:	Scheduled Monument	LIST ENTRY NUMBER:	1021264
CONDITION:	Generally unsatisfactory with major localised problems	TREND:	Declining
PRINCIPAL VULNERABILITY:	Visitor erosion - extensive	NEW ENTRY?:	No
OWNER TYPE:	Private	CONTACT:	Charlotte Russell 01271 831505
ITE NAME:	Stone circle on Withypool Hill 670 metres ESE of Somerset	Stone circle on Withypool Hill 670 metres ESE of Portford Bridge, Withypool and Hawkridge, West Somerset	
DESIGNATION:	Scheduled Monument	LIST ENTRY NUMBER:	1021261
CONDITION:	Generally satisfactory but with significant localised problems	TREND:	Declining
PRINCIPAL VULNERABILITY:	Visitor erosion - extensive	NEW ENTRY?:	Yes
OWNER TYPE:	Private	CONTACT:	Charlotte Russell 01271 831505

- Immediate risk of further rapid deterioration or loss of fabric; no
- B Immediate risk of further rapid deterioration or loss of fabric; solution agreed but not yet implemented.

 C Slow decay; no solution agreed.

- D Slow decay; solution agreed but not yet implemented.

 E Under repair or in fair to good repair, but no user identified; or under threat of vacancy with no obvious new user (applicable only to buildings capable of beneficial use) use).

Repair scheme in progress and (where applicable) end use or user identified; or functionally redundant buildings with new use agreed but not yet implemented.

NOTE Last year's priority category is shown in brackets (otherwise, New Entry is noted).

ABBREVIATIONS

MENDIP



© Historic England

SITE NAME:	Kilmersdon Lodges, Kilmersdor
DESIGNATION:	Listed Building grade II*, RPG grade II*
CONDITION:	Poor
OCCUPANCY:	Vacant/not in use
PRIORITY CATEGORY:	E (E)

OWNER TYPE: Private LIST ENTRY NUMBER: 1307411

OWNER TYPE:

LIST ENTRY NUMBER:

Pair of lodges, gate piers and gates, associated with Ammerdown House, built in 1788 to 1794, situated on the edge of late C18 to early C19 park. The lodges were ruinous when listed in the 1960s and their potential for reuse is limited by their size. A feasibility study has been undertaken but the scale of the project indicated was prohibitive. A schedule of work to stabilise the structures has been undertaken; a programme of monitoring is being carried out by the owners.

Contact: Simon Robertshaw 0117 975 0742

Brewery, now warehouses, built 1864. Whilst partly occupied at ground floor level, most of the building has been vacant for many years. A feasibility study has been undertaken which has identified a substantial conservation deficit. A partial collapse has now been repaired.



© Historic England

SITE INAME:	Brewery, Commercial Road, Shepton Mallet
DESIGNATION:	Listed Building grade II*, CA
CONDITION:	Poor
OCCUPANCY:	Part occupied/part in use
PRIORITY CATEGORY:	A (A)

1296561

Ca..... A. ala Davasian

Commercial company

Outhuilding about 30 matros

Contact: Simon Robertshaw 0117 975 0742

Contact: Sarah Ball 0117 975 0666



© Mendip District Council

SHE INAPIE:	west of Higher Southtown Farm, Southtown Lane, West Pennard
DESIGNATION:	Listed Building grade II*
CONDITION:	Poor
OCCUPANCY:	Vacant/not in use
PRIORITY CATEGORY:	C (C)
OWNER TYPE:	Private
LIST ENTRY NUMBER:	1175929

Early C17 timber-framed brewhouse, later cottage, now part calf shed/hay store. In poor condition due to lack of maintenance and beneficial use for many years. Historic England is in discussion with the owner and Local Authority regarding possible partnership repair scheme. Emergency clearance and stabilisation works to the building have been undertaken by Mendip Council. Discussions underway with Historic England regarding the building's full repair.

© Historic England

SITE NAME:	Gatehouse to west of Manor Farmhouse, Whatley
DESIGNATION:	Listed Building grade I
CONDITION:	Poor
OCCUPANCY:	Vacant/not in use
PRIORITY CATEGORY:	C (C)
OWNER TYPE:	Private
LIST ENTRY NUMBER:	1175158

Gatehouse, c1500. Random local limestone rubble, plain tile roof. Two storeys, all window openings blocked apart from left side of ground floor. Arched entry slightly left of centre. Tudor arch doorway within passage. Rear has stone steps to first floor doorway on left side. The building is showing serious signs of structural movement to the south gable and significant deflection to the roof. Some areas of stone work are very weak, particularly around the small door under the arch. The vegetation to the east side needs to be removed.

Chapel dated 1786 now converted to community use as a pre-school as well as a place of worship. Random rubble, with plain corner pilasters, pilasters between each bay and a central pediment with balustraded parapet to each side. Roof aging and some slate slippage. Stone balustraded parapet needs repair work. Some broken panes of glass.

Contact: Sarah Ball 0117 975 0666



© Historic England

SITE NAME:	gate piers and gate, Frome Road, Beckington
DESIGNATION:	Listed Place of Worship grade II, CA
CONDITION:	Poor
PRIORITY CATEGORY:	C (C)
OWNER TYPE:	Religious organisation

1296104

Contact: Annie Evans 0117 975 1308

PRIORITY CATEGORIES

- Immediate risk of further rapid deterioration or loss of fabric; no
- solution agreed. Immediate risk of further rapid deterioration or loss of fabric: solution agreed but not yet implemented.
- Slow decay; no solution agreed.
- Slow decay; solution agreed but F not yet implemented.
- Under repair or in fair to good repair, but no user identified; or under threat of vacancy with no obvious new user (applicable only to buildings capable of beneficial
- Repair scheme in progress and (where applicable) end use or user identified; or functionally redundant buildings with new use agreed but not yet implemented.

Last year's priority category is shown in brackets (otherwise, New Entry is noted).

ABBREVIATIONS Conservation Area Listed Building Local Planning Authority National Park I PA ΝP Registered Park and Garden Scheduled Monument RPG Unitary Authority World Heritage Site



© Historic England	

SITE NAME:	Church of the Holy Trinity, Binegar
DESIGNATION:	Listed Place of Worship grade II*
CONDITION:	Poor
PRIORITY CATEGORY:	C (C)
OWNER TYPE:	Religious organisation
LIST ENTRY NUMBER:	1058641

Parish church rebuilt in the C15 with the tower dating from 1858. The building is generally very well maintained but the slated roofs require complete recovering and new ceilings. The roofs are covered in asbestos cement slates with fibreboard ceilings below. The slates are curling and annually require attention to deal with leaks, which have significantly disfigured the ceilings. The floors also need work, due to rotten joists.

Contact: Annie Evans 0117 975 1308

	2
	43/66
Marketon Mills	
伊斯 及图 3人图 3	1
A TOWN	1
Magness	me of the

SITE NAME:	Church of St John the Baptist, Church Lane, Chilcompton
DESIGNATION:	Listed Place of Worship grade II*
CONDITION:	Poor
PRIORITY CATEGORY:	D (D)
OWNER TYPE:	Religious organisation
LIST ENTRY NUMBER:	1345096

Parish church dating from the C15 much rebuilt in the C19. The nave north parapet has recently been secured, however there is a significant problem in the eastward parts of the building which have severe frost damage to limestone copings and string courses and further problems with poor walling stone and pointing. The north porch roof needs re-covering and some very significant boundary wall repairs are required. Interior decorations have been damaged by water ingress, now largely under control. A Listed Places of Worship Roof Repairs grant was offered in 2015.

Contact: Annie Evans 0117 975 1308

Contact: Annie Evans 0117 975 1308



SITE NAME:	Church of All Saints, Pound Lane, Downhead
DESIGNATION:	Listed Place of Worship grade II*
CONDITION:	Poor
PRIORITY CATEGORY:	C (C)
OWNER TYPE:	Religious organisation
LIST ENTRY NUMBER:	1174065

Parish church. Perpendicular tower of C14; nave, chancel and south porch of mid C18; C19 restoration. The building is generally well maintained. Water penetration to the tower is now spreading and affecting the nave roof structure.

© Historic England

© Historic England

+	
7	Tan de
	19999
	7.

SITE NAME:	Christ Church, Christchurch Street West, Frome
DESIGNATION:	Listed Place of Worship grade II*, CA
CONDITION:	Poor
PRIORITY CATEGORY:	C (C)
OWNER TYPE:	Religious organisation
LIST ENTRY NUMBER:	1057853

Built in 1817 to 1818 as an aisled nave, with crenellated east tower. Eastern extension built 1904 to 1905, the south transept in 1899, and the north transept 1929. Perpendicular style, with traceried openwork parapets, pinnacles and gargoyles over buttresses. The rainwater goods are in poor condition. There is detrimental external secondary glazing and large number of tingles (temporary repairs) on chancel roof.

Contact: Annie Evans 0117 975 1308



3)	Historic	England
"	I IISTOLIC	Lingianiu

SITE NAME:	Wesleyan Methodist Church boundary walls and gatepiers to road, Wesley Slope, Frome
DESIGNATION:	Listed Place of Worship grade II, CA
CONDITION:	Poor
PRIORITY CATEGORY:	C (C)

OWNER TYPE: Religious organisation

LIST ENTRY NUMBER: | 105774|

Wesleyan Methodist church built in 1812 in a prominent position just above the town centre. High quality stone facade designed in the classical style. The rainwater goods are in need of overhauling and the church has severe damp issues.

Contact: Annie Evans 0117 975 1308

PRIORITY CATEGORIES

- A Immediate risk of further rapid deterioration or loss of fabric; no solution agreed.
- solution agreed.

 B Immediate risk of further rapid deterioration or loss of fabric; solution agreed but not yet implemented.
- C Slow decay; no solution agreed.
- Slow decay; solution agreed but F not yet implemented.

 F. Under repair on in fair to good.
- E Under repair or in fair to good repair, but no user identified; or under threat of vacancy with no obvious new user (applicable only to buildings capable of beneficial use).
- Repair scheme in progress and (where applicable) end use or user identified; or functionally redundant buildings with new use agreed but not yet implemented.

Last year's priority category is shown in brackets (otherwise, New Entry is noted).

ABBREVIATIONS CA Conservation Area LB Listed Building LPA Local Planning Authority NP National Park RPG Registered Park and Garden SM Scheduled Monument

UA Unitary Authority
WHS World Heritage Site



SITE NAME:	Church of St Giles, Church Walk, Leigh-on-Mendip
DESIGNATION:	Listed Place of Worship grade I
CONDITION:	Poor
PRIORITY CATEGORY:	C (C)
OWNER TYPE:	Religious organisation
LIST ENTRY NUMBER:	1058345

Medieval parish church dating from c1350, rebuilt c1500. Well maintained. Iron cramps are pushing apart the joints in the parapet but as yet not splitting the stones. A programme of repairs addressing the external walling and parapets as well as repairs to the C18 roof coverings is needed. The nave roof boarding also needs some attention. As of 2016 the congregation is developing proposals for repairs and reordering.

Contact: Annie Evans 0117 975 1308

© Historic England



SITE NAME:	Church of St Andrew, Mells
DESIGNATION:	Listed Place of Worship grade I, CA
CONDITION:	Poor
PRIORITY CATEGORY:	D (D)
OWNER TYPE:	Religious organisation
LIST ENTRY NUMBER:	1295876

Parish church. Predominantly late C15, tower of mid-C16, mid-C19 restoration. Doulting ashlar; low pitched roofs. Clerestoried nave with north and south aisles, continuing as chapels clasping the chancel and polygonal vestry of 1485. Important fixtures, fittings and furnishings. The church is generally very well maintained but the roofing materials are coming to the end of their lives. The poor condition classification therefore relates to the roof only.

Contact: Annie Evans 0117 975 1308

© Historic England



SITE NAME:	Church of St Matthew, High Street, Wookey
DESIGNATION:	Listed Place of Worship grade I
CONDITION:	Poor
PRIORITY CATEGORY:	C (C)
OWNER TYPE:	Religious organisation
LIST ENTRY NUMBER:	1295105

Parish church, dated predominantly from C15 but with C13 chancel. The building is well maintained, however the nave and aisle roofs are improperly fixed and thus split and leak annually letting water into the C15 roof structure.

Contact: Annie Evans 0117 975 1308

© Historic England

SITE NAME: Small multivallate promontory fort on Blacker's Hill, Chilcompton			
DESIGNATION:	Scheduled Monument	LIST ENTRY NUMBER:	1015493
CONDITION:	Generally satisfactory but with significant localised problems	TREND:	Declining
PRINCIPAL VULNERABILITY:	Animal burrowing - moderate	NEW ENTRY?:	No
OWNER TYPE:	Private	CONTACT:	Alessandra Perrone 0117 975 1345
SITE NAME:	Bowl barrow 300 metres north east of Whitnell Corner, Emborough		
DESIGNATION:	Scheduled Monument	LIST ENTRY NUMBER:	1011670
CONDITION:	Extensive significant problems	TREND:	Declining
PRINCIPAL VULNERABILITY:	Arable ploughing	NEW ENTRY?:	No
OWNER TYPE:	Private	CONTACT:	Alessandra Perrone 0117 975 1345
SITE NAME:	Drying house at The Coach House, Willow Vale, Frome		
DESIGNATION:	Scheduled Monument, LB grade II, CA	LIST ENTRY NUMBER:	1016955
CONDITION:	Extensive significant problems	TREND:	Declining
PRINCIPAL VULNERABILITY:	Deterioration - in need of management	NEW ENTRY?:	No
OWNER TYPE:	Commercial company	CONTACT:	Alessandra Perrone 0117 975 1345

PRIORITY CATEGORIES

- Immediate risk of further rapid deterioration or loss of fabric; no
- solution agreed. Immediate risk of further rapid deterioration or loss of fabric; solution agreed but not yet implemented.
- Slow decay; no solution agreed.
- Slow decay; solution agreed but F not yet implemented.
- Under repair or in fair to good repair, but no user identified; or under threat of vacancy with no obvious new user (applicable only to buildings capable of beneficial
- Repair scheme in progress and (where applicable) end use or user identified; or functionally redundant buildings with new use agreed but not yet implemented.

Last year's priority category is shown in brackets (otherwise, New Entry is noted).

ABBREVIATIONS

Conservation Area Listed Building Local Planning Authority National Park I PA ΝP RPG Registered Park and Garden Scheduled Monument Unitary Authority World Heritage Site

SITE NAME:	Glastonbury lake village, Godney		
DESIGNATION:	Scheduled Monument	LIST ENTRY NUMBER:	1006156
CONDITION:	Generally satisfactory but with significant localised problems	TREND:	Declining
PRINCIPAL VULNERABILITY:	Drainage/dewatering	NEW ENTRY?:	No
OWNER TYPE:	Charity (heritage)	CONTACT:	Alessandra Perrone 0117 975 1345
SITE NAME:	Lake villages north west of Oxenpill, Meare		
DESIGNATION:	Scheduled Monument	LIST ENTRY NUMBER:	1006160
CONDITION:	Extensive significant problems	TREND:	Declining
PRINCIPAL VULNERABILITY:	Drainage/dewatering	NEW ENTRY?:	No
OWNER TYPE:	Private, multiple owners	CONTACT:	Alessandra Perrone 0117 975 1345
ITE NAME:	Section of the Abbot's Way trackway, 500 metres	WSW of Honeygar	· Farm, Meare
DESIGNATION:	Scheduled Monument	LIST ENTRY NUMBER:	1014432
CONDITION:	Extensive significant problems	TREND:	Declining
PRINCIPAL VULNERABILITY:	Drainage/dewatering	NEW ENTRY?:	No
OWNER TYPE:	Local authority	CONTACT:	Alessandra Perrone 0117 975 1345
SITE NAME:	Sections of the Sweet Track and Post Track, 240 m	netres south west o	of Sunnyside Farm, Meare
DESIGNATION:	Scheduled Monument	LIST ENTRY NUMBER:	1014440
CONDITION:	Unknown	TREND:	Unknown
PRINCIPAL VULNERABILITY:	Drainage/dewatering	NEW ENTRY?:	No
OWNER TYPE:	Private	CONTACT:	Alessandra Perrone 0117 975 1345
SITE NAME:	Sections of the Sweet Track and Post Track, 250 m	netres ESE of Statio	n House, Meare
DESIGNATION:	Scheduled Monument	LIST ENTRY NUMBER:	1014831
CONDITION:	Unknown	TREND:	Unknown
PRINCIPAL VULNERABILITY:	Drainage/dewatering	NEW ENTRY?:	No
OWNER TYPE:	Private, multiple owners	CONTACT:	Alessandra Perrone 0117 975 1345
SITE NAME:	Timber trackway site, 700 metres west of Honeyga	ar Farm, Meare	
DESIGNATION:	Scheduled Monument	LIST ENTRY NUMBER:	1014434
CONDITION:	Unknown	TREND:	Unknown
PRINCIPAL VULNERABILITY:	Drainage/dewatering	NEW ENTRY?:	No
OWNER TYPE:	Private	CONTACT:	Alessandra Perrone 0117 975 1345
SITE NAME:	Fussell's Lower Works: an iron edge tool works, 2	10 metres south ea	st of Wadbury, Mells
DESIGNATION:	Scheduled Monument, LB grade II	LIST ENTRY NUMBER:	1019796
CONDITION:			
CONDITION.	Generally satisfactory but with significant localised problems	TREND:	Declining
		TREND: NEW ENTRY?:	Declining No
PRINCIPAL VULNERABILITY:	problems		-
PRINCIPAL VULNERABILITY: OWNER TYPE:	problems Scrub/tree growth	NEW ENTRY?:	No
PRINCIPAL VULNERABILITY: OWNER TYPE: SITE NAME: DESIGNATION:	problems Scrub/tree growth Private	NEW ENTRY?:	No
PRINCIPAL VULNERABILITY: DWNER TYPE: SITE NAME: DESIGNATION:	problems Scrub/tree growth Private Whatley Combe Roman villa, Nunney	NEW ENTRY?: CONTACT:	No Melanie Barge 0117 9751300
PRINCIPAL VULNERABILITY: OWNER TYPE: SITE NAME:	problems Scrub/tree growth Private Whatley Combe Roman villa, Nunney Scheduled Monument	NEW ENTRY?: CONTACT: LIST ENTRY NUMBER:	No Melanie Barge 0117 9751300

- Immediate risk of further rapid deterioration or loss of fabric; no
- B Immediate risk of further rapid deterioration or loss of fabric; solution agreed but not yet implemented.

 C Slow decay; no solution agreed.

- D Slow decay; solution agreed but not yet implemented.

 E Under repair or in fair to good repair, but no user identified; or under threat of vacancy with no obvious new user (applicable only to buildings capable of beneficial use) use).
 - Repair scheme in progress and (where applicable) end use or user identified; or functionally redundant buildings with new use agreed but not yet implemented.

NOTE Last year's priority category is shown in brackets (otherwise, New Entry is noted).

ABBREVIATIONS

	JTH WEST / MENDIP / SEDGEMOOR		
SITE NAME:	Bowl barrow 250 metres north east of King Down	Farm, Priddy	
DESIGNATION:	Scheduled Monument	LIST ENTRY NUMBER:	1011530
CONDITION:	Generally satisfactory but with significant localised problems	TREND:	Declining
PRINCIPAL VULNERABILITY:	Arable clipping	NEW ENTRY?:	No
OWNER TYPE:	Commercial company	CONTACT:	Alessandra Perrone 0117 975 1345
SITE NAME:	Bowl barrow 300 metres south west of Moor View	v, Priddy	
DESIGNATION:	Scheduled Monument	LIST ENTRY NUMBER:	1009773
CONDITION:	Extensive significant problems	TREND:	Declining
PRINCIPAL VULNERABILITY:	Animal burrowing - extensive	NEW ENTRY?:	No
OWNER TYPE:	Private	CONTACT:	Alessandra Perrone 0117 975 1345
SITE NAME:	Bowl barrow 800 metres south of Townsend Farm, Priddy		
DESIGNATION:	Scheduled Monument	LIST ENTRY NUMBER:	1009740
CONDITION:	Generally satisfactory but with significant localised problems	TREND:	Declining
PRINCIPAL VULNERABILITY:	Animal burrowing - extensive	NEW ENTRY?:	No
OWNER TYPE:	Private	CONTACT:	Alessandra Perrone 0117 975 1345
SITE NAME:	Romano-British settlement on Stoke Moor, Rodne	y Stoke / Cheddar	
DESIGNATION:	Scheduled Monument	LIST ENTRY NUMBER:	1011125
CONDITION:	Generally unsatisfactory with major localised problems	TREND:	Declining
PRINCIPAL VULNERABILITY:	Arable ploughing	NEW ENTRY?:	No
OWNER TYPE:	Mixed, multiple owners	CONTACT:	Alessandra Perrone 0117 975 1345
SITE NAME:	Group of round barrows 750 metres north west o	f Ivy Cottage, St. C	uthbert Out
DESIGNATION:	Scheduled Monument	LIST ENTRY NUMBER:	1020494
CONDITION:	Extensive significant problems	TREND:	Declining
PRINCIPAL VULNERABILITY:	Arable ploughing	NEW ENTRY?:	No
OWNER TYPE:	Private	CONTACT:	Alessandra Perrone 0117 975 1345
SITE NAME:	Marston Moat, Trudoxhill		
DESIGNATION:	Scheduled Monument	LIST ENTRY NUMBER:	1016302
CONDITION:	Generally unsatisfactory with major localised problems	TREND:	Declining
PRINCIPAL VULNERABILITY:	Animal burrowing - moderate	NEW ENTRY?:	No
OWNER TYPE:	Commercial company	CONTACT:	Alessandra Perrone 0117 975 1345

SEDGEMOOR



SITE NAME: Castle House, Queen Street, Bridgwater DESIGNATION: Listed Building grade II*, CA CONDITION: Poor OCCUPANCY: Vacant/not in use PRIORITY CATEGORY: D (E) OWNER TYPE: Charity (heritage) LIST ENTRY NUMBER: 1355168

House in early Tudor Revival style, built for William Ackerman in 1851. The building is in a precarious condition. Owned by SAVE Building Preservation Trust. Historic England has grant-aided scaffolding and project development work. Repairs to the roof of the rear range have been undertaken with Historic England grant. Historic England is grant aiding a further phase of work in 2016 whilst SAVE is still pursuing a long term future for the building.

Contact: Annie Evans 0117 975 1308

PRIORITY CATEGORIES

© Historic England

- Immediate risk of further rapid deterioration or loss of fabric; no
- solution agreed. Immediate risk of further rapid deterioration or loss of fabric; solution agreed but not yet implemented.
- C Slow decay; no solution agreed.
- Slow decay; solution agreed but F not yet implemented.
- Under repair or in fair to good repair, but no user identified; or under threat of vacancy with no obvious new user (applicable only to buildings capable of beneficial
- Repair scheme in progress and (where applicable) end use or user identified; or functionally redundant buildings with new use agreed but not yet implemented.

Last year's priority category is shown in brackets (otherwise, New Entry is noted).

ABBREVIATIONS

Conservation Area Listed Building Local Planning Authority National Park LPA NP RPG Registered Park and Garden Scheduled Monument Unitary Authority World Heritage Site

LIST ENTRY NUMBER:

LIST ENTRY NUMBER:

LIST ENTRY NUMBER:



© Historic England

SITE NAME:	Westonzoyland Pumping Station, Westonzoyland
DESIGNATION:	Listed Building grade II*
CONDITION:	Poor
OCCUPANCY:	N/A
PRIORITY CATEGORY:	C (C)
OWNER TYPE:	Charity (heritage)

1174295

to be built to lift floodwater from the Somerset Levels and moors, and the only one to survive with the steam engine still working and the buildings intact. Much work has been done but the buildings are still in need of repair, and are under possible threat from rapid alteration of surrounding drainage and implementation of new drainage schemes.

A former pumping station (early C19) now preserved by the Westonzoyland Engine Trust. The first pumping station

Contact: Annie Evans 0117 975 1308

Contact: Annie Evans 0117 975 1308

1113	F	
1	Î	1
	1	
202		Will Water

SITE NAME:

Church of All Saints, High Street, Ashcott

DESIGNATION:

Listed Place of Worship grade II*

CONDITION:

Poor

PRIORITY CATEGORY:

C (C)

OWNER TYPE:

Religious organisation

1058957

Parish church. Mainly C15 with alterations in the C19. The woodblock floor has lifted and is decayed in many places. This could be due to a leak from the buried C19 cast iron heating pipework. The vestry roof needs re-covering and significant masonry repairs to the tower and nave parapets will be needed in the near future.

© Historic England

4		>

© Historic England

SITE NAME:	Baptist Church, St Mary Street, Bridgwater
DESIGNATION:	Listed Place of Worship grade II*, CA
CONDITION:	Poor
PRIORITY CATEGORY:	C (C)
OWNER TYPE:	Religious organisation

1298798

Baptist church, built in 1837 by Edwin Down. Rectangular plan with schoolrooms to the rear. Classical frontage with Bath stone pediment and cornice, flight of steps up to central Egyptian style doors. High level stonework is in poor condition. Rainwater goods are also poor. Rear of the building has vegetation growth and the brickwork needs repointing.

Contact: Annie Evans 0117 975 1308

Contact: Annie Evans 0117 975 1308



SITE NAME:	Church of St Peter, Church Way, Catcott
DESIGNATION:	Listed Place of Worship grade I
CONDITION:	Poor
PRIORITY CATEGORY:	C (C)
OWNER TYPE:	Religious organisation
LIST ENTRY NUMBER:	1173050

Parish church. Mainly C15, with some C13 work and C19 restoration. Roof coverings are poor. The walls have structural problems and there are some minor issues with wall monuments, pews and vestry roof lights.

© Historic England



© Historic England

SITE NAME:	Church of St Edward, Church Lane, Chilton Polden
DESIGNATION:	Listed Place of Worship grade II
CONDITION:	Poor
PRIORITY CATEGORY:	C (C)
OWNER TYPE:	Religious organisation
LIST ENTRY NUMBER:	1060126

Parish church of C15 origin, largely rebuilt in 1889. Rubble, slate roofs with coped verges and bellcote at west end. Chancel and nave, north aisle, north transept, north and south porches and vestry. Neo-Perpendicular with some Perpendicular features remaining. There is cracking to the vestry wall and the roof covering is failing.

Contact: Annie Evans 0117 975 1308

PRIORITY CATEGORIES

- A Immediate risk of further rapid deterioration or loss of fabric; no solution agreed.
- solution agreed.

 B Immediate risk of further rapid deterioration or loss of fabric; solution agreed but not yet implemented.
- C Slow decay; no solution agreed.
- D Slow decay; solution agreed but F not yet implemented.
- E Under repair or in fair to good repair, but no user identified; or under threat of vacancy with no obvious new user (applicable only to buildings capable of beneficial use).
- Repair scheme in progress and (where applicable) end use or user identified; or functionally redundant buildings with new use agreed but not yet implemented.

NOTE
Last year's priority category is shown in brackets (otherwise, New Entry is noted).

ABBREVIATIONS

CA Conservation Area
LB Listed Building
LPA Local Planning Authority
NP National Park
RPG Registered Park and Garden
SM Scheduled Monument
UA Unitary Authority
WHS World Heritage Site



(0)	Historic	England

SITE NAME:	Church of St Mary, Fore Street, North Petherton
DESIGNATION:	Listed Place of Worship grade I
CONDITION:	Poor
PRIORITY CATEGORY:	F (F)
OWNER TYPE:	Religious organisation
LIST ENTRY NUMBER:	1058924

1058924

Contact: Annie Evans 0117 975 1308

in need of some repair.




SITE NAME:	Church of St Peter, Church Hill Otterhampton
DESIGNATION:	Listed Place of Worship grade II
CONDITION:	Poor
PRIORITY CATEGORY:	B (B)
OWNER TYPE:	Religious organisation
LIST ENITRY NILIMBER:	1227422

Victorian Gothic church built in 1870 to the designs of J Knowles. Dominated by dramatic south tower (incorporating the south porch) which supports a broached octagonal spire with gabled lanterns at the base of each face. On the spire the ferramenta (iron work) to the bell chamber windows within the gabled lanterns is corroding at springing level and the spire and its stonework is in poor condition. A Heritage Lottery Fund grant for Places of Worship was offered in 2015 and works are due to start in

The church was mostly built in the late C14 and early C15 including the tower, in a Perpendicular style. Inside the tower at the height of the nave is a fine fan vault, unusual for a village church. The north aisle parapet and south aisle roof have been repaired with Historic England and Heritage Lottery Fund grant aid, with works completed in 2013. Further work to rainwater goods was almost complete as of spring 2016, funded by a Listed Places of Worship Roof Repair grant. The tower stonework is also

Contact: Sarah Ball 0117 975 0666



SITE NAME:	Church of St Michael and All Angels, Rye, Puriton
DESIGNATION:	Listed Place of Worship grade I
CONDITION:	Poor
PRIORITY CATEGORY:	C (C)
OWNER TYPE:	Religious organisation
LIST ENTRY NUMBER:	1344664

Parish church. C14/C15 chancel nave and north aisle and early C13 unbuttressed west tower with lancet window. South porch, north vestry. Coursed rubble, freestone dressings, mixed material roofs, interior has Perpendicular rood screen. Tower render failing and falling from the tower. Additional issues with the vestry wall and roof.

© Historic England

© Historic England

1	The real	ZTA.
	1	
	A	
		6.8
	10	
		i)
		1

SITE NAME:	Church of St Mary Magdalene, Stockland Bristol
DESIGNATION:	Listed Place of Worship grade II
CONDITION:	Poor
PRIORITY CATEGORY:	C (C)
OWNER TYPE:	Religious organisation
LIST ENTRY NUMBER:	1059049

Parish church built in 1865 of blue lias rubble stone. Designed by Arthur of Plymouth for the Daniel family of Stockland Manor. Roofs need re-covering and there are a number of slipped tiles. Structural stability is poor with cracking to window surrounds and major fracture through the tower, with loose stonework on the parapet and vice turret. Valley gutter leaking as of May 2016 and one window was blown in by recent storm, but is due to be repaired.

Contact: Annie Evans 0117 975 1308

Contact: Annie Evans 0117 975 1308



© Historic England

© Historic England

SITE NAME:	Church of St Peter, Church Lane, West Huntspill
designation:	Listed Place of Worship grade I
CONDITION:	Poor
PRIORITY CATEGORY:	C (C)
OWNER TYPE:	Religious organisation

1060138

Large parish church in a small village, with chancel, nave, quire aisles and nave aisles, two storied south porch and western tower. Largely C14, lias with Ham stone dressings. The church was gutted by fire in 1878 and comprehensively restored in neo-medieval style. The aisle roofs leak every six months and are patched with sealant and flashband (tape) as they are too fragile for more reliable repairs. Lias stone has problems in some places, notably the north parapet, north aisle vice turret and tower.

Contact: Annie Evans 0117 975 1308

PRIORITY CATEGORIES

- Immediate risk of further rapid deterioration or loss of fabric; no
- solution agreed. Immediate risk of further rapid deterioration or loss of fabric: solution agreed but not yet implemented.
- Slow decay; no solution agreed.
- Slow decay; solution agreed but F not yet implemented.

LIST ENTRY NUMBER:

- Under repair or in fair to good repair, but no user identified; or under threat of vacancy with no obvious new user (applicable only to buildings capable of beneficial
- Repair scheme in progress and (where applicable) end use or user identified; or functionally redundant buildings with new use agreed but not yet implemented.

Last year's priority category is shown in brackets (otherwise. New Entry is noted).

ABBREVIATIONS

Conservation Area Listed Building Local Planning Authority National Park I PA ΝP Registered Park and Garden Scheduled Monument RPG Unitary Authority World Heritage Site



SITE NAME:	Church of St Mary, Main Road, Westonzoyland
DESIGNATION:	Listed Place of Worship grade I
CONDITION:	Fair
PRIORITY CATEGORY:	F(D)
OWNER TYPE:	Religious organisation
LIST ENTRY NUMBER:	1174351

Parish church of C13, C14, C15, C16 and C19 with significant additions by WD Caroe in 1933 to 1939. Notable for housing 500 defeated rebels following the Battle of Sedgemoor in 1685. The C15 timber roof structure is of considerable significance with carved angel corbels. The congregation has undertaken a large scheme of roof repair with a Heritage Lottery Fund grant for Places of Worship and as of 2016 the roof repair work is almost complete.

Contact: Annie Evans 0117 975 1308

© Historic England

SITE NAME:	Horsey medieval settlement immediately north	of Board's Farm, Bridg	gwater Without
DESIGNATION:	Scheduled Monument	LIST ENTRY NUMBER:	1020438
CONDITION:	Extensive significant problems	TREND:	Declining
PRINCIPAL VULNERABILITY:	Arable ploughing	NEW ENTRY?:	No
OWNER TYPE:	Private, multiple owners	CONTACT:	Charlotte Russell 01271 831505
SITE NAME:	Ruborough Camp large univallate hillfort, Broon	nfield	
DESIGNATION:	Scheduled Monument	LIST ENTRY NUMBER:	1007670
CONDITION:	Generally unsatisfactory with major localised problems	TREND:	Declining
PRINCIPAL VULNERABILITY:	Forestry	NEW ENTRY?:	No
OWNER TYPE:	Government or agency	CONTACT:	Charlotte Russell 01271 831505
SITE NAME:	Timber trackways 850 metres east of Catcott B	urtle Farm, Burtle	
DESIGNATION:	Scheduled Monument	LIST ENTRY NUMBER:	1014433
CONDITION:	Unknown	TREND:	Unknown
PRINCIPAL VULNERABILITY:	Drainage/dewatering	NEW ENTRY?:	No
OWNER TYPE:	Private	CONTACT:	Charlotte Russell 01271 831505
SITE NAME:	World War II anti-aircraft rocket battery and bombing decoy control building 265 metres north east of Ashridge Farm, Cheddar		
DESIGNATION:	Scheduled Monument	LIST ENTRY NUMBER:	1020994
CONDITION:	Generally unsatisfactory with major localised problems	TREND:	Declining
PRINCIPAL VULNERABILITY:	Permitted development	NEW ENTRY?:	No
OWNER TYPE:	Private	CONTACT:	Charlotte Russell 01271 831505
SITE NAME:	Dead Woman's Ditch cross-dyke, Robin Uprigh	t's Hill, Over Stowey	
DESIGNATION:	Scheduled Monument	LIST ENTRY NUMBER:	1008254
CONDITION:	Generally unsatisfactory with major localised problems	TREND:	Declining
PRINCIPAL VULNERABILITY:	Forestry	NEW ENTRY?:	No
OWNER TYPE:	Mixed, multiple owners	CONTACT:	Charlotte Russell 01271 831505
SITE NAME:	Bronze Age and Iron Age timber trackways, 700	metres north west o	of Coppice Gate Farm, Shapwick
DESIGNATION:	Scheduled Monument	LIST ENTRY NUMBER:	1014431
CONDITION:	Unknown	TREND:	Unknown
	D : //	NIEVA / EN IEDVA	N.I.
PRINCIPAL VULNERABILITY:	Drainage/dewatering	NEW ENTRY?:	No

PRIORITY CATEGORIES

- A Immediate risk of further rapid deterioration or loss of fabric; no solution agreed.
- B Immediate risk of further rapid deterioration or loss of fabric; solution agreed but not yet implemented.
- C Slow decay; no solution agreed.
- D Slow decay; solution agreed but F not yet implemented.
 - Under repair or in fair to good repair, but no user identified; or under threat of vacancy with no obvious new user (applicable only to buildings capable of beneficial use).
- Repair scheme in progress and (where applicable) end use or user identified; or functionally redundant buildings with new use agreed but not yet implemented.

NOTE

Last year's priority category is shown in brackets (otherwise, New Entry is noted).

ABBREVIATIONS

CA Conservation Area
LB Listed Building
LPA Local Planning Authority
NP National Park
RPG Registered Park and Garden
SM Scheduled Monument
UA Unitary Authority
WHS World Heritage Site

HERITAGE AT RISK 2016 / SOUTE	1 WEST / SEDGEMOOR	C / SOUTH SOMERSET		
SITE NAME:	Sections of the Sweet Track, the Post Track and associated remains 500 metres north east of Moorgate Farm, Shapwick			
DESIGNATION:	Scheduled Monu	ment	LIST ENTRY NUMBER:	1014438
CONDITION:	Generally satisfac	ctory but with minor localised	TREND:	Declining
PRINCIPAL VULNERABILITY:	Drainage/dewat	ering	NEW ENTRY?:	No
OWNER TYPE:	Private		CONTACT:	Charlotte Russell 01271 831505
SITE NAME:	Bronze Age and	Bronze Age and Iron Age trackways 600 metres north east of Northbrook Farm, Shapwick / Ashcott		
DESIGNATION:	Scheduled Monu	ment	LIST ENTRY NUMBER:	1014444
CONDITION:	Extensive signific	ant problems	TREND:	Declining
PRINCIPAL VULNERABILITY:	Drainage/dewat	ering	NEW ENTRY?:	No
OWNER TYPE:	Private	-		Charlotte Russell 01271 831505
SITE NAME:	Prehistoric timb	er trackways, 670 metres SSE of	Parchey Bridge, Staw	ell
DESIGNATION:	Scheduled Monu	Scheduled Monument		1014430
CONDITION:	Unknown		TREND:	Unknown
PRINCIPAL VULNERABILITY:	Drainage/dewatering		NEW ENTRY?:	No
OWNER TYPE:	Government or agency		CONTACT:	Charlotte Russell 01271 831505
SITE NAME:	Alstone lake settlement site, West Huntspill			
DESIGNATION:	Scheduled Monu	ment	LIST ENTRY NUMBER:	1012311
CONDITION:	Unknown		TREND:	Unknown
PRINCIPAL VULNERABILITY:	Development re	quiring planning permission	NEW ENTRY?:	No
OWNER TYPE:	Private		CONTACT:	Charlotte Russell 01271 831505
	SITE NAME:	Halswell Park, Goathurst / Broomfield	restored two imp	e park. Local preservation trusts have portant garden buildings, however other
	DESIGNATION:	Registered Park and Garden grade II, 17 LBs	sold in 2014 and II listed Mrs Busb	n in poor condition. The main house was is undergoing repair. Repairs to the grade y's Temple, in the same ownership, were
	CONDITION:	Extensive significant problems	completed in 201	4. The majority of the park is under on. The centrepiece of the design, Mill
	VULNERABILITY:	High	Wood, is largely	denuded of trees and the structures
	TREND:	Declining	within it are in a vin spring 2015 an	very poor state of repair. It changed hanc d has been reunited with the house.
	NEW ENTRY?:	No	, 5	

SOUTH SOMERSET

© Historic England



© South Somerset District Council

SITE NAME:	The Grotto at Jordans, Ashill
DESIGNATION:	Listed Building grade II*
CONDITION:	Fair
OCCUPANCY:	N/A
PRIORITY CATEGORY:	E (E)
OWNER TYPE:	Private
LIST ENTRY NUMBER:	1057070

1001145

Mixed, multiple owners

Early C19 grotto within a designed landscape whose principle house was demolished in the mid C20. The building has been subject to vandalism and although the owner has re-thatched and stabilised the decline, several significant elements such as the stained glass windows are still in need of repair. Historic England has offered grant aid for repair of the interior and work will be carried out in 2016.

Contact: Annie Evans 0117 975 1308

Contact: Kim Auston 0117 975 0696

PRIORITY CATEGORIES

- A Immediate risk of further rapid deterioration or loss of fabric; no solution agreed.
- solution agreed.

 B Immediate risk of further rapid deterioration or loss of fabric; solution agreed but not yet implemented.
- C Slow decay; no solution agreed.
- D Slow decay; solution agreed but F not yet implemented.

OWNER TYPE:

LIST ENTRY NUMBER:

- E Under repair or in fair to good repair, but no user identified; or under threat of vacancy with no obvious new user (applicable only to buildings capable of beneficial
- Repair scheme in progress and (where applicable) end use or user identified; or functionally redundant buildings with new use agreed but not yet implemented.

NOTE

Last year's priority category is shown in brackets (otherwise, New Entry is noted).

ABBREVIATIONS

CA Conservation Area
LB Listed Building
LPA Local Planning Authority
NP National Park
RPG Registered Park and Garden
SM Scheduled Monument
UA Unitary Authority
WHS World Heritage Site



© South Somerset District Council

SITE NAME:	Top mill building, Higher Flax Mills, Torbay Road, Castle Cary
DESIGNATION:	Listed Building grade II*, CA
CONDITION:	Poor
OCCUPANCY:	Part occupied/part in use
PRIORITY CATEGORY:	F (F)
OWNER TYPE:	Private
LIST ENTRY NUMBER:	1056226

This mid C19 former mill has been sold and an application approved for conversion to one live/work unit in 2011. Works are underway and making slow but good progress. The southern roof is now complete and work is ongoing on rest of building.

Contact: lacqueline Martinez 0117 975 2232



© South Somerset District Council

SITE NAME:	Waterloo House and Manor Court House, 7A, 7B, 9, 11, 13 and 13A, Fore Street, Chard, Chard Town
DESIGNATION:	Listed Building grade I, CA
CONDITION:	Poor
OCCUPANCY:	Part occupied/part in use
PRIORITY CATEGORY:	C (C)
OWNER TYPE:	Mixed, multiple owners
LIST ENTRY NUMBER:	1197449

Late C16/early C17 group of shops/offices, houses and flats with two prominent projecting two- and three-storey porches. A 2010 planning appeal refused subdivision to smaller units. In 2014 the Local Authority commissioned a feasibility study with Historic England grant aid which is now complete and discussions with the multiple owners over the options suggested are continuing. It is hoped that public access to the Court Room with its important plasterwork can be arranged.

Contact: Annie Evans 0117 975 1308



© Historic England

SITE NAME:	Madey Mill, East Street, Martock
DESIGNATION:	Listed Building grade II*
CONDITION:	Poor
OCCUPANCY:	Part occupied/part in use
PRIORITY CATEGORY:	C (C)
OWNER TYPE:	Private
LIST ENTRY NUMBER:	1226550

Water mill with medieval origins, although current buildings are largely C17. The building is situated on a working farm, is under-used and is suffering from lack of maintenance. Viable new uses and/or funding opportunities need to be investigated to obtain adequate funding for repairs. A Historic England funded condition survey has been completed, identifying urgent repairs.

Contact: Chris Miners 0117 975 1308



SITE NAME

© Historic England

SITE IVALLE.	Farm, Stoke Sub Hamdon
DESIGNATION:	Scheduled Monument and Listed Buildings - I grade I; 6 grade II, CA
CONDITION:	Poor
OCCUPANCY:	Vacant/not in use
PRIORITY CATEGORY:	C (C)

Socular college at Parsonage

OWNER TYPE: Charity (heritage) 1020665 and 1260178;

LIST ENTRY NUMBER: 1242240; 1260179; 1242150; 1260105; 1260180; 1242246

Attached to this chantry college is a group of medieval and C16 farm buildings some of which are in poor condition and unroofed but others such as the threshing barn are capable of beneficial use. Owned by the National Trust, Historic England has had a number of meetings on site and in 2015 funded an options appraisal to consider ways of bringing the buildings back into use. The National Trust is considering ways to improve the use of the site and safeguard the roofless buildings.

Contact: Annie Evans 0117 975 1308

PRIORITY CATEGORIES

- Immediate risk of further rapid deterioration or loss of fabric; no
- solution agreed. Immediate risk of further rapid deterioration or loss of fabric; solution agreed but not yet implemented.
- Slow decay; no solution agreed.
- Under repair or in fair to good repair, but no user identified; or under threat of vacancy with no obvious new user (applicable only to buildings capable of beneficial
- Repair scheme in progress and (where applicable) end use or user identified; or functionally redundant buildings with new use agreed but not yet implemented.

Last year's priority category is shown in brackets (otherwise, New Entry is noted).

ABBREVIATIONS



© South Somerset District Council

SITE NAME: Two monuments in churchyard, approx 6 and 8 metres south of south transept, St Mary the Virgin, East Stoke, Stoke Sub

Hamdon

DESIGNATION: Listed Building grade II*, CA

CONDITION: Poor OCCUPANCY: N/A

PRIORITY CATEGORY: A (A)

OWNER TYPE: Religious organisation

LIST ENTRY NUMBER: 1242030 Mid C17 monuments. Subsidence has resulted in rising damp threatening the inscriptions, through increased salt crystallisation in the ledger slabs. Historic England is hoping to grant aid repairs in 2016 alongside funding from the South Somerset Churchyard Monument Scheme.

Contact: Annie Evans 0117 975 1308



© Historic England

SITE NAME: The east Rope Walk, at Job Gould's West of England Twine Works, East Street, West Coker

DESIGNATION: Listed Building grade II*, CA

CONDITION: Very bad

OCCUPANCY: Vacant/not in use

PRIORITY CATEGORY: B (A)

OWNER TYPE: Private, multiple owners

LIST ENTRY NUMBER: 1057116 Early C19 Rope walk. Extremely long (97 metres) building of 3-storeys; partly open at ground floor level, oak trusses with some weatherboarding and windows along the east and west; later brick southern end; undulating double roman clay tile roof, five ropewalks on two levels, some original machinery. The building is fragile, roof has been patched but battens have slipped in numerous places allowing in water, trusses fractured and structure under stress. In 2016 Historic England began grant aiding temporary works to support the structure whilst options for repair and re-use are considered.

Contact: Annie Evans 0117 975 1308



© South Somerset District Council

SITE NAME: The former Ropewalk, 75 metres north east of Millbrook House, High Street, West Coker

DESIGNATION: Listed Building grade II*

CONDITION: Fair

OCCUPANCY: Vacant/not in use

PRIORITY CATEGORY: F (E)

OWNER TYPE: Charity (heritage)

LIST ENTRY NUMBER: 1057092 Former twine works, now store and workshop. Late C19 with C20 alterations and extensions. Historic England grant-aided urgent repairs have been undertaken and supporting scaffolding has been erected. In 2011 the lease was taken over by the Coker Rope and Sail Trust which has undertaken structural repairs. An application has been made this year (2016) to the Heritage Lottery Fund, for a scheme to develop the site.

Contact: Annie Evans 0117 975 1308



© Historic England

SITE NAME: White Horse Hotel, 4, High Street, Wincanton DESIGNATION: Listed Building grade II*, CA CONDITION: OCCUPANCY: Vacant/not in use PRIORITY CATEGORY: C (New entry) OWNER TYPE: Commercial company LIST ENTRY NUMBER: 1274102

Inn dated 1733. By Nathaniel Ireson in free baroque style. Local stone cut and squared with painted ashlar dressings; plain clay tile roof behind parapet, simple gables; brick end chimney stacks. Three-storey and three bays to road. Early cross-wing, also second cross-wing with columns that may relate to use as an inn. Early C20 dance hall at the rear. Building in poor condition with façade parting from roof, and floors decayed.

Contact: Annie Evans 0117 975 1308



© Historic England

SITE NAME: Church of St Andrew, Aller DESIGNATION: Listed Place of Worship grade II* CONDITION: Poor PRIORITY CATEGORY: C (C) OWNER TYPE: Religious organisation LIST ENTRY NUMBER: 1227327

Small church of Saxon origin with C12/C13 and C15 additions and major restoration 1861-1862 by H John Norton. Repair of the tower stonework under the joint Historic England and Heritage Lottery Fund Repair Grant for Places for Worship scheme was completed in 2013 but further work is needed. The church has carried out patch repairs to the nave roof which is suffering from nail sickness and this will need proper repair in the near future. The ceiling is at risk of loss in several areas, and parts have been roped off for safety in the past.

Contact: Annie Evans 0117 975 1308

PRIORITY CATEGORIES

- Immediate risk of further rapid deterioration or loss of fabric; no
- solution agreed. Immediate risk of further rapid deterioration or loss of fabric: solution agreed but not yet implemented.
- Slow decay; no solution agreed.
- Slow decay; solution agreed but not yet implemented.
- Under repair or in fair to good repair, but no user identified; or under threat of vacancy with no obvious new user (applicable only to buildings capable of beneficial
- Repair scheme in progress and (where applicable) end use or user identified; or functionally redundant buildings with new use agreed but not yet implemented.

Last year's priority category is shown in brackets (otherwise, New Entry is noted).

ABBREVIATIONS

A A
17.2
AND DESCRIPTION OF THE PROPERTY OF THE PROPERT
Charles of the Control of the Contro

SITE NAME:	Church of the Holy Trinity, Main Street, Ash
DESIGNATION:	Listed Place of Worship grade II
CONDITION:	Poor
PRIORITY CATEGORY:	C (C)
OWNER TYPE:	Religious organisation
LIST ENTRY NUMBER:	1057286

Parish church built in 1841 by Sampson Kempthorne, chancel added 1887, and tower added 1919. Ham stone cut and squared with ashlar dressings and a Welsh slate roof between coped gables. The coping stones have become dangerous and the tower masonry is in poor condition.

Contact: Annie Evans 0117 975 1308

© Historic England



SITE NAME:	Church of St Mary Magdalene, Church Lane, Barwick
DESIGNATION:	Listed Place of Worship grade II*
CONDITION:	Poor
PRIORITY CATEGORY:	C (C)
OWNER TYPE:	Religious organisation
LIST ENTRY NUMBER:	1057217

Parish church C13 and later. Ham stone roughly squared and coursed, with ashlar dressings; plain clay tiles between coped gables to chancel south aisle and nave, stone slates to south porch. Chancel is an 1885 rebuild incorporating earlier fragments. The tower roof is in poor condition, the bell frame needs work undertaken and the nave and aisle roofs are also in poor condition.

Contact: Annie Evans 0117 975 1308

© Historic England

© Historic England



SITE NAME:	Church of St Nicholas, Bratton Seymour
DESIGNATION:	Listed Place of Worship grade II*
CONDITION:	Very bad
PRIORITY CATEGORY:	A (A)
OWNER TYPE:	Religious organisation
LIST ENTRY NUMBER:	1177220

Parish church with C13 origins. Two-cell plan, of two-bay chancel and three-bay nave, with west tower and south porch, and small north-east vestry. High level stonework needs repairing urgently. Interior poor with ceilings at risk of falling and some plaster already having fallen.

Contact: Annie Evans 0117 975 1308

Church of St John the Baptist, Charcroft Hill, Brewham
Listed Place of Worship grade II*
Poor
C (C)
Religious organisation
1056463

Parish church reputed to date from the C13 with much C19 rebuilding. The tower is inhabited by birds making inspection difficult. The church has suffered from heritage crime previously and the roofs are generally in need of repair. The rainwater goods are in poor condition.

Contact: Annie Evans 0117 975 1308

© Historic England



© Historic England

SITE NAME:	Church of St Mary, West Charlton, Charlton Mackrell
DESIGNATION:	Listed Place of Worship grade II*, CA
CONDITION:	Poor
PRIORITY CATEGORY:	C (C)
OWNER TYPE:	Religious organisation
LIST ENTRY NUMBER:	1056728

Parish church. C13 origins, but restored in 1792 to 1794 and in 1847. Local lias stone cut and squared, with Ham stone ashlar dressings. Stone slate roof between coped gables. Signs in the churchyard warning of the danger of slipping roof slates. All roofs need recovering as the fixings have rusted and the stone tiles are laminating.

Contact: Annie Evans 0117 975 1308

PRIORITY CATEGORIES

- Immediate risk of further rapid deterioration or loss of fabric; no
- solution agreed. Immediate risk of further rapid deterioration or loss of fabric; solution agreed but not yet implemented.
- Slow decay; no solution agreed.
- Under repair or in fair to good repair, but no user identified; or under threat of vacancy with no obvious new user (applicable only to buildings capable of beneficial
- Repair scheme in progress and (where applicable) end use or user identified; or functionally redundant buildings with new use agreed but not yet implemented.

Last year's priority category is shown in brackets (otherwise. New Entry is noted).

ABBREVIATIONS



on a service of
© Historic England

SITE NAME:	Church Without Dedication, High Ham
DESIGNATION:	Listed Place of Worship grade I
CONDITION:	Poor
PRIORITY CATEGORY:	C (C)
OWNER TYPE:	Religious organisation
LIST ENTRY NUMBER:	1346080

1346080

Parish church, formerly private chapel to manor. On site of earlier church, started early C17, damaged in Civil War, completed in 1690. Local lias stone cut and squared, Ham stone dressings; Welsh slate roofs, coped gables behind castellated parapets. In a Gothic Revival style. East side of the tower has been repointed but there is still repair work needed to stonework in poor condition. Parapet unstable. Nave re-roofed c1999 but chancel roof poor. The tower roof will need re-covering in the near future.

Contact: Annie Evans 0117 975 1308



© Historic England

SITE NAME:	Church of St George, Church Street, Hinton St. George
DESIGNATION:	Listed Place of Worship grade I, CA
CONDITION:	Poor
PRIORITY CATEGORY:	D (New entry)
OWNER TYPE:	Religious organisation
LIST ENTRY NUMBER:	1056124

Parish church. Dates from C13. Fine Perpendicular style. Consists of nave, chancel, south aisles, south porch, west tower, and monuments in the Poulett Chapel, which have recently been conserved. Tower built 1485-95 with four stages with battlemented parapet with quatrefoil panels below merlons. The high level stonework of the tower and its vice are in poor condition, made vulnerable by the bedding of the stonework and some embedded ironwork. Heritage Lottery Fund grant for Places of Worship offered in 2015. Works due to commence in autumn 2016.

Contact: Sarah Ball 0117 975 0666



SITE NAME:	Church of All Saints, Isle Brewers
DESIGNATION:	Listed Place of Worship grade II
CONDITION:	Poor
PRIORITY CATEGORY:	A (C)
OWNER TYPE:	Religious organisation
LIST ENTRY NUMBER:	1263514

Parish church built 1861 by CE Giles. Built of lias stone with Ham stone dressings. The roof tiling is poor and the ceiling (which appears to be plastered directly onto the underside of the rafters) is falling in so that the whole of the interior of the nave is netted. A couple of the windows are in need of repair. The stair tower has severe fracturing.

Contact: Annie Evans 0117 975 1308



© Historic England

© Historic England

SITE NAME:	Church of St Martin, Church Lane, North Perrott
DESIGNATION:	Listed Place of Worship grade I, CA
CONDITION:	Very bad
PRIORITY CATEGORY:	B (B)
OWNER TYPE:	Religious organisation
LIST ENTRY NUMBER:	1056879

This church has had tarpaulins on the roof for the past two years. The congregation has undertaken significant fundraising and a scheme is in place to repair the roofs with a substitute material. The congregation has applied for the second stage of their Heritage Lottery fund bid and it is hoped that work will be able to start on site in 2016. This building has been a victim of heritage crime.

Contact: Annie Evans 0117 975 1308



© Historic England

SITE NAME:	Church of St Mary the Virgin, Stoke Sub Hamdon
DESIGNATION:	Listed Place of Worship grade I, CA
CONDITION:	Poor
PRIORITY CATEGORY:	D (C)
OWNER TYPE:	Religious organisation

1260420

Parish church of mainly C12 and C13 with later additions. Water ingress problems leading to damp as evidenced by the algal growth on the north and south side of the nave (and in the porch). Vegetation needs clearing from between the coping stones and roof slates. Rainwater goods in need of repair. The congregation has been awarded a Listed Places of Worship Roof Repair grant and hopes to start the repairs in October 2016.

Contact: Annie Evans 0117 975 1308

PRIORITY CATEGORIES

- Immediate risk of further rapid deterioration or loss of fabric; no
- solution agreed. Immediate risk of further rapid deterioration or loss of fabric: solution agreed but not yet implemented.
- Slow decay; no solution agreed.

LIST ENTRY NUMBER:

- Under repair or in fair to good repair, but no user identified; or under threat of vacancy with no obvious new user (applicable only to buildings capable of beneficial
- Repair scheme in progress and (where applicable) end use or user identified; or functionally redundant buildings with new use agreed but not yet implemented.

Last year's priority category is shown in brackets (otherwise. New Entry is noted).

I PA ΝP RPG



© Historic England

ITE NAME:	 St Martin of eet, West C	
	 6) 4 / 1 .	

Listed Place of Worship grade DESIGNATION: II*, CA

CONDITION: Poor PRIORITY CATEGORY: A (A)

OWNER TYPE: Religious organisation

LIST ENTRY NUMBER: 1345829

LIST ENTRY NUMBER:

C13 or C14 origins, mostly rebuilt in 1863-64. The church itself is well used, however recent failure of the nave roof and water ingress through the chancel roof are causing significant damage. A Heritage Lottery Fund grant for Places of Worship was offered in 2016; it is anticipated that repairs will commence in 2017.

Contact: Sarah Ball 0117 975 0666

PE	1

SITE NAME:	Church of St Stephen, Church Street, Winsham
DESIGNATION:	Listed Place of Worship grade II*, CA
CONDITION:	Poor
PRIORITY CATEGORY:	C (C)
OWNER TYPE:	Religious organisation

1177765

Parish church dating from C13 with C15 chancel, tower, nave and south porch. The church was substantially restored in the late C19. Slate roofs of the nave and associated stonework were repaired in 2009 under a repair grant from Historic England and the Heritage Lottery Fund. Central three-stage tower, of calcareous grit stone and Ham stone parapets, is in poor condition including corrosion of extension surface cramps. The tower roof is also in poor condition.

Contact: Sarah Ball 0117 975 0666

SITE NAME:	Low Ham Roma	n villa, High Ham		
DESIGNATION:	Scheduled Monument		LIST ENTRY NUMBER:	1006192
CONDITION:	Generally unsatis problems	Generally unsatisfactory with major localised problems		Stable
PRINCIPAL VULNERABILITY:	Animal burrowin	g - extensive	NEW ENTRY?:	No
OWNER TYPE:	Commercial com	npany	CONTACT:	Alessandra Perrone 0117 975 1345
SITE NAME:	Northover Hous	se, late Roman cemetery, Ilchester		
DESIGNATION:	Scheduled Monu	ment, CA	LIST ENTRY NUMBER:	1006128
CONDITION:	Generally unsatis problems	factory with major localised	TREND:	Stable
PRINCIPAL VULNERABILITY:	Scrub/tree grow	Scrub/tree growth		No
OWNER TYPE:	9		CONTACT:	Annie Evans 0117 975 1308
SITE NAME:	Large multivallate hillfort and associated earthwork		s at South Cadbury	y, South Cadbury
DESIGNATION:	Scheduled Monu	Scheduled Monument, part in CA		1011980
CONDITION:	Generally satisfac	Generally satisfactory but with significant localised problems		Stable
PRINCIPAL VULNERABILITY:	Scrub/tree grow	Scrub/tree growth		No
OWNER TYPE:	Private	Private		Alessandra Perrone 0117 975 1345
	SITE NAME:	Redlynch Park, Bruton / Shepton Montague	Redlynch is a larg	ncipal seat of the Earls of Ilchester, ge landscape park near Wincanton. The
	DESIGNATION:	Registered Park and Garden grade II, 10 LBs	are now in multi parkland planting	gone and the stables and ancillary buildings ple ownership. The majority of the g has disappeared, boundary walls and
	CONDITION:	Generally unsatisfactory with major localised problems	estate railings are generally in poor condition. There a also on-going development pressures. An C18 Gothic gatehouse, The Towers, was repaired in 2012 and is n	
	VULNERABILITY:	Medium	longer at risk, an	d sections of the park wall have been
	TREND:	Stable	repaired with Natural England Higher Level Stewardsl grant aid.	
© Historic England	NEW ENTRY?:	No	-	



© Historic England

NEW ENTRY?: OWNER TYPE: Private, multiple owners LIST ENTRY NUMBER: 1000420

Contact: Kim Auston 0117 975 0696

PRIORITY CATEGORIES

- Immediate risk of further rapid deterioration or loss of fabric; no
- solution agreed. Immediate risk of further rapid deterioration or loss of fabric; solution agreed but not yet implemented.
- C Slow decay; no solution agreed.
- Slow decay; solution agreed but F not yet implemented.
- Under repair or in fair to good repair, but no user identified; or under threat of vacancy with no obvious new user (applicable only to buildings capable of beneficial
- Repair scheme in progress and (where applicable) end use or user identified; or functionally redundant buildings with new use agreed but not yet implemented.

Last year's priority category is shown in brackets (otherwise,

New Entry is noted).

Conservation Area Listed Building Local Planning Authority National Park LPA ΝP Registered Park and Garden Scheduled Monument RPG Unitary Authority World Heritage Site

ABBREVIATIONS

LIST ENTRY NUMBER:



© Historic England

SITE NAME:	Cricket House, Cricket St. Thomas / Winsham
DESIGNATION:	Registered Park and Garden grade II*, 8 LBs
CONDITION:	Generally satisfactory but with significant localised problems
VULNERABILITY:	Medium
TREND:	Stable
NEW ENTRY?:	No
OWNER TYPE:	Mixed, multiple owners

1001142

C18 landscape park and pleasure grounds surrounding listed mansion, partly by Sir John Soane. Pressure for development from a large hotel and from farm diversification into the leisure market. However, parts of the park have been restored through Natural England's Environmental Stewardship scheme.

Contact: Kim Auston 0117 975 0696

SITE NAME:	Misterton		
DESIGNATION:	Conservation Area, 9 LBs	NEW ENTRY?:	No
CONDITION:	Poor	TREND:	Deteriorating
VULNERABILITY:	Medium	CONTACT:	Greg Venn (LPA) 01935 462595

Lydeard

TAUNTON DEANE



SITE NAME:	Sandhill Park, Bishop's
DESIGNATION:	Listed Building grade II*
CONDITION:	Fair
OCCUPANCY:	Vacant/not in use
PRIORITY CATEGORY:	F (B)
OWNER TYPE:	Private
LIST ENTRY NUMBER:	1295317

Country house c1720. A fire in 2011 caused serious damage to the roof structure and top floor. The building has now been scaffolded with a temporary roof structure while discussions on its repair continue. Four men were convicted of arson at Sandhill in February 2013. Planning permission has been granted for enabling development, now complete. Consent has been given for conversion of the ancillary buildings and the addition of a new roof - this work is substantially underway. Pre-application discussion is underway in relation to the principal building.

Contact: Simon Robertshaw 0117 975 0742



© Historic England

© Historic England

SITE NAME:	Gatehouse at Cothelstone Manor, Cothelstone
DESIGNATION:	Listed Building grade I, RPG grade II, CA
CONDITION:	Poor
OCCUPANCY:	N/A
PRIORITY CATEGORY:	D (D)
OWNER TYPE:	Private

1059192

Contact: Jacqueline Martinez 0117 975 2232

A mid C16 gatehouse. Part of a much larger estate. Consent has been granted for use as holiday let with associated repairs, but this has not been implemented.



© Historic England

SITE NAME:	Cloth finishing works at Tone Mills, north range, Wellington
DESIGNATION:	Listed Building grade II*
CONDITION:	Poor
OCCUPANCY:	N/A
PRIORITY CATEGORY:	B (New entry)
OWNER TYPE:	Private

1271246

A near-complete example of a C19 cloth dyeing and finishing works which developed between c1830 and c1920. The council and Historic England are actively engaged in trying to find a solution to reintroduce a commercial business onto the premises. The site has suffered from vandalism on multiple occasions during the

last five years.

Contact: Simon Robertshaw 0117 975 0742

PRIORITY CATEGORIES

- Immediate risk of further rapid deterioration or loss of fabric; no
- solution agreed. Immediate risk of further rapid deterioration or loss of fabric; solution agreed but not yet implemented.
- Slow decay; no solution agreed.
- Slow decay; solution agreed but F not yet implemented.

LIST ENTRY NUMBER:

LIST ENTRY NUMBER:

- Under repair or in fair to good repair, but no user identified; or under threat of vacancy with no obvious new user (applicable only to buildings capable of beneficial
- Repair scheme in progress and (where applicable) end use or user identified; or functionally redundant buildings with new use agreed but not yet implemented.

Last year's priority category is shown in brackets (otherwise, New Entry is noted).

LIST ENTRY NUMBER:



© Historic	England
------------	---------

SITE NAME:	Tonedale Mills (west complex), Wellington
DESIGNATION:	Listed Building grade II*
CONDITION:	Poor
OCCUPANCY:	Part occupied/part in use
PRIORITY CATEGORY:	B (A)
OWNER TYPE:	Private

1051987

Western complex of an integrated multi-component wool textile factory, now largely disused. Consent granted for mixed use redevelopment of the complex. Works halted on site in 2008 and owners went into receivership leaving some buildings in a very vulnerable condition. Site has been sold. Discussions are on-going with the owners who have recently submitted an application for the variation of conditions. An inspection was undertaken in January this year.

Contact: Simon Robertshaw 0117 975 0742

1	

© Historic England Archive

SITE NAME:	Wellington Monument, Wellington Without
DESIGNATION:	Listed Building grade II*
CONDITION:	Very bad
OCCUPANCY:	Vacant/not in use
PRIORITY CATEGORY:	B (New entry)
OWNER TYPE:	Charity (heritage)
LIST ENTRY NUMBER:	1060281

 $53.34 \, \text{metre} \, (175 \, \text{feet}) \, \text{high triangular tower designed to}$ commemorate the Duke of Wellington's victory at the Battle of Waterloo. Construction began in 1817; money ran out and a cheaper revised design was then followed, completed in 1854. The stonework has extensive cracking, and there have been successive repair campaigns over generations. The National Trust has owned it since 1934, but closed the monument to the public in 2007, due to safety concerns and in 2016 is completing a programme of work to understand its problems and to devise a strategy for its repair.

Contact: Annie Evans 0117 975 1308



© Historic England

SITE NAME:	Church of St John, Park Street, Taunton
DESIGNATION:	Listed Place of Worship grade I, CA
CONDITION:	Poor
PRIORITY CATEGORY:	C (C)
OWNER TYPE:	Religious organisation

1059951

1858-63, by George Gilbert Scott. Chancel, nave, north and south aisles; north chapel; south porch and choir vestries at the north-east. Prominent tower and spire with polychrome banded decoration, and figures of the apostles in tabernacles masking the broaches. The congregation has been developing plans for the interior to make the church accessible to a wider range of people. The roofs are also aging and in need of work, and the high level stonework is potentially fragile.

Contact: Annie Evans 0117 975 1308



© Historic England

SITE NAME:	Church of St Augustine, West Monkton
DESIGNATION:	Listed Place of Worship grade I, CA
CONDITION:	Poor
PRIORITY CATEGORY:	F (D)
OWNER TYPE:	Religious organisation
LIST ENTRY NUMBER:	1060422

Large parish church dates from the C13 and consists of a nave with mid C15 clerestoried roof, chancel, north aisle with 1820 vestry added, south aisles with chapel, south porch and C14 west tower with vice stair. Built of red sandstone random rubble with Ham stone dressings and quoins. The nave, chancel and vestry roofs are slated with eaves gutters and coped verges. The south aisle roof is covered with corrugated iron which is in very poor condition. Repairs being carried out in 2016 with a Heritage Lottery Fund Grant for Places of Worship.

Contact: Sarah Ball 0117 975 0666

SITE NAME:	The Castles, Bathealton		
DESIGNATION:	Scheduled Monument	LIST ENTRY NUMBER:	1019150
CONDITION:	Generally satisfactory but with significant localised problems	TREND:	Declining
PRINCIPAL VULNERABILITY:	Scrub/tree growth	NEW ENTRY?:	No
OWNER TYPE:	Private, multiple owners	CONTACT:	Charlotte Russell 01271 831505
SITE NAME:	Two crosses in St Mary's churchyard, Bishop's Lyde	ard	
SITE NAME: DESIGNATION:	Two crosses in St Mary's churchyard, Bishop's Lyde Scheduled Monument, 2 LBs, CA	ard LIST ENTRY NUMBER:	1016708
	· · ·		1016708 Declining
DESIGNATION:	Scheduled Monument, 2 LBs, CA Generally unsatisfactory with major localised	LIST ENTRY NUMBER:	

PRIORITY CATEGORIES

- Immediate risk of further rapid deterioration or loss of fabric; no
- solution agreed. Immediate risk of further rapid deterioration or loss of fabric; solution agreed but not yet implemented.
- Slow decay; no solution agreed.
- Under repair or in fair to good repair, but no user identified; or under threat of vacancy with no obvious new user (applicable only to buildings capable of beneficial
- Repair scheme in progress and (where applicable) end use or user identified; or functionally redundant buildings with new use agreed but not yet implemented.

Last year's priority category is shown in brackets (otherwise. New Entry is noted).

SITE NAME:	Bowl barrow and folly ruins on Cothelstone Hill, I	kilometre north ea	ast of St Agnes' Well, Cothelstone
DESIGNATION:	Scheduled Monument	LIST ENTRY NUMBER:	1015086
CONDITION:	Generally satisfactory but with significant localised problems	TREND:	Declining
PRINCIPAL VULNERABILITY:	Metal detecting - unlicensed	NEW ENTRY?:	No
OWNER TYPE:	Local authority	CONTACT:	Charlotte Russell 01271 831505
SITE NAME:	Bowl barrow at the west end of Cothelstone Hill,	825 metres NNE o	f St Agnes' Well, Cothelstone
DESIGNATION:	Scheduled Monument	LIST ENTRY NUMBER:	1015085
CONDITION:	Generally satisfactory but with significant localised problems	TREND:	Declining
PRINCIPAL VULNERABILITY:	Metal detecting - unlicensed	NEW ENTRY?:	No
OWNER TYPE:	Local authority	CONTACT:	Charlotte Russell 01271 831505
SITE NAME:	Bowl barrow on Cothelstone Hill, 885 metres NN	IE of St Agnes' Well	, Cothelstone
DESIGNATION:	Scheduled Monument	LIST ENTRY NUMBER:	1015950
CONDITION:	Generally satisfactory but with significant localised problems	TREND:	Declining
PRINCIPAL VULNERABILITY:	Metal detecting - unlicensed	NEW ENTRY?:	No
OWNER TYPE:	Local authority	CONTACT:	Charlotte Russell 01271 831505
SITE NAME:	Bowl barrow on Cothelstone Hill, 1,070 metres no	orth east of St Agne	es' Well, Cothelstone
DESIGNATION:	Scheduled Monument	LIST ENTRY NUMBER:	1015087
CONDITION:	Generally satisfactory but with significant localised problems	TREND:	Declining
PRINCIPAL VULNERABILITY:	Metal detecting - unlicensed	NEW ENTRY?:	No
OWNER TYPE:	Local authority	CONTACT:	Charlotte Russell 01271 831505
SITE NAME:	Castle Neroche: a motte and bailey castle and earl St. Mary	ier defences above	Castle Plantation, Curland / Bucklan
DESIGNATION:	Scheduled Monument	LIST ENTRY NUMBER:	1008252
CONDITION:	Generally unsatisfactory with major localised problems	TREND:	Declining
PRINCIPAL VULNERABILITY:	Scrub/tree growth	NEW ENTRY?:	Yes
OWNER TYPE:	Government or agency	CONTACT:	Charlotte Russell 01271 831505
SITE NAME:	Norton Camp large univallate hillfort, Norton Fitz	warren	
DESIGNATION:	Scheduled Monument	LIST ENTRY NUMBER:	1008467
CONDITION:	Extensive significant problems	TREND:	Stable
PRINCIPAL VULNERABILITY:	Arable ploughing	NEW ENTRY?:	No
OWNER TYPE:	Mixed, multiple owners	CONTACT:	Charlotte Russell 01271 831505
SITE NAME:	Poundisford Park Pale, Pitminster / Trull		
DESIGNATION:	Scheduled Monument, LB grade II, part in RPG grade II	LIST ENTRY NUMBER:	1002957
CONDITION:	Generally satisfactory but with significant localised problems	TREND:	Declining
PRINCIPAL VULNERABILITY:	Scrub/tree growth	NEW ENTRY?:	No
OVA/A JED TVDE	Mi	CONTACT:	Charlotte Russell 01271 831505
OWNER TYPE:	Mixed, multiple owners	continer.	Charlotte Russell 012/1 631303

- Immediate risk of further rapid deterioration or loss of fabric; no
- solution agreed.
 Immediate risk of further rapid deterioration or loss of fabric; solution agreed but not yet implemented.
- C Slow decay; no solution agreed.
- D Slow decay; solution agreed but F not yet implemented.

 E Under repair or in fair to good repair, but no user identified; or under threat of vacancy with no obvious new user (applicable only to buildings capable of beneficial use) use).

Repair scheme in progress and (where applicable) end use or user identified; or functionally redundant buildings with new use agreed but not yet implemented.

NOTE Last year's priority category is shown in brackets (otherwise, New Entry is noted).

ABBREVIATIONS

SITE NAME:	Camp south of Manor Farm, Wiveliscombe		
DESIGNATION:	Scheduled Monument	LIST ENTRY NUMBER:	1006167
CONDITION:	Extensive significant problems	TREND:	Declining
PRINCIPAL VULNERABILITY:	Arable ploughing	NEW ENTRY?:	No
OWNER TYPE:	Commercial company	CONTACT:	Charlotte Russell 01271 831505

WEST SOMERSET



© Historic England

SITE NAME:	Remains of Chantry at Kilve, Sea Lane, Kilve
DESIGNATION:	Scheduled Monument and Listed Building grade II*
CONDITION:	Very bad
OCCUPANCY:	N/A
PRIORITY CATEGORY:	B (B)
	_

OWNER TYPE: Private LIST ENTRY NUMBER: 1002960 and 1345688

Early C14, with later medieval additions. Formerly believed to be remains of collegiate dwelling of chantry priests. A Historic England survey has shown that the ruins are part of an important manorial complex. Historic England-funded emergency repairs were undertaken in 2010 and 2011. Historic England funded a conservation plan and further works in 2013 and again in 2014. Ongoing talks between Historic England and the owner are positive and further jointly funded consolidation works have been undertaken in 2015. Structural movement in one gable, which is propped, remains to be addressed.

Contact: Annie Evans 0117 975 1308

SITE NAME: Barrow and cairn cemetery on Black Hill, 490 metres north west of Crowcombe Park Gate, Holford LIST ENTRY NUMBER: DESIGNATION: Scheduled Monument 1019381 Generally satisfactory but with significant localised TREND: CONDITION: Declining problems PRINCIPAL VUI NERABILITY NEW ENTRY? Vehicle damage/erosion - moderate Nο OWNER TYPE: CONTACT: Charlotte Russell 01271 831505 SITE NAME: Dowsborough hillfort and associated round barrow, Holford DESIGNATION: Scheduled Monument LIST ENTRY NUMBER: 1010494 Generally satisfactory but with significant localised CONDITION: TREND: Declining problems PRINCIPAL VULNERABILITY: NEW ENTRY?: Νo Vehicle damage/erosion - moderate OWNER TYPE: CONTACT: Charlotte Russell 01271 831505 Private SITE NAME: Entrenchment on Heydon Hill, Huish Champflower LIST ENTRY NUMBER: 1006173 DESIGNATION: Scheduled Monument Generally satisfactory but with significant localised CONDITION: TREND: Declining problems PRINCIPAL VULNERABILITY: NEW ENTRY? Vehicle damage/erosion - moderate Yes OWNER TYPE: CONTACT: Charlotte Russell 01271 831505 Private SITE NAME: Four medieval fish weirs 500 metres east of the Harbour, Minehead DESIGNATION: LIST ENTRY NUMBER: Scheduled Monument 1020017 Generally satisfactory but with significant localised CONDITION: TREND: Declining problems PRINCIPAL VULNERABILITY: NEW ENTRY?: **Vandalism** No CONTACT: OWNER TYPE Private Charlotte Russell 01271 831505

PRIORITY CATEGORIES

- Immediate risk of further rapid deterioration or loss of fabric; no
- solution agreed. Immediate risk of further rapid deterioration or loss of fabric; solution agreed but not yet implemented.
- Slow decay; no solution agreed.
- Slow decay; solution agreed but not yet implemented.
- Under repair or in fair to good repair, but no user identified; or under threat of vacancy with no obvious new user (applicable only to buildings capable of beneficial
- Repair scheme in progress and (where applicable) end use or user identified; or functionally redundant buildings with new use agreed but not yet implemented.

Last year's priority category is shown in brackets (otherwise. New Entry is noted).

ABBREVIATIONS Conservation Area Listed Building Local Planning Authority National Park I PA ΝP RPG Registered Park and Garden Scheduled Monument

Unitary Authority World Heritage Site

SITE NAME:	Stringston churchyard cross, Stringston				
DESIGNATION:	Scheduled Monument, 2 LBs		LIST ENTRY NUMBER:	1006171	
CONDITION:	Generally satisfactory but with significant localised problems		TREND:	Declining	
PRINCIPAL VULNERABILITY:	Deterioration - ir	need of management	NEW ENTRY?:	No	
OWNER TYPE:	Religious organisa	ation	CONTACT:	Charlotte Russell 01271 831505	
SITE NAME:	Round barrow cemetery at Battle Gore immediately west of North Road, Williton			oad, Williton	
DESIGNATION:	Scheduled Monur	Scheduled Monument		1019032	
CONDITION:	Generally unsatisfactory with major localised problems		TREND:	Declining	
PRINCIPAL VULNERABILITY:	Arable clipping		NEW ENTRY?:	No	
OWNER TYPE:	Private		CONTACT:	Charlotte Russell 01271 831505	
SITE NAME:		St Audries (House), West Quantoxhead	mansion, togethe	gardens and pleasure grounds, surrounding a C19 sion, together with parkland developed from the mic	
	DESIGNATION:	Registered Park and Garden grade II, 16 LBs	C18 and improved in the mid-C19. St Audries has had a succession of institutional uses; derelict former school buildings remain in the walled garden. The parkland is mostly under cultivation and few parkland trees survive. Audries house and gardens are in use as a wedding venu		
	CONDITION:	Generally unsatisfactory with major localised problems			
	VULNERABILITY:	Medium			
	TREND: Stable NEW ENTRY?: No				
	OWNER TYPE:	Mixed, multiple owners			
	LIST ENTRY NUMBER: 100		Contact: Kim Au	ston 0117 975 0696	

SOUTH GLOUCESTERSHIRE (UA)



© Historic England Archive

SITE NAME:	Monument to Lord Robert Edward Somerset, Hawkesbury
DESIGNATION:	Listed Building grade II*, CA
CONDITION:	Poor
OCCUPANCY:	N/A
PRIORITY CATEGORY:	C (C)
OWNER TYPE:	Private

LIST ENTRY NUMBER: | 1320834

A tall tapering stone tower ashlar monument by Lewis Vulliamy dated 1846. Repairs needed at high-level to cast iron balcony and stonework.

Contact: Sarah Ball 0117 975 0666



© Historic England

SITE NAME:	Ragged Castle or Keeper's Lodge, Badminton Park, Hawkesbury
DESIGNATION:	Listed Building grade II*, RPG grade I
CONDITION:	Poor
OCCUPANCY:	Vacant/not in use
PRIORITY CATEGORY:	C (C)
OWNER TYPE:	Private
LIST ENTRY NUMBER:	1156209

Folly Castle. Set on a motte at end of a main drive from Badminton House, c1750 by Thomas Wright of Durham. Largely hidden by trees. Shell of structure is in poor condition. Interior has been lost. The council is in discussion with the owners regarding the repair and stabilisation of the walls. There has been clearance of vegetation on and around the structure.

Contact: Sarah Ball 0117 975 0666

PRIORITY CATEGORIES

- A Immediate risk of further rapid deterioration or loss of fabric; no solution agreed.
- solution agreed.

 B Immediate risk of further rapid deterioration or loss of fabric; solution agreed but not yet implemented.
- C Slow decay; no solution agreed.
- D Slow decay; solution agreed but F not yet implemented.
- E Under repair or in fair to good repair, but no user identified; or under threat of vacancy with no obvious new user (applicable only to buildings capable of beneficial use).
- Repair scheme in progress and (where applicable) end use or user identified; or functionally redundant buildings with new use agreed but not yet implemented.

Last year's priority category is shown in brackets (otherwise, New Entry is noted).

ABBREVIATIONS CA Conservation Area LB Listed Building LPA Local Planning Authority NP National Park

RPG Registered Park and Garden
SM Scheduled Monument
UA Unitary Authority
WHS World Heritage Site

LIST ENTRY NUMBER:



© Historic England Archive

SITE NAME:	Whitfield Tabernacle, Park Road, Kingswood
DESIGNATION:	Listed Building grade I, CA
CONDITION:	Very bad
OCCUPANCY:	Vacant/not in use
PRIORITY CATEGORY:	A (A)
OWNER TYPE:	Private

1116201

Former chapel, built in 1741. The building has been redundant for many years and a fire has placed the building in an even more vulnerable position. The owners withdrew their application for redevelopment of the site in 2012. In 2013 Historic England funded an Options Appraisal and South Gloucestershire Council have served an Urgent Works Notice and undertook emergency repairs and consolidation work in 2013-14. Discussions between the Local Authority and the owners to establish a sustainable and viable long term strategy for the site are on-going in

Contact: Annie Evans 0117 975 1308



© Historic England

SITE NAME:	Brandy Bottom Colliery, Pucklechurch
DESIGNATION:	Scheduled Monument
CONDITION:	Very bad
OCCUPANCY:	N/A
PRIORITY CATEGORY:	D (D)
OWNER TYPE:	Commercial company

1019400

A former C19 steam-powered colliery built on the site of C18 colliery. The Avon Industrial Buildings Trust have taken on the site and run regular work parties. They have undertaken vegetation clearance and minor repairs to stabilise the structures. Historic England grant aided repairs over the last year have included the chimney and the structures around the base of the chimney. A Heritage Partnership Agreement document forms the basis of an ongoing programme of repair and research.

Contact: Melanie Barge 0117 9751300



© Historic England

SITE NAME:	Coach House and stables north east of Oxwick Farmhouse, Oxwick Lane, Yate, Wickwar
DESIGNATION:	Listed Building grade II*
CONDITION:	Very bad
OCCUPANCY:	N/A
PRIORITY CATEGORY:	D (D)
OWNER TYPE:	Private

1312305

Coach house and stables, built 1722 in a mannered provincial baroque. The building is under a temporary roof. A planning application was approved in 2011, but repairs are yet to begin. More recently a separate application was made for a wind turbine. This was approved on the basis that the revenue generated from it should assist in funding the repairs to both listed properties on the site. The turbine development has now been implemented, but the main farmhouse will be repaired first.

Contact: Simon Ramsden 0117 975 0676



© Historic England

SITE NAME:	Oxwick Farmhouse, Oxwick Lane, Yate, Wickwar
DESIGNATION:	Listed Building grade II*
CONDITION:	Poor
OCCUPANCY:	Part occupied/part in use
PRIORITY CATEGORY:	C (C)
OWNER TYPE:	Private

Farmhouse dated 1722, in flamboyant artisan mannerist/baroque style. Part occupied. Vacant part has serious decay of floor structures and in areas is unsafe, but emergency repairs have been implemented. Discussions over full repair are on-going. Some enabling development has been permitted in the form of renewable energy.

LIST ENTRY NUMBER:

1321124

Contact: Simon Ramsden 0117 975 0676



© Historic England

SITE NAME:	Parish Church of St Andrew, Church Lane, Cromhall
DESIGNATION:	Listed Place of Worship grade I
CONDITION:	Poor
PRIORITY CATEGORY:	A (A)
OWNER TYPE:	Religious organisation
LIST ENTRY NUMBER:	1114974

Parish church. C12, rebuilt in C13/C14 and altered C15; restored 1852. Nave; north tower; south aisle and south porch; chancel. Rubble with freestone dressings; stone slate roof with coped raised verges, slate to the nave. The sandstone slates have slipped or are missing. The rainwater system is rusted and leaking. There is structural cracking over the south aisle east window and over the west window.

Contact: Chris Miners 0117 975 1308

PRIORITY CATEGORIES

- Immediate risk of further rapid deterioration or loss of fabric; no
- solution agreed. Immediate risk of further rapid deterioration or loss of fabric: solution agreed but not yet implemented.
- Slow decay; no solution agreed.
- Slow decay; solution agreed but F not yet implemented.
- Under repair or in fair to good repair, but no user identified; or under threat of vacancy with no obvious new user (applicable only to buildings capable of beneficial
- Repair scheme in progress and (where applicable) end use or user identified; or functionally redundant buildings with new use agreed but not yet implemented.

Last year's priority category is shown in brackets (otherwise. New Entry is noted).

LIST ENTRY NUMBER:

LIST ENTRY NUMBER:

Low

	SITE NAME:	Tortworth Court, Cromhall / Tortworth	renowned arbor	ian house and grounds, including nationally etum. House now a hotel and a significant
OWNER TYPE:	Private		CONTACT:	Alessandra Perrone 0117 975 1345
PRINCIPAL VULNERABILITY:	Animal burrowing - moderate		NEW ENTRY?:	No
CONDITION:	Extensive significant problems		TREND:	Declining
DESIGNATION:	Scheduled Monument, CA		LIST ENTRY NUMBER:	1004521
SITE NAME:	Round barrow on Barrow Hill, Bitton			
		a Parmanu Lill Pietan		



© Historic England

SITE NAME:	Tortworth Court, Cromhall / Tortworth
DESIGNATION:	Registered Park and Garden grade II*, 7 LBs, part in SM
CONDITION:	Generally unsatisfactory with major localised problems
VULNERABILITY:	High
TREND:	Unknown
NEW ENTRY?:	No
OWNER TYPE:	Mixed, multiple owners

1000394

Important Victorian house and grounds, including nationally renowned arboretum. House now a hotel and a significant portion of the grounds has been built over to form Leyhill Open Prison. Large walled garden recently sold with proposals for redevelopment, including light industrial use. The arboretum is neglected and there has been extensive loss of parkland trees. The registered park is in multiple ownership and the historic entity suffers from a lack of holistic management. In 2015 Historic England gave a grant for a Conservation Management Plan for part of the registered park.

Contact: Kim Auston 0117 975 0696



© Historic England

SITE NAME:	Stoke Park, Stoke Gifford
DESIGNATION:	Registered Park and Garden grade II, 11 LBs, SM, part in CA
CONDITION:	Generally unsatisfactory with major localised problems
VULNERABILITY:	Medium
TREND:	Stable
NEW ENTRY?:	No
OWNER TYPE:	Mixed, multiple owners

1000129

Mid-C18 park laid out around crenelated Dower House. The park is in a dramatic location on a hill overlooking the city of Bristol and is embellished by monuments and eye-catchers. Now bisected by the M32 motorway. Setting compromised by dense residential development. Park under pressure from heavy and occasionally anti-social use, particularly affecting park structures. The majority of the site was transferred to Bristol City Council in 2012. In 2015 the Council successfully applied to Historic England for a grant towards a Conservation Management Plan which should be completed by late 2016.

Contact: Kim Auston 0117 975 0696

Warmley, Siston, Siston / Oldland		
Conservation Area, 9 LBs, RPG grade II, SM	NEW ENTRY?:	No
Very bad	TREND:	Deteriorating
Low	CONTACT:	lan Gething (LPA) 01454 863578
NA((+ C 1 T 1 1		
Whittield Labernacie		
Conservation Area, 3 LBs	NEW ENTRY?:	No
Vamehad	TREND:	Improving
,	Conservation Area, 9 LBs, RPG grade II, SM Very bad Low Whitfield Tabernacle	Conservation Area, 9 LBs, RPG grade II, SM NEW ENTRY?: Very bad TREND: CONTACT: Whitfield Tabernacle Conservation Area, 3 LBs NEW ENTRY?:

CONTACT:

SWINDON (UA)

VULNERABILITY:



SITE NAME:	The Mechanics Institute, Emlyn Square, Swindon
DESIGNATION:	Listed Building grade II*, CA
CONDITION:	Poor
OCCUPANCY:	Vacant/not in use
PRIORITY CATEGORY:	C (C)
OWNER TYPE:	Commercial company

1198947

Mechanics Institute, 1853-5; now vacant. Outstanding example at heart of railway village. The council served an Urgent Works Notice on the owner in 2009 and implemented works in 2010 to secure the building. The shell of the building has been stabilised. The Council has set up a steering group to look at finding a sustainable future for the building.

Ian Gething (LPA) 01454 863578

Contact: Simon Ramsden 0117 975 0676

PRIORITY CATEGORIES

- A Immediate risk of further rapid deterioration or loss of fabric; no
- solution agreed.

 B Immediate risk of further rapid deterioration or loss of fabric; solution agreed but not yet implemented.
- C Slow decay; no solution agreed.
- Slow decay; solution agreed but F not yet implemented.

 F. Under repair or in fair to good.

LIST ENTRY NUMBER:

- Under repair or in fair to good repair, but no user identified; or under threat of vacancy with no obvious new user (applicable only to buildings capable of beneficial use).
- Repair scheme in progress and (where applicable) end use or user identified; or functionally redundant buildings with new use agreed but not yet implemented.

Last year's priority category is shown in brackets (otherwise, New Entry is noted).

ABBREVIATIONS CA Conservation Area s LB Listed Building c, LPA Local Planning Authority NP National Park RPG Registered Park and Garden SM Scheduled Monument UA Unitary Authority WHS World Heritage Site



SITE NAME:	Chain Test House, Rodbourne Road, Swindon
DESIGNATION:	Listed Building grade II*, CA
CONDITION:	Fair
OCCUPANCY:	Part occupied/part in use
PRIORITY CATEGORY:	F (F)
OWNER TYPE:	Commercial company

A rare example of a railway chain testing house, 1873. An application for a housing development on the site, including the conversion of the main Chain Test House, has been approved and is presently being implemented.

© Historic England

Commercial company

LIST ENTRY NUMBER: 1355879 Contact: Simon Ramsden 0117 975 0676

SITE NAME:	Remains of Holy Rood Church, The Lawn, Old To	wn	
DESIGNATION:	Scheduled Monument, 4 LBs	LIST ENTRY NUMBER:	1018057
CONDITION:	Generally unsatisfactory with major localised problems	TREND:	Declining
PRINCIPAL VULNERABILITY:	Vandalism	NEW ENTRY?:	No
OWNER TYPE:	Local authority	CONTACT:	Nick Croxson 07795 665645
SITE NAME:	Bowl barrow 280 metres north of Downs Barn, B	ishopstone	
DESIGNATION:	Scheduled Monument	LIST ENTRY NUMBER:	1010419
CONDITION:	Generally unsatisfactory with major localised problems	TREND:	Declining
PRINCIPAL VULNERABILITY:	Arable clipping	NEW ENTRY?:	No
OWNER TYPE:	Private	CONTACT:	Nick Croxson 07795 665645
SITE NAME:	Bowl barrow on Hinton Downs, Bishopstone		
DESIGNATION:	Scheduled Monument	LIST ENTRY NUMBER:	1010461
CONDITION:	Generally unsatisfactory with major localised problems	TREND:	Declining
PRINCIPAL VULNERABILITY:	Animal burrowing - extensive	NEW ENTRY?:	No
OWNER TYPE:	Private	CONTACT:	Nick Croxson 07795 665645
SITE NAME:	Disc barrow on Burderop Down, I kilometre nor	th east of Upper He	erdswick Farm, Chiseldon
DESIGNATION:	Scheduled Monument	LIST ENTRY NUMBER:	1010457
CONDITION:	Generally unsatisfactory with major localised problems	TREND:	Declining
PRINCIPAL VULNERABILITY:	Vehicle damage/erosion - extensive	NEW ENTRY?:	No
OWNER TYPE:	Private	CONTACT:	Nick Croxson 07795 665645
SITE NAME:	Bowl barrow kilometre west of Sheppard's Farm	Dairy, Chiseldon /	Ogbourne St. George
designation:	Scheduled Monument	LIST ENTRY NUMBER:	1012439
CONDITION:	Extensive significant problems	TREND:	Declining
PRINCIPAL VULNERABILITY:	Animal burrowing - Badger - extensive	NEW ENTRY?:	No
OWNER TYPE:	Private	CONTACT:	Nick Croxson 07795 665645
SITE NAME:	Field system and earthwork enclosure on Burdero	p Down, Chiseldor	n / Ogbourne St. George
DESIGNATION:	Scheduled Monument	LIST ENTRY NUMBER:	1016383
CONDITION:	Generally satisfactory but with significant localised problems	TREND:	Declining
PRINCIPAL VULNERABILITY:	Vehicle damage/erosion - extensive	NEW ENTRY?:	No
OWNER TYPE:	Private	CONTACT:	Nick Croxson 07795 665645

PRIORITY CATEGORIES

- Immediate risk of further rapid deterioration or loss of fabric; no
- solution agreed. Immediate risk of further rapid deterioration or loss of fabric; solution agreed but not yet implemented.
- C Slow decay; no solution agreed.
- D Slow decay; solution agreed but not yet implemented.

 E Under repair or in fair to good repair, but no user identified; or under threat of vacancy with no obvious new user (applicable only to buildings capable of beneficial
- Repair scheme in progress and (where applicable) end use or user identified; or functionally redundant buildings with new use agreed but not yet implemented.

Last year's priority category is shown in brackets (otherwise, New Entry is noted).

ABBREVIATIONS

795 665645		
'95 665645		
'95 665645 		
'95 665645 		
⁷ 95 665645		
⁷ 95 6656 4 5		
795 665645		
Long barrow 700 metres north of Liddington Warren Farm, Liddington / Wanborough		
795 665645		
Site of Roman town, west of Wanborough House, Wanborough / Covingham		
795 665645		

TORBAY (UA)



© Historic England

SITE NAME:	Lupton House (Gramercy Hall School), Brixham
DESIGNATION:	Listed Building grade II*, RPG grade II*
CONDITION:	Poor
OCCUPANCY:	Part occupied/part in use
PRIORITY CATEGORY:	F (F)
OWNER TYPE:	Charity (heritage)
LIST ENTRY NUMBER:	1195173

C18 and C19 country house remodelled by G Wightwick c1840, with extensive ancillary buildings and fine Italianate garden. Altered after a fire in 1928. In use as a school from mid C20 to 2004. A charitable trust has acquired the House. Historic England grant aided development work to the Italianate Garden in 2015, and the trust is undertaking repairs to the building. Part of the building is now used for wedding ceremonies.

Contact: Annie Evans 0117 975 1308

PRIORITY CATEGORIES

- Immediate risk of further rapid deterioration or loss of fabric; no
- solution agreed. Immediate risk of further rapid deterioration or loss of fabric; solution agreed but not yet implemented.
- C Slow decay; no solution agreed.
- D Slow decay; solution agreed but F not yet implemented.
 - Under repair or in fair to good repair, but no user identified; or under threat of vacancy with no obvious new user (applicable only to buildings capable of beneficial
- Repair scheme in progress and (where applicable) end use or user identified; or functionally redundant buildings with new use agreed but not yet implemented.

Last year's priority category is shown in brackets (otherwise, New Entry is noted).

ABBREVIATIONS



© Historic England

SITE NAME:	llsham Manor Oratory, llsham Road, llsham
DESIGNATION:	Listed Building grade II*
CONDITION:	Poor
OCCUPANCY:	Vacant/not in use
PRIORITY CATEGORY:	D (A)
OWNER TYPE:	Charity (non-heritage)

1206789

Redundant oratory, part of the demolished medieval Ilsham Manor. Sited in the grounds of school which is now closed. Neglected and in poor condition, when assessed in 2012 the chapel was not in use. By 2015 large holes in the roof coverings had opened up and the rainwater goods were missing causing significant water ingress. Historic England has grant aided a condition survey and will be grant aiding urgent repairs to the roof in 2016.

Contact: Annie Evans 0117 975 1308

经 专性
A 2.

© Torbay Council

SITE NAME:	Torbay Cinema, Torbay Road, Paignton
DESIGNATION:	Listed Building grade II*
CONDITION:	Fair
OCCUPANCY:	Vacant/not in use
PRIORITY CATEGORY:	C (C)
OWNER TYPE:	Commercial company

1208209

LIST ENTRY NUMBER:

LIST ENTRY NUMBER:

Cinema, licensed in 1912. An extremely well preserved example of an early purpose-built cinema. The building closed in 1999 and Historic England has helped with the transfer of ownership of the building to a new Trust. Work to repair the building will now be needed beneath

Contact: Annie Evans 0117 975 1308



© Historic England

SITE NAME:	The Bishop's Palace, Tower Road, Paignton
DESIGNATION:	Scheduled Monument, 3 LBs, CA
CONDITION:	Poor
OCCUPANCY:	N/A
PRIORITY CATEGORY:	D (New entry)
OWNER TYPE:	Local authority
LIST ENTRY NUMBER:	1020764

C14 curtain wall and tower, forming part of the medieval fortified residence of the Bishop of Exeter. Vegetation growth, especially valerian on the wall tops and growing from crevices, threatens the medieval walls because their root system grows to a large bulbous form within the wall, pushing stones out of line, and leading to breakdown of the structure. Ivy has also taken hold again and is rapidly spreading along the south wall. As of June 2016, a grant application is under consideration.

Contact: John Ette 0117 975 0687



© Historic England

SITE NAME:	Church of St Mary Magdalene, Upper Union Street, Torquay
DESIGNATION:	Listed Place of Worship grade II*, CA
CONDITION:	Poor
PRIORITY CATEGORY:	C (C)
OWNER TYPE:	Religious organisation

1219197

Parish church. Built between 1843 and 1849 to the designs of A Salvin, by contractor Jacob Harvey. Altered and partly re-fitted under GG Scott 1881-82; further embellishment 1906 and 1927. Local grey limestone rubble with Bathstone dressings; slate roof. High level stonework in a very bad condition and difficult to access. Clerestory stonework spalling badly. Rainwater goods all need overhauling.

Contact: Annie Evans 0117 975 1308

SITE NAME:	Ashhole Cavern, Brixham		
DESIGNATION:	Scheduled Monument	LIST ENTRY NUMBER:	1019133
CONDITION:	Generally satisfactory but with significant localised problems	TREND:	Declining
PRINCIPAL VULNERABILITY:	Vandalism	NEW ENTRY?:	No
OWNER TYPE:	Private, multiple owners	CONTACT:	John Ette 0117 975 0687

PRIORITY CATEGORIES

- Immediate risk of further rapid deterioration or loss of fabric; no
- solution agreed. Immediate risk of further rapid deterioration or loss of fabric; solution agreed but not yet implemented.
- Slow decay; no solution agreed.
- Slow decay; solution agreed but F not yet implemented.
- Under repair or in fair to good repair, but no user identified; or under threat of vacancy with no obvious new user (applicable only to buildings capable of beneficial
- Repair scheme in progress and (where applicable) end use or user identified; or functionally redundant buildings with new use agreed but not yet implemented.

Last year's priority category is shown in brackets (otherwise, New Entry is noted).

LIST ENTRY NUMBER

LIST ENTRY NUMBER:



© Historic England

(2)	,
SITE NAME:	Oldway Mansion
DESIGNATION:	Registered Park and Garden grade II, 12 LBs
CONDITION:	Generally unsatisfactory with major localised problems
VULNERABILITY:	High
TREND:	Stable
NEW ENTRY?:	No
OWNER TYPE:	Private

1001368

Formal gardens laid out to complement a grand house, apparently inspired by the Palace of Versailles. Built by the Singer sewing machine dynasty, the property was in Local Authority ownership for many years. The grounds have been steadily rationalised and simplified. Permission was granted in spring 2012 for mixed-use development, including a hotel in the main house and housing in the grounds but has only been partially implemented. The consented scheme incorporates some landscape restoration.

Contact: Kim Auston 0117 975 0696



© Historic England

SITE NAME:	Lupton Park, Kingswear
DESIGNATION:	Registered Park and Garden grade II*, 7 LBs, part in CA
CONDITION:	Extensive significant problems
VULNERABILITY:	High
TREND:	Declining
NEW ENTRY?:	No
OWNER TYPE:	Mixed, multiple owners
LIST ENTRY NUMBER:	1000696

The designed landscape was principally developed from the late C18 through to mid-C19. Occupied by the US army in WWII, the house subsequently became a hotel, then a school. The registered area is in fragmented ownership. A trust occupies the house (at risk) and the degraded Italianate garden while private owners are responsible for the park, walled garden, former pleasure grounds and woodlands. In 2015 Historic England funded a condition report for the Italianate Garden to help inform future repairs. The condition of the park is being tackled by Natural England Environmental Stewardship.

Contact: Kim Auston 0117 975 0696



© Historic England

SITE NAME:	Princess Gardens and Royal Terrace Gardens, Torquay
DESIGNATION:	Registered Park and Garden grade II, 4 LBs, 2 CAs
CONDITION:	Generally satisfactory but with significant localised problems
VULNERABILITY:	Medium
TREND:	Stable
NEW ENTRY?:	No
OWNER TYPE:	Local authority

1001507

Important formal Victorian seaside park with later phases and additions. Proposals for major development continue to emerge, including a tall building close to the grade II listed Pavilion. Rock Walk/Royal Terrace Gardens is well used again following a major \dot{p} rogramme of rock stabilisation and redesign.

Contact: Kim Auston 0117 975 0696

SITE NAME:	Brixham Town, Brixham		
DESIGNATION:	Conservation Area, 106 LBs, 2 SMs	NEW ENTRY?:	No
CONDITION:	Very bad	TREND:	Improving
VULNERABILITY:	Medium	CONTACT:	Hal Bishop (LPA) 01803 207788

WILTSHIRE (UA)



© Historic England

SITE NAME:	Gay's Cave and Diamond (Amesbury Abbey), Amesbury
DESIGNATION:	Listed Building grade II*, RPG grade II*, SM, CA, WHS
CONDITION:	Poor
OCCUPANCY:	N/A
PRIORITY CATEGORY:	C (C)
OWNER TYPE:	Private

1131081

Gay's Cave or Seat, circa 1734-38, with gateway and wrought iron gates, attributed to Henry Flitcroft, and situated on the axis of Amesbury Abbey and tumulus beyond the River Avon. Some of the shrubbery has been cleared; however, the diamond pattern paths are overgrown and unrecognisable. Saplings are growing on the masonry and loosening it. The vista between Amesbury Abbey and the cave has become obscured by vegetation.

Contact: Sarah Ball 0117 975 0666

PRIORITY CATEGORIES

- Immediate risk of further rapid deterioration or loss of fabric; no
- solution agreed. Immediate risk of further rapid deterioration or loss of fabric; solution agreed but not yet implemented.
- Slow decay; no solution agreed.
- Slow decay; solution agreed but F not yet implemented.

LIST ENTRY NUMBER:

- Under repair or in fair to good repair, but no user identified; or under threat of vacancy with no obvious new user (applicable only to buildings capable of beneficial
- Repair scheme in progress and (where applicable) end use or user identified; or functionally redundant buildings with new use agreed but not yet implemented.

Last year's priority category is shown in brackets (otherwise.

New Entry is noted).

I PA ΝP RPG

LIST ENTRY NUMBER:



© Historic England

SITE NAME:	MoD Corsham: GPO telephone exchange, Box
DESIGNATION:	Scheduled Monument
CONDITION:	Very bad
OCCUPANCY:	Vacant/not in use
PRIORITY CATEGORY:	A (A)
OWNER TYPE:	Government or agency

1409129

plant and racking containing the associated equipment required for a telephone exchange. Unsatisfactory environmental conditions are causing a significant rate of decline to key features, notably the operator consoles.

A series of rooms contained within the worked-out chambers of a former Bath stone quarry, adapted to an underground government facility in the mid C20: Central Government War Headquarters. The site includes a telecommunications facility, and a number of rooms with

Contact: Nick Croxson 07795 665645

S. M. Marketter and Control of the C
S. WORTHERSON TO SEE STATE OF THE SECOND SEC
NAME OF THE PARTY
A 1 1 1 1 1 1 1 1 1 1 1 1 1 1 1 1 1 1 1
THE PROPERTY OF THE PROPERTY O
AT MATERIAL STATE OF THE STATE
Thinks and the second s
140402000
A NOW AND A STATE OF THE PARTY
A THE RESIDENCE OF THE PARTY OF
CAN POST SOURCE IN THE PROPERTY OF THE PARTY
THE RESERVE THE PARTY OF THE PA
公司
的神政教: 144 0000000000000000000000000000000000
11公里46
THE RESERVE TO SERVE THE PARTY OF THE PARTY
TO THE STATE OF TH
CONTROL OF THE PARTY OF THE PAR
THE RESERVE AND ADDRESS OF THE PARTY OF THE

© Historic England

SITE NAME:	Rudloe Manor, Box
DESIGNATION:	Listed Building grade II*
CONDITION:	Poor
OCCUPANCY:	Vacant/not in use
PRIORITY CATEGORY:	E (E)
OWNER TYPE:	Commercial company
LIST ENTRY NUMBER:	1022808

Late C17 manor house surrounded by ancillary buildings including a grade II listed barn. The house was part of a larger Ministry of Defence site which was vacated in 1998. The house has remained vacant. The current owners have consent for a residential scheme with enabling development. Work has been undertaken to the exterior of the listed building to make it watertight but it remains vacant. It is currently for Sale.

Contact: Simon Ramsden 0117 975 0676



© Wiltshire Council

SITE NAME:	Buildings to the rear of the Lansdowne Arms Hotel, The Strand, Calne
DESIGNATION:	Listed Building grade II*, CA
CONDITION:	Poor
OCCUPANCY:	Vacant/not in use
PRIORITY CATEGORY:	C (C)
OWNER TYPE:	Private
LIST ENTRY NUMBER:	1247495

Former coach house, stable and brewhouse to rear of Lansdowne Arms Hotel. Buildings range from mid C17 to mid C19. Condition of roofs and coverings are continuing to degenerate leading to further internal decay. Urgent Works Notices have previously been complied with; however, the condition of these buildings continues to decline. Recent pre-application details submitted for initial assessment work to take place.

Obelisk constructed in 1845 by Sir Charles Barry for the 3rd Marquess of Lansdowne in memory of Sir William Petty, ancestor of the Petty-Fitzmaurice family. The condition of this monumental local landmark is in decline due to the effect of weathering on the stonework.

Contact: Simon Ramsden 0117 975 0676



© Historic England

SITE NAME:	The Lansdowne Monument, Calne Without
DESIGNATION:	Listed Building grade II*, SM
CONDITION:	Poor
OCCUPANCY:	N/A
PRIORITY CATEGORY:	A (New entry)
OWNER TYPE:	Charity (heritage)
LIST ENTRY NUMBER:	1253569

Contact: Sarah Ball 0117 975 0666



© Historic England

SITE NAME:	Medieval market cross immediately east of St Andrew's Church, Castle Combe
DESIGNATION:	Scheduled Monument, CA
CONDITION:	Poor
OCCUPANCY:	N/A
PRIORITY CATEGORY:	D (New entry)
OWNER TYPE:	Local authority
LIST ENTRY NUMBER:	1019387

Late medieval market cross in the centre of Castle Combe, in a later roofed open structure built to provide shelter. The central cross sits on a plinth that is raised on two steps and sits on a stone platform. On this sits the sheltering structure made up of stone. The market cross is in its original position, built when Castle Combe was an important and wealthy settlement based around the cloth industry. Historic England grant aided a condition survey in early 2016 identifying the need for roofing repairs for which sources of funding are being investigated.

Contact: Sarah Ball 0117 975 0666

PRIORITY CATEGORIES

- Immediate risk of further rapid deterioration or loss of fabric; no
- solution agreed. Immediate risk of further rapid deterioration or loss of fabric; solution agreed but not yet implemented.
- Slow decay; no solution agreed.
- Under repair or in fair to good repair, but no user identified; or under threat of vacancy with no obvious new user (applicable only to buildings capable of beneficial
- Repair scheme in progress and (where applicable) end use or user identified; or functionally redundant buildings with new use agreed but not yet implemented.

Last year's priority category is

shown in brackets (otherwise. I PA ΝP New Entry is noted). RPG

ABBREVIATIONS

LIST ENTRY NUMBER:

LIST ENTRY NUMBER:

LIST ENTRY NUMBER:

LIST ENTRY NUMBER:



© Historic England

`	,
SITE NAME:	Former hangars at Yatesbury Airfield, Cherhill
DESIGNATION:	Listed Building grade II*, CA
CONDITION:	Poor
OCCUPANCY:	Vacant/not in use
PRIORITY CATEGORY:	E (E)
OWNER TYPE:	Private

1283146

Two aircraft hangars, built c1917 as part of a training centre. Two hangars from the first years of military flying. One hangar has been repaired, though there is no current end use. Consent has been granted to demolish the second hangar and this is currently in a collapsed state. A comprehensive application seeking to redevelop the whole site of the military buildings was submitted to Wiltshire Council in March 2014. This has been approved in 2015 subject to conditions. No sign of development being implemented 2016.

Remains of the 13th century Royal Palace of Clarendon. The masonry and stonework is in a deteriorating state following excavations in the 1930's and 1960's. The trenches were not backfilled, leaving masonry vulnerable to weathering and frost damage. Historic England are currently working on a partnership project with the estate and other stakeholders to implement various conservation

Contact: Simon Ramsden 0117 975 0676



© Historic England Archive

SITE NAME:	Clarendon Palace, Clarendon Park
DESIGNATION:	Scheduled Monument, LB grade
CONDITION:	Very bad
OCCUPANCY:	N/A
PRIORITY CATEGORY:	B (New entry)
OWNER TYPE:	Private

1002996

Contact: Nick Croxson 07795 665645

Contact: Sarah Ball 0117 975 0666

measures.



© Historic England Archive

SITE NAME:	Former Law Courts and County Police Station, Northgate Street, Devizes
DESIGNATION:	Listed Building grade II*, CA
CONDITION:	Very bad
OCCUPANCY:	Vacant/not in use
PRIORITY CATEGORY:	D (D)
OWNER TYPE:	Commercial company

Commercial company

Law courts and police station, 1835. Wind and weather tight. Interior has been gutted. Several schemes have been granted consent, including residential use and a nightclub, but none have been implemented. Planning Permission and Listed Building Consent granted in 2012 for a new residential scheme was renewed in 2015 and expires in 2018. Urgent works carried out in 2015.

© Historic England Archive

SITE NAME:	Stable block to Tottenham House, Great Bedwyn
DESIGNATION:	Listed Building grade II*, RPG grade II*
CONDITION:	Very bad
OCCUPANCY:	Vacant/not in use
PRIORITY CATEGORY:	B (B)
OWNER TYPE:	Private

1365488

1251744

Impressive stable block of 1818, by Thomas Cundy, located 150 metres NNW of Tottenham House. Consent for conversion to residential use granted early 1990s but not implemented. Consent has been granted for conversion into a spa, in association with a hotel in the main house. The condition of the building is declining Proposed major repairs have been approved under LBC in Spring 2016. Awaiting commencement on site.

© Historic England Archive

SITE NAME:	Tottenham House, Great Bedwyn
DESIGNATION:	Listed Building grade I, RPG grade II*
CONDITION:	Poor
OCCUPANCY:	Vacant/not in use
PRIORITY CATEGORY:	B (B)
OWNER TYPE:	Private
LIST ENTRY NUMBER:	1183809

Country house, 1825, by Thomas Cundy, situated in park, developed from C15 to C17 and landscaped by Lancelot 'Capability' Brown in the 1760s. Previously used as a preparatory school (from the 1950s) now vacant with new owners. However, the fabric is vulnerable to the elements and continues to decline. Major dry rot outbreak noted in winter 2015/16.

Contact: Simon Ramsden 0117 975 0676

Contact: Simon Ramsden 0117 975 0676

PRIORITY CATEGORIES

- Immediate risk of further rapid deterioration or loss of fabric; no
- solution agreed. Immediate risk of further rapid deterioration or loss of fabric; solution agreed but not yet implemented.
- Slow decay; no solution agreed.
- Slow decay; solution agreed but F not yet implemented.
- Under repair or in fair to good repair, but no user identified; or under threat of vacancy with no obvious new user (applicable only to buildings capable of beneficial
- Repair scheme in progress and (where applicable) end use or user identified; or functionally redundant buildings with new use agreed but not yet implemented.

Last year's priority category is shown in brackets (otherwise. New Entry is noted).



© Historic England

•	·
SITE NAME:	Early wing at Brook Hall, Brokerswood, Heywood
DESIGNATION:	Listed Building grade I
CONDITION:	Poor
OCCUPANCY:	Vacant/not in use
PRIORITY CATEGORY:	C (C)
OWNER TYPE:	Private
LIST ENTRY NUMBER:	1285019

An important CI5 lodging range, attached to the grade II listed house which contains some medieval remnants. Continued decay of building since support scaffolding erected in 2002. The Local Planning Authority served second Urgent Works Notice in March 2012 to extend support scaffold and protect openings. Works were completed in 2012. New owners took possession at the end of 2014. Discussions of potential uses of outbuildings and repair of lodging range underway with Historic England and Wiltshire Council. Historic England has grant aided project development work in 2016.

Contact: Sarah Ball 0117 975 0666



© Historic England Archive

SITE NAME:	Chapel at Knowle House, Little Bedwyn
DESIGNATION:	Scheduled Monument
CONDITION:	Poor
OCCUPANCY:	N/A
PRIORITY CATEGORY:	C (C)
OWNER TYPE:	Private

1004708

Early C15 former chapel in curtilage of a listed house. In poor condition and needs some work and repair.

Contact: Nick Croxson 07795 665645



© Historic England

SITE NAME:	Medieval undercroft at Bradenstoke Priory, Lyneham and Bradenstoke
DESIGNATION:	Scheduled Monument, LB grade II, part in CA
CONDITION:	Poor
OCCUPANCY:	N/A

PRIORITY CATEGORY: C (C) OWNER TYPE: Private, multiple owners LIST ENTRY NUMBER: 1010807

C14 undercroft to priory. The building above removed in 1920s to the United States of America by Randolph Hearst. The undercroft has been propped with grant aid from Historic England to prevent collapse. There was clearance of scrub and re-pointing in 2012. Gradual improvement but more to do to stabilise overall. Discussions underway in May 2016.

Contact: Hugh Beamish 0117 975 0726

SITE NAME:	The Red House at Eastwell Manor, Eastwell Road, Potterne
DESIGNATION:	Listed Building grade II*
CONDITION:	Poor
OCCUPANCY:	N/A
PRIORITY CATEGORY:	C (C)
OWNER TYPE:	Private
LIST ENTRY NUMBER:	1258775

Red brick garden building. Built c I 700. One of several buildings on this site that are presently disused and in a decaying condition. An Enforcement Notice has been served in respect of unauthorised alterations. An appeal was lodged by the owner but was rejected by the planning inspector.

Contact: Simon Ramsden 0117 975 0676



© Wiltshire Council

SITE NAME:	Courtfield House, Polebarn Road, Trowbridge
DESIGNATION:	Listed Building grade II*, CA
CONDITION:	Poor
OCCUPANCY:	Part occupied/part in use
PRIORITY CATEGORY:	A (A)
OWNER TYPE:	Private
LIST ENTRY NUMBER:	1021635

Courtfield House is a clothier's house built in c1754 with an earlier C17 building at the rear. The house was used as a preparatory school which closed in April 2012 and is consequently redundant. Adjoining the house is a relatively unaltered wool store. The roof structure of the house is in poor condition with a collapsing valley gutter. Property is currently vacant and subject to vandalism.

Contact: Simon Ramsden 0117 975 0676

PRIORITY CATEGORIES

- Immediate risk of further rapid deterioration or loss of fabric; no
- solution agreed. Immediate risk of further rapid deterioration or loss of fabric; solution agreed but not yet implemented.
- Slow decay; no solution agreed.
- Slow decay; solution agreed but F not yet implemented.

- Under repair or in fair to good repair, but no user identified; or under threat of vacancy with no obvious new user (applicable only to buildings capable of beneficial
- Repair scheme in progress and (where applicable) end use or user identified; or functionally redundant buildings with new use agreed but not yet implemented.

Last year's priority category is shown in brackets (otherwise, New Entry is noted).



© Salisbury District Council

SITE NAME:	Chapel, immediately north of Pythouse, Pythouse Park, West Tisbury
DESIGNATION:	Listed Building grade II*
CONDITION:	Very bad

OCCUPANCY: Vacant/not in use

PRIORITY CATEGORY: A(A)

OWNER TYPE: Private

LIST ENTRY NUMBER: 1131162

LIST ENTRY NUMBER:

Former private chapel to country house c1827. Built by John Bennett of Pythouse for his wife nee Lucy Lambert of Boyton. The chapel is derelict and overgrown and the stonework has been vandalised. The building is now scaffolded. Some of the vegetation has been removed and a repair schedule is being prepared.

Contact: Sarah Ball 0117 975 0666



© Historic England Archive

SITE NAME:	Phipps Mausoleum, Westbury Cemetery, Bratton Road, Westbury
DESIGNATION:	Listed Building grade II*
CONDITION:	Very bad
OCCUPANCY:	N/A
PRIORITY CATEGORY:	C (C)
OWNER TYPE:	Private

1364424

Late C19 privately owned mausoleum, within a local authority municipal cemetery. The building is currently disused and continues to deteriorate. It is the subject of on-going vandalism but has been secured against break-ins.

Contact: Sarah Ball 0117 975 0666



SITE NAME: Church of St Mary, Alton Listed Place of Worship grade I, DESIGNATION: CONDITION: Poor PRIORITY CATEGORY: F (D) OWNER TYPE: Religious organisation LIST ENTRY NUMBER: 1364707

Small parish church with Saxon origins; C10-C11, C14 and 1748. Altered 1832 and restored 1875 and 1904. Consists of nave and chancel. The nave is rendered on north, south and west elevations with late Saxon half-height stone pilaster strips and flush limestone quoins. Stone slate roofs with raised gable walls with limestone copings with crosses at apex. The stone slate roofs to the nave and chancel are in poor condition. Repair works commenced spring 2016 with a Heritage Lottery Fund grant for Places of Worship.

Contact: Sarah Ball 0117 975 0666



SITE NAME:	Church of St Peter, Calne Without
DESIGNATION:	Listed Place of Worship grade II*
CONDITION:	Poor
PRIORITY CATEGORY:	A (A)
OWNER TYPE:	Religious organisation
LIST ENTRY NUMBER:	1261936

Parish church, probably C13, altered and extended 1859 and restored 1907 by CE Ponting. Rubble stone with stone slate roofs, coped chancel gable and gabled stone slate hung west belicote. The church has structural movement and monitoring has been carried out for over a year which will inform a specification for repair. Repair works due to be carried out in 2016.

Contact: Sarah Ball 0117 975 0666

© Historic England

© Historic England



© Historic England

SITE NAME:	Church of St Peter, Charlton
DESIGNATION:	Listed Place of Worship grade II*, CA
CONDITION:	Poor
PRIORITY CATEGORY:	C (C)
OWNER TYPE:	Religious organisation
LIST ENTRY NUMBER:	1365532

Parish church. C16 and 1857-8 by JL Pearson. Medieval work in ashlar limestone. C19 work in flint banded with limestone ashlar and brick. Tiled roof. North porch with tower over and north chapel, all C15-C16. Nave and chancel in one, rebuilding original work. The plain clay tiles to the roof are failing and although regular patching and repair is being undertaken, the roof will need renewing.

Contact: Sarah Ball 0117 975 0666

PRIORITY CATEGORIES

- Immediate risk of further rapid deterioration or loss of fabric; no
- solution agreed. Immediate risk of further rapid deterioration or loss of fabric; solution agreed but not yet implemented.
- Slow decay; no solution agreed.
- Slow decay; solution agreed but F not yet implemented.
- Under repair or in fair to good repair, but no user identified; or under threat of vacancy with no obvious new user (applicable only to buildings capable of beneficial
- Repair scheme in progress and (where applicable) end use or user identified; or functionally redundant buildings with new use agreed but not yet implemented.

Last year's priority category is shown in brackets (otherwise. New Entry is noted).



© Historic England

© Historic England

SITE NAME:	Church of St Mary, A419, Chilton Foliat
DESIGNATION:	Listed Place of Worship grade

CONDITION:

Poor PRIORITY CATEGORY: C (C)

OWNER TYPE: Religious organisation

LIST ENTRY NUMBER: 1034139

Parish church, c1300, early C14 and C19. Flint with Bath stone dressings. North nave wall, tower and chancel rendered. Stone tile roof with slate to nave. Nave, south aisle and porch. Chancel, west tower and vestry. Chancel and nave roofs and rainwater goods in poor condition.

Contact: Sarah Ball 0117 975 0666

1000		

SITE NAME:	Church of St Nicholas, Fyfield
DESIGNATION:	Listed Place of Worship grade II*
CONDITION:	Poor
PRIORITY CATEGORY:	A (A)
OWNER TYPE:	Religious organisation
LIST ENTRY NUMBER:	1182200

Parish church, C13, C15 and restored 1849. Flint, with interspersed limestone. There has been water ingress into the walls, leaving the church with internal damp problems, particularly around the west end of the nave. The congregation is in the process of identifying a solution to dry the building out.

Contact: Sarah Ball 0117 975 0666

	79	MAP .
	NO.	
4		
٦.		

LIST ENTRY NUMBER:

Church of St Peter and St Paul, SITE NAME: High Street, Heytesbury Listed Place of Worship grade I, DESIGNATION: CONDITION: Poor PRIORITY CATEGORY: C(C)OWNER TYPE: Religious organisation

Collegiate parish church. Late C12, C13, C14, C15, C16; restored between 1864 and 1867 by W Butterfield. Limestone, rubble stone and ashlar, Welsh slate roofs, ceramic ridge cresting. Plan: cruciform church with aisles to chancel and nave, south porch. Roofs and rainwater goods are in poor condition.

© Historic England

	4	
		The last
		· 5
-		

SITE NAME:	Church of St Peter, Swindon Road, Langley Burrell Without
DESIGNATION:	Listed Place of Worship grade I
CONDITION:	Poor
PRIORITY CATEGORY:	C (C)
OWNER TYPE:	Religious organisation
LIST ENTRY NUMBER:	1199423

1036357

Parish church, c1200, c1300, C14 and C15, carefully restored 1890 (chancel) by CE Ponting and 1898 (nave and north aisle) by H Brakspear. Rubble stone with stone slate roofs and coped gables. Nave, north aisle, transeptal south tower with porch, chancel and south east chapel. Stone tiles to nave roof in poor condition and rainwater goods require overhauling.

Contact: Sarah Ball 0117 975 0666

Contact: Sarah Ball 0117 975 0666



© Historic England

© Historic England

SITE NAME:	All Saints Chapel, Swan Lane, Leigh
DESIGNATION:	Listed Place of Worship grade II*
CONDITION:	Poor
PRIORITY CATEGORY:	C (C)
OWNER TYPE:	Religious organisation

1356042

Parish church. C14 and 1896 by CE Ponting. Squared limestone rubble, stone slate roof. Nave rebuilt from old church and new chancel added. C14 porch entrance with wave moulding and hood. Sundial above. Stone slate roof and rainwater goods are in poor condition. Render to bell turret is failing.

Contact: Sarah Ball 0117 975 0666

PRIORITY CATEGORIES

- Immediate risk of further rapid deterioration or loss of fabric; no
- solution agreed. Immediate risk of further rapid deterioration or loss of fabric; solution agreed but not yet implemented.
- Slow decay; no solution agreed.
- Slow decay; solution agreed but F not yet implemented.

LIST ENTRY NUMBER:

- Under repair or in fair to good repair, but no user identified; or under threat of vacancy with no obvious new user (applicable only to buildings capable of beneficial
- Repair scheme in progress and (where applicable) end use or user identified; or functionally redundant buildings with new use agreed but not yet implemented.

Last year's priority category is shown in brackets (otherwise. New Entry is noted).

ABBREVIATIONS



	14	
© Historic England	ı	

© Historic England

SITE NAME:	Church of St Andrew, Church Lane, Melksham
DESIGNATION:	Listed Place of Worship grade II
CONDITION:	Poor
PRIORITY CATEGORY:	C (C)
OWNER TYPE:	Religious organisation
LIST ENTRY NUMBER:	1286098

tiled roof with coped verges, cross finials and cresting. Nave and chancel with south door and north vestry. Early English style. The clay tiled roofs and rainwater goods to the nave and chancel are in poor condition. In 2016, schemes for redeveloping the modern extension to provide community use as part of the church are being

Parish Church 1876 by Charles Adye. Ashlar, decorative

Contact: Sarah Ball 0117 975 0666

2	SITE NAME:	Church of St Peter, High Street, Stourton with Gasper
	DESIGNATION:	Listed Place of Worship grade I, RPG grade I, CA
7	CONDITION:	Poor
	PRIORITY CATEGORY:	C (C)
	OWNER TYPE:	Religious organisation
	LIST ENTRY NUMBER:	1318468

Parish church. Early C14, C15, 1720s, early Cl9 and 1877 restoration, 1848 south aisle. Dressed limestone, roof of mixed materials. West tower, nave with aisles, chancel with south organ chamber, north chapel and porch. Nave and aisle roofs have temporary felt roofing. Plain clay tiles to chancel in poor condition and there are blocked rainwater downpipes causing damage to walls. The building has been a victim of heritage crime.

Contact: Sarah Ball 0117 975 0666

SITE NAME:	Two Saxon boundary stones 450 yards (410 metres) west of New Town, Alton		
DESIGNATION:	Scheduled Monument	LIST ENTRY NUMBER:	1005646
CONDITION:	Unknown	TREND:	Unknown
PRINCIPAL VULNERABILITY:	Other	NEW ENTRY?:	No
OWNER TYPE:	Educational (state sector)	CONTACT:	Nick Croxson 07795 665645
SITE NAME:	Wermere pond, Alvediston		
DESIGNATION:	Scheduled Monument	LIST ENTRY NUMBER:	1004774
CONDITION:	Generally unsatisfactory with major localised problems	TREND:	Declining
PRINCIPAL VULNERABILITY:	Arable clipping	NEW ENTRY?:	No
OWNER TYPE:	Private	CONTACT:	Nick Croxson 07795 665645
SITE NAME:	A bell barrow and two bowl barrows east of The Accemetery, Amesbury	Avenue on Countes	ss Farm: part of a linear round barrow
DESIGNATION:	Scheduled Monument, WHS	LIST ENTRY NUMBER:	1010331
CONDITION:	Generally satisfactory but with significant localised problems	TREND:	Stable
PRINCIPAL VULNERABILITY:	Scrub/tree growth	NEW ENTRY?:	No
OWNER TYPE:	Private	CONTACT:	Nick Croxson 07795 665645
SITE NAME:	Bell barrow 550 metres east of New Barn, Earl's Fo	arm Down, Amesbi	ury
	Scheduled Monument	LIST ENTRY NUMBER:	1009872
DESIGNATION:	Scheduled i fortument		
DESIGNATION: CONDITION:	Generally unsatisfactory with major localised problems	TREND:	Declining
	Generally unsatisfactory with major localised	TREND: NEW ENTRY?:	Declining No

PRIORITY CATEGORIES

- Immediate risk of further rapid deterioration or loss of fabric; no
- solution agreed. Immediate risk of further rapid deterioration or loss of fabric; solution agreed but not yet implemented.
- C Slow decay; no solution agreed.
- Slow decay; solution agreed but F not yet implemented.
- Under repair or in fair to good repair, but no user identified; or under threat of vacancy with no obvious new user (applicable only to buildings capable of beneficial
- Repair scheme in progress and (where applicable) end use or user identified; or functionally redundant buildings with new use agreed but not yet implemented.

Last year's priority category is shown in brackets (otherwise, New Entry is noted).

ABBREVIATIONS

SITE NAME:	Linear boundary earthwork 250 metres west of Sto	ockport, Amesbury	
DESIGNATION:	Scheduled Monument	LIST ENTRY NUMBER:	1015689
CONDITION:	Extensive significant problems	TREND:	Unknown
PRINCIPAL VULNERABILITY:	Arable ploughing	NEW ENTRY?:	No
OWNER TYPE:	Private	CONTACT:	Nick Croxson 07795 665645
SITE NAME:	Linear boundary earthwork on Amesbury Down w	est of Stock Botton	m, Amesbury
DESIGNATION:	Scheduled Monument	LIST ENTRY NUMBER:	1015218
CONDITION:	Generally unsatisfactory with major localised problems	TREND:	Unknown
PRINCIPAL VULNERABILITY:	Arable ploughing	NEW ENTRY?:	No
OWNER TYPE:	Private	CONTACT:	Nick Croxson 07795 665645
SITE NAME:	Newton Barrows, a round barrow cemetery on Ea	ırl's Farm Down, Aı	mesbury
DESIGNATION:	Scheduled Monument	LIST ENTRY NUMBER:	1015902
CONDITION:	Generally satisfactory but with minor localised problems	TREND:	Declining
PRINCIPAL VULNERABILITY:	Arable clipping	NEW ENTRY?:	No
OWNER TYPE:	Private	CONTACT:	Nick Croxson 07795 665645
SITE NAME:	Three bell barrows 300 metres north east of New Barn, Earl's Farm Down, Amesbury		
DESIGNATION:	Scheduled Monument	LIST ENTRY NUMBER:	1009572
CONDITION:	Generally unsatisfactory with major localised problems	TREND:	Declining
PRINCIPAL VULNERABILITY:	Arable clipping	NEW ENTRY?:	No
OWNER TYPE:	Educational (state sector)	CONTACT:	Nick Croxson 07795 665645
SITE NAME:	Beckhampton round barrow cemetery 150 metres	north east of the '	Waggon and Horses', Avebury
DESIGNATION:	Scheduled Monument, WHS	LIST ENTRY NUMBER:	1008221
CONDITION:	Generally satisfactory but with significant localised problems	TREND:	Declining
PRINCIPAL VULNERABILITY:	Animal burrowing - extensive	NEW ENTRY?:	No
OWNER TYPE:	Mixed, multiple owners	CONTACT:	Nick Croxson 07795 665645
SITE NAME:	Bowl barrow 50 metres south of The Sanctuary or round barrow cemetery, Avebury	Overton Hill, forn	ning part of the Seven Barrow Hill
DESIGNATION:	Scheduled Monument, WHS	LIST ENTRY NUMBER:	1007489
CONDITION:	Generally satisfactory but with significant localised problems	TREND:	Unknown
PRINCIPAL VULNERABILITY:	Animal burrowing - extensive	NEW ENTRY?:	No
OWNER TYPE:	Charity (heritage)	CONTACT:	Nick Croxson 07795 665645
ITE NAME:	Bowl barrow 770 metres south west of the junction round barrow cemetery on Avebury Down, Avebu	on of the Ridgeway a	and Green Street, forming part of a
DESIGNATION:	Scheduled Monument, WHS	LIST ENTRY NUMBER:	1008107
CONDITION:	Extensive significant problems	TREND:	Unknown
PRINCIPAL VULNERABILITY:	Arable ploughing	NEW ENTRY?:	No
OWNER TYPE:	Charity (heritage)	CONTACT:	Nick Croxson 07795 665645

- Immediate risk of further rapid deterioration or loss of fabric; no
- B Immediate risk of further rapid deterioration or loss of fabric; solution agreed but not yet implemented.

 C Slow decay; no solution agreed.

- D Slow decay; solution agreed but F not yet implemented.

 E Under repair or in fair to good repair, but no user identified; or under threat of vacancy with no obvious new user (applicable only to buildings capable of beneficial use) use).

Repair scheme in progress and (where applicable) end use or user identified; or functionally redundant buildings with new use agreed but not yet implemented.

NOTE Last year's priority category is shown in brackets (otherwise, New Entry is noted).

ABBREVIATIONS

SITE NAME:	Earthwork enclosure 950 metres SSE of Manor	Farm, Avebury			
DESIGNATION:	Scheduled Monument, WHS	LIST ENTRY NUMBER:	1014031		
CONDITION:	Extensive significant problems	TREND:	Declining		
PRINCIPAL VULNERABILITY:	Arable ploughing	NEW ENTRY?:	No		
OWNER TYPE:	Charity (heritage)	CONTACT:	Nick Croxson 07795 665645		
SITE NAME:	Pair of round barrows 400 metres west of the Ridgeway, forming part of a round barrow cemetery situate on Avebury Down, Avebury				
DESIGNATION:	Scheduled Monument, WHS	LIST ENTRY NUMBER:	1008075		
CONDITION:	Extensive significant problems	TREND:	Declining		
PRINCIPAL VULNERABILITY:	Animal burrowing - extensive	NEW ENTRY?:	No		
OWNER TYPE:	Charity (heritage)	CONTACT:	Nick Croxson 07795 665645		
SITE NAME:	Pair of round barrows forming part of the Bror West Kennett Farm, Avebury	nze Age round barrow	cemetery 400 metres north east of		
DESIGNATION:	Scheduled Monument, WHS	LIST ENTRY NUMBER:	1008101		
CONDITION:	Extensive significant problems	TREND:	Declining		
PRINCIPAL VULNERABILITY:	Arable ploughing	NEW ENTRY?:	No		
OWNER TYPE:	Charity (heritage)	CONTACT:	Nick Croxson 07795 665645		
SITE NAME:	Remains of 'Falkner's Circle', a Neolithic stone circle 180 metres east of the West Kennet Avenue, Ave				
DESIGNATION:	Scheduled Monument, WHS	LIST ENTRY NUMBER:	1008109		
CONDITION:	Extensive significant problems	TREND:	Declining		
PRINCIPAL VULNERABILITY:	Arable ploughing	NEW ENTRY?:	No		
OWNER TYPE:	Charity (heritage)	CONTACT:	Nick Croxson 07795 665645		
SITE NAME:	Round barrow cemetery 400 metres south of A	Avebury henge monum	ent on Waden Hill, Avebury		
DESIGNATION:	Scheduled Monument, WHS	LIST ENTRY NUMBER:	1008216		
CONDITION:	Generally unsatisfactory with major localised problems	TREND:	Declining		
PRINCIPAL VULNERABILITY:	Arable ploughing	NEW ENTRY?:	No		
OWNER TYPE:	Charity (heritage)	CONTACT:	Nick Croxson 07795 665645		
SITE NAME:	Ten barrows forming part of Fox Covert round	d barrow cemetery, W	est Down, Avebury		
DESIGNATION:	Scheduled Monument, WHS	LIST ENTRY NUMBER:	1008293		
CONDITION:	Generally unsatisfactory with major localised problems	TREND:	Declining		
PRINCIPAL VULNERABILITY:	Animal burrowing - extensive	NEW ENTRY?:	No		
OWNER TYPE:	Local authority	CONTACT:	Nick Croxson 07795 665645		
SITE NAME:	West Kennet Avenue and an earthwork bank e	east of West Kennett F	arm, Avebury		
DESIGNATION:	Scheduled Monument, LB grade II, part in CA, V	VHS LIST ENTRY NUMBER:	1015547		
CONDITION:	Generally satisfactory but with significant localise problems	ed _{TREND:}	Declining		
PRINCIPAL VULNERABILITY:	Vehicle damage/erosion - extensive	NEW ENTRY?:	No		
OWNER TYPE:	Mixed, multiple owners	CONTACT:	Nick Croxson 07795 665645		

- Immediate risk of further rapid deterioration or loss of fabric; no
- solution agreed. Immediate risk of further rapid deterioration or loss of fabric; solution agreed but not yet
- implemented.

 C Slow decay; no solution agreed.
- D Slow decay; solution agreed but F not yet implemented.

 E Under repair or in fair to good repair, but no user identified; or under threat of vacancy with no obvious new user (applicable only to buildings capable of beneficial use) use).

Repair scheme in progress and (where applicable) end use or user identified; or functionally redundant buildings with new use agreed but not yet implemented.

NOTE Last year's priority category is shown in brackets (otherwise, New Entry is noted).

ABBREVIATIONS

SITE NAME:	A henge, four Bronze Age barrows and part of a l / Bishops Cannings	Noman road 500 me	ei es soudi west of fox Covert, AVEDL	
DESIGNATION:	Scheduled Monument	LIST ENTRY NUMBER:	1007491	
CONDITION:	Extensive significant problems	TREND:	Unknown	
PRINCIPAL VULNERABILITY:	Arable ploughing	NEW ENTRY?:	No	
OWNER TYPE:	Mixed, multiple owners	CONTACT:	Nick Croxson 07795 665645	
SITE NAME:	West Kennett Farm palisaded enclosures, Avebur	ry / East Kennett		
DESIGNATION:	Scheduled Monument, 2 LBs, part in CA, WHS	LIST ENTRY NUMBER:	1015157	
CONDITION:	Extensive significant problems	TREND:	Declining	
PRINCIPAL VULNERABILITY:	Arable ploughing	NEW ENTRY?:	No	
OWNER TYPE:	Mixed, multiple owners	CONTACT:	Nick Croxson 07795 665645	
ITE NAME:	Grovely Ditch, Barford St. Martin / Burcombe Wi	ithout / Great Wishf	ford / Wilton	
DESIGNATION:	Scheduled Monument	LIST ENTRY NUMBER:	1005584	
CONDITION:	Generally unsatisfactory with major localised problems	TREND:	Unknown	
PRINCIPAL VULNERABILITY:	Arable ploughing	NEW ENTRY?:	No	
OWNER TYPE:	Charity (heritage)	CONTACT:	Nick Croxson 07795 665645	
SITE NAME:	Bowl barrow west of Rotherley Wood, 750 metr	es WNW of Park C	ottage, Berwick St. John	
DESIGNATION:	Scheduled Monument	LIST ENTRY NUMBER:	1020464	
CONDITION:	Extensive significant problems	TREND:	Unknown	
PRINCIPAL VULNERABILITY:	Arable ploughing	NEW ENTRY?:	No	
OWNER TYPE:	Private	CONTACT:	Nick Croxson 07795 665645	
SITE NAME:	Bowl barrow 150 metres east of the wireless station on Morgan's Hill, Bishops Cannings			
DESIGNATION:	Scheduled Monument	LIST ENTRY NUMBER:	1014040	
CONDITION:	Extensive significant problems	TREND:	Unknown	
PRINCIPAL VULNERABILITY:	Arable ploughing	NEW ENTRY?:	No	
OWNER TYPE:	Crown	CONTACT:	Nick Croxson 07795 665645	
ITE NAME:	Bowl barrow 300 metres east of Furze Knoll, Bish	nops Cannings		
DESIGNATION:	Scheduled Monument	LIST ENTRY NUMBER:	1013068	
CONDITION:	Extensive significant problems	TREND:	Unknown	
PRINCIPAL VULNERABILITY:	Arable ploughing	NEW ENTRY?:	No	
OWNER TYPE:	Crown	CONTACT:	Nick Croxson 07795 665645	
ITE NAME:	Bowl barrow 550 metres north east of Baltic Farr	m, Bishops Cannings		
DESIGNATION:	Scheduled Monument	LIST ENTRY NUMBER:	1012629	
CONDITION:	Extensive significant problems	TREND:	Unknown	
PRINCIPAL VULNERABILITY:	Arable ploughing	NEW ENTRY?:	No	
OWNER TYPE:	Crown	CONTACT:	Nick Croxson 07795 665645	
SITE NAME:	Bowl barrow 840 metres north east of Baltic Farr	m, Bishops Cannings		
DESIGNATION:	Scheduled Monument	LIST ENTRY NUMBER:	1013066	
CONDITION:	Extensive significant problems	TREND:	Unknown	
PRINCIPAL VULNERABILITY:	Arable ploughing	NEW ENTRY?:	No	
OVA/NIED TVDE	C	CONTACT:	NI: 1 C 0770F ((F(4F	
OWNER TYPE:	Crown	CONTACT:	Nick Croxson 07795 665645	

- Immediate risk of further rapid deterioration or loss of fabric; no
- solution agreed. Immediate risk of further rapid deterioration or loss of fabric; solution agreed but not yet
- implemented.

 C Slow decay; no solution agreed.
- D Slow decay; solution agreed but not yet implemented.

 E Under repair or in fair to good repair, but no user identified; or under threat of vacancy with no obvious new user (applicable only to buildings capable of beneficial use) use).

Repair scheme in progress and (where applicable) end use or user identified; or functionally redundant buildings with new use agreed but not yet implemented.

NOTE Last year's priority category is shown in brackets (otherwise, New Entry is noted).

ABBREVIATIONS

SITE NAME:	Bowl barrow 950 metres SSW of Beckhampton Plantation, forming part of a round barrow cemetery on Horton Down, Bishops Cannings			
DESIGNATION:	Scheduled Monument	LIST ENTRY NUMBER:	1012983	
CONDITION:	Extensive significant problems	TREND:	Unknown	
PRINCIPAL VULNERABILITY:	Arable ploughing	NEW ENTRY?:	No	
OWNER TYPE:	Crown	CONTACT:	Nick Croxson 07795 665645	
SITE NAME:	Bowl barrow 1070 metres NNW of Baltic Farm fo Cannings	rming part of a bar	row cemetery on North Down, Bish	
DESIGNATION:	Scheduled Monument	LIST ENTRY NUMBER:	1013772	
CONDITION:	Extensive significant problems	TREND:	Unknown	
PRINCIPAL VULNERABILITY:	Arable ploughing	NEW ENTRY?:	No	
OWNER TYPE:	Crown	CONTACT:	Nick Croxson 07795 665645	
SITE NAME:	Bowl barrow at east end of Morgan's Hill, Bishops	Cannings		
DESIGNATION:	Scheduled Monument	LIST ENTRY NUMBER:	1013070	
CONDITION:	Extensive significant problems	TREND:	Unknown	
PRINCIPAL VULNERABILITY:	Arable ploughing	NEW ENTRY?:	No	
OWNER TYPE:	Crown	CONTACT:	Nick Croxson 07795 665645	
SITE NAME:	Bowl barrow situated 500 metres SSW of Shepherds' Shore, Bishops Cannings			
DESIGNATION:	Scheduled Monument, RB	LIST ENTRY NUMBER:	1013756	
CONDITION:	Extensive significant problems	TREND:	Unknown	
PRINCIPAL VULNERABILITY:	Arable ploughing	NEW ENTRY?:	No	
OWNER TYPE:	Crown	CONTACT:	Nick Croxson 07795 665645	
SITE NAME:	Eleven round barrows 1000 metres north of Baltic enclosed Iron Age farmstead on North Down, Bish	Farm forming part nops Cannings	of a barrow cemetery, and a probab	
DESIGNATION:	Scheduled Monument	LIST ENTRY NUMBER:	1013773	
CONDITION:	Generally satisfactory but with significant localised problems	TREND:	Declining	
PRINCIPAL VULNERABILITY:	Animal burrowing - extensive	NEW ENTRY?:	No	
OWNER TYPE:	Crown	CONTACT:	Nick Croxson 07795 665645	
SITE NAME:	Enclosed Iron Age farmstead 450 metres south of	Down Barn on Bish	nop's Cannings Down, Bishops Canni	
DESIGNATION:	Scheduled Monument	LIST ENTRY NUMBER:	1013230	
CONDITION:	Extensive significant problems	TREND:	Unknown	
PRINCIPAL VULNERABILITY:	Arable ploughing	NEW ENTRY?:	No	
OWNER TYPE:	Crown	CONTACT:	Nick Croxson 07795 665645	
SITE NAME:	Five round barrows 1040 metres NNE of Baltic Farm forming part of a barrow cemetery on North Down, Bishops Cannings			
DESIGNATION:	Scheduled Monument	LIST ENTRY NUMBER:	1014737	
CONDITION:	Generally satisfactory but with significant localised problems	TREND:	Declining	
PRINCIPAL VULNERABILITY:	Animal burrowing - extensive	NEW ENTRY?:	No	
OWNER TYPE:	Crown	CONTACT:	Nick Croxson 07795 665645	

- Immediate risk of further rapid deterioration or loss of fabric; no
- solution agreed. Immediate risk of further rapid deterioration or loss of fabric; solution agreed but not yet
- implemented.

 C Slow decay; no solution agreed.
- D Slow decay; solution agreed but F not yet implemented.

 E Under repair or in fair to good repair, but no user identified; or under threat of vacancy with no obvious new user (applicable only to buildings capable of beneficial use) use).

Repair scheme in progress and (where applicable) end use or user identified; or functionally redundant buildings with new use agreed but not yet implemented.

NOTE Last year's priority category is shown in brackets (otherwise, New Entry is noted).

ABBREVIATIONS

HERITAGE AT RISK 2016 / SOL	JTH WEST / WILTSHIRE (UA)		
SITE NAME:	Four bowl barrows forming part of a cemetery 270 Cannings	metres east of lor	ng barrow on Roughridge Hill, Bishop
DESIGNATION:	Scheduled Monument	LIST ENTRY NUMBER:	1014027
CONDITION:	Extensive significant problems	TREND:	Unknown
PRINCIPAL VULNERABILITY:	Arable ploughing	NEW ENTRY?:	No
OWNER TYPE:	Crown	CONTACT:	Nick Croxson 07795 665645
SITE NAME:	Group of three bowl barrows 250 metres north ea	ast of Shepherds' Sh	hore, Bishops Cannings
DESIGNATION:	Scheduled Monument	LIST ENTRY NUMBER:	1013232
CONDITION:	Extensive significant problems	TREND:	Unknown
PRINCIPAL VULNERABILITY:	Arable ploughing	NEW ENTRY?:	No
OWNER TYPE:	Crown	CONTACT:	Nick Croxson 07795 665645
SITE NAME:	Kitchen Barrow: a long barrow on Kitchen Barrow	Hill, Bishops Canr	nings
DESIGNATION:	Scheduled Monument	LIST ENTRY NUMBER:	1012519
CONDITION:	Generally unsatisfactory with major localised problems	TREND:	Declining
PRINCIPAL VULNERABILITY:	Animal burrowing - extensive	NEW ENTRY?:	No
OWNER TYPE:	Crown	CONTACT:	Nick Croxson 07795 665645
SITE NAME:	Long barrow 650 metres WSW of Shepherds' Sho	re, Bishops Canning	gs
DESIGNATION:	Scheduled Monument, RB	LIST ENTRY NUMBER:	1014030
CONDITION:	Extensive significant problems	TREND:	Unknown
PRINCIPAL VULNERABILITY:	Arable ploughing	NEW ENTRY?:	No
OWNER TYPE:	Crown	CONTACT:	Nick Croxson 07795 665645
SITE NAME:	Long barrow on Easton Down, Bishops Cannings		
DESIGNATION:	Scheduled Monument	LIST ENTRY NUMBER:	1013366
CONDITION:	Generally satisfactory but with significant localised problems	TREND:	Declining
PRINCIPAL VULNERABILITY:	Animal burrowing - extensive	NEW ENTRY?:	No
OWNER TYPE:	Crown	CONTACT:	Nick Croxson 07795 665645
SITE NAME:	Saucer barrow 600 metres west of Beckhampton E	Buildings, Bishops C	Cannings
DESIGNATION:	Scheduled Monument	LIST ENTRY NUMBER:	1012193
CONDITION:	Extensive significant problems	TREND:	Unknown
PRINCIPAL VULNERABILITY:	Arable ploughing	NEW ENTRY?:	No
OWNER TYPE:	Crown	CONTACT:	Nick Croxson 07795 665645
SITE NAME:	Two saucer barrows and a pair of bowl barrows 7 of a round barrow cemetery on Horton Down, Bis	50 metres SSW of shops Cannings	Beckhampton Plantation, forming par
DESIGNATION:	Scheduled Monument	LIST ENTRY NUMBER:	1012982
CONDITION:	Extensive significant problems	TREND:	Unknown
PRINCIPAL VULNERABILITY:	Arable clipping	NEW ENTRY?:	No
OWNER TYPE:	Crown	CONTACT:	Nick Croxson 07795 665645

- Immediate risk of further rapid deterioration or loss of fabric; no
- B Immediate risk of further rapid deterioration or loss of fabric; solution agreed but not yet implemented.

 C Slow decay; no solution agreed.

- D Slow decay; solution agreed but not yet implemented.

 E Under repair or in fair to good repair, but no user identified; or under threat of vacancy with no obvious new user (applicable only to buildings capable of beneficial use) use).

Repair scheme in progress and (where applicable) end use or user identified; or functionally redundant buildings with new use agreed but not yet implemented.

NOTE Last year's priority category is shown in brackets (otherwise, New Entry is noted).

ABBREVIATIONS

SITE NAME:	Bowl barrow 85 metres north of Bishopstrow Hou	ise, Bishopstrow	
DESIGNATION:	Scheduled Monument, CA	LIST ENTRY NUMBER:	1019507
CONDITION:	Generally unsatisfactory with major localised problems	TREND:	Declining
PRINCIPAL VULNERABILITY:	Animal burrowing - extensive	NEW ENTRY?:	No
OWNER TYPE:	Mixed, multiple owners	CONTACT:	Nick Croxson 07795 665645
SITE NAME:	Woodminton Down round barrow, Bower Chalke		
DESIGNATION:	Scheduled Monument	LIST ENTRY NUMBER:	1003729
CONDITION:	Extensive significant problems	TREND:	Unknown
PRINCIPAL VULNERABILITY:	Arable ploughing	NEW ENTRY?:	No
OWNER TYPE:	Private	CONTACT:	Nick Croxson 07795 665645
SITE NAME:	Corton long barrow, Boyton		
designation:	Scheduled Monument	LIST ENTRY NUMBER:	1010518
CONDITION:	Generally unsatisfactory with major localised problems	TREND:	Declining
PRINCIPAL VULNERABILITY:	Scrub/tree growth	NEW ENTRY?:	No
OWNER TYPE:	Commercial company	CONTACT:	Nick Croxson 07795 665645
SITE NAME:	Scrubbed Oak enclosure and linear boundary earth	work, Boyton	
DESIGNATION:	Scheduled Monument	LIST ENTRY NUMBER:	1017713
CONDITION:	Generally unsatisfactory with major localised problems	TREND:	Declining
PRINCIPAL VULNERABILITY:	Plant growth	NEW ENTRY?:	No
OWNER TYPE:	Private, multiple owners	CONTACT:	Nick Croxson 07795 665645
SITE NAME:	Long barrow on Cold Kitchen Hill, Brixton Deveri	II	
DESIGNATION:	Scheduled Monument	LIST ENTRY NUMBER:	1010416
CONDITION:	Generally satisfactory but with significant localised problems	TREND:	Declining
PRINCIPAL VULNERABILITY:	Animal burrowing - moderate	NEW ENTRY?:	No
OWNER TYPE:	Private	CONTACT:	Nick Croxson 07795 665645
SITE NAME:	Long barrow on Pertwood Down, 1400 metres no	rth west of Lower	Pertwood, Brixton Deverill
DESIGNATION:	Scheduled Monument	LIST ENTRY NUMBER:	1010463
CONDITION:	Generally satisfactory but with significant localised problems	TREND:	Declining
PRINCIPAL VULNERABILITY:	Animal burrowing - extensive	NEW ENTRY?:	No
OWNER TYPE:	Private	CONTACT:	Nick Croxson 07795 665645
SITE NAME:	Knowle Hill round barrow, Broad Chalke		
DESIGNATION:	Scheduled Monument	LIST ENTRY NUMBER:	1003033
CONDITION:	Extensive significant problems	TREND:	Unknown
PRINCIPAL VULNERABILITY:	Arable ploughing	NEW ENTRY?:	No
OWNER TYPE:	Private	CONTACT:	Nick Croxson 07795 665645

- Immediate risk of further rapid deterioration or loss of fabric; no
- B Immediate risk of further rapid deterioration or loss of fabric; solution agreed but not yet implemented.

 C Slow decay; no solution agreed.

- D Slow decay; solution agreed but not yet implemented.

 E Under repair or in fair to good repair, but no user identified; or under threat of vacancy with no obvious new user (applicable only to buildings capable of beneficial use) use).
 - Repair scheme in progress and (where applicable) end use or user identified; or functionally redundant buildings with new use agreed but not yet implemented.

NOTE Last year's priority category is shown in brackets (otherwise, New Entry is noted).

ABBREVIATIONS

HERITAGE AT RISK 2016 / SOU	JTH WEST / WILTSHIRE (UA)		
SITE NAME:	Round barrow 860 yards (786 metres) south eas	t of Knighton Hill Bu	ildings, Broad Chalke
DESIGNATION:	Scheduled Monument	LIST ENTRY NUMBER:	1004771
CONDITION:	Generally unsatisfactory with major localised problems	TREND:	Declining
PRINCIPAL VULNERABILITY:	Arable clipping	NEW ENTRY?:	No
OWNER TYPE:	Private	CONTACT:	Nick Croxson 07795 665645
SITE NAME:	Knighton Roman road (stretching from Reddish	Gore to reservoir), B	road Chalke / Bishopstone
DESIGNATION:	Scheduled Monument	LIST ENTRY NUMBER:	1003728
CONDITION:	Generally unsatisfactory with major localised problems	TREND:	Declining
PRINCIPAL VULNERABILITY:	Arable ploughing	NEW ENTRY?:	No
OWNER TYPE:	Private, multiple owners	CONTACT:	Nick Croxson 07795 665645
SITE NAME:	Roman road in Spye Park, Bromham		
DESIGNATION:	Scheduled Monument, part in RPG grade II	LIST ENTRY NUMBER:	1003010
CONDITION:	Generally unsatisfactory with major localised problems	TREND:	Improving
PRINCIPAL VULNERABILITY:	Arable clipping	NEW ENTRY?:	No
OWNER TYPE:	Mixed, multiple owners	CONTACT:	Nick Croxson 07795 665645
SITE NAME:	Bowl barrow: one of a group of round barrows	south of Bulford, Bulf	ord
DESIGNATION:	Scheduled Monument	LIST ENTRY NUMBER:	1009545
CONDITION:	Extensive significant problems	TREND:	Declining
PRINCIPAL VULNERABILITY:	Arable ploughing	NEW ENTRY?:	No
OWNER TYPE:	Government or agency	CONTACT:	Nick Croxson 07795 665645
SITE NAME:	Bowl barrow: one of a group of round barrows	south of Bulford, Bulf	ord
DESIGNATION:	Scheduled Monument	LIST ENTRY NUMBER:	1009564
CONDITION:	Generally unsatisfactory with major localised problems	TREND:	Declining
PRINCIPAL VULNERABILITY:	Arable ploughing	NEW ENTRY?:	No
OWNER TYPE:	Government or agency	CONTACT:	Nick Croxson 07795 665645
SITE NAME:	Bowl barrow: one of a group of round barrows	south of Bulford, Bulf	ord
DESIGNATION:	Scheduled Monument	LIST ENTRY NUMBER:	1009602
CONDITION:	Extensive significant problems	TREND:	Declining
PRINCIPAL VULNERABILITY:	Arable ploughing	NEW ENTRY?:	No
OWNER TYPE:	Government or agency	CONTACT:	Nick Croxson 07795 665645
SITE NAME:	Bowl barrow: one of a group of round barrows	south of Bulford, Bulf	ord
DESIGNATION:	Scheduled Monument	LIST ENTRY NUMBER:	1009604
CONDITION:	Extensive significant problems	TREND:	Declining
PRINCIPAL VULNERABILITY:	Arable ploughing	NEW ENTRY?:	No
OWNER TYPE:	Government or agency	CONTACT:	Nick Croxson 07795 665645

- Immediate risk of further rapid deterioration or loss of fabric; no
- B Immediate risk of further rapid deterioration or loss of fabric; solution agreed but not yet implemented.

 C Slow decay; no solution agreed.

- D Slow decay; solution agreed but not yet implemented.

 E Under repair or in fair to good repair, but no user identified; or under threat of vacancy with no obvious new user (applicable only to buildings capable of beneficial use) use).

Repair scheme in progress and (where applicable) end use or user identified; or functionally redundant buildings with new use agreed but not yet implemented.

NOTE Last year's priority category is shown in brackets (otherwise, New Entry is noted).

ABBREVIATIONS

SITE NAME:	Bowl barrow: one of a group of round barrows so	uth of Bulford, Bulf	ord	
DESIGNATION:	Scheduled Monument	LIST ENTRY NUMBER:	1009605	
CONDITION:	Generally unsatisfactory with major localised problems	TREND:	Declining	
PRINCIPAL VULNERABILITY:	Arable ploughing	NEW ENTRY?:	No	
WNER TYPE:	Government or agency	CONTACT:	Nick Croxson 07795 665645	
TE NAME:	Long barrow at Longbarrow Clump, Bulford			
DESIGNATION:	Scheduled Monument	LIST ENTRY NUMBER:	1015215	
CONDITION:	Generally unsatisfactory with major localised problems	TREND:	Declining	
PRINCIPAL VULNERABILITY:	Scrub/tree growth	NEW ENTRY?:	Yes	
OWNER TYPE:	Private	CONTACT:	Nick Croxson 07795 665645	
SITE NAME:	Long barrow 240 metres south west of Green Bar	row Farm, Castle (Combe	
DESIGNATION:	Scheduled Monument	LIST ENTRY NUMBER:	1018419	
CONDITION:	Extensive significant problems	TREND:	Declining	
PRINCIPAL VULNERABILITY:	Arable ploughing	NEW ENTRY?:	No	
OWNER TYPE:	Private	CONTACT:	Nick Croxson 07795 665645	
ITE NAME:	Bowl barrow 350 metres north east of White Horse Plantation, Cherhill			
DESIGNATION:	Scheduled Monument	LIST ENTRY NUMBER:	1010134	
CONDITION:	Generally unsatisfactory with major localised problems	TREND:	Declining	
PRINCIPAL VULNERABILITY:	Arable clipping	NEW ENTRY?:	No	
OWNER TYPE:	Private	CONTACT:	Nick Croxson 07795 665645	
SITE NAME:	Bowl barrow 700 metres south east of Field Barn,	Chicklade		
DESIGNATION:	Scheduled Monument	LIST ENTRY NUMBER:	1015937	
CONDITION:	Extensive significant problems	TREND:	Declining	
PRINCIPAL VULNERABILITY:	Arable ploughing	NEW ENTRY?:	No	
OWNER TYPE:	Commercial company	CONTACT:	Nick Croxson 07795 665645	
SITE NAME:	Clarendon Palace, Clarendon Park			
DESIGNATION:	Scheduled Monument, LB grade II	LIST ENTRY NUMBER:	1002996	
CONDITION:	Generally satisfactory but with significant localised problems	TREND:	Declining	
PRINCIPAL VULNERABILITY:	Plant growth	NEW ENTRY?:	Yes	
OWNER TYPE:	Private	CONTACT:	Nick Croxson 07795 665645	
SITE NAME:	Bowl barrow, part of the round barrow cemetery	south of Codford [Down, Codford	
DESIGNATION:	Scheduled Monument	LIST ENTRY NUMBER:	1016557	
CONDITION:	Extensive significant problems	TREND:	Unknown	
PRINCIPAL VULNERABILITY:	Arable ploughing	NEW ENTRY?:	No	
OWNER TYPE:	Private, multiple owners	CONTACT:	Nick Croxson 07795 66564	

- Immediate risk of further rapid deterioration or loss of fabric; no
- B Immediate risk of further rapid deterioration or loss of fabric; solution agreed but not yet implemented.

 C Slow decay; no solution agreed.

- D Slow decay; solution agreed but not yet implemented.

 E Under repair or in fair to good repair, but no user identified; or under threat of vacancy with no obvious new user (applicable only to buildings capable of beneficial use) use).

Repair scheme in progress and (where applicable) end use or user identified; or functionally redundant buildings with new use agreed but not yet implemented.

NOTE Last year's priority category is shown in brackets (otherwise, New Entry is noted).

SITE NAME:	Three bowl barrows in Colerne Park, 450 metres	north of Keeper's C	Cottage, Colerne
DESIGNATION:	Scheduled Monument	LIST ENTRY NUMBER:	1010758
CONDITION:	Generally unsatisfactory with major localised problems	TREND:	Unknown
PRINCIPAL VULNERABILITY:	Arable clipping	NEW ENTRY?:	No
OWNER TYPE:	Private	CONTACT:	Nick Croxson 07795 665645
SITE NAME:	Bowl barrow on Wick Down, Collingbourne Ducis	i	
DESIGNATION:	Scheduled Monument	LIST ENTRY NUMBER:	1012510
CONDITION:	Generally unsatisfactory with major localised problems	TREND:	Unknown
PRINCIPAL VULNERABILITY:	Arable clipping	NEW ENTRY?:	No
OWNER TYPE:	Private, multiple owners	CONTACT:	Nick Croxson 07795 665645
SITE NAME:	Bowl barrow 650 metres east of Summer Down Fa	arm, Collingbourne	Kingston
DESIGNATION:	Scheduled Monument	LIST ENTRY NUMBER:	1012544
CONDITION:	Generally unsatisfactory with major localised problems	TREND:	Unknown
PRINCIPAL VULNERABILITY:	Arable clipping	NEW ENTRY?:	No
OWNER TYPE:	Private	CONTACT:	Nick Croxson 07795 665645
ITE NAME:	Two bowl barrows 400 metres south of Summer E	Down Farm, Colling	bourne Kingston
DESIGNATION:	Scheduled Monument	LIST ENTRY NUMBER:	1012518
CONDITION:	Generally satisfactory but with significant localised problems	TREND:	Unknown
PRINCIPAL VULNERABILITY:	Arable clipping	NEW ENTRY?:	No
OWNER TYPE:	Commercial company	CONTACT:	Nick Croxson 07795 665645
SITE NAME:	Crowdown Clump earthwork (Godsbury), Colling	bourne Kingston / I	Burbage
DESIGNATION:	Scheduled Monument	LIST ENTRY NUMBER:	1004759
CONDITION:	Generally unsatisfactory with major localised problems	TREND:	Declining
PRINCIPAL VULNERABILITY:	Arable clipping	NEW ENTRY?:	No
OWNER TYPE:	Private	CONTACT:	Nick Croxson 07795 665645
SITE NAME:	Bowl barrow on Little Toyd Down, 650 metres so	uth west of Grims	Lodge Farm, Coombe Bissett
DESIGNATION:	Scheduled Monument	LIST ENTRY NUMBER:	1015704
CONDITION:	Extensive significant problems	TREND:	Unknown
PRINCIPAL VULNERABILITY:	Arable ploughing	NEW ENTRY?:	No
OWNER TYPE:	Private	CONTACT:	Nick Croxson 07795 665645
SITE NAME:	Moated site and surrounding earthwork enclosure,	100 metres south	of Chelworth Farm, Cricklade
DESIGNATION:	Scheduled Monument	LIST ENTRY NUMBER:	1013353
CONDITION:	Generally unsatisfactory with major localised problems	TREND:	Declining
PRINCIPAL VULNERABILITY:	Dumping	NEW ENTRY?:	No
OWNER TYPE:	Commercial company	CONTACT:	Nick Croxson 07795 665645

- Immediate risk of further rapid deterioration or loss of fabric; no
- B Immediate risk of further rapid deterioration or loss of fabric; solution agreed but not yet implemented.

 C Slow decay; no solution agreed.

- D Slow decay; solution agreed but F not yet implemented.

 E Under repair or in fair to good repair, but no user identified; or under threat of vacancy with no obvious new user (applicable only to buildings capable of beneficial use) use).

Repair scheme in progress and (where applicable) end use or user identified; or functionally redundant buildings with new use agreed but not yet implemented.

NOTE Last year's priority category is shown in brackets (otherwise, New Entry is noted).

ABBREVIATIONS

SITE NAME:	Devizes Castle, Devizes		
DESIGNATION:	Scheduled Monument and Listed Building grade II, 3 LBs, CA	LIST ENTRY NUMBER:	1021375 and 1249362
CONDITION:	Extensive significant problems	TREND:	Declining
PRINCIPAL VULNERABILITY:	Collapse	NEW ENTRY?:	No
OWNER TYPE:	Private, multiple owners	CONTACT:	Hugh Beamish 0117 975 0726
SITE NAME:	Nine bowl barrows, two disc barrows and two saud cemetery on Durrington Down, Durrington	cer barrows formi	ng the majority of a round barrow
DESIGNATION:	Scheduled Monument, WHS	LIST ENTRY NUMBER:	1008943
CONDITION:	Generally satisfactory but with significant localised problems	TREND:	Declining
PRINCIPAL VULNERABILITY:	Animal burrowing - extensive	NEW ENTRY?:	No
OWNER TYPE:	Government or agency	CONTACT:	Nick Croxson 07795 665645
SITE NAME:	Berwick Coombe ditch, Donhead St. Andrew / Ber	wick St. John	
DESIGNATION:	Scheduled Monument	LIST ENTRY NUMBER:	1005587
CONDITION:	Generally satisfactory but with significant localised problems	TREND:	Declining
PRINCIPAL VULNERABILITY:	Arable clipping	NEW ENTRY?:	No
OWNER TYPE:	Private, multiple owners	CONTACT:	Nick Croxson 07795 665645
SITE NAME:	Ogbury camp, Durnford		
DESIGNATION:	Scheduled Monument	LIST ENTRY NUMBER:	1005677
CONDITION:	Generally satisfactory but with significant localised problems	TREND:	Improving
PRINCIPAL VULNERABILITY:	Arable ploughing	NEW ENTRY?:	No
OWNER TYPE:	Private	CONTACT:	Nick Croxson 07795 665645
SITE NAME:	Nine round barrows forming a round barrow ceme Durrington	tery 400 metres n	orth of the eastern end of The Cursu
DESIGNATION:	Scheduled Monument, WHS	LIST ENTRY NUMBER:	1009067
CONDITION:	Generally satisfactory but with significant localised problems	TREND:	Improving
PRINCIPAL VULNERABILITY:	Animal burrowing - extensive	NEW ENTRY?:	No
OWNER TYPE:	Government or agency	CONTACT:	Nick Croxson 07795 665645
SITE NAME:	Long barrow on Ashmore Down, 775 metres north	of Ashgrove Cot	tages, Donhead St. Mary
DESIGNATION:	Scheduled Monument	LIST ENTRY NUMBER:	1015938
CONDITION:	Generally unsatisfactory with major localised problems	TREND:	Declining
PRINCIPAL VULNERABILITY:	Animal burrowing - extensive	NEW ENTRY?:	No
OWNER TYPE:	Mixed, multiple owners	CONTACT:	Nick Croxson 07795 665645
SITE NAME:	East Kennett long barrow, 600 metres south of East	t Kennett church,	East Kennett
DESIGNATION:	Scheduled Monument, WHS	LIST ENTRY NUMBER:	1012323
CONDITION:	Generally unsatisfactory with major localised problems	TREND:	Declining
PRINCIPAL VULNERABILITY:	Animal burrowing - extensive	NEW ENTRY?:	No
OWNER TYPE:	Private	CONTACT:	Nick Croxson 07795 665645

- Immediate risk of further rapid deterioration or loss of fabric; no
- solution agreed. Immediate risk of further rapid deterioration or loss of fabric; solution agreed but not yet
- implemented.

 C Slow decay; no solution agreed.
- D Slow decay; solution agreed but not yet implemented.

 E Under repair or in fair to good repair, but no user identified; or under threat of vacancy with no obvious new user (applicable only to buildings capable of beneficial use) use).

Repair scheme in progress and (where applicable) end use or user identified; or functionally redundant buildings with new use agreed but not yet implemented.

NOTE Last year's priority category is shown in brackets (otherwise, New Entry is noted).

ABBREVIATIONS

Long barrow 600 yards (550 metres) south east of Vanity, Downton / Whitsbury			
DESIGNATION:	Scheduled Monument	LIST ENTRY NUMBER:	1003004
CONDITION:	Generally satisfactory but with significant localised problems	TREND:	Declining
PRINCIPAL VULNERABILITY:	Vehicle damage/erosion - extensive	NEW ENTRY?:	No
OWNER TYPE:	Private	CONTACT:	Nick Croxson 07795 665645
SITE NAME:	Round barrow on Easton Down, Easton		
DESIGNATION:	Scheduled Monument	LIST ENTRY NUMBER:	1005693
CONDITION:	Extensive significant problems	TREND:	Declining
PRINCIPAL VULNERABILITY:	Arable ploughing	NEW ENTRY?:	No
OWNER TYPE:	Private	CONTACT:	Nick Croxson 07795 665645
SITE NAME:	Edington Priory (site of), Edington		
DESIGNATION:	Scheduled Monument, LB grade I, CA	LIST ENTRY NUMBER:	1004709
CONDITION:	Generally satisfactory but with significant localised problems	TREND:	Stable
PRINCIPAL VULNERABILITY:	Collapse	NEW ENTRY?:	No
OWNER TYPE:	Private, multiple owners	CONTACT:	Nick Croxson 07795 665645
SITE NAME:	Long barrow, Tinhead Hill, Edington		
DESIGNATION:	Scheduled Monument	LIST ENTRY NUMBER:	1009783
CONDITION:	Generally unsatisfactory with major localised problems	TREND:	Declining
PRINCIPAL VULNERABILITY:	Animal burrowing - Badger - extensive	NEW ENTRY?:	No
OWNER TYPE:	Government or agency	CONTACT:	Nick Croxson 07795 665645
SITE NAME:	North Hill round barrows, Grafton		
DESIGNATION:	Scheduled Monument	LIST ENTRY NUMBER:	1004746
CONDITION:	Extensive significant problems	TREND:	Unknown
PRINCIPAL VULNERABILITY:	Arable ploughing	NEW ENTRY?:	No
OWNER TYPE:	Private, multiple owners	CONTACT:	Nick Croxson 07795 665645
SITE NAME:	Bowl barrow 100 metres north of Great Botley Co	opse, Grafton / Sha	lbourne
DESIGNATION:	Scheduled Monument	LIST ENTRY NUMBER:	1012301
CONDITION:	Extensive significant problems	TREND:	Declining
PRINCIPAL VULNERABILITY:	Arable clipping	NEW ENTRY?:	No
OWNER TYPE:	Commercial company	CONTACT:	Nick Croxson 07795 665645
SITE NAME:	Romano-British kilns 150 yards (135 metres) SSW	of Tottenham Hou	se, Great Bedwyn
DESIGNATION:	Scheduled Monument, RPG grade II*	LIST ENTRY NUMBER:	1004706
CONDITION:	Generally unsatisfactory with major localised problems	TREND:	Stable
PRINCIPAL VULNERABILITY:	Development requiring planning permission	NEW ENTRY?:	No
OWNER TYPE:	Private, multiple owners	CONTACT:	Nick Croxson 07795 665645

- Immediate risk of further rapid deterioration or loss of fabric; no
- B Immediate risk of further rapid deterioration or loss of fabric; solution agreed but not yet implemented.

 C Slow decay; no solution agreed.

- D Slow decay; solution agreed but not yet implemented.

 E Under repair or in fair to good repair, but no user identified; or under threat of vacancy with no obvious new user (applicable only to buildings capable of beneficial use) use).
 - Repair scheme in progress and (where applicable) end use or user identified; or functionally redundant buildings with new use agreed but not yet implemented.

NOTE Last year's priority category is shown in brackets (otherwise, New Entry is noted).

DESIGNATION:	Grovely Castle and earthworks north of Grovely Wood, Great Wishford / Steeple Langford / Barford St Martin				
	Scheduled Monument	LIST ENTRY NUMBER:	1005604		
CONDITION:	Generally unsatisfactory with major localised problems	TREND:	Unknown		
PRINCIPAL VULNERABILITY:	Arable ploughing	NEW ENTRY?:	No		
OWNER TYPE:	Private	CONTACT:	Nick Croxson 07795 665645		
ITE NAME:	Bowl barrow 340 metres east of Holly Bush Farm	m, Grittleton			
DESIGNATION:	Scheduled Monument	LIST ENTRY NUMBER:	1018418		
CONDITION:	Extensive significant problems	TREND:	Unknown		
PRINCIPAL VULNERABILITY:	Arable ploughing	NEW ENTRY?:	No		
OWNER TYPE:	Private	CONTACT:	Nick Croxson 07795 665645		
ITE NAME:	Bell barrow 250 metres NNE of the sports grou Down, Idmiston	nd: one of a group of	round barrows north west of Idmist		
DESIGNATION:	Scheduled Monument	LIST ENTRY NUMBER:	1013971		
CONDITION:	Generally unsatisfactory with major localised problems	TREND:	Declining		
PRINCIPAL VULNERABILITY:	Arable clipping	NEW ENTRY?:	No		
OWNER TYPE:	Government or agency	CONTACT:	Nick Croxson 07795 665645		
ITE NAME:	Bell barrow, three bowl barrows and gas testing trenches on Idmiston Down, Idmiston				
DESIGNATION:	Scheduled Monument	LIST ENTRY NUMBER:	1014818		
CONDITION:	Generally unsatisfactory with major localised problems	TREND:	Declining		
RINCIPAL VULNERABILITY:	Animal burrowing - extensive	NEW ENTRY?:	No		
OWNER TYPE:	Government or agency	CONTACT:	Nick Croxson 07795 665645		
SITE NAME:	Bowl barrow 260 metres SSE of the southern cobarrows on Porton Down, Idmiston	orner of Moll Harris's	Clump: one of a group of round		
DESIGNATION:	Scheduled Monument	LIST ENTRY NUMBER:	1014096		
CONDITION:	Generally unsatisfactory with major localised problems	TREND:	Declining		
RINCIPAL VULNERABILITY:	Animal burrowing - extensive	NEW ENTRY?:	No		
OWNER TYPE:	Government or agency	CONTACT:	Nick Croxson 07795 665645		
ITE NAME:	Bowl barrow 440 metres SSW of the southern of barrows on Porton Down, Idmiston	orner of Moll Harris'	s Clump: one of a group of round		
DESIGNATION:	Scheduled Monument	LIST ENTRY NUMBER:	1014094		
	Generally unsatisfactory with major localised problems	TREND:	Declining		
CONDITION:					
	Animal burrowing - extensive	NEW ENTRY?:	No		
RINCIPAL VULNERABILITY:	Animal burrowing - extensive Government or agency	NEW ENTRY?: CONTACT:	No Nick Croxson 07795 665645		
RINCIPAL VULNERABILITY: DWNER TYPE:		CONTACT:	Nick Croxson 07795 665645		
PRINCIPAL VULNERABILITY: DWNER TYPE: SITE NAME: DESIGNATION:	Government or agency Bowl barrow 530 metres SSW of the southern of	CONTACT:	Nick Croxson 07795 665645		
PRINCIPAL VULNERABILITY: DWNER TYPE: ITE NAME:	Bowl barrow 530 metres SSW of the southern obarrows on Porton Down, Idmiston	CONTACT:	Nick Croxson 07795 665645 s Clump: one of a group of round		
PRINCIPAL VULNERABILITY: DWNER TYPE: ITE NAME: DESIGNATION:	Bowl barrow 530 metres SSW of the southern of barrows on Porton Down, Idmiston Scheduled Monument Generally unsatisfactory with major localised	CONTACT: CORNER OF MOII Harris' LIST ENTRY NUMBER:	Nick Croxson 07795 665645 s Clump: one of a group of round 1014092		

- Immediate risk of further rapid deterioration or loss of fabric; no
- solution agreed. Immediate risk of further rapid deterioration or loss of fabric; solution agreed but not yet
- implemented.

 C Slow decay; no solution agreed.
- D Slow decay; solution agreed but not yet implemented.

 E Under repair or in fair to good repair, but no user identified; or under threat of vacancy with no obvious new user (applicable only to buildings capable of beneficial use) use).

Repair scheme in progress and (where applicable) end use or user identified; or functionally redundant buildings with new use agreed but not yet implemented.

NOTE Last year's priority category is shown in brackets (otherwise, New Entry is noted).

HERITAGE AT RISK 2016 / SOU	ITH WEST / WILTSHIRE (UA)				
SITE NAME:	Bowl barrow 535 metres SSW of the southern of barrows on Porton Down, Idmiston	corner of Moll Harris'	s Clump: one of a group of round		
DESIGNATION:	Scheduled Monument	LIST ENTRY NUMBER:	1014093		
CONDITION:	Generally unsatisfactory with major localised problems	TREND:	Declining		
PRINCIPAL VULNERABILITY:	Animal burrowing - extensive	NEW ENTRY?:	No		
OWNER TYPE:	Government or agency	CONTACT:	Nick Croxson 07795 665645		
SITE NAME:	Bronze Age enclosure and two bowl barrows 52 Down, Idmiston	20 metres north east o	of Moll Harris's Clump on Idmiston		
DESIGNATION:	Scheduled Monument	LIST ENTRY NUMBER:	1014819		
CONDITION:	Generally unsatisfactory with major localised problems	TREND:	Declining		
PRINCIPAL VULNERABILITY:	Animal burrowing - extensive	NEW ENTRY?:	No		
OWNER TYPE:	Government or agency	CONTACT:	Nick Croxson 07795 665645		
SITE NAME:	Long barrow 140 metres WSW of the Battery F	Hill triangulation point	, Idmiston		
DESIGNATION:	Scheduled Monument	LIST ENTRY NUMBER:	1014089		
CONDITION:	Generally unsatisfactory with major localised problems	TREND:	Declining		
PRINCIPAL VULNERABILITY:	Animal burrowing - extensive	NEW ENTRY?:	No		
OWNER TYPE:	Government or agency	CONTACT:	Nick Croxson 07795 665645		
SITE NAME:	Saucer barrow 400 metres north east of the spo Idmiston Down, Idmiston	orts ground: one of a g	group of round barrows north west of		
DESIGNATION:	Scheduled Monument	LIST ENTRY NUMBER:	1013970		
CONDITION:	Generally unsatisfactory with major localised problems	TREND:	Declining		
PRINCIPAL VULNERABILITY:	Animal burrowing - extensive	NEW ENTRY?:	No		
OWNER TYPE:	Government or agency	CONTACT:	Nick Croxson 07795 665645		
SITE NAME:	Two bowl barrows 265 metres south of the sou round barrows on Porton Down, Idmiston	thern corner of Moll	Harris's Clump: part of a group of		
DESIGNATION:	Scheduled Monument	LIST ENTRY NUMBER:	1014095		
CONDITION:	Generally unsatisfactory with major localised problems	TREND:	Declining		
PRINCIPAL VULNERABILITY:	Animal burrowing - extensive	NEW ENTRY?:	No		
OWNER TYPE:	Government or agency	CONTACT:	Nick Croxson 07795 665645		
SITE NAME:	Two disc barrows and two bowl barrows 900 m	Two disc barrows and two bowl barrows 900 metres north of Moll Harris's Clump on Idmiston Down,			
DESIGNATION:	Scheduled Monument	LIST ENTRY NUMBER:	1015557		
CONDITION:	Generally unsatisfactory with major localised problems	TREND:	Declining		
PRINCIPAL VULNERABILITY:	Animal burrowing - extensive	NEW ENTRY?:	No		
OWNER TYPE:	Government or agency	CONTACT:	Nick Croxson 07795 665645		

- Immediate risk of further rapid deterioration or loss of fabric; no
- B Immediate risk of further rapid deterioration or loss of fabric; solution agreed but not yet implemented.

 C Slow decay; no solution agreed.

- D Slow decay; solution agreed but F not yet implemented.

 E Under repair or in fair to good repair, but no user identified; or under threat of vacancy with no obvious new user (applicable only to buildings capable of beneficial use) use).

Repair scheme in progress and (where applicable) end use or user identified; or functionally redundant buildings with new use agreed but not yet implemented.

NOTE Last year's priority category is shown in brackets (otherwise, New Entry is noted).

ABBREVIATIONS

SITE NAME:	Bell barrow, bowl barrow and section of hollow w Winterslow	ay 600 metres NN	W of Long Orchard, Idmiston /
DESIGNATION:	Scheduled Monument	LIST ENTRY NUMBER:	1013983
CONDITION:	Generally unsatisfactory with major localised problems	TREND:	Declining
PRINCIPAL VULNERABILITY:	Animal burrowing - extensive	NEW ENTRY?:	No
OWNER TYPE:	Government or agency	CONTACT:	Nick Croxson 07795 665645
SITE NAME:	Bowl barrow 200 metres south west of Keysley Fa	rm, Kingston Deve	rill
DESIGNATION:	Scheduled Monument	LIST ENTRY NUMBER:	1010405
CONDITION:	Generally unsatisfactory with major localised problems	TREND:	Unknown
PRINCIPAL VULNERABILITY:	Arable clipping	NEW ENTRY?:	No
OWNER TYPE:	Private, multiple owners	CONTACT:	Nick Croxson 07795 665645
SITE NAME:	Bowl barrow on Keysley Down, 250 metres west of Deverill	of the A350 Warm	inster-Shaftesbury Road, Kingston
DESIGNATION:	Scheduled Monument	LIST ENTRY NUMBER:	1013877
CONDITION:	Generally unsatisfactory with major localised problems	TREND:	Declining
PRINCIPAL VULNERABILITY:	Animal burrowing - extensive	NEW ENTRY?:	No
OWNER TYPE:	Private	CONTACT:	Nick Croxson 07795 665645
SITE NAME:	Moated site and fishponds south east of Rowden F	arm, Lacock	
designation:	Scheduled Monument, CA	LIST ENTRY NUMBER:	1013876
CONDITION:	Generally satisfactory but with significant localised problems	TREND:	Declining
PRINCIPAL VULNERABILITY:	Plant growth	NEW ENTRY?:	No
OWNER TYPE:	Private	CONTACT:	Nick Croxson 07795 665645
SITE NAME:	Settlement west of Latton, Latton		
DESIGNATION:	Scheduled Monument	LIST ENTRY NUMBER:	1004689
CONDITION:	Extensive significant problems	TREND:	Declining
PRINCIPAL VULNERABILITY:	Mineral extraction/related subsidence	NEW ENTRY?:	No
OWNER TYPE:	Commercial company	CONTACT:	Nick Croxson 07795 665645
SITE NAME:	Medieval pottery kilns, Milford Farm, Laverstock		
DESIGNATION:	Scheduled Monument	LIST ENTRY NUMBER:	1003252
CONDITION:	Extensive significant problems	TREND:	Unknown
PRINCIPAL VULNERABILITY:	Arable ploughing	NEW ENTRY?:	No
OWNER TYPE:	Mixed, multiple owners	CONTACT:	Nick Croxson 07795 665645
SITE NAME:	Bell barrow on Rook Hill, 200 metres west of Pert	wood Wood, Long	gbridge Deverill
DESIGNATION:	Scheduled Monument	LIST ENTRY NUMBER:	1010470
CONDITION:	Generally unsatisfactory with major localised problems	TREND:	Unknown
PRINCIPAL VULNERABILITY:	Arable clipping	NEW ENTRY?:	No
OWNER TYPE:	Private	CONTACT:	Nick Croxson 07795 665645

- Immediate risk of further rapid deterioration or loss of fabric; no
- solution agreed. Immediate risk of further rapid deterioration or loss of fabric; solution agreed but not yet
- implemented.

 C Slow decay; no solution agreed.
- D Slow decay; solution agreed but not yet implemented.

 E Under repair or in fair to good repair, but no user identified; or under threat of vacancy with no obvious new user (applicable only to buildings capable of beneficial use) use).

Repair scheme in progress and (where applicable) end use or user identified; or functionally redundant buildings with new use agreed but not yet implemented.

NOTE Last year's priority category is shown in brackets (otherwise, New Entry is noted).

ABBREVIATIONS

SITE NAME:	Two saucer barrows 775 metres south east of Ro	dmead Farm, Maide	n Bradley with Yarnfield
DESIGNATION:	Scheduled Monument	LIST ENTRY NUMBER:	1017697
CONDITION:	Extensive significant problems	TREND:	Unknown
PRINCIPAL VULNERABILITY:	Arable ploughing	NEW ENTRY?:	No
OWNER TYPE:	Commercial company	CONTACT:	Nick Croxson 07795 665645
SITE NAME:	Bowl barrow 190 metres north east of Burton Fai	rm, Mere	
designation:	Scheduled Monument	LIST ENTRY NUMBER:	1017711
CONDITION:	Generally unsatisfactory with major localised problems	TREND:	Declining
PRINCIPAL VULNERABILITY:	Arable clipping	NEW ENTRY?:	No
OWNER TYPE:	Crown	CONTACT:	Nick Croxson 07795 665645
SITE NAME:	Two round barrows in Chaddenwick Furze, Mere		
DESIGNATION:	Scheduled Monument	LIST ENTRY NUMBER:	1015945
CONDITION:	Extensive significant problems	TREND:	Improving
PRINCIPAL VULNERABILITY:	Arable clipping	NEW ENTRY?:	No
OWNER TYPE:	Private	CONTACT:	Nick Croxson 07795 665645
SITE NAME:	Black Field Roman site, Mildenhall		
DESIGNATION:	Scheduled Monument	LIST ENTRY NUMBER:	1004726
CONDITION:	Extensive significant problems	TREND:	Declining
PRINCIPAL VULNERABILITY:	Arable ploughing	NEW ENTRY?:	No
OWNER TYPE:	Commercial company	CONTACT:	Nick Croxson 07795 665645
SITE NAME:	Camp on Forest Hill, Mildenhall / Savernake / Mar	lborough	
DESIGNATION:	Scheduled Monument	LIST ENTRY NUMBER:	1004697
CONDITION:	Extensive significant problems	TREND:	Declining
PRINCIPAL VULNERABILITY:	Arable ploughing	NEW ENTRY?:	No
OWNER TYPE:	Commercial company, multiple owners	CONTACT:	Nick Croxson 07795 665645
SITE NAME:	Bowl barrow 200 metres north east of Everleigh A	Ashes, Milton Lilbou	rne
DESIGNATION:	Scheduled Monument	LIST ENTRY NUMBER:	1009543
CONDITION:	Generally satisfactory but with significant localised problems	TREND:	Unknown
PRINCIPAL VULNERABILITY:	Arable clipping	NEW ENTRY?:	No
OWNER TYPE:	Private	CONTACT:	Nick Croxson 07795 665645
SITE NAME:	Roman tile and brick kiln site 1000 yards (900 me	tres) west of Tidling	Corner, Minety
DESIGNATION:	Scheduled Monument	LIST ENTRY NUMBER:	1004702
DESIGNATION.		TREND:	Stable
	Extensive significant problems		Stable
CONDITION:	Extensive significant problems Arable ploughing	NEW ENTRY?:	No
CONDITION: PRINCIPAL VULNERABILITY:	· .	NEW ENTRY?: CONTACT:	
CONDITION: PRINCIPAL VULNERABILITY: OWNER TYPE:	Arable ploughing	CONTACT:	No
CONDITION: PRINCIPAL VULNERABILITY: OWNER TYPE: SITE NAME:	Arable ploughing Private	CONTACT:	No
CONDITION: PRINCIPAL VULNERABILITY: OWNER TYPE: SITE NAME: DESIGNATION: CONDITION:	Arable ploughing Private Bowl barrow 900 metres north of Down Farm, N	CONTACT:	No Nick Croxson 07795 665645

- Immediate risk of further rapid deterioration or loss of fabric; no
- solution agreed. Immediate risk of further rapid deterioration or loss of fabric; solution agreed but not yet
- implemented.

 C Slow decay; no solution agreed.
- D Slow decay; solution agreed but F not yet implemented.

 E Under repair or in fair to good repair, but no user identified; or under threat of vacancy with no obvious new user (applicable only to buildings capable of beneficial use) use).
 - Repair scheme in progress and (where applicable) end use or user identified; or functionally redundant buildings with new use agreed but not yet implemented.

NOTE Last year's priority category is shown in brackets (otherwise, New Entry is noted).

ABBREVIATIONS

SITE NAME:	Long barrow 400 metres north west of Fox Cov	ert, Nettleton	
designation:	Scheduled Monument	LIST ENTRY NUMBER:	1010396
CONDITION:	Extensive significant problems	TREND:	Declining
PRINCIPAL VULNERABILITY:	Arable ploughing	NEW ENTRY?:	No
OWNER TYPE:	Other not for profit group	CONTACT:	Nick Croxson 07795 665645
SITE NAME:	Early medieval settlement, palace, church and Br Norton	onze Age ring ditches	340 metres east of Cowage Farm,
DESIGNATION:	Scheduled Monument	LIST ENTRY NUMBER:	1018389
CONDITION:	Extensive significant problems	TREND:	Unknown
PRINCIPAL VULNERABILITY:	Arable ploughing	NEW ENTRY?:	No
OWNER TYPE:	Mixed, multiple owners	CONTACT:	Nick Croxson 07795 665645
SITE NAME:	Bowl barrow: one of a group of dispersed barro	ws south east of Nor	ton Plantation, Norton Bavant
DESIGNATION:	Scheduled Monument	LIST ENTRY NUMBER:	1009830
CONDITION:	Extensive significant problems	TREND:	Stable
PRINCIPAL VULNERABILITY:	Arable ploughing	NEW ENTRY?:	No
OWNER TYPE:	Government or agency	CONTACT:	Nick Croxson 07795 665645
SITE NAME:	Round barrow on the south side of Cotley Hill,	Norton Bavant	
DESIGNATION:	Scheduled Monument	LIST ENTRY NUMBER:	1009835
CONDITION:	Extensive significant problems	TREND:	Declining
PRINCIPAL VULNERABILITY:	Arable ploughing	NEW ENTRY?:	No
OWNER TYPE:	Government or agency	CONTACT:	Nick Croxson 07795 665645
	o ,		1 1101 01 000011 07 7 7 5 0000 15
SITE NAME:	Barrow on Coombe Down, 1070 yards (980 me		
	<u> </u>		
DESIGNATION:	Barrow on Coombe Down, 1070 yards (980 me Andrew	tres) north east of Up	pper Poughcombe, Ogbourne St.
designation: Condition:	Barrow on Coombe Down, 1070 yards (980 me Andrew Scheduled Monument Generally unsatisfactory with major localised	tres) north east of Up	oper Poughcombe, Ogbourne St.
DESIGNATION: CONDITION: PRINCIPAL VULNERABILITY:	Barrow on Coombe Down, 1070 yards (980 me Andrew Scheduled Monument Generally unsatisfactory with major localised problems	tres) north east of Up	oper Poughcombe, Ogbourne St. 1005670 Declining
DESIGNATION: CONDITION: PRINCIPAL VULNERABILITY: OWNER TYPE:	Barrow on Coombe Down, 1070 yards (980 me Andrew Scheduled Monument Generally unsatisfactory with major localised problems Arable clipping	LIST ENTRY NUMBER: TREND: NEW ENTRY?: CONTACT:	oper Poughcombe, Ogbourne St. 1005670 Declining No Nick Croxson 07795 665645
DESIGNATION: CONDITION: PRINCIPAL VULNERABILITY: DWNER TYPE: SITE NAME:	Barrow on Coombe Down, 1070 yards (980 me Andrew Scheduled Monument Generally unsatisfactory with major localised problems Arable clipping Private	LIST ENTRY NUMBER: TREND: NEW ENTRY?: CONTACT:	oper Poughcombe, Ogbourne St. 1005670 Declining No Nick Croxson 07795 665645
DESIGNATION: CONDITION: PRINCIPAL VULNERABILITY: OWNER TYPE: SITE NAME: DESIGNATION:	Barrow on Coombe Down, 1070 yards (980 me Andrew Scheduled Monument Generally unsatisfactory with major localised problems Arable clipping Private Bell barrow 200 metres north of Rockley Plantate	LIST ENTRY NUMBER: TREND: NEW ENTRY?: CONTACT:	oper Poughcombe, Ogbourne St. 1005670 Declining No Nick Croxson 07795 665645
DESIGNATION: CONDITION: PRINCIPAL VULNERABILITY: OWNER TYPE: SITE NAME: DESIGNATION: CONDITION:	Barrow on Coombe Down, 1070 yards (980 me Andrew Scheduled Monument Generally unsatisfactory with major localised problems Arable clipping Private Bell barrow 200 metres north of Rockley Plantate Scheduled Monument	LIST ENTRY NUMBER: TREND: NEW ENTRY?: CONTACT: LIST ENTRY NUMBER:	oper Poughcombe, Ogbourne St. 1005670 Declining No Nick Croxson 07795 665645 Indrew 1012195
DESIGNATION: CONDITION: PRINCIPAL VULNERABILITY: OWNER TYPE: SITE NAME: DESIGNATION: CONDITION: PRINCIPAL VULNERABILITY:	Barrow on Coombe Down, 1070 yards (980 me Andrew Scheduled Monument Generally unsatisfactory with major localised problems Arable clipping Private Bell barrow 200 metres north of Rockley Plantate Scheduled Monument Extensive significant problems	LIST ENTRY NUMBER: TREND: NEW ENTRY?: CONTACT: LIST ENTRY NUMBER: TREND:	oper Poughcombe, Ogbourne St. 1005670 Declining No Nick Croxson 07795 665645 Indrew 1012195 Declining
DESIGNATION: CONDITION: PRINCIPAL VULNERABILITY: OWNER TYPE: SITE NAME: DESIGNATION: CONDITION: PRINCIPAL VULNERABILITY: OWNER TYPE:	Barrow on Coombe Down, 1070 yards (980 me Andrew Scheduled Monument Generally unsatisfactory with major localised problems Arable clipping Private Bell barrow 200 metres north of Rockley Plantar Scheduled Monument Extensive significant problems Animal burrowing - extensive	LIST ENTRY NUMBER: TREND: NEW ENTRY?: CONTACT: LIST ENTRY NUMBER: TREND: NEW ENTRY?: CONTACT: CONTACT:	oper Poughcombe, Ogbourne St. 1005670 Declining No Nick Croxson 07795 665645 Idrew 1012195 Declining No Nick Croxson 07795 665645
DESIGNATION: CONDITION: PRINCIPAL VULNERABILITY: DWNER TYPE: DESIGNATION: CONDITION: PRINCIPAL VULNERABILITY: DWNER TYPE:	Barrow on Coombe Down, 1070 yards (980 me Andrew Scheduled Monument Generally unsatisfactory with major localised problems Arable clipping Private Bell barrow 200 metres north of Rockley Plantate Scheduled Monument Extensive significant problems Animal burrowing - extensive Private	LIST ENTRY NUMBER: TREND: NEW ENTRY?: CONTACT: LIST ENTRY NUMBER: TREND: NEW ENTRY?: CONTACT: CONTACT:	oper Poughcombe, Ogbourne St. 1005670 Declining No Nick Croxson 07795 665645 Idrew 1012195 Declining No Nick Croxson 07795 665645
DESIGNATION: CONDITION: PRINCIPAL VULNERABILITY: OWNER TYPE: SITE NAME: DESIGNATION: CONDITION: PRINCIPAL VULNERABILITY: OWNER TYPE: SITE NAME: DESIGNATION:	Barrow on Coombe Down, 1070 yards (980 me Andrew Scheduled Monument Generally unsatisfactory with major localised problems Arable clipping Private Bell barrow 200 metres north of Rockley Plantate Scheduled Monument Extensive significant problems Animal burrowing - extensive Private Bowl barrow 375 metres east of Wick Bottom E	LIST ENTRY NUMBER: TREND: NEW ENTRY?: CONTACT: LIST ENTRY NUMBER: TREND: NEW ENTRY?: CONTACT: CONTACT: Sarn, Ogbourne St. Ar	oper Poughcombe, Ogbourne St. 1005670 Declining No Nick Croxson 07795 665645 Idrew 1012195 Declining No Nick Croxson 07795 665645
DESIGNATION: CONDITION: PRINCIPAL VULNERABILITY: OWNER TYPE: DESIGNATION: CONDITION: PRINCIPAL VULNERABILITY: OWNER TYPE: SITE NAME: DESIGNATION: CONDITION: CONDITION: CONDITION: CONDITION:	Barrow on Coombe Down, 1070 yards (980 me Andrew Scheduled Monument Generally unsatisfactory with major localised problems Arable clipping Private Bell barrow 200 metres north of Rockley Plantate Scheduled Monument Extensive significant problems Animal burrowing - extensive Private Bowl barrow 375 metres east of Wick Bottom Excheduled Monument	LIST ENTRY NUMBER: TREND: NEW ENTRY?: CONTACT: LIST ENTRY NUMBER: TREND: NEW ENTRY?: CONTACT: Sarn, Ogbourne St. Ar	oper Poughcombe, Ogbourne St. 1005670 Declining No Nick Croxson 07795 665645 Idrew 1012195 Declining No Nick Croxson 07795 665645 Idrew 1015814
DESIGNATION: CONDITION: PRINCIPAL VULNERABILITY: OWNER TYPE: SITE NAME: DESIGNATION: CONDITION: PRINCIPAL VULNERABILITY: DESIGNATION: CONDITION: PRINCIPAL VULNERABILITY: CONDITION: PRINCIPAL VULNERABILITY:	Barrow on Coombe Down, 1070 yards (980 me Andrew Scheduled Monument Generally unsatisfactory with major localised problems Arable clipping Private Bell barrow 200 metres north of Rockley Plantar Scheduled Monument Extensive significant problems Animal burrowing - extensive Private Bowl barrow 375 metres east of Wick Bottom E Scheduled Monument Extensive significant problems	LIST ENTRY NUMBER: TREND: NEW ENTRY?: CONTACT: Sion, Ogbourne St. Ar LIST ENTRY NUMBER: TREND: NEW ENTRY?: CONTACT: Sarn, Ogbourne St. Ai LIST ENTRY NUMBER: TREND:	oper Poughcombe, Ogbourne St. 1005670 Declining No Nick Croxson 07795 665645 Indrew 1012195 Declining No Nick Croxson 07795 665645 Indrew 1015814 Declining
DESIGNATION: CONDITION: PRINCIPAL VULNERABILITY: OWNER TYPE: DESIGNATION: CONDITION: PRINCIPAL VULNERABILITY: OWNER TYPE: SITE NAME: DESIGNATION: CONDITION: PRINCIPAL VULNERABILITY: OWNER TYPE: OWNER TYPE: OWNER TYPE:	Barrow on Coombe Down, 1070 yards (980 me Andrew Scheduled Monument Generally unsatisfactory with major localised problems Arable clipping Private Bell barrow 200 metres north of Rockley Plantate Scheduled Monument Extensive significant problems Animal burrowing - extensive Private Bowl barrow 375 metres east of Wick Bottom Extensive significant problems Scheduled Monument Extensive significant problems Arable ploughing	LIST ENTRY NUMBER: TREND: NEW ENTRY?: CONTACT: LIST ENTRY NUMBER: TREND: NEW ENTRY?: CONTACT: Sarn, Ogbourne St. Ar LIST ENTRY NUMBER: TREND: NEW ENTRY?: CONTACT: TREND: NEW ENTRY NUMBER: TREND: NEW ENTRY NUMBER: TREND: NEW ENTRY?: CONTACT:	oper Poughcombe, Ogbourne St. 1005670 Declining No Nick Croxson 07795 665645 Idrew 1012195 Declining No Nick Croxson 07795 665645 Indrew 1015814 Declining No Nick Croxson 07795 665645
DESIGNATION: CONDITION: PRINCIPAL VULNERABILITY: OWNER TYPE: SITE NAME: DESIGNATION: CONDITION: PRINCIPAL VULNERABILITY: OWNER TYPE: SITE NAME: DESIGNATION: CONDITION: PRINCIPAL VULNERABILITY: OWNER TYPE: SITE NAME: OWNER TYPE:	Barrow on Coombe Down, 1070 yards (980 me Andrew Scheduled Monument Generally unsatisfactory with major localised problems Arable clipping Private Bell barrow 200 metres north of Rockley Plantate Scheduled Monument Extensive significant problems Animal burrowing - extensive Private Bowl barrow 375 metres east of Wick Bottom Extensive significant problems Scheduled Monument Extensive significant problems Arable ploughing Commercial company	LIST ENTRY NUMBER: TREND: NEW ENTRY?: CONTACT: LIST ENTRY NUMBER: TREND: NEW ENTRY?: CONTACT: Sarn, Ogbourne St. Ar LIST ENTRY NUMBER: TREND: NEW ENTRY?: CONTACT: TREND: NEW ENTRY NUMBER: TREND: NEW ENTRY NUMBER: TREND: NEW ENTRY?: CONTACT:	oper Poughcombe, Ogbourne St. 1005670 Declining No Nick Croxson 07795 665645 Idrew 1012195 Declining No Nick Croxson 07795 665645 Indrew 1015814 Declining No Nick Croxson 07795 665645
DESIGNATION: CONDITION: PRINCIPAL VULNERABILITY: OWNER TYPE: SITE NAME: DESIGNATION: CONDITION: PRINCIPAL VULNERABILITY: OWNER TYPE: SITE NAME: DESIGNATION: CONDITION: PRINCIPAL VULNERABILITY: OWNER TYPE: SITE NAME: DESIGNATION: CONDITION: PRINCIPAL VULNERABILITY: OWNER TYPE:	Barrow on Coombe Down, 1070 yards (980 me Andrew Scheduled Monument Generally unsatisfactory with major localised problems Arable clipping Private Bell barrow 200 metres north of Rockley Plantate Scheduled Monument Extensive significant problems Animal burrowing - extensive Private Bowl barrow 375 metres east of Wick Bottom Extensive significant problems Scheduled Monument Extensive significant problems Arable ploughing Commercial company Bowl barrow 630 metres north east of Wick Bo	LIST ENTRY NUMBER: TREND: NEW ENTRY?: CONTACT: LIST ENTRY NUMBER: TREND: NEW ENTRY?: CONTACT: Sarn, Ogbourne St. Ar LIST ENTRY NUMBER: TREND: NEW ENTRY?: CONTACT: NEW ENTRY?: CONTACT: ttom Barn, Ogbourne	oper Poughcombe, Ogbourne St. 1005670 Declining No Nick Croxson 07795 665645 Indrew 1012195 Declining No Nick Croxson 07795 665645 Indrew 1015814 Declining No Nick Croxson 07795 665645 Indrew 1015814 Declining No Nick Croxson 07795 665645
SITE NAME: DESIGNATION: CONDITION: PRINCIPAL VULNERABILITY: OWNER TYPE: SITE NAME: DESIGNATION: CONDITION: PRINCIPAL VULNERABILITY: PRINCIPAL VULNERABILITY:	Barrow on Coombe Down, 1070 yards (980 me Andrew Scheduled Monument Generally unsatisfactory with major localised problems Arable clipping Private Bell barrow 200 metres north of Rockley Plantate Scheduled Monument Extensive significant problems Animal burrowing - extensive Private Bowl barrow 375 metres east of Wick Bottom Extensive significant problems Arable ploughing Commercial company Bowl barrow 630 metres north east of Wick Bottom Extensive Scheduled Monument	LIST ENTRY NUMBER: TREND: NEW ENTRY?: CONTACT: Sion, Ogbourne St. Ar LIST ENTRY NUMBER: TREND: NEW ENTRY?: CONTACT: Sarn, Ogbourne St. Ar LIST ENTRY NUMBER: TREND: NEW ENTRY?: CONTACT: Strend: NEW ENTRY?: CONTACT: LIST ENTRY NUMBER: TREND: NEW ENTRY?: CONTACT:	oper Poughcombe, Ogbourne St. 1005670 Declining No Nick Croxson 07795 665645 Idrew 1012195 Declining No Nick Croxson 07795 665645 Indrew 1015814 Declining No Nick Croxson 07795 665645 Indrew 1015803

- Immediate risk of further rapid deterioration or loss of fabric; no
- B Immediate risk of further rapid deterioration or loss of fabric; solution agreed but not yet implemented.

 C Slow decay; no solution agreed.

- D Slow decay; solution agreed but F not yet implemented.

 E Under repair or in fair to good repair, but no user identified; or under threat of vacancy with no obvious new user (applicable only to buildings capable of beneficial use) use).

Repair scheme in progress and (where applicable) end use or user identified; or functionally redundant buildings with new use agreed but not yet implemented.

NOTE Last year's priority category is shown in brackets (otherwise, New Entry is noted).

ABBREVIATIONS

SITE NAME:	Bowl barrow and a saucer barrow 200 metres n	orth of Rockley Plant	ation, Ogbourne St. Andrew
DESIGNATION:	Scheduled Monument	LIST ENTRY NUMBER:	1012197
CONDITION:	Extensive significant problems	TREND:	Declining
PRINCIPAL VULNERABILITY:	Animal burrowing - extensive	NEW ENTRY?:	No
OWNER TYPE:	Private	CONTACT:	Nick Croxson 07795 665645
SITE NAME:	Ogbourne Maizey Down round barrow, Ogbour	ne St. Andrew	
DESIGNATION:	Scheduled Monument	LIST ENTRY NUMBER:	1004762
CONDITION:	Extensive significant problems	TREND:	Unknown
PRINCIPAL VULNERABILITY:	Arable ploughing	NEW ENTRY?:	No
OWNER TYPE:	Private, multiple owners	CONTACT:	Nick Croxson 07795 665645
SITE NAME:	Round barrow cemetery 320 metres south east	of Down Farm, Pews	еу
designation:	Scheduled Monument	LIST ENTRY NUMBER:	1016779
CONDITION:	Generally unsatisfactory with major localised problems	TREND:	Declining
PRINCIPAL VULNERABILITY:	Arable clipping	NEW ENTRY?:	No
OWNER TYPE:	Commercial company	CONTACT:	Nick Croxson 07795 665645
SITE NAME:	The Spectacles, Pewsey		
DESIGNATION:	Scheduled Monument	LIST ENTRY NUMBER:	1005638
CONDITION:	Generally unsatisfactory with major localised problems	TREND:	Declining
PRINCIPAL VULNERABILITY:	Arable ploughing	NEW ENTRY?:	No
OWNER TYPE:	Private	CONTACT:	Nick Croxson 07795 665645
SITE NAME:	Long barrow, Winterbourne, Pitton and Farley		
DESIGNATION:	Scheduled Monument	LIST ENTRY NUMBER:	1005623
CONDITION:	Extensive significant problems	TREND:	Unknown
PRINCIPAL VULNERABILITY:	Arable ploughing	NEW ENTRY?:	No
OWNER TYPE:	Local authority	CONTACT:	Nick Croxson 07795 665645
SITE NAME:	Moated site 300 metres north east of Potterne	Park Farm, Potterne	
DESIGNATION:	Scheduled Monument	LIST ENTRY NUMBER:	1012152
CONDITION:	Generally unsatisfactory with major localised problems	TREND:	Declining
PRINCIPAL VULNERABILITY:	Animal burrowing - extensive	NEW ENTRY?:	No
OWNER TYPE:	Private	CONTACT:	Nick Croxson 07795 665645
SITE NAME:	Bell barrow 350 metres south west of Barbury E	Barn, Preshute	
DESIGNATION:	Scheduled Monument	LIST ENTRY NUMBER:	1012190
CONDITION:	Extensive significant problems	TREND:	Declining
PRINCIPAL VULNERABILITY:	Animal burrowing - extensive	NEW ENTRY?:	No
OWNER TYPE:	Private	CONTACT:	Nick Croxson 07795 665645
SITE NAME:	Bowl barrow 300 metres east of Ivy House Farm	n, Preshute	
DESIGNATION:	Scheduled Monument	LIST ENTRY NUMBER:	1012294
CONDITION:	Extensive significant problems	TREND:	Unknown
PRINCIPAL VULNERABILITY:	Arable ploughing	NEW ENTRY?:	No
OWNER TYPE:	Private	CONTACT:	Nick Croxson 07795 665645

- Immediate risk of further rapid deterioration or loss of fabric; no
- solution agreed. Immediate risk of further rapid deterioration or loss of fabric; solution agreed but not yet
- implemented.

 C Slow decay; no solution agreed.
- D Slow decay; solution agreed but F not yet implemented.

 E Under repair or in fair to good repair, but no user identified; or under threat of vacancy with no obvious new user (applicable only to buildings capable of beneficial use) use).
 - Repair scheme in progress and (where applicable) end use or user identified; or functionally redundant buildings with new use agreed but not yet implemented.

NOTE Last year's priority category is shown in brackets (otherwise, New Entry is noted).

ABBREVIATIONS

HERITAGE AT RISK 2016 / SOU				
SITE NAME:	Group of round barrows on Rough Hill, Preshut			
DESIGNATION:	Scheduled Monument	LIST ENTRY NUMBER:	1003034	
CONDITION:	Extensive significant problems	TREND:	Declining	
PRINCIPAL VULNERABILITY:	Arable ploughing	NEW ENTRY?:	No N	
OWNER TYPE:	Private	CONTACT:	Nick Croxson 07795 665645	
SITE NAME:	Preshute Down field system, Preshute			
DESIGNATION:	Scheduled Monument	LIST ENTRY NUMBER:	1004763	
CONDITION:	Extensive significant problems	TREND:	Declining	
PRINCIPAL VULNERABILITY:	Arable ploughing	NEW ENTRY?:	No	
OWNER TYPE:	Private	CONTACT:	Nick Croxson 07795 665645	
SITE NAME:	Sharpridge field system, Preshute			
DESIGNATION:	Scheduled Monument	LIST ENTRY NUMBER:	1004764	
CONDITION:	Extensive significant problems	TREND:	Declining	
PRINCIPAL VULNERABILITY:	Arable ploughing	NEW ENTRY?:	No	
OWNER TYPE:	Private, multiple owners	CONTACT:	Nick Croxson 07795 665645	
SITE NAME:	Membury Camp (see also West Berkshire Unita	ry Authority), Ramsbu	ury / Lambourn	
DESIGNATION:	Scheduled Monument	LIST ENTRY NUMBER:	1002994	
CONDITION:	Generally unsatisfactory with major localised problems	TREND:	Unknown	
PRINCIPAL VULNERABILITY:	Arable clipping	NEW ENTRY?:	No	
OWNER TYPE:	Private	CONTACT:	Nick Croxson 07795 665645	
SITE NAME:	Templeman's Farm round barrow, Redlynch			
DESIGNATION:	Scheduled Monument	LIST ENTRY NUMBER:	1005591	
CONDITION:	Generally unsatisfactory with major localised problems	TREND:	Declining	
PRINCIPAL VULNERABILITY:	Scrub/tree growth	NEW ENTRY?:	Yes	
OWNER TYPE:	Private	CONTACT:	Nick Croxson 07795 665645	
SITE NAME:	Roundway Hill Farm round barrows, Roundway	/ Bishops Cannings		
DESIGNATION:	Scheduled Monument, RB	LIST ENTRY NUMBER:	1004773	
CONDITION:	Extensive significant problems	TREND:	Declining	
PRINCIPAL VULNERABILITY:	Arable ploughing	NEW ENTRY?:	No	
OWNER TYPE:	Crown	CONTACT:	Nick Croxson 07795 665645	
SITE NAME:	Bowl barrow 450 metres north of Cross Droves, Shalbourne			
DESIGNATION:	Scheduled Monument	LIST ENTRY NUMBER:	1012274	
CONDITION:	Extensive significant problems	TREND:	Declining	
PRINCIPAL VULNERABILITY:	Arable ploughing	NEW ENTRY?:	No	
OWNER TYPE:	Private	CONTACT:	Nick Croxson 07795 665645	
SITE NAME:	Long barrow on Smay Down, 300 metres east o	f The Hassock, Shalbo	ourne	
DESIGNATION:	Scheduled Monument	LIST ENTRY NUMBER:	1010467	
CONDITION:	Extensive significant problems	TREND:	Declining	
CONDITION.				
PRINCIPAL VULNERABILITY:	Arable ploughing	NEW ENTRY?:	No	

- Immediate risk of further rapid deterioration or loss of fabric; no
- solution agreed. Immediate risk of further rapid deterioration or loss of fabric; solution agreed but not yet implemented.
- C Slow decay; no solution agreed.
- D Slow decay; solution agreed but not yet implemented.

 E Under repair or in fair to good repair, but no user identified; or under threat of vacancy with no obvious new user (applicable only to buildings capable of beneficial use) use).
 - Repair scheme in progress and (where applicable) end use or user identified; or functionally redundant buildings with new use agreed but not yet implemented.

NOTE Last year's priority category is shown in brackets (otherwise, New Entry is noted).

ABBREVIATIONS

SITE NAME:	Wansdyke: Daniel's Lane section, Shalbourne		
DESIGNATION:	Scheduled Monument	LIST ENTRY NUMBER:	1005594
CONDITION:	Generally unsatisfactory with major localised problems	TREND:	Declining
PRINCIPAL VULNERABILITY:	Arable clipping	NEW ENTRY?:	No
OWNER TYPE:	Private, multiple owners	CONTACT:	Nick Croxson 07795 665645
SITE NAME:	Great Botley Copse long barrow, and disc barrow	near it, Shalbourne	/ Grafton
DESIGNATION:	Scheduled Monument	LIST ENTRY NUMBER:	1005692
CONDITION:	Generally unsatisfactory with major localised problems	TREND:	Declining
PRINCIPAL VULNERABILITY:	Arable clipping	NEW ENTRY?:	No
OWNER TYPE:	Mixed, multiple owners	CONTACT:	Nick Croxson 07795 665645
SITE NAME:	Long barrow 250 metres east of Boyton Field Barn	, Sherrington / Boy	ton
designation:	Scheduled Monument	LIST ENTRY NUMBER:	1010520
CONDITION:	Extensive significant problems	TREND:	Unknown
PRINCIPAL VULNERABILITY:	Arable clipping	NEW ENTRY?:	No
OWNER TYPE:	Commercial company	CONTACT:	Nick Croxson 07795 665645
SITE NAME:	Six bowl barrows and two disc barrows forming th west of Fargo Road ammunition compound, Shrew		nd barrow cemetery 300 metres no
DESIGNATION:	Scheduled Monument, WHS	LIST ENTRY NUMBER:	1009124
CONDITION:	Generally satisfactory but with significant localised problems	TREND:	Declining
PRINCIPAL VULNERABILITY:	Animal burrowing - moderate	NEW ENTRY?:	No
OWNER TYPE:	Government or agency	CONTACT:	Nick Croxson 07795 665645
SITE NAME:	Newton Barrow, South Newton		
DESIGNATION:	Scheduled Monument	LIST ENTRY NUMBER:	1005687
CONDITION:	Generally satisfactory but with significant localised problems	TREND:	Stable
PRINCIPAL VULNERABILITY:	Arable clipping	NEW ENTRY?:	No
OWNER TYPE:	Private	CONTACT:	Nick Croxson 07795 665645
SITE NAME:	Earthwork enclosure on Milk Hill, Stanton St. Bern	ard	
DESIGNATION:	Scheduled Monument	LIST ENTRY NUMBER:	1004735
CONDITION:	Generally unsatisfactory with major localised problems	TREND:	Declining
PRINCIPAL VULNERABILITY:	Animal burrowing - extensive	NEW ENTRY?:	No
OWNER TYPE:	Government or agency	CONTACT:	Nick Croxson 07795 665645
SITE NAME:	Stapleford Castle, Stapleford		
DESIGNATION:	Scheduled Monument	LIST ENTRY NUMBER:	1005686
CONDITION:	Extensive significant problems	TREND:	Declining
PRINCIPAL VULNERABILITY:	Arable ploughing	NEW ENTRY?:	No
OWNER TYPE:	Private	CONTACT:	Nick Croxson 07795 665645

- Immediate risk of further rapid deterioration or loss of fabric; no
- B Immediate risk of further rapid deterioration or loss of fabric; solution agreed but not yet implemented.

 C Slow decay; no solution agreed.

- D Slow decay; solution agreed but not yet implemented.

 E Under repair or in fair to good repair, but no user identified; or under threat of vacancy with no obvious new user (applicable only to buildings capable of beneficial use) use).

Repair scheme in progress and (where applicable) end use or user identified; or functionally redundant buildings with new use agreed but not yet implemented.

NOTE Last year's priority category is shown in brackets (otherwise, New Entry is noted).

ABBREVIATIONS

Extensive significant problems IPAND: Decilining SIRRICAL VOLKEABULTY: Arable ploughing NEW EXTENS: No ONTACE: Nick Croxson 07795 665645 MEN CREATER Private CONTACE: Nick Croxson 07795 665645 MEN CREATER BOWL barrow 240 metres east of The Penning, Steeple Langford Unknown Extensive significant problems TREND: Unknown Extensive significant problems TREND: Unknown Anable ploughing NEW ENTRY: No No ONTACE: Nick Croxson 07795 665645 MEN CREATER DESCRIPTION OF TREND: Unknown MEN CONTACE: Nick Croxson 07795 665645 MEN CREATER DESCRIPTION OF TREND: Unknown MEN CONTACE: Nick Croxson 07795 665645 MEN CREATER DESCRIPTION OF TREND: Unknown MEN CREATER DESCRIPTION M	CONDITION: PRINCIPAL VULNERABILITY: OWNER TYPE: SITE NAME: DESIGNATION: CONDITION: PRINCIPAL VULNERABILITY:	Extensive significant problems Arable ploughing Private Bowl barrow 240 metres east of The Penning, Steep Scheduled Monument Extensive significant problems Arable ploughing	TREND: NEW ENTRY?: CONTACT: le Langford LIST ENTRY NUMBER:	Declining No Nick Croxson 07795 665645
Renormal Volumerability: Arable ploughing New BHIRTE Not CONTACT: Nick Crosson 07795 665645 Brande Bowl barrow 240 metres east of The Penning, Steeple Langford Brande Bowl barrow 240 metres east of The Penning, Steeple Langford Scheduled Monument USI ENTRY NUMBER 1015025 CONDITION Extensive significant problems TREND: Unknown Renormal Volumerability: Arable ploughing New ENTRY: No CONTACT: Nick Crosson 07795 665645 Brande Deptford Down round barrow, Steeple Langford Beston Volumerability: Arable ploughing New ENTRY: Number 1005615 Brande Deptford Down round barrow, Steeple Langford Beston Volumerability: Arable ploughing New ENTRY: Number 1005615 Brande Deptford Down round barrow, Steeple Langford Beston Volumerability: Arable clipping New ENTRY: No CONTACT: Nick Crosson 07795 665645 Brande East Castle, Steeple Langford Control Deptford Down round barrow, Steeple Langford Beston Volumerability: Arable clipping New ENTRY: No CONTACT: Nick Crosson 07795 665645 Brande Little Langford round barrow, north of Upper Farm Down, Steeple Langford Beston Volumerability: Arable clipping New ENTRY: No CONTACT: Nick Crosson 07795 665645 Brande Little Langford round barrow, north of Upper Farm Down, Steeple Langford Beston Volumerability: Arable clipping New ENTRY: No CONTACT: Nick Crosson 07795 665645 Brande Little Langford round barrow, north of Upper Farm Down, Steeple Langford Beston Volumerability: Arable clipping New ENTRY: No CONTACT: Nick Crosson 07795 665645 Brande Round Barrow 230 yards (210 metres) north west of New Field Plantation, Steeple Langford Beston Volumerability: Arable clipping New ENTRY: No CONTACT: Nick Crosson 07795 665645 Brande Round Barrow 230 yards (210 metres) north west of New Field Plantation, Steeple Langford Beston Volumerability: Arable ploughing New ENTRY: No CONTACT: Nick Crosson 07795 665645 Brande Bell barrow on Parsonage Down, I.3 kilometres south east of Lord's Hill Farm, Sutton Very Declining Control Hills Farm, Sutton Very Control Control Hills Farm	PRINCIPAL VULNERABILITY: OWNER TYPE: SITE NAME: DESIGNATION: CONDITION: PRINCIPAL VULNERABILITY:	Arable ploughing Private Bowl barrow 240 metres east of The Penning, Steep Scheduled Monument Extensive significant problems Arable ploughing	NEW ENTRY?: CONTACT: le Langford LIST ENTRY NUMBER:	No Nick Croxson 07795 665645
Private Bowl barrow 240 metres east of The Penning, Steeple Langford Designation Scheduled Monument List Interviewers 1015025 Destination Scheduled Monument List Interviewers 1015025 Destination Scheduled Monument List Interviewers No Destination Arabie ploughing New Entitive No Deptiford Down round barrow, Steeple Langford Scheduled Monument List Interviewers 1005615 Deptiford Down round barrow, Steeple Langford Scheduled Monument List Interviewers 1005615 Destination Scheduled Monument List Interviewers No Development Private, multiple owners Contract: Nick Crosson 07795 665645 Development Private, multiple owners Contract: Nick Crosson 07795 665645 Destination Scheduled Monument List Entity Numbers 1005599 Declining Description Scheduled Monument List Entity Numbers 1005599 Declining Description Private, multiple owners Contract: Nick Crosson 07795 665645 Description Private, multiple owners Contract: Nick Crosson 07795 665645 Description Private, multiple owners Contract: Nick Crosson 07795 665645 Description Private, multiple owners Contract: Nick Crosson 07795 665645 Description Private, multiple owners Contract: Nick Crosson 07795 665645 Description Private, multiple owners Contract: Nick Crosson 07795 665645 Description Private, multiple owners Contract: Nick Crosson 07795 665645 Description Private, multiple owners Contract: Nick Crosson 07795 665645 Description Private Contract: Nick Crosson 07795 665645 Description P	OWNER TYPE: SITE NAME: DESIGNATION: CONDITION: PRINCIPAL VULNERABILITY:	Private Bowl barrow 240 metres east of The Penning, Steep Scheduled Monument Extensive significant problems Arable ploughing	CONTACT: le Langford LIST ENTRY NUMBER:	Nick Croxson 07795 665645
Bowl barrow 240 metres east of The Penning, Steeple Langford Scheduled Monument Extensive significant problems Extensive significant problems Extensive significant problems Extensive significant problems Private Deptford Down round barrow, Steeple Langford Scheduled Monument Extensive significant problems E	SITE NAME: DESIGNATION: CONDITION: PRINCIPAL VULNERABILITY:	Bowl barrow 240 metres east of The Penning, Steep Scheduled Monument Extensive significant problems Arable ploughing	le Langford LIST ENTRY NUMBER:	
Scheduled Monument ILIST ENTRY NUMBER: 1015025 CONDITION: Extensive significant problems TREND: Unknown RINGERA VILLINERABILITY: Arable ploughing NEW ENTRY: No CONTACT: Nick Crosson 07795 665645 ITTENAME: Deptford Down round barrow, Steeple Langford ESEGNATION: Scheduled Monument LIST ENTRY NUMBER: 1005615 CONDITION: Extensive significant problems TREND: Unknown RINGERA VILLINERABILITY: Arable ploughing NEW ENTRY: No CONTACT: Nick Crosson 07795 665645 ITTENAME: Destroy Number: Unknown RINGERA VILLINERABILITY: Arable ploughing NEW ENTRY: No CONDITION: Scheduled Monument LIST ENTRY NUMBER: 1005599 CONDITION: Scheduled Monument LIST ENTRY NUMBER: 1005599 CONDITION: Contract: Nick Crosson 07795 665645 ITTENAME: Destroy With major localised problems RINGERA VILLIERABILITY: Arable clipping NEW ENTRY: No CONDITION: Contract: Nick Crosson 07795 665645 ITTENAME: Little Langford round barrow, north of Upper Farm Down, Steeple Langford ESEGNATION: Scheduled Monument LIST ENTRY NUMBER: 1005605 ITTENAME: Little Langford round barrow, north of Upper Farm Down, Steeple Langford ESEGNATION: Scheduled Monument LIST ENTRY NUMBER: 1005605 ITTENAME: Little Langford round barrow, north of Upper Farm Down, Steeple Langford ESEGNATION: Scheduled Monument LIST ENTRY NUMBER: 1005605 CONDITION: Generally unsatisfactory with major localised problems RINGERA VILLIERABILITY: No Developing NEW ENTRY: No	DESIGNATION: CONDITION: PRINCIPAL VULNERABILITY:	Scheduled Monument Extensive significant problems Arable ploughing	LIST ENTRY NUMBER:	1015025
Extensive significant problems TREND Unknown RINCIPAL VILLINERABILITY: Arable ploughing NEWENTRY: No DONNER TYPE Private CONTACT: Nick Croxson 07795 665645 HE NAME: Deptford Down round barrow, Steeple Langford DEBENATION: Scheduled Monument LISTENSIVE NAMEUR: 1005615 CONDITION: Extensive significant problems TREND Unknown RINCIPAL VILLIERABILITY: Arable ploughing NEWENTRY: No DOWNER TYPE: Private, multiple owners CONTACT: Nick Croxson 07795 665645 HE NAME: East Castle, Steeple Langford Scheduled Monument LISTENSIVE NAMEUR: 1005599 CONDITION: Scheduled Monument LISTENSIVE NAMEUR: 1005599 CONDITION: Generally unsatisfactory with major localised problems NEWENTRY: No CONTACT: Nick Croxson 07795 665645 HE NAME: Little Langford round barrow, north of Upper Farm Down, Steeple Langford CONDITION: Scheduled Monument LISTENSIVE NAMEUR: 1005605 CONDITION: Scheduled Monument LISTENSIVE NAMEUR: 1005605 CONDITION: Scheduled Monument LISTENSIVE NAMEUR: 1005605 CONDITION: Generally unsatisfactory with major localised problems CONDITION: Scheduled Monument LISTENSIVE NO DOWNER TYPE: No Mixed, multiple owners CONTACT: Nick Croxson 07795 665645 WILLIES NAME: Round barrow 230 yards (210 metres) north west of New Field Plantation, Steeple Langford DEBEGNATION: Scheduled Monument LISTENSIVE NO SCHEDITION: Extensive significant problems TREND: Unknown HINCHARD VILLIERABILITY: No DOWNER TYPE: No Mixed, multiple owners CONTACT: Nick Croxson 07795 665645 WILLIES NAME: ROUND BARROW OF Private CONTACT: Nick Croxson 07795 665645 WILLIES NAME: ROUND BARROW OF Private CONTACT: Nick Croxson 07795 665645 WILLIES NAME: ROUND BARROW OF Private CONTACT: Nick Croxson 07795 665645 WILLIES NAME: ROUND BARROW OF Private CONTACT: Nick Croxson 07795 665645 WILLIES NAME: ROUND BARROW OF PRIVATE CONTACT: Nick Croxson 07795 665645 WILLIES NAME: ROUND BARROW OF PRIVATE CONTACT: Nick Croxson 07795 665645 WILLIES NAME: ROUND BARROW OF PRIVATE CONTACT: Nick Croxson 07795 665645 WILLIES NAME: ROUND BARROW OF PRIVATE CONTACT:	CONDITION: PRINCIPAL VULNERABILITY:	Extensive significant problems Arable ploughing		1015025
Arable ploughing NEW ENTRY: No No Now RATTRE Private CONTACT: Nick Croxson 07795 665645 DEPTOR Deptor Down round barrow, Steeple Langford SEIGNATION: Scheduled Monument LIST ENTRY NUMBER: 1005615 DEPTOR DOWNER TYPE: No No NEW ENTRY: No No NEW ENTRY: No Nick Croxson 07795 665645 DEPTOR DOWNER TYPE: No Nick Croxson 07795 665645 DEPTOR DOWNER	PRINCIPAL VULNERABILITY:	Arable ploughing	TREND:	1013023
Private Private Private CONTACT: Nick Croxson 07795 665645 ITE NAME: Deptford Down round barrow, Steeple Langford Scheduled Monument LIST ENTRY NUMBER: 1005615 CONDITION: Extensive significant problems TREND: Unknown RINGIPAL VULNERABILITY: Arable ploughing NEW ENTRY: No DOWNER TYPE: Private, multiple owners CONTACT: Nick Croxson 07795 665645 ITE NAME: East Castle, Steeple Langford SESIGNATION: Scheduled Monument LIST ENTRY NUMBER: 1005599 CONDITION: Generally unsatisfactory with major localised problems CONTACT: Nick Croxson 07795 665645 ITE NAME: Little Langford round barrow, north of Upper Farm Down, Steeple Langford SESIGNATION: Scheduled Monument LIST ENTRY NUMBER: 1005605 DOWNER TYPE: No DOWNER TYPE: Nick Croxson 07795 665645 ITE NAME: Little Langford round barrow, north of Upper Farm Down, Steeple Langford SESIGNATION: Scheduled Monument LIST ENTRY NUMBER: 1005605 SESIGNATION: Scheduled Monument LIST ENTRY NUMBER: 1005605 SESIGNATION: Scheduled Monument LIST ENTRY NUMBER: 1005605 DEClining RINGIPLA VULNERABILITY: Arable clipping NEW ENTRYP: No DOWNER TYPE: Nick Croxson 07795 665645 TE NAME: ROUND barrow 230 yards (210 metres) north west of New Field Plantation, Steeple Langford DESIGNATION: Scheduled Monument LIST ENTRY NUMBER: 1004725 DESIGNATION: Scheduled Monument LIST ENTRY NUMBER: 1004725 DOWNER TYPE: Nick Croxson 07795 665645 TE NAME: ROUND barrow 230 yards (210 metres) north west of New Field Plantation, Steeple Langford DESIGNATION: Scheduled Monument LIST ENTRY NUMBER: 1004725 DOWNER TYPE: Nick Croxson 07795 665645 TE NAME: ROUND barrow 230 yards (210 metres) north west of New Field Plantation, Steeple Langford DOWNER TYPE: Nick Croxson 07795 665645 TE NAME: ROUND barrow 230 yards (210 metres) north west of New Field Plantation, Steeple Langford DOWNER TYPE: Nick Croxson 07795 665645 TE NAME: ROUND barrow 230 yards (210 metres) north west of New Field Plantation, Steeple Langford DOWNER TYPE: Nick Croxson 07795 665645 TE NAME: ROUND barrow 230 yards (21				Unknown
ITE NAME: Deptford Down round barrow, Steeple Langford Scheduled Monument Extensive significant problems TREND: Unknown NEW ENTRY: No ONDRETTYPE Private, multiple owners CONTACT: Nick Croxson 07795 665645 ITE NAME: East Castle, Steeple Langford Scheduled Monument UST ENTRY NUMBER: Declining RENCIPAL VULNERABILITY: Arable clipping NEW ENTRY: No Declining RENCIPAL VULNERABILITY: Arable clipping NEW ENTRY: Private, multiple owners CONTACT: Nick Croxson 07795 665645 ITE NAME: Little Langford round barrow, north of Upper Farm Down, Steeple Langford Declining Scheduled Monument UST ENTRY NUMBER: Declining CONDITION: Generally unsatisfactory with major localised problems RENCIPAL VULNERABILITY: Arable clipping NEW ENTRY: Private, multiple owners CONTACT: Nick Croxson 07795 665645 ITE NAME: Little Langford round barrow, north of Upper Farm Down, Steeple Langford Declining Declining Declining Declining RENCIPAL VULNERABILITY: Arable clipping NEW ENTRY: No Declining Declini		_	NEW ENTRY?:	No
Scheduled Monument UST ENTRY NUMBER: 1005615 CONDITION: Extensive significant problems TREND: Unknown RENGERAL VULNERABILITY: Arable ploughing NEW ENTRY? No CONTACT: Nick Croxson 07795 665645 STE NAME: East Castle, Steeple Langford SESIGNATION: Scheduled Monument LIST ENTRY NUMBER: 1005599 CONDITION: Generally unsatisfactory with major localised problems RENGERAL VULNERABILITY: No CONTACT: Nick Croxson 07795 665645 STE NAME: Little Langford round barrow, north of Upper Farm Down, Steeple Langford SESIGNATION: Scheduled Monument LIST ENTRY NUMBER: 1005605 STE NAME: Little Langford round barrow, north of Upper Farm Down, Steeple Langford SESIGNATION: Scheduled Monument LIST ENTRY NUMBER: 1005605 STE NAME: Little Langford round barrow, north of Upper Farm Down, Steeple Langford SESIGNATION: Scheduled Monument LIST ENTRY NUMBER: 1005605 STE NAME: LITTLE NUMBER: 1005605 STENDER TYPE: Mixed, multiple owners CONTACT: Nick Croxson 07795 665645 STE NAME: No Nick Croxson 07795 665645 STE NAME: Round barrow 230 yards (210 metres) north west of New Field Plantation, Steeple Langford DESIGNATION: Scheduled Monument LIST ENTRY NUMBER: 1004725 SCHOOLITION: Extensive significant problems RIGHD: Unknown NEW ENTRY: No DOWNER TYPE: NO DOWNE	OWNER TYPE:	Private	CONTACT:	Nick Croxson 07795 665645
Extensive significant problems TREND: Unknown RINCIPAL VULNERABILITY: Arable ploughing NEW ENTRYP: No DWNER TYPE: Private, multiple owners CONTACT: Nick Croxson 07795 665645 ITE NAME: East Castle, Steeple Langford Sesignation: Scheduled Monument USTENTRY NUMBER: 1005599 CONDITION: Generally unsatisfactory with major localised problems RINCIPAL VULNERABILITY: Arable clipping NEW ENTRYP: No DWNER TYPE: Private, multiple owners CONTACT: Nick Croxson 07795 665645 ITE NAME: Little Langford round barrow, north of Upper Farm Down, Steeple Langford Scheduled Monument USTENTRY NUMBER: 1005605 CONDITION: Scheduled Monument USTENTRY NUMBER: 1005605 CONDITION: Generally unsatisfactory with major localised problems RINCIPAL VULNERABILITY: Arable clipping NEW ENTRYP: No DWNER TYPE: No DWNER TYPE: No Mixed, multiple owners CONTACT: Nick Croxson 07795 665645 ITE NAME: Round barrow 230 yards (210 metres) north west of New Field Plantation, Steeple Langford SESIGNATION: Scheduled Monument USTENTRY NUMBER: 1004725 CONDITION: Extensive significant problems INENTRY NUMBER: 1004725 CONDITION: Extensive significant problems NIEW ENTRYP: No PRINCIPAL VULNERABILITY: No RENDITION: CONTACT: Nick Croxson 07795 665645 ITE NAME: Round barrow 230 yards (210 metres) north west of New Field Plantation, Steeple Langford SESIGNATION: Scheduled Monument USTENTRY NUMBER: 1004725 CONDITION: Extensive significant problems NIEW ENTRYP: No PRINCIPAL VULNERABILITY: No Private Private CONTACT: Nick Croxson 07795 665645 ITE NAME: Bell barrow on Parsonage Down, 1.3 kilometres south east of Lord's Hill Farm, Sutton Veny SESIGNATION: Scheduled Monument USTENTRY NUMBER: 1016677 CONDITION: Generally satisfactory but with significant localised TREND: Declining	SITE NAME:	Deptford Down round barrow, Steeple Langford		
Arable ploughing NEW ENTRY: No Deviner Type: Private, multiple owners CONTACT: Nick Croxson 07795 665645 Deviner Type: Private, multiple owners CONTACT: Nick Croxson 07795 665645 Designation: Scheduled Monument LIST ENTRY NUMBER: 1005599 Generally unsatisfactory with major localised problems Private, multiple owners CONTACT: Nick Croxson 07795 665645 Declining Private, multiple owners CONTACT: Nick Croxson 07795 665645 Declining Deviner Type: Private, multiple owners CONTACT: Nick Croxson 07795 665645 Designation: Scheduled Monument LIST ENTRY NUMBER: 1005605 Declining RINCIPAL VULNERABILITY: Arable clipping New ENTRY: No DOWNER Type: Mixed, multiple owners CONTACT: Nick Croxson 07795 665645 Designation: Declining RINCIPAL VULNERABILITY: Arable clipping New ENTRY: No DOWNER Type: Mixed, multiple owners CONTACT: Nick Croxson 07795 665645 DESIGNATION: Scheduled Monument LIST ENTRY NUMBER: 1004725 DESIGNATION: Scheduled Monument LIST ENTRY NUMBER: 1004725 DESIGNATION: Scheduled Monument LIST ENTRY NUMBER: 1004725 DESIGNATION: Scheduled Monument LIST ENTRY NUMBER: No DOWNER TYPE: No DOWNER TYPE: No DOWNER TYPE: No DESIGNATION: Scheduled Monument LIST ENTRY NUMBER: No DOWNER TYPE: Nick Croxson 07795 665645 DESIGNATION: Scheduled Monument LIST ENTRY NUMBER: No DOWNER TYPE: Nick Croxson 07795 665645 DESIGNATION: Scheduled Monument LIST ENTRY NUMBER: No DOWNER TYPE: Nick Croxson 07795 665645 DESIGNATION: Scheduled Monument LIST ENTRY NUMBER: No DOWNER TYPE: Nick Croxson 07795 665645 DESIGNATION: Scheduled Monument LIST ENTRY NUMBER: 1016677 DOWNER TYPE: Private LIST ENTRY NUMBER: 1016677 DESIGNATION: Scheduled Monument LIST ENTRY NUMBER: 1016677 DOWNER TYPE: Declining DESIGNATION: Scheduled Monument LIST ENTRY NUMBER: 1016677 DECLINING DESIGNATION: Scheduled Monument LIST ENTRY NUMBER: 1016677 DECLINING DESIGNATION: DECLINING DESIGNATION	DESIGNATION:	Scheduled Monument	LIST ENTRY NUMBER:	1005615
Private, multiple owners East Castle, Steeple Langford Generally unsatisfactory with major localised problems Private, multiple owners CONTACT: Nick Croxson 07795 665645 Generally unsatisfactory with major localised problems RINCIPAL VULNERABILITY: Arable clipping NEW ENTRY?: No Declining NEW ENTRY?: No DWNER TYPE: Private, multiple owners CONTACT: Nick Croxson 07795 665645 Little Langford round barrow, north of Upper Farm Down, Steeple Langford Sesignation: Scheduled Monument LIST ENTRY NUMBER: 1005605 TREND: Declining RINCIPAL VULNERABILITY: No Scheduled Monument LIST ENTRY NUMBER: No Declining NEW ENTRY: No Declining NEW ENTRY: No Declining NEW ENTRY: No Declining TREND: Unknown RINCIPAL VULNERABILITY: Arable clipping New Entry Number: 1004725 CONDITION: Scheduled Monument LIST ENTRY NUMBER: 1004725 CONDITION: Extensive significant problems TREND: Unknown RINCIPAL VULNERABILITY: Arable ploughing NEW ENTRY?: No DWNER TYPE: No DWNER TYPE: Nick Croxson 07795 665645 TREND: Unknown RINCIPAL VULNERABILITY: Arable ploughing NEW ENTRY?: No DWNER TYPE: Private Bell barrow on Parsonage Down, 1.3 kilometres south east of Lord's Hill Farm, Sutton Veny DESIGNATION: Scheduled Monument LIST ENTRY NUMBER: 1016677 Declining Declining TREND: Declining	CONDITION:	Extensive significant problems	TREND:	Unknown
INTERNAME: East Castle, Steeple Langford Scheduled Monument LIST ENTRY NUMBER: 1005599 CONDITION: Generally unsatisfactory with major localised problems RINCIPAL VULNERABILITY: Arable clipping NEW ENTRY: No Declining NEW ENTRY: No Deviner TYPE: Nick Croxson 07795 665645 INTERNAME: Little Langford round barrow, north of Upper Farm Down, Steeple Langford Designation: Scheduled Monument LIST ENTRY NUMBER: 1005605 CONDITION: Generally unsatisfactory with major localised problems RINCIPAL VULNERABILITY: No Declining NEW ENTRY: No Declining NEW ENTRY: No DWNER TYPE: Nick Croxson 07795 665645 INTERNAME: Round barrow 230 yards (210 metres) north west of New Field Plantation, Steeple Langford DESIGNATION: Scheduled Monument LIST ENTRY NUMBER: 1004725 CONDITION: Extensive significant problems TREND: Unknown RINCIPAL VULNERABILITY: Arable ploughing NEW ENTRY: No DWNER TYPE: No DWNER TYPE: No CONTACT: Nick Croxson 07795 665645 INTERNAME: Bell barrow on Parsonage Down, 1.3 kilometres south east of Lord's Hill Farm, Sutton Veny DESIGNATION: Scheduled Monument LIST ENTRY NUMBER: 1016677 CONDITION: Generally satisfactory but with significant localised problems TREND: Declining	PRINCIPAL VULNERABILITY:	Arable ploughing	NEW ENTRY?:	No
Scheduled Monument Generally unsatisfactory with major localised problems RINCIPAL VULNERABILITY: Arable clipping NEW ENTRY: Private, multiple owners CONTACT: Nick Croxson 07795 665645 RITENAME: Little Langford round barrow, north of Upper Farm Down, Steeple Langford Scheduled Monument LIST ENTRY NUMBER: Generally unsatisfactory with major localised problems RINCIPAL VULNERABILITY: Arable clipping NEW ENTRY: Arable clipping NEW ENTRY: No CONTACT: Nick Croxson 07795 665645 RITENAME: Round barrow 230 yards (210 metres) north west of New Field Plantation, Steeple Langford DESIGNATION: Scheduled Monument LIST ENTRY NUMBER: Round barrow 230 yards (210 metres) north west of New Field Plantation, Steeple Langford DESIGNATION: Scheduled Monument LIST ENTRY NUMBER: LIST ENTRY NUMBER: LIST ENTRY NUMBER: LIONATOS Unknown RINCIPAL VULNERABILITY: Arable ploughing NEW ENTRY: No CONTACT: Nick Croxson 07795 665645 RIEND: Unknown RINCIPAL VULNERABILITY: Arable ploughing NEW ENTRY: No CONTACT: Nick Croxson 07795 665645 RIEND: DECINITION: RINCIPAL VULNERABILITY: Arable ploughing NEW ENTRY: No CONTACT: Nick Croxson 07795 665645 RIEND: DECINITION: RINCIPAL VULNERABILITY: Arable ploughing RIEND: DECINITION: RIEND: DECINITION: DECI	OWNER TYPE:	Private, multiple owners	CONTACT:	Nick Croxson 07795 665645
Generally unsatisfactory with major localised problems New ENTRY?: No New ENTRY?: No New ENTRY?: Nick Croxson 07795 665645 Iffe NAME: Little Langford round barrow, north of Upper Farm Down, Steeple Langford Designation: Scheduled Monument LIST ENTRY NUMBER: 1005605 CONDITION: Generally unsatisfactory with major localised problems Private, multiple owners CONTACT: Nick Croxson 07795 665645 TREND: Declining Private, multiple owners CONTACT: Nick Croxson 07795 665645 TREND: No Deviner TryPe: Mixed, multiple owners CONTACT: Nick Croxson 07795 665645 TREND: Unknown Designation: Scheduled Monument LIST ENTRY NUMBER: 1004725 CONTACT: Nick Croxson 07795 665645 TREND: Unknown Private Contact: Nick Croxson 07795 665645 TREND: Unknown RINGIPAL VULNERABILITY: No Deviner TryPe: Private CONTACT: Nick Croxson 07795 665645 TREND: Unknown Designation: Scheduled Monument LIST ENTRY NUMBER: No CONTACT: Nick Croxson 07795 665645 TREND: Unknown DESIGNATION: Scheduled Monument LIST ENTRY NUMBER: 1004725 CONTACT: Nick Croxson 07795 665645 TREND: Unknown Designation: Scheduled Monument LIST ENTRY NUMBER: 1016677 Declining Declining	SITE NAME:	East Castle, Steeple Langford		
problems Arable clipping NEW ENTRY!: No DWNER TYPE: Private, multiple owners CONTACT: Nick Croxson 07795 665645 Arable clipping NEW ENTRY!: No CONTACT: Nick Croxson 07795 665645 Arable Little Langford round barrow, north of Upper Farm Down, Steeple Langford DESIGNATION: Scheduled Monument LIST ENTRY NUMBER: 1005605 CONDITION: Generally unsatisfactory with major localised problems Arable clipping NEW ENTRY!: No Dwner Type: Mixed, multiple owners CONTACT: Nick Croxson 07795 665645 Arable clipping NEW ENTRY!: No DWNER TYPE: Mixed, multiple owners CONTACT: Nick Croxson 07795 665645 Arable Monument LIST ENTRY NUMBER: 1004725 CONDITION: Scheduled Monument LIST ENTRY NUMBER: 1004725 CONDITION: Extensive significant problems TREND: Unknown RINCIPAL VULNERABILITY: No DWNER TYPE: Private CONTACT: Nick Croxson 07795 665645 Arable ploughing NEW ENTRY!: No DWNER TYPE: No DWNER TYPE: No DWNER TYPE: Nick Croxson 07795 665645 Arable ploughing NEW ENTRY!: No DWNER TYPE: No DWNER TYPE: Nick Croxson 07795 665645 Arable ploughing NEW ENTRY: No DESIGNATION: Scheduled Monument LIST ENTRY NUMBER: 1016677 DESIGNATION: Scheduled Monument LIST ENTRY NUMBER: 1016677 DONNITION: Generally satisfactory but with significant localised problems TREND: Declining	DESIGNATION:	Scheduled Monument	LIST ENTRY NUMBER:	1005599
Private, multiple owners CONTACT: Nick Croxson 07795 665645 Declining CONDITION: Scheduled Monument CONTACT: Nick Croxson 07795 665645 CONDITION: Scheduled Monument CONDITION: Scheduled Monument CONTACT: Nick Croxson 07795 665645 Declining CONDITION: Declining CONTACT: Nick Croxson 07795 665645 DECLINING DECLINING CONTACT: Nick Croxson 07795 665645 DECLINING CONTACT: Nick Croxson 07795 665645 DECLINING DECLINI	CONDITION:		TREND:	Declining
Little Langford round barrow, north of Upper Farm Down, Steeple Langford Scheduled Monument LIST ENTRY NUMBER: 1005605 Generally unsatisfactory with major localised problems RINCIPAL VULNERABILITY: Arable clipping Mixed, multiple owners CONTACT: Nick Croxson 07795 665645 ATEND: Declining Mixed, multiple owners CONTACT: Nick Croxson 07795 665645 TREND: Unknown Scheduled Monument LIST ENTRY NUMBER: 1004725 CONDITION: Extensive significant problems TREND: Unknown RINCIPAL VULNERABILITY: No DWNER TYPE: Private CONTACT: Nick Croxson 07795 665645 TREND: Unknown RINCIPAL VULNERABILITY: No DWNER TYPE: Private CONTACT: Nick Croxson 07795 665645 TREND: Discondition: Nick Croxson 07795 665645 TREND: Declining CONTACT: Nick Croxson 07795 665645 TREND: Declining	PRINCIPAL VULNERABILITY:	Arable clipping	NEW ENTRY?:	No
Scheduled Monument Generally unsatisfactory with major localised problems RINCIPAL VULNERABILITY: Arable clipping Mixed, multiple owners Round barrow 230 yards (210 metres) north west of New Field Plantation, Steeple Langford Scheduled Monument Extensive significant problems Round ploughing New Entry: No Unknown RINCIPAL VULNERABILITY: Arable ploughing NEW Entry NUMBER: 1004725 CONDITION: Extensive significant problems Reprocess of New Field Plantation, Steeple Langford Designation: New Entry Number: 1004725 CONDITION: Extensive significant problems RINCIPAL VULNERABILITY: Arable ploughing NEW ENTRY?: No DWNER TYPE: Nick Croxson 07795 665645 RIE NAME: Bell barrow on Parsonage Down, 1.3 kilometres south east of Lord's Hill Farm, Sutton Veny DESIGNATION: Scheduled Monument LIST ENTRY NUMBER: 1016677 CONDITION: Generally satisfactory but with significant localised problems TREND: Declining	OWNER TYPE:	Private, multiple owners	CONTACT:	Nick Croxson 07795 665645
Generally unsatisfactory with major localised problems RINCIPAL VULNERABILITY: Arable clipping Mixed, multiple owners Round barrow 230 yards (210 metres) north west of New Field Plantation, Steeple Langford DESIGNATION: Scheduled Monument LIST ENTRY NUMBER: ROUNDITION: Extensive significant problems TREND: Unknown NEW ENTRY?: No CONTACT: Nick Croxson 07795 665645 TREND: Unknown NEW ENTRY?: No CONTACT: Nick Croxson 07795 665645 TREND: Unknown NEW ENTRY?: No DESIGNATION: Scheduled Monument LIST ENTRY NUMBER: LIST ENTRY NUMBER: INO CONTACT: Nick Croxson 07795 665645 TREND: DECLINING Generally satisfactory but with significant localised problems TREND: Declining	SITE NAME:	Little Langford round barrow, north of Upper Farm	Down, Steeple La	ngford
problems Principal vulnerability: Arable clipping Mixed, multiple owners CONTACT: Nick Croxson 07795 665645 Round barrow 230 yards (210 metres) north west of New Field Plantation, Steeple Langford DESIGNATION: Scheduled Monument Extensive significant problems Private CONTACT: Nick Croxson 07795 665645 Unknown NEW ENTRY NUMBER: 1004725 Unknown NEW ENTRY?: No CONTACT: Nick Croxson 07795 665645 DESIGNATION: CONTACT: Nick Croxson 07795 665645 Extensive significant problems DESIGNATION: Nick Croxson 07795 665645 Extensive significant problems DESIGNATION: CONTACT: Nick Croxson 07795 665645 Extensive significant on Private CONTACT: Nick Croxson 07795 665645 Extensive significant localised problems DESIGNATION: Scheduled Monument LIST ENTRY NUMBER: 1016677 Declining	DESIGNATION:	Scheduled Monument	LIST ENTRY NUMBER:	1005605
Mixed, multiple owners CONTACT: Nick Croxson 07795 665645 Round barrow 230 yards (210 metres) north west of New Field Plantation, Steeple Langford DESIGNATION: Scheduled Monument LIST ENTRY NUMBER: 100472.5 CONDITION: Extensive significant problems TREND: Unknown Arable ploughing NEW ENTRY?: No DWNER TYPE: Private CONTACT: Nick Croxson 07795 665645 Bell barrow on Parsonage Down, 1.3 kilometres south east of Lord's Hill Farm, Sutton Veny DESIGNATION: Scheduled Monument LIST ENTRY NUMBER: 1016677 Generally satisfactory but with significant localised problems Declining			TREND:	Declining
Round barrow 230 yards (210 metres) north west of New Field Plantation, Steeple Langford Scheduled Monument LIST ENTRY NUMBER: 1004725 CONDITION: Extensive significant problems TREND: Unknown Arable ploughing NEW ENTRY?: No CONTACT: Nick Croxson 07795 665645 STEENAME: Bell barrow on Parsonage Down, 1.3 kilometres south east of Lord's Hill Farm, Sutton Veny DESIGNATION: Scheduled Monument LIST ENTRY NUMBER: 1016677 Generally satisfactory but with significant localised problems TREND: Declining	PRINCIPAL VULNERABILITY:	Arable clipping	NEW ENTRY?:	No
DESIGNATION: Scheduled Monument LIST ENTRY NUMBER: 1004725 CONDITION: Extensive significant problems TREND: Unknown PRINCIPAL VULNERABILITY: Arable ploughing NEW ENTRY?: No DWNER TYPE: Private CONTACT: Nick Croxson 07795 665645 SITE NAME: Bell barrow on Parsonage Down, 1.3 kilometres south east of Lord's Hill Farm, Sutton Veny DESIGNATION: Scheduled Monument LIST ENTRY NUMBER: 1016677 CONDITION: Generally satisfactory but with significant localised problems Declining	OWNER TYPE:	Mixed, multiple owners	CONTACT:	Nick Croxson 07795 665645
Extensive significant problems TREND: Unknown Arable ploughing New Entry?: No DWNER TYPE: Private CONTACT: Nick Croxson 07795 665645 Bell barrow on Parsonage Down, I.3 kilometres south east of Lord's Hill Farm, Sutton Veny DESIGNATION: Scheduled Monument LIST ENTRY NUMBER: 1016677 Generally satisfactory but with significant localised problems TREND: Declining	SITE NAME:	Round barrow 230 yards (210 metres) north west o	f New Field Planta	ition, Steeple Langford
Arable ploughing NEW ENTRY?: No DWNER TYPE: Private CONTACT: Nick Croxson 07795 665645 SITE NAME: Bell barrow on Parsonage Down, I.3 kilometres south east of Lord's Hill Farm, Sutton Veny DESIGNATION: Scheduled Monument LIST ENTRY NUMBER: 1016677 CONDITION: Generally satisfactory but with significant localised problems Declining	DESIGNATION:	Scheduled Monument	LIST ENTRY NUMBER:	1004725
Private CONTACT: Nick Croxson 07795 665645 Bell barrow on Parsonage Down, I.3 kilometres south east of Lord's Hill Farm, Sutton Veny DESIGNATION: Scheduled Monument LIST ENTRY NUMBER: 1016677 Generally satisfactory but with significant localised problems Declining	CONDITION:	Extensive significant problems	TREND:	Unknown
Bell barrow on Parsonage Down, I.3 kilometres south east of Lord's Hill Farm, Sutton Veny Scheduled Monument LIST ENTRY NUMBER: 1016677 Generally satisfactory but with significant localised problems Declining	PRINCIPAL VULNERABILITY:	Arable ploughing	NEW ENTRY?:	No
DESIGNATION: Scheduled Monument LIST ENTRY NUMBER: 1016677 Generally satisfactory but with significant localised problems Declining	OWNER TYPE:	Private	CONTACT:	Nick Croxson 07795 665645
Generally satisfactory but with significant localised TREND: Declining problems	SITE NAME:	Bell barrow on Parsonage Down, 1.3 kilometres sou	th east of Lord's H	Hill Farm, Sutton Veny
problems	DESIGNATION:	Scheduled Monument	LIST ENTRY NUMBER:	1016677
DINCIDAL VI INTERABILITY. AL1::	CONDITION:		TREND:	Declining
Arable Clipping New entry: No	PRINCIPAL VULNERABILITY:	Arable clipping	NEW ENTRY?:	No
DWNER TYPE: Private CONTACT: Nick Croxson 07795 665645	OWNER TYPE:	Private	CONTACT:	Nick Croxson 07795 665645
Bowl barrow on Littlecombe Down, Sutton Veny	SITE NAME:	Bowl barrow on Littlecombe Down, Sutton Veny		
DESIGNATION: Scheduled Monument LIST ENTRY NUMBER: 1005683	DESIGNATION:	Scheduled Monument	LIST ENTRY NUMBER:	1005683
CONDITION: Extensive significant problems TREND: Declining	CONDITION:	Extensive significant problems	TREND:	Declining
	PRINCIPAL VULNERABILITY:	Arable ploughing	NEW ENTRY?:	No
PRINCIPAL VULNERABILITY: Arable ploughing NEW ENTRY?: No	OWNER TYPE:	Private	CONTACT:	Nick Croxson 07795 665645

- Immediate risk of further rapid deterioration or loss of fabric; no
- solution agreed. Immediate risk of further rapid deterioration or loss of fabric; solution agreed but not yet implemented.
- C Slow decay; no solution agreed.
- D Slow decay; solution agreed but not yet implemented.

 E Under repair or in fair to good repair, but no user identified; or under threat of vacancy with no obvious new user (applicable only to buildings capable of beneficial use) use).

Repair scheme in progress and (where applicable) end use or user identified; or functionally redundant buildings with new use agreed but not yet implemented.

NOTE Last year's priority category is shown in brackets (otherwise, New Entry is noted).

ABBREVIATIONS

SITE NAME:	Fosbury camp, Tidcombe and Fosbury		
DESIGNATION:	Scheduled Monument	LIST ENTRY NUMBER:	1005682
CONDITION:	Generally satisfactory but with significant localised problems	TREND:	Declining
PRINCIPAL VULNERABILITY:	Stock erosion - localised/limited	NEW ENTRY?:	No
OWNER TYPE:	Private	CONTACT:	Nick Croxson 07795 665645
SITE NAME:	Castle Ditches camp, Tisbury		
DESIGNATION:	Scheduled Monument	LIST ENTRY NUMBER:	1005701
CONDITION:	Generally satisfactory but with significant localised problems	TREND:	Unknown
PRINCIPAL VULNERABILITY:	Arable ploughing	NEW ENTRY?:	No
OWNER TYPE:	Private, multiple owners	CONTACT:	Nick Croxson 07795 665645
SITE NAME:	Bowl barrow on Woodley Down 675 metres NNE	of Ashmore Farm	, Tollard Royal
designation:	Scheduled Monument	LIST ENTRY NUMBER:	1020465
CONDITION:	Extensive significant problems	TREND:	Unknown
PRINCIPAL VULNERABILITY:	Arable ploughing	NEW ENTRY?:	No
OWNER TYPE:	Private	CONTACT:	Nick Croxson 07795 665645
SITE NAME:	Casterley Camp and associated monuments, Upavo	on	
DESIGNATION:	Scheduled Monument	LIST ENTRY NUMBER:	1010074
CONDITION:	Extensive significant problems	TREND:	Declining
PRINCIPAL VULNERABILITY:	Arable ploughing	NEW ENTRY?:	No
OWNER TYPE:	Government or agency	CONTACT:	Nick Croxson 07795 665645
SITE NAME:	Bowl barrow 500 metres south of Upton Scudamo	re, Upton Scudamo	ore
DESIGNATION:	Scheduled Monument	LIST ENTRY NUMBER:	1010398
CONDITION:	Generally satisfactory but with significant localised problems	TREND:	Declining
PRINCIPAL VULNERABILITY:	Arable clipping	NEW ENTRY?:	No
OWNER TYPE:	Private	CONTACT:	Nick Croxson 07795 665645
SITE NAME:	Enclosure and linear earthworks between Bishopst Bishopstrow / Norton Bavant	row Down and So	uth Down Sleight, Warminster /
designation:	Scheduled Monument	LIST ENTRY NUMBER:	1010283
CONDITION:	Generally unsatisfactory with major localised problems	TREND:	Declining
PRINCIPAL VULNERABILITY:	Vehicle damage/erosion - extensive	NEW ENTRY?:	No
OWNER TYPE:	Government or agency	CONTACT:	Nick Croxson 07795 665645
SITE NAME:	Barrow 400 metres north west of Willoughby Hed	ge, West Knoyle	
DESIGNATION:	Scheduled Monument	LIST ENTRY NUMBER:	1005666
CONDITION:	Generally satisfactory but with significant localised problems	TREND:	Declining
PRINCIPAL VULNERABILITY:	Arable clipping	NEW ENTRY?:	No
	Commercial company	CONTACT:	Nick Croxson 07795 665645

- Immediate risk of further rapid deterioration or loss of fabric; no
- B Immediate risk of further rapid deterioration or loss of fabric; solution agreed but not yet implemented.

 C Slow decay; no solution agreed.

- D Slow decay; solution agreed but F not yet implemented.

 E Under repair or in fair to good repair, but no user identified; or under threat of vacancy with no obvious new user (applicable only to buildings capable of beneficial use) use).

Repair scheme in progress and (where applicable) end use or user identified; or functionally redundant buildings with new use agreed but not yet implemented.

NOTE Last year's priority category is shown in brackets (otherwise, New Entry is noted).

ABBREVIATIONS

SITE NAME:	Bowl barrow in The Belt, 350 metres north east of	f Hill Barn, West O	verton
DESIGNATION:	Scheduled Monument	LIST ENTRY NUMBER:	1019901
CONDITION:	Generally unsatisfactory with major localised problems	TREND:	Declining
PRINCIPAL VULNERABILITY:	Animal burrowing - extensive	NEW ENTRY?:	No
OWNER TYPE:	Commercial company	CONTACT:	Nick Croxson 07795 665645
SITE NAME:	Bowl barrow 400 metres west of Normanton Gor	se, Wilsford cum L	ake
DESIGNATION:	Scheduled Monument, WHS	LIST ENTRY NUMBER:	1010831
CONDITION:	Generally unsatisfactory with major localised problems	TREND:	Declining
PRINCIPAL VULNERABILITY:	Arable ploughing	NEW ENTRY?:	No
OWNER TYPE:	Private	CONTACT:	Nick Croxson 07795 665645
SITE NAME:	Horse Barrow, Winterbourne		
DESIGNATION:	Scheduled Monument	LIST ENTRY NUMBER:	1005610
CONDITION:	Generally unsatisfactory with major localised problems	TREND:	Declining
PRINCIPAL VULNERABILITY:	Arable clipping	NEW ENTRY?:	No
OWNER TYPE:	Government or agency	CONTACT:	Nick Croxson 07795 665645
SITE NAME:	Bell barrow 450 metres south east of Greenland For of the Lesser Cursus, Winterbourne Stoke	arm, forming part o	of a linear round barrow cemetery we
designation:	Scheduled Monument, WHS	LIST ENTRY NUMBER:	1010899
CONDITION:	Generally satisfactory but with significant localised problems	TREND:	Declining
PRINCIPAL VULNERABILITY:	Animal burrowing - moderate	NEW ENTRY?:	No
OWNER TYPE:	Private	CONTACT:	Nick Croxson 07795 665645
SITE NAME:	Bowl barrow 350 metres north west of Greenland	Farm, Winterbour	ne Stoke
DESIGNATION:	Scheduled Monument	LIST ENTRY NUMBER:	1010892
CONDITION:	Extensive significant problems	TREND:	Unknown
PRINCIPAL VULNERABILITY:	Arable ploughing	NEW ENTRY?:	No
OWNER TYPE:	Private, multiple owners	CONTACT:	Nick Croxson 07795 665645
SITE NAME:	Bowl barrow 830 metres south west of Greenland	s Bungalow, east of	Shrewton, Winterbourne Stoke
DESIGNATION:	Scheduled Monument	LIST ENTRY NUMBER:	1015217
CONDITION:	Generally unsatisfactory with major localised problems	TREND:	Declining
PRINCIPAL VULNERABILITY:	Arable ploughing	NEW ENTRY?:	No
OWNER TYPE:	Private	CONTACT:	Nick Croxson 07795 665645
SITE NAME:	Bronze Age enclosure and bowl barrow 100 metre Stoke Down, Winterbourne Stoke	es west of Longbarr	ow Cross Roads on Winterbourne
DESIGNATION:	Scheduled Monument	LIST ENTRY NUMBER:	1011048
CONDITION:	Extensive significant problems	TREND:	Unknown
PRINCIPAL VULNERABILITY:	Arable ploughing	NEW ENTRY?:	No
OWNER TYPE:	Private	CONTACT:	Nick Croxson 07795 665645

- Immediate risk of further rapid deterioration or loss of fabric; no
- solution agreed. Immediate risk of further rapid deterioration or loss of fabric; solution agreed but not yet
- implemented.

 C Slow decay; no solution agreed.
- D Slow decay; solution agreed but F not yet implemented.

 E Under repair or in fair to good repair, but no user identified; or under threat of vacancy with no obvious new user (applicable only to buildings capable of beneficial use) use).

Repair scheme in progress and (where applicable) end use or user identified; or functionally redundant buildings with new use agreed but not yet implemented.

NOTE Last year's priority category is shown in brackets (otherwise, New Entry is noted).

ABBREVIATIONS

SITE NAME:	Disc barrow and pond barrow 350 metres NNW	of Greenland Farm,	Winterbourne Stoke
DESIGNATION:	Scheduled Monument, WHS	LIST ENTRY NUMBER:	1010891
CONDITION:	Extensive significant problems	TREND:	Unknown
PRINCIPAL VULNERABILITY:	Arable ploughing	NEW ENTRY?:	No
OWNER TYPE:	Private, multiple owners	CONTACT:	Nick Croxson 07795 665645
SITE NAME:	The Lesser Cursus and a triple bowl barrow formi Greenland Farm on Winterbourne Stoke Down, V		
DESIGNATION:	Scheduled Monument, WHS	LIST ENTRY NUMBER:	1010901
CONDITION:	Generally satisfactory but with significant localised problems	TREND:	Declining
PRINCIPAL VULNERABILITY:	Animal burrowing - moderate	NEW ENTRY?:	No
OWNER TYPE:	Private, multiple owners	CONTACT:	Nick Croxson 07795 665645
SITE NAME:	Bell barrow and bowl barrow 500 metres NNW o	f Long Orchard, W	/interslow
DESIGNATION:	Scheduled Monument	LIST ENTRY NUMBER:	1013984
CONDITION:	Generally unsatisfactory with major localised problems	TREND:	Declining
PRINCIPAL VULNERABILITY:	Animal burrowing - extensive	NEW ENTRY?:	No
OWNER TYPE:	Government or agency	CONTACT:	Nick Croxson 07795 665645
SITE NAME:	Bowl barrow 750 metres NNE of Easton Down Fa	rm, Winterslow	
DESIGNATION:	Scheduled Monument	LIST ENTRY NUMBER:	1013986
CONDITION:	Generally unsatisfactory with major localised problems	TREND:	Declining
PRINCIPAL VULNERABILITY:	Animal burrowing - extensive	NEW ENTRY?:	No
OWNER TYPE:	Government or agency	CONTACT:	Nick Croxson 07795 665645
SITE NAME:	Heale Hill round barrows and earthworks, Woodf	ord	
DESIGNATION:	Scheduled Monument	LIST ENTRY NUMBER:	1005609
CONDITION:	Generally unsatisfactory with major localised problems	TREND:	Stable
PRINCIPAL VULNERABILITY:	Arable clipping	NEW ENTRY?:	No
OWNER TYPE:	Private	CONTACT:	Nick Croxson 07795 665645
SITE NAME:	Bowl barrow 275 metres west of Square Copse: pa	art of the Square C	opse barrow cemetery, Wootton
DESIGNATION:	Scheduled Monument	LIST ENTRY NUMBER:	1013364
CONDITION:	Extensive significant problems	TREND:	Declining
PRINCIPAL VULNERABILITY:	Arable ploughing	NEW ENTRY?:	No
OWNER TYPE:	Crown	CONTACT:	Nick Croxson 07795 665645
SITE NAME:	Bowl barrow 175 metres west of Square Copse: pa	art of the Square C	opse barrow cemetery, Wootton
DESIGNATION:	Scheduled Monument	LIST ENTRY NUMBER:	1013352
CONDITION:	Extensive significant problems	TREND:	Declining
PRINCIPAL VULNERABILITY:	Arable ploughing	NEW ENTRY?:	No
OWNER TYPE:	Crown	CONTACT:	Nick Croxson 07795 665645

- Immediate risk of further rapid deterioration or loss of fabric; no
- B Immediate risk of further rapid deterioration or loss of fabric; solution agreed but not yet implemented.

 C Slow decay; no solution agreed.


- D Slow decay; solution agreed but F not yet implemented.

 E Under repair or in fair to good repair, but no user identified; or under threat of vacancy with no obvious new user (applicable only to buildings capable of beneficial use) use).

Repair scheme in progress and (where applicable) end use or user identified; or functionally redundant buildings with new use agreed but not yet implemented.

NOTE Last year's priority category is shown in brackets (otherwise, New Entry is noted).

ABBREVIATIONS



© Historic England

SITE NAME:	Tottenham House and Savernake Forest, Savernake / Burbage / Great Bedwyn / Little Bedwyn / Mildenhall
DESIGNATION:	Registered Park and Garden grade II*, 20 LBs, 7 SMs
CONDITION:	Extensive significant problems
VULNERABILITY:	Medium
TREND:	Improving
NEW ENTRY?:	No
OWNER TYPE:	Mixed, multiple owners
LIST ENTRY NUMBER:	1000472

Extensive landscape of rides linking Savernake Forest with ornamental parkland and pleasure grounds around the house. Exemplifies the work of Burlington, Brown, Cundy and others. Planning permission for hotel development, including building over Brown's walled garden and laying out a golf course, has lapsed. The house and core of the landscape have been sold to a private owner and the process of conservation and repair has begun. The Forestry Commission manages Savernake Forest on a long lease. There is a Natural England Environmental Stewardship agreement over part of the park.

Contact: Kim Auston 0117 975 0696

WILTSHIRE (UA) / NEW FOREST (NP)				
SITE NAME:	Barrows in Bath Hole and Bury Hill Plantations, Redlynch, Wiltshire (UA)			
DESIGNATION:	Scheduled Monument	LIST ENTRY NUMBER:	1004754	
CONDITION:	Generally unsatisfactory with major localised problems	TREND:	Declining	
PRINCIPAL VULNERABILITY:	Forestry	NEW ENTRY?:	No	
OWNER TYPE:	Private	CONTACT:	Nick Croxson 07795 665645	

PRIORITY CATEGORIES

- A Immediate risk of further rapid deterioration or loss of fabric; no solution agreed.
- solution agreed.

 B Immediate risk of further rapid deterioration or loss of fabric; solution agreed but not yet implemented.
- C Slow decay; no solution agreed.
- D Slow decay; solution agreed but F not yet implemented.
- E Under repair or in fair to good repair, but no user identified; or under threat of vacancy with no obvious new user (applicable only to buildings capable of beneficial use).
- Repair scheme in progress and (where applicable) end use or user identified; or functionally redundant buildings with new use agreed but not yet implemented.

Last year's priority category is shown in brackets (otherwise, New Entry is noted).

ABBREVIATIONS

This document is one in a series of publications produced as part of Historic England's national Heritage at Risk programme. More information about Heritage at Risk and other titles in the series can be found at HistoricEngland.org.uk/har

Heritage at Risk

Published October 2016

1 Waterhouse Square

138–142 Holborn

London EC1N 2ST

© Copyright Historic England 2016

Product code: 52043

