Heritage at Risk



Contents

Heritage at Risk	IV	Dover Gravesham	40 42
The Register	VIII	Maidstone	42
Content and criteria	VIII	Sevenoaks Shepway	45 46
		Swale	48
Criteria for inclusion on the Register	X	Thanet	51
Reducing the risks	XII	Tonbridge and Malling	52
Key statistics	XV	Tunbridge Wells	54
Publications and guidance	XVI	Medway (UA)	55
Key to the entries	XVIII	Milton Keynes (UA)	58
Entries on the Register by local planning	XX	Oxfordshire	59
authority	, , ,	Cherwell	59
Bracknell Forest (UA)	1	Oxford	60
Brighton and Hove, City of (UA)	1	South Oxfordshire Vale of White Horse	61 63
, , ,	l	West Oxfordshire	63 64
South Downs (NP)	4	Portsmouth, City of (UA)	66
Buckinghamshire	4		
Aylesbury Vale	4	Reading (UA)	69
Chiltern	7	Southampton, City of (UA)	70
South Bucks	7 8	Surrey	71
Wycombe		Elmbridge	71
East Sussex	9	Epsom and Ewell	72
Eastbourne	9	Guildford	72
Hastings	10	Mole Valley	73
Lewes Rother		Reigate and Banstead	75
South Downs (NP)	14	Runnymede	75
Wealden	15	Spelthorne	75 74
Hampshire	16	Tandridge Waverley	76 76
•	16	Woking	76 77
Basingstoke and Deane East Hampshire	16	West Berkshire (UA)	77
Fareham	18	,	
Gosport	18	West Sussex	80
Hart	19	Adur	80
Havant	20	Arun	80
New Forest	20	Chichester	81
New Forest (NP)	21	Horsham	82
Rushmoor	22	Mid Sussex	83
South Downs (NP)	23	South Downs (NP)	84
Test Valley	26	Worthing	87
Winchester	28	Windsor and Maidenhead (UA)	88
Isle of Wight (UA)	30	Wokingham (UA)	89
Kent	35		
Ashford	35		
Canterbury	37		
Dartford	39		

II







he good news for Heritage at Risk this year is that, nationally, there are fewer entries on the 2016 Register than there were on the 2015 Register, and this reflects our success across the country in delivering our strategy for Heritage at Risk. In the South East our Register now has 506 assets, down from 534 last year. However, the less good news is the increase for the first time in the number of sites on the Register which are capable of re-use. This suggests that fewer buildings and structures are economic to repair these days, which makes the problem of how to reduce risk a more difficult nut to crack. Nevertheless, our undaunted local Heritage at Risk team, led by Clare Charlesworth, continues to work with owners, funders, stakeholders and especially volunteers, to find the right solutions for sites on the Register.

Andy Brown Planning Director, South East



2016 has been a terrific year for Heritage at Risk in the South East. More sites than ever before have been removed from our Register. In order to achieve these outcomes, we have clear aims for our work:

Using advice and grants to reduce the amount of Heritage at Risk

For many of the entries removed from the Register this year, the solutions found were related to either advice or grant aid from Historic England. At Sheerness Dockyard, our advice has assisted in the Regency Close and Dockyard House being returned to private domestic use. Both buildings are testament to the area's illustrious former naval connections. In the Meon Valley, the ruins of the former hunting lodge of King John's House have been conserved with a Historic England grant.

Understanding trends in Heritage at Risk

So that money and time are directed to where they are most needed it is important that we know about future trends in risk. Our partner organisations have made use of this knowledge to design some of their grant schemes and we are able to support them by providing technical advice on applications. Largely because of the Heritage Lottery Fund's Grants for Places of Worship and Natural

England's Countryside Stewardship schemes, we are removing 22 monuments and 20 places of worship from our Register this year.

Helping people to appreciate and save Heritage at Risk

Most of the work that we carry out would not happen if it weren't for the owners and volunteers involved with the individual sites. At the ruins of Bix Old Church, team members worked very hard with the local church community to foster their enthusiasm about the former parish church building. As a result, a successful application was made to the Heritage Lottery Fund, and the building has been preserved and is open to the public.

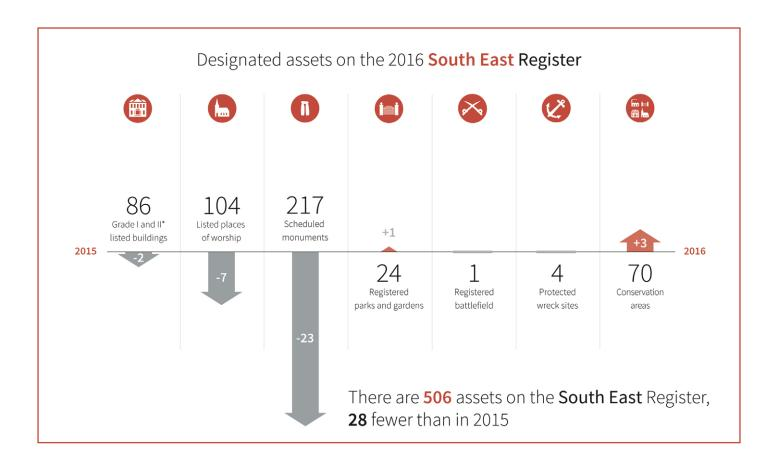
Growing capacity to deliver solutions for Heritage at Risk

Partnership with our colleagues in Local Authorities is a vital part of our work. The conservation areas on our Register have been assessed as 'at risk' by them, and we work closely with them and local communities to provide the necessary tools to reduce this risk. This year, four conservation areas are being removed from our Register.

All of our partners are Heritage at Risk heroes and we look forward to another year of working with them to reduce risk to heritage in the South East.

Clare Charlesworth Principal Adviser, Heritage at Risk

Cover image: Norris Castle, East Cowes, Isle of Wight. Built by James Wyatt in 1799. The house has been on the Register since 2011, but this year we have added the Estate's Registered Park and Garden and ornamental farm. The site is at risk because of a backlog of maintenance and the deterioration of significant historic fabric. Our cover photograph shows the green light cast by a tarpaulin protecting the leaking roof light above a stairwell. Historic England is working with new owners and the local authority to ensure that current development proposals address all the causes of risk.



Saltdean Lido Brighton & Hove



Saltdean Lido, Brighton & Hove, was built in 1938. The progress made in reducing risk to the Lido, this year, is a testament to the tremendous work put into reviving this iconic temple to healthy living, by the Community Interest Company (CIC) which was set up to save it. Saltdean Lido CIC was formed in 2014, born from the 'Save

Saltdean Lido Campaign' which had successfully stopped the lido building and pool being demolished to make way for residential development. The members of the CIC are a small, voluntary team of local residents developing a business plan to safeguard the site for future generations.

They have already been tremendously successful in their fundraising efforts to secure a pot of money to allow the building to be repaired. The reinforced concrete of the buildings has suffered from a lack of maintenance and the effects of a marine climate, whilst the two pools

had been altered so much that their original design was all but lost, and changes in the holiday market had rendered them almost redundant. However, in early 2015 the CIC secured a £2.3million grant from the Coastal Communities Fund to restore the pools to their former glory, and within weeks a further £4.7million was pledged by the Heritage Lottery Fund to bring the Lido buildings back into beneficial use.

The works to reform the pools are now on site, and despite some set-backs, the project continues apace. Historic England is delighted to be working closely with the CIC to both help them as they test ideas for their business plan, and to seek out the further sources of funding which will enable the project to continue and see Saltdean Lido removed from our Heritage at Risk Register.

Gothic Temple Shotover Park, Oxfordshire

The Gothic Temple at Shotover Park in Oxfordshire was built in 1740 as an open loggia with a plain tiled roof and plaster vaults with Gothick detailing. We are delighted to be able to remove it from the South East Heritage at Risk Register this year. This follows a comprehensive programme of repairs to the folly, which sits in a landscape garden. The repairs were funded by Natural England, through their Environmental Stewardship Scheme (now superseded by the Countryside Stewardship Scheme), and the owner's professional team were advised by architects and surveyors from Historic England. Work was completed in late 2015 and is an excellent example of partnership working between both bodies.

The folly had fallen into a state of disrepair through a lack of maintenance over a number of years, but when ownership arrangements changed, the Estate Trustees sought funding to improve the condition. The folly has particularly fine stuccowork which has now been restored through the work of skilled craftspeople, using traditional plasterwork repair techniques and historically



correct materials. The roof has also been repaired, and the surrounding vegetation controlled. Always designed to face the house at Shotover along the length of an ornamental pool, it is now reflected in all its glory in the waters again.

50th Anniversary of Conservation Areas

In 2017, Historic England will celebrate the 50th anniversary of conservation areas. These precious historic areas, from urban and industrial to rural and remote, create a strong sense of place and are likely to be what you think of when you think of special local character.

We'll carry out research into people's attitudes towards conservation areas and the challenges they

face in protecting them. We also plan to analyse local authorities' conservation area survey data to better understand what puts conservation areas up and down the country at risk. Finally, at a time when local authority resources are under pressure, we'll ask how local civic groups and organisations can become more involved to help safeguard conservation areas.

For more information contact:

Clare Charlesworth, Historic England South East Eastgate Court, 195-205 High Street, Guildford, GU1 3EH

Telephone: 01483 252 020

Email: southeast@HistoricEngland.org.uk

Twitter: @HE_SouthEast

For a different format of this document contact our customer services department on:

Telephone: 0370 333 0608 Textphone: 0800 015 0516

Email: customers@HistoricEngland.org.uk

Product code: 52040

Find out what's at risk by searching or downloading the online Heritage at Risk Register at:

HistoricEngland.org.uk/har

THE REGISTER

Content and criteria

DESIGNATION

Definition

All the historic environment matters but there are some elements which warrant extra protection through the planning system. These are included in the National Heritage List for England (NHLE), an online searchable database of designated assets. Since 1882, when the first Act protecting ancient monuments and archaeological remains was passed, government has been developing the designation system. Listing, which is applied to buildings, emerged from the post-Blitz 1940s Planning Acts. There are now nearly 400,000 designated assets on the NHLE including listed buildings, scheduled monuments, registered parks and gardens, registered battlefields and protected wreck sites.

Historic England, as the government's expert adviser, is responsible for making recommendations – but it is still the Secretary of State at the Department for Culture, Media and Sport who makes the decisions on whether an asset is designated. Understanding and appreciation develop constantly, which makes keeping the designation base up-to-date a never-ending challenge.

While still responding to threat-driven cases, our approach is now more strategic, based around thematic and area-based projects. Recent developments have seen a greater striving for openness and transparency in the process of designating a site, and better communication of what makes something special.

In June 2016 Historic England launched Enriching the List, a crowdsourcing initiative opening up the entries on the National Heritage List to contributions by users. Anyone can register as a volunteer and submit extra information about one of the assets on the List or submit photographs to illustrate it. This additional content will then be available for anyone to view with but separate from the official List Entry.

Alongside the nationally designated assets found on the National Heritage List for England are locally designated assets. Best known are conservation areas, but local authorities can also create lists of locally valued assets. Most archaeological sites of significance are not scheduled, but rely on local identification and management for their protection.

LISTED BUILDINGS

Listing is by far the most commonly encountered type of designation. A listed building (or structure) is one that has been designated as being of special architectural or historic interest. The older and rarer a building is, the more likely it is to be listed. Buildings less than 30 years old are listed only if they are of very high quality and under threat. Listing is mandatory: if special interest is believed to be present, then the Department for Culture Media and Sport has a duty to add the building to the List.

Listed buildings are graded I, II* and II. Grade I buildings are of outstanding interest, and II* are particularly important buildings of more than special interest; together they amount to 8% of all listed buildings. The remaining 92% are of special interest and are listed grade II.

There are over 376,000 listed entries on the NHLE of buildings of special architectural or historic interest. Entries on the statutory list sometimes group together a number of separate buildings: a terrace will be counted as one entry, rather than as separate units. Entries on this Register reflect how buildings are grouped and recorded on the statutory list.

Structures can occasionally be dual designated (both listed as buildings and scheduled as monuments). In such cases, scheduling controls take precedence.

SCHEDULED MONUMENTS

Scheduled monuments include single archaeological sites and complex archaeological landscapes. Nearly 20,000 examples have been designated because of their national importance. Scheduled monuments are not graded. They cover human activity from the prehistoric era, such as burial mounds, to 20th century military and industrial remains. For the millennia before written history, archaeology is the only testament to innumerable generations of people of whom there is no other record.

The later 20th century saw unprecedented changes to the landscape. As a result, some types of historic site that once were commonplace began to become rare. Those that survive often represent just small islands of what once characterised broad sweeps of our towns and countryside. Although protected by law, scheduled monuments are still at risk from a wide range of processes and intense pressures outside of the planning system. These include damage from cultivation, forestry and, often most seriously of all, wholly natural processes such as scrub growth, animal burrowing and coastal erosion. Scheduling is discretionary, and many archaeological sites of potential importance are not designated. Instead, they are managed through the planning system and other regimes.

REGISTERED PARKS AND GARDENS

There are over 1,600 designed landscapes on the current Historic England Register of Historic Parks and Gardens of Special Historic Interest. These registered landscapes are graded I, II* or II, and include private gardens, public parks and cemeteries, rural parkland and other green spaces. They are valued for their design and cultural importance, and are distinct from natural heritage designations.

Inclusion on the Historic England Register of Historic Parks and Gardens brings no statutory controls, but there is a clear presumption in favour of upholding their significance in government planning guidance, so they do gain protection. Local authorities are required to consult Historic England on applications affecting sites registered as grade I or II*, and the Gardens Trust on sites of all grades. The setting of other designated heritage assets can also protect registered landscapes.

REGISTERED BATTLEFIELDS

Historic England's Register of Historic Battlefields was set up in 1995, and is our youngest category of designation. Its aim is to protect and promote those sites where history was made through military engagement which can be securely identified on the ground. They range from the Battle of Maldon (991) to Sedgemoor (1685): almost half date from the period of the civil wars in the mid-17th century. These special places, where often thousands were killed, deserve our recognition and respect. Recently, additions have been made to the Register of Historic Battlefields for the first time since its creation. There are now 46 registered battlefields.

Protection is needed to prevent encroachment through inappropriate development, or insensitive (and damaging) metal detecting, which can permanently alter the archaeological record. As with registered parks and gardens, there is a clear presumption in favour of protecting registered battlefields in government planning policy.

PROTECTED WRECK SITES

England's 49 protected wreck sites represent a tiny proportion of the 33,000 or so pre-1945 wrecks and recorded casualties that are known to lie in the territorial waters. Wreck sites can be of importance for different reasons: the distinctive design or construction of a ship, the story it can tell about its past, its association with notable people or events and its cargo. The Protection of Wrecks Act 1973 empowers the appropriate Secretary of State to designate a restricted area around a vessel to protect it or its contents from unauthorised interference, and Historic England administers the attendant licensing scheme for divers seeking access.

CONSERVATION AREAS

Conservation areas are designated by local authorities and are areas of particular architectural or historic interest, the character or appearance of which it is desirable to preserve or enhance. For almost 50 years, ever since the 1967 Civic Amenities Act, conservation areas have proved a highly effective mechanism for managing change on an area-wide basis. There are currently nearly 10,000 conservation areas in England including town and city centres, suburbs, industrial areas, rural landscapes, cemeteries and residential areas. They form the historic backcloth to national and local life and are a crucial component of local identity.

Criteria for inclusion on the Register

RISK ASSESSMENTS

Heritage assets included on the Register are risk assessed according to the nature of the site rather than the type of designation. Building or structure assessments are used for secular listed buildings and structural scheduled monuments, typically masonry remains. Archaeology assessments are used for scheduled earthworks and below-ground remains. Thus a scheduled monument may appear on the Register in either or both the building and structure and the archaeology sections depending upon what puts it at risk. Listed buildings that are in use as places of worship are assessed using the places of worship assessment. Registered parks and gardens, conservation areas, battlefields and protected wreck sites have their own assessments because they each have their own particular characteristics and factors that may put them at risk.

BUILDINGS AND STRUCTURES

To be considered for inclusion on the Register, buildings or structures must be:

- designated and included on the National Heritage List for England
- a grade I or II* listed building
- a grade II listed building in London
- a structural scheduled monument with upstanding remains
- in secular (non-worship) use

Buildings or structures are assessed on the basis of condition and, where applicable, occupancy (or use) reflecting the fact that a building which is occupied is generally less vulnerable than one that is not.

Occupancy (or use) is assessed as 'vacant', 'part occupied', 'occupied', 'not applicable', or occasionally, 'unknown'. Many structures fall into the 'not applicable' category for example: ruins, walls, gates, headstones or boundary stones.

Condition is assessed as 'very bad', 'poor', 'fair' or 'good'. The condition of buildings or structures on the Register is typically very bad or poor, but can be fair or, very occasionally, good. This reflects the fact that some buildings or structures are vulnerable because they are empty, underused or face redundancy without a new use to secure their future. Assessing vulnerability in the case of buildings in fair condition necessarily involves judgement and discretion. A few buildings remain on the Register in good condition, having been

repaired or mothballed, but still awaiting a new use or occupancy.

Buildings or structures are removed from the Register when they are fully repaired/consolidated, and their future secured either through occupation and use, or through the adoption of appropriate management.

PLACES OF WORSHIP

To be considered for inclusion on the Register places of worship must be designated and listed grade I, II* or II on the National Heritage List for England, and be used as a public place of worship at least six times a year.

Places of worship are assessed on the basis of condition only. If a place of worship is in very bad or poor condition it is added to the Register. This includes places of worship which are generally in fair or good condition but have major problems with one key element, like the tower.

Historic England has visited and assessed listed places of worship considered to be in poor or very bad condition according to local assessments. Those that are identified as at risk are included on the Register.

Once on the Register, places of worship can move through the condition categories (e.g. from very bad to poor, to fair, even good) as repairs are implemented and the condition improves, until they are fully repaired and can be removed from the Register. This means that there are some places of worship in good condition on the Register but with outstanding issues still to be resolved at the time when they were assessed.

ARCHAEOLOGY

To be considered for inclusion on the Register archaeological sites must be designated as scheduled monuments and included on the National Heritage List for England. Archaeology assessments cover scheduled earthworks and buried archaeology. The risk assessment is based on their condition and vulnerability, the trend in their condition, and their likely future vulnerability. A site's condition is expressed in terms of the scale and severity of adverse effects on it ranging from 'extensive significant problems', to 'minor localised problems'.

Archaeological entries are removed from the Register once sufficient progress has been made to address the identified issues, and a significant reduction in the level of risk has been demonstrated.

PARKS AND GARDENS

To be considered for inclusion on the Register parks and gardens must be designated as grade I, II* or grade II and included on the National Heritage List for England. Parks and gardens are assessed in terms of condition and vulnerability. Steps being taken by owners to address problems are also taken into consideration.

Parks and gardens assessed as being at risk are typically affected by development and neglect. They have frequently been altered by development or are faced with major change. The original function of these landscapes has often changed and divided ownership leads to the loss of their cohesive historic design.

Park and garden entries are removed from the Register once steps have been taken to address issues and positive progress is being made.

BATTLEFIELDS

To be considered for inclusion on the Register battlefields must be designated and included on the National Heritage List for England. Battlefields deemed to be at risk of loss of cultural significance are included on the Register.

The principal risks and threats are:

- development pressure e.g. encroachment of buildings
- pressures of particular use within the site e.g. arable cultivation
- damage e.g. unregulated metal detecting

Battlefields are removed from the Register either when damaging activities cease, are managed, or when threats recede due to effective planning.

WRECK SITES

To be considered for inclusion on the Register wrecks must be designated and included on the National Heritage List for England. Wreck sites are assessed based on their current condition, vulnerability and the way they are being managed.

Wrecks are vulnerable to both environmental and human impacts. Risks that contribute to inclusion on the Register range from unauthorised access to erosion and fishing damage.

The monitoring process ensures that the significance of the site is identified and maintained. In spite of the inherent difficulties in caring for this type of site, careful management must be maintained.

Wrecks are removed from the Register once an appropriate management and monitoring regime is operational.

CONSERVATION AREAS

Historic England has asked every local authority in England to complete (and update as appropriate) a survey of its conservation areas, highlighting current condition, threats and trends. Conservation areas that are deteriorating, or are in very bad or poor condition and not expected to change significantly in the next three years, are defined as being at risk.

The approach taken to assess conservation areas at risk has been refined since the first survey in 2008/2009. The information provides a detailed assessment of each conservation area. An overall category for condition, vulnerability and trend is included for each conservation area on this Register. Conservation areas identified as at risk in 2009, but not reassessed since using the revised methodology, are included on the Register but with limited information.

Conservation areas are removed from the Register once plans have been put in place to address the issues that led to the conservation area being at risk, and once positive progress is being made.

Reducing the risks

One of the primary aims of the Historic England Corporate Plan 2015-2018 is reducing the risk to heritage assets. In order to achieve this aim we are working to:

- better understand the nature and extent of risk
- encourage others to save and re-use heritage at risk
- build the capacity of the sector to deliver solutions for heritage at risk
- provide advice and grants to help remove heritage from the Register

Dedicated Heritage at Risk teams in our nine regional offices are tasked with achieving this aim.

Whilst each type of heritage asset and individual site will require its own approach and solution, there are some general approaches that are relevant to all 'at risk' assets. Finding solutions for heritage at risk requires working in close partnership with owners, local planning authorities and a wide variety of other organisations. The provision of clear advice is essential to further understanding of heritage at risk.

Maintenance and occupation or use (where appropriate) are essential in preventing heritage from becoming at risk. Maintenance of assets already at risk can prevent them from decaying further. Without maintenance, the cost of repair and consolidation escalates the challenge for owners and occupiers increases, and the scope for affordable solutions declines.

The Heritage at Risk Register helps us understand what factors lead to heritage assets becoming at risk, what action is most likely to influence their condition and where resources can be focused to best effect. Historic Environment Records and local heritage at risk registers, maintained by local authorities, are additional repositories of information on local historic assets. They underpin the work of local authority historic environment services and can help improve the protection, conservation and management of heritage assets.

Historic England provides a wide range of published guidance on reducing the risks, including: finding partners, funding, new uses for heritage assets, and enforcing urgent works and repairs. These are available to download from our website, www.historicengland.org.uk. Key publications and guidance are listed on pages XV-XVI.

BUILDINGS AND STRUCTURES

Our nine regional teams can help existing and potential owners, developers and local authorities with the assessment of risk and the identification of appropriate programmes of repair. They can advise on the benefits of additional survey and assessment, help with feasibility studies and with brokering solutions. In particularly difficult cases, they can draw on the additional expertise of our national advisers specialising in structural engineering, quantity surveying, development economics, enforcement and planning law.

Historic England can help with access to funding. We have two principal grant streams ourselves: Repair Grants for Heritage at Risk for all asset types and Section 17 Management Agreements which are smaller grants for scheduled monuments. More information on funding can be found on the Historic England website. The support of other grant providers, including the Heritage Lottery Fund and Natural England, is also critical.

We know how useful our own Register is in managing risk, prioritising action and engaging partners. We are therefore working with local authorities to encourage them to develop strategies for tackling buildings in poor condition. These strategies should include the use of enforcement powers; 'Stopping the Rot' is our published guidance on this. Our Heritage at Risk Solicitor can provide training and support for local authorities considering enforcement action. In certain circumstances we can also provide grant aid to underwrite the cost of serving Urgent Works and Repairs Notices.

Building preservation trusts (BPTs) offer a tried and tested way of saving buildings at risk. We have close links with the <u>Architectural Heritage Fund</u> and fund their regional support officers to work across the country. They help BPTs and other notfor-profit organisations to access funding, carry out feasibility studies and develop solutions for buildings at risk. The <u>Heritage Network Trust</u> also provides information about support officers and BPTs. Guidance and case studies are available on the <u>Historic England</u> website.

PLACES OF WORSHIP

Regular maintenance helps to keep all buildings in good condition but those suffering major problems need repairs to minimise the risks to both the structure and the contents. Keeping drains and gutters clear so that water is taken away from the building efficiently is the most important thing congregations can do as this stops small problems developing into unnecessary crises. The overflowing gutter soon soaks the wall beneath, rots the roof timbers behind it and makes the whole building vulnerable.

In some areas congregations group together to engage reputable contractors at competitive rates to clear gutters and rainwater goods. Such cooperation enables them to get good quality work carried out at reasonable prices by firms that understand historic buildings. The <u>Maintenance</u> <u>Cooperatives Project</u> run by the Society for the Protection of Ancient Buildings helps to connect, inform and empower those people who look after places of worship. Other successful initiatives include the Yorkshire Maintenance Project run by the National Churches Trust.

The Heritage Lottery Fund runs the <u>Grants for Places</u> <u>of Worship</u> scheme. The main focus of the scheme is fabric repairs but it also provides funds for modest changes to enhance community use of the building. Historic England's architects and surveyors, based in our regional Heritage at Risk teams, provide technical advice to the Heritage Lottery Fund on fabric repairs to ensure appropriate conservation standards are met.

The Government's <u>Listed Places of Worship scheme</u>, enabling the reclaiming of VAT on eligible repairs, maintenance and authorised alterations, is available to all listed places of worship, whether they have obtained grants or are funding work themselves. Local and national charities also offer grants.

Historic England supports congregations wanting to keep their places of worship in use and recognises the need for appropriate new facilities such as kitchens and toilets that are sensitive to the building's special character. New Work in Historic Places of Worship helps congregations understand how changes can be achieved.

A network of support officers, employed locally but part funded by Historic England, offers direct advice and encouragement to congregations. Projects to effect repairs and develop necessary new facilities for both the community and visitors are breathing a new lease of life into these treasured parts of our heritage.

ARCHAEOLOGY

The excellent progress which is being made with reducing the number of scheduled monuments on the Register continues to demonstrate the value which owners and land managers are placing upon the positive management of archaeological sites.

The large majority of the 19,850 scheduled monuments in England are on land classified as agricultural. Effective information sharing with Natural England and Defra is therefore of great importance for prioritising management action and for targeting agrienvironment grant schemes to best effect. This has been especially important under the new Countryside Stewardship Scheme, under which the first agreements commenced in January 2016. Historic England, Natural England and local authority curators have collaborated on developing a new web portal for the scheme which provides local advice to support landowner applications. Our work in partnership with

Natural England on agri-environment schemes has removed 778 scheduled monuments from the Register since 2009. We also continue to work closely with the Heritage Lottery Fund to identify the nationally important monuments deserving of grant-aid for enhanced conservation, presentation and access projects.

Loss and damage as a consequence of arable cultivation remains the greatest source of risk to scheduled monuments on the Register. The Conservation of Scheduled Monuments in Cultivation (COSMIC) project has provided updated risk assessments for all sites affected by arable cultivation on the Register. It provides bespoke recommendations for each monument, enabling cultivation to continue where it does not present a risk. It will also be an important tool for advising owners on the longer term management of their monuments as the existing ten year Environmental Stewardship agreements gradually expire.

Although great progress has been made, analysis of entries on the Register shows that prehistoric barrows continue to be one of the most 'at risk' types of archaeological site on the Register. Unmanaged woodland, tree, scrub and bracken growth remains one of the most widespread causes of long-term damage to both urban and rural archaeological sites - even if the effects are not as visible or as immediately destructive as other processes. In most cases simple, low cost but regular maintenance is the key. The delivery of this will always be reliant upon the help and goodwill of landowners.

PARKS AND GARDENS

Although a statutory list, the Register of Historic Parks and Gardens of Special Historic Interest in England in itself brings no additional statutory powers, instead it is used in the development control process to provide a valuable tool for the protection of the sites it includes. The Government's National Planning Policy Framework (NPPF) stresses the desirability of sustaining and enhancing the significance of all heritage assets and finding viable uses consistent with their conservation.

The NPPF states that great weight must be given to the conservation of sites included on the Register of Historic Parks and Gardens of Special Historic Interest and that substantial harm or loss of such features can only be justified in exceptional cases.

A great many historic parks and gardens are either privately owned or held in trust. In addition, local authorities are responsible for nearly all the public parks and cemeteries in our towns and cities. Registered parks and gardens are typically large, complex heritage assets, many of them in multiple ownership. It can take years to identify and implement proposals to improve their condition and trajectory. To help reduce the risks, Historic England encourages and works with owners to develop conservation management strategies. Landscape architects working in our Heritage at Risk teams can help tailor conservation management plans and funding packages for individual landscape features or whole sites. We work with partners, such as Natural England and the Heritage Lottery Fund, to help source funding to secure sustainable futures for parks and gardens at risk.

BATTLEFIELDS

As with registered parks and gardens, the Register of Historic Battlefields brings no additional statutory controls to registered battlefields, but the National Planning Policy Framework makes it clear that registered battlefields are of equal significance to scheduled monuments, buildings listed grade I and II*, registered parks and gardens and protected wreck sites. Therefore, the positive conservation and management of registered battlefields is a core element of current heritage legislation.

Historic England continues to work with owners to develop management plans for registered battlefields and, in appropriate cases, contribute towards the cost of management plans. We work to develop positive landscape strategies with owners and partners such as Defra through Environmental Stewardship schemes. In some circumstances, we may encourage the conversion from arable to pasture of especially sensitive locations to protect battlefield archaeology from the effects of ploughing and as part of a wider drive to prevent unauthorised or damaging metal detecting.

Historic England also continues to encourage greater access to battlefields and the improvement of their amenity value and visitors' understanding of the impact these dramatic historic events had on our development as a nation.

Local authorities can also invite comments from the Battlefields Trust on planning applications affecting the setting of registered battlefield sites.

WRECK SITES

At the strategic level, the major sources of risk to protected wreck sites have been identified. In terms of high priority sites, practical requirements have also been implemented through conservation management plans and appropriate intervention.

Risks to protected historic wreck sites can often be reduced through education, provision of marker buoys, or planning policies that take full account of their

national importance. However, some sites require significant resources to stabilise their condition or to carry out detailed archaeological assessments of their conservation requirements. Although Historic England has statutory power to allocate funds to promote the preservation and maintenance of protected wreck sites, its financial resources can solve only a small proportion of the problems.

In spite of the inherent difficulties with caring for this type of site, careful management must be maintained if we are to avoid the loss of wreck sites. It is therefore close cooperation between the owners of protected wreck sites (where known), authorised divers and all organisations charged with care for the marine and coastal environment, that will make the real difference to their long term survival.

Practical advice on the management of historic wreck sites, whether at the coast edge or under water, is available from <u>Historic England</u>.

CONSERVATION AREAS

Looking after conservation areas is a responsibility shared by those of us who live, work or do business in them as well as those of us whose job it is to manage them or make decisions about their future.

The reasons conservation areas become at risk are difficult to address as they can cover large areas of land; they include streets, spaces, archaeology and trees as well as buildings and structures and therefore involve many different owners and approaches to management.

Local authorities complete the Conservation Areas Survey, providing us with an understanding of what is particularly affecting the character and appearance of conservation areas, what is working well or what is putting them at risk. Strong planning policies, guidance and a clear management strategy for individual conservation areas, backed up by effective enforcement, are all critical in managing change in these areas. Local authorities across the country continue to see their resources reduced, and this is making their task more difficult to deliver. Armed with the information provided by conservation area surveys, we, local authorities and other partners will have the evidence to direct resources much more accurately towards those conservation areas at greatest risk.

There are opportunities for members of the local community to get involved with protecting and enhancing their conservation area, either individually or through groups. Some local groups have helped to prepare character appraisals and management plans for conservation areas whilst others have carried out their own assessments to identify management issues.

Key statistics

BUILDINGS AND STRUCTURES

- Nationally, 3.8% of grade I and II* listed buildings (excluding places of worship) are on the Register. In the South East the percentage is 2.1% (86 listed secular buildings).
- 9 buildings have been removed from the 2015 South East Register because their futures have been secured, and 7 have been added.
- 60.5% of buildings or structures (142) on the South East baseline 1999 Register have been removed because their futures have been secured, compared with the national figure of 61.2%.

PLACES OF WORSHIP

- Nationally, 6.3% of listed places of worship are on the Register. In the South East, 4.6% (104) are on the Register.
- 20 places of worship have been removed from the South East Register following repair work, and 12 have been added.

ARCHAEOLOGY

- 2,528 (13.9%) of England's 19,850 scheduled monuments are on the Register. 217 (8.2%) of the South East's 2,655 scheduled monuments are on the Register.
- 22 archaeology entries have been removed from the 2015 South East Register for positive reasons, and I has been added.
- 46.9% of archaeology entries (114) on the South East baseline 2009 Register have been removed for positive reasons, compared with the national figure of 42.2%.

 Nationally, damage from arable cultivation is the greatest cause of risk affecting 39% of archaeological entries on the Register. In the South East the proportion is 61.1%.

PARKS AND GARDENS

- 95 (5.8%) of England's 1,639 registered parks and gardens are on the Register. Of the 371 registered parks and gardens in the South East, 24 (6.5%) are on the Register.
- I park and garden entry has been added to the 2015 South East Register, and none have been removed.

BATTLEFIELDS

• Of the 46 registered battlefields in England, 6 (13.0%) are on the Register. Of the 6 registered battlefields in the South East, 1 is on the Register.

WRECK SITES

 There are 49 protected wreck sites around England's coast, 6 (12.2%) are on the Register. Of the 22 protected wreck sites in the South East, 4 (18.2%) are on the Register.

CONSERVATION AREAS

- 8,286 of England's 9,848 conservation areas have been surveyed by local authorities and 496 (6.0%) are on the Register. Of the 2,093 conservation areas in the South East, 1,622 have been surveyed and 70 (4.3%) are on the Register.
- 2 conservation areas have been removed from the 2015 South East Register for positive reasons, and 7 have been added.

HISTORIC ENGLAND FUNDING

• £471,000 in grant was spent on 13 entries on the South East Register during 2015/16.

Risk assessments of heritage assets are based on the nature of the site. Buildings and structures include listed buildings (excluding listed places of worship) and structural scheduled monuments; archaeology assessments cover earthworks and buried archaeology.

Publications and guidance

Historic England has produced the following publications relating to heritage at risk, including:

<u>Assessment of Heritage at Risk from Environmental</u> <u>Threat: Key Message</u> (2013)

<u>Caring for Places of Worship 2010</u> (2010) – a report on the condition of England's listed places of worship and the needs of the congregations

COSMIC 3 — Grappling with a 140-Year-Old Conservation Problem (2014) — <u>Historic England</u> Research News 21, available online

Counting our Heritage: a Heritage at Risk Survey for High Peak Staffordshire Moorlands by Community Volunteers (2013)

Heritage at Risk 2010 - Report (2010)

Heritage at Risk: Conservation Areas (2009)

Heritage at Risk 2016 – national summary leaflet and regional summary leaflets for: East Midlands, East of England, London, North East, North West, South East, South West, West Midlands, and Yorkshire

Heritage at Risk Online Register – detailed listings for: East Midlands, East of England, London, North East, North West, South East, South West, West Midlands, and Yorkshire can be downloaded from our website or viewed on an interactive database.

<u>How to Assess the Condition of Historic Buildings</u> – an on-line introduction to assessing condition.

<u>Monuments at Risk (2008)</u> – summary of scheduled monuments at risk for: East Midlands, East of England, London, North East, North West, South East, South West, West Midlands, and Yorkshire

<u>Protected Wreck Sites at Risk: A Risk Management</u> <u>Handbook</u> (2008)

Saving London: 20 Years of Heritage at Risk in the Capital (2010)

<u>Stopping the Rot: A Guide to Enforcement Action</u> <u>to Save Historic Buildings</u> (2016)

<u>Vacant Historic Buildings: An Owner's Guide to</u> <u>Temporary Uses, Maintenance and Mothballing</u> (2011)

HERITAGE AT RISK ON THE WEB

To find out more about the Heritage at Risk programme visit <u>Heritage at Risk</u> where you will find an interactive database providing detailed information on all heritage sites at risk nationally.

Details of all nationally designated historic places in England are available in one place on the <u>National Heritage List for England</u> online database. Further information about the different classes of designated heritage assets, including listed buildings, scheduled monuments, registered parks and gardens, registered battlefields and protected wreck sites can be viewed at the same address.

CONSERVATION POLICIES AND GUIDANCE

The following publications are among the numerous guidance documents available on our website – <u>Historic England Publications</u>.

<u>Caring for Historic Graveyard and Cemetery</u> <u>Monuments</u> (2011)

Caring for Our Shipwreck Heritage: Guidelines on the First Aid Treatment and Conservation

Management of Finds Recovered from Designated Wreck Sites Resulting from Licensed Investigations (2012)

<u>Caring for Places of Worship</u> (2010) – a practical booklet for everyone involved in caring for England's listed places of worship

<u>Conservation Area Designation, Appraisal and Management</u> (2016)

Conservation Principles, Policies and Guidance for the Sustainable Management of the Historic Environment (2008)

Conservation and Management of War Memorial Landscapes (2016)

The Conservation, Repair and Management of War Memorials (2015)

Constructive Conservation in Practice (2008)

<u>Constructive Conservation: Sustainable</u> <u>Growth for Historic Places</u> (2013)

<u>Creativity and Care: New Works in English Cathedrals</u> (2009)

The Disposal of Heritage Assets: Guidance Note for Government Departments and Non Departmental Public Bodies (2010)

Enabling Development and the Conservation of Significant Places (2008)

Farming the Historic Landscape: Caring for Archaeological Sites on Arable Land (2004)

Farming the Historic Landscape: Caring for Archaeological Sites in Grassland (2004)

Farming the Historic Landscape: Caring for Historic Parkland (2005)

Guidance notes and application forms for grants:

- <u>Historic England Grant Schemes</u> overview of all our current grant schemes
- Grants to Local Authorities to Underwrite Urgent Works Notices (1998)
- Acquisition Grants to Local Authorities to Underwrite Repairs Notices (1998)
- Repair Grants for Heritage at Risk (2015)

Guidance on Looking after Historic Buildings

Guidance on Improving Streets and Public Spaces

Heritage Crime Prevention: A Guide for Owners, Tenants and Managers of Heritage Assets (2013)

Heritage Crime Risk: Quick Assessment Tool (2013)

<u>Heritage Works: the Use of Historic Buildings in Regeneration</u> (2013)

<u>Landscape Advice Note: Trees and the Law</u> (2014)

Managing Local Authority Heritage Assets: Some Guiding Principles for Decision Makers (2003)

Management and Maintenance of Historic Parks and Gardens. The English Heritage Handbook (2007)

New Uses for Former Places of Worship (2010)

New Work in Historic Places of Worship (2012)

Options for the Disposal of Redundant Churches and Other Places of Worship (2010)

Paradise Preserved: An Introduction to the Assessment, Evaluation, Conservation and Management of Historic Cemeteries (2007)

<u>Pillars of the Community: the Transfer of Local</u> <u>Authority Heritage Assets</u> (2015)

<u>Post-War Public Art: Protection, Care and Conservation</u> (2016)

<u>Practical Building Conservation</u> – revised ten-part series: Glass & Glazing; Metals, Mortars, Renders & Plasters; Stone; Timber; Building Environment; Concrete; Conservation Basics; Earth, Brick & Terracotta; Roofing (2012–2015)

<u>Scheduled Monument Consent: A Guide for Owners and Occupiers</u> (2014)

<u>Shared Interest: Celebrating Investment in the Historic Environment</u> (2006)

Theft of Metal from Church Buildings (2011)

<u>Valuing Places: Good Practice in Conservation Areas</u> (2011)

Key to the entries

The Register includes the following risk assessment types:

Building or structure

(grade I and II* listed buildings, grade II listed buildings in London and structural scheduled monuments)

Place of worship

(grade I, II* and II listed buildings)

Archaeology

(scheduled monuments – earthworks and buried archaeology)

• Park and garden

(Registered parks and gardens)

Battlefield

(Registered battlefields)

Wreck site

(Protected wreck sites)

Conservation area

(Conservation areas)

Details are given here for all risk assessment types even if entries are not present in the Regional Register.

ORDER

Entries are grouped and ordered alphabetically, first by County (dark grey bands) or Unitary Authority (light grey bands), and then by Local Planning Authority (National Park/Unitary Authority/District or Borough).

A blank band denotes the end of a county and the beginning of a unitary authority.

Sites that straddle more than one local planning authority are included under the lead authority.

Within each planning authority, entries are grouped by risk assessment type in the following order:

- Buildings or structures
- Places of worship
- Archaeology
- Parks and gardens
- Battlefields
- Wreck sites
- Conservation areas

Within each risk assessment type, entries are ordered alphabetically by parish, locality and street/site name (except for conservation areas and protected wreck sites which are ordered by site name only).

DESIGNATION

The principal designation is noted for each entry and includes:

- Listed Building (LB) grade I or II*
- Listed Place of Worship grade I, II* or II
- Scheduled Monument (SM)
- Registered Park and Garden (RPG) grade I, II* or II
- Registered Battlefield (RB)
- Protected Wreck Site (PWS)
- Conservation Area (CA)

Other designations that apply to the designated site, including location within a World Heritage Site (WHS), are also noted.

If an entry is dual designated (both listed and scheduled), 'and' rather than a comma is used (eg 'Scheduled Monument and Listed Building grade I'). If a scheduled monument entry is dual designated with a number of listed buildings, each is separated by a semicolon.

The National Heritage List Entry Number is included for all entries (except conservation areas). If a site is dual designated, all relevant List Entry Numbers are noted.

CONDITION

For buildings (including places of worship), condition is graded as: 'very bad', 'poor', 'fair' and 'good'.

For sites that cover areas (scheduled monuments (archaeology assessments), parks and gardens, battlefields and wreck sites) one overall condition category is recorded. The category may relate only to the part of the site or monument that is at risk and not the whole site:

- extensive significant problems
- generally unsatisfactory with major localised problems
- generally satisfactory but with significant localised problems
- generally satisfactory but with minor localised problems
- optimal
- unknown (noted for a number of scheduled monuments that are below-ground and where their condition cannot be established).

For conservation areas, condition is categorised as: 'very bad', 'poor', 'fair' and 'optimal'.

If a site has suffered from heritage crime it is noted in the summary. Heritage crime is defined as any offence which harms the heritage asset or its setting and includes arson, graffiti, lead theft and vandalism.

OCCUPANCY/USE

For buildings (excluding places of worship) that can be occupied or have a use, the main vulnerability is vacancy or under-use. Occupancy (or use) is noted as follows:

- vacant
- part occupied
- occupied
- unknown
- not applicable

VULNERABILITY

Principal vulnerability is noted for archaeology assessments and may relate only to the part of the site that is at risk, and include:

- animal burrowing
- arable ploughing
- coastal erosion
- collapse
- deterioration in need of management
- scrub/tree growth
- visitor erosion

For parks and gardens, battlefields, wreck sites and conservation areas, vulnerability is noted as high, medium or low.

PRIORITY CATEGORY

Priority for action is assessed on a scale of A to F, where 'A' is the highest priority for a site which is deteriorating rapidly with no solution to secure its future, and 'F' is the lowest priority.

For buildings and structures and places of worship the following priority categories are used as an indication of trend and as a means of prioritising action:

- A Immediate risk of further rapid deterioration or loss of fabric; no solution agreed
- B Immediate risk of further rapid deterioration or loss of fabric; solution agreed but not yet implemented
- C Slow decay; no solution agreed
- D Slow decay; solution agreed but not yet implemented
- E Under repair or in fair to good repair, but no user identified; or under threat of vacancy with no obvious new user (applicable only to buildings capable of beneficial use)
- F Repair scheme in progress and (where applicable) end use or user identified; or functionally redundant buildings with new use agreed but not yet implemented.

For battlefields and wreck sites the following priority categories are used as a means of prioritising action:

- A No action/strategy identified or agreed (where trend is declining or unknown)
- B Action/strategy agreed but not yet implemented (where trend is declining or unknown)
- C No action/strategy identified or agreed (where trend is stable or improving)
- D Action/strategy agreed but not yet implemented (where trend is stable or improving)
- E Monitoring as appropriate (any trend)
- F Action implemented/strategy underway/scheme in progress (any trend)

Previous year priority categories are given in brackets, otherwise 'New entry' is noted.

'New entry – re-assessed' indicates an existing site on the Register that has been re-assessed using a different risk assessment methodology and is included on this year's Register under the new assessment type.

TREND

Trend for archaeology entries, parks and gardens, battlefields and wreck sites may relate only to the part of the site that is at risk and is categorised as:

- declining
- stable
- improving
- unknown

For conservation areas trend is categorised as:

- deteriorating
- deteriorating significantly
- no significant change
- improving
- improving significantly
- unknown

OWNERSHIP

A principal ownership category is given for each entry, and if sites are in divided ownership, a 'multiple' ownership category is noted.

CONTACT

This is the member of the Historic England local team who acts as a first point of contact for the case, and to whom enquiries should be addressed.

For conservation areas, the contact is the conservation/planning officer at the relevant local planning authority (indicated by 'LPA').

We are not in any sense agents for the owners of the sites included, but we will endeavour to put people in touch with them where appropriate.

ABBREVIATIONS

CA Conservation Area
HE Historic England
HLF Heritage Lottery Fund
LB Listed Building

LPA Local Planning Authority

NP National Park

PWS Protected Wreck Site
RB Registered Battlefield
RPC Registered Pade and Co

RPG Registered Park and Garden SM Scheduled Monument

UA Unitary Authority
WHS World Heritage Site

Entries on the Register by local planning authority

Local planning authority	Building and structure entries	Place of worship entries	Archaeology entries	Park and garden entries	Battlefield entries	Wreck site entries	Conservation area entries
BRACKNELL FOREST (UA)				1	I		
Bracknell Forest (UA)	0	0	0	2	0	0	0
BRIGHTON AND HOVE, CI	TY OF (UA)	l		I			
Brighton and Hove, City of (UA)	5	5	0	0	0	0	6
SOUTH DOWNS (NP)							
South Downs (NP)	0	0	1	0	0	0	I
South Downs (NP) / Brighton and Hove, City of (UA) / Lewes [†]	0	0	0	ı	0	0	0
BUCKINGHAMSHIRE							
Aylesbury Vale	7	2	0	ı	0	0	0
Aylesbury Vale / Dacorum [†]	0	0	0	I	0	0	0
Chiltern	2	0	0	0	0	0	0
South Bucks	I	0	0	0	0	0	0
Wycombe	0	0	5	0	0	0	0
Wycombe / South Oxfordshire / Wokingham (UA) [†]	0	0	0	ı	0	0	0
EAST SUSSEX	<u>'</u>						
Eastbourne	4	0	0	0	0	0	0
Hastings	5	3	0	0	0	0	0
Lewes	I	2	0	0	0	0	0
Rother	6	I	1	0	0	0	0
South Downs (NP)	2	I	5	0	0	0	0
Wealden	I	2	1	I	0	0	0
HAMPSHIRE				1	I		
Basingstoke and Deane	I	0	7	0	0	0	0
East Hampshire	0	2	1	0	0	0	0
Eastleigh	0	0	0	0	0	0	0
Fareham	2	0	0	0	0	0	0
Gosport	4	0	0	0	0	0	0
Hart	1	0	0	2	0	0	0
Havant	0	1	0	0	0	0	1
New Forest	0	0	5	0	0	0	0
New Forest (NP) Rushmoor	0	0	0	0	0	0	0
South Downs (NP)	2	0	12	0	0	0	8
Test Valley	0	0	12	ı	0	0	0
Winchester	I	3	4	0	0	0	9
HAMPSHIRE (OFF)							
Hampshire (off)	0	0	0	0	0	ı	0
ISLE OF WIGHT (UA)	_	_		_			_
Isle of Wight (UA)	7	12	2	2	0	0	5
KENT							
Ashford	5	I	I	0	0	0	0
Canterbury	5	5	I	0	0	0	0
Dartford	0	I	3	0	0	0	0
Dover	4	2	3	0	0	0	3
Gravesham	1	I	0	0	0	0	0
Maidstone	6	3	2	0	0	0	2
Sevenoaks	I	0	I	I	0	0	5
Sevenoaks / Tunbridge Wells [†]	0	0	0	I	0	0	0
Shepway	6	3	3	0	0	0	0
Swale	6	5	0	0	0	0	8
Thanet	2	<u> </u>	4	0	0	0	I

Local planning authority	Building and structure entries	Place of worship entries	Archaeology entries	Park and garden entries	Battlefield entries	Wreck site entries	Conservation area entries
Tonbridge and Malling	0	5	3	0	0	0	0
Tunbridge Wells	1	I	I	0	0	0	I
Tunbridge Wells / Wealden [†]	0	0	0	I	0	0	0
KENT (OFF)	1	1		1			
Kent (off)	0	0	0	0	0	2	0
MEDWAY (UA)		1		ı			
Medway (UA)	- 11	1	0	0	0	0	4
MILTON KEYNES (UA)	1	ı		1			
Milton Keynes (UA)	1	0	2	0	0	0	1
OXFORDSHIRE		1					
Cherwell	2	4	3	0	0	0	2
Oxford	1	1	0	0	0	0	0
South Oxfordshire	3	3	7	0	0	0	0
Vale of White Horse	1	2	4	0	0	0	0
West Oxfordshire	0	2	10	0	0	0	0
PORTSMOUTH, CITY OF (U		1					
Portsmouth, City of (UA)	12	4	0	0	0	0	0
READING (UA)	I	I					
Reading (UA)	3	l I	0	0	0	0	0
SLOUGH (UA)		1					
Slough (UA)	0	0	0	0	0	0	0
SOUTHAMPTON, CITY OF		1		1			
Southampton, City of (UA)	2	2	0	0	0	0	I
SURREY		1					
Elmbridge	3	0	0	0	0	0	I
Epsom and Ewell	0	0	0	0	0	0	3
Guildford	I	3	0	1	0	0	l
Mole Valley	4	2	2	I	0	0	0
Reigate and Banstead	I	0	0	0	0	0	0
Runnymede	0	0	0	I	0	0	0
Spelthorne	0	2	0	0	0	0	0
Surrey Heath	0	0	0	0	0	0	0
Tandridge	I	I	I	0	0	0	0
Waverley	0	0	l	0	0	0	0
Woking	0	0	0		0	0	I
WEST BERKSHIRE (UA)			_			_	
West Berkshire (UA)	4	0	5	3		0	0
WEST SUSSEX		1 .					
Adur	0		0	0	0	0	<u> </u>
Arun	1	2	0	0	0	0	0
Chichester	2	2	3	I	0	0	<u> </u>
Crawley	0	0	0	0	0	0	0
Horsham	1	3	2	0	0	0	
Mid Sussex	0	0	1	0	0	0	
South Downs (NP)	4		18	0	0	0	
Worthing	0	2	0	0	0	0	0
WEST SUSSEX (OFF)			^				
West Sussex (off)	0	0	0	0	0		0
WINDSOR AND MAIDENHI Windsor and Maidenhead	2	0	0	0	0	0	
(UA)							
WOKINGHAM (UA) Wokingham (UA)	2	0	3	ı	0	0	0
VVOKINGHAITI (UA)	2	0	3	I	U	Ü	U

Local planning authority	Building and structure entries	Place of worship entries	Archaeology entries	Park and garden entries	Battlefield entries	Wreck site entries	Conservation area entries
TOTAL	153	104	144	24	1	4	70

 $^{^{\}dagger}$ Sites that cross local planning authority boundaries

BRACKNELL FOREST (UA)



© Historic England

SITE NAME: Newbold College (formerly Moor Close), Binfield Registered Park and Garden DESIGNATION: grade II*, 7 LBs CONDITION: Extensive significant problems VULNERABILITY: High TREND: Declining NEW ENTRY?: Nο OWNER TYPE: Educational (independent) LIST ENTRY NUMBER: 1000547

Moor Close estate, now the home of Newbold College, was Oliver Hill's first house and garden design in an early C20 Arts and Crafts style. The garden and park setting is threatened by residential, mixed use and transport proposals within the development plan for Binfield. In addition the hard landscape features are deteriorating and in urgent need of renovation. Although some limited site repairs have been completed further resources and action are urgently needed. Historic England is engaging in a constructive dialogue with Newbold College to discuss the future of the landscape.

Contact: Alice Brockway 01483 252078



© Historic England

SITE NAME:	Broadmoor Hospital, Crowthorne
DESIGNATION:	Registered Park and Garden grade II, LB grade II
CONDITION:	Extensive significant problems
VULNERABILITY:	High
TREND:	Declining
NEW ENTRY?:	No
OWNER TYPE:	Health authority
LIST ENTRY NUMBER	1001401

A mid-C19 asylum, built for the criminally insane to designs by Joshua Jebb. The site is undergoing major redevelopment with construction of a new modern secure hospital underway and due for completion in 2017. Future plans are to convert the original building into an hotel, with the extensive walled garden to be developed for housing. The ornamented farmland has survived but needs managing. Close liaison with the owner and Local Authority is necessary to ensure what remains in terms of historic significance can be salvaged.

Contact: Kay Richardson 01483 252000

BRIGHTON AND HOVE, CITY OF (UA)



© Historic England

SITE NAME:	Hippodrome, 52-58, Middle Street
DESIGNATION:	Listed Building grade II*, CA
CONDITION:	Very bad
OCCUPANCY:	Vacant/not in use
PRIORITY CATEGORY:	A (A)
OWNER TYPE:	Commercial company
LIST ENTRY NUMBER:	1381793

Originally an ice rink by Kerslake dating from 1896. Converted to Hippodrome in 1901 and again to variety theatre in 1902, both to designs of Frank Matcham. Vacant and in very bad condition. Some repairs have taken place but the condition is deteriorating and the ornate plasterwork to the auditorium is particularly at risk. Consent was granted in November 2013 for conversion to a multi-screen cinema complex but this has not been implemented. Alternative uses, including use as a live theatre are now being explored by Our Brighton Hippodrome (OBH) with the help of the Theatres Trust.

Contact: Samantha Johnson 01483 252043



© Historic England

SITE NAME:	The West Pier, Kings Road, Brighton
DESIGNATION:	Listed Building grade I, CA
CONDITION:	Very bad
OCCUPANCY:	N/A
PRIORITY CATEGORY:	A (A)
OWNER TYPE:	Charity (heritage)
LIST ENTRY NUMBER:	1381655

Pier, 1864-66 by Eugenius Birch. Closed in 1975. Historic England has declared its view that the combination of significant damage and cost of repair make restoration from public funds uneconomic. In early 2013 the eastern side of the structure collapsed following cold weather conditions, and in February 2014, further main supports on the eastern side were washed away, splitting the former pavilion into two sections.

Contact: Clare Charlesworth 01483 252041

PRIORITY CATEGORIES

- A Immediate risk of further rapid deterioration or loss of fabric; no
- solution agreed.

 B Immediate risk of further rapid deterioration or loss of fabric; solution agreed but not yet implemented.
- C Slow decay; no solution agreed.
- Slow decay; solution agreed but F not yet implemented.
- E Under repair or in fair to good repair, but no user identified; or under threat of vacancy with no obvious new user (applicable only to buildings capable of beneficial use).
- Repair scheme in progress and (where applicable) end use or user identified; or functionally redundant buildings with new use agreed but not yet implemented.

Last year's priority category is shown in brackets (otherwise, New Entry is noted).

ABBREVIATIONS

CA Conservation Area
Listed Building
LPA Local Planning Authority
NP National Park
RPG Registered Park and Garden
SM Scheduled Monument
UA Unitary Authority
WHS World Heritage Site

I

LIST ENTRY NUMBER:

LIST ENTRY NUMBER:



© Historic England

SITE NAME:	Marlborough House, 54, Old Steine, Brighton and Hove
DESIGNATION:	Listed Building grade I, CA
CONDITION:	Fair
OCCUPANCY:	Vacant/not in use
PRIORITY CATEGORY:	D (D)
OWNER TYPE:	Commercial company

1380671

House, now office. Built 1765, remodelled in 1786 by Robert Adam. The building is currently vacant. A planning application to convert the building into a single dwelling alongside repairs and restoration of some of the historic features was granted in 2015. Some repair work is being implemented including repairs to lathe and plaster walls and ceilings.

Contact: Samantha Johnson 01483 252043



© Historic England

SITE NAME:	53, Brunswick Square, Hove
DESIGNATION:	Listed Building grade I, CA
CONDITION:	Poor
OCCUPANCY:	Part occupied/part in use
PRIORITY CATEGORY:	C (C)
OWNER TYPE:	Private
LIST ENTRY NUMBER:	1281017

Terraced house by A Wilds and CA Busby, 1825-27. Used for multiple occupancy but largely vacant. The rear elevation and outbuildings are in poor condition and parts of the building are not habitable. Urgent works have been carried to make the building weather tight but full repairs are still required and there is no long-term solution in place.

Contact: Samantha Johnson 01483 252043



© Rebecca Crook

SITE NAME:	Saltdean Lido, Marine Drive, Saltdean
DESIGNATION:	Listed Building grade II*
CONDITION:	Poor
OCCUPANCY:	Vacant/not in use
PRIORITY CATEGORY:	F (D)
OWNER TYPE:	Other not for profit group

1380905

Lido of 1938, by RWH Jones in Moderne style. It is closed and suffering from a maintenance backlog and there is a particular deterioration of its reinforced concrete and the metal-framed windows. A Community Interest Company has a 60 year lease and is developing plans for its repair and reuse. Planning consent was granted in December 2014 for the repair and restoration of the pool and outdoor area. Works to restore this area are underway. Funding towards the cost of the work has been awarded by the Heritage Lottery, Coastal Communities and Social Investment in Business funds.

Contact: Samantha Johnson 01483 252043



© Historic England

SITE NAME:	Unitarian Church, New Road, Brighton
DESIGNATION:	Listed Place of Worship grade II, CA
CONDITION:	Poor
PRIORITY CATEGORY:	C (New entry)
OWNER TYPE:	Religious organisation

1380110

Unitarian chapel. 1820, altered in 1936 and refurbished in 1966. Designed by Amon Henry Wilds for John Chatfield. Brick faced with stucco on the main elevation. Classical Doric facade to street. Columns, plinth and gable deteriorating. A Heritage Lottery Fund grant was offered for the Development Stage in 2016.

Contact: David John 01483 252036



© Historic England

SITE NAME:	Church of St Peter, St Peters Place, Brighton
DESIGNATION:	Listed Place of Worship grade II*, CA
CONDITION:	Poor
PRIORITY CATEGORY:	A (B)
OWNER TYPE:	Religious organisation
LIST ENTRY NUMBER:	1380903

Designed by Sir Charles Barry and built between 1824 and 1828. A Historic England/Heritage Lottery Fund grant was offered in 2009 for repairs to the lower tower roof, nave and aisle roofs. These repairs are now completed. A further Historic England/Heritage Lottery Fund grant was offered for repairs to the upper tower roof and parapet, including scaffolding the whole tower as a safety precaution and preliminary to further grant funding from the Heritage Lottery Fund. This work is to be carried out over several phases and likely to take several years.

Contact: David John 01483 252036

PRIORITY CATEGORIES

- Immediate risk of further rapid deterioration or loss of fabric; no
- solution agreed. Immediate risk of further rapid deterioration or loss of fabric: solution agreed but not yet implemented.
- Slow decay; no solution agreed.
- Slow decay; solution agreed but F not yet implemented.
- Under repair or in fair to good repair, but no user identified; or under threat of vacancy with no obvious new user (applicable only to buildings capable of beneficial
- Repair scheme in progress and (where applicable) end use or user identified; or functionally redundant buildings with new use agreed but not yet implemented.

Last year's priority category is shown in brackets (otherwise.

New Entry is noted).

I PA ΝP RPG

ABBREVIATIONS Conservation Area Listed Building Local Planning Authority National Park Registered Park and Garden Scheduled Monument Unitary Authority World Heritage Site



SITE NAME:	Church of St Paul, West Street, Brighton
DESIGNATION:	Listed Place of Worship grade II*
CONDITION:	Poor
PRIORITY CATEGORY:	A (A)
OWNER TYPE:	Religious organisation
LIST ENTRY NUMBER:	1381098

A church designed by Richard Cromwell Carpenter in 1846-8 and built by George Cheeseman. The tower and spire are by Richard Herbert Carpenter; the narthex, Fishermen's Institute (west end) and covered way by George Frederick Bodley. Large fragments of stone and flint have fallen from the tower, which is adjacent to a busy shopping street. This has been temporarily protected.

Contact: David John 01483 252036

Contact: David John 01483 252036

© Historic England



SITE NAME:	Church of St Patrick, Cambridge Road, Hove
DESIGNATION:	Listed Place of Worship grade II, CA
CONDITION:	Poor
PRIORITY CATEGORY:	C (D)
OWNER TYPE:	Religious organisation
LIST ENTRY NUMBER:	1280980

Large C19 church constructed of ragstone. Problems with high level roofing and gutters, as well as stonework. The future use of this church is uncertain.

© Historic England

SITE NAME:	Church of St Mary the Virgin, S James's Street, Brighton
DESIGNATION:	Listed Place of Worship grade II*, CA
CONDITION:	Very bad
PRIORITY CATEGORY:	A (A)
OWNER TYPE:	Religious organisation
	1200004

A large late Victorian red brick building by William Emerson. Comprises a chancel with 5-sided apse, two vestries, transepts and four bay nave with north and south aisles and incomplete tower. The exterior brickwork, stone around the windows and other stone details are in a very poor condition and there is damp penetration at north end. The Heritage Lottery Fund has awarded a Development Stage and Delivery Stage grant.

LIST ENTRY NUMBER: 1380884 Contact: David John 01483 252036

SITE NAME:

© Historic England

SITE NAME:	Benfield Barn		
DESIGNATION:	Conservation Area, LB grade II	NEW ENTRY?:	No
CONDITION:	Very bad	TREND:	Deteriorating
VULNERABILITY:	Low	CONTACT:	Tim Jefferies (LPA) 01273 293152
SITE NAME:	East Cliff		
DESIGNATION:	Conservation Area, 189 LBs, part in RPG grade II	NEW ENTRY?:	No
CONDITION:	Very bad	TREND:	Deteriorating
VULNERABILITY:	Low	CONTACT:	Tim Jefferies (LPA) 01273 293152
SITE NAME:	Old Town		
SITE NAME: DESIGNATION:	Old Town Conservation Area, 114 LBs	NEW ENTRY?:	Yes
		NEW ENTRY?: TREND:	Yes No significant change
DESIGNATION:	Conservation Area, 114 LBs		
DESIGNATION: CONDITION: VULNERABILITY:	Conservation Area, 114 LBs Very bad Medium	TREND:	No significant change
DESIGNATION: CONDITION:	Conservation Area, 114 LBs Very bad Medium Queen's Park	TREND:	No significant change
DESIGNATION: CONDITION: VULNERABILITY: SITE NAME:	Conservation Area, 114 LBs Very bad Medium	TREND: CONTACT:	No significant change Tim Jefferies (LPA) 01273 293152

PRIORITY CATEGORIES

- A Immediate risk of further rapid deterioration or loss of fabric; no solution agreed.
- solution agreed.

 B Immediate risk of further rapid deterioration or loss of fabric; solution agreed but not yet implemented.
- C Slow decay; no solution agreed.
- D Slow decay; solution agreed but F not yet implemented.
- E Under repair or in fair to good repair, but no user identified; or under threat of vacancy with no obvious new user (applicable only to buildings capable of beneficial use).
- Repair scheme in progress and (where applicable) end use or user identified; or functionally redundant buildings with new use agreed but not yet implemented.

Last year's priority category is shown in brackets (otherwise, New Entry is noted).

ABBREVIATIONS

CA Conservation Area
LB Listed Building
LPA Local Planning Authority
NP National Park
RPG Registered Park and Garden
SM Scheduled Monument
UA Unitary Authority
WHS World Heritage Site

SITE NAME:	Sackville Gardens		
DESIGNATION:	Conservation Area	NEW ENTRY?:	No
CONDITION:	Poor	TREND:	Deteriorating
VULNERABILITY:	Low	CONTACT:	Tim Jefferies (LPA) 01273 293152
SITE NAME:	Valley Gardens		
DESIGNATION:	Conservation Area, 139 LBs, RPG grade II	NEW ENTRY?:	No
DESIGNATION: CONDITION:	Conservation Area, 139 LBs, RPG grade II Very bad	NEW ENTRY?: TREND:	No Deteriorating
	•		

SOUTH DOWNS (NP)

SITE NAME:	Earthworks and lynchets near Eastwick Barn, Patcha	m, Brighton and H	ove, City of (UA)
DESIGNATION:	Scheduled Monument	LIST ENTRY NUMBER:	1002303
CONDITION:	Extensive significant problems	TREND:	Declining
PRINCIPAL VULNERABILITY:	Arable ploughing	NEW ENTRY?:	No
OWNER TYPE:	Local authority	CONTACT:	Alison McQuaid 01483 252048
SITE NAME:	Stanmer, Brighton and Hove, City of (UA), Brighton	and Hove, City of	(UA)
DESIGNATION:	Conservation Area, 18 LBs, part in RPG grade II, SM	NEW ENTRY?:	No
DESIGNATION: CONDITION:	Conservation Area, 18 LBs, part in RPG grade II, SM Very bad	NEW ENTRY?: TREND:	No No significant change

SOUTH DOWNS (NP) / BRIGHTON AND HOVE, CITY OF (UA) / LEWES



© Historic England

SITE NAME:	Stanmer Park, Falmer / Ditchling, Brighton and Hove, City of (UA)
DESIGNATION:	Registered Park and Garden grade II, 19 LBs, 4 SMs, part in CA
CONDITION:	Extensive significant problems
VULNERABILITY:	Medium
TREND:	Stable
NEW ENTRY?:	No
OWNER TYPE:	Local authority, multiple owners
LIST ENTRY NUMBER:	1001447

C18 estate village set in a landscape park with informal pleasure grounds. Set on the urban fringe of Brighton who bought it as a public amenity in 1947, the A27 split the park, created barriers to movement and impacts by traffic noise. Neighbouring large scale development and fragmented management and use has had a negative impact on the park and its setting, and traffic in the park is a major problem. A Heritage Lottery Fund bid is presently developing a strategy to address issues within a Conservation Management Plan process and the first phase of works to tackle some of the issues.

Contact: Kay Richardson 01483 252000

BUCKINGHAMSHIRE

AYLESBURY VALE



© Historic England

SITE NAME:	Barn at New Manor Farm, Broughton Lane, Bierton with Broughton
DESIGNATION:	Listed Building grade II*
CONDITION:	Very bad
OCCUPANCY:	Vacant/not in use
PRIORITY CATEGORY:	C (C)
OWNER TYPE:	Private, multiple owners

1310584

Five bay aisled barn, late C12 and later. Roof of early C18 queen posts hipped to the west end and half hipped to east. Barn clad in weatherboarding with a gabled C19 cart entrance to the centre of the north elevation. Urgent works to prop with scaffolding and provide a temporary roof covering occurred some years ago. A historic building analysis has been carried out with Historic England grant aid. The temporary covering and scaffolding are now under review. A long term solution is still required.

Contact: Nicola Lauder 01483 252074

PRIORITY CATEGORIES

- A Immediate risk of further rapid deterioration or loss of fabric; no solution agreed.
- solution agreed.

 Immediate risk of further rapid deterioration or loss of fabric; solution agreed but not yet implemented.
- C Slow decay; no solution agreed.
- D Slow decay; solution agreed but F not yet implemented.

LIST ENTRY NUMBER:

- Under repair or in fair to good repair, but no user identified; or under threat of vacancy with no obvious new user (applicable only to buildings capable of beneficial use).
- Repair scheme in progress and (where applicable) end use or user identified; or functionally redundant buildings with new use agreed but not yet implemented.

NOTE

Last year's priority category is shown in brackets (otherwise, New Entry is noted).

ABBREVIATIONS

ABBREVIATIONS

CA Conservation Area
LB Listed Building
LPA Local Planning Authority
NP National Park
RPG Registered Park and Garden
SM Scheduled Monument
UA Unitary Authority
WHS World Heritage Site

LIST ENTRY NUMBER:

LIST ENTRY NUMBER:

LIST ENTRY NUMBER:

LIST ENTRY NUMBER:

CITE NIAME



© Mr George Harper. Image supplied courtesy of Images of England

SITE NAME:	Mentmore Towers, Mentmore
DESIGNATION:	Listed Building grade I, RPG grade II*, CA
CONDITION:	Poor
OCCUPANCY:	Vacant/not in use
PRIORITY CATEGORY:	B (A)
OWNER TYPE:	Commercial company

1117863

Country house built 1852-4 by Sir Joseph Paxton and GH Stokes for Baron Mayer Amschel de Rothschild. Listed Building Consent and Planning Permission granted for conversion to a hotel together with a major extension. Planning for the implementation of these consents stopped in 2009. Emergency works undertaken to central roof lantern. The service wing roof remains in very poor condition. A fresh application for Listed Building Consent and Planning Permission for repairs has been granted but is yet to be implemented.

Contact: Richard Peats 01483 252026



© Historic England

SITE NAME:	Ruins of St Peter's church, Quarrendon
DESIGNATION:	Scheduled Monument
CONDITION:	Poor
OCCUPANCY:	N/A
PRIORITY CATEGORY:	A (New entry)
OWNER TYPE:	Charity (heritage)

1013416

Remains of church of C12 origins to the now deserted village of Quarrendon, on the outskirts of Aylesbury. The village declined from the C17 onwards when the local landowner lost all his lands, and by the beginning of the C19 glass and furnishings had been stripped from the building. The church remained as a substantial ruin until the mid-C20, but today only small sections of the bases of the walls remain. The ruin, with the rest of the monument, has recently been acquired by the Buckinghamshire Conservation Trust who wish to conserve it as a priority.

Contact: Clare Charlesworth 01483 252041



© Historic England Archive

SITE NAME:	Temple of Friendship, Stowe Landscape Garden, Stowe
DESIGNATION:	Listed Building grade I, RPG grade I, CA
CONDITION:	Very bad
OCCUPANCY:	N/A
PRIORITY CATEGORY:	D (D)
OWNER TYPE:	Charity (heritage)

1211947

Garden temple, 1739, situated in the south east corner of the pleasure gardens, close to the Palladian Bridge and with views to the north over the lake and Hawkwell Field beyond. The Tuscan portico has been consolidated and has a new roof; however the cellar and two flanking loggias remain roofless. The National Trust intends to continue its currently stalled programme of repairs to this building as part of a restoration project being carried out in the run up to celebrations of 30 years of National Trust guardianship in 2020.

Contact: Clare Charlesworth 01483 252041



© Historic England

SITE NAME:	The East Boycott Pavilion, Stowe Landscape Garden, Stowe
DESIGNATION:	Listed Building grade I, RPG grade I, CA
CONDITION:	Poor
OCCUPANCY:	Part occupied/part in use
PRIORITY CATEGORY:	D (D)
OWNER TYPE:	Charity (heritage)

1289656

One of a pair of large stone pavilions, circa 1728, by James Gibbs, altered by Borra in 1754 to change the steep pyramidal roofs to domes with cupolas. It now incorporates domestic accommodation, but was previously an open-sided belvedere. With its western twin, these pavilions straddle the Oxford Avenue, at the south west of The Course, which is the main approach to the house. Roof repairs needed and the cupola needs reinstating. Statutory consent has been given for the latter, and the National Trust aspires to remove the accommodation, repair and reinstate the belvedere in the near future.

Contact: Clare Charlesworth 01483 252041



© Historic England Archive

SITE INAME:	Landscape Garden, Stowe
DESIGNATION:	Listed Building grade I, RPG grade I, CA
CONDITION:	Poor
OCCUPANCY:	N/A
PRIORITY CATEGORY:	C (C)
OWNER TYPE:	Charity (heritage)
LIST ENTRY NUMBER:	1289750

The Polladian Puides Chause

situated in the south east corner of the pleasure grounds. The bridge is viewed from the west across the Octagon Lake, and from the north west and north across Hawkwell Fields. Steady decay of the roof covering, ceiling plaster and masonry. Holding repairs have been carried out, but more work needed, and whilst the National Trust have just instigated a fundraising campaign at Stowe, the Palladian Bridge is not included in the structures to be targeted.

Covered bridge built in 1738; attributed to James Gibbs,

Contact: Clare Charlesworth 01483 252041

PRIORITY CATEGORIES

- A Immediate risk of further rapid deterioration or loss of fabric; no solution agreed.
- solution agreed.

 B Immediate risk of further rapid deterioration or loss of fabric; solution agreed but not yet implemented.
- C Slow decay; no solution agreed.
- D Slow decay; solution agreed but F not yet implemented.
- E Under repair or in fair to good repair, but no user identified; or under threat of vacancy with no obvious new user (applicable only to buildings capable of beneficial use).
- Repair scheme in progress and (where applicable) end use or user identified; or functionally redundant buildings with new use agreed but not yet implemented.

NOTE Last year's priority category is shown in brackets (otherwise.

New Entry is noted).

ADDIN	LVIATIONS
CA	Conservation Area
LB	Listed Building
LPA	Local Planning Authority
NP	National Park
RPG	Registered Park and Garden
SM	Scheduled Monument
UA	Unitary Authority
WHS	World Heritage Site
	CA LB LPA NP RPG SM UA

ARRREVIATIONS



© Historic England Archive

SITE NAME:	The Queens Temple, Stowe Landscape Garden, Stowe
DESIGNATION:	Listed Building grade I, RPG grade I, CA
CONDITION:	Poor
OCCUPANCY:	Occupied/in use

C (C)

1211938

Charity (heritage)

PRIORITY CATEGORY:

LIST ENTRY NUMBER:

LIST ENTRY NUMBER

OWNER TYPE:

Pavilion of 1740, attributed to James Gibbs, remodelled 1770. Sited c300 metres to east of house in pleasure grounds. Main views from the temple to the south, over fields to the Gothic temple, Palladian Bridge and Temple of Friendship. Overflow detection installed in roof, including a new chute. Masonry repairs completed. Works to interior and roofs to be carried out. Structural monitoring of portico being carried out.

Contact: Clare Charlesworth 01483 252041

AND SECULAR SE	A

© Historic England

SITE NAME:	Church of All Saints, Church End, Hillesden	
DESIGNATION:	Listed Place of Worship grade I, CA	
CONDITION:	Poor	
PRIORITY CATEGORY:	B (B)	
OWNER TYPE:	Religious organisation	

1288641

Parish church. Mid-C15 west tower of rubble stone. Remainder rebuilt after 1493 in ashlar, restored 1874-5 by Sir George Gilbert Scott and again in 1960. The high level stonework is in very bad condition which puts this church on the Heritage at Risk Register. A Heritage Lottery Fund grant has been awarded to address this issue. The works commenced on site and are due to be completed during 2016.

Contact: Nicola Lauder 01483 252074



© Historic England

SITE NAME:	Church of St Mary, High Street, Long Crendon
DESIGNATION:	Listed Place of Worship grade I, CA
CONDITION:	Poor
PRIORITY CATEGORY:	F (F)
OWNER TYPE:	Religious organisation
LIST ENTRY NUMBER:	1214036

A C13 and C14 church, with a tall, late Perpendicular tower on the crossing. It received Historic England/Heritage Lottery Fund grants in 2009 and 2011 which completed repair projects to recover the south aisle roof and re-new the parapet gutters to the south nave and transept. In 2012 there was a further successful application to the same grant scheme to address issues with roofs to the north of the church. Repairs to the chancel east end are due to be completed by the end of autumn 2016 and have been funded by the Heritage Lottery Fund, although a further phase of works will be needed.

Contact: Nicola Lauder 01483 252074



© Historic England

SITE NAME:	Halton House, Halton / Aston Clinton
DESIGNATION:	Registered Park and Garden grade II, 5 LBs, part in CA
CONDITION:	Extensive significant problems
VULNERABILITY:	High
TREND:	Stable
NEW ENTRY?:	No
OWNER TYPE:	Mixed, multiple owners
LIST ENTRY NUMBER:	1000601

A Rothschild country house with late C19 formal gardens and park with woodland rides. The estate was sold to the Royal Air Force in 1918 and Halton House is now the Officers' Mess. The Forestry Commission manages the woodland rides. Some of the ornamental features of the garden are in poor condition. A landscape Conservation Management Plan has been written to guide future proposals.

Contact: Kay Richardson 01483 252000

PRIORITY CATEGORIES

- Immediate risk of further rapid deterioration or loss of fabric; no
- solution agreed. Immediate risk of further rapid deterioration or loss of fabric; solution agreed but not yet implemented.
- C Slow decay; no solution agreed.
- Under repair or in fair to good repair, but no user identified; or under threat of vacancy with no obvious new user (applicable only to buildings capable of beneficial
- Repair scheme in progress and (where applicable) end use or user identified; or functionally redundant buildings with new use agreed but not yet implemented.

Last year's priority category is shown in brackets (otherwise. New Entry is noted).

ABBREVIATIONS

Conservation Area Listed Building Local Planning Authority National Park I PA ΝP RPG Registered Park and Garden Scheduled Monument Unitary Authority World Heritage Site

BUCKINGHAMSHIRE / HERTFORDSHIRE

AYLESBURY VALE / DACORUM



© Historic England

Mentmore Towers, Mentmore / Tring Rural / Cheddington Registered Park and Garden DESIGNATION: grade II*, 10 LBs, part in CA CONDITION: Extensive significant problems VULNERABILITY: High TREND: Declining NEW ENTRY?: No OWNER TYPE: Mixed, multiple owners LIST ENTRY NUMBER: 1000319

Sir Joseph Paxton designed both the house and the park and gardens. Sold in 2000, permission was sought to convert the house into a hotel and conference centre although this was not implemented. With the park fragmented into various ownerships, and new development proposals being broached, a Local Authority led approach to provide greater understanding of the wider estate landscape is being sought.

Contact: Kay Richardson 01483 252000

BUCKINGHAMSHIRE

CHILTERN



© Historic England

SITE NAME: Walls of moated site at Grove Farm, Ashley Green DESIGNATION: Scheduled Monument CONDITION: Very bad OCCUPANCY: N/A PRIORITY CATEGORY: A(A)OWNER TYPE: Private

LIST ENTRY NUMBER: 1006946

Remains of probable C15 walls to a strongly defended moated site. Walls have been overgrown with vegetation for many years but some have been cleared to reveal serious structural issues. A grant has been offered by Historic England to the owners to understand the extent and cost of the works needed to conserve the walls. The grant has not been accepted. Further proposals are awaited from the owner.

C15 timber framed range, probably built as a court house. Structural problems at one end which is propped with

scaffolding to prevent collapse. Proposals for conversion

Contact: Andy White 01483 252047



© Historic England

SITE NAME: Barn at rear of the George Public House, High Street, Great Missenden DESIGNATION: Listed Building grade II*, CA CONDITION: Very bad OCCUPANCY: Vacant/not in use PRIORITY CATEGORY: C (C) OWNER TYPE: Commercial company

into flats recently refused Planning Permission and Listed Building Consent. A Community Interest Company has been formed with a view to restoring the building as part of a pub/restaurant but at present do not have control of the building, which is currently for sale.

LIST ENTRY NUMBER: 1124795 Contact: Richard Peats 01483 252026

SOUTH BUCKS



© Historic England

SITE NAME:	Aviary at Dropmore House, Heathfield Road, Taplow
DESIGNATION:	Listed Building grade I, RPG grade II
CONDITION:	Poor
OCCUPANCY:	N/A
PRIORITY CATEGORY:	F (F)
OWNER TYPE:	Private
LIST ENTRY NUMBER:	1332401

Aviary, early C19, situated on south side of range of buildings to west of the house. Vandalised and neglected for some years. Situated within late C18 to early C19 gardens in a ruinous condition. Mansion is being converted into residential use. Restoration of the gardens is in progress and repairs to the aviary by a specialist blacksmith. Repairs should be completed in 2016.

Contact: Nicola Lauder 01483 252074

PRIORITY CATEGORIES

- Immediate risk of further rapid deterioration or loss of fabric; no
- solution agreed. Immediate risk of further rapid deterioration or loss of fabric; solution agreed but not yet implemented.
- Slow decay; no solution agreed.
- Slow decay; solution agreed but F not yet implemented.
- Under repair or in fair to good repair, but no user identified; or under threat of vacancy with no obvious new user (applicable only to buildings capable of beneficial
- Repair scheme in progress and (where applicable) end use or user identified; or functionally redundant buildings with new use agreed but not yet implemented.

Last year's priority category is shown in brackets (otherwise. New Entry is noted).

ABBREVIATIONS

Conservation Area Listed Building Local Planning Authority National Park I PA ΝP RPG Registered Park and Garden Scheduled Monument Unitary Authority World Heritage Site

WYCOMBE			
SITE NAME:	Bell barrow 260m WNW of Slough Glebe Farm, Saunderton	part of the Saundert	on Lee barrow cemetery, Bledlow-cur
DESIGNATION:	Scheduled Monument	LIST ENTRY NUMBER:	1013953
CONDITION:	Extensive significant problems	TREND:	Declining
PRINCIPAL VULNERABILITY:	Arable ploughing	NEW ENTRY?:	No
OWNER TYPE:	Private	CONTACT:	Andy White 01483 252047
SITE NAME:	Bowl barrow 140m WNW of Slough Glebe Farm, part of the Saunderton Lee round barrow cemetery, Bledlow-cum-Saunderton		
DESIGNATION:	Scheduled Monument	LIST ENTRY NUMBER:	1013954
CONDITION:	Extensive significant problems	TREND:	Declining
PRINCIPAL VULNERABILITY:	Arable ploughing	NEW ENTRY?:	No
OWNER TYPE:	Private	CONTACT:	Andy White 01483 252047
SITE NAME:	Two bowl barrows 450m north west of Slough 6 Bledlow-cum-Saunderton	Glebe Farm, part of th	ne Saunderton Lee barrow cemetery,
DESIGNATION:	Scheduled Monument	LIST ENTRY NUMBER:	1013952
CONDITION:	Extensive significant problems	TREND:	Declining
PRINCIPAL VULNERABILITY:	Arable ploughing	NEW ENTRY?:	No
OWNER TYPE:	Private	CONTACT:	Andy White 01483 252047
SITE NAME:	Motte and bailey castle, moated site and Roman Kimble	villa immediately east	of All Saint's Church, Great and Little
DESIGNATION:	Scheduled Monument, part in RPG grade II	LIST ENTRY NUMBER:	1018007
CONDITION:	Generally unsatisfactory with major localised problems	TREND:	Declining
PRINCIPAL VULNERABILITY:	Stock erosion - extensive	NEW ENTRY?:	No
OWNER TYPE:	Charity (non-heritage)	CONTACT:	Andy White 01483 252047
SITE NAME:	Roman villa north of Yewden Lodge, Hambleden		
designation:	Scheduled Monument	LIST ENTRY NUMBER:	1014606
CONDITION:	Extensive significant problems	TREND:	Declining
PRINCIPAL VULNERABILITY:	Arable ploughing	NEW ENTRY?:	No
OWNER TYPE:	Private	CONTACT:	Andy White 01483 252047

BUCKINGHAMSHIRE / OXFORDSHIRE

WYCOMBE / SOUTH OXFORDSHIRE / WOKINGHAM (UA)



© Historic England

SITE NAME:	Fawley Court and Temple Island, Fawley / Henley-on- Thames / Remenham	
DESIGNATION:	Registered Park and Garden grade II*, 18 LBs, 2 CAs	
CONDITION:	Generally unsatisfactory with major localised problems	i
VULNERABILITY:	High	
TREND:	Stable	
NEW ENTRY?:	No	
OWNER TYPE:	Private, multiple owners	
LIST ENTRY NUMBER:	1000390	,

Early C18 garden and pleasure grounds surrounding a 1680s house set within a park landscaped by Lancelot Brown. Most of the estate and park are in separate ownership with previous development and inappropriate planting impacting on the structure of the park. There is a need to monitor as appropriate and re-engage to identify and agree a partnership approach to a strategy for improvement.

Contact: Kay Richardson 01483 252000

PRIORITY CATEGORIES

- Immediate risk of further rapid deterioration or loss of fabric; no
- solution agreed. Immediate risk of further rapid deterioration or loss of fabric; solution agreed but not yet implemented.
- C Slow decay; no solution agreed.
- D Slow decay; solution agreed but F not yet implemented.
 - Under repair or in fair to good repair, but no user identified; or under threat of vacancy with no obvious new user (applicable only to buildings capable of beneficial
- Repair scheme in progress and (where applicable) end use or user identified; or functionally redundant buildings with new use agreed but not yet implemented.

Last year's priority category is shown in brackets (otherwise, New Entry is noted).

ABBREVIATIONS

Conservation Area Listed Building Local Planning Authority National Park LPA NP RPG Registered Park and Garden Scheduled Monument UA Unitary Authority
WHS World Heritage Site

EAST SUSSEX

EASTBOURNE



© Historic England

SITE NAME: Eastbourne Pier, Grand Parade DESIGNATION: Listed Building grade II* CONDITION: Very bad OCCUPANCY: Part occupied/part in use PRIORITY CATEGORY: C (C) OWNER TYPE: Commercial company LIST ENTRY NUMBER: 1353116

The pier is 1,000ft long and 52ft wide on a substructure of iron screw piles, designed by Eugenius Birch and completed in 1872. The seaward Pavilion Theatre with 'camera obscura' and two games pavilions were designed and built in 1901 by Noel Ridley. The central windscreens were erected between 1902-03 and the music pavilion added in 1925, designed by PD Stoneham. Later additions include the kiosks in 1971 and an entrance building in 1991. In July 2014 the landward arcade building was destroyed by fire. Historic England, the owners and Eastbourne Borough Council have discussed how to reinstate.

Contact: David John 01483 252036



© Historic England Archive

SITE NAME:	Eastbourne Redoubt, Eastbourne
DESIGNATION:	Scheduled Monument and Listed Building grade II
CONDITION:	Poor
OCCUPANCY:	Part occupied/part in use
PRIORITY CATEGORY:	C (C)
OWNER TYPE:	Local authority

A redoubt built as part of the Martello system, 1806. Main parts are in use as a museum. The aquarium building, which occupies casemates and the mast on the south west side, is in very poor condition. The surviving caponiers suffer from water ingress. Moat walls are decaying. A conservation plan has been produced and proposals are being developed.

1017358 and 1043662 LIST ENTRY NUMBER: Contact: Paul Roberts 01483 252032



© Historic England

SITE NAME:	Martello Tower No. 64, Eastbourne
DESIGNATION:	Scheduled Monument and Listed Building grade II
CONDITION:	Poor
OCCUPANCY:	Vacant/not in use
PRIORITY CATEGORY:	C (C)
OWNER TYPE:	Commercial company
LIST ENTRY NUMBER:	1017355 and 1043661

...

Martello tower, 1806. On the beach with a housing development nearby. The preservation of archaeological and historical significance will be the main consideration in assessing the suitability of proposals to convert Martello towers for residential use.

Contact: Paul Roberts 01483 252032



© Historic England

SITE NAME:	Martello Tower No. 66, Langney Point, Eastbourne
DESIGNATION:	Scheduled Monument and Listed Building grade II
CONDITION:	Fair
OCCUPANCY:	Vacant/not in use
PRIORITY CATEGORY:	E (E)
OWNER TYPE:	Commercial company
LIST ENTRY NUMBER:	1017356 and 1043660

entrance. The preservation of archaeological and historical significance will be the main consideration in assessing the suitability of proposals to convert Martello towers for residential use.

Martello tower, 1806. On the beach near the harbour

Contact: Paul Roberts 01483 252032

PRIORITY CATEGORIES

- Immediate risk of further rapid deterioration or loss of fabric; no
- solution agreed. Immediate risk of further rapid deterioration or loss of fabric; solution agreed but not yet implemented.
- Slow decay; no solution agreed.
- Under repair or in fair to good repair, but no user identified; or under threat of vacancy with no obvious new user (applicable only to buildings capable of beneficial
- Repair scheme in progress and (where applicable) end use or user identified; or functionally redundant buildings with new use agreed but not yet implemented.

Last year's priority category is shown in brackets (otherwise, New Entry is noted).

ABBREVIATIONS

Conservation Area Listed Building Local Planning Authority National Park I PA ΝP RPG Registered Park and Garden Scheduled Monument Unitary Authority World Heritage Site

HASTINGS



© Judith Warren, Hastings Borough

SITE NAME:	Church of All Souls, Athelstan Road
DESIGNATION:	Listed Building grade II*
CONDITION:	Poor
OCCUPANCY:	Vacant/not in use
PRIORITY CATEGORY:	A (A)

OWNER TYPE: Religious organisation

LIST ENTRY NUMBER: 1293681

OWNER TYPE:

SITE NAME-

LIST ENTRY NUMBER:

Former church built 1889-189. Designed by Sir Arthur Blomfield. Vacant since February 2008 and now closed for worship as no use has been found to preserve it in its current form. Its richly decorated interiors mean that it was included on the Victorian Society's top ten list of endangered buildings in 2014. As well as the risks posed by its unresolved vacancy, there is a backlog of repairs and maintenance which is not being tackled.

Statue, 1711-12 in grounds of former convent (now sold separately). The statue is not being maintained and was deteriorating more rapidly through rainwater from overhanging trees and saline rain from the sea. It has also been recently subject to vandalism. An application for residential development which would secure the repair of the statue is currently being considered by the Local Planning Authority. Temporary protection now in place.

Semi-subterranean arcade of shops, developed as the first part of the Pelham scheme by Joseph Kay in 1823-5. Poor drainage from the carriage drive above the Arcade and structural failures in its formerly glazed lantern have resulted in problems of damp, particularly to the rear. A package of repairs, jointly grant aided by Historic England

Ruins of late medieval manor house surrounded by new

ruins are being damaged by heavy vegetation growth.

housing development, close to Old St Helens Church. The

Contact: David John 01483 252036



© Historic England

SITE NAME:	Statue of Queen Anne south east of Holmhurst St Mary's School, The Ridge, Baldslow
DESIGNATION:	Listed Building grade II*
CONDITION:	Very bad
OCCUPANCY:	N/A
PRIORITY CATEGORY:	A (A)

1192060

Charity (non-heritage)

Contact: Samantha Johnson 01483 252043

and Hastings Borough Council, is underway.



© Historic England

SITE NAME:	Pelham Arcade, I-12 and I2A, Pelham Place, Hastings
DESIGNATION:	Listed Building grade II*, CA
CONDITION:	Poor
OCCUPANCY:	Part occupied/part in use
PRIORITY CATEGORY:	E (E)
OWNER TYPE:	Local authority, multiple owners
LIST ENTRY NUMBER:	1043389

1043389 Contact: David John 01483 252036

Remains of Manor House, Ore

Place, Ore DESIGNATION: Scheduled Monument, CA CONDITION: Very bad OCCUPANCY: N/A

OWNER TYPE:

© Historic England

PRIORITY CATEGORY: A(A)Local authority LIST ENTRY NUMBER: 1002271

Contact: David John 01483 252036



© Historic England

SITE NAME:	Chapel to the Former Convent of the Holy Child Jesus, Magdalen Road
DESIGNATION:	Listed Building grade II*, CA
CONDITION:	Poor
OCCUPANCY:	Part occupied/part in use
PRIORITY CATEGORY:	C (New entry)
OWNER TYPE:	Commercial company
LIST ENTRY NUMBER:	1043478

Former convent chapel, partly designed by Augustus Welby Pugin and completed by his son Edward Welby Pugin. The chapel has a good High Victorian Gothic interior and is a rare example of a Roman Catholic Chapel retaining the nun's choir. The convent complex is used as a language school in the summer. Some of the more urgent repairs to the chapel have started to be addressed.

Contact: Alma Howell 01483 252052

PRIORITY CATEGORIES

- Immediate risk of further rapid deterioration or loss of fabric; no
- solution agreed. Immediate risk of further rapid deterioration or loss of fabric; solution agreed but not yet implemented.
- Slow decay; no solution agreed.
- Slow decay; solution agreed but F not yet implemented.
- Under repair or in fair to good repair, but no user identified; or under threat of vacancy with no obvious new user (applicable only to buildings capable of beneficial
- Repair scheme in progress and (where applicable) end use or user identified; or functionally redundant buildings with new use agreed but not yet implemented.

Last year's priority category is shown in brackets (otherwise.

New Entry is noted).

Conservation Area Listed Building Local Planning Authority National Park I PA ΝP Registered Park and Garden Scheduled Monument RPG Unitary Authority World Heritage Site

ABBREVIATIONS



© Historic England

SITE NAME:	Church of St Leonard, Hastings
DESIGNATION:	Listed Place of Worship grade II, CA
CONDITION:	Poor
PRIORITY CATEGORY:	C (New entry)
OWNER TYPE:	Religious organisation
LIST ENTRY NUMBER:	1376621

1376621

Church built in 1953-61 by Sir Giles and Adrian Gilbert Scott. Buff brick with cream stone dressings. Pantiled low pitched roof to eaves. Rectangular plan with altar against east wall and choir stalls in chancel. Nave with passage aisles. Western tower, with entrance beneath. Simplified modernistic Gothic manner. Exterior dominated by fine blocky Gothic west tower reached by a flight of steps which has parabolic shape with late Gothic mouldings dying into the jambs. Congregation have moved out as there are concerns about the surrounding low cliff that needs

Contact: David John 01483 252036

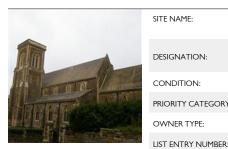
2	1 -

© Historic England

SITE NAME:	United Reformed Church, Cambridge Road, Hastings
DESIGNATION:	Listed Place of Worship grade II, CA
CONDITION:	Poor
PRIORITY CATEGORY:	A (B)
OWNER TYPE:	Religious organisation
LIST ENTRY NUMBER:	1393646

Very large and significant building in central Hastings. Many original interior features remain. Rainwater system very poor and needs replacing with more outlets, wider rainwater goods, more efficient drops. Movement cracks are allowing rain penetration. Discussions are taking place with the new owners, a new religious group, who are carrying out emergency works and considering funding options for full repairs.

Contact: David John 01483 252036



© Historic England

SITE NAME:	Church of St Mary Magdalen, St Margaret's Road, St Leonards
DESIGNATION:	Listed Place of Worship grade II, CA
CONDITION:	Very bad
PRIORITY CATEGORY:	A (A)
OWNER TYPE:	Religious organisation

1043430

Decorated-style church by Frederick Marrable, 1852, in a prominent position in St Leonards. It has a four-stage south west tower built in 1872. Facing stonework and roofs in a fair condition but the tracery stonework is in a very poor condition. Advice recently given to the parish on repair and funding options.

Contact: David John 01483 252036

Contact: David John 01483 252036

LEWES

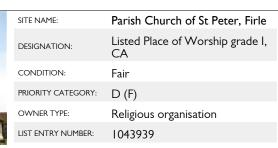


© Historic England

SITE NAME:	Newhaven Fort; Caponier, Fort Road, Newhaven
DESIGNATION:	Scheduled Monument
CONDITION:	Poor
OCCUPANCY:	Vacant/not in use
PRIORITY CATEGORY:	C (C)
OWNER TYPE:	Local authority

LIST ENTRY NUMBER: 1002242

Caponier of Newhaven Fort. Victorian caponier is in very poor condition in places. Lunette battery was repaired with a Historic England grant by Lewes District Council in 2009.



Rural flint chapel located in the foothills of the South Downs. The tower, nave and chancel date from C13. The aisles with their fine Decorated Gothic arcades and clerestory of cinquefoil windows were inserted in the C14, the Gage chapel in the C16. The tower is suffering from water ingress with staining and peeling paintwork evident on interior and is in poor condition. There is also

delamination and erosion of tracery stonework around east

and west windows. The congregation fundraised for repairs to the tower which have now been carried out.

© Historic England

PRIORITY CATEGORIES

- Immediate risk of further rapid deterioration or loss of fabric; no
- solution agreed. Immediate risk of further rapid deterioration or loss of fabric; solution agreed but not yet implemented.
- Slow decay; no solution agreed.
- Slow decay; solution agreed but F not yet implemented.
- Under repair or in fair to good repair, but no user identified; or under threat of vacancy with no obvious new user (applicable only to buildings capable of beneficial
- Repair scheme in progress and (where applicable) end use or user identified; or functionally redundant buildings with new use agreed but not yet implemented.

Last year's priority category is shown in brackets (otherwise. New Entry is noted).

Contact: David John 01483 252036

ABBREVIATIONS

Conservation Area Listed Building Local Planning Authority National Park I PA ΝP Registered Park and Garden Scheduled Monument RPG Unitary Authority World Heritage Site



© Historic England

SITE NAME:	Church of St John Sub Castro, Abinger Place, Lewes
DESIGNATION:	Listed Place of Worship grade

CA

CONDITION: Poor PRIORITY CATEGORY: F (F)

OWNER TYPE: Religious organisation

LIST ENTRY NUMBER: 1043886

A C19 church of flint and brick incorporating features from an older building. Roof and stonework in poor condition. In 2013 a Historic England/Heritage Lottery Fund grant was awarded for the development of a project to repair roofs, rainwater goods and high level repairs to masonry and windows. Works are now underway and a further phase of funding from the Heritage Lottery Fund has been awarded.

Contact: David John 01483 252036

ROTHER



© Historic England

SITE NAME: Martello Tower No. 28, Rye Harbour, Icklesham

Scheduled Monument and Listed DESIGNATION: Building grade II

CONDITION: Very bad

OCCUPANCY: Vacant/not in use

PRIORITY CATEGORY: C (C)

Private LIST ENTRY NUMBER:

A derelict Martello tower built 1806. Situated on the edge of a caravan park. The preservation of archaeological and historical significance will be the main consideration in assessing the suitability of proposals to convert Martello towers for residential use.

1017353 and 1234372 Contact: David John 01483 252036



© Historic England

SITE NAME: Ruins of the former friary church [Grey Friars (Winchelsea Priory)], Friars Road, Winchelsea, Icklesham Scheduled Monument and Listed DESIGNATION: Building grade I, CA

CONDITION: Poor OCCUPANCY: N/A PRIORITY CATEGORY: C (C)

OWNER TYPE: Private

SITE NIAME.

LIST ENTRY NUMBER: 1002301 and 1234450

Extensive ruins to full wall height of a monastic church circa 1310-20, now in the grounds of a C19 mansion. Ruins has significant plant growth with decay to stonework. Discussions need to take place with the owners regarding a programme of conservation works and maintenance.

Contact: David John 01483 252036



© Historic England

SHEIVARE.	Friars Road, Winchelsea, Icklesham
DESIGNATION:	Scheduled Monument and Listed Buildings - 2 grade II, 3 LBs
CONDITION:	Very bad
OCCUPANCY:	N/A
PRIORITY CATEGORY:	A (A)
OWNER TYPE:	Private

Gray Friare boundary wall

LIST ENTRY NUMBER:

The C19 boundary wall to the Grey Friars mansion has suffered from multiple collapses and further collapses are likely. Discussions need to take place with the owner.

1002245 and 1276093; 1275980 Contact: David John 01483 252036

PRIORITY CATEGORIES

- Immediate risk of further rapid deterioration or loss of fabric; no
- solution agreed. Immediate risk of further rapid deterioration or loss of fabric; solution agreed but not yet implemented.
- Slow decay; no solution agreed.
- Slow decay; solution agreed but F not yet implemented.
- Under repair or in fair to good repair, but no user identified; or under threat of vacancy with no obvious new user (applicable only to buildings capable of beneficial
- Repair scheme in progress and (where applicable) end use or user identified; or functionally redundant buildings with new use agreed but not yet implemented.

Last year's priority category is shown in brackets (otherwise, New Entry is noted).

ABBREVIATIONS

Conservation Area Listed Building Local Planning Authority National Park I PA ΝP Registered Park and Garden Scheduled Monument RPG Unitary Authority World Heritage Site

umaca f		Di Contraction	
V			
		Yes ex	
	74-15-19		

© Historic England

SITE NAME: Artillery castle and associated earthworks at Camber, Icklesham / Rye

Scheduled Monument, LB grade DESIGNATION:

CONDITION: Poor OCCUPANCY: N/A PRIORITY CATEGORY: B (B)

OWNER TYPE: English Heritage

LIST ENTRY NUMBER: 1014632

Artillery castle built in three phases between 1512-43. Failed wall-head cappings and plant growth and the effects of harsh winters is causing damage to the stirrup towers and mural galleries associated with von Haschenperg's scheme. A programme of repairs needs to be implemented.

Contact: David John 01483 252036

Contact: Paul Roberts 01483 252032

Contact: David John 01483 252036

Contact: David John 01483 252036



© Historic England Archive

SITE NAME: Austin Friars Chapel, Conduit Hill, Rye Scheduled Monument and Listed DESIGNATION: Building grade II CONDITION: OCCUPANCY: Vacant/not in use PRIORITY CATEGORY: C (C)

Private LIST ENTRY NUMBER: 1002296 and 1352789

Remains of an Augustinian friary chapel dating from the 1380s. The chapel building underwent alteration in the early C20. The window tracery is suffering from decay and the roof is leaking. The new owner is investigating options for repairs.



OWNER TYPE:

© Historic England

SITE NAME: Martello Tower No. 30, Winchelsea Road, Rye Scheduled Monument and Listed DESIGNATION: Building grade II CONDITION: Poor OCCUPANCY: Vacant/not in use PRIORITY CATEGORY: C (C) OWNER TYPE: Private

1017354 and 1262420

Martello tower built 1806. Now nearly derelict and the moat and glacis on the east side lost. Unconnected with destruction of the moat and glacis, a small housing development was built adjacent to the east. The preservation of archaeological and historical significance will be the main consideration in assessing the suitability of proposals to convert Martello towers for residential use.



SITE NAME:	Parish Church of St Barnabas, Sea Road, Bexhill
DESIGNATION:	Listed Place of Worship grade II
CONDITION:	Poor
PRIORITY CATEGORY:	A (A)
OWNER TYPE:	Religious organisation
LIST ENTRY NUMBER:	1044250

LIST ENTRY NUMBER:

Late C19 and early C20 church in flint and red brick. Urgent repairs are required to re-cover the south aisle roof and the spire, including renewal of rainwater goods and repairs to stonework and window glass. The congregation was offered grant from the joint Historic England/Heritage Lottery Fund Repair Grant for Places of Worship scheme in March 2012. However, it was not possible to proceed with the work. Discussions have taken place as to how a repair project might be taken forward.

© Historic England

SITE NAME:	Romano-British iron working site in Beauport Park, Battle		
DESIGNATION:	Scheduled Monument	LIST ENTRY NUMBER:	1002250
CONDITION:	Extensive significant problems	TREND:	Declining
PRINCIPAL VULNERABILITY:	Deterioration - in need of management	NEW ENTRY?:	No
OWNER TYPE:	Private	CONTACT:	Alison McQuaid 01483 252048

PRIORITY CATEGORIES

- Immediate risk of further rapid deterioration or loss of fabric; no
- solution agreed. Immediate risk of further rapid deterioration or loss of fabric; solution agreed but not yet implemented.
- Slow decay; no solution agreed.
- Slow decay; solution agreed but F not yet implemented.
- Under repair or in fair to good repair, but no user identified; or under threat of vacancy with no obvious new user (applicable only to buildings capable of beneficial
- Repair scheme in progress and (where applicable) end use or user identified; or functionally redundant buildings with new use agreed but not yet implemented.

Last year's priority category is shown in brackets (otherwise. New Entry is noted).

ABBREVIATIONS Conservation Area Listed Building I PA

Local Planning Authority National Park ΝP Registered Park and Garden Scheduled Monument RPG Unitary Authority World Heritage Site

OWNER TYPE:

SOUTH DOWNS (NP)



© Historic England

Dovecote 160 metres north west of Coombe Place, Offham, Hamsey, Lewes

DESIGNATION: Scheduled Monument, LB grade II

CONDITION: Poor

OCCUPANCY: Vacant/not in use

PRIORITY CATEGORY: C (C)

LIST ENTRY NUMBER: 1019248

Private

Early C19 dovecote within the grounds of Coombe Place. Ornate octagonal building of flint with dressings and quoins of red and grey brick. Water ingress and collapse of chalk and brick nesting boxes inside is the cause of risk. Discussions have taken place with the owners as to how a repair project might be completed.

Late C18 ice house within the grounds of Coombe Place.

structure and partial collapse of the entrance tunnel vault.

Discussions have taken place with the owners about how a

The risk arises from heavy vegetation growth on the

Contact: David John 01483 252036

repair project can be completed.

	-6%
	die.
	1 100
	525
2 2 30	

Icehouse at Coombe Place, Offham, Hamsey, Lewes

DESIGNATION: Scheduled Monument

CONDITION: Poor

OCCUPANCY: Vacant/not in use

PRIORITY CATEGORY: C (C)

OWNER TYPE: Private

LIST ENTRY NUMBER: 1019884 Contact: David John 01483 252036



Parish Church of St Michael and All Angels, Plumpton, Lewes

DESIGNATION: Listed Place of Worship grade I

CONDITION: Poor

PRIORITY CATEGORY: D (C)

OWNER TYPE: Religious organisation

LIST ENTRY NUMBER: 1238266

Small parish church with large square tower to the west. Dates to the C12 with a C13 chancel, and contains rare surviving Norman wall paintings. There are slipped tiles to the north, blocked guttering, inappropriate cement renders and dense ivy causing structural problems to the tower and internal damp. A programme of repairs is currently being undertaken with a Listed Places of Worship Roof Repair Fund grant, which was awarded in 2015.

Contact: David John 01483 252036

© Historic England

© Historic England

SITE NAME: Anglo-Saxon cemetery 275m north of Comps Farm Beddingham, Lewes DESIGNATION: Scheduled Monument LIST ENTRY NUMBER: 1021436 CONDITION: Extensive significant problems TREND: Declining PRINCIPAL VULNERABILITY: Metal detecting - unlicensed NEW ENTRYP: No OWNER TYPE: Private CONTACT: Alison McQuaid 01483 252048 SITE NAME: Round barrow south of Ditchling Beacon, Ditchling Lewes DESIGNATION: Scheduled Monument LIST ENTRY NUMBER: 1002254 CONDITION: Extensive significant problems TREND: Declining PRINCIPAL VULNERABILITY: Arable ploughing NEW ENTRYP: No SITE NAME: Bowl barrow on Front Hill, Iford, Lewes UST ENTRY NUMBER: 1009950 SITE NAME: Bowl barrow on Front Hill, Iford, Lewes UST ENTRY NUMBER: 1009950 CONDITION: Generally unsatisfactory with major localised problems TREND: Declining PRINCIPAL VULNERABILITY: Arable clipping NEW ENTRYP: No ONDITION: Generally unsatisfactory with major localised problems TREND: No P				
CONDITION: Extensive significant problems TREND: Declining PRINCIPAL VULNERABILITY: Metal detecting - unlicensed NEW ENTRY?: No OWNER TYPE: Private CONTACT: Alison McQuaid 01483 252048 SITE NAME: Round barrow south of Ditchling Beacon, Ditchling, Lewes DESIGNATION: Scheduled Monument LIST ENTRY NUMBER: 1002254 CONDITION: Extensive significant problems TREND: Declining PRINCIPAL VULNERABILITY: Arable ploughing NEW ENTRY?: No OWNER TYPE: Private CONTACT: Alison McQuaid 01483 252048 SITE NAME: Bowl barrow on Front Hill, Iford, Lewes DESIGNATION: Scheduled Monument LIST ENTRY NUMBER: 1009950 CONDITION: Generally unsatisfactory with major localised problems PRINCIPAL VULNERABILITY: Arable clipping NEW ENTRY?: No	SITE NAME:	Anglo-Saxon cemetery 275m north of Comps Farm, Beddingham, Lewes		
PRINCIPAL VULNERABILITY: Metal detecting - unlicensed NEW ENTRY?: No OWNER TYPE: Private CONTACT: Alison McQuaid 01483 252048 SITE NAME: Round barrow south of Ditchling Beacon, Ditchling, Lewes DESIGNATION: Scheduled Monument LIST ENTRY NUMBER: 1002254 CONDITION: Extensive significant problems TREND: Declining PRINCIPAL VULNERABILITY: Arable ploughing NEW ENTRY?: No OWNER TYPE: Private CONTACT: Alison McQuaid 01483 252048 SITE NAME: Bowl barrow on Front Hill, Iford, Lewes DESIGNATION: Scheduled Monument LIST ENTRY NUMBER: 1009950 CONDITION: Generally unsatisfactory with major localised problems PRINCIPAL VULNERABILITY: Arable clipping NEW ENTRY?: No	DESIGNATION:	Scheduled Monument	LIST ENTRY NUMBER:	1021436
OWNER TYPE: Private CONTACT: Alison McQuaid 01483 252048 SITE NAME: Round barrow south of Ditchling Beacon, Ditchling, Lewes DESIGNATION: Scheduled Monument LIST ENTRY NUMBER: 1002254 CONDITION: Extensive significant problems TREND: Declining PRINCIPAL VULNERABILITY: Arable ploughing NEW ENTRY?: No OWNER TYPE: Private CONTACT: Alison McQuaid 01483 252048 SITE NAME: Bowl barrow on Front Hill, Iford, Lewes DESIGNATION: Scheduled Monument LIST ENTRY NUMBER: 1009950 CONDITION: Generally unsatisfactory with major localised problems PRINCIPAL VULNERABILITY: Arable clipping NEW ENTRY?: No	CONDITION:	Extensive significant problems	TREND:	Declining
SITE NAME: Round barrow south of Ditchling Beacon, Ditchling, Lewes DESIGNATION: Scheduled Monument LIST ENTRY NUMBER: 1002254 CONDITION: Extensive significant problems TREND: Declining NEW ENTRY?: NO OWNER TYPE: Private Bowl barrow on Front Hill, Iford, Lewes DESIGNATION: Scheduled Monument LIST ENTRY NUMBER: 1002254 No CONTACT: Alison McQuaid 01483 252048 DESIGNATION: Scheduled Monument LIST ENTRY NUMBER: 1009950 CONDITION: Generally unsatisfactory with major localised problems PRINCIPAL VULNERABILITY: Arable clipping NEW ENTRY?: No	PRINCIPAL VULNERABILITY:	Metal detecting - unlicensed	NEW ENTRY?:	No
DESIGNATION: Scheduled Monument LIST ENTRY NUMBER: 1002254 CONDITION: Extensive significant problems TREND: Declining PRINCIPAL VULNERABILITY: Arable ploughing NEW ENTRY?: No OWNER TYPE: Private CONTACT: Alison McQuaid 01483 252048 SITE NAME: Bowl barrow on Front Hill, Iford, Lewes DESIGNATION: Scheduled Monument LIST ENTRY NUMBER: 1009950 CONDITION: Generally unsatisfactory with major localised problems PRINCIPAL VULNERABILITY: Arable clipping NEW ENTRY?: No	OWNER TYPE:	Private	CONTACT:	Alison McQuaid 01483 252048
CONDITION: Extensive significant problems TREND: Declining PRINCIPAL VULNERABILITY: Arable ploughing NEW ENTRY?: No OWNER TYPE: Private CONTACT: Alison McQuaid 01483 252048 SITE NAME: Bowl barrow on Front Hill, Iford, Lewes DESIGNATION: Scheduled Monument LIST ENTRY NUMBER: 1009950 CONDITION: Generally unsatisfactory with major localised problems PRINCIPAL VULNERABILITY: Arable clipping NEW ENTRY?: No	SITE NAME:	Round barrow south of Ditchling Beacon, Ditchling	, Lewes	
PRINCIPAL VULNERABILITY: Arable ploughing NEW ENTRY?: No OWNER TYPE: Private CONTACT: Alison McQuaid 01483 252048 SITE NAME: Bowl barrow on Front Hill, Iford, Lewes DESIGNATION: Scheduled Monument LIST ENTRY NUMBER: 1009950 CONDITION: Generally unsatisfactory with major localised problems PRINCIPAL VULNERABILITY: Arable clipping NEW ENTRY?: No	DESIGNATION:	Scheduled Monument	LIST ENTRY NUMBER:	1002254
OWNER TYPE: Private CONTACT: Alison McQuaid 01483 252048 SITE NAME: Bowl barrow on Front Hill, Iford, Lewes DESIGNATION: Scheduled Monument LIST ENTRY NUMBER: 1009950 CONDITION: Generally unsatisfactory with major localised problems PRINCIPAL VULNERABILITY: Arable clipping NEW ENTRY?: No	CONDITION:	Extensive significant problems	TREND:	Declining
SITE NAME: Bowl barrow on Front Hill, Iford, Lewes DESIGNATION: Scheduled Monument LIST ENTRY NUMBER: 1009950 CONDITION: Generally unsatisfactory with major localised problems PRINCIPAL VULNERABILITY: Arable clipping New ENTRY?: No	PRINCIPAL VULNERABILITY:	Arable ploughing	NEW ENTRY?:	No
DESIGNATION: Scheduled Monument LIST ENTRY NUMBER: 1009950 CONDITION: Generally unsatisfactory with major localised problems PRINCIPAL VULNERABILITY: Arable clipping LIST ENTRY NUMBER: 1009950 TREND: Declining New ENTRY?: No	OWNER TYPE:	Private	CONTACT:	Alison McQuaid 01483 252048
CONDITION: Generally unsatisfactory with major localised problems TREND: Declining PRINCIPAL VULNERABILITY: Arable clipping New Entry?: No	SITE NAME:	Bowl barrow on Front Hill, Iford, Lewes		
problems PRINCIPAL VULNERABILITY: Arable clipping NEW ENTRY: No	DESIGNATION:	Scheduled Monument	LIST ENTRY NUMBER:	1009950
, waste clipping	CONDITION:		TREND:	Declining
OWNER TYPE: Private CONTACT: Alison McQuaid 01483 252048	PRINCIPAL VULNERABILITY:	Arable clipping	NEW ENTRY?:	No
	OWNER TYPE:	Private	CONTACT:	Alison McQuaid 01483 252048

PRIORITY CATEGORIES

- A Immediate risk of further rapid deterioration or loss of fabric; no solution agreed.
- solution agreed.

 B Immediate risk of further rapid deterioration or loss of fabric; solution agreed but not yet implemented.
- C Slow decay; no solution agreed.
- Slow decay; solution agreed but F not yet implemented.

 F. Under repair on in fair to good.
- E Under repair or in fair to good repair, but no user identified; or under threat of vacancy with no obvious new user (applicable only to buildings capable of beneficial use).
- Repair scheme in progress and (where applicable) end use or user identified; or functionally redundant buildings with new use agreed but not yet implemented.

NOTE

Last year's priority category is shown in brackets (otherwise, New Entry is noted).

ABBREVIATIONS

CA Conservation Area
LB Listed Building
LPA Local Planning Authority
NP National Park
RPG Registered Park and Garden
SM Scheduled Monument
UA Unitary Authority
WHS World Heritage Site

SITE NAME:	Bowl barrow forming part of a linear round barrow cemetery on Rookery Hill, Seaford, Lewes			
DESIGNATION:	Scheduled Monument	LIST ENTRY NUMBER:	1009953	
CONDITION:	Generally satisfactory but with significant localised problems	TREND:	Declining	
PRINCIPAL VULNERABILITY:	Arable clipping	NEW ENTRY?:	No	
OWNER TYPE:	Private	CONTACT:	Alison McQuaid 01483 252048	
	Two bowl barrows, the south easternmost pair of a group of six bowl barrows, forming part of a linear round barrow cemetery on Rookery Hill, Seaford, Lewes			
SITE NAME:	Two bowl barrows, the south easternmost pair of round barrow cemetery on Rookery Hill, Seaford,	a group of six bow Lewes	l barrows, forming part of a linear	
SITE NAME: DESIGNATION:	Two bowl barrows, the south easternmost pair of round barrow cemetery on Rookery Hill, Seaford, Scheduled Monument	a group of six bow Lewes LIST ENTRY NUMBER:	l barrows, forming part of a linear	
	round barrow cemetery on Rookery Hill, Seaford,	Lewes		
DESIGNATION:	round barrow cemetery on Rookery Hill, Seaford, Scheduled Monument Generally satisfactory but with significant localised	LIST ENTRY NUMBER:	1009951	
DESIGNATION: CONDITION:	round barrow cemetery on Rookery Hill, Seaford, Scheduled Monument Generally satisfactory but with significant localised problems	LIST ENTRY NUMBER: TREND:	1009951 Declining	

WEALDEN



© Wealden District Council

Argos Hill Windmill, Argos Hill, Mayfield
Listed Building grade II*
Poor
Vacant/not in use
F (F)
Charity (heritage)

1353580

LIST ENTRY NUMBER:

Post mill clad with weather-boarding and round house of brick (date unknown). Fan and shutters of sweeps are missing. The building is suffering from lack of maintenance and has been scaffolded. The Argos Hill Windmill Trust has leased the windmill and has launched a fundraising campaign for its restoration. There is now a steel structure restraining the mill while repair works are carried out with funding from the Heritage Lottery Fund and others.

Contact: David John 01483 252036



© Historic England

SITE NAME:	Parish Church of All Saints, Waldron, Heathfield and Waldron
DESIGNATION:	Listed Place of Worship grade I, CA
CONDITION:	Poor
PRIORITY CATEGORY:	C (C)
OWNER TYPE:	Religious organisation
LIST ENTRY NUMBER:	1284195

Church of C13 built of stone rubble with tiled roof. Consists of chancel, aisled nave, north porch and west tower with higher stairs turret. Tower in the Perpendicular style. South aisle dates from 1859-62. Urgent repairs to the tower have been completed. The congregation is to arrange for the Quinquennial Inspection Report to be carried out to ascertain the extent of additional repairs needed.

Contact: David John 01483 252036



SITE NAME: Parish Church of St Nicolas, Church Lane, Pevensey Listed Place of Worship grade I, DESIGNATION: CA CONDITION: Very bad PRIORITY CATEGORY: F (A) OWNER TYPE: Religious organisation

Large C13 church, restored by George Gilbert Scott Jnr in 1879. Built of flint with stone dressings and a tiled roof. There is evidence of extensive water ingress, particularly at the junction of nave and chancel over the north aisle where roof tiles are damaged and/or missing. Heritage Lottery Fund granted aided repairs are due to be completed in 2016.

LIST ENTRY NUMBER: 1353406 Contact: Robert Williams 01483 252042 © Historic England

SITE NAME:	High Rocks Camp (see also Tunbridge Wells, Kent), Frant	
DESIGNATION:	Scheduled Monument	LIST ENTRY NUMBER:	1002280
CONDITION:	Extensive significant problems	TREND:	Declining
PRINCIPAL VULNERABILITY:	Arable ploughing	NEW ENTRY?:	No
OWNER TYPE:	Private, multiple owners	CONTACT:	Alison McQuaid 01483 252048

PRIORITY CATEGORIES

- Immediate risk of further rapid deterioration or loss of fabric; no
- solution agreed. Immediate risk of further rapid deterioration or loss of fabric; solution agreed but not yet implemented.
- C Slow decay; no solution agreed.
- Under repair or in fair to good repair, but no user identified; or under threat of vacancy with no obvious new user (applicable only to buildings capable of beneficial
- Repair scheme in progress and (where applicable) end use or user identified; or functionally redundant buildings with new use agreed but not yet implemented.

Last year's priority category is shown in brackets (otherwise, New Entry is noted).

ABBREVIATIONS

Conservation Area Listed Building Local Planning Authority National Park I PA ΝP RPG Registered Park and Garden Scheduled Monument Unitary Authority World Heritage Site

LIST ENTRY NUMBER:



© Historic England

2.6., .,2.1222.1,2.1	
SITE NAME:	Kidbrooke Park, Forest Row
DESIGNATION:	Registered Park and Garden grade II, 2 LBs
CONDITION:	Extensive significant problems
VULNERABILITY:	Medium
TREND:	Declining
NEW ENTRY?:	No
OWNER TYPE:	Mixed, multiple owners

1000305

C18 park with extensive C19 landscape features attributed to Humphry Repton and later formal and woodland gardens. The estate was sold in 1938 then further subdivided, converting the house to a Steiner school. Perimeter land was sold for development and school facilities built in the grounds with further significant portions of the estate for sale recently. Using the lower lake as a flood storage facility has been explored. A Parkland Plan by Natural England with the school has unlocked funding for significant restoration works.

Contact: Kay Richardson 01483 252000

HAMPSHIRE

BASINGSTOKE AND DEANE



SITE NAME:

Barn at Manor Farm, Old Burghclere, Burghclere

DESIGNATION:

Listed Building grade I

CONDITION:

Poor

OCCUPANCY:

N/A

PRIORITY CATEGORY:

D (C)

OWNER TYPE:

Commercial company

Manorial barn, 1451, built for the Bishop of Winchester. Suffering from water ingress and failure of joints, the building needs comprehensive repair. Emergency repairs have been carried out. Full cost of repairs is very high. The owners have decided to undertake the repairs on a phased basis over 8 years. Works are planned to start in 2016.

© Historic England LIST ENTRY NUMBER: | 157463 Contact: Marion Brinton 01483 252017

SITE NAME:	A bell barrow and a saucer barrow 315m ESE of the unfinished hillfort on Ladle Hill, Ecchinswell, Sydmonton and Bishops Green		
DESIGNATION:	Scheduled Monument	LIST ENTRY NUMBER:	1012035
CONDITION:	Extensive significant problems	TREND:	Declining
PRINCIPAL VULNERABILITY:	Arable ploughing	NEW ENTRY?:	No
OWNER TYPE:	Private	CONTACT:	Alison McQuaid 01483 252048
SITE NAME:	The eastern of two rectangular enclosures on Great Litchfield Down, SSW of Ladle Hill, Litchfield and Woodcott		
DESIGNATION:	Scheduled Monument	LIST ENTRY NUMBER:	1012040
CONDITION:	Extensive significant problems	TREND:	Declining
PRINCIPAL VULNERABILITY:	Arable ploughing	NEW ENTRY?:	No
OWNER TYPE:	Private	CONTACT:	Alison McQuaid 01483 252048
SITE NAME:	The western of two rectangular enclosures on Gre Woodcott	at Litchfield Down	, SSW of Ladle Hill, Litchfield and
SITE NAME: DESIGNATION:		at Litchfield Down	, SSW of Ladle Hill, Litchfield and
	Woodcott		
DESIGNATION:	Woodcott Scheduled Monument Generally unsatisfactory with major localised	LIST ENTRY NUMBER:	1012037
DESIGNATION: CONDITION:	Woodcott Scheduled Monument Generally unsatisfactory with major localised problems	LIST ENTRY NUMBER:	1012037 Declining
DESIGNATION: CONDITION: PRINCIPAL VULNERABILITY:	Woodcott Scheduled Monument Generally unsatisfactory with major localised problems Arable ploughing	LIST ENTRY NUMBER: TREND: NEW ENTRY?: CONTACT:	1012037 Declining No
DESIGNATION: CONDITION: PRINCIPAL VULNERABILITY: OWNER TYPE:	Woodcott Scheduled Monument Generally unsatisfactory with major localised problems Arable ploughing Private	LIST ENTRY NUMBER: TREND: NEW ENTRY?: CONTACT:	1012037 Declining No
DESIGNATION: CONDITION: PRINCIPAL VULNERABILITY: OWNER TYPE: SITE NAME:	Woodcott Scheduled Monument Generally unsatisfactory with major localised problems Arable ploughing Private Long barrow 600m south of Preston Grange, Presto	LIST ENTRY NUMBER: TREND: NEW ENTRY?: CONTACT: on Candover	1012037 Declining No Alison McQuaid 01483 252048
DESIGNATION: CONDITION: PRINCIPAL VULNERABILITY: OWNER TYPE: SITE NAME: DESIGNATION:	Woodcott Scheduled Monument Generally unsatisfactory with major localised problems Arable ploughing Private Long barrow 600m south of Preston Grange, Preston Scheduled Monument	LIST ENTRY NUMBER: TREND: NEW ENTRY?: CONTACT: on Candover LIST ENTRY NUMBER:	1012037 Declining No Alison McQuaid 01483 252048

PRIORITY CATEGORIES

- A Immediate risk of further rapid deterioration or loss of fabric; no solution agreed.
- solution agreed.

 B Immediate risk of further rapid deterioration or loss of fabric; solution agreed but not yet implemented.
- C Slow decay; no solution agreed.
- D Slow decay; solution agreed but F not yet implemented.
- Under repair or in fair to good repair, but no user identified; or under threat of vacancy with no obvious new user (applicable only to buildings capable of beneficial use).
- Repair scheme in progress and (where applicable) end use or user identified; or functionally redundant buildings with new use agreed but not yet implemented.

NOTE

Last year's priority category is shown in brackets (otherwise, New Entry is noted).

ABBREVIATIONS

CA Conservation Area
Listed Building
LPA Local Planning Authority
NP National Park
RPG Registered Park and Garden
SM Scheduled Monument
UA Unitary Authority
WHS World Heritage Site

SITE NAME:	Round barrow south west of Lower Farm, Prest	on Candover	
DESIGNATION:	Scheduled Monument	LIST ENTRY NUMBER:	1005541
CONDITION:	Generally unsatisfactory with major localised problems	TREND:	Declining
PRINCIPAL VULNERABILITY:	Arable ploughing	NEW ENTRY?:	No
OWNER TYPE:	Private	CONTACT:	Alison McQuaid 01483 252048
SITE NAME:	Roman site north west of Woodgarston Farm, V	Vootton St. Lawrence	2
DESIGNATION:	Scheduled Monument	LIST ENTRY NUMBER:	1001857
CONDITION:	Generally unsatisfactory with major localised problems	TREND:	Declining
PRINCIPAL VULNERABILITY:	Arable ploughing	NEW ENTRY?:	No
OWNER TYPE:	Private	CONTACT:	Alison McQuaid 01483 252048
SITE NAME:	Site revealed by air photography at Catern crossroads, Wootton St. Lawrence / Rooksdown		
DESIGNATION:	Scheduled Monument	LIST ENTRY NUMBER:	1001855
CONDITION:	Extensive significant problems	TREND:	Declining
PRINCIPAL VULNERABILITY:	Arable ploughing	NEW ENTRY?:	No
OWNER TYPE:	Local authority	CONTACT:	Alison McQuaid 01483 252048

EAST HAMPSHIRE



Parish Church of St Lawrence, Church Street, Alton

DESIGNATION: Listed Place of Worship grade I

CONDITION: Poor

PRIORITY CATEGORY: F (D)

OWNER TYPE: Religious organisation

Medieval town church with several later phases of construction evident. Deterioration to roofs and stonework are the reasons for the church being considered at risk. Heritage Lottery Fund grant allowed a repair project to commence in 2015, which is still ongoing.

LIST ENTRY NUMBER: 1338903 Contact: David John 01483 252036

© Historic England



SITE NAME:

Church of St Mary, High Street, Selborne

DESIGNATION:

Listed Place of Worship grade I

CONDITION:

Poor

PRIORITY CATEGORY:

F (D)

OWNER TYPE:

Religious organisation

LIST ENTRY NUMBER:

1351131

Village church of Saxon origin, but mainly dating from the C12 and C13. Restored in the C19 when many of the windows were renewed and walls refaced. The walls are mainly built of the local Selborne stone, with areas of render, and the main roofs are tiles with slate to the north aisle. The church is at risk due to decay of the stonework and render. Grant towards repairs offered by the Heritage Lottery Fund will allow works to be carried out to remove the church from the Register.

Contact: Robert Williams 01483 252042

© Historic England

SITE NAME:	Walldown enclosures, Whitehill		
DESIGNATION:	Scheduled Monument	LIST ENTRY NUMBER:	1017368
CONDITION:	Generally satisfactory but with significant localised problems	TREND:	Declining
PRINCIPAL VULNERABILITY:	Scrub/tree growth	NEW ENTRY?:	No
OWNER TYPE:	Local authority	CONTACT:	Alison McQuaid 01483 252048

PRIORITY CATEGORIES

- A Immediate risk of further rapid deterioration or loss of fabric; no
- solution agreed.

 B Immediate risk of further rapid deterioration or loss of fabric; solution agreed but not yet implemented.
- C Slow decay; no solution agreed.
- D Slow decay; solution agreed but F not yet implemented.

 F. Under repair or in fair to good.
- E Under repair or in fair to good repair, but no user identified; or under threat of vacancy with no obvious new user (applicable only to buildings capable of beneficial use).
- Repair scheme in progress and (where applicable) end use or user identified; or functionally redundant buildings with new use agreed but not yet implemented.

Last year's priority category is shown in brackets (otherwise, New Entry is noted).

ABBREVIATIONS

CA Conservation Area

LB Listed Building
LOCAl Planning Authority
NP National Park
RPG Registered Park and Garden
SM Scheduled Monument
UA Unitary Authority
WHS World Heritage Site

FAREHAM



© Historic England

SITE NAME: Fort Fareham, Newgate Lane, Fareham

Scheduled Monument and Listed DESIGNATION: Building grade II, LB grade II

CONDITION:

OCCUPANCY: Part occupied/part in use

PRIORITY CATEGORY: A(A)

OWNER TYPE: Mixed, multiple owners

LIST ENTRY NUMBER: 1001856 and 1094240 Royal Commission fort built in 1861. The only one of three proposed 'Gosport Outer Line' forts built due to defence cuts. It was intended to be part of a further line of defence to the already completed 'Gosport Advanced Line' of Forts Elson, Brockhurst, Rowner, Grange and Gomer, built to defend Portsmouth Harbour. Unoccupied parts, including ramparts, suffering from decay and vandalism. Exterior of fort owned/managed by the Local Authority and interior of the fort privately owned, functioning as a

business/industrial estate.

Contact: Clare Charlesworth 01483 252041

© Historic England

SITE NAME: Titchfield Abbey and fishponds -'stables", Mill Street, Titchfield,

Fareham

Scheduled Monument, part in LB DESIGNATION: grade II, CA

Poor

CONDITION: OCCUPANCY: N/A

PRIORITY CATEGORY: D (D)

OWNER TYPE: Private

LIST ENTRY NUMBER: 1014814

Remains of part of Titchfield Abbey complex. The Abbey was founded in 1232 and converted to a private residence in 1537. This part of the monument is overgrown with vegetation and has some structural problems. Geophysical surveys undertaken did not reveal more information. Investigations leading to a project for the conservation, explanation and maintenance of the ruins now need to start.

Contact: Robert Williams 01483 252042

GOSPORT



© Historic England Archive

SITE NAME: Gilkicker Fort, Fort Road, Gilkicker Point

Scheduled Monument and Listed DESIGNATION: Building grade II*

CONDITION: Poor

OCCUPANCY: Vacant/not in use

PRIORITY CATEGORY: D (D) OWNER TYPE: Private

LIST ENTRY NUMBER: 1001789 and 1276716 Artillery fort 1865-71 with later additions. Barrack block subject to vandalism and casemates and magazines are threatened by water penetration. Repair and conversion to residential units approved but scheme has not yet been implemented.

Contact: Chris Welch 01483 252027



© Historic England

SITE NAME: Fort Elson, RNAD, Military Road, Gosport DESIGNATION Scheduled Monument CONDITION: Poor OCCUPANCY: Vacant/not in use PRIORITY CATEGORY: A(A)

Government or agency

LIST ENTRY NUMBER: 1001841

OWNER TYPE:

Polygonal artillery fort of 1853-60. Damaging vegetation has taken hold of the site. Programmes of vegetation removal are intermittent. A management plan has been drafted but not agreed or implemented. The building cannot be occupied because it lies within a munitions storage area.

Contact: Clare Charlesworth 01483 252041

PRIORITY CATEGORIES

- Immediate risk of further rapid deterioration or loss of fabric; no
- solution agreed. Immediate risk of further rapid deterioration or loss of fabric: solution agreed but not yet implemented.
- Slow decay; no solution agreed.
- Slow decay; solution agreed but F not yet implemented.
- Under repair or in fair to good repair, but no user identified; or under threat of vacancy with no obvious new user (applicable only to buildings capable of beneficial
- Repair scheme in progress and (where applicable) end use or user identified; or functionally redundant buildings with new use agreed but not yet implemented.

Last year's priority category is shown in brackets (otherwise. New Entry is noted).

ABBREVIATIONS

Conservation Area Listed Building Local Planning Authority National Park I PA ΝP RPG Registered Park and Garden Scheduled Monument Unitary Authority World Heritage Site



© Historic England

SITE NAME: Guardrooms to Haslar Gunboat Yard, Haslar Road, HMS Dolphin, Dolphin 3, Gosport Scheduled Monument, part in DESIGNATION: CONDITION: Very bad OCCUPANCY: Vacant/not in use

PRIORITY CATEGORY: C(A)

Mixed, multiple owners

LIST ENTRY NUMBER: 1001811

OWNER TYPE:

OWNER TYPE:

OWNER TYPE:

Pair of C19 guardhouses, mainly built of red brick with limestone dressings and slate roofs. Unoccupied for many years but in 1999 basic repairs were carried out to make the buildings weather tight. However little maintenance has been carried out since and the buildings are at risk due to water ingress and structural defects. The buildings are leased to Hornet Services Sailing Club. In 2016 Historic England grant-aided clearance of vegetation, temporary weather-proofing, detailed condition survey and budget costings. Repair and re-use options are currently being explored.

Contact: Robert Williams 01483 252042



© Historic England

SITE NAME: Workshops, boilerhouse and engine room, Haslar Gunboat Yard, HMS Dolphin, Gosport Scheduled Monument, part in DESIGNATION: CONDITION: Poor OCCUPANCY: Vacant/not in use PRIORITY CATEGORY: A (A)

Commercial company

LIST ENTRY NUMBER: 1001811 Workshops, boiler house and offices, mid C19, cause concern. The buildings are already in a poor state of repair and are deteriorating. Parts are no longer stable (including sections of the workshops' roofs). There is no current use or proposals for repair.

Contact: Robert Williams 01483 252042

HART



© Historic England

SITE NAME:	Garden walls and gateways north of Bramshill House, Bramshill
DESIGNATION:	Listed Building grade I, RPG grade II*
CONDITION:	Fair
OCCUPANCY:	N/A
PRIORITY CATEGORY:	C (C)

Commercial company

LIST ENTRY NUMBER: 1340026

Walls to early C17 and early C19 formal walled gardens. Some sections of the walls are in a poor condition and in need of repair. Site was sold in 2014 to a development company and currently negotiations are underway regarding the future of the mansion and the registered landscape. Planning applications have been submitted and await validation and formal consideration (May 2016). The repair of the garden walls will be sought as a positive outcome of the planning process.

Contact: Marion Brinton 01483 252017



© Historic England

SITE NAME:	Bramshill Park, Bramshill / Eversley / Mattingley
DESIGNATION:	Registered Park and Garden grade II*, 8 LBs
CONDITION:	Extensive significant problems
VULNERABILITY:	High
TREND:	Stable
NEW ENTRY?:	No
OWNER TYPE:	Mixed, multiple owners
LIST ENTRY NUMBER:	1000165

Early C17 formal walled gardens within a park of medieval origin. Significant C17 landscape and water features survived mid-C18 and later deformalisation, with walks, rides, avenues added, and the River Hart altered as the estate enlarged. Becoming the Police Staff College in 1952, the farmland was sold and put under commercial forestry and numerous college buildings were built in the heart of the site. The main house, gardens and park were sold in 2014 and in the face of major residential development proposals a landscape Conservation Management Plan is required.

Contact: Kay Richardson 01483 252000

PRIORITY CATEGORIES

- Immediate risk of further rapid deterioration or loss of fabric; no
- solution agreed. Immediate risk of further rapid deterioration or loss of fabric: solution agreed but not yet implemented.
- Slow decay; no solution agreed.
- Slow decay; solution agreed but F not yet implemented.
- Under repair or in fair to good repair, but no user identified; or under threat of vacancy with no obvious new user (applicable only to buildings capable of beneficial
- Repair scheme in progress and (where applicable) end use or user identified; or functionally redundant buildings with new use agreed but not yet implemented.

Last year's priority category is shown in brackets (otherwise. New Entry is noted).

ABBREVIATIONS Conservation Area Listed Building Local Planning Authority National Park I PA ΝP Registered Park and Garden Scheduled Monument RPG Unitary Authority World Heritage Site



© Historic England

SITE NAME:	Warbrook House, Eversley
DESIGNATION:	Registered Park and Garden grade II*, LB grade I
CONDITION:	Extensive significant problems
VULNERABILITY:	Medium
TREND:	Declining
NEW ENTRY?:	No
OWNER TYPE:	Mixed, multiple owners
LIST ENTRY NUMBER:	1000249

The gardens were designed c1724 by the architect John James whose home it was. Conversion of the house to a hotel and conference centre with the addition of new buildings and service areas created a major change. James' axes extend beyond the gardens but these, and the parkland, are perceived as without beneficial use and have deteriorated. A seminal site in garden history terms, this landscape needs champions to improve the limited understanding of its historical significance and improve the opportunity to provide a comprehensive management plan.

Contact: Kay Richardson 01483 252000

HAVANT



© Historic England

SITE NAME:	St Faith's Church, West Street, Havant
DESIGNATION:	Listed Place of Worship grade II*, CA
CONDITION:	Poor
PRIORITY CATEGORY:	C (C)
OWNER TYPE:	Religious organisation

1092120

LIST ENTRY NUMBER:

LIST ENTRY NUMBER:

Cruciform medieval church; flint and stone walls, clay tile roof. Tower with parapet. Following plaster falls an investigation of the roof condition has recommended a complete overhaul is necessary within two years. Temporary repairs have been undertaken. Discussions are taking place with the Heritage Lottery Fund regarding possible grant funding for the repairs.

Contact: Robert Williams 01483 252042

SITE NAME:	Coastguards		
DESIGNATION:	Conservation Area	NEW ENTRY?:	No
CONDITION:	Poor	TREND:	No significant change
VULNERABILITY:	High	CONTACT:	Rachael McMurray (LPA) 02382 446546

NEW FOREST



© Historic England

SITE NAME:	Church of St Katherine, Exbury, Exbury and Lepe
DESIGNATION:	Listed Place of Worship grade II, CA
CONDITION:	Poor
PRIORITY CATEGORY:	C (C)
OWNER TYPE:	Religious organisation

1094359

grant assistance for further works. Contact: Robert Williams 01483 252042

© Historic England

SITE NAME:	Church of St Winfred, Salisbury Road, Totton and Eling
DESIGNATION:	Listed Place of Worship grade II
CONDITION:	Poor
PRIORITY CATEGORY:	C (New entry)
OWNER TYPE:	Religious organisation
LIST ENTRY NUMBER:	1094352

Large church completed 1937 and designed by N F Cachemaille-Day. Unusual galleried square nave with monumental concrete font and Father Willis organ. Built of brick with mainly pantiled roofs. At risk due to defects to tiled roofs, rainwater disposal system, steel-framed leaded windows and internal plaster. The congregation applied to the Heritage Lottery Fund in 2015 for grant aid towards the first phase of repairs.

Parish church built 1907 by JO Scott & Son, constructed of coursed squared Swanage stone with Chilmark stone dressing and tile roof. The main problem is the

delaminating stonework of the tower and a blocked back gutter to the tower. The parish completed some stonework repairs in 2014 and are currently (2016) working on a grant application for Heritage Lottery Fund

Contact: Robert Williams 01483 252042

PRIORITY CATEGORIES

- Immediate risk of further rapid deterioration or loss of fabric; no
- solution agreed. Immediate risk of further rapid deterioration or loss of fabric; solution agreed but not yet implemented.
- Slow decay; no solution agreed.
- Under repair or in fair to good repair, but no user identified; or under threat of vacancy with no obvious new user (applicable only to buildings capable of beneficial
- Repair scheme in progress and (where applicable) end use or user identified; or functionally redundant buildings with new use agreed but not yet implemented.

Last year's priority category is shown in brackets (otherwise. New Entry is noted).

ABBREVIATIONS Conservation Area Listed Building Local Planning Authority National Park I PA ΝP Registered Park and Garden Scheduled Monument RPG Unitary Authority World Heritage Site

SITE NAME:	Bowl barrow 330m north of Grim's Ditch, near Ti	dpit Common, Mar	tin
DESIGNATION:	Scheduled Monument	LIST ENTRY NUMBER:	1011000
CONDITION:	Extensive significant problems	TREND:	Declining
PRINCIPAL VULNERABILITY:	Animal burrowing - extensive	NEW ENTRY?:	No
OWNER TYPE:	Local authority	CONTACT:	Alison McQuaid 01483 252048
ITE NAME:	Long Barrow 800m north west of Paradise, Martin		
DESIGNATION:	Scheduled Monument	LIST ENTRY NUMBER:	1012512
CONDITION:	Extensive significant problems	TREND:	Declining
RINCIPAL VULNERABILITY:	Arable ploughing	NEW ENTRY?:	No
OWNER TYPE:	Private	CONTACT:	Alison McQuaid 01483 252048
ITE NAME:	Duck's Nest: a long barrow on Rockbourne Down	, Rockbourne	
DESIGNATION:	Scheduled Monument	LIST ENTRY NUMBER:	1012920
CONDITION:	Extensive significant problems	TREND:	Declining
PRINCIPAL VULNERABILITY:	Animal burrowing - extensive	NEW ENTRY?:	No
OWNER TYPE:	Private	CONTACT:	Alison McQuaid 01483 252048
ITE NAME:	Long barrow 700m north west of Tenantry Farm,	Rockbourne	
ESIGNATION:	Scheduled Monument	LIST ENTRY NUMBER:	1013002
CONDITION:	Extensive significant problems	TREND:	Declining
RINCIPAL VULNERABILITY:	Arable ploughing	NEW ENTRY?:	No
OWNER TYPE:	Private	CONTACT:	Alison McQuaid 01483 252048
ITE NAME:	Rockbourne Down, Spring Pond enclosure, Rockb	ourne	
DESIGNATION:	Scheduled Monument	LIST ENTRY NUMBER:	1003453
CONDITION:	Extensive significant problems	TREND:	Declining
RINCIPAL VULNERABILITY:	Arable ploughing	NEW ENTRY?:	No
OWNER TYPE:	Private	CONTACT:	Alison McQuaid 01483 252048
NEW FOREST (NP)			
ITE NAME:	Bell barrow and two bowl barrows 180 metres son New Forest	uth west of Stagbur	y Hill, Furzley Common, Bramshaw,
DESIGNATION:	Scheduled Monument	LIST ENTRY NUMBER:	1016491
CONDITION:	Generally satisfactory but with significant localised problems	TREND:	Declining
RINCIPAL VULNERABILITY:	Stock erosion - moderate	NEW ENTRY?:	No
OWNER TYPE:	Charity (heritage)	CONTACT:	Alison McQuaid 01483 252048
ITE NAME:	Rabbit warren and four bowl barrows on Stagbury	Hill, Furzley Comn	non, Bramshaw, New Forest
DESIGNATION:	Scheduled Monument	LIST ENTRY NUMBER:	1016490
CONDITION:	Generally unsatisfactory with major localised problems	TREND:	Declining
	Visitor erosion - limited/localised	NEW ENTRY?:	No
RINCIPAL VULNERABILITY:	Visitor Crosion infliced/localised		
PRINCIPAL VULNERABILITY: OWNER TYPE:	Charity (heritage)	CONTACT:	Alison McQuaid 01483 252048

- Immediate risk of further rapid deterioration or loss of fabric; no
- solution agreed. Immediate risk of further rapid deterioration or loss of fabric; solution agreed but not yet
- implemented.

 C Slow decay; no solution agreed.
- D Slow decay; solution agreed but F not yet implemented.

 E Under repair or in fair to good repair, but no user identified; or under threat of vacancy with no obvious new user (applicable only to buildings capable of beneficial use) use).

Repair scheme in progress and (where applicable) end use or user identified; or functionally redundant buildings with new use agreed but not yet implemented.

NOTE Last year's priority category is shown in brackets (otherwise, New Entry is noted).

ABBREVIATIONS

SITE NAME:	Hillfort 400m south of Home Farm, Denny Lodge,	New Forest , Denr	y Lodge, New Forest
DESIGNATION:	Scheduled Monument	LIST ENTRY NUMBER:	1017019
CONDITION:	Generally satisfactory but with significant localised problems	TREND:	Declining
PRINCIPAL VULNERABILITY:	Animal burrowing - extensive	NEW ENTRY?:	No
OWNER TYPE:	Government or agency	CONTACT:	Alison McQuaid 01483 252048
			~
SITE NAME:	Bowl barrow 550m north west of Avon Tyrrell, Ri	ngwood / Sopley, N	
SITE NAME: DESIGNATION:	<i>5</i> ,	ngwood / Sopley, N	
	Bowl barrow 550m north west of Avon Tyrrell, Ri		lew Forest
DESIGNATION:	Bowl barrow 550m north west of Avon Tyrrell, Ri Scheduled Monument Generally unsatisfactory with major localised	LIST ENTRY NUMBER:	lew Forest 1012637

RUSHMOOR



© Historic England

SITE NAME:	Building Q121 [24 foot wind tunnel] at former Royal Aircraf Establishment site, Hall Road, Farnborough
DESIGNATION:	Listed Building grade I
CONDITION:	Fair
OCCUPANCY:	Vacant/not in use
PRIORITY CATEGORY:	E (E)
OWNER TYPE:	Commercial company

1259589

LIST ENTRY NUMBER:

SITE NAME:

OWNER TYPE:

LIST ENTRY NUMBER:

Commercial company

Wind tunnel built 1934-35. The external fabric of the building is generally in good condition but there was an internal leak and rain penetration through some of the steel windows. A survey of the windows and roofs is programmed. Low key use for art exhibitions has been permitted (in association with the Farnborough Air Show) but otherwise the future use of the building remains uncertain.

Contact: Robert Williams 01483 252042



© Historic England

Building R133 [Transonic wind tunnel] at former Royal Aircraft Establishment site, O'Gorman Avenue, Farnborough DESIGNATION: Listed Building grade I CONDITION: Fair OCCUPANCY: Vacant/not in use PRIORITY CATEGORY: E (E)

1259586

Commercial company

use of the building remains uncertain.

Wind tunnel built in 1939 and modified in 1956. Externally

the building is generally in good condition but some staining

of concrete walls due corroding reinforcement. The future



© Historic England

SITE NAME:	Church of the Holy Trinity, Albert Road, Aldershot
DESIGNATION:	Listed Place of Worship grade II
CONDITION:	Poor
PRIORITY CATEGORY:	C (C)
OWNER TYPE:	Religious organisation
LIST ENTRY NUMBER:	1092621

The first church to be built in the new town, by Sidney Stapley 1875-78 in the Early English style of stone with slate roof. Ashlar stonework showing signs of decay and repairs

Contact: Robert Williams 01483 252042

required to roof and west porch.

Contact: Robert Williams 01483 252042

PRIORITY CATEGORIES

- Immediate risk of further rapid deterioration or loss of fabric; no
- solution agreed. Immediate risk of further rapid deterioration or loss of fabric; solution agreed but not yet implemented.
- C Slow decay; no solution agreed.
- Slow decay; solution agreed but F not yet implemented.
- Under repair or in fair to good repair, but no user identified; or under threat of vacancy with no obvious new user (applicable only to buildings capable of beneficial
- Repair scheme in progress and (where applicable) end use or user identified; or functionally redundant buildings with new use agreed but not yet implemented.

Last year's priority category is shown in brackets (otherwise, New Entry is noted).

ABBREVIATIONS

Conservation Area Listed Building Local Planning Authority National Park LPA ΝP RPG Registered Park and Garden Scheduled Monument Unitary Authority World Heritage Site

SOUTH DOWNS (NP)



© Historic England

SITE NAME: Ruins of St Nicholas Chapel, Westbury, East Meon, East Hampshire

Scheduled Monument and Listed DESIGNATION: Building grade II

CONDITION: Very bad OCCUPANCY: N/A

PRIORITY CATEGORY: A (A)

OWNER TYPE: Commercial company

LIST ENTRY NUMBER: 1001942 and 1179009 Small ruined medieval church of possibly C13 date and later. Designated with associated earthwork remains of contemporary settlement. Standing ruins are suffering from structural cracking and deferred maintenance. A project to see the ruins conserved, explained and maintained needs to be agreed and put in action.

Contact: Robert Williams 01483 252042



Brambridge House, Kiln Lane, Colden Common, Winchester SITE NAME: DESIGNATION: Listed Building grade II* CONDITION: Poor OCCUPANCY: Part occupied/part in use PRIORITY CATEGORY: C (C) OWNER TYPE: Commercial company

Country house, 1762 and 1872, converted to flats in the 1950s. Suffering from deferred maintenance due to uncertainty about areas of responsibility amongst leaseholders. Some repairs have been carried out but more are needed. Historic England has provided grant aid to have a condition and options appraisal carried out.

LIST ENTRY NUMBER: 1350494 Contact: Clare Charlesworth 01483 252041 © Historic England

SITE NAME:	Bowl barrow on Chalton Down, 350m south east o	f Manor Farm, Cla	nfield, East Hampshire
DESIGNATION:	Scheduled Monument	LIST ENTRY NUMBER:	1020511
CONDITION:	Extensive significant problems	TREND:	Improving
PRINCIPAL VULNERABILITY:	Arable ploughing	NEW ENTRY?:	No
OWNER TYPE:	Private	CONTACT:	Alison McQuaid 01483 252048
SITE NAME:	Bowl barrow 620m north east of Warhill Cottage, I	East Meon, East Ha	ampshire
DESIGNATION:	Scheduled Monument	LIST ENTRY NUMBER:	1019116
CONDITION:	Extensive significant problems	TREND:	Declining
PRINCIPAL VULNERABILITY:	Arable ploughing	NEW ENTRY?:	No
OWNER TYPE:	Private	CONTACT:	Alison McQuaid 01483 252048
SITE NAME:	Group of four bowl barrows 660m north of Warhil	l Cottage, East Me	on, East Hampshire
DESIGNATION:	Scheduled Monument	LIST ENTRY NUMBER:	1019115
CONDITION:	Generally satisfactory but with significant localised problems	TREND:	Declining
PRINCIPAL VULNERABILITY:	Arable ploughing	NEW ENTRY?:	No
OWNER TYPE:	Private	CONTACT:	Alison McQuaid 01483 252048
SITE NAME:	Bowl barrow 60m south east of the junction of the cemetery, Froxfield, East Hampshire	A32 and Fawley La	ane, part of The Jumps round barrow
DESIGNATION:	Scheduled Monument	LIST ENTRY NUMBER:	1019120
CONDITION:	Extensive significant problems	TREND:	Declining
PRINCIPAL VULNERABILITY:	Arable ploughing	NEW ENTRY?:	No
OWNER TYPE:	Private	CONTACT:	Alison McQuaid 01483 252048

PRIORITY CATEGORIES

- Immediate risk of further rapid deterioration or loss of fabric; no
- solution agreed. Immediate risk of further rapid deterioration or loss of fabric; solution agreed but not yet implemented.
- Slow decay; no solution agreed.
- Slow decay; solution agreed but F not yet implemented.
- Under repair or in fair to good repair, but no user identified; or under threat of vacancy with no obvious new user (applicable only to buildings capable of beneficial
- Repair scheme in progress and (where applicable) end use or user identified; or functionally redundant buildings with new use agreed but not yet implemented.

Last year's priority category is shown in brackets (otherwise, New Entry is noted).

ABBREVIATIONS

Conservation Area Listed Building Local Planning Authority National Park I PA ΝP Registered Park and Garden Scheduled Monument RPG Unitary Authority World Heritage Site

SITE NAME:	Bowl barrow 100m south east of Lower Bordean Farm, Langrish, East Hampshire				
DESIGNATION:	Scheduled Monument	LIST ENTRY NUMBER:	1017051		
CONDITION:	Extensive significant problems	TREND:	Declining		
PRINCIPAL VULNERABILITY:	Arable ploughing	NEW ENTRY?:	No		
OWNER TYPE:	Private	CONTACT:	Alison McQuaid 01483 252048		
SITE NAME:	Bowl barrow 250m west of the junction of the A32 cemetery, West Tisted, East Hampshire	2 and Fawley Lane,	part of The Jumps round barrow		
DESIGNATION:	Scheduled Monument	LIST ENTRY NUMBER:	1019118		
CONDITION:	Extensive significant problems	TREND:	Declining		
PRINCIPAL VULNERABILITY:	Arable ploughing	NEW ENTRY?:	No		
OWNER TYPE:	Private	CONTACT:	Alison McQuaid 01483 252048		
SITE NAME:	Bowl barrow 330m south west of the junction of t cemetery, West Tisted, East Hampshire	he A32 and Fawley	Lane, part of The Jumps round barro		
DESIGNATION:	Scheduled Monument	LIST ENTRY NUMBER:	1019119		
CONDITION:	Extensive significant problems	TREND:	Declining		
PRINCIPAL VULNERABILITY:	Arable ploughing	NEW ENTRY?:	No		
OWNER TYPE:	Private	CONTACT:	Alison McQuaid 01483 252048		
ITE NAME:	Three disc barrows on Longmoor Common, 250m	Three disc barrows on Longmoor Common, 250m north west of the church, Whitehill, East Hampshire			
DESIGNATION:	Scheduled Monument	LIST ENTRY NUMBER:	1016843		
CONDITION:	Generally satisfactory but with significant localised problems	TREND:	Declining		
PRINCIPAL VULNERABILITY:	Bracken	NEW ENTRY?:	No		
OWNER TYPE:	Government or agency	CONTACT:	Alison McQuaid 01483 252048		
SITE NAME:	Round barrow cemetery, Roman road and hollow East Hampshire	ways 200m south v	west of Woolmer Cottages, Whitehill,		
DESIGNATION:	Scheduled Monument	LIST ENTRY NUMBER:	1020502		
CONDITION:	Extensive significant problems	TREND:	Declining		
PRINCIPAL VULNERABILITY:	Scrub/tree growth	NEW ENTRY?:	No		
OWNER TYPE:	Private	CONTACT:	Alison McQuaid 01483 252048		
ITE NAME:	Two bowl barrows north of Hoe Farm, Bishops W	altham, Wincheste	r		
DESIGNATION:	Scheduled Monument	LIST ENTRY NUMBER:	1013078		
CONDITION:	Generally unsatisfactory with major localised problems	TREND:	Declining		
PRINCIPAL VULNERABILITY:	Scrub/tree growth	NEW ENTRY?:	No		
OWNER TYPE:	Private	CONTACT:	Alison McQuaid 01483 252048		
SITE NAME:	Corhampton British village on Corhampton Down,	Corhampton and	Meonstoke, Winchester		
DESIGNATION:	Scheduled Monument	LIST ENTRY NUMBER:	1001903		
CONDITION:	Extensive significant problems	TREND:	Declining		
PRINCIPAL VULNERABILITY:	Arable ploughing	NEW ENTRY?:	No		
OWNER TYPE:	Private, multiple owners	CONTACT:	Alison McQuaid 01483 252048		

- Immediate risk of further rapid deterioration or loss of fabric; no
- B Immediate risk of further rapid deterioration or loss of fabric; solution agreed but not yet implemented.

 C Slow decay; no solution agreed.

- D Slow decay; solution agreed but F not yet implemented.

 E Under repair or in fair to good repair, but no user identified; or under threat of vacancy with no obvious new user (applicable only to buildings capable of beneficial use) use).
 - Repair scheme in progress and (where applicable) end use or user identified; or functionally redundant buildings with new use agreed but not yet implemented.

NOTE Last year's priority category is shown in brackets (otherwise, New Entry is noted).

ABBREVIATIONS

SITE NAME:	Four round barrows in 'Hump Field' south of Stake	es Lane, Corhampto	on and Meonstoke, Winchester
DESIGNATION:	Scheduled Monument	LIST ENTRY NUMBER:	1001886
CONDITION:	Extensive significant problems	TREND:	Declining
PRINCIPAL VULNERABILITY:	Arable ploughing	NEW ENTRY?:	No
OWNER TYPE:	Private, multiple owners	CONTACT:	Alison McQuaid 01483 252048
SITE NAME:	Droxford, Winchester (District), Winchester		
DESIGNATION:	Conservation Area	NEW ENTRY?:	No
CONDITION:	At risk	TREND:	Deteriorating
VULNERABILITY:	Unknown	CONTACT:	Michael Scammell (LPA) 01730 814810
SITE NAME:	Easton, Winchester (District), Winchester		
DESIGNATION:	Conservation Area	NEW ENTRY?:	No
CONDITION:	At risk	TREND:	Deteriorating
vulnerability:	Unknown	CONTACT:	Michael Scammell (LPA) 01730 814810
SITE NAME:	Exton, Winchester (District), Winchester		
DESIGNATION:	Conservation Area	NEW ENTRY?:	No
CONDITION:	At risk	TREND:	Improving
vulnerability:	Unknown	CONTACT:	Michael Scammell (LPA) 01730 814810
SITE NAME:	Hambledon, Winchester (District), Winchester		
DESIGNATION:	Conservation Area	NEW ENTRY?:	No
CONDITION:	At risk	TREND:	No significant change
vulnerability:	Unknown	CONTACT:	Michael Scammell (LPA) 01730 814810
SITE NAME:	Itchen Stoke, Winchester (District), Winchester		
DESIGNATION:	Conservation Area	NEW ENTRY?:	No
CONDITION:	At risk	TREND:	Deteriorating
/ULNERABILITY:	Unknown	CONTACT:	Michael Scammell (LPA) 01730 814810
SITE NAME:	Martyr Worthy, Winchester (District), Wincheste	r	
DESIGNATION:	Conservation Area	NEW ENTRY?:	No
CONDITION:	At risk	TREND:	Deteriorating
	Unknown	CONTACT:	Michael Scammell (LPA) 01730 814810
VULNERABILITY:			
	Twyford, Winchester (District), Winchester		
VULNERABILITY: SITE NAME: DESIGNATION:	Twyford, Winchester (District), Winchester Conservation Area	NEW ENTRY?:	No
SITE NAME: DESIGNATION:	, , ,	NEW ENTRY?: TREND:	No Deteriorating
SITE NAME:	Conservation Area		

- Immediate risk of further rapid deterioration or loss of fabric; no
- solution agreed. Immediate risk of further rapid deterioration or loss of fabric; solution agreed but not yet
- implemented.

 C Slow decay; no solution agreed.
- D Slow decay; solution agreed but not yet implemented.

 E Under repair or in fair to good repair, but no user identified; or under threat of vacancy with no obvious new user (applicable only to buildings capable of beneficial use) use).
 - Repair scheme in progress and (where applicable) end use or user identified; or functionally redundant buildings with new use agreed but not yet implemented.

NOTE Last year's priority category is shown in brackets (otherwise, New Entry is noted).

ABBREVIATIONS

SITE NAME:	West Meon, Winchester (District), Winchester		
DESIGNATION:	Conservation Area	NEW ENTRY?:	No
CONDITION:	At risk	TREND:	No significant change
VULNERABILITY:	Unknown	CONTACT:	Michael Scammell (LPA) 01730 814810
TEST VALLEY			
SITE NAME:	Long barrow 400m south east of Moody's Down Fa	arm, Barton Stacey	
DESIGNATION:	Scheduled Monument	LIST ENTRY NUMBER:	1012515
CONDITION:	Extensive significant problems	TREND:	Declining
PRINCIPAL VULNERABILITY:	Arable ploughing	NEW ENTRY?:	No
OWNER TYPE:	Government or agency	CONTACT:	Alison McQuaid 01483 252048
SITE NAME:	The Andyke, Bransbury, Barton Stacey		
DESIGNATION:	Scheduled Monument	LIST ENTRY NUMBER:	1015678
CONDITION:	Generally unsatisfactory with major localised problems	TREND:	Declining
PRINCIPAL VULNERABILITY:	Animal burrowing - extensive	NEW ENTRY?:	No
OWNER TYPE:	Private, multiple owners	CONTACT:	Alison McQuaid 01483 252048
SITE NAME:	Long barrow and two bowl barrows, 400m north o	of Chattis Hill Hous	se, Broughton
DESIGNATION:	Scheduled Monument	LIST ENTRY NUMBER:	1012998
CONDITION:	Extensive significant problems	TREND:	Declining
PRINCIPAL VULNERABILITY:	Arable ploughing	NEW ENTRY?:	No
OWNER TYPE:	Private	CONTACT:	Alison McQuaid 01483 252048
SITE NAME:	Two bowl barrows 90m south of Hill Lodge: part o	of a group of round	barrows on Broughton Hill, Broughton
DESIGNATION:	Scheduled Monument	LIST ENTRY NUMBER:	1014844
CONDITION:	Extensive significant problems	TREND:	Declining
PRINCIPAL VULNERABILITY:	Arable ploughing	NEW ENTRY?:	No
OWNER TYPE:	Private	CONTACT:	Alison McQuaid 01483 252048
SITE NAME:	Long barrow 300m south east of Middlebarn Farm,	Chilbolton	
DESIGNATION:	Scheduled Monument	LIST ENTRY NUMBER:	1012517
CONDITION:	Extensive significant problems	TREND:	Declining
PRINCIPAL VULNERABILITY:	Arable ploughing	NEW ENTRY?:	No
OWNER TYPE:	Religious organisation	CONTACT:	Alison McQuaid 01483 252048
SITE NAME:	Castle Hill, Chilworth		
DESIGNATION:	Scheduled Monument	LIST ENTRY NUMBER:	1001885
CONDITION:	Generally satisfactory but with significant localised problems	TREND:	Declining
PRINCIPAL VULNERABILITY:	Scrub/tree growth	NEW ENTRY?:	No
OWNER TYPE:	Government or agency	CONTACT:	Alison McQuaid 01483 252048

- C Slow decay; no solution agreed.
- Immediate risk of further rapid deterioration or loss of fabric; no solution agreed. Immediate risk of further rapid deterioration or loss of fabric; solution agreed but not yet implemented.

 Slow decay; solution agreed but for tyet implemented. Under repair or in fair to good repair, but no user identified; or under threat of vacancy with no obvious new user (applicable only to buildings capable of beneficial lise) use).
 - Repair scheme in progress and (where applicable) end use or user identified; or functionally redundant buildings with new use agreed but not yet implemented.

NOTE Last year's priority category is shown in brackets (otherwise, New Entry is noted).

ABBREVIATIONS

SITE NAME:	Bowl barrow 780	om NNE of Hampshire Gap, Grate	eley	
DESIGNATION:	Scheduled Monur	ment	LIST ENTRY NUMBER:	1014816
CONDITION:	Extensive significa	int problems	TREND:	Declining
PRINCIPAL VULNERABILITY:	Arable ploughing		NEW ENTRY?:	No
OWNER TYPE:	Private		CONTACT:	Alison McQuaid 01483 252048
SITE NAME:	Barrow cemetery	y 730m north of Hampshire Gap,	Grateley / Quarley	
DESIGNATION:	Scheduled Monur	ment	LIST ENTRY NUMBER:	1014817
CONDITION:	Extensive significa	int problems	TREND:	Declining
PRINCIPAL VULNERABILITY:	Arable ploughing		NEW ENTRY?:	No
OWNER TYPE:	Private, multiple o	owners	CONTACT:	Alison McQuaid 01483 252048
SITE NAME:	Andover-Redbrid	lge canal, Chalk Hill Lock, Horseb	ridge, Kings Sombo	orne
DESIGNATION:	Scheduled Monur	ment	LIST ENTRY NUMBER:	1001794
CONDITION:	Extensive significa	int problems	TREND:	Declining
PRINCIPAL VULNERABILITY:	Scrub/tree grown	th	NEW ENTRY?:	No
OWNER TYPE:	Private			Alison McQuaid 01483 252048
SITE NAME:	Bowl barrow 250	Om south of Martin's Clump, Over	· Wallop	
DESIGNATION:	Scheduled Monur	ment	LIST ENTRY NUMBER:	1013063
CONDITION:	Generally satisfactory but with significant localised problems		TREND:	Declining
PRINCIPAL VULNERABILITY:	Animal burrowing	g - extensive	NEW ENTRY?:	No
OWNER TYPE:	Government or agency		CONTACT:	Alison McQuaid 01483 252048
SITE NAME:	Flint mines, linear	r boundary and two bowl barrows	s at Martin's Clump	, Porton Down, Over Wallop
DESIGNATION:	Scheduled Monur	ment	LIST ENTRY NUMBER:	1017168
CONDITION:	Generally satisfac problems	tory but with significant localised	TREND:	Stable
PRINCIPAL VULNERABILITY:	Animal burrowing	g - moderate	NEW ENTRY?:	No
OWNER TYPE:	Government or a	gency	CONTACT:	Alison McQuaid 01483 252048
SITE NAME:	Long barrow and	adjoining bowl barrow, 250m sou	uth of Martin's Clun	np, Over Wallop
DESIGNATION:	Scheduled Monur	ment	LIST ENTRY NUMBER:	1015981
CONDITION:	Generally satisfac problems	tory but with significant localised	TREND:	Declining
PRINCIPAL VULNERABILITY:	Animal burrowing	g - extensive	NEW ENTRY?:	No
OWNER TYPE:	Government or a	gency	CONTACT:	Alison McQuaid 01483 252048
we The	SITE NAME:	Embley Park, Wellow	C19 and early C	20 woodland and shrub garden of late CI
	DESIGNATION:	Registered Park and Garden grade II, 8 LBs	the estate was di becoming a scho	home of Florence Nightingale. After WW ivided, the house and historic core ol. The school's updated Conservation
	CONDITION:	Extensive significant problems		n only addressed land within their dditional facilities have also been built. Th
11 11	VULNERABILITY:	High	wider park is divi	ided between multiple owners and suffers
	TREND:	Stable	incremental deve commissioned a	elopment pressures. Test Valley Council Heritage Impact Assessment for
	NEW ENTRY?:	No	development site	e allocations in the park in 2016. How to agement of the whole remains an issue.
	OWNER TYPE:	Mixed, multiple owners	co-ordinate man	agement of the whole remains all issue.
🖱 Historic England	OWNER TITE.	Tilxed, malapie owners		

- Immediate risk of further rapid deterioration or loss of fabric; no
- solution agreed. Immediate risk of further rapid deterioration or loss of fabric; solution agreed but not yet implemented.
- C Slow decay; no solution agreed.

1000215

LIST ENTRY NUMBER:

- D Slow decay; solution agreed but not yet implemented.

 E Under repair or in fair to good repair, but no user identified; or under threat of vacancy with no obvious new user (applicable only to buildings capable of beneficial use). use).
 - Repair scheme in progress and (where applicable) end use or user identified; or functionally redundant buildings with new use agreed but not yet implemented.

NOTE Last year's priority category is shown in brackets (otherwise, New Entry is noted).

Contact: Kay Richardson 01483 252000

WINCHESTER



Ruins of Merdon Castle, Hursley

DESIGNATION: Scheduled Monument

CONDITION: Poor

OCCUPANCY: N/A

PRIORITY CATEGORY: C (C)

Commercial company

Norman ringwork with a standing gatehouse surviving as core work. The gatehouse remains are overgrown and in need of consolidation. Discussions are being held with current owner to agree a project for the conservation and long term maintenance of the ruins.

© Historic England

© Historic England

© Historic England

LIST ENTRY NUMBER: 1019123

OWNER TYPE:

Contact: Clare Charlesworth 01483 252041



SITE NAME:

Church of St Matthew, Stockbridge Road, Weeke

DESIGNATION:

Listed Place of Worship grade II

CONDITION:

POOR

PRIORITY CATEGORY:

D (D)

OWNER TYPE:

Religious organisation

LIST ENTRY NUMBER:

1095338

Small church of medieval origins comprising nave, chancel, south porch and vestry. The main church has rendered walls, limestone quoins and tiled roofs with a weather boarded bell turret. The vestry has rubble stone walls and a slate roof. It is at risk due to defective roofs and rainwater disposal, and concerns over the structural supports to the bell turret and west balcony. A grant towards repair was offered by the Heritage Lottery Fund in 2015 and the repair works are expected to be completed in 2016

Contact: Robert Williams 01483 252042



SITE NAME:	Church of St Mary and All Saints, The Square, Droxford
DESIGNATION:	Listed Place of Worship grade I
CONDITION:	Poor
PRIORITY CATEGORY:	F (D)
OWNER TYPE:	Religious organisation
LIST ENTRY NUMBER:	1095540

Village church of Norman origins with aisles rebuilt in the C15 and west tower dated 1599. At risk due to defects to the tower, stonework at the east end of the church, rainwater disposal, roof tiling and internal roof structure. Grant aid towards has been repairs offered by the Heritage Lottery Fund and investigation stage was successfully completed. It is anticipated work will be completed in 2016.

Contact: Robert Williams 01483 252042



SITE NAME:

Church of the Holy Trinity, North Walls, Winchester

DESIGNATION:

Listed Place of Worship grade II*

CONDITION:

Poor

PRIORITY CATEGORY:

C (C)

OWNER TYPE:

Religious organisation

LIST ENTRY NUMBER:

1350718

Designed by Henry Woodyer 1853-1855. It has a continuous seven-bay clerestoried nave with north and south aisles and chancel and fleche with copper spire and lunettes. The walls are of flint with limestone blocks and limestone dressings. Vestry on southeast and enclosed porch on the west door dating from 1894. There are slipped and missing slates, the roof leaks and the rainwater goods do not function effectively, putting the church at risk.

Contact: Robert Williams 01483 252042

© F	Historio	: Engl	and

SITE NAME:	'Banjo type' native settlement, Itchen Valley		
DESIGNATION:	Scheduled Monument	LIST ENTRY NUMBER:	1001814
CONDITION:	Extensive significant problems	TREND:	Declining
PRINCIPAL VULNERABILITY:	Arable ploughing	NEW ENTRY?:	No
OWNER TYPE:	Private, multiple owners	CONTACT:	Alison McQuaid 01483 252048
OWNER TIPE:	Trivate, multiple owners	331171311	7 (130111 TeQuaid 01 103 2320 10
SITE NAME:	Roman villa and earlier prehistoric settlement 400n		
SITE NAME:	Roman villa and earlier prehistoric settlement 400n	n west of Lone Fari	m, Itchen, Itchen Valley
SITE NAME: DESIGNATION:	Roman villa and earlier prehistoric settlement 400n Scheduled Monument	n west of Lone Fari	m, Itchen, Itchen Valley

PRIORITY CATEGORIES

- A Immediate risk of further rapid deterioration or loss of fabric; no solution agreed.
- solution agreed.

 B Immediate risk of further rapid deterioration or loss of fabric; solution agreed but not yet implemented.
- C Slow decay; no solution agreed.
- Slow decay; solution agreed but F not yet implemented.

 F. Under repair or in fair to good.
- Under repair or in fair to good repair, but no user identified; or under threat of vacancy with no obvious new user (applicable only to buildings capable of beneficial use).
- Repair scheme in progress and (where applicable) end use or user identified; or functionally redundant buildings with new use agreed but not yet implemented.

NOTE
Last year's priority category is shown in brackets (otherwise, New Entry is noted).

ABBREVIATIONS CA Conservation Area LB Listed Building LPA Local Planning Authority NP National Park RPG Registered Park and Garden SM Scheduled Monument

JA Unitary Authority
WHS World Heritage Site

SITE NAME:	Norsebury Ring hillfort, Micheldever		
DESIGNATION:	Scheduled Monument	LIST ENTRY NUMBER:	1020317
CONDITION:	Extensive significant problems	TREND:	Declining
PRINCIPAL VULNERABILITY:	Arable ploughing	NEW ENTRY?:	No
OWNER TYPE:	Private	CONTACT:	Alison McQuaid 01483 252048
SITE NAME:	Long barrow and bowl barrow 440m nor	th west of Sanctuary Farm, V	Vonston
Designation:	Scheduled Monument	LIST ENTRY NUMBER:	1021109
CONDITION:	Extensive significant problems	TREND:	Declining
PRINCIPAL VULNERABILITY:	Arable ploughing	NEW ENTRY?:	No
OWNER TYPE:	Religious organisation	CONTACT:	Alison McQuaid 01483 252048
SITE NAME:	Compton Street		
DESIGNATION:	Conservation Area	NEW ENTRY?:	No
CONDITION:	Very bad	TREND:	Deteriorating
VULNERABILITY:	Medium	CONTACT:	Historic Environment Team (LPA) 01962 840222
SITE NAME:	Hursley		
DESIGNATION:	Conservation Area	NEW ENTRY?:	No
CONDITION:	Fair	TREND:	Deteriorating
VULNERABILITY:	Medium	CONTACT:	Historic Environment Team (LPA) 01962 840222
SITE NAME:	New Alresford		
DESIGNATION:	Conservation Area	NEW ENTRY?:	No
CONDITION:	At risk	TREND:	Improving
VULNERABILITY:	Unknown	CONTACT:	Historic Environment Team (LPA) 01962 840222
SITE NAME:	Southwick		
designation:	Conservation Area	NEW ENTRY?:	No
CONDITION:	At risk	TREND:	Deteriorating
VULNERABILITY:	Unknown	CONTACT:	Historic Environment Team (LPA) 01962 840222
SITE NAME:	Sparsholt		
DESIGNATION:	Conservation Area	NEW ENTRY?:	No
CONDITION:	At risk	TREND:	No significant change
VULNERABILITY:	Unknown	CONTACT:	Historic Environment Team (LPA) 01962 840222
SITE NAME:	Sutton Scotney		
DESIGNATION:	Conservation Area	NEW ENTRY?:	No
CONDITION:	At risk	TREND:	Deteriorating
VULNERABILITY:	Unknown	CONTACT:	Historic Environment Team (LPA)
TO EL TETO BLETT			01962 840222

- Immediate risk of further rapid deterioration or loss of fabric; no
- B Immediate risk of further rapid deterioration or loss of fabric; solution agreed but not yet implemented.

 C Slow decay; no solution agreed.

- D Slow decay; solution agreed but not yet implemented.

 E Under repair or in fair to good repair, but no user identified; or under threat of vacancy with no obvious new user (applicable only to buildings capable of beneficial use) use).
 - Repair scheme in progress and (where applicable) end use or user identified; or functionally redundant buildings with new use agreed but not yet implemented.

NOTE Last year's priority category is shown in brackets (otherwise, New Entry is noted).

ABBREVIATIONS

SITE NAME:	Wickham		
DESIGNATION:	Conservation Area	NEW ENTRY?:	No
CONDITION:	At risk	TREND:	Improving
VULNERABILITY:	Unknown	CONTACT:	Historic Environment Team (LPA) 01962 840222
SITE NAME:	Winchester		
DESIGNATION:	Conservation Area	NEW ENTRY?:	No
CONDITION:	At risk	TREND:	Deteriorating
VULNERABILITY:	Unknown	CONTACT:	Historic Environment Team (LPA) 01962 840222
SITE NAME:	Wonston		
DESIGNATION:	Conservation Area	NEW ENTRY?:	No
CONDITION:	At risk	TREND:	No significant change
VULNERABILITY:	Unknown	CONTACT:	Historic Environment Team (LPA) 01962 840222

HAMPSHIRE (OFF)



© Pascoe Archaeological Services

SITE NAME:	HMS Invincible, Horse and Dean Sand
DESIGNATION:	Protected Wreck Site
CONDITION:	Extensive significant problems
VULNERABILITY:	High
TREND:	Declining
PRIORITY CATEGORY:	B (B)
OWNER TYPE:	Government or agency

1000052

LIST ENTRY NUMBER:


LIST ENTRY NUMBER:

LIST ENTRY NUMBER:

Invincible was launched in 1744 as a third rate 74-gun French warship. Captured by the British at the first Battle of Finisterre in 1747, she was taken into the Royal Navy. In 1758 she ran aground on Horse Tail Sand, and eventually sank. The site remains at risk due to the continued exposure of unrecorded timbers and delicate small organic finds. Historic England are continuing to work with the licensed team led by Pascoe Archaeology Services to monitor and record the site as it is exposed and to recover high risk mobile artefacts before they are lost.

Contact: Alison James 01332 881663

ISLE OF WIGHT (UA)



© Historic England Archive

SITE NAME:	Northwood House, Ward Avenue, Cowes
DESIGNATION:	Listed Building grade II*, CA
CONDITION:	Fair
OCCUPANCY:	Part occupied/part in use
PRIORITY CATEGORY:	C (C)
OWNER TYPE:	Charity (heritage)

1223779

Large house, 1837, with spectacular interiors. The long-term future of this partly used building is unresolved and maintenance needs to be addressed in the short term. However, the Trustees of Northwood House have appointed a conservation architect and a package of repairs and improvements is being worked on to present to the Heritage Lottery Fund. The cost of full repair is very high. Further areas of the building have been brought back into use.

Contact: Marion Brinton 01483 252017

© Historic England

SITE NAME:	Hammerhead Crane, Thetis Road, West Cowes, Cowes
DESIGNATION:	Listed Building grade II*
CONDITION:	Poor
OCCUPANCY:	Vacant/not in use
PRIORITY CATEGORY:	A (A)
OWNER TYPE:	Private

1390949

Giant cantilever crane, also called 'hammerhead' crane, built 1911. One of a handful of this type of crane now surviving, and witness to a major local industry. Disused and surrounded by a potential development site. Historic England has been assisting the Local Authority with grant aid and technical advice. Essential holding repairs are on site under the auspices of an Urgent Works Notice. Historic England will continue to work closely with all stakeholders on the site to secure a full repair of the Crane.

Contact: Robert Williams 01483 252042

PRIORITY CATEGORIES

- A Immediate risk of further rapid deterioration or loss of fabric; no
- solution agreed.

 B Immediate risk of further rapid deterioration or loss of fabric; solution agreed but not yet implemented.
- C Slow decay; no solution agreed.
- Slow decay; solution agreed but F not yet implemented.
- E Under repair or in fair to good repair, but no user identified; or under threat of vacancy with no obvious new user (applicable only to buildings capable of beneficial use).
- Repair scheme in progress and (where applicable) end use or user identified; or functionally redundant buildings with new use agreed but not yet implemented.

Last year's priority category is shown in brackets (otherwise, New Entry is noted).

ABBREVIATIONS CA Conservation Area LB Listed Building LPA Local Planning Authority NP National Park RPG Registered Park and Garden SM Scheduled Monument UA Unitary Authority WHS World Heritage Site



© Historic England

SITE NAME: Norris Castle Farm, the Bailiff's House, Two Cottages and Kitchen Garden Wall, Newbarn Road, East Cowes

Listed Building grade I, RPG DESIGNATION: grade II

CONDITION: Very bad

OCCUPANCY: Vacant/not in use

PRIORITY CATEGORY: A (New entry)

OWNER TYPE: Commercial company

LIST ENTRY NUMBER: 1223182

Model Farm designed by James Wyatt around 1800. It includes farm buildings, Bailiff's house, cottages, walled garden and glass houses all contained within a rectangular plan surrounded by high castellated walls with corner towers. The walls are mainly built of rubble stonework with Welsh slate roofs to the buildings. At risk due to long-term lack of maintenance, leaking roofs, defective rainwater disposal and vegetation growth. Proposal for repair and re-use are awaited from the new owner.

Contact: Robert Williams 01483 252042



© Isle of Wight Council

SITE NAME: Norris Castle, Newbarn Road, East Cowes Listed Building grade I, RPG DESIGNATION: grade II CONDITION: Very bad OCCUPANCY: Vacant/not in use

PRIORITY CATEGORY: A(C)

OWNER TYPE: Commercial company

LIST ENTRY NUMBER: 1267468 Mock castle of 1799 by James Wyatt. on a spectacular site overlooking the Solent. Constructed with galletted stone facings to the walls and slate roofs behind parapets. At risk due to backlog of maintenance and deterioration of significant historic fabric including to roofs, walls, windows and interiors. Historic England working with representatives of the new owners to address repairs in both the short and long term.

Contact: Robert Williams 01483 252042



© Historic England

SITE NAME: Remains of Old Quarr Abbey, Fishbourne Park Road, Binstead, Fishbourne / Ryde Scheduled Monument and Listed DESIGNATION: Building grade II*, LB grade II CONDITION: OCCUPANCY: Part occupied/part in use

1012714 and 1234997

PRIORITY CATEGORY: F (F)

LIST ENTRY NUMBER:

OWNER TYPE: Religious organisation

Cistercian foundation of 1131. The upstanding remains are in an advanced state of decline due to neglect and vegetation growth. Historic England grant aided a photographic survey and a condition survey. The Heritage Lottery Fund grant aided repairs to the barn, some structures and walling as part of a wider project. Further repairs are necessary to remove the remains from the Heritage at Risk Register.



Contact: Robert Williams 01483 252042



SITE NAME:	Yaverland Battery, Sandown, Sandown
DESIGNATION:	Scheduled Monument
CONDITION:	Poor
OCCUPANCY:	N/A
PRIORITY CATEGORY:	C (C)
OWNER TYPE:	Commercial company

CONDITION:

OCCUPANCY:

OWNER TYPE:

PRIORITY CATEGORY:

LIST ENTRY NUMBER:

Royal Commission coastal battery completed in 1864 with later alterations. Mainly built of red brick with stone dressings. At risk due to vegetation growth and partial collapse of carnot wall. The owners of the site are in receivership and the site is for sale.



© Historic England

© Historic England

ommercial company LIST ENTRY NUMBER: 1021443 SITE NAME: Bouldnor Battery, Shalfleet DESIGNATION: Scheduled Monument

Very bad

A(A)

1010011

Vacant/not in use

Government or agency

Battery built in 1938 situated on west coast of the Isle of Wight. Buried components no longer accessible but survive. Standing structure in need of structural repairs to roof and walls. Works to temporarily prop the roofs is ongoing whilst a plan for long term conservation is developed.

Contact: Alison McQuaid 01483 252048

PRIORITY CATEGORIES

- Immediate risk of further rapid deterioration or loss of fabric; no
- solution agreed. Immediate risk of further rapid deterioration or loss of fabric: solution agreed but not yet implemented.
- Slow decay; no solution agreed.
- Slow decay; solution agreed but not yet implemented.
- Under repair or in fair to good repair, but no user identified; or under threat of vacancy with no obvious new user (applicable only to buildings capable of beneficial
- Repair scheme in progress and (where applicable) end use or user identified; or functionally redundant buildings with new use agreed but not yet implemented.

Last year's priority category is shown in brackets (otherwise. New Entry is noted).

ABBREVIATIONS

Conservation Area Listed Building Local Planning Authority National Park I PA ΝP Registered Park and Garden Scheduled Monument RPG Unitary Authority World Heritage Site

LIST ENTRY NUMBER:

LIST ENTRY NUMBER:



© Historic England

© Historic England

SITE NAME:	Church of St Mary, Church Road, Cowes
DESIGNATION:	Listed Place of Worship grade II*, CA
CONDITION:	Poor
PRIORITY CATEGORY:	C (C)
OWNER TYPE:	Religious organisation

1222748

Large town church adjacent to Northwood Park. The west tower was designed by John Nash in 1816 and the rest of the church was rebuilt in 1867. Built of stone with banded slate roof. Historic England/Heritage Lottery Fund Grantaided repairs to tower and north roof slopes have taken place but south aisle poor and leaking. Further repairs need to take place and an application has been submitted to the Listed Places of Worship Roof Repair Fund for grant aid.

Contact: Robert Williams 01483 252042



SITE NAME:	Church of St James, East Cowes
DESIGNATION:	Listed Place of Worship grade II
CONDITION:	Poor
PRIORITY CATEGORY:	C (C)
OWNER TYPE:	Religious organisation
LIST ENTRY NUMBER:	1222746

A C19 church by local Isle of Wight architect T Hellyer. Constructed in Romanesque style of stone rubble with slated roof. Incorporates tower of earlier 1830s church by John Nash. Nash is buried in the church yard. There are structural problems with the north vestry and areas of damp are visible within the church. Some repairs to south elevation were undertaken in 2015 but further works to stonework and glazing are required.

Contact: Robert Williams 01483 252042



© Historic England

SITE NAME:	Church of All Saints, Church Hill, Godshill
DESIGNATION:	Listed Place of Worship grade I, CA
CONDITION:	Poor
PRIORITY CATEGORY:	C (C)
OWNER TYPE:	Religious organisation

1209229

Large village church, picturesquely sited on a hill top. Mainly dating from the C14 with an unusual plan of double nave and arcade continuous to chancel. Early C16 south transept with crucifixion wall painting of similar date. Outstanding set of monuments. Historic England/Heritage Lottery Fund grant-aided repairs to rainwater goods, drainage and south west corner, including west window to south nave, have been successfully completed. Further repairs may be required to the stonework.

Contact: Robert Williams 01483 252042



© Historic England

SITE NAME:	Church of St Thomas, St Thomas's Square, Newport
DESIGNATION:	Listed Place of Worship grade I, CA
CONDITION:	Poor
PRIORITY CATEGORY:	C (D)
OWNER TYPE:	Religious organisation
LIST ENTRY NUMBER:	1034494

Large town church standing in central square. It was rebuilt on the site of an earlier church in 1854-6 by the architect SW Dawkes. The walls are mainly local and re-used stone rubble with Caen stone dressings and Welsh slate roofs. Previous Historic England/Heritage Lottery Fund grantaided repairs to the stonework, windows and roofs to the lady chapel and north aisle and upper tower stonework. Successful application to the Heritage Lottery Fund for repairs to the stonework, windows and roofs of the chancel, vestry and south chapel. However further phases of repair will be necessary.

Contact: Robert Williams 01483 252042



© Historic England

SITE NAME:	St John the Baptist Church, Church Street, Niton, Niton and Whitwell
DESIGNATION:	Listed Place of Worship grade II*
CONDITION:	Poor
PRIORITY CATEGORY:	F (D)
OWNER TYPE:	Religious organisation
LIST ENTRY NUMBER:	1209258

Village church of medieval origins. Built of local sandstone with plain clay tiled outer roof slopes and slate covered inner slopes. Small west tower with castellated parapet and short spire. Decayed stonework and pointing, including to spire, allowing water penetration. Slipped and missing tiles and slates to roofs. Defective windows and rainwater disposal to east and west elevations of south aisle. Grant aid towards repairs offered in 2015 by the Heritage Lottery Fund and works should be completed by the end of 2016.

Contact: Robert Williams 01483 252042

PRIORITY CATEGORIES

- Immediate risk of further rapid deterioration or loss of fabric; no
- solution agreed. Immediate risk of further rapid deterioration or loss of fabric: solution agreed but not yet implemented.
- Slow decay; no solution agreed.
- Under repair or in fair to good repair, but no user identified; or under threat of vacancy with no obvious new user (applicable only to buildings capable of beneficial
- Repair scheme in progress and (where applicable) end use or user identified; or functionally redundant buildings with new use agreed but not yet implemented.

Last year's priority category is shown in brackets (otherwise, New Entry is noted).

ABBREVIATIONS Conservation Area Listed Building Local Planning Authority National Park I PA ΝP Registered Park and Garden Scheduled Monument RPG Unitary Authority World Heritage Site



© Historic England

© Historic England

© Historic England

© Historic England

SITE NAME:	Holy Trinity Church, Dover Street, Ryde
DESIGNATION:	Listed Place of Worship grade II, CA
CONDITION:	Very bad
PRIORITY CATEGORY:	C (C)
OWNER TYPE:	Religious organisation

1234634

Large town church with prominent tower and spire, designed 1841 by Thomas Hellyer. At risk due to leaking rainwater goods, decaying stonework, water penetration and timber decay, including to the transept floors. Closed as a parish church in January 2014 but remains in Church of England ownership, and is being used for new forms of worship and by the local community.

Contact: Robert Williams 01483 252042



LIST ENTRY NUMBER

LIST ENTRY NUMBER:

SITE NAME:	St Mary's Roman Catholic Church, High Street, Ryde
DESIGNATION:	Listed Place of Worship grade II, CA
CONDITION:	Poor
PRIORITY CATEGORY:	C (C)
OWNER TYPE:	Religious organisation

1216915

Town centre church on compact site designed by Joseph Hansom in the Gothic style. It was mainly built 1846-8 of rubble limestone with unusual angular pantile roofs. At risk due to defective roofs including south valley gutter leading to internal water damage. Listed Places of Worship Roof Repair Fund grant offered 2016.

Contact: Robert Williams 01483 252042



SITE NAME:	Church of St John, Carter Street, Sandown
DESIGNATION:	Listed Place of Worship grade II
CONDITION:	Poor
PRIORITY CATEGORY:	C (C)
OWNER TYPE:	Religious organisation
LIST ENTRY NUMBER:	1034282

A Victorian church in the Early English style; by the architect CL Luck. Walls of soft local stone, roof has concrete tiles. Nave and chancel, south aisle with south porch. Shingled spirelet. The main problem is the eroding stonework but also the roof over the clergy vestry leaks and there has been a partial collapse of the ceiling. The church's architect is investigating this.

Contact: Robert Williams 01483 252042



SITE NAME:	Church of St Saviour's on the Cliff, Queen's Road, Shanklin
DESIGNATION:	Listed Place of Worship grade II
CONDITION:	Poor
PRIORITY CATEGORY:	C (C)
OWNER TYPE:	Religious organisation
LIST ENTRY NUMBER:	1212831

Victorian church by Thomas Hellyer in the Early English style. Built of soft local limestone with tiled roof. The principal problem is the condition of the stonework which is spalled badly all over. The church is in a coastal location. The windows at the west end are very fragile and are protected with Perspex to prevent them from being blown

Contact: Robert Williams 01483 252042

© Historic England

SITE NAME:	Church of St Paul's, Regent Street, Shanklin
DESIGNATION:	Listed Place of Worship grade II
CONDITION:	Very bad
PRIORITY CATEGORY:	C (D)
OWNER TYPE:	Religious organisation
LIST ENTRY NUMBER:	1212881

Town centre church designed by CL Luck 1875-90, with west porch added 1911. Built of local greensand stone with tiles roofs and slender tower with timber framed top storey and shingled roof. At risk due to timber decay to top of tower, decaying stonework, bulging window glazing, and slipped and missing shingles. Phase one repairs to the main roofs, rainwater goods and high level stonework were successfully completed in 2016 with the help of a grant from Historic England/Heritage Lottery Fund. Further phases of repair are required.

Contact: Robert Williams 01483 252042

PRIORITY CATEGORIES

- Immediate risk of further rapid deterioration or loss of fabric; no
- solution agreed. Immediate risk of further rapid deterioration or loss of fabric; solution agreed but not yet implemented.
- Slow decay; no solution agreed.
- Under repair or in fair to good repair, but no user identified; or under threat of vacancy with no obvious new user (applicable only to buildings capable of beneficial
- Repair scheme in progress and (where applicable) end use or user identified; or functionally redundant buildings with new use agreed but not yet implemented.

Last year's priority category is shown in brackets (otherwise. New Entry is noted).

ABBREVIATIONS Conservation Area Listed Building Local Planning Authority National Park I PA ΝP Registered Park and Garden Scheduled Monument RPG

Unitary Authority World Heritage Site



© Historic England

SITE NAME:	St Boniface (Old Church), Bonchurch, Ventnor
DESIGNATION:	Listed Place of Worship grade II*, CA
CONDITION:	Poor
PRIORITY CATEGORY:	C (C)
OWNER TYPE:	Religious organisation

1224516

Small church of Norman origin with nave, chancel and south porch. Romanesque wall paintings to south wall of nave. At risk due to structural cracking to chancel, decaying stonework and defective rainwater goods and drainage. The congregation has applied for permission to undertake

Contact: Robert Williams 01483 252042

	SITE NAME:	Holy Trinity Church, Trinity Road, Ventnor
ě	DESIGNATION:	Listed Place of Worship grade II*, CA
Ši.	CONDITION:	Poor
Č	PRIORITY CATEGORY:	C (C)
M	OWNER TYPE:	Religious organisation
200	LICT ENITDY NILIMBED.	1242224

LIST ENTRY NUMBER:

Victorian church in the Early English style by the architect CE Giles. Nave, aisles and chancel with slender tower and spire at the south east corner. Built of soft local stone with concrete tiles on the roof. The main problem is the soft stone work which continues to decay. Some repairs have been carried out to the tower.

© Historic England

Contact: Robert Williams 01483 252042 LIST ENTRY NUMBER: 1343326

SITE NAME:	Medieval settlement 100m south east and 350m north east of East As and Ashey			hey Manor Farm, Brading / Havenstreet	
DESIGNATION:	Scheduled Mon	ument	LIST ENTRY NUMBER:	1015622	
CONDITION:	Generally unsat problems	isfactory with major localised	TREND:	Declining	
PRINCIPAL VULNERABILITY:	Scrub/tree grov	wth	NEW ENTRY?:	No	
OWNER TYPE:	Private	Private		Alison McQuaid 01483 252048	
SITE NAME:	Two bowl barr	ows 180m WNW of Puck House	, Fishbourne		
DESIGNATION:	Scheduled Mon	Scheduled Monument		1012715	
CONDITION:	Extensive significant problems		TREND:	Declining	
PRINCIPAL VULNERABILITY:	Arable ploughing		NEW ENTRY?:	No	
OWNER TYPE:	Private		CONTACT:	Alison McQuaid 01483 252048	
	SITE NAME:	Swainston, Calbourne	Mid-late C18 wo	podland pleasure grounds, set in parkland,	
	DESIGNATION:	Registered Park and Garden grade II, 3 LBs	earlier fishponds	avenues, pools and a stream incorporating. The reconstructed house and refurbished an hotel, but some key features lie in the	
	CONDITION:	Generally unsatisfactory with major localised problems	remainder of the parkland has bee	remainder of the estate and in private ownership where parkland has been converted to arable land, and light industrial use or multiple access is affecting the condition	
	VULNERABILITY:	High	The southern po	ortion of the estate, including a temple, is	
	TREND:	Declining	separated from t to a funding mec	the core by a road. A joint approach allied hanism such as a parkland plan could assist	
	NEW ENTRY?:	No	here.	, , ,	

Mixed, multiple owners

1000930

PRIORITY CATEGORIES

© Historic England

- Immediate risk of further rapid deterioration or loss of fabric; no
- solution agreed. Immediate risk of further rapid deterioration or loss of fabric; solution agreed but not yet implemented.
- C Slow decay; no solution agreed.
- Slow decay; solution agreed but F not yet implemented.

OWNER TYPE:

LIST ENTRY NUMBER:

- Under repair or in fair to good repair, but no user identified; or under threat of vacancy with no obvious new user (applicable only to buildings capable of beneficial
- Repair scheme in progress and (where applicable) end use or user identified; or functionally redundant buildings with new use agreed but not yet implemented.

Last year's priority category is shown in brackets (otherwise, New Entry is noted).

Contact: Kay Richardson 01483 252000

ABBREVIATIONS

Conservation Area Listed Building Local Planning Authority National Park LPA ΝP RPG Registered Park and Garden Scheduled Monument Unitary Authority World Heritage Site

LIST ENTRY NUMBER:



© Historic England

SITE NAME:	Norris Castle, East Cowes
DESIGNATION:	Registered Park and Garden grade II, 4 LBs
CONDITION:	Generally unsatisfactory with major localised problems
VULNERABILITY:	High
TREND:	Declining
NEW ENTRY?:	Yes
OWNER TYPE:	Commercial company

1000927

Norris is a remarkable survival of a romantic marine villa with model farm, designed in 1799 by James Wyatt for Lord Henry Seymour. Predominately a designed landscape that combines the parkland and agricultural uses in a single romantic landscape under picturesque principles, its creation was part of the early villa development on this coast. A recent history of benign decay has allowed the Norris estate, its artefacts, and legibility of its historic designed landscape to survive intact. Becoming vacant and sold in 2015, major development proposals are now being proposed by the new owners.

Contact: Kay Richardson 01483 252000

SITE NAME:	Brading		
DESIGNATION:	Conservation Area, 51 LBs	NEW ENTRY?:	No
CONDITION:	Fair	TREND:	Deteriorating
VULNERABILITY:	Medium	CONTACT:	Oliver Boulter (LPA) 01983 823552
SITE NAME:	Carisbrooke, Newport		
DESIGNATION:	Conservation Area, 36 LBs, 3 SMs	NEW ENTRY?:	No
CONDITION:	Poor	TREND:	Deteriorating
VULNERABILITY:	Medium	CONTACT:	Oliver Boulter (LPA) 01983 823552
SITE NAME:	Cowes		
DESIGNATION:	Conservation Area, 72 LBs	NEW ENTRY?:	No
CONDITION:	Poor	TREND:	Deteriorating
VULNERABILITY:	Medium	CONTACT:	Oliver Boulter (LPA) 01983 823552
SITE NAME:	Godshill		
DESIGNATION:	Conservation Area, 35 LBs	NEW ENTRY?:	No
CONDITION:	Fair	TREND:	Deteriorating
VULNERABILITY:	Medium	CONTACT:	Oliver Boulter (LPA) 01983 823552
SITE NAME:	Newport		
DESIGNATION:	Conservation Area, 192 LBs	NEW ENTRY?:	No
CONDITION:	Poor	TREND:	Deteriorating
VULNERABILITY:	Medium	CONTACT:	Oliver Boulter (LPA) 01983 823552

KENT

ASHFORD



© Historic England

SITE NAME: No. 2 Palace Cottages and the remains of the gatehouse, Market Place, Charing DESIGNATION: Listed Building grade I, SM, CA CONDITION: Poor OCCUPANCY: Vacant/not in use PRIORITY CATEGORY: F (F)

OWNER TYPE: Charity (heritage)

LIST ENTRY NUMBER: 1070757 Remains of gatehouse to former manor house of Archbishop of Canterbury and adjoining cottage built within the gatehouse range of the C14. The ruins require repair and the cottage is under repair, but future options for the whole site are under discussion with owners.

Contact: David John 01483 252036

PRIORITY CATEGORIES

- Immediate risk of further rapid deterioration or loss of fabric; no
- solution agreed. Immediate risk of further rapid deterioration or loss of fabric; solution agreed but not yet implemented.
- C Slow decay; no solution agreed.
- Slow decay; solution agreed but F not yet implemented.
- Under repair or in fair to good repair, but no user identified; or under threat of vacancy with no obvious new user (applicable only to buildings capable of beneficial
- Repair scheme in progress and (where applicable) end use or user identified; or functionally redundant buildings with new use agreed but not yet implemented.

Last year's priority category is shown in brackets (otherwise, New Entry is noted).

ABBREVIATIONS

Conservation Area Listed Building Local Planning Authority National Park I PA ΝP RPG Registered Park and Garden Scheduled Monument Unitary Authority World Heritage Site



© Historic England

SITE NAME:	Palace Farmhouse, Market Place, Charing
DESIGNATION:	Listed Building grade I, SM, CA
CONDITION:	Poor
OCCUPANCY:	Part occupied/part in use
PRIORITY CATEGORY:	C (C)
OWNER TYPE:	Private

1070756

LIST ENTRY NUMBER:

SITE NAME:

The present farmhouse forms part of the north range of the former manor house of the Archbishops of Canterbury and includes part of the former chapel. Top floor is inaccessible and unoccupied. An options appraisal for the whole site has been carried out by Ashford Borough Council with funding from Historic England.

Contact: David John 01483 252036

© Historic England

SITE NAME:	Remains of Archbishops Palace, Market Place, Charing
DESIGNATION:	Scheduled Monument and Listed Buildings - 2 grade I; I grade II, 2 LBs, CA
CONDITION:	Very bad
OCCUPANCY:	Part occupied/part in use
PRIORITY CATEGORY:	A (A)
OWNER TYPE:	Private

converted from remains includes barn (east range of palace courtyard) and outhouse (west range). The outhouse requires substantial maintenance repairs. Grant aided emergency repairs to north end of barn due to be carried out in 2016. An options appraisal for the whole site has been carried out by Ashford Borough Council with funding from Historic England.

Remains of palace built in C13 and C14. Farm complex

1011028 and 1185861; Contact: David John 01483 252036 LIST ENTRY NUMBER: 1186008; 1362627



© Historic England

SITE NAME:	Ruins of Church of St Mary, Pluckley Road, Little Chart
DESIGNATION:	Scheduled Monument and Listed Building grade II
CONDITION:	Poor
OCCUPANCY:	N/A
PRIORITY CATEGORY:	C (C)
OWNER TYPE:	Local authority

War damaged church, circa 1500, now ruinous with tower still standing. High level stonework requires inspection, and the considerable growth of ivy needs controlling. Grounds well maintained and accessible.



© Historic England

DESIGNATION:	Building grade II
CONDITION:	Poor
OCCUPANCY:	N/A
PRIORITY CATEGORY:	C (C)
OWNER TYPE:	Local authority
LIST ENTRY NUMBER:	1004208 and 1329709

Late medieval threshing harn

Contact: David John 01483 252036

51.2.1.4.1.2.	Mersham Manor, Church Road, Mersham
DESIGNATION:	Listed Building grade II*
CONDITION:	Poor
OCCUPANCY:	Vacant/not in use
PRIORITY CATEGORY:	C (New entry)
OWNER TYPE:	Commercial company
	1000.407

A fine late medieval barn that has for some time been suffering from water ingress and structural movement. All its roof tiles have been removed without Listed Building Consent and although they have been replaced with protective sheeting, this does not cover the whole roof so there is now more water ingress and accelerating deterioration of historic fabric. Historic England hopes to work with the Local Authority and owners to resolve the issues.

LIST ENTRY NUMBER: Contact: Tom Foxall 01483 252035 1233497



© Historic England

SITE NAME:	Church of St Nicholas, The Street, Pluckley
DESIGNATION:	Listed Place of Worship grade I, CA
CONDITION:	Poor
PRIORITY CATEGORY:	D (New entry)
OWNER TYPE:	Religious organisation
LIST ENTRY NUMBER:	1362688

Chancel, south chapel, nave with south aisle, south Parvis porch and west tower with broached shingled spire. The chancel, nave and tower are CI4; the south or Dering chapel, the south aisle and porch C15. Stone repairs required to south aisle and porch, Dering chapel and tower. Heritage Lottery Fund has offered a Development Stage grant to establish the cost of repairs.

Contact: David John 01483 252036

PRIORITY CATEGORIES

- Immediate risk of further rapid deterioration or loss of fabric; no
- solution agreed. Immediate risk of further rapid deterioration or loss of fabric: solution agreed but not yet implemented.
- Slow decay; no solution agreed.
- Slow decay; solution agreed but F not yet implemented.
- Under repair or in fair to good repair, but no user identified; or under threat of vacancy with no obvious new user (applicable only to buildings capable of beneficial
- Repair scheme in progress and (where applicable) end use or user identified; or functionally redundant buildings with new use agreed but not yet implemented.

Last year's priority category is shown in brackets (otherwise. New Entry is noted).

ABBREVIATIONS Conservation Area Listed Building Local Planning Authority National Park I PA ΝP Registered Park and Garden Scheduled Monument RPG Unitary Authority World Heritage Site

SITE NAME:	Castle Toll Saxon burgh and medieval fort, Newenden		
DESIGNATION:	Scheduled Monument	LIST ENTRY NUMBER:	1013041
CONDITION:	Extensive significant problems	TREND:	Declining
PRINCIPAL VULNERABILITY:	Arable ploughing	NEW ENTRY?:	No
OWNER TYPE:	Private	CONTACT:	Alison McQuaid 01483 252048

CANTERBURY



© Historic England

SITE NAME:	Greyfriars Monastery, Stour Street, Canterbury
DESIGNATION:	Scheduled Monument and Listed Building grade I, 2 LBs, CA
CONDITION:	Very bad
OCCUPANCY:	N/A
PRIORITY CATEGORY:	A (A)
OWNER TYPE:	Other not for profit group

LIST ENTRY NUMBER: 1005195 and 1242684 Contact: David John 01483 252036



© Historic England

SITE NAME:	Monuments in the precinct of Canterbury Cathedral, The Precinct, Canterbury
DESIGNATION:	Scheduled Monument and Listed Buildings - 2 grade I; I grade II*, 22 LBs, CA, WHS
CONDITION:	Very bad
OCCUPANCY:	N/A
PRIORITY CATEGORY:	B (B)
OWNER TYPE:	Religious organisation

1004195 and 1253715; Contact: David John 01483 252036 LIST ENTRY NUMBER 1085082; 1085079



© Historic England

SITE NAME:	Dovecote at Burnt House Farm, Chartham
DESIGNATION:	Scheduled Monument, LB grade II, CA
CONDITION:	Poor
OCCUPANCY:	Vacant/not in use
PRIORITY CATEGORY:	B (B)
OWNER TYPE:	Private

LIST ENTRY NUMBER: 1018874 Contact: David John 01483 252036



© Historic England

SITE NAME:	Horton Manor Chapel, Horton, Chartham
DESIGNATION:	Scheduled Monument and Listed Building grade II
CONDITION:	Poor
OCCUPANCY:	N/A
PRIORITY CATEGORY:	F(D)
OWNER TYPE:	Private
LIST ENTRY NUMBER:	1005150 and 1085714

Contact: Tom Foxall 01483 252035

PRIORITY CATEGORIES

- Immediate risk of further rapid deterioration or loss of fabric; no
- solution agreed. Immediate risk of further rapid deterioration or loss of fabric; solution agreed but not yet implemented.
- C Slow decay; no solution agreed.
- Under repair or in fair to good repair, but no user identified; or under threat of vacancy with no obvious new user (applicable only to buildings capable of beneficial
- Repair scheme in progress and (where applicable) end use or user identified; or functionally redundant buildings with new use agreed but not yet implemented.

Last year's priority category is shown in brackets (otherwise, New Entry is noted).

ABBREVIATIONS

Boundary walls from Tudor house built on site of the friary and one part of the friary church. Friary built in 1267. At risk from deterioration and development pressures.

Very important medieval ruinous structures of Christchurch Priory, which have suffered from years of decline. Major backlog of repairs; work has started with Historic England grant to Llanfrancs dormitory and the city

Cleverly designed dovecote of three storeys built into a slope and dated to C18. Pigs kept on ground floor providing heating for poultry on middle floor and doves on third floor. In need of repair. New owner plans to undertake repairs as part of proposals for future low key use. Repairs carried out recently to the roof and doors. Further repairs required to the flooring and other features.

Two cell C14 chapel, now roofless. Located on a farm. Planning Permission for residential conversion and Scheduled Monument Consent for a first phase of conversion works have been granted and are in progress.

wall. Slow progress is being made.

Conservation Area Listed Building Local Planning Authority National Park I PA ΝP RPG Registered Park and Garden Scheduled Monument UA Unitary Authority
WHS World Heritage Site

LIST ENTRY NUMBER:

LIST ENTRY NUMBER:

LIST ENTRY NUMBER:



© Historic England Archive

SITE NAME:	Barn at Hardres Court, Upper Hardres
DESIGNATION:	Listed Building grade II*, CA
CONDITION:	Poor
OCCUPANCY:	Vacant/not in use
PRIORITY CATEGORY:	C (C)
OWNER TYPE:	Private

1085505

Late CI5 to early CI6 aisled timber barn. Damaged by fire in 1993. It would suit a variety of different forms of re-use which retain its characteristic open volume and leave exposed its impressive structural timbers.

Contact: Liz Pollard 01483 252071

© Historic England

Church of St Bartholomew, King Edward Avenue, Herne Bay
isted Place of Worship grade II
Poor
C (C)
Religious organisation

1084977

Early C20 church in an inventive Gothic style built to serve expanding population. Substantial, solid church with yellow brick and terracotta detailing. Has some defective tiling especially to the south aisle roof and generally poor condition of guttering and downpipes around the building. There is evidence of water ingress with blown plaster to south aisle at high level and within chancel at north east corner. Deterioration of external brick work particularly on north side. South porch showing further signs of water ingress.

Contact: David John 01483 252036



© Historic England

SITE NAME:	Church of St Mary, Patrixbourne Road, Bekesbourne-with-Patrixbourne	
DESIGNATION:	Listed Place of Worship grade I, CA	
CONDITION:	Poor	
PRIORITY CATEGORY:	A (A)	
OWNER TYPE:	Religious organisation	

1336572

A fine Norman church with rare wheel window to the chancel and elaborately carved doorways on the south side. The church is suffering from the absence of rainwater goods to some roofs, cracked and disconnected rainwater goods discharging into blocked gullies and slipped roof tiles, all of which are contributing to deterioration of decorative stonework, water ingress and internal damp, including around significant monuments.

Contact: David John 01483 252036



© Historic England

SITE NAME:	Church of St Mary the Virgin, Church Lane, Chislet
DESIGNATION:	Listed Place of Worship grade I, CA
CONDITION:	Poor
PRIORITY CATEGORY:	C (C)
OWNER TYPE:	Religious organisation
LIST ENTRY NUMBER:	1085653

Rural church with Norman nave and tower and later C13 chancel and aisles. Cement render on both north and south sides is defective and coming away. Coursed rubble walls contain loose material particularly on south side and deterioration of quoins to south side of tower. Substantial ivy coverage to east end. Hoppers need unblocking and some guttering on north side is failing. The building has been the victim of heritage crime.

Contact: David John 01483 252036



© Historic England

SITE NAME:	Parish Church of St Martin, Herne Street, Herne, Herne and Broomfield
DESIGNATION:	Listed Place of Worship grade I, CA
CONDITION:	Very bad
PRIORITY CATEGORY:	D (A)
OWNER TYPE:	Religious organisation
LIST ENTRY NUMBER:	1084972

A large and very fine church, predominantly of the C14, but with substantial C19 restoration, with good monuments and medieval furnishings and brasses. The church is suffering from severely deteriorating stonework at the west end and low-level damp throughout. Tiles have slipped and rainwater goods are blocked and leaking. A Heritage Lottery Fund grant was offered in 2015 to carry out repairs. The building has been the victim of heritage crime.

Contact: David John 01483 252036

PRIORITY CATEGORIES

- A Immediate risk of further rapid deterioration or loss of fabric; no solution agreed.
- solution agreed.

 B Immediate risk of further rapid deterioration or loss of fabric; solution agreed but not yet implemented.
- C Slow decay; no solution agreed.
- D Slow decay; solution agreed but F not yet implemented.
- E Under repair or in fair to good repair, but no user identified; or under threat of vacancy with no obvious new user (applicable only to buildings capable of beneficial use).
- Repair scheme in progress and (where applicable) end use or user identified; or functionally redundant buildings with new use agreed but not yet implemented.

NOTE Last year's priority category is shown in brackets (otherwise, New Entry is noted).

ABBREVIATIONS CA Conservation Area LB Listed Building LPA Local Planning Authority NP National Park RPG Registered Park and Garden SM Scheduled Monument UA Unitary Authority WHS World Heritage Site



SITE NAME:	Church of St Margaret, The Street, Womenswold		
DESIGNATION:	Listed Place of Worship grade I, CA		
CONDITION:	Poor		
PRIORITY CATEGORY:	F (F)		
OWNER TYPE:	Religious organisation		

Medieval country church with later alterations. High level masonry repairs and roof repairs required to the tower. The congregation has made a successful application to the Heritage Lottery Fund for a grant to take forward a repair project, which is being developed.

© Historic England

LIST ENTRY NUMBER: 1085468 Contact: David John 01483 252036

SITE NAME:	Enclosures west of Woodlands, Adisham		
DESIGNATION:	Scheduled Monument, part in CA	LIST ENTRY NUMBER:	1004191
CONDITION:	Extensive significant problems	TREND:	Declining
PRINCIPAL VULNERABILITY:	Arable ploughing	NEW ENTRY?:	No
OWNER TYPE:	Private	CONTACT:	Alison McQuaid 01483 252048

DARTFORD



SITE NAME: Church of the Holy Trinity, High Street, Dartford Listed Place of Worship grade I, DESIGNATION: CONDITION: Poor PRIORITY CATEGORY: D (C) OWNER TYPE: Religious organisation LIST ENTRY NUMBER: 1086029

Parish church consists of nave with aisles, chancel, north and south chapels and tower. Lower portion of tower is Norman and the upper part is C15. The west corner of the south aisle of the nave was cut off in 1972 to widen the High Street. Externally the building is in poor condition and with some vegetation growing in the guttering on north of tower at high level and some robbing of stone at street level. Development Stage Heritage Lottery Fund grant awarded for stone and roof repairs in 2015. The building has been a victim of heritage crime.

Contact: David John 01483 252036

© Historic England

SITE NAME: Roman enclosure south east of Vagniacae, Southfleet			
DESIGNATION:	Scheduled Monument	LIST ENTRY NUMBER:	1004226
CONDITION:	Extensive significant problems	TREND:	Declining
PRINCIPAL VULNERABILITY:	Arable ploughing	NEW ENTRY?:	No
OWNER TYPE:	Private	CONTACT:	Alison McQuaid 01483 252048
SITE NAME:	Springhead Roman site, Southfleet		
DESIGNATION:	Scheduled Monument	LIST ENTRY NUMBER:	1005140
CONDITION:	Extensive significant problems	TREND:	Declining
PRINCIPAL VULNERABILITY:	Arable ploughing	NEW ENTRY?:	No
OWNER TYPE:	Private, multiple owners	CONTACT:	Alison McQuaid 01483 252048
SITE NAME:	TE NAME: Palaeolithic sites near Baker's Hole, Swanscombe and Greenhithe		
DESIGNATION:	Scheduled Monument	LIST ENTRY NUMBER:	1003557
CONDITION:	Generally unsatisfactory with major localised problems	TREND:	Declining
PRINCIPAL VULNERABILITY:	Scrub/tree growth	NEW ENTRY?:	No
OWNER TYPE:	Commercial company	CONTACT:	Alison McQuaid 01483 252048

PRIORITY CATEGORIES

- Immediate risk of further rapid deterioration or loss of fabric; no
- solution agreed. Immediate risk of further rapid deterioration or loss of fabric; solution agreed but not yet implemented.
- C Slow decay; no solution agreed.
- Slow decay; solution agreed but F not yet implemented.
- Under repair or in fair to good repair, but no user identified; or under threat of vacancy with no obvious new user (applicable only to buildings capable of beneficial
- Repair scheme in progress and (where applicable) end use or user identified; or functionally redundant buildings with new use agreed but not yet implemented.

Last year's priority category is shown in brackets (otherwise, New Entry is noted).

ABBREVIATIONS I PA

Conservation Area Listed Building Local Planning Authority National Park ΝP RPG Registered Park and Garden Scheduled Monument UA Unitary Authority
WHS World Heritage Site

DOVER



© Historic England

SITE NAME: The Western Heights fortifications, Dover

Scheduled Monument and Listed DESIGNATION: Buildings - 2 grade II, part in CA

CONDITION:

OCCUPANCY: Part occupied/part in use

PRIORITY CATEGORY: C (C)

LIST ENTRY NUMBER:

OWNER TYPE: Mixed, multiple owners

LIST ENTRY NUMBER: 1020298 and 1375598; 1375599 A multi-phase, post-medieval fortification, with extant structures largely dating from the Royal Commission period of military construction. Site is at risk because of a lack of joined up management leading to lapsed maintenance and issues with funding. A masterplan has been agreed and actions arising from this are being taken forward.

Contact: Peter Kendall 01483 252038

	8.7
The state of the s	-
cooperate	
	100

© Ministry of Defence

SITE NAME: Fort Burgoyne, Connaught Barracks, Guston / Dover DESIGNATION: Scheduled Monument CONDITION: Fair OCCUPANCY: Vacant/not in use PRIORITY CATEGORY: C (C)

OWNER TYPE: Charity (non-heritage) LIST ENTRY NUMBER: 1004224

structures on the ramparts (the brick-built Haxo casemates) have been at risk from lack of maintenance and invasive ivy growth. The site is owned by The Land Trust which is working on plans for its sustainable future. Substantial progress for brick work repair and vegetation control was made using Homes and Community Agency funds but a secure future use for the fort remains

1860s polygonal-plan fort now part of a later barracks. The

earth-covered terraced casemates are vacant and the

necessary.

Contact: Paul Roberts 01483 252032



© Historic England Archive

SITE NAME: St Radegunds Abbey, Abbey Road, Hougham Without Scheduled Monument and Listed Buildings - 3 grade II*; I grade II, DESIGNATION: LB grade II CONDITION: Very bad OCCUPANCY: N/A PRIORITY CATEGORY: A(A)OWNER TYPE: Private

> 1005196 and 1070023; 1068889; 1356562; 1363382

A significant C13 monastic site with standing remains of the church and claustral buildings. Heavily overgrown and fabric in a ruinous state. The site is now a farm with roofed buildings used as barns and a farmhouse. These are in fair condition.



© Historic England Archive

SITE NAME:	The Belvedere, Waldershare Park, Shepherdswell with Coldred
DESIGNATION:	Listed Building grade I, RPG grade II
CONDITION:	Very bad
OCCUPANCY:	Vacant/not in use
PRIORITY CATEGORY:	C (C)

OWNER TYPE: Private LIST ENTRY NUMBER: 1051607

Belvedere, 1725 to 1770, probably by Colen Campbell for Sir Henry Furnese. Located at the southern end of the western side of an early C18 Wilderness and overlooking the park to the north and south. Derelict for many years and now in a ruinous state. Temporary scaffolding and a protective canopy have been completed with grant aid

Contact: Tom Foxall 01483 252035

from Historic England.

Contact: David John 01483 252036

PRIORITY CATEGORIES

- Immediate risk of further rapid deterioration or loss of fabric; no
- solution agreed. Immediate risk of further rapid deterioration or loss of fabric; solution agreed but not yet implemented.
- Slow decay; no solution agreed.
- Under repair or in fair to good repair, but no user identified; or under threat of vacancy with no obvious new user (applicable only to buildings capable of beneficial
- Repair scheme in progress and (where applicable) end use or user identified; or functionally redundant buildings with new use agreed but not yet implemented.

Last year's priority category is shown in brackets (otherwise. New Entry is noted).

ABBREVIATIONS

Conservation Area Listed Building Local Planning Authority National Park I PA ΝP RPG Registered Park and Garden Scheduled Monument Unitary Authority World Heritage Site

OWNER TYPE:

LIST ENTRY NUMBER:



© Historic England

SITE NAME:	Church of St Martin, Church Hill, Great Mongeham
DESIGNATION:	Listed Place of Worship grade II*, CA
CONDITION:	Poor
PRIORITY CATEGORY:	C (C)

1069782

Religious organisation

Rural parish church built of flint dating from C12 and later restored by Butterfield in C19. Kentish ragstone window tracery and surrounds and quoins are deteriorating throughout the building. General poor condition of guttering and hoppers. Ground level water disposal is poor and is encouraging plant growth. Patches of slipped roof tiles particularly on north side. Possible structural movement at north east corner of north aisle. Slipped tower louvres and vegetative growth on tower and north aisle roof.

Contact: David John 01483 252036

	SI
	D
	С
	PI
	С
建设设置	

ITE NAME: Church of St Mary, Canterbury Road, Wingham Listed Place of Worship grade I, DESIGNATION: CONDITION: Poor RIORITY CATEGORY: C (C) OWNER TYPE: Religious organisation

Village church 1200 with C13 chancel, C14 tower and C16 nave and aisle. Restored 1874-5 by Benjamin Ferrey, particularly the chancel. Repairs needed include the mini spire on top of the tower: stonework repairs including the tower crenellations and roof repairs to the parapets.

© Historic England

LIST ENTRY NUMBER: 1070091 Contact: David John 01483 252036

SITE NAME:	Great Mongeham Anglo-Saxon cemetery,	Great Mongeham / Sutton			
DESIGNATION:	Scheduled Monument	LIST ENTRY NUMBER:	1003124		
CONDITION:	Extensive significant problems	TREND:	Declining		
PRINCIPAL VULNERABILITY:	Arable ploughing	NEW ENTRY?:	No		
OWNER TYPE:	Private, multiple owners	CONTACT:	Alison McQuaid 01483 252048		
SITE NAME:	Ring ditch and enclosure 200yds (180m) ea	Ring ditch and enclosure 200yds (180m) east of Parsonage Farm, Preston			
DESIGNATION:	Scheduled Monument	LIST ENTRY NUMBER:	1003121		
CONDITION:	Extensive significant problems	TREND:	Declining		
PRINCIPAL VULNERABILITY:	Arable ploughing	NEW ENTRY?:	No		
OWNER TYPE:	Mixed, multiple owners	CONTACT:	Alison McQuaid 01483 252048		
SITE NAME:	Four ring ditches on ridge of Sutton Hill, S	utton			
DESIGNATION:	Scheduled Monument	LIST ENTRY NUMBER:	1004204		
CONDITION:	Extensive significant problems	TREND:	Declining		
PRINCIPAL VULNERABILITY:	Arable ploughing	NEW ENTRY?:	No		
OWNER TYPE:	Private	CONTACT:	Alison McQuaid 01483 252048		
SITE NAME:	London Road, Dover, Dover				
DESIGNATION:	Conservation Area, 15 LBs	NEW ENTRY?:	No		
CONDITION:	Very bad	TREND:	No significant change		
VULNERABILITY:	Medium	CONTACT:	G Simone Senior Heritage Officer (LPA) 01304 872480		
SITE NAME:	Mongeham Road, Great Mongeham, Great	: Mongeham			
DESIGNATION:	Conservation Area, 9 LBs	NEW ENTRY?:	No		
CONDITION:	Very bad	TREND:	No significant change		
VULNERABILITY:	Medium	CONTACT:	G Simone Senior Heritage Officer (LPA) 01304 872480		
			,		

PRIORITY CATEGORIES

- Immediate risk of further rapid deterioration or loss of fabric; no
- solution agreed. Immediate risk of further rapid deterioration or loss of fabric; solution agreed but not yet implemented.
- C Slow decay; no solution agreed.
- Slow decay; solution agreed but F not yet implemented.
- Under repair or in fair to good repair, but no user identified; or under threat of vacancy with no obvious new user (applicable only to buildings capable of beneficial
- Repair scheme in progress and (where applicable) end use or user identified; or functionally redundant buildings with new use agreed but not yet implemented.

Last year's priority category is shown in brackets (otherwise, New Entry is noted).

ABBREVIATIONS

Conservation Area Listed Building Local Planning Authority National Park I PA ΝP RPG Registered Park and Garden Scheduled Monument Unitary Authority World Heritage Site

SITE NAME:	Western Heights, Dover, Dover		
DESIGNATION:	Conservation Area, 2 LBs, 2 SMs	NEW ENTRY?:	No
CONDITION:	Very bad	TREND:	Improving
VULNERABILITY:	Medium	CONTACT:	G Simone Senior Heritage Officer (LPA) 01304 872480

GRAVESHAM



© Historic England Archive

SITE NAME:	The Dairy, Cobham Hall, Cobham
DESIGNATION:	Listed Building grade II*, RPG grade II*
CONDITION:	Fair
OCCUPANCY:	Vacant/not in use

C (C)

OWNER TYPE: Charity (non-heritage)

PRIORITY CATEGORY:

LIST ENTRY NUMBER: 1350898

Unusual Georgian model dairy, part repaired several years ago but works have stalled with no end use identified. Its size and location make a holiday let a possible future solution.

Contact: Tom Foxall 01483 252035



© Historic England

SITE NAME:	Parish Church of St Mary Magdalene, The Street, Cobham
DESIGNATION:	Listed Place of Worship grade I, CA
CONDITION:	Poor
PRIORITY CATEGORY:	C (New entry)
OWNER TYPE:	Religious organisation
LIST ENTRY NUMBER:	1350259

Chancel about 1220. Chancel arch 1880, nave rebuilt about 1365 with north porch, main walls of flint with stone dressings. Tower at west end of Kentish ragstone. Long chancel, square nave, north and south aisles of different widths carried west to enclose tower. Exceptionally fine sequence of brasses 1299-1450. Stonework in poor condition, combined with hard internal plaster trapping moisture. A Heritage Lottery Fund grant for a repair project was offered in 2016.

Part of Cistercian abbey founded in 1143. Main threat is to a medieval roofed range used formerly as a barn, but which is now used for other agricultural uses. Eastern end of barn repaired, western end requires repairs but now has a

Contact: David John 01483 252036

temporary roof of profiled steel sheeting.

MAIDSTONE



© Historic England Archive

SITE NAME:	Boxley Abbey Barn, Boxley Abbey, Boxley
DESIGNATION:	Scheduled Monument and Listed Building grade I, 2 LBs
CONDITION:	Poor
OCCUPANCY:	Part occupied/part in use
PRIORITY CATEGORY:	C (C)
OWNER TYPE:	Private, multiple owners

LIST ENTRY NUMBER: 1012264 and 1086229 Contact: David John 01483 252036



© Historic England

SITE NAME:	Former St Andrews Chapel, Boarley Lane, Boxley Abbey, Boxley
DESIGNATION:	Listed Building grade II*
CONDITION:	Poor
OCCUPANCY:	Vacant/not in use
PRIORITY CATEGORY:	C (C)
OWNER TYPE:	Private

1185580

Former late C15 chapel, no longer used for worship, but converted to a house early on in its history. Unoccupied and in need of repair. Location affected by proximity of motorway. Discussions are taking place with owners regarding the necessary repairs and future use.

Contact: David John 01483 252036

PRIORITY CATEGORIES

- A Immediate risk of further rapid deterioration or loss of fabric; no
- solution agreed.

 B Immediate risk of further rapid deterioration or loss of fabric; solution agreed but not yet implemented.
- C Slow decay; no solution agreed.
- D Slow decay; solution agreed but F not yet implemented.

LIST ENTRY NUMBER:

- Under repair or in fair to good repair, but no user identified; or under threat of vacancy with no obvious new user (applicable only to buildings capable of beneficial use).
- Repair scheme in progress and (where applicable) end use or user identified; or functionally redundant buildings with new use agreed but not yet implemented.

Last year's priority category is shown in brackets (otherwise, New Entry is noted).

CA gory is LB rwise, LPA NP RPG

ABBREVIATIONS

CA Conservation Area
LB Listed Building
LPA Local Planning Authority
NP National Park
RPG Registered Park and Garden
SM Scheduled Monument
UA Unitary Authority
WHS World Heritage Site



© Historic England Archive

SITE NAME:	Dovecotes at Leeds Priory Lower Street, Leeds

DESIGNATION: Scheduled Monument and Listed Buildings - 4 grade II, 4 LBs

CONDITION: Very bad

OCCUPANCY: Vacant/not in use

PRIORITY CATEGORY: C (C)

OWNER TYPE: Charity (heritage)

LIST ENTRY NUMBER: 1011027 and 1185691; 1336305; 1086132; 1344275

Mid C16, overgrown and roofless dovecotes from a post-Dissolution mansion. The building is at risk from serious structural decay and extensive damaging vegetation growth. Possible proposal for enabling development.

Contact: Paul Roberts 01483 252032



© Historic England Archive

SITE NAME: Slype and associated remains at Leeds Priory, Lower Street, Leeds

DESIGNATION: Scheduled Monument and Listed Buildings - 4 grade II, 4 LBs

CONDITION: Very bad

OCCUPANCY: N/A

PRIORITY CATEGORY: C (C)

OWNER TYPE: Charity (heritage)

LIST ENTRY NUMBER: 1011027 and 1185691; 1336305; 1086132; 1344275

The remains of a medieval building with post-medieval brickwork additions and attached walls. It was potentially related to monastic water management. Formerly known as "The Abbey" and more recently as "The Slype". The buildings are at risk of serious structural decay and extensive damaging vegetation growth.

Contact: Paul Roberts 01483 252032



© Historic England

II, Lower Stone Street, Maidstone

DESIGNATION: Listed Building grade II*

CONDITION: Fair

OCCUPANCY: Part occupied/part in use

PRIORITY CATEGORY: C (C)

Commercial company

LIST ENTRY NUMBER: 1086332

OWNER TYPE:

A large early C18 house of three storeys. Some repairs and redecoration have been carried out in recent years and it is now partly occupied, but it continues to suffer from a lack of appropriate regular maintenance.





© Historic England

The Dungeons at the Archbishop's Palace, Mill Street, Maidstone

DESIGNATION: Listed Building grade II*

CONDITION: Poor

OCCUPANCY: Vacant/not in use

PRIORITY CATEGORY: C (C)

OWNER TYPE: Local authority
LIST ENTRY NUMBER: 1086309

Partially ruined stone building of medieval date. Previous alterations and lack of repair are contributing to structural problems. Discussions need to take place with the owners to see the building repaired.





SITE NAME:	Parish Church of All Saints, Mill Street, Maidstone
DESIGNATION:	Listed Place of Worship grade I
CONDITION:	Poor
PRIORITY CATEGORY:	C (C)
OWNER TYPE:	Religious organisation
LIST ENTRY NUMBER:	1225056

Large Perpendicular church of the late C14. Extensive high level vegetation and erosion of stonework. Blocked and damaged rainwater goods and drains have resulted in water ingress and damp. Wall paintings in chancel suffering damage.

Contact: David John 01483 252036

© Historic England

PRIORITY CATEGORIES

- A Immediate risk of further rapid deterioration or loss of fabric; no solution agreed.
- solution agreed.

 Immediate risk of further rapid deterioration or loss of fabric; solution agreed but not yet implemented.
- C Slow decay; no solution agreed.
- D Slow decay; solution agreed but F not yet implemented.
- Under repair or in fair to good repair, but no user identified; or under threat of vacancy with no obvious new user (applicable only to buildings capable of beneficial use).
- Repair scheme in progress and (where applicable) end use or user identified; or functionally redundant buildings with new use agreed but not yet implemented.

Last year's priority category is shown in brackets (otherwise, New Entry is noted).

ABBREVIATIONS

CA Conservation Area
LB Listed Building
LPA Local Planning Authority
NP National Park
RPG Registered Park and Garden
SM Scheduled Monument
UA Unitary Authority
WHS World Heritage Site



SITE NAME:	Church of St Nicholas, Lower Street, Leeds
DESIGNATION:	Listed Place of Worship grade I
CONDITION:	Poor
PRIORITY CATEGORY:	D (D)
OWNER TYPE:	Religious organisation
LIST ENTRY NUMBER:	1086125

Medieval country church with broad Romanesque tower. Roofing and stonework in poor condition. The congregation have been awarded a Development Stage grant by the Heritage Lottery Grant in 2015, to carry out repairs in 2016.

Contact: David John 01483 252036

© Historic England



SITE NAME:	Church of St Mary, Lenham
DESIGNATION:	Listed Place of Worship grade I
CONDITION:	Poor
PRIORITY CATEGORY:	B (B)
OWNER TYPE:	Religious organisation
LIST ENTRY NUMBER:	1086103

A medieval village church constructed of Ragstone. Heritage Lottery Fund grant awarded for the Development Stage in 2014 to carry out repairs to the roof, walls and windows. The work is due to start later in 2016.

Contact: David John 01483 252036

© Historic England

Leeds Priory: Augustinian Priory of St Mary and St Nicholas with associated dovecotes and slype, and the site of the C18 Meredith Mansion, Leeds			
DESIGNATION:	Scheduled Monument and Listed Buildings - 4 grade II, 4 LBs	LIST ENTRY NUMBER:	1011027 and 1185691; 1336305; 1086132; 1344275
CONDITION:	Extensive significant problems	TREND:	Declining
PRINCIPAL VULNERABILITY:	Scrub/tree growth	NEW ENTRY?:	No
OWNER TYPE:	Commercial company	CONTACT:	Paul Roberts 01483 252032
SITE NAME:	Binbury motte and bailey castle, Thurnham		
DESIGNATION:	Scheduled Monument, LB grade II	LIST ENTRY NUMBER:	1010713
CONDITION:	Generally unsatisfactory with major localised problems	TREND:	Declining
PRINCIPAL VULNERABILITY:	Animal burrowing - moderate	NEW ENTRY?:	No
OWNER TYPE:	Mixed, multiple owners	CONTACT:	Alison McQuaid 01483 252048
SITE NAME:	Elmstone Hole, Grafty Green, Boughton Malherbe		
DESIGNATION:	Conservation Area	NEW ENTRY?:	No
CONDITION:	Poor	TREND:	Deteriorating
VULNERABILITY:	Medium	CONTACT:	Mike Parkinson (LPA) 01622 602335
SITE NAME:	Maidstone Centre		
DESIGNATION:	Conservation Area	NEW ENTRY?:	No
CONDITION:	Very bad	TREND:	Improving
VULNERABILITY:	Low	CONTACT:	Mike Parkinson (LPA) 01622 602335

PRIORITY CATEGORIES

- A Immediate risk of further rapid deterioration or loss of fabric; no solution agreed.
- solution agreed.

 B Immediate risk of further rapid deterioration or loss of fabric; solution agreed but not yet implemented.
- C Slow decay; no solution agreed.
- Slow decay; solution agreed but F not yet implemented.

 F. Under repair on in fair to good.
- Under repair or in fair to good repair, but no user identified; or under threat of vacancy with no obvious new user (applicable only to buildings capable of beneficial use).
- Repair scheme in progress and (where applicable) end use or user identified; or functionally redundant buildings with new use agreed but not yet implemented.

Last year's priority category is shown in brackets (otherwise, New Entry is noted).

ABBREVIATIONS

CA Conservation Area
LB Listed Building
LPA Local Planning Authority
NP National Park
RPG Registered Park and Garden
SM Scheduled Monument
UA Unitary Authority
WHS World Heritage Site

SEVENOAKS



© Historic England Archive

Remains of corner tower to former Archbishops Palace, Otford

DESIGNATION: Scheduled Monument, 2 LBs

CONDITION: Poor

OCCUPANCY: Vacant/not in use

PRIORITY CATEGORY: A (A)

OWNER TYPE: Local authority

LIST ENTRY NUMBER: 1005197

OWNER TYPE:

LIST ENTRY NUMBER:

Remains of gatehouse range to early C16 Archbishops Palace. Ruinous parts in need of consolidation work. Options for taking forward a conservation project need to be discussed with the owners. Urgent repair works are due to be carried out in 2016 with funding from Historic England.

Contact: David John 01483 252036

SITE NAME:	Chapel, Maplescombe, West Kingsdown		
DESIGNATION:	Scheduled Monument, LB grade II	LIST ENTRY NUMBER:	1005134
CONDITION:	Generally unsatisfactory with major localised problems	TREND:	Declining
PRINCIPAL VULNERABILITY:	Scrub/tree growth	NEW ENTRY?:	No
OWNER TYPE:	Private	CONTACT:	Alison McQuaid 01483 252048



© Historic England

SITE NAME:

Combe Bank, Sundridge with Ide Hill / Brasted

DESIGNATION:

Registered Park and Garden grade II*, 17 LBs

CONDITION:

Extensive significant problems

VULNERABILITY:

High

TREND:

Declining

NEW ENTRY?:

No

1000365

Mixed, multiple owners

Combe Bank's gardens and pleasure grounds date from the 1720s and 1740s. After World War I the estate was sold and divided up. The house and gardens became a school in 1924. The north park became derelict after construction of the M25 with development proposals for a green burial site refused in 2007 and 2009. The gardens suffered considerable storm damage in 1987. A joined up conservation-led management approach, in conjunction with sufficient resources, is still required.

Contact: Kay Richardson 01483 252000

SITE NAME:	Edenbridge		
DESIGNATION:	Conservation Area	NEW ENTRY?:	No
CONDITION:	Very bad	TREND:	No significant change
VULNERABILITY:	Low	CONTACT:	Rebecca Lamb (LPA) 01732 227000
SITE NAME:	Riverhead		
DESIGNATION:	Conservation Area	NEW ENTRY?:	No
CONDITION:	Very bad	TREND:	Deteriorating
VULNERABILITY:	Low	CONTACT:	Rebecca Lamb (LPA) 01732 227000
SITE NAME:	Seal		
DESIGNATION:	Conservation Area	NEW ENTRY?:	No
CONDITION:	Poor	TREND:	Deteriorating
VULNERABILITY:	Low	CONTACT:	Rebecca Lamb (LPA) 01732 227000
SITE NAME:	Sevenoaks High Street		
DESIGNATION:	Conservation Area	NEW ENTRY?:	No
CONDITION:	Very bad	TREND:	Deteriorating
	very bad		8
VULNERABILITY:	Low	CONTACT:	Rebecca Lamb (LPA) 01732 227000

PRIORITY CATEGORIES

- A Immediate risk of further rapid deterioration or loss of fabric; no solution agreed.
- solution agreed.

 B Immediate risk of further rapid deterioration or loss of fabric; solution agreed but not yet implemented.
- C Slow decay; no solution agreed.
- D Slow decay; solution agreed but F not yet implemented.
- E Under repair or in fair to good repair, but no user identified; or under threat of vacancy with no obvious new user (applicable only to buildings capable of beneficial use).
- Repair scheme in progress and (where applicable) end use or user identified; or functionally redundant buildings with new use agreed but not yet implemented.

Last year's priority category is shown in brackets (otherwise, New Entry is noted).

ory is LB rwise, LPA NP RPG SM

ABBREVIATIONS

CA Conservation Area
LB Listed Building
LPA Local Planning Authority
NP National Park
RPG Registered Park and Garden
SM Scheduled Monument
UA Unitary Authority
WHS World Heritage Site

SITE NAME:	South Darenth		
DESIGNATION:	Conservation Area	NEW ENTRY?:	No
CONDITION:	Very bad	TREND:	Unknown
VULNERABILITY:	Medium	CONTACT:	Rebecca Lamb (LPA) 01732 227000

SEVENOAKS / TUNBRIDGE WELLS



SITE NAME: Swaylands, Penshurst / Bidborough Registered Park and Garden DESIGNATION: grade II, 3 LBs Generally unsatisfactory with CONDITION: major localised problems VULNERABILITY: High

Diminutive but important for its terraced gardens and pleasure grounds, including extensive rockwork developed in the late C19. Work began in 2006 to convert the house into 28 apartments, with the addition of several major new buildings, access roads and car parking. Completed in 2011 the gardens are managed but developing piecemeal with new leisure facilities and tree planting. The future is less certain for the lower lake, farm and kitchen garden which are in separate ownership, much neglected and subject to development.

© Historic England

TREND: **Improving** NEW ENTRY?: Nο

OWNER TYPE: Private, multiple owners

LIST ENTRY NUMBER: 1001280 Contact: Kay Richardson 01483 252000

SHEPWAY



SITE NAME: Martello Tower No. 4, The Leas, Folkestone DESIGNATION: Scheduled Monument CONDITION: Very bad OCCUPANCY: Vacant/not in use PRIORITY CATEGORY: C (C) OWNER TYPE: Private LIST ENTRY NUMBER: 1019148

A good example of a Martello tower but now derelict and situated in the grounds of a private house. Tower is used in part for an art installation but a long term sustainable use is not agreed and repair of fabric and removal of obscuring vegetation is necessary.

© Historic England

Contact: Peter Kendall 01483 252038



SITE NAME: Dymchurch Redoubt, Hythe Ranges, Hythe DESIGNATION: Scheduled Monument CONDITION: Poor OCCUPANCY: Part occupied/part in use PRIORITY CATEGORY: E (E)

The original fort of 1806 is a massive brick circular structure within a dry moat, and has C20 additions. Located on Ministry of Defence ranges, some parts have been brought back into use as a military training facility. There is brickwork deterioration to both the original fort and later additions. A conservation plan was prepared in 2005. Phased repairs are in progress.

© Historic England

OWNER TYPE: Government or agency LIST ENTRY NUMBER: 1017352 A very good example of a Martello tower. Situated in the

Contact: David John 01483 252036



© Historic England

SITE NAME: Martello Tower No. 5, Sandgate Scheduled Monument, part in DESIGNATION: CONDITION: Fair OCCUPANCY: Vacant/not in use PRIORITY CATEGORY: E (E) OWNER TYPE: Educational (state sector)

1017172

use by the school. The preservation of archaeological and historical significance will be the main consideration in assessing the suitability of proposals to convert Martello towers for residential use.

grounds of a school and vacant but with potential for re-

Contact: David John 01483 252036

PRIORITY CATEGORIES

- Immediate risk of further rapid deterioration or loss of fabric; no
- solution agreed. Immediate risk of further rapid deterioration or loss of fabric; solution agreed but not yet implemented.
- Slow decay; no solution agreed.
- Slow decay; solution agreed but F not yet implemented.

LIST ENTRY NUMBER:

- Under repair or in fair to good repair, but no user identified; or under threat of vacancy with no obvious new user (applicable only to buildings capable of beneficial
- Repair scheme in progress and (where applicable) end use or user identified; or functionally redundant buildings with new use agreed but not yet implemented.

Last year's priority category is shown in brackets (otherwise. New Entry is noted).

ABBREVIATIONS

Conservation Area Listed Building Local Planning Authority National Park I PA ΝP Registered Park and Garden Scheduled Monument RPG Unitary Authority World Heritage Site

OWNER TYPE:

OWNER TYPE:

LIST ENTRY NUMBER:

LIST ENTRY NUMBER:



© Historic England

SITE NAME:	Martello Tower no 6, Shorncliffe Camp, Sandgate
DESIGNATION:	Scheduled Monument and Listed Building grade II, part in CA
CONDITION:	Poor
OCCUPANCY:	Vacant/not in use
PRIORITY CATEGORY:	D (C)

1017173 and 1068919

Private

A Martello tower sold by the Ministry of Defence to a private owner who has proposed a repair and conversion scheme, including residential use. Planning permission has been granted.

Contact: Peter Kendall 01483 252038

15 1884		and the	
	The second second	9 100	ď
NAME 1	同二下疆		
		20.00	ı
THE STREET STREET	William Subject to	STATE OF THE PARTY	

© Historic England Archive

SITE NAME:	Martello Tower no 7, Shorncliffe Camp, Sandgate
DESIGNATION:	Scheduled Monument and Listed Building grade II
CONDITION:	Poor
OCCUPANCY:	Vacant/not in use
PRIORITY CATEGORY:	D (C)
OWNER TYPE:	Private

A Martello tower sold by the Ministry of Defence to a private owner who has proposed a repair and conversion scheme, including residential use. Planning permission and SMC granted. Enabling development case. Owner proposes start to repair and conversion works.

LIST ENTRY NUMBER: 1017174 and 1068920 Contact: Peter Kendall 01483 252038



© Historic England

SITE NAME:	Martello Tower No. 9, Shorncliffe Camp, Sandgate / Hythe
DESIGNATION:	Scheduled Monument and Listed Building grade II
CONDITION:	Very bad
OCCUPANCY:	Vacant/not in use
PRIORITY CATEGORY:	C (C)

1017226 and 1061167

Private

Martello tower, 1806. Derelict, disposed by Ministry of Defence to private owner. The preservation of archaeological and historical significance will be the main consideration in assessing the suitability of proposals to convert Martello towers for residential use.



© Historic England

SITE NAME:	Church of St James, Elmsted
DESIGNATION:	Listed Place of Worship grade I
CONDITION:	Poor
PRIORITY CATEGORY:	C (C)
OWNER TYPE:	Religious organisation
LIST ENTRY NUMBER:	1241752

Parish church with origins in the CII, but of multiple subsequent phases. Good internal fittings, including a Norman font, medieval vestry screen and CI7 pulpit. The church is suffering from damp internally, especially at the base of the tower and on the south side. Cement pointing, poorly detailed rainwater goods, partial loss of tracery stones and slipped tiles have exacerbated the damp problem.

Contact: David John 01483 252036

Contact: Peter Kendall 01483 252038



© Historic England

SITE NAME:	Church of St Peter, The Durlocks, Folkestone
DESIGNATION:	Listed Place of Worship grade II, CA
CONDITION:	Poor
PRIORITY CATEGORY:	D (D)
OWNER TYPE:	Religious organisation
LIST ENTRY NUMBER:	1061212

C19 church above the harbour, known as the Fisherman's Church. Stonework in poor condition as well as the glazing and the French style fleche on the roof. Heritage Lottery Fund grant offered for the Development Stage, which has now been completed. Delivery Stage works are currently (2016) almost complete.

Contact: David John 01483 252036

PRIORITY CATEGORIES

- A Immediate risk of further rapid deterioration or loss of fabric; no solution agreed.
- solution agreed.

 B Immediate risk of further rapid deterioration or loss of fabric; solution agreed but not yet implemented.
- C Slow decay; no solution agreed.
- Slow decay; solution agreed but F not yet implemented.

 F. Under repair or in fair to good.
- Under repair or in fair to good repair, but no user identified; or under threat of vacancy with no obvious new user (applicable only to buildings capable of beneficial use).
- Repair scheme in progress and (where applicable) end use or user identified; or functionally redundant buildings with new use agreed but not yet implemented.

NOTE Last year's priority category is shown in brackets (otherwise, New Entry is noted).

ABBREVIATIONS		
ADDIN	LVIATIONS	
CA	Conservation Area	
LB	Listed Building	
LPA	Local Planning Authority	
NP	National Park	
RPG	Registered Park and Garden	
SM	Scheduled Monument	
UA	Unitary Authority	
WHS		



SITE NAME:	Church of St George, lvychurch
DESIGNATION:	Listed Place of Worship grade I
CONDITION:	Very bad
PRIORITY CATEGORY:	A (A)
OWNER TYPE:	Religious organisation
LIST ENTRY NUMBER:	1231321

Large church known as the 'Cathedral of Romney Marsh'. Nave/chancel with north and south aisles. Tower, low pitched roofs with plain tiles, two storey south porch. Clerestory, partially blocked. Ragstone. West window in a very bad condition. Heritage Lottery Fund Development Works completed 2016 and applying for Delivery Phase funding to carry out works late 2016.

Contact: David John 01483 252036

© Historic England

DESIGNATION: Scheduled Monument LIST ENTRY NUMBER: 1012099 CONDITION: Generally unsatisfactory with major localised problems PRINCIPAL VULNERABILITY: Animal burrowing - extensive NEW ENTRYP: No CONTACT: Alison McQuaid 01483 252048 SITE NAME: Bowl barrow 150m north east of Red House Farm, Swingfield DESIGNATION: Scheduled Monument LIST ENTRY NUMBER: 1011765 CONDITION: Extensive significant problems TREND: Declining PRINCIPAL VULNERABILITY: No OWNER TYPE: No OWNER TYPE: Mixed, multiple owners CONTACT: Alison McQuaid 01483 252048 SITE NAME: Bowl barrow at Minnis Beeches, Swingfield DESIGNATION: Scheduled Monument LIST ENTRY NUMBER: 1011766 CONDITION: Extensive significant problems TREND: Declining NEW ENTRYP: No CONTACT: Alison McQuaid 01483 252048 DESIGNATION: Scheduled Monument LIST ENTRY NUMBER: 1011766 CONDITION: Extensive significant problems TREND: Declining NEW ENTRYP: No Declining PRINCIPAL VULNERABILITY: No No				
Generally unsatisfactory with major localised problems PRINCIPAL VULNERABILITY: Animal burrowing - extensive New Entry: No OWNER TYPE: Private Bowl barrow 150m north east of Red House Farm, Swingfield DESIGNATION: Scheduled Monument LIST ENTRY NUMBER: 1011765 CONDITION: Extensive significant problems PRINCIPAL VULNERABILITY: Arable ploughing NEW ENTRY: No OWNER TYPE: Mixed, multiple owners CONTACT: Alison McQuaid 01483 252048 Bowl barrow at Minnis Beeches, Swingfield DESIGNATION: Scheduled Monument LIST ENTRY NUMBER: No CONTACT: Alison McQuaid 01483 252048 LIST ENTRY NUMBER: 1011766 CONDITION: Scheduled Monument LIST ENTRY NUMBER: 1011766 CONDITION: Scheduled Monument LIST ENTRY NUMBER: 1011766 CONDITION: Extensive significant problems TREND: Declining PRINCIPAL VULNERABILITY: Arable ploughing NEW ENTRY: No	SITE NAME:	Motte and Bailey Castle 200m north west of Stowti	ng Church, Stowti	ng
problems PRINCIPAL VULNERABILITY: Animal burrowing - extensive New entry?: No CONTACT: Alison McQuaid 01483 252048 Bowl barrow 150m north east of Red House Farm, Swingfield DESIGNATION: Scheduled Monument LIST ENTRY NUMBER: 1011765 CONDITION: Extensive significant problems PRINCIPAL VULNERABILITY: Arable ploughing Mixed, multiple owners Declining Mixed, multiple owners Declining NEW ENTRY?: No CONTACT: Alison McQuaid 01483 252048 SITE NAME: Bowl barrow at Minnis Beeches, Swingfield DESIGNATION: Scheduled Monument LIST ENTRY NUMBER: 1011766 CONDITION: Extensive significant problems TREND: Declining NEW ENTRY?: NO NO NO Arable ploughing NEW ENTRY?: NO	DESIGNATION:	Scheduled Monument	LIST ENTRY NUMBER:	1012099
Private Bowl barrow I 50m north east of Red House Farm, Swingfield DESIGNATION: Scheduled Monument LIST ENTRY NUMBER: 1011765 CONDITION: Extensive significant problems TREND: Declining PRINCIPAL VULNERABILITY: Arable ploughing NEW ENTRY?: No OWNER TYPE: Mixed, multiple owners CONTACT: Alison McQuaid 01483 252048 Bowl barrow at Minnis Beeches, Swingfield DESIGNATION: Scheduled Monument LIST ENTRY NUMBER: 1011766 CONDITION: Extensive significant problems TREND: Declining PRINCIPAL VULNERABILITY: Arable ploughing NEW ENTRY?: No	CONDITION:		TREND:	Declining
Bowl barrow I 50m north east of Red House Farm, Swingfield DESIGNATION: Scheduled Monument LIST ENTRY NUMBER: 1011765 CONDITION: Extensive significant problems TREND: Declining PRINCIPAL VULNERABILITY: Arable ploughing NEW ENTRY?: No OWNER TYPE: Mixed, multiple owners CONTACT: Alison McQuaid 01483 252048 SITE NAME: Bowl barrow at Minnis Beeches, Swingfield DESIGNATION: Scheduled Monument LIST ENTRY NUMBER: 1011766 CONDITION: Extensive significant problems TREND: Declining PRINCIPAL VULNERABILITY: Arable ploughing NEW ENTRY?: No	PRINCIPAL VULNERABILITY:	Animal burrowing - extensive	NEW ENTRY?:	No
DESIGNATION: Scheduled Monument LIST ENTRY NUMBER: 1011765 CONDITION: Extensive significant problems TREND: Declining PRINCIPAL VULNERABILITY: Arable ploughing NEW ENTRY?: No OWNER TYPE: Mixed, multiple owners CONTACT: Alison McQuaid 01483 252048 SITE NAME: Bowl barrow at Minnis Beeches, Swingfield DESIGNATION: Scheduled Monument LIST ENTRY NUMBER: 1011766 CONDITION: Extensive significant problems TREND: Declining PRINCIPAL VULNERABILITY: Arable ploughing NEW ENTRY?: No	OWNER TYPE:	Private	CONTACT:	Alison McQuaid 01483 252048
Extensive significant problems TREND: Declining NEW ENTRY?: No OWNER TYPE: Mixed, multiple owners CONTACT: Alison McQuaid 01483 252048 SITE NAME: Bowl barrow at Minnis Beeches, Swingfield DESIGNATION: Scheduled Monument LIST ENTRY NUMBER: LIST ENTRY NUMBER: Declining NEW ENTRY?: No No	SITE NAME:	Bowl barrow 150m north east of Red House Farm,	Swingfield	
PRINCIPAL VULNERABILITY: Arable ploughing New entry?: No OWNER TYPE: Mixed, multiple owners CONTACT: Alison McQuaid 01483 252048 SITE NAME: Bowl barrow at Minnis Beeches, Swingfield DESIGNATION: Scheduled Monument LIST ENTRY NUMBER: 1011766 CONDITION: Extensive significant problems TREND: Declining PRINCIPAL VULNERABILITY: Arable ploughing NEW ENTRY?: No	DESIGNATION:	Scheduled Monument	LIST ENTRY NUMBER:	1011765
Mixed, multiple owners CONTACT: Alison McQuaid 01483 252048 Bowl barrow at Minnis Beeches, Swingfield DESIGNATION: Scheduled Monument CONDITION: Extensive significant problems PRINCIPAL VULNERABILITY: Arable ploughing CONTACT: Alison McQuaid 01483 252048 LIST ENTRY NUMBER: 1011766 TREND: Declining NEW ENTRY?: No	CONDITION:	Extensive significant problems	TREND:	Declining
Bowl barrow at Minnis Beeches, Swingfield DESIGNATION: Scheduled Monument LIST ENTRY NUMBER: 1011766 CONDITION: Extensive significant problems TREND: Declining PRINCIPAL VULNERABILITY: Arable ploughing NEW ENTRY?: No	PRINCIPAL VULNERABILITY:	Arable ploughing	NEW ENTRY?:	No
DESIGNATION: Scheduled Monument LIST ENTRY NUMBER: 1011766 CONDITION: Extensive significant problems TREND: Declining PRINCIPAL VULNERABILITY: Arable ploughing NEW ENTRY?: No	OWNER TYPE:	Mixed, multiple owners	CONTACT:	Alison McQuaid 01483 252048
CONDITION: Extensive significant problems TREND: Declining PRINCIPAL VULNERABILITY: Arable ploughing NEW ENTRY?: No	SITE NAME:	Bowl barrow at Minnis Beeches, Swingfield		
PRINCIPAL VULNERABILITY: Arable ploughing NEW ENTRY?: No	DESIGNATION:	Scheduled Monument	LIST ENTRY NUMBER:	1011766
	CONDITION:	Extensive significant problems	TREND:	Declining
OWNER TYPE: Mixed, multiple owners CONTACT: Alison McQuaid 01483 252048	PRINCIPAL VULNERABILITY:	Arable ploughing	NEW ENTRY?:	No
	OWNER TYPE:	Mixed, multiple owners	CONTACT:	Alison McQuaid 01483 252048

SWALE



Murston Old Church, Murston, Sittingbourne
Scheduled Monument
Poor
Vacant/not in use
C (C)
Charity (heritage)

Originally a large church with three aisles and three chancels with a square tower and wooden turret, built between 1375 and 1550; only the southern chapel remains. The rest of the church survives as buried archaeological remains. Building is subject to vandalism. Historic England grant has been offered to investigate cost of repairs and owners are also looking at possible future uses for the site.

© Historic England LIST ENTRY NUMBER: 1011768 Contact: David John 01483 252036



(C)	Historic	England

SITE NAME:	Former Royal Dockyard Church and attached wall and railings, Sheerness Dockyard
DESIGNATION:	Listed Building grade II*, CA
CONDITION:	Very bad
OCCUPANCY:	Vacant/not in use
PRIORITY CATEGORY:	A (C)
OWNER TYPE:	Charity (heritage)
LIST ENTRY NUMBER:	1273239

Former St Paul's Parish Dockyard Church. Built originally in 1828, by architect George Taylor, but partially rebuilt after a fire in 1884. Empty since 1970 and severely damaged by fire in 2001. A new trust has been formed which has acquired the building and hopes to secure its restoration and see it reused for a purpose which could include community facilities. Grant offered by Historic England for a condition survey and holding repairs. An application to the Heritage Lottery Fund is being developed.

Contact: David John 01483 252036

PRIORITY CATEGORIES

- A Immediate risk of further rapid deterioration or loss of fabric; no solution agreed.
- solution agreed.

 B Immediate risk of further rapid deterioration or loss of fabric; solution agreed but not yet implemented.
- C Slow decay; no solution agreed.
- Slow decay; solution agreed but F not yet implemented.

 F. Under repair on in fair to good.
- Under repair or in fair to good repair, but no user identified; or under threat of vacancy with no obvious new user (applicable only to buildings capable of beneficial use).
- Repair scheme in progress and (where applicable) end use or user identified; or functionally redundant buildings with new use agreed but not yet implemented.

Last year's priority category is shown in brackets (otherwise, New Entry is noted).

ABBREVIATIONS CA Conservation Area LB Listed Building LPA Local Planning Authority NP National Park RPG Registered Park and Garden SM Scheduled Monument UA Unitary Authority WHS World Heritage Site



© Historic England Archive

DESIGNATION: Listed Building grade II*

CONDITION: Poor

OCCUPANCY: Vacant/not in use

PRIORITY CATEGORY: C (C)

OWNER TYPE: Commercial company

LIST ENTRY NUMBER: 1244509

Large C19 industrial building used as part of a complex for constructing and storing masts and small boats. Disused and marooned at the heart of a working port.

Contact: Tom Foxall 01483 252035



© Historic England

d

OWNER TYPE: Commercial company LIST ENTRY NUMBER: 1005145 and 1259029 needs to be agreed and implemented.

Moated artillery fortifications from C17-C20. A major complex defending the dockyard. A repair programme

Contact: David John 01483 252036



SITE NAME:	The Boat Store, Sheerness Dockyard
DESIGNATION:	Listed Building grade I
CONDITION:	Very bad
OCCUPANCY:	Vacant/not in use
PRIORITY CATEGORY:	A (A)
OWNER TYPE:	Commercial company

Boat store, built in 1859. Since the destruction of the Crystal Palace and the first South Kensington Museum, this is the earliest surviving example of a multi-storey ironframe and panel structure. Its condition is rapidly deteriorating. Discussions with the Local Planning Authority and Port Company about its repair and reuse are on-going.

© Historic England

LIST ENTRY NUMBER: 1273160

Contact: David John 01483 252036

Contact: Tom Foxall 01483 252035



© Historic England Archive

SITE NAME:	Medieval Stables at Abbey Farm, Abbey Fields, Faversham
DESIGNATION:	Listed Building grade II*, CA
CONDITION:	Very bad
OCCUPANCY:	Vacant/not in use
PRIORITY CATEGORY:	D (D)
OWNER TYPE:	Private

LIST ENTRY NUMBER: 1268252 Small and rare medieval farm building in a very poor state of repair. Consent has been granted requiring repair and use as outbuilding by condition of an adjacent C19th stable conversion. Repairs commenced, but have since stalled.



© Historic England

SITE NAME:	Church of All Saints, High Street, East Church
DESIGNATION:	Listed Place of Worship grade I
CONDITION:	Poor
PRIORITY CATEGORY:	C (B)
OWNER TYPE:	Religious organisation

1273520

Large Perpendicular village church built 1431-2. Mainly built of Ragstone with flint merlons to battlemented parapets. At risk due to defective lead roofs to nave and aisles, corroding cast iron downpipes, defective drainage system and decaying stonework. Heritage Lottery Fund grant was offered for the repair of the roof and it is anticipated that works will be completed in 2016.

Contact: Robert Williams 01483 252042

PRIORITY CATEGORIES

- Immediate risk of further rapid deterioration or loss of fabric; no
- solution agreed. Immediate risk of further rapid deterioration or loss of fabric; solution agreed but not yet implemented.
- Slow decay; no solution agreed.
- Slow decay; solution agreed but F not yet implemented.

LIST ENTRY NUMBER:

- Under repair or in fair to good repair, but no user identified; or under threat of vacancy with no obvious new user (applicable only to buildings capable of beneficial
- Repair scheme in progress and (where applicable) end use or user identified; or functionally redundant buildings with new use agreed but not yet implemented.

Last year's priority category is shown in brackets (otherwise,

New Entry is noted).

ABBREVIATIONS Conservation Area Listed Building Local Planning Authority National Park LPA ΝP Registered Park and Garden Scheduled Monument RPG



SITE NAME:	Church of St Peter, Church Road, Oare
DESIGNATION:	Listed Place of Worship grade I
CONDITION:	Poor
PRIORITY CATEGORY:	C (C)
OWNER TYPE:	Religious organisation
LIST ENTRY NUMBER:	1069126

A small and predominantly Perpendicular church, much restored by Joseph Clarke in 1868. The church has serious structural movement at its east end, which is slipping down a steep bank towards Oare Creek. Disturbance to the flooring and serious cracking to the walls at the east end are the main evidence of this movement.

Contact: David John 01483 252036

© Historic England



SITE NAME:	Church of St Peter and St Paul, Water Lane, Ospringe
DESIGNATION:	Listed Place of Worship grade II*, CA
CONDITION:	Poor
PRIORITY CATEGORY:	C (C)
OWNER TYPE:	Religious organisation

A C13 church, with later accretions, all substantially restored in 1858-70 by EL Blackburne. Despite its apparent fair condition to the north, the south side of the church is suffering from serious internal damp as a result of multiple slipped tiles, blocked rainwater goods and extensive ivy growth. There is probable structural movement in the chancel.

Contact: David John 01483 252036

© Historic England

© Historic England



SITE NAME:	Parish Church of the Holy Trinity, High Street, Queenborough
DESIGNATION:	Listed Place of Worship grad II*, CA

1343988

The church of the Holy Trinity has C14 origins and much C17 work, including a fine painted ceiling and font. Cracked, dripping and blocked rainwater goods and land drains, slipped tiles and weathered pointing are leading to water ingress, damage to internal decorations and fittings, and a damp interior.

CONDITION: Poor

PRIORITY CATEGORY: C (C)

OWNER TYPE: Religious organisation

LIST ENTRY NUMBER: 1258500

Contact: David John 01483 252036



SITE NAME:	Church of St Giles, Church Road, Tonge
DESIGNATION:	Listed Place of Worship grade I
CONDITION:	Poor
PRIORITY CATEGORY:	C (C)
OWNER TYPE:	Religious organisation
LIST ENTRY NUMBER:	1322821

Originally C12 flint church with unconventional valley gutter arrangement. There is a clear structural crack on the east wall of the chancel and the roofs have slipped and missing tiles. Discussions have taken place with the incumbent and congregation regarding undertaking necessary repairs.

Contact: David John 01483 252036

© Historic England

SITE NAME:	Cellar Hill and Greenstreet, Lynsted wit	th Kingsdown / Teynham	
DESIGNATION:	Conservation Area, 10 LBs	NEW ENTRY?:	No
CONDITION:	Poor	TREND:	Deteriorating
VULNERABILITY:	Low	CONTACT:	Simon Algar (LPA) 01795 417375
SITE NAME:	Add B . I le l C		
SITE INAME:	Milton Regis High Street		
DESIGNATION:	Milton Regis High Street Conservation Area, 37 LBs	NEW ENTRY?:	Yes
		NEW ENTRY?: TREND:	Yes Deteriorating
DESIGNATION:	Conservation Area, 37 LBs		

PRIORITY CATEGORIES

- A Immediate risk of further rapid deterioration or loss of fabric; no solution agreed.
- solution agreed.

 B Immediate risk of further rapid deterioration or loss of fabric; solution agreed but not yet implemented.
- C Slow decay; no solution agreed.
- Slow decay; solution agreed but F not yet implemented.

 F. Under repair or in fair to good.
- E Under repair or in fair to good repair, but no user identified; or under threat of vacancy with no obvious new user (applicable only to buildings capable of beneficial use).
- Repair scheme in progress and (where applicable) end use or user identified; or functionally redundant buildings with new use agreed but not yet implemented.

Last year's priority category is shown in brackets (otherwise, New Entry is noted).

ABBREVIATIONS

CA Conservation Area
LB Listed Building
LPA Local Planning Authority
NP National Park
RPG Registered Park and Garden
SM Scheduled Monument
UA Unitary Authority
WHS World Heritage Site

HERITAGE AT RISK 2016 /			
SITE NAME:	Newington High Street, Newington		
DESIGNATION:	Conservation Area, 9 LBs	NEW ENTRY?:	Yes
CONDITION:	Poor	TREND:	No significant change
VULNERABILITY:	High	CONTACT:	Simon Algar (LPA) 01795 417375
SITE NAME:	Sheerness: Marine Town		
DESIGNATION:	Conservation Area	NEW ENTRY?:	No
CONDITION:	Fair	TREND:	Deteriorating
VULNERABILITY:	Medium	CONTACT:	Simon Algar (LPA) 01795 417375
SITE NAME:	Sheerness: Mile Town		
DESIGNATION:	Conservation Area, 10 LBs	NEW ENTRY?:	No
CONDITION:	Poor	TREND:	Deteriorating
VULNERABILITY:	Low	CONTACT:	Simon Algar (LPA) 01795 417375
SITE NAME:	Sheerness: Royal Naval Dockyard & Blueto	own	
designation:	Conservation Area, 12 LBs	NEW ENTRY?:	No
CONDITION:	Very bad	TREND:	Deteriorating
VULNERABILITY:	Low	CONTACT:	Simon Algar (LPA) 01795 417375
SITE NAME:	Sittingbourne High Street		
DESIGNATION:	Conservation Area, 26 LBs	NEW ENTRY?:	No
CONDITION:	Very bad	TREND:	Deteriorating
VULNERABILITY:	Low	CONTACT:	Simon Algar (LPA) 01795 417375
SITE NAME:	Upchurch		
DESIGNATION:	Conservation Area, LB grade I	NEW ENTRY?:	Yes
			_
CONDITION:	Poor	TREND:	Deteriorating

THANET



SITE NAME: Dreamland Cinema, Marine Terrace, Margate DESIGNATION: Listed Building grade II* CONDITION: OCCUPANCY: Vacant/not in use PRIORITY CATEGORY: E (E) OWNER TYPE: Local authority

Cinema, 1935. The first English cinema in the style based on the Titania Palast of Berlin, a style subsequently used extensively by Odeon. Compulsorily purchased by Thanet District Council and a programme of repairs and reinstatement of architectural features are now in hand. Parts have been reused for the Dreamland Park and the remainder is proposed for a variety of entertainment uses.

LIST ENTRY NUMBER: 1260315 Contact: Tom Foxall 01483 252035 © Historic England



© Thanet District Council

SITE NAME: Barn about 50 metres east of Ozengell Grange, Haine Road, Ramsgate DESIGNATION: Listed Building grade II* CONDITION: Very bad OCCUPANCY: Vacant/not in use PRIORITY CATEGORY: C (C) OWNER TYPE: Private

Derelict late medieval grain barn, on land formerly owned by St Augustine's Abbey, Canterbury. In a very bad condition with missing roof tiles and structural issues. Discussions are on-going about how repairs may be organised, possibly linked to nearby development sites.

LIST ENTRY NUMBER: 1336669 Contact: Liz Pollard 01483 252071

PRIORITY CATEGORIES

- Immediate risk of further rapid deterioration or loss of fabric; no
- solution agreed. Immediate risk of further rapid deterioration or loss of fabric; solution agreed but not yet implemented.
- C Slow decay; no solution agreed.
- Slow decay; solution agreed but F not yet implemented.
- Under repair or in fair to good repair, but no user identified; or under threat of vacancy with no obvious new user (applicable only to buildings capable of beneficial
- Repair scheme in progress and (where applicable) end use or user identified; or functionally redundant buildings with new use agreed but not yet implemented.

Last year's priority category is shown in brackets (otherwise, New Entry is noted).

ABBREVIATIONS

Conservation Area Listed Building Local Planning Authority National Park LPA NP RPG Registered Park and Garden Scheduled Monument Unitary Authority World Heritage Site



© Historic England

SITE NAME:	Church of St Augustine of England, St Augustine's Road,
	Ramsgate
DESIGNATION:	Listed Place of Worship grade I
CONDITION:	Poor
PRIORITY CATEGORY:	F (F)
OWNER TYPE:	Religious organisation

1281779

Important complex standing on a cliff top, constructed by AWN Pugin and containing his tomb. The site consists of a churchyard to the south and a cloister to the north with chapels, sacristy and ancillary accommodation. The church comprises a nave, crossing with tower and confessional, chancel, south aisle and chapel. The first Historic England/Heritage Lottery fund repair grant was offered in 2010 to address urgent repairs to roofs, gutters and high level masonry. With further phases in 2011, 2012 and 2013. The first phases are now complete with further repairs still required to North range.

Contact: David John 01483 252036

SITE NAME:	Quex Park settlements, Birchington		
DESIGNATION:	Scheduled Monument	LIST ENTRY NUMBER:	1005137
CONDITION:	Extensive significant problems	TREND:	Declining
PRINCIPAL VULNERABILITY:	Arable ploughing	NEW ENTRY?:	No
OWNER TYPE:	Private	CONTACT:	Alison McQuaid 01483 252048
SITE NAME:	Anglo-Saxon cemetery, Dane Valley Road, Br	roadstairs and St. Peters	
DESIGNATION:	Scheduled Monument	LIST ENTRY NUMBER:	1003601
CONDITION:	Extensive significant problems	TREND:	Declining
PRINCIPAL VULNERABILITY:	Arable ploughing	NEW ENTRY?:	No
OWNER TYPE:	Private	CONTACT:	Alison McQuaid 01483 252048
SITE NAME:	Settlement one mile (1610m) east of village,	Manston	
DESIGNATION:	Scheduled Monument	LIST ENTRY NUMBER:	1005135
CONDITION:	Extensive significant problems	TREND:	Declining
PRINCIPAL VULNERABILITY:	Arable ploughing	NEW ENTRY?:	No
OWNER TYPE:	Private	CONTACT:	Alison McQuaid 01483 252048
SITE NAME:	Anglo-Saxon cemetery south of Ozengell Gr	ange, Ramsgate / Manstor	1
DESIGNATION:	Scheduled Monument	LIST ENTRY NUMBER:	1004228
CONDITION:	Extensive significant problems	TREND:	Declining
PRINCIPAL VULNERABILITY:	Arable ploughing	NEW ENTRY?:	No
OWNER TYPE:		001.71.07	
	Mixed, multiple owners	CONTACT:	Alison McQuaid 01483 252048
SITE NAME:	Mixed, multiple owners Athelbert Road and Athelstan Road, Cliftonv		Alison McQuaid 01483 252048
SITE NAME: DESIGNATION:			Alison McQuaid 01483 252048 No
	Athelbert Road and Athelstan Road, Cliftonv	rille	·

TONBRIDGE AND MALLING



© Historic England

SITE NAME:	Church of St Mary, Church Street, Hadlow	
DESIGNATION:	Listed Place of Worship grade II*, CA	
CONDITION:	Poor	
PRIORITY CATEGORY:	D (D)	
OWNER TYPE:	Religious organisation	
LIST ENTRY NUMBER:	1070466	

Medieval village church. Tower with pyramidal spire in poor condition with failing stonework. A Heritage Lottery Fund Grant for Places of Worship for Development Stage has been completed with Delivery Stage due to commence in 2016.

Contact: David John 01483 252036

PRIORITY CATEGORIES

- Immediate risk of further rapid deterioration or loss of fabric; no
- solution agreed. Immediate risk of further rapid deterioration or loss of fabric; solution agreed but not yet implemented.
- C Slow decay; no solution agreed.
- Slow decay; solution agreed but F not yet implemented.
- Under repair or in fair to good repair, but no user identified; or under threat of vacancy with no obvious new user (applicable only to buildings capable of beneficial
- Repair scheme in progress and (where applicable) end use or user identified; or functionally redundant buildings with new use agreed but not yet implemented.

Last year's priority category is shown in brackets (otherwise, New Entry is noted).

ABBREVIATIONS

Conservation Area Listed Building Local Planning Authority National Park LPA ΝP RPG Registered Park and Garden Scheduled Monument Unitary Authority World Heritage Site

OWNER TYPE:

LIST ENTRY NUMBER:



© Historic England

© Historic England

© Historic England

SITE NAME:	Church of St Michael, Church Road, Offham
DESIGNATION:	Listed Place of Worship grade CA
CONDITION:	Poor
PRIORITY CATEGORY:	D (New entry)

1264787

Religious organisation

Small, rural church of early Norman origins with C13 chancel and tower with C15 belfry stage. The rainwater goods are in poor condition and there is some damp penetration internally. Some of the stonework is in need of repair and there is some rot to exposed roof timbers. A Heritage Lottery Fund grant has been offered towards repairs.

Contact: Robert Williams 01483 252042

Church. C12 and C15. Tower, nave, south aisle and chancel. Constructed of Kentish Ragstone. Separated from village by M20. Severe damp problems. Offered a

Development Stage Heritage Lottery Fund Grant for Places of Worship in 2016 to establish extent and cost of repairs.

SITE NAME:	Church of St Martin, Church Road, Ryarsh
DESIGNATION:	Listed Place of Worship grade II*
CONDITION:	Poor
PRIORITY CATEGORY:	C (New entry)
OWNER TYPE:	Religious organisation
LIST ENTRY NUMBER:	1070477

Contact: David John 01483 252036



SITE NAME: Church of All Saints, Snodland

DESIGNATION: Listed Place of Worship grade I,
CA

CONDITION: Poor

PRIORITY CATEGORY: D (C)

OWNER TYPE: Religious organisation

LIST ENTRY NUMBER: 1347897

Church with C12 origins restored and extended by Blomfield in C19. Poor stonework repairs have been carried out in the past including rendering walling stones and dressings with a cement based mortar which is failing. Areas of deeply eroded stonework, including west and east elevations of nave and crenelated parapet to stair turret. Some of the rainwater disposal and underground drainage appears defective. Internally there is cracked plaster above the chancel arch and decay to the timber floor structures to the tower. 2015 grant offer from the Heritage Lottery Fund towards urgent repairs.

Contact: David John 01483 252036



© Historic England

SITE NAME:	Church of St George, The Square, Wrotham
DESIGNATION:	Listed Place of Worship grade I, CA
CONDITION:	Poor
PRIORITY CATEGORY:	C (C)
OWNER TYPE:	Religious organisation
LIST ENTRY NUMBER:	1236562

Early C14 church with C15 west tower, restored in C19. Vegetation on tower/north aisle with poor provision for water run off at ground floor has led to damp and blown plaster internally within the north aisle and chancel. Water penetration at high level with blown plaster to west end and internal roof space. Slipped roof tiles and blocked downpipes adding to water ingress. Heritage Lottery Fund grant aided work for Development Works have now been completed and Delivery Phase work is due to commence in 2016.

Contact: David John 01483 252036

SITE NAME:	Town banks		
DESIGNATION:	Scheduled Monument, CA	LIST ENTRY NUMBER:	1003599
CONDITION:	Generally unsatisfactory with major localised problems	TREND:	Declining
PRINCIPAL VULNERABILITY:	Deterioration - in need of management	NEW ENTRY?:	No
OWNER TYPE:	Mixed, multiple owners	CONTACT:	Rebecca Lambert 01483 252015
SITE NAME:	Romano-British villa, Anglo-Saxon cemetery and as	ssociated remains a	t Eccles, Aylesford
DESIGNATION:	Scheduled Monument	LIST ENTRY NUMBER:	1011770
CONDITION:	Extensive significant problems	TREND:	Declining
PRINCIPAL VULNERABILITY:	Arable ploughing	NEW ENTRY?:	No
OWNER TYPE:		CONTACT:	Alison McQuaid 01483 252048

PRIORITY CATEGORIES

- A Immediate risk of further rapid deterioration or loss of fabric; no solution agreed.
- solution agreed.

 B Immediate risk of further rapid deterioration or loss of fabric; solution agreed but not yet implemented.
- C Slow decay; no solution agreed.
- Slow decay; solution agreed but F not yet implemented.

 Full ladar repair on in fair to good.
- Under repair or in fair to good repair, but no user identified; or under threat of vacancy with no obvious new user (applicable only to buildings capable of beneficial use).
- Repair scheme in progress and (where applicable) end use or user identified; or functionally redundant buildings with new use agreed but not yet implemented.

Last year's priority category is shown in brackets (otherwise, New Entry is noted).

ABBREVIATIONS CA Conservation Area LB Listed Building LPA Local Planning Authority NP National Park RPG Registered Park and Garden SM Scheduled Monument UA Unitary Authority WHS World Heritage Site

SITE NAME:	Chapel of St Blaise, Offham		
DESIGNATION:	Scheduled Monument	LIST ENTRY NUMBER:	1005488
CONDITION:	Generally unsatisfactory with major localised problems	TREND:	Declining
PRINCIPAL VULNERABILITY:	Scrub/tree growth	NEW ENTRY?:	No
OWNER TYPE:	Private	CONTACT:	Alison McQuaid 01483 252048

TUNBRIDGE WELLS



© Historic England Archive

SITE NAME:	Providence Chapel, Stone Street, Cranbrook
DESIGNATION:	Listed Building grade II*, CA
CONDITION:	Very bad
OCCUPANCY:	Vacant/not in use
PRIORITY CATEGORY:	A (A)
OWNER TYPE:	Private

1084808

Strict Baptist chapel, no longer used for worship. 1795 with early to mid C19 alterations. A temporary scaffold roof has been erected to limit water ingress. A feasibility study has been completed recommending its use by the community, and restoration led by an as yet unformed preservation trust. However, the current owner is not pursuing this option and the building's condition is rapidly worsening.

Contact: Tom Foxall 01483 252035



© Historic England

SITE NAME:	Church of St Mary, The Street, Frittenden
DESIGNATION:	Listed Place of Worship grade II*, CA
CONDITION:	Poor
PRIORITY CATEGORY:	C (New entry)
OWNER TYPE:	Religious organisation
LIST ENTRY NUMBER:	1116253

Parish church. 1846-8 by R C Hussey, incorporating base of C15 tower; extended and restored 1861 and 1881. Wealden sandstone with Caen stone dressings and plain tiled roof. Chancel with south chapel, nave with aisles, north and south porches northern vestry and western tower. Three stage tower, the lower two stages at least C15, Roof and gutters require repairs, as well as stonework and the windows on the south side. The Heritage Lottery Fund have offered a Development Stage Grant for Places of Worship to assess cost of these repairs

Contact: David John 01483 252036

SITE NAME:	High Rocks Camp (see also Wealden, East Sussex), Frant		
DESIGNATION:	Scheduled Monument	LIST ENTRY NUMBER:	1003816
CONDITION:	Extensive significant problems	TREND:	Declining
PRINCIPAL VULNERABILITY:	Arable ploughing	NEW ENTRY?:	No
OWNER TYPE:	Private, multiple owners	CONTACT:	Alison McQuaid 01483 252048
SITE NAME:	Royal Tunbridge Wells		
DESIGNATION:	Conservation Area, 266 LBs, 2 RPGs	NEW ENTRY?:	No
CONDITION:	At risk	TREND:	Improving
VULNERABILITY:	Unknown	CONTACT:	Mark Stephenson (LPA) 01892 526121

KENT / EAST SUSSEX

TUNBRIDGE WELLS / WEALDEN



© Historic England

SITE NAME:	Bayham Abbey, Lamberhurst / Frant
DESIGNATION:	Registered Park and Garden grade II, 8 LBs, SM
CONDITION:	Generally unsatisfactory with major localised problems
VULNERABILITY:	Medium
TREND:	Declining
NEW ENTRY?:	No
OWNER TYPE:	Mixed, multiple owners
LIST ENTRY NUMBER:	1000257

Late C19 mansion gardens with formal terraces and informal pleasure ground all set within a Humphry Repton park focused on the abbey ruins. The property was divided and sold in the 1970s and has become further fragmented since then. English Heritage Trust looks after the abbey ruins but fragmentation of ownership has severely compromised this significant picturesque landscape. Coordinated action is needed to conserve the historic landscape - part of which lies in East Sussex and part in

Contact: Kay Richardson 01483 252000

PRIORITY CATEGORIES


- Immediate risk of further rapid deterioration or loss of fabric; no
- solution agreed. Immediate risk of further rapid deterioration or loss of fabric; solution agreed but not yet implemented.
- Slow decay; no solution agreed.
- Slow decay; solution agreed but F not yet implemented.
- Under repair or in fair to good repair, but no user identified; or under threat of vacancy with no obvious new user (applicable only to buildings capable of beneficial
- Repair scheme in progress and (where applicable) end use or user identified; or functionally redundant buildings with new use agreed but not yet implemented.

Last year's priority category is shown in brackets (otherwise, New Entry is noted).

ABBREVIATIONS

Conservation Area Listed Building Local Planning Authority National Park I PA ΝP Registered Park and Garden Scheduled Monument RPG UA Unitary Authority
WHS World Heritage Site

KENT (OFF)



© Wessex Archaeology and the Port of

SITE NAME:	London, The Nore
DESIGNATION:	Protected Wreck Site
CONDITION:	Extensive significant problems
VULNERABILITY:	High
TREND:	Declining
PRIORITY CATEGORY:	E (E)
OWNER TYPE:	Government or agency

1000088

The London was a Second Rate 'Large Ship' built in Chatham in 1654 during the Interregnum. She is known to have participated in the First Dutch War (1652-4) and later formed part of an English Squadron sent to collect Charles II from the Netherlands and restore him to the throne. The London blew-up on passage from Chatham in March 1665. A series of artefacts have been identified on the river bed and recovered to the surface. An excavation project, #LondonWreck1665, is currently underway on the site in partnership with Cotswold Archaeology, Southend Museums Service and the licensed dive team.

Contact: Alison James 01332 881663



© Historic England

SITE NAME:	Rooswijk, towards the north eastern end of the Kellett Gut
DESIGNATION:	Protected Wreck Site
CONDITION:	Generally unsatisfactory with major localised problems
VULNERABILITY:	High
TREND:	Declining
PRIORITY CATEGORY:	E (E)
OWNER TYPE:	Private
LIST ENTRY NUMBER:	1000085

The VOC (Dutch East Company) ship Rooswijk was built in Amsterdam in 1737 but stranded on the Goodwin Sands in 1739 while en route from the Texel to the East Indies. The site represents archaeological evidence for the practice of large-scale overseas commerce between the Netherlands and Asia during the C18. As with other sites in the Goodwins, archaeological material is at risk owing to mobile sediments causing periodic exposure. A diver survey is planned for 2016 in a joint project with the Dutch Cultural Heritage Agency and other stakeholders.

Part of the major C18 landward defence to the dockyard at Chatham. Open to the public as part of the Great Lines Heritage Park. Grants from Historic England and others have conserved main part but significant areas still derelict. Stage 2 Heritage Lottery Fund application in preparation.

Contact: Alison James 01332 881663

MEDWAY (UA)



© Historic	England

SITE NAME:	Brompton Lines (Fort Amherst)
DESIGNATION:	Scheduled Monument, part in CA
CONDITION:	Poor
OCCUPANCY:	Vacant/not in use
PRIORITY CATEGORY:	B (B)
OWNER TYPE:	Government or agency

LIST ENTRY NUMBER: 1003364 Contact: Peter Kendall 01483 252038



D Historic England

SITE NAME:	Brompton Lines, Chatham
DESIGNATION:	Scheduled Monument, part in CA
CONDITION:	Poor
OCCUPANCY:	N/A
PRIORITY CATEGORY:	C (C)
OWNER TYPE:	Charity (heritage)
LIST ENTRY NUMBER:	1003364

Landward defences to dockyard at Chatham, subsequently used in part as a pleasure ground for officers. Defences cross Ministry of Defence owned land, housing and Brompton Barracks. Lower lines site now released to new owner. Discussions continue about management of retained Ministry of Defence parts.

Contact: Peter Kendall 01483 252038

PRIORITY CATEGORIES

- Immediate risk of further rapid deterioration or loss of fabric; no
- solution agreed. Immediate risk of further rapid deterioration or loss of fabric; solution agreed but not yet implemented.
- Slow decay; no solution agreed.
- Slow decay; solution agreed but F not yet implemented.
- Under repair or in fair to good repair, but no user identified; or under threat of vacancy with no obvious new user (applicable only to buildings capable of beneficial
- Repair scheme in progress and (where applicable) end use or user identified; or functionally redundant buildings with new use agreed but not yet implemented.

Last year's priority category is shown in brackets (otherwise. New Entry is noted).

ABBREVIATIONS

Conservation Area Listed Building Local Planning Authority National Park I PA ΝP Registered Park and Garden Scheduled Monument RPG Unitary Authority World Heritage Site



© Historic England Archive

SITE NAME:	Fort Darnet
DESIGNATION:	Scheduled Monument
CONDITION:	Very bad
OCCUPANCY:	Vacant/not in use
PRIORITY CATEGORY:	A (A)
OWNER TYPE:	Private

1019642

A Royal Commission fort circa 1860, in the Medway Estuary. Constructed as part of the 1859 Royal Commission inspired refortification programme of the 1860s and 70s to protect Chatham dockyard. Partially flooded.

Contact: Peter Kendall 01483 252038

ACCOUNTS ON THE PARTY OF THE PA	
	200-
	7
AND COMPANY OF THE PARK OF THE PARK	THE PARTY NAMED IN
	THE RESERVE TO THE PERSON NAMED IN
THE RESERVE OF THE PARTY OF THE	Section 1997
The second secon	
CONTRACTOR OF THE PARTY OF THE	
THE RESERVE OF THE PARTY OF THE	A SA
The second second	
THE RESIDENCE OF THE RESIDENCE OF THE PARTY	CHARLES TO THE
THE RESIDENCE OF THE PARTY OF T	Section 1
THE RESIDENCE AND ADDRESS OF THE PARTY OF TH	
CONTRACTOR OF THE PERSON NAMED IN COLUMN 1	
CONTRACTOR OF THE PERSON NAMED IN COLUMN TWO	
A SULL STREET, SALES	The second second
	-
The state of the s	- 1 dillo
	100
	AND DESCRIPTION OF THE PARTY.
	Carlotte and the latest
	-
	1000

© Historic England Archive

SITE NAME:	Cliffe Fort, Cliffe and Cliffe Woods
DESIGNATION:	Scheduled Monument
CONDITION:	Very bad
OCCUPANCY:	Vacant/not in use
PRIORITY CATEGORY:	C (C)
OWNER TYPE:	Commercial company
LIST ENTRY NUMBER:	1003403

Fort circa 1860. Fort is now flooded. Much of it is stable due to massive construction, but significant detail is vulnerable to decay or vandalism. Remains of Brennan Torpedo Rail are also vulnerable to erosion. Historic England has carried out a detailed survey.

1003403 Contact: David John 01483 252036



© Historic England Archive

SITE NAME:	Cooling Castle, Cooling	A quadrangular castle with ruined fabri
DESIGNATION:	Scheduled Monument and Listed Buildings - 2 grade I, LB grade II	in need of major repair.
CONDITION:	Very bad	
OCCUPANCY:	Part occupied/part in use	
PRIORITY CATEGORY:	A (A)	
OWNER TYPE:	Private	
LIST ENTRY NUMBER:	1009018 and 1085771; 1085770	Contact: Peter Kendall 01483 252038

A quadrangular castle with ruined fabric, some of which is in need of major repair.



© Historic England

STE NAME:	manor, Upnor Road (south side), Frindsbury Extra
DESIGNATION:	Listed Building grade I, CA
CONDITION:	Very bad
OCCUPANCY:	Vacant/not in use
PRIORITY CATEGORY:	C (C)
OWNER TYPE:	Commercial company

Para 30 wards south east of the

Very fine medieval barn, redundant for agricultural use and subject to major fire damage. A programme of urgent holding repairs is complete and a plan for its full restoration and reuse is under discussion.



© Historic England

SITE NAME:	No. 8 machine shop, Dock
LIST ENTRY NUMBER:	1204320
OWNER TYPE:	Commercial company
PRIORITY CATEGORY:	C (C)
OCCUPANCY:	Vacant/not in use

1840 former dry dock cover which was later used as a Machine Shop but is now disused. Cladding removed so the cast iron members and joints are now corroding. Possible solutions are in the process of being investigated.

Contact: Tom Foxall 01483 252035

Head Road, Chatham Dockyard, Gillingham DESIGNATION: Listed Building grade II* CONDITION: Poor OCCUPANCY: Vacant/not in use PRIORITY CATEGORY: C (C) OWNER TYPE: Government or agency

1267822

Contact: Tom Foxall 01483 252035

PRIORITY CATEGORIES

- Immediate risk of further rapid deterioration or loss of fabric; no
- solution agreed. Immediate risk of further rapid deterioration or loss of fabric; solution agreed but not yet implemented.
- Slow decay; no solution agreed.
- Slow decay; solution agreed but F not yet implemented.

LIST ENTRY NUMBER:

- Under repair or in fair to good repair, but no user identified; or under threat of vacancy with no obvious new user (applicable only to buildings capable of beneficial
- Repair scheme in progress and (where applicable) end use or user identified; or functionally redundant buildings with new use agreed but not yet implemented.

Last year's priority category is shown in brackets (otherwise, New Entry is noted).

ABBREVIATIONS Conservation Area Listed Building Local Planning Authority National Park I PA ΝP RPG Registered Park and Garden Scheduled Monument Unitary Authority World Heritage Site

LIST ENTRY NUMBER:

LIST ENTRY NUMBER:



© Historic England Archive

SITE NAME:	Cockham Wood Fort, Hoo St. Werburgh
DESIGNATION:	Scheduled Monument
CONDITION:	Very bad
OCCUPANCY:	Vacant/not in use
PRIORITY CATEGORY:	A (A)
OWNER TYPE:	Private

1003362

A rare C17 artillery fort. The brick lower battery is very decayed as it is washed by the tidal Medway. The higher earthwork batteries survive but in woodland, with the remains of a redoubt and commander's house.

Contact: Peter Kendall 01483 252038

on an island in the Medway.



© Historic England Archive

SITE NAME:	Fort Hoo, Hoo St. Werburgh
DESIGNATION:	Scheduled Monument
CONDITION:	Poor
OCCUPANCY:	Vacant/not in use
PRIORITY CATEGORY:	C (C)
OWNER TYPE:	Commercial company

1019643

Sister fort to Fort Darnett circa 1860. Fort lies abandoned

Artillery tower of 1855 with C20 additions. Forms part of the defences to Sheerness dockyard. Abandoned and

Contact: Peter Kendall 01483 252038

surrounded by the sea at high tide.



© Historic England

SITE NAME:	Artillery Tower (Grain Tower), Isle of Grain
DESIGNATION:	Scheduled Monument and Listed Building grade II
CONDITION:	Very bad
OCCUPANCY:	Vacant/not in use
PRIORITY CATEGORY:	C (C)

C(C)Private

> 1019955 and 1204520 Contact: Paul Roberts 01483 252032



© Historic England

SITE NAME:	351, High Street, Rochester	
DESIGNATION:	Listed Building grade II*, CA	
CONDITION:	Poor	
OCCUPANCY:	Vacant/not in use	
PRIORITY CATEGORY:	E (E)	
OWNER TYPE:	Commercial company	
LIST ENTRY NUMBER:	1320136	

has been removed. Contains superb staircase and panelled rooms. Later industrial buildings to the rear. Empty since closed as a shop; however a programme of repairs is underway.

Medieval country church built of Kentish ragstone with limestone dressings. Flooring is being damaged by woodworm infestation. A Heritage Lottery Fund grant was awarded for the Development stage and repairs to the

Early C18 town house, last used as a shop in 1980s which

Contact: David John 01483 252036



© Historic England

SITE NAME:	Church of St Werburgh, Church Street, Hoo St. Werburgh
DESIGNATION:	Listed Place of Worship grade I
CONDITION:	Poor
PRIORITY CATEGORY:	D (D)
OWNER TYPE:	Religious organisation
LIST ENTRY NUMBER:	1204440

Contact: David John 01483 252036

flooring commenced in 2015.

PRIORITY CATEGORIES

- Immediate risk of further rapid deterioration or loss of fabric; no
- solution agreed. Immediate risk of further rapid deterioration or loss of fabric; solution agreed but not yet implemented.
- Slow decay; no solution agreed.
- Under repair or in fair to good repair, but no user identified; or under threat of vacancy with no obvious new user (applicable only to buildings capable of beneficial
- Repair scheme in progress and (where applicable) end use or user identified; or functionally redundant buildings with new use agreed but not yet implemented.

Last year's priority category is shown in brackets (otherwise, New Entry is noted).

ABBREVIATIONS

Conservation Area Listed Building Local Planning Authority National Park I PA ΝP Registered Park and Garden Scheduled Monument RPG UA Unitary Authority
WHS World Heritage Site

SITE NAME:	Gillingham Green		
DESIGNATION:	Conservation Area, 8 LBs	NEW ENTRY?:	No
CONDITION:	Very bad	TREND:	No significant change
VULNERABILITY:	High	CONTACT:	Martin McKay (LPA) 01634 331721
SITE NAME:	Halling		
DESIGNATION:	Conservation Area, 4 LBs, SM	NEW ENTRY?:	No
CONDITION:	Poor	TREND:	No significant change
VULNERABILITY:	High	CONTACT:	Martin McKay (LPA) 01634 331721
SITE NAME:	Railway Street		
SITE NAME: DESIGNATION:	Railway Street Conservation Area	NEW ENTRY?:	No
	•	NEW ENTRY?: TREND:	No No significant change
DESIGNATION:	Conservation Area		
DESIGNATION: CONDITION:	Conservation Area Very bad	TREND:	No significant change
DESIGNATION: CONDITION:	Conservation Area Very bad	TREND:	No significant change
DESIGNATION: CONDITION: VULNERABILITY:	Conservation Area Very bad High	TREND:	No significant change
DESIGNATION: CONDITION: VULNERABILITY: SITE NAME:	Conservation Area Very bad High Rainham	TREND: CONTACT:	No significant change Martin McKay (LPA) 01634 331721
DESIGNATION: CONDITION: VULNERABILITY: SITE NAME: DESIGNATION:	Conservation Area Very bad High Rainham Conservation Area, 11 LBs	TREND: CONTACT: NEW ENTRY?:	No significant change Martin McKay (LPA) 01634 331721 No

MILTON KEYNES (UA)



SITE NAME: Orchard House, 67 and 69, High Street, Olney DESIGNATION: Listed Building grade II*, CA CONDITION: OCCUPANCY: Occupied/in use PRIORITY CATEGORY: F(C) OWNER TYPE: Private

Pair of C18 houses converted into a single dwelling in 1904 by Ellis Anderson for Joseph William Mann. An exceptionally complete Edwardian interior. After remaining unoccupied for several years it had fallen into disrepair and the interior was at risk of being lost. New owners have taken on the property, it is now reoccupied and the most urgent works have been carried out.

LIST ENTRY NUMBER: 1222060 Contact: Nicola Lauder 01483 252074 © Historic England

SITE NAME:	Roman town of Magiovinium and Roman fort	, Bletchley and Fenny Str	atford / Bow Brickhill	
DESIGNATION:	Scheduled Monument	LIST ENTRY NUMBER:	1006943	
CONDITION:	Extensive significant problems	TREND:	Declining	
PRINCIPAL VULNERABILITY:	Arable ploughing	NEW ENTRY?:	No	
OWNER TYPE:	Mixed, multiple owners	CONTACT:	Andy White 01483 252047	
SITE NAME:	St Martin's Chapel (site of), Emberton			
DESIGNATION:	Scheduled Monument	LIST ENTRY NUMBER:	1021373	
CONDITION:	Extensive significant problems	TREND:	Declining	
PRINCIPAL VULNERABILITY:	Arable ploughing	NEW ENTRY?:	No	
OWNER TYPE:	Commercial company	CONTACT:	Andy White 01483 252047	
SITE NAME:	Wolverton, Wolverton and Greenleys / Stantonbury			
DESIGNATION:	Conservation Area, 16 LBs	NEW ENTRY?:	Yes	
CONDITION:	Fair	TREND:	Deteriorating significantly	
VULNERABILITY:	Low	CONTACT:	Simon Peart (LPA) 01908 252613	

PRIORITY CATEGORIES

- Immediate risk of further rapid deterioration or loss of fabric; no
- solution agreed. Immediate risk of further rapid deterioration or loss of fabric; solution agreed but not yet implemented.
- C Slow decay; no solution agreed.
- Slow decay; solution agreed but F not yet implemented. D
 - Under repair or in fair to good repair, but no user identified; or under threat of vacancy with no obvious new user (applicable only to buildings capable of beneficial
- Repair scheme in progress and (where applicable) end use or user identified; or functionally redundant buildings with new use agreed but not yet implemented.

Last year's priority category is shown in brackets (otherwise, New Entry is noted).

ABBREVIATIONS

Conservation Area Listed Building Local Planning Authority National Park LPA NP RPG Registered Park and Garden Scheduled Monument UA Unitary Authority
WHS World Heritage Site

OXFORDSHIRE

CHERWELL



© Historic England

SITE NAME: Ruins of Hampton Gay Manor House, Hampton Gay and Poyle

Scheduled Monument and Listed DESIGNATION: Building grade II, part in LB grade II, part in CA

CONDITION: Very bad

OCCUPANCY: N/A PRIORITY CATEGORY: A(A)

OWNER TYPE: Commercial company

LIST ENTRY NUMBER: 1006334 and 1220230

Ruins of late C16 manor house, which burnt down in 1887. Ruin in very poor condition suffering from structural problems and with substantial vegetation growth. A programme of consolidation works needs to be agreed and implemented. A funding application in 2014 was not successful.

Contact: Nicola Lauder 01483 252074



© Historic England

SITE NAME: Defence and ancillary structures at RAF Bicester, Bicester, Launton DESIGNATION: Scheduled Monument, CA CONDITION: Poor OCCUPANCY: Vacant/not in use PRIORITY CATEGORY: C(C)OWNER TYPE: Commercial company

LIST ENTRY NUMBER: 1021455 The most complete and strongly representative example of an RAF airbase from the interwar expansion, built as a bomber station as part of the 1920s Home Defence Expansion Scheme. It is the scheduled monuments on the airfield site that are at risk from decay and vegetation. These comprise the southern bomb stores (pictured) and several defensive structures. With their successful ongoing campaign of work to listed buildings the new owners are now working with Historic England to address the issues. In 2016 Historic England grant aided "exemplar" repairs to four of the defensive structures.

Contact: Nicola Lauder 01483 252074



© Historic England

SITE NAME:	Church of St Mary, Horse Fair, Banbury
DESIGNATION:	Listed Place of Worship grade I, CA
CONDITION:	Poor
PRIORITY CATEGORY:	C (C)
OWNER TYPE:	Religious organisation
LIST ENTRY NUMBER:	1369519

St Mary's Banbury is a very fine late C18 classical church with a highly distinctive tower designed by the well-known architect S P Cockerell with additions by his son, C R Cockerell, in 1818-22. Poor roof detailing led to water ingress and much of the high level stonework is very dilapidated. The congregation secured a grant from the Places of Worship Roof Repair Fund in 2015 and implemented a programme of roof repairs in early 2016. Urgent repairs to the East end remain outstanding and the church plan to make an application to the Heritage Lottery Fund for grant towards this.

A large church with a three-stage, embattled, tower of late

Perpendicular date, the church was heavily restored in the mid C19. Some elements of C12 and C14 carving are still in evidence. Most external stonework was showing signs of shaling and blistering. The rainwater goods and drainage are gradually being repaired. The Heritage Lottery Fund offered a grant in 2013 and the south aisle parapet works

Contact: Nicola Lauder 01483 252074



© Historic England

SITE NAME:	Church of St Edburg, Church Street, Bicester
DESIGNATION:	Listed Place of Worship grade I, CA
CONDITION:	Poor
PRIORITY CATEGORY:	C (F)
OWNER TYPE:	Religious organisation
LIST ENTRY NUMBER:	1199769

were completed. A further grant application has been made in 2016 to the Heritage Lottery Fund for high level stonework repairs to the tower and porch. Contact: Nicola Lauder 01483 252074

A Listania Fundand

© Historic England

SITE NAME: Church of St Mary the Virgin, Church Lane, Cropredy Listed Place of Worship grade I, DESIGNATION: CA CONDITION: Poor PRIORITY CATEGORY: D (D) OWNER TYPE: Religious organisation

1216164

Large village church mainly dating from the C14, with clerestoried nave, north and south aisles, chancel with chapels and vestry, and west tower, built of ironstone. At risk due to defective roofs, decaying stonework and inadequate rainwater disposal. Grant has been offered by the Heritage Lottery Fund towards repairs to the roofs, rainwater goods and underground drainage system, and these works are due be completed in 2016. Further repairs to the stonework, including parapets, clerestorey windows and gargoyles are still required.

Contact: Robert Williams 01483 252042

PRIORITY CATEGORIES

- Immediate risk of further rapid deterioration or loss of fabric; no
- solution agreed. Immediate risk of further rapid deterioration or loss of fabric; solution agreed but not yet implemented.
- Slow decay; no solution agreed.
- Slow decay; solution agreed but F not yet implemented.

LIST ENTRY NUMBER:

- Under repair or in fair to good repair, but no user identified; or under threat of vacancy with no obvious new user (applicable only to buildings capable of beneficial
- Repair scheme in progress and (where applicable) end use or user identified; or functionally redundant buildings with new use agreed but not yet implemented.

Last year's priority category is shown in brackets (otherwise.

I PA ΝP New Entry is noted). RPG

ABBREVIATIONS

Conservation Area Listed Building Local Planning Authority National Park Registered Park and Garden Scheduled Monument Unitary Authority World Heritage Site



© Historic England

SITE NAME:	Church of St Mary, Church Lane, Kirtlington
DESIGNATION:	Listed Place of Worship grade II*, CA
CONDITION:	Poor
PRIORITY CATEGORY:	F(D)
OWNER TYPE:	Religious organisation

1300872

In origin, a C12 church with C13 and C15 additions. In 1770 the tower had become dilapidated and was demolished, to be rebuilt by Benjamin Ferrey in 1853 in a Norman style. The remainder of the church was rebuilt by George Gilbert Scott in 1877. In summer 2013, the roof coverings of the north and south aisles were assessed as at the end of their useful life. A successful application to the Heritage Lottery Fund has resulted in a grant-funded project that is due to be completed before the end of 2016.

Contact: Nicola Lauder 01483 252074

SITE NAME:	Ilbury Camp hillfort, Deddington		
DESIGNATION:	Scheduled Monument	LIST ENTRY NUMBER:	1015167
CONDITION:	Generally satisfactory but with significant localised problems	TREND:	Declining
PRINCIPAL VULNERABILITY:	Animal burrowing - extensive	NEW ENTRY?:	No
OWNER TYPE:	Private, multiple owners	CONTACT:	Andy White 01483 252047
SITE NAME:	Islip Roman villa, 300m east of Hillside Farm, Islip		
DESIGNATION:	Scheduled Monument	LIST ENTRY NUMBER:	1015161
CONDITION:	Extensive significant problems	TREND:	Declining
PRINCIPAL VULNERABILITY:	Arable ploughing	NEW ENTRY?:	No
OWNER TYPE:	Private	CONTACT:	Andy White 01483 252047
SITE NAME:	Blenheim Villa, a Roman villa and associated field sy and Thrupp	stem 200m north	east of Little Cote, Shipton-on-Cherwell
DESIGNATION:	Scheduled Monument	LIST ENTRY NUMBER:	1021367
CONDITION:	Extensive significant problems	TREND:	Declining
PRINCIPAL VULNERABILITY:	Arable ploughing	NEW ENTRY?:	No
OWNER TYPE:	Private	CONTACT:	Andy White 01483 252047
SITE NAME:	Banbury Grimsbury, North Oxfordshire, Banbury		
DESIGNATION:	Conservation Area, 2 LBs	NEW ENTRY?:	No
CONDITION:	Very bad	TREND:	Deteriorating significantly
VULNERABILITY:	Low	CONTACT:	Rose Todd (LPA) 01295 221846
SITE NAME:	RAF Upper Heyford, Upper Heyford, Ardley, Uppe	er Heyford / Ardley	/ / Somerton
DESIGNATION:	Conservation Area, 5 LBs, SM	NEW ENTRY?:	No
CONDITION:	Very bad	TREND:	Deteriorating
VULNERABILITY:	Medium	CONTACT:	Rose Todd (LPA) 01295 221846

OXFORD



SITE NAME:

Swing bridge, near Rewley Road

DESIGNATION:

CONDITION:

Very bad

OCCUPANCY:

N/A

PRIORITY CATEGORY:

B (B)

OWNER TYPE:

Commercial company

LIST ENTRY NUMBER:

1003651

Rewley Road Swing Bridge is a disused railway swing bridge over Sheepwash Channel in west Oxford. The bridge was designed by Robert Stephenson and built in 1850-1. It was reconstructed in 1890 and 1906, latterly using steel girders. The bridge closed to passenger traffic in 1951 and to goods in 1984. The bridge is suffering from rapid decay of the plating and paintwork protecting the 1850s mechanism and early fabric. Historic England has provided grant aid towards investigations into the extent and cost of repairs, and is now providing further funding towards the actual repairs.

Contact: Clare Charlesworth 01483 252041

PRIORITY CATEGORIES

© Historic England

- A Immediate risk of further rapid deterioration or loss of fabric; no solution agreed.
- solution agreed.

 B Immediate risk of further rapid deterioration or loss of fabric; solution agreed but not yet implemented.
- C Slow decay; no solution agreed.
- Slow decay; solution agreed but F not yet implemented.
- E Under repair or in fair to good repair, but no user identified; or under threat of vacancy with no obvious new user (applicable only to buildings capable of beneficial use).
- Repair scheme in progress and (where applicable) end use or user identified; or functionally redundant buildings with new use agreed but not yet implemented.

NOTE Last year's priority category is shown in brackets (otherwise.

New Entry is noted).

ABBREVIATIONS

CA Conservation Area

LB Listed Building
LPA Local Planning Authority
NP National Park
RPG Registered Park and Garden
SM Scheduled Monument
UA Unitary Authority
WHS World Heritage Site



SITE NAME:	Church of St Thomas the Martyr, St Thomas Street
DESIGNATION:	Listed Place of Worship grade II
CONDITION:	Poor
PRIORITY CATEGORY:	C (C)
OWNER TYPE:	Religious organisation
LIST ENTRY NUMBER:	1047122

Church with chancel dating to late C12 and C15-C16 nave, west tower and north chapel. Roof covering in poor condition though structurally sound overall. The rainwater goods are generally adequate apart from one gutter, and stonework is fair to poor.

Contact: Nicola Lauder 01483 252074

© Historic England

SOUTH OXFORDSHIRE



SITE NAME: Well house, Wick Farmhouse, Barton, Beckley and Stowood DESIGNATION: Listed Building grade II* CONDITION: Poor OCCUPANCY: N/A PRIORITY CATEGORY: C(C)OWNER TYPE: Private

Well house associated with Wick Farmhouse, late C17, in poor condition and not in use. Square plan ashlar structure in Baroque style with stone benches lining walls. Well now

© Historic England

LIST ENTRY NUMBER: 1047637

OWNER TYPE:

LIST ENTRY NUMBER:

Contact: Nicola Lauder 01483 252074

Contact: Andy White 01483 252047

Contact: Nicola Lauder 01483 252074



© Historic England

SITE NAME:	Walled garden approximately 30 metres west of Manor Farmhouse, North Weston, Great Haseley
DESIGNATION:	Listed Building grade II*
CONDITION:	Very bad
OCCUPANCY:	N/A
PRIORITY CATEGORY:	A (A)

Private

1369269

Walled garden, with loggia, dating from early C18. Built of brick with limestone ashlar details and a plain tile roof to the loggia. The wall has a moulded brick coping. It was formerly part of the North Weston Manor which was largely demolished in early C19. The wall tops are disintegrating; there are structural cracks and the loggia is propped to prevent collapse. A meeting has been held to discuss how a project might be developed to see the structure repaired, the area within it used and the walls maintained. Options are being considered.

© Historic England

SITE NAME:	Fernhouse, archway, gateway and walls, The Street, Mapledurham
DESIGNATION:	Listed Building grade II* CA

Listed Building grade II*, CONDITION: Poor OCCUPANCY: Vacant/not in use PRIORITY CATEGORY: C(C)

OWNER TYPE: Private LIST ENTRY NUMBER: 1059520 Fernhouse, archway, gateway and walls of the walled garden to Mapledurham House. C17 and C18. The Fernhouse is roofless and in need of repair.



© Historic England

SITE NAME:	Church of All Saints, Cuddesdon, Cuddesdon and Denton
DESIGNATION:	Listed Place of Worship grade I
CONDITION:	Poor
PRIORITY CATEGORY:	D (D)
OWNER TYPE:	Religious organisation
LIST ENTRY NUMBER:	1047709

A late C12 church with later medieval additions, which belonged to Abingdon Abbey. Restored in two phases in the CI9 by Ferrey (1849) and then by Street (1851-3). In early 2014, the church was assessed as being in poor condition because of the urgent nature of works required to the south porch. A successful application to the Heritage Lottery Fund Grants for Places of Worship scheme was made during 2014, and the repair project is currently being developed.

Contact: Clare Charlesworth 01483 252041

PRIORITY CATEGORIES

- Immediate risk of further rapid deterioration or loss of fabric; no
- solution agreed. Immediate risk of further rapid deterioration or loss of fabric; solution agreed but not yet implemented.
- Slow decay; no solution agreed.
- Slow decay; solution agreed but not yet implemented.
- Under repair or in fair to good repair, but no user identified; or under threat of vacancy with no obvious new user (applicable only to buildings capable of beneficial
- Repair scheme in progress and (where applicable) end use or user identified; or functionally redundant buildings with new use agreed but not yet implemented.

Last year's priority category is shown in brackets (otherwise. New Entry is noted).

ABBREVIATIONS I PA ΝP RPG

Conservation Area Listed Building Local Planning Authority National Park Registered Park and Garden Scheduled Monument Unitary Authority World Heritage Site



- S	100	
© Historic England		
e i listoric Erigiano		

SITE NAME: Parish Church of St Mary the Virgin, Hart Street, Henley-on-Thames

Listed Place of Worship grade DESIGNATION: II*, CA

CONDITION: Poor PRIORITY CATEGORY: C (C)

OWNER TYPE: Religious organisation

LIST ENTRY NUMBER: 1218999

LIST ENTRY NUMBER:

A church of late Gothic origin, with a distinctive chequered pattern of flint and stone, occupying a prominent position next to one of the bridges crossing the Thames into the town. The most recent Quinquennial Inspection report identified problems with most of the roof coverings, and wall repairs because of water ingress.

Contact: Nicola Lauder 01483 252074

-		
	310	

© Historic England

SITE NAME:	Church of All Saints, Church Street, North Moreton
DESIGNATION:	Listed Place of Worship grade I, CA
CONDITION:	Poor
PRIORITY CATEGORY:	D (D)
OWNER TYPE:	Religious organisation

1181258

Church, mainly flint and sandstone, with tiled nave and chancel, and sheet roof to south aisle. Mostly mid C13 to C14, altered C15 and restored in Victorian era. The tower and chantry chapel have already had works carried out to them, but several further phases of work are likely to be required to fully repair and re-cover the remaining roofs. Two Historic England/Heritage Lottery Fund grant-aided projects have been completed addressing these works so far. Further phase of work still required to address outstanding issues.

Contact: Clare Charlesworth 01483 252041

SITE NAME:	North Stoke henge and ring ditch site, Crowmars	sh / South Stoke	
DESIGNATION:	Scheduled Monument	LIST ENTRY NUMBER:	1006335
CONDITION:	Extensive significant problems	TREND:	Declining
PRINCIPAL VULNERABILITY:	Arable ploughing	NEW ENTRY?:	No
OWNER TYPE:	Mixed, multiple owners	CONTACT:	Andy White 01483 252047
SITE NAME:	Dike Hills, Dorchester		
DESIGNATION:	Scheduled Monument	LIST ENTRY NUMBER:	1006364
CONDITION:	Extensive significant problems	TREND:	Declining
PRINCIPAL VULNERABILITY:	Animal burrowing - extensive	NEW ENTRY?:	No
OWNER TYPE:	Private	CONTACT:	Andy White 01483 252047
SITE NAME:	Settlement site at Northfield Farm, Long Wittenh	am / Little Wittenha	ım
DESIGNATION:	Scheduled Monument	LIST ENTRY NUMBER:	1002925
CONDITION:	Extensive significant problems	TREND:	Declining
PRINCIPAL VULNERABILITY:	Arable ploughing	NEW ENTRY?:	No
OWNER TYPE:	Commercial company	CONTACT:	Andy White 01483 252047
SITE NAME:	Long barrow 140m north west of Cooks Cottage	s, Warborough	
DESIGNATION:	Scheduled Monument	LIST ENTRY NUMBER:	1016629
CONDITION:	Extensive significant problems	TREND:	Declining
PRINCIPAL VULNERABILITY:	Arable ploughing	NEW ENTRY?:	No
OWNER TYPE:	Private	CONTACT:	Andy White 01483 252047
SITE NAME:	Long barrow 340m north west of Cooks Cottage	s, Warborough	
DESIGNATION:	Scheduled Monument	LIST ENTRY NUMBER:	1016632
CONDITION:	Extensive significant problems	TREND:	Declining
PRINCIPAL VULNERABILITY:	Arable ploughing	NEW ENTRY?:	No
OWNER TYPE:	Private	CONTACT:	Andy White 01483 252047

PRIORITY CATEGORIES

- Immediate risk of further rapid deterioration or loss of fabric; no
- solution agreed. Immediate risk of further rapid deterioration or loss of fabric; solution agreed but not yet implemented.
- C Slow decay; no solution agreed.
- Slow decay; solution agreed but F not yet implemented.
- Under repair or in fair to good repair, but no user identified; or under threat of vacancy with no obvious new user (applicable only to buildings capable of beneficial
- Repair scheme in progress and (where applicable) end use or user identified; or functionally redundant buildings with new use agreed but not yet implemented.

Last year's priority category is shown in brackets (otherwise, New Entry is noted).

LPA ΝP RPG

ABBREVIATIONS Conservation Area Listed Building Local Planning Authority National Park

Registered Park and Garden Scheduled Monument Unitary Authority World Heritage Site

SITE NAME:	Romano-British settlement 520m north west of Cooks Cottages, Warborough		
DESIGNATION:	Scheduled Monument	LIST ENTRY NUMBER:	1016630
CONDITION:	Extensive significant problems	TREND:	Declining
PRINCIPAL VULNERABILITY:	Arable ploughing	NEW ENTRY?:	No
OWNER TYPE:	Private	CONTACT:	Andy White 01483 252047
SITE NAME:	Camp on Bozedown, Whitchurch-on-Thames / Goring Heath		
	Camp on Bozedown, whitehurch-on-rhai	mes / Goring Heath	
DESIGNATION:	Scheduled Monument	LIST ENTRY NUMBER:	1003704
DESIGNATION: CONDITION:	· ·	<u> </u>	1003704 Declining
	Scheduled Monument	LIST ENTRY NUMBER:	
CONDITION:	Scheduled Monument Extensive significant problems	LIST ENTRY NUMBER: TREND:	Declining

VALE OF WHITE HORSE



SITE NAME: Milton Manor House, High Street, Milton DESIGNATION: Listed Building grade I, CA CONDITION: Poor OCCUPANCY: Occupied/in use PRIORITY CATEGORY: A(A)OWNER TYPE: Private

Manor house built circa 1670 in classical style with later attached flanking wings, (one of which includes a chapel), kitchen and brewhouse range added circa 1776. North and south wings, and stable and carriage house roofs in poor condition and cornice to main block in very poor condition. The condition of the timberwork to the windows is also cause for great concern.

© Historic England

© Historic England

LIST ENTRY NUMBER 1048220

LIST ENTRY NUMBER:

Contact: David Brock 01483 252044



SITE NAME:	Church of St Margaret, Hinton Waldrist
DESIGNATION:	Listed Place of Worship grade II*, CA
CONDITION:	Very bad
PRIORITY CATEGORY:	D (C)
OWNER TYPE:	Religious organisation

1048641

Constructed in rubble limestone with stone slate roofs. Dating from the mid C13, late C13 remodelling added the southtransept. An 1880 restoration replaced the roof structures and added the porch. The nave and transept roofs are the subject of a grant application for urgent structural repair from the Heritage Lottery Fund. The stone slate roofs in these locations are also de-laminating and allowing water ingress which is evidenced by internal water staining. These elements will also be included in the grant aided project.

Contact: Nicola Lauder 01483 252074



SITE NAME: Church of St John the Baptist, Abingdon Road, Kingston Bagpuize with Southmoor Listed Place of Worship grade II, DESIGNATION: CONDITION: Poor C (C)

Church built between 1799 and 1800 on the site of two previous churches. Built in Italianate style with a timber cupola on the western gable which is in urgent need of repair. The congregation is considering how to raise funds.

© Philip Waddy

PRIORITY CATEGORY: OWNER TYPE: Religious organisation LIST ENTRY NUMBER: 1368533

Contact: David John 01483 252036

SITE NAME:	Castle mound at Fitzharris, Abingdon		
DESIGNATION:	Scheduled Monument	LIST ENTRY NUMBER:	1006311
CONDITION:	Generally unsatisfactory with major localised problems	TREND:	Declining
PRINCIPAL VULNERABILITY:	Scrub/tree growth	NEW ENTRY?:	No
OWNER TYPE:	Local authority	CONTACT:	Andy White 01483 252047

PRIORITY CATEGORIES

- Immediate risk of further rapid deterioration or loss of fabric; no
- solution agreed. Immediate risk of further rapid deterioration or loss of fabric; solution agreed but not yet implemented.
- C Slow decay; no solution agreed.
- Under repair or in fair to good repair, but no user identified; or under threat of vacancy with no obvious new user (applicable only to buildings capable of beneficial
- Repair scheme in progress and (where applicable) end use or user identified; or functionally redundant buildings with new use agreed but not yet implemented.


Last year's priority category is shown in brackets (otherwise, New Entry is noted).

ABBREVIATIONS Conservation Area Listed Building Local Planning Authority National Park I PA ΝP RPG Registered Park and Garden Scheduled Monument Unitary Authority World Heritage Site

OWNER TYPE:

SITE NAME:	Settlement site south east of church, Appleford	-on-Thames / Long Wi	ittenham
DESIGNATION:	Scheduled Monument	LIST ENTRY NUMBER:	1004849
CONDITION:	Extensive significant problems	TREND:	Declining
PRINCIPAL VULNERABILITY:	Metal detecting - unlicensed	NEW ENTRY?:	No
OWNER TYPE:	Commercial company	CONTACT:	Andy White 01483 252047
SITE NAME:	Yew Down round barrow 950m south west of	Butterbush Reservoir,	Lockinge
DESIGNATION:	Scheduled Monument	LIST ENTRY NUMBER:	1018719
CONDITION:	Extensive significant problems	TREND:	Declining
PRINCIPAL VULNERABILITY:	Arable ploughing	NEW ENTRY?:	No
OWNER TYPE:	Private	CONTACT:	Andy White 01483 252047
SITE NAME:	Disc barrow 700m north east of Sevenbarrows	House: part of the Sev	ven Barrows cemetery, Sparsholt
DESIGNATION:	Scheduled Monument	LIST ENTRY NUMBER:	1012343
CONDITION:	Extensive significant problems	TREND:	Declining
PRINCIPAL VULNERABILITY:	Arable ploughing	NEW ENTRY?:	No
OWNER TYPE:	Commercial company	CONTACT:	Andy White 01483 252047

WEST OXFORDSHIRE



SITE NAME: Church of St Nicholas, Kiddington Park, Kiddington with Asterleigh Listed Place of Worship grade DESIGNATION: II*, RPG grade II CONDITION: Poor PRIORITY CATEGORY: D (D)

A mostly C14 rural village church with a C12 core, restored 1879 with addition of vestry. Constructed of coursed limestone rubble with stone slates to chancel. Roofs have been repaired with Historic England / Heritage Lottery Fund grant aid, however there are outstanding works to the floor of the south transept. Historic England hopes to help the congregation to develop a project to include repair of this floor.

© Historic England LIST ENTRY NUMBER: 1198490 Contact: Clare Charlesworth 01483 252041

Religious organisation

© Historic England

SITE NAME:	Church of St Mary the Virgin, Church Green, Witney
DESIGNATION:	Listed Place of Worship grade I, CA
CONDITION:	Poor
PRIORITY CATEGORY:	C (New entry)
OWNER TYPE:	Religious organisation
LIST ENTRY NUMBER:	1053046

Imposing large church dating from the C12, rebuilt in the mid C13, early C14, with chapels added to the transept, and west end of the aisle in C14. Tower enlarged in the C15. Restored by GE Street 1865-9. Limestone walls, cruciform in plan with tower and spire over the crossing. The stone slate roof to the chancel is in need of repair and there are issues of associated rainwater removal that require attention. The church has received a Heritage Lottery Fund grant for development work in 2016 to address these issues.

Contact: Nicola Lauder 01483 252074

SITE NAME:	Asthall Barrow: an Anglo-Saxon burial mound 100	n SSW of Barrow I	arm, Asthal
DESIGNATION:	Scheduled Monument	LIST ENTRY NUMBER:	1008414
CONDITION:	Generally unsatisfactory with major localised problems	TREND:	Improving
PRINCIPAL VULNERABILITY:	Collapse	NEW ENTRY?:	No
OWNER TYPE:	Private, multiple owners	CONTACT:	Andy White 01483 252047

PRIORITY CATEGORIES

- Immediate risk of further rapid deterioration or loss of fabric; no
- solution agreed. Immediate risk of further rapid deterioration or loss of fabric; solution agreed but not yet implemented.
- C Slow decay; no solution agreed.
- Slow decay; solution agreed but F not yet implemented.
- Under repair or in fair to good repair, but no user identified; or under threat of vacancy with no obvious new user (applicable only to buildings capable of beneficial
- Repair scheme in progress and (where applicable) end use or user identified; or functionally redundant buildings with new use agreed but not yet implemented.

Last year's priority category is shown in brackets (otherwise. New Entry is noted).

ABBREVIATIONS

Conservation Area Listed Building Local Planning Authority National Park I PA ΝP RPG Registered Park and Garden Scheduled Monument Unitary Authority World Heritage Site

SITE NAME:	Bowl barrow 525m north of Barter's Hill Farm,	Chadlington	
DESIGNATION:	Scheduled Monument	LIST ENTRY NUMBER:	1014562
CONDITION:	Extensive significant problems	TREND:	Declining
PRINCIPAL VULNERABILITY:	Arable ploughing	NEW ENTRY?:	No
OWNER TYPE:	Private	CONTACT:	Andy White 01483 252047
SITE NAME:	Waterman's Lodge bowl barrow, one of a pair of Forest, Cornbury and Wychwood	f Bronze Age barrow	s on the western edge of Wychwood
DESIGNATION:	Scheduled Monument	LIST ENTRY NUMBER:	1011221
CONDITION:	Extensive significant problems	TREND:	Declining
PRINCIPAL VULNERABILITY:	Animal burrowing - extensive	NEW ENTRY?:	Yes
OWNER TYPE:	Private	CONTACT:	David Wilkinson 01483 252000
SITE NAME:	Pair of bowl barrows immediately south of Blind	well Wood, Crawley	
DESIGNATION:	Scheduled Monument	LIST ENTRY NUMBER:	1015212
CONDITION:	Generally unsatisfactory with major localised problems	TREND:	Declining
PRINCIPAL VULNERABILITY:	Animal burrowing - extensive	NEW ENTRY?:	No
OWNER TYPE:	Private, multiple owners	CONTACT:	Andy White 01483 252047
SITE NAME:	I45m section of the north Oxfordshire Grim's Ditch situated 200m west of Grimsdyke Farm, Kiddington with Asterleigh		
DESIGNATION:	Scheduled Monument	LIST ENTRY NUMBER:	1012905
CONDITION:	Extensive significant problems	TREND:	Declining
PRINCIPAL VULNERABILITY:	Arable ploughing	NEW ENTRY?:	No
OWNER TYPE:	Private	CONTACT:	Andy White 01483 252047
SITE NAME:	Medieval settlement and church of Asterleigh, K	iddington with Asterl	eigh
DESIGNATION:	Scheduled Monument	LIST ENTRY NUMBER:	1020966
CONDITION:	Generally unsatisfactory with major localised problems	TREND:	Declining
PRINCIPAL VULNERABILITY:	Scrub/tree growth	NEW ENTRY?:	No
OWNER TYPE:	Private	CONTACT:	Andy White 01483 252047
ITE NAME:	Pump Copse earthwork, Kiddington with Asterl	eigh	
DESIGNATION:	Scheduled Monument	LIST ENTRY NUMBER:	1003242
CONDITION:	Extensive significant problems	TREND:	Declining
PRINCIPAL VULNERABILITY:	Arable ploughing	NEW ENTRY?:	No
OWNER TYPE:	Private	CONTACT:	Andy White 01483 252047
SITE NAME:	Rectangular enclosures 1100yds (1010m) north	west of Mount Owen	Farm, Lew
DESIGNATION:	Scheduled Monument	LIST ENTRY NUMBER:	1006348
CONDITION:	Extensive significant problems	TREND:	Declining
PRINCIPAL VULNERABILITY:	Arable ploughing	NEW ENTRY?:	No
OWNER TYPE:	Private	CONTACT:	Andy White 01483 252047

PRIORITY CATEGORIES

- Immediate risk of further rapid deterioration or loss of fabric; no
- B Immediate risk of further rapid deterioration or loss of fabric; solution agreed but not yet implemented.

 C Slow decay; no solution agreed.

- D Slow decay; solution agreed but F not yet implemented.

 E Under repair or in fair to good repair, but no user identified; or under threat of vacancy with no obvious new user (applicable only to buildings capable of beneficial use) use).

Repair scheme in progress and (where applicable) end use or user identified; or functionally redundant buildings with new use agreed but not yet implemented.

NOTE Last year's priority category is shown in brackets (otherwise, New Entry is noted).

ABBREVIATIONS

CA Conservation Area Listed Building LPA Local Planning Author NP National Park RPG Registered Park and G SM Scheduled Monumen UA Unitary Authority WHS World Heritage Site Conservation Area Listed Building Local Planning Authority National Park Registered Park and Garden Scheduled Monument

SITE NAME: Squire's Clump Anglo-Saxon burial mound 500m south west of Iron Buildings, Sarsden DESIGNATION: Scheduled Monument LIST ENTRY NUMBER: 1009426 CONDITION: Extensive significant problems TREND: Improving PRINCIPAL VULNERABILITY: Animal burrowing - extensive NEW ENTRY?: No OWNER TYPE: Private CONTACT: Andy White 01483 252047 SITE NAME: Linear earthworks east of Callow Hill Roman villa forming part of the north Oxfordshire Grim's Ditch, Wootton / Glympton / Stonesfield DESIGNATION: Scheduled Monument LIST ENTRY NUMBER: 101475 CONDITION: Extensive significant problems TREND: Declining PRINCIPAL VULNERABILITY: Arable ploughing NEW ENTRY?: No	DESIGNATION:	Scheduled Monument	LIST ENTRY NUMBER:	<u> </u>
CONDITION: Extensive significant problems PRINCIPAL VULNERABILITY: Animal burrowing - extensive OWNER TYPE: Private CONTACT: Andy White 01483 252047 SITE NAME: Linear earthworks east of Callow Hill Roman villa forming part of the north Oxfordshire Grim's Ditch, Wootton / Glympton / Stonesfield DESIGNATION: Scheduled Monument LIST ENTRY NUMBER: 101475 CONDITION: Extensive significant problems TREND: Declining				1009426
PRINCIPAL VULNERABILITY: Animal burrowing - extensive NEW ENTRY?: No OWNER TYPE: Private CONTACT: Andy White 01483 252047 SITE NAME: Linear earthworks east of Callow Hill Roman villa forming part of the north Oxfordshire Grim's Ditch, Wootton / Glympton / Stonesfield DESIGNATION: Scheduled Monument LIST ENTRY NUMBER: 101475 CONDITION: Extensive significant problems TREND: Declining	CONDITION:	Extensive significant problems	TDENID.	
OWNER TYPE: Private CONTACT: Andy White 01483 252047 SITE NAME: Linear earthworks east of Callow Hill Roman villa forming part of the north Oxfordshire Grim's Ditch, Wootton / Glympton / Stonesfield DESIGNATION: Scheduled Monument LIST ENTRY NUMBER: 101475 CONDITION: Extensive significant problems TREND: Declining			INLIND.	Improving
Linear earthworks east of Callow Hill Roman villa forming part of the north Oxfordshire Grim's Ditch, Wootton / Glympton / Stonesfield DESIGNATION: Scheduled Monument LIST ENTRY NUMBER: 101475 CONDITION: Extensive significant problems TREND: Declining	PRINCIPAL VULNERABILITY:	Animal burrowing - extensive	NEW ENTRY?:	No
Wootton / Glympton / Stonesfield DESIGNATION: Scheduled Monument LIST ENTRY NUMBER: 1014751 CONDITION: Extensive significant problems TREND: Declining	OWNER TYPE:	Private	CONTACT:	Andy White 01483 252047
CONDITION: Extensive significant problems TREND: Declining				
	DESIGNATION:	Scheduled Monument	LIST ENTRY NUMBER:	1014751
PRINCIPAL VULNERABILITY: Arable ploughing NEW ENTRY?: No	CONDITION:	Extensive significant problems	TREND:	Declining
	PRINCIPAL VULNERABILITY:	Arable ploughing	NEW ENTRY?:	No
	OWNER TYPE:	Mixed, multiple owners	CONTACT:	Andy White 01483 252047

PORTSMOUTH, CITY OF (UA)



© Historic England

SITE NAME:

Wymering Manor, Old Wymering Lane, Cosham

DESIGNATION:

Listed Building grade II*, CA

CONDITION:

Fair

OCCUPANCY:

Vacant/not in use

PRIORITY CATEGORY:

C (C)

OWNER TYPE:

Charity (heritage)

1245180

Acquired by a Trust in 2013. A condition survey and an investigation into options for future sustainable uses have been completed with grant aid from Historic England and the Architectural Heritage Fund. The house is in need of some structural repair, general renovation and a new use. Historic England and the Partnership for Urban South Hampshire are working with the Trust to secure funding for a project officer post who will progress funding bids for the repair and re-purposing works.

Manor house with medieval fabric and later work.

Contact: Alison McQuaid 01483 252048



© Historic England

SITE NAME: Fort Cumberland, Fort Cumberland Road, Eastney Scheduled Monument and Listed DESIGNATION: Building grade II*, 3 LBs CONDITION: Poor OCCUPANCY: Part occupied/part in use PRIORITY CATEGORY: C (C) OWNER TYPE: Government or agency LIST ENTRY NUMBER: 1015700 and 1104273

Coastal fort of 1746-1812 with later buildings and features. The Guardhouse has been repaired and is now partly in use. The casemates are suffering from water ingress and associated decay. In addition there is localised deterioration of the Fort's defences, particularly the curtain and counterscarp, with areas of falling material, loose bricks and masonry and exacerbated by vegetation growth. A condition survey was carried out in 2014, and discussions to define a programme of works are currently underway.

Contact: Clare Charlesworth 01483 252041



© Historic England

Hilsea Lines - Centre Bastion SITE NAME: excluding casemates referred to as Bastion 4, East Centre Curtain (Railway) west side (formerly known as Bastion no. Hilsea Scheduled Monument, part in DESIGNATION: CONDITION: Poor OCCUPANCY: Vacant/not in use PRIORITY CATEGORY: A(A)OWNER TYPE: Local authority, multiple owners LIST ENTRY NUMBER: 1001861

Earthwork defence dating from 1858-1869, with batteries, magazines and barracks. The central section of the site, comprising three quarters of the Centre Bastion, and the west side of East Centre Curtain, where the railway enters Portsea Island (all formerly referred to broadly as Bastion no. 5) are continuing to suffer from vandalism and neglect, largely due to the difficulties presented by very limited access on the south side. Discussions on proposals for the site and creating access are being held with owners. Funding is being sought for an options appraisal to be undertaken in 2016/17.

Contact: Alison McQuaid 01483 252048

PRIORITY CATEGORIES

- A Immediate risk of further rapid deterioration or loss of fabric; no solution agreed.
- solution agreed.

 B Immediate risk of further rapid deterioration or loss of fabric; solution agreed but not yet implemented.
- C Slow decay; no solution agreed.
- Slow decay; solution agreed but F not yet implemented.
- Under repair or in fair to good repair, but no user identified; or under threat of vacancy with no obvious new user (applicable only to buildings capable of beneficial use).
- Repair scheme in progress and (where applicable) end use or user identified; or functionally redundant buildings with new use agreed but not yet implemented.

NOTE

Last year's priority category is shown in brackets (otherwise, New Entry is noted).

ABBREVIATIONS

CA Conservation Area
LB Listed Building
LPA Local Planning Authority
NP National Park
RPG Registered Park and Garden
SM Scheduled Monument
UA Unitary Authority
WHS World Heritage Site

OWNER TYPE:

LIST ENTRY NUMBER:



© Historic England

SITE NAME:	The Beneficial School, Kent Street, Portsea
DESIGNATION:	Listed Building grade II*, CA
CONDITION:	Poor
OCCUPANCY:	Occupied/in use
PRIORITY CATEGORY:	C (C)
OWNER TYPE:	Private

1271859

Charity school of 1784 and 1836, now in use as a dancedrama school/theatre. A Condition Survey has been completed which has identified problems with the roof structure and windows. A funding package for the necessary repairs needs to be arranged and the repairs undertaken.

Contact: Alison McQuaid 01483 252048



© Historic England

SITE NAME:	2-8, The Parade, HM Naval Base, Portsmouth
DESIGNATION:	Listed Building grade II*, CA
CONDITION:	Poor
OCCUPANCY:	Vacant/not in use
PRIORITY CATEGORY:	A (A)

1272307

Government or agency

Terrace of dockyard officers' lodgings, 1715-19. Partially converted to office use c1995, but now empty. Prone to wet rot and some structural movement. A repairs schedule promised by May 2009 has not been circulated. Background heating has been introduced, reducing damp levels. However, problems persist with detailing between the main building and the rear extensions.

Contact: Marion Brinton 01483 252017



© Historic England Archive

SITE NAME:	Former Royal Naval Academy (Buildings 1/14 and 1/116-9), HM Naval Base, Portsmouth
DESIGNATION:	Listed Building grade II*, CA
CONDITION:	Poor
OCCUPANCY:	Vacant/not in use
PRIORITY CATEGORY:	A (A)
OWNER TYPE:	Government or agency
LIST ENTRY NUMBER:	1244573

One of the oldest structures in the Dockyard, this building is a Georgian forerunner of the Britannia Royal Naval College at Dartmouth. Natural ventilation has been introduced, reducing damp levels. Background heating was installed during winter months, however there are still signs of water ingress. There is still some dry rot within the building.

Contact: Marion Brinton 01483 252017



© Historic England

SITE NAME:	Iron and Brass Foundry, 1/140, Victoria Road, HM Naval Base, Portsmouth
DESIGNATION:	Listed Building grade II*, CA
CONDITION:	Fair
OCCUPANCY:	Part occupied/part in use
PRIORITY CATEGORY:	C (C)
OWNER TYPE:	Government or agency
LIST ENTRY NUMBER:	1272310

Iron foundry and smithery built 1857-1861, by Col GT Greene RE and Andrew Murray, Chief Engineer; extended 1878, with later alterations. The main part of the building was converted to office use in 2003. The east wing (Building 1/136) remains unused and at risk. There are concerns over water ingress.

Naval dock c1690 rebuilt 1737, immediately adjacent to the Block Mills. The dock is suffering from rotation, and mortar joints on the stonework altars on the north side

Contact: Marion Brinton 01483 252017

have opened up.



© Defence Estates

SITE NAME:	No. 6 Dock, Basin No. I, Portsmouth Dockyard
DESIGNATION:	Scheduled Monument and Listed Building grade I, CA
CONDITION:	Poor
OCCUPANCY:	N/A
PRIORITY CATEGORY:	C (C)
OWNER TYPE:	Government or agency

1001852 and 1272267

Contact: Chris Welch 01483 252027

PRIORITY CATEGORIES

- A Immediate risk of further rapid deterioration or loss of fabric; no solution agreed.
- solution agreed.

 B Immediate risk of further rapid deterioration or loss of fabric; solution agreed but not yet implemented.
- C Slow decay; no solution agreed.
- Slow decay; solution agreed but F not yet implemented.

 Light repair or in fair to good.

LIST ENTRY NUMBER:

- E Under repair or in fair to good repair, but no user identified; or under threat of vacancy with no obvious new user (applicable only to buildings capable of beneficial use).
- Repair scheme in progress and (where applicable) end use or user identified; or functionally redundant buildings with new use agreed but not yet implemented.

NOTE Last year's priority category is shown in brackets (otherwise, New Entry is noted). ABBREVIATIONS

CA Conservation Area
LB Listed Building
LPA Local Planning Authority
NP National Park
RPG Registered Park and Garden
SM Scheduled Monument
UA Unitary Authority
WHS World Heritage Site



© Historic England

SITE NAME: No. 25 Store, Yard Services Manager's Office, 1/118, Jago Road, HM Naval Base,

Portsmouth

DESIGNATION: Listed Building grade II*, CA

CONDITION:

OCCUPANCY: Vacant/not in use

PRIORITY CATEGORY: C(C)

OWNER TYPE: Government or agency

LIST ENTRY NUMBER: 1244578 Contact: Marion Brinton 01483 252017



SITE NAME: Horse Sand Fort, Solent, Southsea DESIGNATION: Scheduled Monument CONDITION: Poor OCCUPANCY: Vacant/not in use PRIORITY CATEGORY: C (C) OWNER TYPE: Commercial company

LIST ENTRY NUMBER: 1018588

LIST ENTRY NUMBER:

C19 sea fort in state of dereliction. Purchased by a company in 2012 which is looking to convert the property into a museum.

Two storey storehouse of 1782, with internal courtyard. In

fair condition but vacant. Future use uncertain.

Contact: Chris Welch 01483 252027



© Historic England

© Historic England

SITE NAME:	Fort Purbrook, Portsdown Hill Road
DESIGNATION:	Listed Building grade II*, SM
CONDITION:	Poor
OCCUPANCY:	Occupied/in use
PRIORITY CATEGORY:	C (New entry)
OWNER TYPE:	Local authority

1387127

Fort c. 1860 by Captain William Crossman of the Royal Engineers. It is one of a series of forts along the chalk ridge of Portsdown Hill that were built for the defence of Portsmouth against landward attacks in the 1860s, and known as Palmerston's Follies as they were never used defensively. The fort is owned by Portsmouth City Council, and leased to a charitable trust as an outdoor activities centre. Problems related to the drainage of the ramparts and the maintenance of the moat's retaining walls put it at risk. Historic England are working with all parties to address these issues.

Contact: Clare Charlesworth 01483 252041



SITE NAME:	Fort Southwick, Portsdown Hill, Portsmouth, Southwick and Widley
DESIGNATION:	Scheduled Monument and Listed Buildings - 2 grade l
CONDITION:	Fair
OCCUPANCY:	Part occupied/part in use
PRIORITY CATEGORY:	D (D)

© Historic England

DESIGNATION:	Scheduled Monument and Listed Buildings - 2 grade I
CONDITION:	Fair
OCCUPANCY:	Part occupied/part in use
PRIORITY CATEGORY:	D (D)
OWNER TYPE:	Commercial company
LIST ENTRY NUMBER:	1001808 and 1104368; 1167213

out some repairs but more are needed.

1860s Fort, part of the Palmerston Portsmouth defences. Parts of the monument are in a poor condition. Following disposal by Defence Estates the new owners have carried

Contact: Robert Williams 01483 252042



© Historic England

SITE NAME:	Church of St Cuthbert, Hayling Avenue, Portsmouth
DESIGNATION:	Listed Place of Worship grade II
CONDITION:	Poor
PRIORITY CATEGORY:	D (D)
OWNER TYPE:	Religious organisation
LIST ENTRY NUMBER:	1333225

1914-15. By E Stanley Hall. The original east end apse was destroyed by bombing, and the present east end wall is post-war reconstruction. This has been remodelled in the last 10 years to provide community facilities including a nursery and doctor's surgery and the present church sits in the western two bays of the former nave of the church only. The roofs over the worship space and the bell tower are in poor condition. A Heritage Lottery Fund grant has been offered for repairs of these elements and works are expected to commence on site in late 2016.

Contact: Clare Charlesworth 01483 252041

PRIORITY CATEGORIES

- Immediate risk of further rapid deterioration or loss of fabric; no
- solution agreed. Immediate risk of further rapid deterioration or loss of fabric: solution agreed but not yet implemented.
- Slow decay; no solution agreed.
- Slow decay; solution agreed but F not yet implemented.
- Under repair or in fair to good repair, but no user identified; or under threat of vacancy with no obvious new user (applicable only to buildings capable of beneficial
- Repair scheme in progress and (where applicable) end use or user identified; or functionally redundant buildings with new use agreed but not yet implemented.

Last year's priority category is shown in brackets (otherwise. New Entry is noted).

ABBREVIATIONS

Conservation Area Listed Building Local Planning Authority National Park I PA ΝP Registered Park and Garden Scheduled Monument RPG Unitary Authority World Heritage Site



© Historic England

© Historic England

SITE NAME:	Church of St Mary, Fratton Road, Kingston
DESIGNATION:	Listed Place of Worship grade II*, CA
CONDITION:	Poor
PRIORITY CATEGORY:	C (C)
OWNER TYPE:	Religious organisation

1104279

Religious organisation

Church designed by Sir Arthur Blomfield and built of flint and Bath stone with plain tile roofs between 1887-9. The church has received significant grant aid from Historic England/Heritage Heritage Fund in three phases and this has dealt with some of the roofs and tower. Repairs are needed to various roofs, the south clerestory and chancel windows. The congregation is considering how to address these issues.

Contact: Robert Williams 01483 252042

9	1	対を
		1

SITE NAME: Church of St Luke, Greetham Street, Portsmouth DESIGNATION: Listed Place of Worship grade II CONDITION: Poor PRIORITY CATEGORY: C (C) OWNER TYPE: Religious organisation LIST ENTRY NUMBER: 1104307

Neo-Norman church by Thomas Hellyer of Ryde. Dated 1858-61. Built of flint and stone with a Welsh slate roof. At risk due to extensive damp problems caused by water ingress resulting mainly from faulty and undersized rainwater goods. Cementitious pointing worsens the damp problems. Funding is needed in order to rectify these issues.

Contact: Clare Charlesworth 01483 252041



M	DESIG
7 (2.1	CON
	PRIO
AL C	1WO

Trinity Methodist Church, SITE NAME: Albert Road, Portsmouth GNATION: Listed Place of Worship grade II IDITION: Poor RITY CATEGORY: D (D) NER TYPE: Religious organisation LIST ENTRY NUMBER: 1386813

A 1901 church, with red and grey/red bricks in English bond, stone dressings and slate hipped roofs. It was built to replace a timber framed and corrugated iron smaller structure, designed by local architect/builder RJ Winnicott. The main worship space has a very fine interior. Problems with maintenance, and elements of the fabric coming to the end of their useful life, have resulted in water penetration through the roofs and masonry and damage to internal finishes. Grant aid was offered by the Heritage Lottery Fund towards these repairs in 2015.

Contact: Clare Charlesworth 01483 252041

READING (UA)

© Historic England



© Historic England

SITE NAME:	Remains of Reading Abbey: a Cluniac and Benedictine monastery
designation:	Scheduled Monument, 15 LBs, part in RPG grade II
CONDITION:	Poor
OCCUPANCY:	N/A
PRIORITY CATEGORY:	C (C)

OWNER TYPE: Local authority, multiple owners LIST ENTRY NUMBER: 1007932

Substantial standing remains of abbey established by Henry I in 1121. Most of the complex was destroyed after the Dissolution with further damage during the Civil War. The ruins and the Gate House are in need of conservation, including vegetation clearance. Reading Borough Council has successfully applied to the Heritage Lottery Fund to develop a project for the sections in their ownership, as part of a project to better explain and conserve these impressive remains. Other sections in separate ownerships need similar work.

Grand Greek Revival Terrace circa 1830 formerly listed as 'Portland Place', previously in educational use but vacant for some time now. In 2015 Reading BC granted consent to convert the building into residential apartments. Work on site commenced in early 2016 and is on-going.

Contact: Nicola Lauder 01483 252074



© Historic England

SITE NAME:	St David's Hall, Portland Place, 24-30, London Road, Reading
DESIGNATION:	Listed Building grade II*, CA
CONDITION:	Fair
OCCUPANCY:	Vacant/not in use
PRIORITY CATEGORY:	E (E)
OWNER TYPE:	Educational (state sector)
LIST ENTRY NUMBER:	1303031

Contact: Alice Brockway 01483 252078

PRIORITY CATEGORIES

- Immediate risk of further rapid deterioration or loss of fabric; no
- solution agreed. Immediate risk of further rapid deterioration or loss of fabric: solution agreed but not yet implemented.
- Slow decay; no solution agreed.
- Slow decay; solution agreed but F not yet implemented.
- Under repair or in fair to good repair, but no user identified; or under threat of vacancy with no obvious new user (applicable only to buildings capable of beneficial
- Repair scheme in progress and (where applicable) end use or user identified; or functionally redundant buildings with new use agreed but not yet implemented.

Last year's priority category is shown in brackets (otherwise, New Entry is noted).

ABBREVIATIONS

Conservation Area Listed Building Local Planning Authority National Park I PA ΝP Registered Park and Garden Scheduled Monument RPG Unitary Authority World Heritage Site

LIST ENTRY NUMBER:



© Historic England

SITE NAME:	Chazey Farm barn, The Warren, Reading
DESIGNATION:	Listed Building grade I
CONDITION:	Very bad
OCCUPANCY:	Vacant/not in use
PRIORITY CATEGORY:	A (A)
OWNER TYPE:	Commercial company

: Commercial company

LIST ENTRY NUMBER: | | 13603

A very large seven bay red brick barn C17 or earlier. Structural cracking and gable currently has temporary shoring. The building forms part of a larger site proposal for a healthcare development. Ground works for new development undertaken spring 2010. No repair works to the barn have been undertaken so far. Historic England and their structural engineering team are working with the Local Planning Authority in reviewing the rate of deterioration.

Contact: Richard Peats 01483 252026



© Historic England

SITE NAME:	Sacred Heart, St John's Road, Reading
DESIGNATION:	Listed Place of Worship grade II, CA
CONDITION:	Poor
PRIORITY CATEGORY:	C (New entry)
OWNER TYPE:	Religious organisation
LIST ENTRY NUMBER:	1113606

Large church erected 1872-75 by WA Dixon and constructed in an Early English style out of Kentish rag stone with sandstone dressings and tiled roofs; south of the church are contemporary church rooms. The church is owned by the Polish Roman Catholic Church who have overseen many phases of repair and this is the final major phase to address the stonework. There remains a clear problem with weathered high level stonework to the eastern end and the church, in 2016 secured a Heritage Lottery Fund grant to develop a project to complete these repairs.

Contact: Nicola Lauder 01483 252074

SOUTHAMPTON, CITY OF (UA)



© Historic England

SITE NAME:	Former Chapel Mills, American Wharf, Elm Street, Southampton	Rare survival of former steam mill, 1781 and 1800, built to produce ship's biscuits for the Navy. Built of brick with mainly concrete tiled roofs. Now partly used as a sail loft
DESIGNATION:	Listed Building grade II*	and part vacant, suffering from a backlog of maintenance. An application for domestic use could now be
CONDITION:	Very bad	implemented.
OCCUPANCY:	Part occupied/part in use	
PRIORITY CATEGORY:	D (D)	
OWNER TYPE:	Commercial company, multiple	

Contact: Robert Williams 01483 252042



© Historic England

SITE NAME:	Red Lion public house, 55, High Street, Southampton
DESIGNATION:	Listed Building grade II*
CONDITION:	Poor
OCCUPANCY:	Part occupied/part in use
PRIORITY CATEGORY:	D (C)
OWNER TYPE:	Private

1092055

1091968

C15 hall house now commercial premises, suffering from water ingress and deferred maintenance and therefore considered to be at risk. Condition survey undertaken and programme of repairs identified.

Contact: Marion Brinton 01483 252017



© Historic England

SITE NAME:	Church of St Michael and All Angels, Bassett Avenue, North Stoneham
DESIGNATION:	Listed Place of Worship grade II
CONDITION:	Poor
PRIORITY CATEGORY:	C (C)
OWNER TYPE:	Religious organisation
LIST ENTRY NUMBER:	1339977

A brick built church in the Perpendicular style, constructed 1897-1910 and designed by EP Warren. The church suffers from water penetration at high level, through parapet gutters and brick buttresses. This has caused failure of the internal plaster. The congregation is aware of these issues and undertakes regular maintenance, but the extensive nature of these problems means it remains at risk.

Contact: Robert Williams 01483 252042

PRIORITY CATEGORIES

- A Immediate risk of further rapid deterioration or loss of fabric; no
- solution agreed.

 B Immediate risk of further rapid deterioration or loss of fabric; solution agreed but not yet implemented.
- C Slow decay; no solution agreed.
- D Slow decay; solution agreed but F not yet implemented.
- E Under repair or in fair to good repair, but no user identified; or under threat of vacancy with no obvious new user (applicable only to buildings capable of beneficial use).
- Repair scheme in progress and (where applicable) end use or user identified; or functionally redundant buildings with new use agreed but not yet implemented.

NOTE Last year's priority category is shown in brackets (otherwise, New Entry is noted).

ABBREVIATIONS

CA Conservation Area
LB Listed Building
LPA Local Planning Authority
NP National Park
RPG Registered Park and Garden
SM Scheduled Monument
UA Unitary Authority
WHS World Heritage Site



nys
grade II

Large suburban church designed by Sir George Gilbert Scott in 1868 and built of brick. At risk due to decaying stonework, poor glazing including west windows and falls of ceiling plaster internally. Historic England/Heritage Lottery Fund grant-aided repairs to rainwater goods, east and west windows, bell turret stonework and some areas of ceilings completed. A further phase of repairs will be

Contact: Robert Williams 01483 252042

© Historic England

SITE NAME:	Old Town North		
DESIGNATION:	Conservation Area, 15 LBs, 4 SMs	NEW ENTRY?:	No
CONDITION:	Very bad	TREND:	Improving
VULNERABILITY:	Medium	CONTACT:	Kevin White (LPA) 023 8083 3192

SURREY

ELMBRIDGE



SITE NAME: The Railway Straight-Brooklands Motor Racing Circuit, Byfleet Scheduled Monument and Listed DESIGNATION: Building grade II, CA CONDITION: Very bad OCCUPANCY: N/A PRIORITY CATEGORY F (F)

The designated section of the Railway Straight comprising c700 metres of the 1907 circuit, from the eastern boundary of the Mercedes-Benz History and Technology Centre to the modern break in the circuit north of Avro Way is in need of repair. A Conservation Management Plan for the entire site has been completed which has identified additional areas of concern. Agreed works to the railway straight need to be completed.

© Historic England

OWNER TYPE: Mixed, multiple owners LIST ENTRY NUMBER: 1020137 and 1272444

Contact: Robert Williams 01483 252042

Contact: Samantha Johnson 01483 252043



© Historic England

SITE NAME: The Belvedere, Claremont Park, Esher Scheduled Monument and Listed DESIGNATION: Building grade II*, RPG grade I CONDITION: OCCUPANCY: Vacant/not in use PRIORITY CATEGORY: C(C)OWNER TYPE: Educational (independent)

Belvedere, 1717 by Sir John Vanbrugh. In need of repair to bring it back into use as a focal point of the grade I registered landscape of Claremont Park. Discussions underway with owners.

LIST ENTRY NUMBER: 1005931 and 1030204 SITE NAME: Former kitchen garden walls to Claremont House, Claremont Park Road, Esher

Unusually monumental and important garden walls, 1717 by Vanbrugh. Suffering from vegetation growth in wall tops, mortar loss and in need of general repair. Investigations for possible repair techniques and materials completed with one of the owners. Some repairs have taken place as an exemplar but more are needed. It is hoped that a full survey of the walls will be undertaken to understand the overall condition and the extent and cost of repairs needed.

© Historic England

Listed Building grade II*, RPG DESIGNATION: grade I CONDITION: Poor OCCUPANCY: N/A PRIORITY CATEGORY: C(C)OWNER TYPE: Mixed, multiple owners LIST ENTRY NUMBER: 1377465

Contact: Andy White 01483 252047

PRIORITY CATEGORIES

- Immediate risk of further rapid deterioration or loss of fabric; no
- solution agreed. Immediate risk of further rapid deterioration or loss of fabric: solution agreed but not yet implemented.
- Slow decay; no solution agreed.
- Slow decay; solution agreed but F not yet implemented.
- Under repair or in fair to good repair, but no user identified; or under threat of vacancy with no obvious new user (applicable only to buildings capable of beneficial
- Repair scheme in progress and (where applicable) end use or user identified; or functionally redundant buildings with new use agreed but not yet implemented.

Last year's priority category is shown in brackets (otherwise. New Entry is noted).

ABBREVIATIONS

Conservation Area Listed Building Local Planning Authority National Park I PA ΝP Registered Park and Garden Scheduled Monument RPG Unitary Authority World Heritage Site

HERITAGE AT RISK 2016 /	SOUTH EAST / ELMBRIDGE / EPSOM AND EWELL / GUILDFOR	.D	
SITE NAME:	Brooklands, Byfleet		
DESIGNATION:	Conservation Area, 5 LBs, SM	NEW ENTRY?:	No
CONDITION:	Poor	TREND:	Deteriorating
VULNERABILITY:	Low	CONTACT:	Clare Smith (LPA) 01372 474828
EPSOM AND EWEL	L		
SITE NAME:	Epsom Town Centre, Epsom		
DESIGNATION:	Conservation Area, 39 LBs	NEW ENTRY?:	No
CONDITION:	Poor	TREND:	Deteriorating
VULNERABILITY:	Low	CONTACT:	Anthony Evans (LPA) 01372 732394
SITE NAME:	Ewell Village		
DESIGNATION:	Conservation Area, 76 LBs, 2 SMs	NEW ENTRY?:	No
CONDITION:	Very bad	TREND:	Deteriorating
VULNERABILITY:	Low	CONTACT:	Anthony Evans (LPA) 01372 732394
SITE NAME:	Horton, Epsom		
DESIGNATION:	Conservation Area, LB grade II	NEW ENTRY?:	No
CONDITION:	Poor	TREND:	Deteriorating
VULNERABILITY:	Low	CONTACT:	Anthony Evans (LPA) 01372 732394

GUILDFORD



West Horsley Place, Epsom Road, West Horsley SITE NAME: DESIGNATION: Listed Building grade I CONDITION: Poor OCCUPANCY: Vacant/not in use PRIORITY CATEGORY: A (New entry) OWNER TYPE: Charity (heritage)

Country house, C15 timber-framed hall and domestic wing, refronted in brick in the C17 with C18 alterations and internal features. The house has suffered from deferral of maintenance under private ownership and now stands in need of a major renovation of the frame, brickwork and roof as well as all decorative finishes.

LIST ENTRY NUMBER: 1188949 Contact: David Brock 01483 252044 © Historic England



SITE NAME: Church of St Luke, Burpham Lane, Burpham DESIGNATION: Listed Place of Worship grade II CONDITION: Poor PRIORITY CATEGORY: C (C) OWNER TYPE: Religious organisation LIST ENTRY NUMBER: 1029301

Small village church designed by Henry Woodyer in 1859. Built of Bargate stone with tiled roofs. At risk due to defective roof tiling and rainwater disposal.



SITE NAME:	St Mary's Church, Quarry Street, Guildford
DESIGNATION:	Listed Place of Worship grade I, CA
CONDITION:	Poor
PRIORITY CATEGORY:	C (C)
OWNER TYPE:	Religious organisation

1377918

Medieval town centre church. At risk due to decaying stonework including the tower and window surrounds. A first phase of repairs, grant-aided by Historic England/Heritage Lottery Fund, has been completed to the north aisle roof but further phases of repair work are required.

© Historic England

Contact: Robert Williams 01483 252042

Contact: Robert Williams 01483 252042

PRIORITY CATEGORIES

- Immediate risk of further rapid deterioration or loss of fabric; no
- solution agreed. Immediate risk of further rapid deterioration or loss of fabric; solution agreed but not yet implemented.
- C Slow decay; no solution agreed.
- Slow decay; solution agreed but not yet implemented.

LIST ENTRY NUMBER:

- Under repair or in fair to good repair, but no user identified; or under threat of vacancy with no obvious new user (applicable only to buildings capable of beneficial
- Repair scheme in progress and (where applicable) end use or user identified; or functionally redundant buildings with new use agreed but not yet implemented.

Last year's priority category is shown in brackets (otherwise, New Entry is noted).

ABBREVIATIONS

Conservation Area Listed Building Local Planning Authority National Park LPA ΝP RPG Registered Park and Garden Scheduled Monument UA Unitary Authority
WHS World Heritage Site



SITE NAME:	Church of St Paul, Poyle Road, Tongham
DESIGNATION:	Listed Place of Worship grade II
CONDITION:	Poor
PRIORITY CATEGORY:	C (C)
OWNER TYPE:	Religious organisation
LIST ENTRY NUMBER:	1189072

Church of 1865 by Ewan Christian. Apsed church with shingled fleche and decorative banded fishscale roof. Roof and rainwater goods in need of repairs, along with some isolated stone repairs.

© Historic England

1 4	Manag		- 4
		lan or	
南心			
/			

© Historic England

SITE NAME: Clandon Park, West Clandon Registered Park and Garden DESIGNATION: grade II, 8 LBs, part in CA CONDITION: Extensive significant problems VULNERABILITY: High TREND: Declining NEW ENTRY? Nο OWNER TYPE: Mixed, multiple owners LIST ENTRY NUMBER: 1001171

Lancelot Brown designed Clandon's landscape park c1776-81. The house and garden are owned by the National Trust but the park is privately owned. Before the recent devastating fire in the main house, unsympathetic or uncoordinated park use, development, and access affected its overall integrity of design and setting. Future expansion of Guildford could further affect the park and its setting. Previous development proposals within the park provided for a joint Conservation Management Plan but this was never actioned, and a new joint initiative is required to secure the future of this site.

Contact: Kay Richardson 01483 252000

Contact: Robert Williams 01483 252042

SITE NAME:	Abinger Hammer, Shere		
DESIGNATION:	Conservation Area, LB grade II*	NEW ENTRY?:	No
CONDITION:	Poor	TREND:	Deteriorating
VULNERABILITY:	Low	CONTACT:	Mariana Beadsworth (LPA) 01483 444667

MOLE VALLEY



© Historic England

SITE NAME:	Lime kilns at Betchworth Quarry, Betchworth
DESIGNATION:	Scheduled Monument, 3 LBs
CONDITION:	Poor
OCCUPANCY:	N/A
PRIORITY CATEGORY:	A (A)
OWNER TYPE:	Commercial company, multiple

LIST ENTRY NUMBER: 1021346

OWNER TYPE:

An important and impressive group of C19 and C20 brick lime kilns. Three of the structures [the Dietsch, remains of the six Flare and remaining Hoffman kiln] are at risk due to a lack of maintenance. A condition survey of the structures has been completed and estimated cost of the repairs produced. Sources of funds to implement the repairs now need to be identified and the repairs take place.

© Historic England

SITE NAME:	Brockham Lime Works, Brockham
DESIGNATION:	Scheduled Monument and Listed Building grade II
CONDITION:	Very bad
OCCUPANCY:	N/A
PRIORITY CATEGORY:	A (A)
OWNER TYPE:	Charity (non-heritage)
LIST ENTRY NUMBER:	1021322 and 1230730

The remains include an eastern battery of eight kilns and a western battery of two. The eastern battery, originally built in 1870, comprises four pairs of linked flare kilns. The northern two pairs were modified to the Brockham patent, as was the western battery, and comprises the type site for this type of kiln. Now also an important bat habitat. Parts of the kilns remain in a very bad condition. Historic England is working with the owners to identify grant bodies to apply to which will allow the identified repairs to take place and improve interpretation for visitors.

Contact: Andy White 01483 252047

Contact: Andy White 01483 252047

PRIORITY CATEGORIES

- Immediate risk of further rapid deterioration or loss of fabric; no
- solution agreed. Immediate risk of further rapid deterioration or loss of fabric; solution agreed but not yet implemented.
- Slow decay; no solution agreed.
- Slow decay; solution agreed but F not yet implemented.
- Under repair or in fair to good repair, but no user identified; or under threat of vacancy with no obvious new user (applicable only to buildings capable of beneficial
- Repair scheme in progress and (where applicable) end use or user identified; or functionally redundant buildings with new use agreed but not yet implemented.

Last year's priority category is shown in brackets (otherwise. New Entry is noted).

ABBREVIATIONS Conservation Area Listed Building Local Planning Authority National Park I PA ΝP Registered Park and Garden Scheduled Monument RPG Unitary Authority World Heritage Site

OWNER TYPE:

LIST ENTRY NUMBER:

LIST ENTRY NUMBER:



© Historic England

SITE NAME:	Ruins of Betchworth Castle, Reigate Road, Brockham
DESIGNATION:	Scheduled Monument and Listed Building grade II
CONDITION:	Fair
OCCUPANCY:	N/A
PRIORITY CATEGORY:	F (F)

Private

1017996 and 1378073

Late C17 ruined house built on site of medieval castle. Consolidation works to ruins completed 2013. A section of the terrace retaining wall was rebuilt in 2014, but a long section of the terrace is still held up only by tree roots and temporary geotextile fabric shoring. This will fail once the tree roots rot or if strong winds blow over any of the trees on the terrace edge. This needs to be addressed before the monument can be removed from the Register. The owner is trying to secure funding to assure the long term future of the ruins.

Contact: Robert Williams 01483 252042

© Historic England

SITE NAME:	Former Providence Chapel, Chapel Road, Charlwood
DESIGNATION:	Listed Building grade II*
CONDITION:	Poor
OCCUPANCY:	Vacant/not in use
PRIORITY CATEGORY:	A (A)
OWNER TYPE:	Charity (heritage)

1277978

Originally built in Horsham as part of a barracks for troops to repel an invasion by Napoleon. Moved to Charlwood in 1815 and opened as a non-denominational chapel. Timber framed with weather boarding beneath a slate roof, now in need of repairs to roof, rainwater goods, timber structure and boarding. No longer a place of worship and purchased by a local trust in 2013 which is exploring new uses and funding for repairs. A grant was awarded by the Heritage Lottery Fund to explore options for sustainable use of the building.

Contact: Robert Williams 01483 252042



SITE NAME:	West Humble Chapel, Crabtree Lane, Westhumble
DESIGNATION:	Listed Place of Worship grade II
CONDITION:	Poor
PRIORITY CATEGORY:	D (C)
OWNER TYPE:	Religious organisation
LIST ENTRY NUMBER:	1028888

St Michael is a Chapel of Ease and was originally an oakframed barn converted in the C19 for use by railway workers. The building consists of three bays with a south east entrance porch, flat roofed in the mid C20. The vestry projects from the north west corner under a cat slide roof. The oak frame is in poor condition, especially on the north west side. A project to deliver the necessary repairs is underway.

Contact: Robert Williams 01483 252042



SITE NAME:	Church of St John the Baptist, Church Lane, Okewood Hill, Abinger
DESIGNATION:	Listed Place of Worship grade II*
CONDITION:	Poor
PRIORITY CATEGORY:	C (C)
OWNER TYPE:	Religious organisation
LICT ENITRY NILIMBER.	1020044

Isolated small church dating from C13, virtually doubled in size in 1879 by the architect Basil Champneys. Rendered rubble stone walls with Horsham slab roofs and shingled spire to low timber tower. At risk due to defective rainwater goods and roofs. A Historic England/Heritage Lottery Fund grant funded phase one repairs, however further repairs required.

© Historic England

© Historic England

OWNER TYPE:	Religious organisation	
LIST ENTRY NUMBER:	1028844	Contact: Robert Williams 01483 252042

SITE NAME:	Anstiebury Camp: a large multivallate hillfort south east of Crockers Farm, Capel		
DESIGNATION:	Scheduled Monument, part in CA	LIST ENTRY NUMBER:	1007891
CONDITION:	Generally unsatisfactory with major localised problems	TREND:	Declining
PRINCIPAL VULNERABILITY:	Scrub/tree growth	NEW ENTRY?:	No
OWNER TYPE:	Mixed, multiple owners	CONTACT:	Andy White 01483 252047

PRIORITY CATEGORIES

- Immediate risk of further rapid deterioration or loss of fabric; no
- solution agreed. Immediate risk of further rapid deterioration or loss of fabric; solution agreed but not yet implemented.
- C Slow decay; no solution agreed.
- Under repair or in fair to good repair, but no user identified; or under threat of vacancy with no obvious new user (applicable only to buildings capable of beneficial
- Repair scheme in progress and (where applicable) end use or user identified; or functionally redundant buildings with new use agreed but not yet implemented.

Last year's priority category is shown in brackets (otherwise. New Entry is noted).

ABBREVIATIONS Conservation Area Listed Building Local Planning Authority National Park I PA ΝP RPG Registered Park and Garden Scheduled Monument Unitary Authority World Heritage Site

SITE NAME:	Bell barrow in Deerleap Wood, Wotton		
DESIGNATION:	Scheduled Monument	LIST ENTRY NUMBER:	1007878
CONDITION:	Generally unsatisfactory with major localised problems	TREND:	Declining
PRINCIPAL VULNERABILITY:	Scrub/tree growth	NEW ENTRY?:	No
OWNER TYPE:	Private	CONTACT:	Andy White 01483 252047
	SITE NAME: Ashtead Park, Ashtead	Begun as a C17	park, Ashtead developed with successive
	Dogistanad Pauls and Candan	owners through	out the C18 and C19. Broken up and sold



© Historic England

SITE NAME:	Ashtead Park, Ashtead
DESIGNATION:	Registered Park and Garden grade II, 19 LBs, part in SM, part in CA
CONDITION:	Generally satisfactory but with significant localised problems
VULNERABILITY:	Medium
TREND:	Improving
NEW ENTRY?:	No
OWNER TYPE:	Mixed, multiple owners

1001490

LIST ENTRY NUMBER:

in the 1920s the historic landscape remained in two main ownerships, the house and surrounding grounds a school, and the northern park as open access land for Surrey Wildlife Trust. Following the policies of a landscape Conservation Management Plan from 2010, the school site is seeing major improvements amongst proposals for further facilities. A joined up heritage-led management approach should improve the remaining landscape which now sits within the wider residential area.

Contact: Kay Richardson 01483 252000

REIGATE AND BANSTEAD



A HARLE	
	3 4 1 1
-	

© Historic E	ngland
--------------	--------

SITE NAME:	Alderstead (Merstham) Fort, Shepherd's Hill, Reigate
DESIGNATION:	Scheduled Monument
CONDITION:	Poor
OCCUPANCY:	Vacant/not in use
PRIORITY CATEGORY:	C (C)
OWNER TYPE:	Private
LIST ENTRY NUMBER:	1018073

C19 mobilisation centre, one of 13 constructed on the North Downs for the defence of London. The scheduling comprises the infantry fort and detached tool store. Tree growth and poor drainage are causing problems and the fort has no current use/management. Discussions need to take place with the owners to agree a project to enable the site to be conserved and maintained.

Contact: Andy White 01483 252047

RUNNYMEDE



© Historic England

SITE NAME:	Woburn Farm, Addlestone
DESIGNATION:	Registered Park and Garden grade II, 5 LBs
CONDITION:	Extensive significant problems
VULNERABILITY:	High
TREND:	Declining
NEW ENTRY?:	No
OWNER TYPE:	Mixed, multiple owners
LIST ENTRY NUMBER:	1000342

An Arcadian landscaped 'ferme ornée' designed by Philip Southcote from 1734-5, highly influential in the history of garden design but rather ephemeral in nature. The site is now in divided ownership with a school in the house surrounded by intrusive sports facilities, buildings and car parking, divided from the former farm area by private residences. The farm, owned by the Local Authority, is leased and converted to various inappropriate uses including a lorry park in the remains of the kitchen garden. The survival of historic features was surveyed in 2012 and further assessment is required.

Contact: Kay Richardson 01483 252000

SPELTHORNE



		\
4	11	
E		
	n	
	10	M
-	-	

© Historic England

SITE NAME:	Church of St Nicholas, Church Square, Shepperton
DESIGNATION:	Listed Place of Worship grade II*, CA
CONDITION:	Poor
PRIORITY CATEGORY:	F(D)
OWNER TYPE:	Religious organisation

1178304

Village church by the Thames mainly built in 1614 on the site of an earlier church. The walls incorporate some reused old materials and the red brick tower was built in 1710. At risk due to structural movement to the south transept, defective drainage and decaying stonework to the south window. Grant aid towards repairs offered by the Heritage Lottery Fund and works should be completed by the end of 2016.

Contact: Robert Williams 01483 252042

PRIORITY CATEGORIES

- Immediate risk of further rapid deterioration or loss of fabric; no
- solution agreed. Immediate risk of further rapid deterioration or loss of fabric; solution agreed but not yet implemented.
- Slow decay; no solution agreed.

LIST ENTRY NUMBER

- Under repair or in fair to good repair, but no user identified; or under threat of vacancy with no obvious new user (applicable only to buildings capable of beneficial
- Repair scheme in progress and (where applicable) end use or user identified; or functionally redundant buildings with new use agreed but not yet implemented.

Last year's priority category is shown in brackets (otherwise. New Entry is noted).

ABBREVIATIONS

Conservation Area Listed Building Local Planning Authority National Park I PA ΝP Registered Park and Garden Scheduled Monument RPG UA Unitary Authority
WHS World Heritage Site



SITE NAME:	Church of St Mary Magdalene, Squires Bridge Road, Sunbury
DESIGNATION:	Listed Place of Worship grade I
CONDITION:	Poor
PRIORITY CATEGORY:	C (C)
OWNER TYPE:	Religious organisation
LIST ENTRY NUMBER:	1377699

A medieval church with an C18 tower. Constructed of ragstone, chalk, conglomerate and brown brick with a clay tiled roof. The tiled roofs are in a poor condition, especially on the north slopes although there is no evidence of water penetration at the moment. The interior walls have been painted with a non-micro porous paint which is causing decay of the carved stone details. The Quinquennial Inspection is due.

Contact: Robert Williams 01483 252042

© Historic England

TANDRIDGE



SITE NAME:	Ruins at Bletchingley Castle, Bletchingley
DESIGNATION:	Scheduled Monument
CONDITION:	Very bad
OCCUPANCY:	N/A
PRIORITY CATEGORY:	C (C)
OWNER TYPE:	Private
	1012274

Norman ringwork and bailey, with the remains of a stone built house. Some trees are growing too close to the fragile masonry which is overgrown with vegetation and in need of consolidation. This site is at risk due to the poor condition of the stone structure. Discussions have taken place with the new owners and it is hoped that a project can be developed to see to see the ruins conserved, explained and maintained.

© Historic England LIST ENTRY NUMBER: 1013374 Contact: Andy White 01483 252047



Church of St Mary the Virgin, Church Lane, Oxted

DESIGNATION: Listed Place of Worship grade I
CONDITION: Poor

PRIORITY CATEGORY: C (New entry)

OWNER TYPE: Religious organisation

LIST ENTRY NUMBER: 1189608

Large village church of medieval origins constructed from a mixture of sandstone, Reigate, Kentish rag and ironstone. At risk due to deterioration of the stonework and render. The congregation applied to the Heritage Lottery Fund's Grants for Places of Worship scheme in 2015 for funding towards repairs.

LIST ENTRY NUMBER: | 189608 Contact: Robert Williams 01483 252042

© Historic England

SITE NAME:	Large multivallate hillfort at War Coppice Camp, Caterham Valley / Bletchingley		
DESIGNATION:	Scheduled Monument	LIST ENTRY NUMBER:	1008498
CONDITION:	Generally unsatisfactory with major localised problems	TREND:	Declining
PRINCIPAL VULNERABILITY:	Dumping	NEW ENTRY?:	No
OWNER TYPE:	Mixed, multiple owners	CONTACT:	Andy White 01483 252047

WAVERLEY

SITE NAME:	Four bowl barrows 30m south east of Tilford Barr	ows: part of The Ba	arrows round barrow cemetery, Tilford
DESIGNATION:	Scheduled Monument	LIST ENTRY NUMBER:	1007883
CONDITION:	Extensive significant problems	TREND:	Declining
PRINCIPAL VULNERABILITY:	Scrub/tree growth	NEW ENTRY?:	No
OWNER TYPE:	Private	CONTACT:	Andy White 01483 252047

PRIORITY CATEGORIES

- A Immediate risk of further rapid deterioration or loss of fabric; no solution agreed.
- solution agreed.

 B Immediate risk of further rapid deterioration or loss of fabric; solution agreed but not yet implemented.
- C Slow decay; no solution agreed.
- Slow decay; solution agreed but F not yet implemented.

 F. Under repair or in fair to good.
- E Under repair or in fair to good repair, but no user identified; or under threat of vacancy with no obvious new user (applicable only to buildings capable of beneficial use).
- Repair scheme in progress and (where applicable) end use or user identified; or functionally redundant buildings with new use agreed but not yet implemented.

NOTE

Last year's priority category is shown in brackets (otherwise, New Entry is noted).

ABBREVIATIONS

CA Conservation Area
LB Listed Building
LPA Local Planning Authority
NP National Park
RPG Registered Park and Garden
SM Scheduled Monument
UA Unitary Authority
WHS World Heritage Site

WOKING



© Historic England

SITE NAME:	Brookwood Cemetery, Brookwood
DESIGNATION:	Registered Park and Garden grade I, 18 LBs, CA
CONDITION:	Extensive significant problems
VULNERABILITY:	High
TREND:	Stable
NEW ENTRY?:	No
OWNER TYPE:	Local authority, multiple owners

1001265

The greatest commercial garden cemetery in England founded in 1852 for London's dead, uniquely served by its own railway. Tombs and monuments for many denominations, faiths, nationalities and groups within a high quality picturesque landscape design of immense scale. C20 military and woodland sections only heighten the site's historical, cultural, social and nature significance. Acquired by the Local Authority to resource management and investigate new funeral facilities, Historic England offered funding for a Conservation Management Plan in 2015 to guide the huge management task.

Contact: Kay Richardson 01483 252000

SITE NAME:	Brookwood Cemetery		
DESIGNATION:	Conservation Area, 18 LBs, RPG grade I	NEW ENTRY?:	Yes
CONDITION:	Very bad	TREND:	Improving
VULNERABILITY:	High	CONTACT:	Daniel Freeland (LPA) 01483 743443

WEST BERKSHIRE (UA)



© Historic England

SITE NAME:	Former Chapel of St Leonard, east of Manor Farmhouse, Brimpton Road, Brimpton
DESIGNATION:	Scheduled Monument and Listed Building grade II*
CONDITION:	Fair
OCCUPANCY:	Vacant/not in use
DD10D1T1/04T500D1/	F (F)

PRIORITY CATEGORY: E (E) OWNER TYPE: Commercial company

1005378 and 1303413 LIST ENTRY NUMBER:

Former chapel. C12 and later. Structure is generally sound, with main repair programme completed. Planning Permission and Scheduled Monument Consent granted for sympathetic conversion to office use not implemented. Future for building to be decided.

Contact: David John 01483 252036



© Historic England

SITE NAME:	Pair of gate piers and approximately 2 metres of wall to east and west of piers on edge of Park Lane I 62 metres west of entrance to church yard, Park Lane, Hampstead Marshall
DESIGNATION:	Listed Building grade II*, RPG grade II
CONDITION:	Poor
OCCUPANCY:	N/A
PRIORITY CATEGORY:	C (C)
OWNER TYPE:	Private
LIST ENTRY NUMBER:	1117222

Early C18 brick gate piers and attached walling. Formerly in the gardens of a C17 house which burnt down in 1718. The piers suffer from open joints to the brickwork and capitals and a corroding pintle which has caused the brickwork to bulge. A programme of repairs needs to be agreed with the owners.

Contact: Clare Charlesworth 01483 252041

PRIORITY CATEGORIES

- Immediate risk of further rapid deterioration or loss of fabric; no
- solution agreed. Immediate risk of further rapid deterioration or loss of fabric; solution agreed but not yet implemented.
- C Slow decay; no solution agreed.
- Slow decay; solution agreed but F not yet implemented.
- Under repair or in fair to good repair, but no user identified; or under threat of vacancy with no obvious new user (applicable only to buildings capable of beneficial
- Repair scheme in progress and (where applicable) end use or user identified; or functionally redundant buildings with new use agreed but not yet implemented.

Last year's priority category is shown in brackets (otherwise, New Entry is noted).

ABBREVIATIONS

Conservation Area Listed Building Local Planning Authority National Park I PA ΝP RPG Registered Park and Garden Scheduled Monument Unitary Authority World Heritage Site



© Historic England

SITE NAME:	Pair of gate piers 204 metres east of entrance to Home Farm, Park Lane, Hampstead Marshall
DESIGNATION:	Listed Building grade I, RPG grade II
CONDITION:	Poor
OCCUPANCY:	N/A

C (C)

Private

1136042

PRIORITY CATEGORY: OWNER TYPE:

LIST ENTRY NUMBER:

OWNER TYPE:

Gate piers to house which burnt down in 1718. The piers remain in the north west corner of the park. Some of the bricks have eroded; there is vegetation growth to the tops; severely cracked stone and fractures through brickwork and shell niche. A programme of repairs needs to be agreed and taken forward by the owners.

Contact: Clare Charlesworth 01483 252041

Jacob	3		-723
		Mark.	
			·m
			0.0
		PA	

© Historic England

SITE NAME:	Three pairs of gate piers and walls around gardens and terrace at Home Farm, Park Lane, Hampstead Marshall
DESIGNATION:	Listed Building grade I, RPG grade II
CONDITION:	Very bad
OCCUPANCY:	N/A
PRIORITY CATEGORY:	C (C)

Private, multiple owners

Two late C17 walled gardens (one with raised terrace) and three pairs of gate piers located in the north west corner of the park. Formerly the gardens to the C17 house which burnt down in 1718. Now forming the boundary walls to various private properties. Some sections have open joints. One of the gate piers has weed growth to the cornice and there is a large crack in one of the decorative urns, which puts the significance of the structure at risk. Repairs to this section need to take place.

LIST ENTRY NUMBER: 1136034 Contact: Clare Charlesworth 01483 252041

SITE NAME:	East Ilsley Down round barrows, East Ilsley		
DESIGNATION:	Scheduled Monument	LIST ENTRY NUMBER:	1006986
CONDITION:	Extensive significant problems	TREND:	Declining
PRINCIPAL VULNERABILITY:	Arable ploughing	NEW ENTRY?:	No
OWNER TYPE:	Commercial company	CONTACT:	Andy White 01483 252047
SITE NAME:	Long barrow on Sheep Down, 1km north of East	: Ilsley, East Ilsley	
DESIGNATION:	Scheduled Monument	LIST ENTRY NUMBER:	1013056
CONDITION:	Generally unsatisfactory with major localised problems	TREND:	Declining
PRINCIPAL VULNERABILITY:	Arable ploughing	NEW ENTRY?:	No
OWNER TYPE:	Private	CONTACT:	Andy White 01483 252047
OWNER TYPE: SITE NAME:	Private Bowl barrow 30m north of Bitham Lane, Inkpen	CONTACT:	Andy White 01483 252047
		CONTACT: LIST ENTRY NUMBER:	Andy White 01483 252047 1009455
SITE NAME: DESIGNATION:	Bowl barrow 30m north of Bitham Lane, Inkpen		,
SITE NAME:	Bowl barrow 30m north of Bitham Lane, Inkpen Scheduled Monument	LIST ENTRY NUMBER:	1009455
SITE NAME: DESIGNATION: CONDITION:	Bowl barrow 30m north of Bitham Lane, Inkpen Scheduled Monument Extensive significant problems	LIST ENTRY NUMBER: TREND:	1009455 Declining
SITE NAME: DESIGNATION: CONDITION: PRINCIPAL VULNERABILITY:	Bowl barrow 30m north of Bitham Lane, Inkpen Scheduled Monument Extensive significant problems Arable ploughing	LIST ENTRY NUMBER: TREND: NEW ENTRY?: CONTACT:	1009455 Declining No Andy White 01483 252047
SITE NAME: DESIGNATION: CONDITION: PRINCIPAL VULNERABILITY: OWNER TYPE: SITE NAME:	Bowl barrow 30m north of Bitham Lane, Inkpen Scheduled Monument Extensive significant problems Arable ploughing Private	LIST ENTRY NUMBER: TREND: NEW ENTRY?: CONTACT:	1009455 Declining No Andy White 01483 252047
SITE NAME: DESIGNATION: CONDITION: PRINCIPAL VULNERABILITY: OWNER TYPE:	Bowl barrow 30m north of Bitham Lane, Inkpen Scheduled Monument Extensive significant problems Arable ploughing Private Two bowl barrows 500m north east of Stancomb	LIST ENTRY NUMBER: TREND: NEW ENTRY?: CONTACT: be Farm, Lambourn /	I009455 Declining No Andy White 01483 252047 Letcombe Bassett
SITE NAME: DESIGNATION: CONDITION: PRINCIPAL VULNERABILITY: OWNER TYPE: SITE NAME: DESIGNATION:	Bowl barrow 30m north of Bitham Lane, Inkpen Scheduled Monument Extensive significant problems Arable ploughing Private Two bowl barrows 500m north east of Stancoml Scheduled Monument Generally unsatisfactory with major localised	LIST ENTRY NUMBER: TREND: NEW ENTRY?: CONTACT: be Farm, Lambourn / LIST ENTRY NUMBER:	I009455 Declining No Andy White 01483 252047 Letcombe Bassett 1012349

PRIORITY CATEGORIES

- Immediate risk of further rapid deterioration or loss of fabric; no
- solution agreed. Immediate risk of further rapid deterioration or loss of fabric; solution agreed but not yet implemented.
- C Slow decay; no solution agreed.
- Slow decay; solution agreed but F not yet implemented.
- Under repair or in fair to good repair, but no user identified; or under threat of vacancy with no obvious new user (applicable only to buildings capable of beneficial
- Repair scheme in progress and (where applicable) end use or user identified; or functionally redundant buildings with new use agreed but not yet implemented.

Last year's priority category is shown in brackets (otherwise, New Entry is noted).

ABBREVIATIONS

Conservation Area Listed Building Local Planning Authority National Park LPA ΝP RPG Registered Park and Garden Scheduled Monument UA Unitary Authority
WHS World Heritage Site

SITE NAME:	Membury Camp (see also Wiltshire Unitary Authority), Ramsbury / Lambourn				
DESIGNATION:	Scheduled Monument		LIST ENTRY NUMBER:	1003818	
CONDITION:	Extensive significant problems		TREND:	Declining	
PRINCIPAL VULNERABILITY:	Woodland management		NEW ENTRY?:	No	
OWNER TYPE:	Private		CONTACT:	Andy White 01483 252047	
	SITE NAME:	Aldermaston Court, Aldermaston	C17/C18 pleasu	An important mid-late C19 landscape with remains of C17/C18 pleasure grounds relating to an earlier mane	
	DESIGNATION:	Registered Park and Garden grade II, 12 LBs, part in CA	house and deer park. Converted to an hotel and conference centre with an office complex built on sit additional planning permission remains for more office.		
			The estate was a	equired in 2014 with discussions angoi	



© Historic England

Generally unsatisfactory with CONDITION: major localised problems VUI NERABILITY: Medium TREND: Declining NEW ENTRY?: Nο OWNER TYPE: Commercial company LIST ENTRY NUMBER: 1000530

The estate was acquired in 2014 with discussions ongoing regarding a sustainable future for the buildings and landscape. A conservation-led approach to management is required for any development proposals.

Contact: Kay Richardson 01483 252000



© Historic England

SITE NAME:	Sandleford Priory, Greenham
designation:	Registered Park and Garden grade II, 2 LBs
CONDITION:	Extensive significant problems
VULNERABILITY:	High
TREND:	Declining
NEW ENTRY?:	No
OWNER TYPE:	Mixed, multiple owners
LIST ENTRY NUMBER:	1000333

A mid-late C18 landscape laid out to designs by Lancelot Brown, surrounding a Gothick house remodelled by James Wyatt. In 1947 the estate was sold into divided ownership, the house, gardens and core of the park being used as a school. Other ownerships have fallen prey to development (housing, waste disposal) leaving the core compromised as a design fragment which in turn is under-resourced in its management. The setting of the house and park and garden is extremely vulnerable to housing and business development potential identified in the Local Plan.

Contact: Kay Richardson 01483 252000



© Historic England

SITE NAME:	Shaw House, Shaw cum Donnington / Newbury
DESIGNATION:	Registered Park and Garden grade II, 6 LBs, 2 CAs
CONDITION:	Extensive significant problems
VULNERABILITY:	Medium
TREND:	Declining
NEW ENTRY?:	No
OWNER TYPE:	Local authority, multiple owners
LIST ENTRY NUMBER:	1001446

C16 or early C17 garden laid out by the Dolman family and a complex of early C18 water gardens by the Duke of Chandos. Bought by Berkshire County Council in 1946 as a school, Heritage Lottery Fund and English Heritage grants in 2005 restored the house as a conference centre and heritage attraction which opened in 2008. New school buildings and facilities have had a major impact on the western portion of the park with the water gardens managed as public space. A joint Conservation Management Plan approach is needed to guide new facilities in the gardens and to improve management of the

Contact: Kay Richardson 01483 252000



© Historic England

SITE NAME:	First Battle of Newbury, Enborne / Newbury / Speen
DESIGNATION:	Registered Battlefield, 4 LBs
CONDITION:	Generally satisfactory but with significant localised problems
VULNERABILITY:	Medium
TREND:	Stable
PRIORITY CATEGORY:	C (C)
OWNER TYPE:	Private
LIST ENTRY NUMBER:	1000026

Site of the 1643 First Battle of Newbury (English Civil War) between Parliamentary and Royalist forces. It marked the turning point of the whole war and is accordingly an important place in English history. Already some of the south eastern periphery of the battlefield is built over and the A34 Newbury bypass clips a corner. The battlefield is at risk from housing development around its fringes although no strategic allocations are made in the adopted Core Strategy near the site. We await completion of the Local Plan process which will confirm if any developments are proposed.

Contact: Andy White 01483 252047

PRIORITY CATEGORIES

- Immediate risk of further rapid deterioration or loss of fabric; no
- solution agreed. Immediate risk of further rapid deterioration or loss of fabric: solution agreed but not yet implemented.
- Slow decay; no solution agreed.
- Slow decay; solution agreed but F not yet implemented.
- Under repair or in fair to good repair, but no user identified; or under threat of vacancy with no obvious new user (applicable only to buildings capable of beneficial
- Repair scheme in progress and (where applicable) end use or user identified; or functionally redundant buildings with new use agreed but not yet implemented.

Last year's priority category is shown in brackets (otherwise. New Entry is noted).

ABBREVIATIONS

Conservation Area Listed Building Local Planning Authority National Park I PA ΝP Registered Park and Garden Scheduled Monument RPG Unitary Authority World Heritage Site

WEST SUSSEX

ADUR



© Historic England

SITE NAME: Church of St Mary De Haura, Church Lane, Shoreham by Sea

Listed Place of Worship grade I, DESIGNATION:

CONDITION: Poor PRIORITY CATEGORY: C (F)

OWNER TYPE: Religious organisation

1192780 LIST ENTRY NUMBER:

Norman church built of Caen stone, containing a tall crossing tower with transepts to north and south, and a large aisled chancel to the east. It is a mixture of Romanesque and Transitional architecture. The external masonry varies in condition alongside the need for localised stone, roof and gutter repairs. Urgent repairs and repointing to the west wall have been completed but other repairs still required.

Contact: Robert Williams 01483 252042

SITE NAME:	Southlands		
DESIGNATION:	Conservation Area	NEW ENTRY?:	No
CONDITION:	Very bad	TREND:	Improving significantly
VULNERABILITY:	Medium	CONTACT:	Colette Blackett (LPA) 01273 263242

ARUN



Littlehampton Fort, SITE NAME: Littlehampton DESIGNATION: Scheduled Monument CONDITION: Poor OCCUPANCY: N/A PRIORITY CATEGORY: C(C)OWNER TYPE: Commercial company

C19 fort. The fort is partly covered in ivy which poses the main threat to the structure. Other parts of the fort are engulfed by sand dunes which have Site of Special Scientific Interest status. A project to remove the ivy from the fort walls and ditches over a 3-year period was started in 2016. This work is being undertaken by a local interest group in partnership with the owner and will help to inform understanding of the risks to the monument and guide a long-term strategy for its management.

LIST ENTRY NUMBER: 1005809 Contact: Alison McQuaid 01483 252048

© Historic England Archive

© Historic England

SITE NAME: Parish Church of St Mary the Virgin, Church Street, Littlehampton Listed Place of Worship grade II, DESIGNATION: CA

Very bad PRIORITY CATEGORY: C (C)

CONDITION:

OWNER TYPE: Religious organisation

LIST ENTRY NUMBER: 1353769 A large imposing geometric red brick church located in the town centre of Littlehampton. Originally constructed in 1826 by George Draper on the site of a medieval church and then transformed in 1935 by WH Randoll Blacking. It has a fine spacious interior consisting of a nave with aisles, western tower, north and south transepts and a chancel with apse. The interior of tower, north aisle and gallery above are in a very bad condition with structural problems in tower, erosion of stone around windows and loss of plaster on walls of gallery.

Contact: David John 01483 252036



© Historic England

SITE NAME:	Parish Church of St Mary Magdalen, Lyminster Road, Lyminster, Lyminster and Crossbush
DESIGNATION:	Listed Place of Worship grade I, CA
CONDITION:	Poor
PRIORITY CATEGORY:	D (C)
OWNER TYPE:	Religious organisation

1027604

A Saxon church, not much restored, located in a rural setting adjacent to a farm on the site of small Benedictine nunnery. It is a long building of knapped flintwork with clay tiled roof. The chancel and nave are Saxon, altered in C13; the lower part of the tower is C13, the north porch C15, the north chapel or vestry C19. Interior: the aisle roof is medieval, heavily timbered with crown-posts. Condition considered to be poor due to heavy weathering of buttresses of tower, condition of wall plate and nave south wall. A grant was offered by the Heritage Lottery Fund in 2015.

Contact: David John 01483 252036

PRIORITY CATEGORIES

- Immediate risk of further rapid deterioration or loss of fabric; no
- solution agreed. Immediate risk of further rapid deterioration or loss of fabric; solution agreed but not yet implemented.
- Slow decay; no solution agreed.
- Slow decay; solution agreed but F not yet implemented.

LIST ENTRY NUMBER:

- Under repair or in fair to good repair, but no user identified; or under threat of vacancy with no obvious new user (applicable only to buildings capable of beneficial
- Repair scheme in progress and (where applicable) end use or user identified; or functionally redundant buildings with new use agreed but not yet implemented.

Last year's priority category is shown in brackets (otherwise.

New Entry is noted).

ABBREVIATIONS Conservation Area Listed Building Local Planning Authority National Park I PA ΝP RPG Registered Park and Garden Scheduled Monument Unitary Authority World Heritage Site

CHICHESTER



© Historic England

SITE NAME:	Bell Tower of the Cathedral, Chichester
DESIGNATION:	Listed Building grade I, CA
CONDITION:	Very bad
OCCUPANCY:	Part occupied/part in use
PRIORITY CATEGORY:	C (New entry)
OWNER TYPE:	Religious organisation

1026825

Grade I listed freestanding bell tower, adjacent to Chichester Cathedral. Circa early C15, probably the work of William Wynford who also designed the cloisters, with Perpendicular style openings. The external surfaces of the stonework are degrading, with loose material falling regularly which has necessitated debris netting, and structural movement being evidenced by cracks in the buttresses. The Cathedral Restoration and Development Trust aspire to see the fabric repaired and new, sustainable uses found for some of the under-utilised internal space.

Contact: Clare Charlesworth 01483 252041



© Historic England

SITE INAME:	Assumption, Church Farm Lane, East Wittering
DESIGNATION:	Listed Building grade II*
CONDITION:	Fair
OCCUPANCY:	Vacant/not in use
PRIORITY CATEGORY:	E (E)

Ca....ak af ska

OWNER TYPE: Private
LIST ENTRY NUMBER: 1354484

LIST ENTRY NUMBER:

CITE NIAME

Medieval church, restored 1875-6. Not used for worship for some years. Repairs have been made but future use is not yet agreed.



© Historic England

SITE NAME:	St Paul's Church, Stansted Park, Stoughton
DESIGNATION:	Listed Place of Worship grade I, RPG grade II*
CONDITION:	Poor
PRIORITY CATEGORY:	F (D)
OWNER TYPE:	Private
LIST ENTRY NUMBER:	1034392

Small private chapel in the grounds of country house. Originally part of a C15 house, but converted to a chapel in the Gothic style in 1812-16. Restored by HS Goodhart-Rendel in 1926. Mainly built of brick with tiled roofs. Highly decorated interior to chancel. At risk due to defective roofs, parapets, rainwater disposal, windows and vestry floor. Grant towards repairswas offered by the Heritage Lottery Fund and these works should be completed in 2016

Contact: Robert Williams 01483 252042

Contact: Samantha Johnson 01483 252043



SITE NAME:	Church of St Mary the Virgin (formerly the Ascension), Upwaltham
DESIGNATION:	Listed Place of Worship grade I, CA
CONDITION:	Poor
PRIORITY CATEGORY:	A (A)
OWNER TYPE:	Religious organisation

1026165

This small medieval isolated church stands north of the Chichester-Petworth road on the slope of the South Downs. It consists of an apsidal chancel, nave with timber bellcote, and south porch; built of rubble, plastered, except the porch, which is of flint with brick dressings. The cement render on the south wall was removed and replaced with lime in 2012, and similar work now needs to be carried out elsewhere.

Contact: David John 01483 252036

Section 1	
© Historic England	

SITE NAME:

A Romano-Celtic temple, Iron Age shrine and associated remains 250m north west of Ratham Mill, Funtington

DESIGNATION:	Scheduled Monument	LIST ENTRY NUMBER:	1018354
CONDITION:	Extensive significant problems	TREND:	Declining
PRINCIPAL VULNERABILITY:	Arable ploughing	NEW ENTRY?:	No
OWNER TYPE:	Private	CONTACT:	Alison McQuaid 01483 252048

PRIORITY CATEGORIES

- A Immediate risk of further rapid deterioration or loss of fabric; no solution agreed.
- solution agreed.

 B Immediate risk of further rapid deterioration or loss of fabric; solution agreed but not yet implemented.
- C Slow decay; no solution agreed.
- Slow decay; solution agreed but F not yet implemented.

 Fundamental for the good.

LIST ENTRY NUMBER:

- E Under repair or in fair to good repair, but no user identified; or under threat of vacancy with no obvious new user (applicable only to buildings capable of beneficial use).
- Repair scheme in progress and (where applicable) end use or user identified; or functionally redundant buildings with new use agreed but not yet implemented.

NOTE Last year's priority category is shown in brackets (otherwise, New Entry is noted).

ABBREVIATIONS CA Conservation Area LB Listed Building LPA Local Planning Authority NP National Park RPG Registered Park and Garden SM Scheduled Monument UA Unitary Authority WHS World Heritage Site

SITE NAME:	Devil's Ditch, sec	Devil's Ditch, section extending 200yds (180m) east from Chapel Lane, Funtington			
DESIGNATION:	Scheduled Monument		LIST ENTRY NUMBER:	1005880	
CONDITION:	Generally unsatist problems	factory with major localised	TREND:	Declining	
PRINCIPAL VULNERABILITY:	Arable ploughing		NEW ENTRY?:	No	
OWNER TYPE:	Private		CONTACT:	Alison McQuaid 01483 252048	
SITE NAME:	Devil's Ditch, sec	ction extending 400yds (370m) wes	t from Chapel Lan	e, Funtington	
DESIGNATION:	Scheduled Monur	ment	LIST ENTRY NUMBER:	1005881	
CONDITION:	Generally unsatisfactory with major localised problems		TREND:	Declining	
PRINCIPAL VULNERABILITY:	Arable clipping		NEW ENTRY?:	No	
OWNER TYPE:	Private		CONTACT:	Alison McQuaid 01483 252048	
	SITE NAME:	Lavington Park, East Lavington / Duncton, Chichester	late C16 house a	C18 and C19 garden, laid out on the site of a form C16 house and garden and further altered in the C2	
The state of the s	DESIGNATION:	Registered Park and Garden grade II, 7 LBs	origin. The prope substantial reside	largely planted in the C19 but of C18 erty is now a school. Two relatively ential developments have been built withi	
A CONTRACTOR OF THE PARTY OF TH	CONDITION:	Extensive significant problems		veen 1995 and 2014, both with landscap a conservation plan for the landscape, bu	
	VULNERABILITY:	High	for areas unaffect	ted by development, no conservation	
	TREND:	Stable	management cor	nmitment exists.	
Alliancia Fundand	NEW ENTRY?:	No	Contact: Kay Richardson 01483 252000		
Historic England	OWNER TYPE:	Educational (independent)			
	LIST ENTRY NUMBER:	1001213			
SITE NAME:	Graylingwell, Chi	ichester, Chichester			
DESIGNATION:	Conservation Area, 2 LBs, part in RPG grade II, part in SM $$		NEW ENTRY?:	No	
CONDITION:	Very bad		TREND:	Improving significantly	

	\cap	ח	C		Λ	М
п	. ,	к	•	п	м	ITI



SITE NAME:	Ruins of Sedgwick Castle, Moated site, Nuthurst
DESIGNATION:	Scheduled Monument, RPG grade II
CONDITION:	Poor
OCCUPANCY:	N/A
PRIORITY CATEGORY:	B (B)
OWNER TYPE:	Private multiple owners

Ruinous moated medieval castle. The exposed parts of this structure are in a very poor state of repair and continue to deteriorate. A conservation strategy has been agreed but needs to be implemented to enable the monument to be conserved and maintained.

© Historic England LIST ENTRY NUMBER: 1009579 Contact: Alison McQuaid 01483 252048

SITE NAME:	Parish Church of St Peter, Station Road, Cowfold
DESIGNATION:	Listed Place of Worship grade I, CA
CONDITION:	Poor
PRIORITY CATEGORY:	C (D)
OWNER TYPE:	Religious organisation
LIST ENTRY NUMBER:	1354161

Large medieval village church built of Wealden sandstone with Horsham slab roofs. At risk due to defective Horsham slab to chancel and internal plaster ceilings. Historic England/Heritage Lottery Fund grant-funded Phase 3 repairs were completed in 2014. A further phase will be required to complete the repairs to this church.

Contact: Robert Williams 01483 252042

PRIORITY CATEGORIES

© Historic England

- Immediate risk of further rapid deterioration or loss of fabric; no
- solution agreed. Immediate risk of further rapid deterioration or loss of fabric; solution agreed but not yet implemented.
- C Slow decay; no solution agreed.
- Slow decay; solution agreed but F not yet implemented.
- Under repair or in fair to good repair, but no user identified; or under threat of vacancy with no obvious new user (applicable only to buildings capable of beneficial
- Repair scheme in progress and (where applicable) end use or user identified; or functionally redundant buildings with new use agreed but not yet implemented.

Last year's priority category is shown in brackets (otherwise, New Entry is noted).

ABBREVIATIONS

Conservation Area Listed Building Local Planning Authority National Park LPA NP RPG Registered Park and Garden Scheduled Monument Unitary Authority World Heritage Site

CONDITION:



© Historic England

SITE NAME: Parish Church of St Mary, Church Place, Pulborough

Listed Place of Worship grade I, DESIGNATION: CA

Poor

PRIORITY CATEGORY: C (New entry)

OWNER TYPE: Religious organisation

LIST ENTRY NUMBER: 1286174 Large village church on prominent site, with C13 chancel and north chapel and C15 nave, aisles and tower. At risk due to defects to the Horsham slab roof to the north aisle, blocked rainwater goods and defective drainage. Awaiting outcome of grant request.

Contact: Robert Williams 01483 252042

	NS.		
			And the
Ü.,		m d	U
(1847		W 188
		-	100

SITE NAME: Parish Church of St Peter, Upper Beeding DESIGNATION: Listed Place of Worship grade II* CONDITION: Poor PRIORITY CATEGORY: D (C) OWNER TYPE: Religious organisation LIST ENTRY NUMBER: 1027214

Medieval village church built of a mixture of ashlar and rubble stone with areas of flint. The roofs have Horsham slab on the outer slopes and tiled inner slopes. The church is at risk due to defects to the roofs, rainwater disposal and stonework. Historic England/Heritage Lottery Fund grantaided repairs to the tower and valley gutter have been completed. However further repairs are still required. A Listed Places of Worship Roof Repair Fund grant was offered in 2016.

Contact: Robert Williams 01483 252042

© Historic	England
------------	---------

SITE NAME:	Bowl barrow on Black Hill, Colgate		
DESIGNATION:	Scheduled Monument	LIST ENTRY NUMBER:	1011596
CONDITION:	Generally unsatisfactory with major localised problems	TREND:	Declining
PRINCIPAL VULNERABILITY:	Plant growth	NEW ENTRY?:	No
OWNER TYPE:	Private	CONTACT:	Alison McQuaid 01483 252048
SITE NAME:	Alfoldean Roman site, Slinfold		
DESIGNATION:	Scheduled Monument	LIST ENTRY NUMBER:	1005838
CONDITION:	Extensive significant problems	TREND:	Declining
PRINCIPAL VULNERABILITY:	Arable ploughing	NEW ENTRY?:	No
OWNER TYPE:	Private	CONTACT:	Alison McQuaid 01483 252048
SITE NAME:	Billingshurst		
DESIGNATION:	Conservation Area, 34 LBs	NEW ENTRY?:	Yes
CONDITION:	Poor	TREND:	Deteriorating
VULNERABILITY:	Medium	CONTACT:	Horsham District Council (LPA)
MID SUSSEX			
SITE NAME:	Motte and bailey castle 240m east of Dean's Mill,	Lindfield Rural	
DESIGNATION:	Scheduled Monument	LIST ENTRY NUMBER:	1011776
CONDITION:	Generally unsatisfactory with major localised problems	TREND:	Declining
PRINCIPAL VULNERABILITY:	Scrub/tree growth	NEW ENTRY?:	No
OWNER TYPE:	Private	CONTACT:	Alison McQuaid 01483 252048
SITE NAME:	Fairfields, Burgess Hill, Burgess Hill		
DESIGNATION:	Conservation Area	NEW ENTRY?:	No
CONDITION:	Very bad	TREND:	No significant change
VULNERABILITY:	Medium	CONTACT:	Angela Heyward (LPA) 01444 477385

PRIORITY CATEGORIES

- Immediate risk of further rapid deterioration or loss of fabric; no
- solution agreed. Immediate risk of further rapid deterioration or loss of fabric; solution agreed but not yet implemented.
- C Slow decay; no solution agreed.
- Slow decay; solution agreed but F not yet implemented. D
- Under repair or in fair to good repair, but no user identified; or under threat of vacancy with no obvious new user (applicable only to buildings capable of beneficial
- Repair scheme in progress and (where applicable) end use or user identified; or functionally redundant buildings with new use agreed but not yet implemented.

Last year's priority category is shown in brackets (otherwise, New Entry is noted).

ABBREVIATIONS

Conservation Area Listed Building Local Planning Authority National Park I PA ΝP RPG Registered Park and Garden Scheduled Monument Unitary Authority World Heritage Site

SOUTH DOWNS (NP)



© Historic England

SITE NAME The chapel at the former King Edward VII Hospital, Easebourne, Chichester

Listed Building grade II*, RPG DESIGNATION: grade II

CONDITION: Fair

OCCUPANCY: Vacant/not in use

PRIORITY CATEGORY: F (F)

OWNER TYPE: Commercial company

LIST ENTRY NUMBER: 1232485 Remarkable L-shaped former chapel for tuberculosis patients by Charles Holden, 1903-6. In need of roof repairs as part of scheme to convert the hospital. Listed building consent and planning permission have been granted for repairs which are near completion and for a change of use of the chapel to a cafe and community building.

Contact: Samantha Johnson 01483 252043



© Historic England

SITE NAME: Dam wall to North Park Furnace, Linchmere / Fernhurst, Chichester DESIGNATION: Scheduled Monument CONDITION: Poor OCCUPANCY: N/A PRIORITY CATEGORY: C(C)

Private LIST ENTRY NUMBER: 1021403

OWNER TYPE:

The furnace is one of the most complete charcoal fired blast furnaces surviving from the Wealden iron industry but is in need of urgent repairs. Heritage Lottery Fund grant applications for water management, repairs and interpretation have been unsuccessful. Temporary works to protect the exposed archaeology of the casting pits from excessive water flow were undertaken in 2015. A feasibility study is to be commissioned with Historic England grant aid to consider options to secure a future for the furnace site and its environs.

Contact: Alison McQuaid 01483 252048




© Historic England Archive

SITE NAME: Amberley Limeworks; entrance buildings, Kiln 2 and Office, Houghton Bridge, Amberley / Houghton, Horsham DESIGNATION: Scheduled Monument CONDITION: Poor OCCUPANCY: Part occupied/part in use

PRIORITY CATEGORY: C (C) OWNER TYPE: Charity (heritage) LIST ENTRY NUMBER: 1005810

C19 limeworks including kilns and associated buildings. The ingress of rain and inadequate maintenance in the past have led to structural weaknesses to the buildings around the visitor entrance and kiln No. 2 which are parts of the site at risk. Historic England part funded a condition survey in 2015 and repair of the Bagmenders Shop in 2016, and discussions are taking place to undertake a further phase of

Contact: Robert Williams 01483 252042



© Historic England

SITE NAME: Castle Goring, Arundel Road, Worthing DESIGNATION: Listed Building grade I CONDITION: Fair OCCUPANCY: Part occupied/part in use PRIORITY CATEGORY: F (F) OWNER TYPE: Private

Large house. Built by Shelley's grandfather, Sir Bysshe Shelley, about 1797-8. The house has been in a very poor condition for number of years. In 2013 the house was sold to a private individual who wishes to use it as a private residence and wedding/conference venue. Consent for this change of use has been granted and repairs to the roof, stairs and structural timbers have been carried out.

LIST ENTRY NUMBER: 1025839 Contact: Samantha Johnson 01483 252043



© Historic England

SITE NAME:	Church of St Nicholas, London Road, Arundel, Arun
DESIGNATION:	Listed Place of Worship grade I, CA
CONDITION:	Poor
PRIORITY CATEGORY:	C (D)
OWNER TYPE:	Religious organisation

1027914

Well-proportioned town church, re-built in 1380. Unusually the adjacent Fitzalan Chapel and Lady Chapel to the east are in Roman Catholic use. The church is at risk due to spalling stonework to the tower, decay to the west window, rotting timber framing and defective tiling to the north porch. The first phase of Historic England/Heritage Lottery Fund grant-aided repairs was completed in 2013 and the second phase of repairs to the east and north elevations of the tower were completed in 2015. Further repairs, including the west window, are still required.

Contact: Robert Williams 01483 252042

PRIORITY CATEGORIES

- Immediate risk of further rapid deterioration or loss of fabric; no
- solution agreed. Immediate risk of further rapid deterioration or loss of fabric: solution agreed but not yet implemented.
- Slow decay; no solution agreed.
- Slow decay; solution agreed but not yet implemented.

LIST ENTRY NUMBER:

- Under repair or in fair to good repair, but no user identified; or under threat of vacancy with no obvious new user (applicable only to buildings capable of beneficial
- Repair scheme in progress and (where applicable) end use or user identified; or functionally redundant buildings with new use agreed but not yet implemented.

Last year's priority category is shown in brackets (otherwise. New Entry is noted).

Conservation Area Listed Building Local Planning Authority National Park I PA ΝP Registered Park and Garden Scheduled Monument RPG Unitary Authority World Heritage Site

ABBREVIATIONS

SITE NAME:	Flint mine and a bowl barrow on Church Hill, 400r	n south west of Fin	don Place, Findon, Arun
DESIGNATION:	Scheduled Monument	LIST ENTRY NUMBER:	1015238
CONDITION:	Extensive significant problems	TREND:	Declining
PRINCIPAL VULNERABILITY:	Arable ploughing	NEW ENTRY?:	No
OWNER TYPE:	Private	CONTACT:	Alison McQuaid 01483 252048
SITE NAME:	Duncton Common round barrow cemetery, Dunc	ton / Petworth, Ch	ichester
DESIGNATION:	Scheduled Monument	LIST ENTRY NUMBER:	1009329
CONDITION:	Generally satisfactory but with significant localised problems	TREND:	Declining
PRINCIPAL VULNERABILITY:	Animal burrowing - extensive	NEW ENTRY?:	No
OWNER TYPE:	Private	CONTACT:	Alison McQuaid 01483 252048
SITE NAME:	Harting Beacon: a hilltop enclosure, Anglo-Saxon b Elsted and Treyford / Harting, Chichester	ourial mound and te	legraph station on Beacon and Pen H
DESIGNATION:	Scheduled Monument	LIST ENTRY NUMBER:	1015915
CONDITION:	Generally satisfactory but with significant localised problems	TREND:	Declining
PRINCIPAL VULNERABILITY:	Arable ploughing	NEW ENTRY?:	No
OWNER TYPE:	Charity (heritage)	CONTACT:	Alison McQuaid 01483 252048
ITE NAME:	Devil's Ditch, section extending 900yds (820m), Ly	e Wood, West Sto	ke, Funtington, Chichester
DESIGNATION:	Scheduled Monument	LIST ENTRY NUMBER:	1005882
CONDITION:	Generally unsatisfactory with major localised problems	TREND:	Declining
PRINCIPAL VULNERABILITY:	Arable clipping	NEW ENTRY?:	No
OWNER TYPE:	Private, multiple owners	CONTACT:	Alison McQuaid 01483 252048
SITE NAME:	Linear boundary on Stoke Down, 800m north of V	Vest Stoke House,	Funtington, Chichester
DESIGNATION:	Scheduled Monument	LIST ENTRY NUMBER:	1018564
CONDITION:	Generally unsatisfactory with major localised problems	TREND:	Declining
PRINCIPAL VULNERABILITY:	Scrub/tree growth	NEW ENTRY?:	No
OWNER TYPE:	Private	CONTACT:	Alison McQuaid 01483 252048
SITE NAME:	Flint mine on Stoke Down, immediately north of S	toke Clump, Funtin	gton / Lavant, Chichester
DESIGNATION:	Scheduled Monument	LIST ENTRY NUMBER:	1018563
CONDITION:	Extensive significant problems	TREND:	Declining
PRINCIPAL VULNERABILITY:	Arable ploughing	NEW ENTRY?:	No
OWNER TYPE:	Private	CONTACT:	Alison McQuaid 01483 252048
ITE NAME:	Bowl barrow 500m WNW of Barnett's Bridge, Gr	affham, Chichester	
DESIGNATION:	Scheduled Monument	LIST ENTRY NUMBER:	1009910
CONDITION:	Generally unsatisfactory with major localised problems	TREND:	Declining
PRINCIPAL VULNERABILITY:	Scrub/tree growth	NEW ENTRY?:	No
OWNER TYPE:	Private	CONTACT:	Alison McQuaid 01483 252048

PRIORITY CATEGORIES

- Immediate risk of further rapid deterioration or loss of fabric; no
- B Immediate risk of further rapid deterioration or loss of fabric; solution agreed but not yet implemented.

 C Slow decay; no solution agreed.

- D Slow decay; solution agreed but F not yet implemented.

 E Under repair or in fair to good repair, but no user identified; or under threat of vacancy with no obvious new user (applicable only to buildings capable of beneficial use) use).

Repair scheme in progress and (where applicable) end use or user identified; or functionally redundant buildings with new use agreed but not yet implemented.

NOTE Last year's priority category is shown in brackets (otherwise, New Entry is noted).

ABBREVIATIONS CA Conservation Area Listed Building LPA Local Planning Author NP National Park RPG Registered Park and G SM Scheduled Monumen UA Unitary Authority WHS World Heritage Site Conservation Area Listed Building Local Planning Authority National Park Registered Park and Garden Scheduled Monument

SITE NAME:	Bowl barrow on Gallows Hill, 150m east of Millbor	ough House, Graff	ham, Chichester
DESIGNATION:	Scheduled Monument	LIST ENTRY NUMBER:	1009905
CONDITION:	Generally satisfactory but with minor localised problems	TREND:	Improving
PRINCIPAL VULNERABILITY:	Scrub/tree growth	NEW ENTRY?:	No
OWNER TYPE:	Private	CONTACT:	Alison McQuaid 01483 252048
SITE NAME:	Two bowl barrows on Gallows Hill, 200m east of I	Millborough House,	Graffham, Chichester
DESIGNATION:	Scheduled Monument	LIST ENTRY NUMBER:	1009906
CONDITION:	Generally unsatisfactory with major localised problems	TREND:	Improving
PRINCIPAL VULNERABILITY:	Scrub/tree growth	NEW ENTRY?:	No
OWNER TYPE:	Private	CONTACT:	Alison McQuaid 01483 252048
SITE NAME:	Bowl barrow 350m WNW of Barnett's Bridge, Gra	affham / Lodsworth	, Chichester
DESIGNATION:	Scheduled Monument	LIST ENTRY NUMBER:	1009916
CONDITION:	Generally satisfactory but with significant localised problems	TREND:	Declining
PRINCIPAL VULNERABILITY:	Bracken	NEW ENTRY?:	No
OWNER TYPE:	Private	CONTACT:	Alison McQuaid 01483 252048
SITE NAME:	Bexley Bushes earthworks, Lavant, Chichester		
DESIGNATION:	Scheduled Monument	LIST ENTRY NUMBER:	1005892
CONDITION:	Generally unsatisfactory with major localised problems	TREND:	Declining
PRINCIPAL VULNERABILITY:	Arable ploughing	NEW ENTRY?:	No
OWNER TYPE:	Private	CONTACT:	Alison McQuaid 01483 252048
SITE NAME:	Devil's Ditch, section 230yds (210m) long from Ch	ichester main road	to Pook Lane, Lavant, Chichester
DESIGNATION:	Scheduled Monument, part in CA	LIST ENTRY NUMBER:	1005877
CONDITION:	Generally unsatisfactory with major localised problems	TREND:	Declining
PRINCIPAL VULNERABILITY:	Arable ploughing	NEW ENTRY?:	No
OWNER TYPE:	Local authority	CONTACT:	Alison McQuaid 01483 252048
SITE NAME:	Devil's Ditch, section extending 530yds (480m) we	st from Lavant Lod	ge, Lavant, Chichester
DESIGNATION:	Scheduled Monument, part in RPG grade I	LIST ENTRY NUMBER:	1005878
CONDITION:	Generally unsatisfactory with major localised problems	TREND:	Declining
PRINCIPAL VULNERABILITY:	Scrub/tree growth	NEW ENTRY?:	No
OWNER TYPE:	Private	CONTACT:	Alison McQuaid 01483 252048
SITE NAME:	Remains of iron works and gun foundry at North P	Park Furnace, Linch	mere / Fernhurst, Chichester
DESIGNATION:	Scheduled Monument	LIST ENTRY NUMBER:	1021403
CONDITION:	Generally satisfactory but with significant localised problems	TREND:	Declining
PRINCIPAL VULNERABILITY:	Deterioration - in need of management	NEW ENTRY?:	No
OWNER TYPE:	Private	CONTACT:	Alison McQuaid 01483 252048

PRIORITY CATEGORIES

- C Slow decay; no solution agreed.
- Immediate risk of further rapid deterioration or loss of fabric; no solution agreed. Immediate risk of further rapid deterioration or loss of fabric; solution agreed but not yet implemented.

 D Slow decay; solution agreed but F not yet implemented. Under repair or in fair to good repair, but no user identified; or under threat of vacancy with no obvious new user (applicable only to buildings capable of beneficial like). use).

Repair scheme in progress and (where applicable) end use or user identified; or functionally redundant buildings with new use agreed but not yet implemented.

NOTE Last year's priority category is shown in brackets (otherwise, New Entry is noted).

ABBREVIATIONS CA Conservation Area Listed Building LPA Local Planning Author NP National Park RPG Registered Park and G SM Scheduled Monumen UA Unitary Authority WHS World Heritage Site Conservation Area Listed Building Local Planning Authority National Park Registered Park and Garden Scheduled Monument

MERITAGE AT RISK 2016 / 3OC	TH EAST / SOUTH DOWNS (INF) / WORTHING		
SITE NAME:	Bowl barrow on Gallows Hill, 300m east of Millb	orough House, Lods	worth, Chichester
DESIGNATION:	Scheduled Monument	LIST ENTRY NUMBER:	1009908
CONDITION:	Generally unsatisfactory with major localised problems	TREND:	Improving
PRINCIPAL VULNERABILITY:	Scrub/tree growth	NEW ENTRY?:	No
OWNER TYPE:	Private	CONTACT:	Alison McQuaid 01483 252048
SITE NAME:	Bowl barrow on Fitzhall Rough, 330m ENE of Fit Stedham with Iping, Chichester	zhall: part of Fitzhall	Rough round barrow cemetery,
DESIGNATION:	Scheduled Monument	LIST ENTRY NUMBER:	1008503
CONDITION:	Extensive significant problems	TREND:	Declining
PRINCIPAL VULNERABILITY:	Scrub/tree growth	NEW ENTRY?:	No
OWNER TYPE:	Private	CONTACT:	Alison McQuaid 01483 252048
SITE NAME:	Motte and bailey castle in Pulborough Park, Pulbo	orough, Horsham	
DESIGNATION:	Scheduled Monument	LIST ENTRY NUMBER:	1017547
CONDITION:	Generally unsatisfactory with major localised problems	TREND:	Declining
PRINCIPAL VULNERABILITY:	Plant growth	NEW ENTRY?:	No
OWNER TYPE:	Commercial company	CONTACT:	Alison McQuaid 01483 252048
SITE NAME:	Bowl barrow 950m south west of Grey Friars Fa Hill, Storrington and Sullington, Horsham	rm: part of a disperse	ed round barrow cemetery on Kithurst
DESIGNATION:	Scheduled Monument	LIST ENTRY NUMBER:	1015711
CONDITION:	Generally unsatisfactory with major localised problems	TREND:	Declining
PRINCIPAL VULNERABILITY:	Scrub/tree growth	NEW ENTRY?:	No
OWNER TYPE:	Private	CONTACT:	Alison McQuaid 01483 252048
SITE NAME:	Greatham, Horsham (District), Parham, Horshan	1	
DESIGNATION:	Conservation Area, 2 LBs	NEW ENTRY?:	No
CONDITION:	Very bad	TREND:	Deteriorating
VULNERABILITY:	Medium	CONTACT:	Michael Scammell (LPA) 01730 814810

WORTHING



SITE NAME:	Holy Trinity Church, Shelley Road, Worthing
DESIGNATION:	Listed Place of Worship grade II
CONDITION:	Poor
PRIORITY CATEGORY:	C (C)
OWNER TYPE:	Religious organisation
LIST ENITRY NILIMBER	1393419

Large town church, brick with stone dressings. Designed by Henry Coe and Stephen Robinson and built 1882-88. At risk due to eroding high level brick and stonework to the tower and decaying timber shingling to spire. Included in current discussions as part of a wider review of churches in Worthing.

LIST ENTRY NUMBER: 1393419 Contact: Robert Williams 01483 252042

© Historic England

PRIORITY CATEGORIES

- A Immediate risk of further rapid deterioration or loss of fabric; no solution agreed.
- solution agreed.

 B Immediate risk of further rapid deterioration or loss of fabric; solution agreed but not yet implemented.
- C Slow decay; no solution agreed.
- D Slow decay; solution agreed but F not yet implemented.
 - Under repair or in fair to good repair, but no user identified; or under threat of vacancy with no obvious new user (applicable only to buildings capable of beneficial
- Repair scheme in progress and (where applicable) end use or user identified; or functionally redundant buildings with new use agreed but not yet implemented.

NOTE Last year's priority category is shown in brackets (otherwise, New Entry is noted).

ABBREVIATIONS

CA Conservation Area
Listed Building
LPA Local Planning Authority
NP National Park
RPG Registered Park and Garden
SM Scheduled Monument
UA Unitary Authority
WHS World Heritage Site



SITE NAME:	St Botolph's Church, Lansdowne Road, Worthing
DESIGNATION:	Listed Place of Worship grade II
CONDITION:	Poor
PRIORITY CATEGORY:	F (D)
OWNER TYPE:	Religious organisation
LIST ENTRY NUMBER:	1250436

Large suburban church mainly constructed between 1872 and 1879 and designed by Edmund E Scott of Brighton. At risk due to defects to shingles to spire, slating, rainwater goods and high level brick, flint and stonework. Historic England/Heritage Lottery Fund grant-aided repairs are due to be completed in 2016.

Contact: Robert Williams 01483 252042

© Historic England

WEST SUSSEX (OFF)



© Hazardous Project

SITE NAME:	Hazardous, Bracklesham Bay
DESIGNATION:	Protected Wreck Site
CONDITION:	Extensive significant problems
VULNERABILITY:	High
TREND:	Declining
PRIORITY CATEGORY:	E (E)
OWNER TYPE:	Government or agency

1000048

The remains of 1706 wreck of a British Third Rate ship of the line which was beached in Bracklesham Bay. Since the 2013/2014 winter storms which had a pronounced effect on the site the sand level has continued to drop; sand overburden that once covered much of the wreck has been significantly reduced and artefacts that were once stabilised are now exposed to attack from biological and chemical threats. Historic England have funded the team of affiliated volunteers working on the site to undertake a limited excavation of the site in 2016 to address the threat.

Contact: Alison James 01332 881663

WINDSOR AND MAIDENHEAD (UA)

LIST ENTRY NUMBER:



SITE NAME:	Noah's Boathouse, Stonehouse Lane (Off), Cookham
DESIGNATION:	Listed Building grade II*
CONDITION:	Poor
OCCUPANCY:	N/A
PRIORITY CATEGORY:	A (A)
OWNER TYPE:	Private
LIST ENTRY NUMBER:	1323741

1930, by Colin Lucas for his father. Constructed of monolithic reinforced concrete with a flat roof. An early and pioneering example of Modern Movement architecture by one of the major figures in the movement. The building floods regularly and is derelict. The roof is leaking and the concrete is spalling.

© Historic England

Contact: Andy White 01483 252047



© Martin Ashley Associates

SITE NAME:	Royal Mausoleum, The Home Park, Windsor
DESIGNATION:	Listed Building grade I, RPG grade I
CONDITION:	Fair
OCCUPANCY:	N/A
PRIORITY CATEGORY:	D (D)
OWNER TYPE:	Crown
LIST ENTRY NUMBER:	1117781

Mausoleum of Queen Victoria and Prince Albert, 1862-71. Damp problems are placing external and internal historic fabric at risk, including the internal paintings. The original rainwater drainage is inadequate and poorly designed. Environmental monitoring has been carried out since 2009, and temporary remedial works for rainwater disposal have been implemented. Monitoring reports received in July 2015 confirm that the building is drying out. Investigative trial holes were made in the concrete raft below the crypt and terrace and in the crypt walls in 2016. Monitoring continues.

Contact: Michael Turner 020 7973 3808

SITE NAME:	Beenham's Heath, Waltham St. Lawrence		
DESIGNATION:	Conservation Area, 8 LBs	NEW ENTRY?:	No
CONDITION:	At risk	TREND:	Improving
VULNERABILITY:	Unknown	CONTACT:	Gillian Butter (LPA) 01628 685687

PRIORITY CATEGORIES

- Immediate risk of further rapid deterioration or loss of fabric; no
- solution agreed. Immediate risk of further rapid deterioration or loss of fabric; solution agreed but not yet implemented.
- Slow decay; no solution agreed.
- Slow decay; solution agreed but F not yet implemented.
- Under repair or in fair to good repair, but no user identified; or under threat of vacancy with no obvious new user (applicable only to buildings capable of beneficial
- Repair scheme in progress and (where applicable) end use or user identified; or functionally redundant buildings with new use agreed but not yet implemented.

Last year's priority category is shown in brackets (otherwise. New Entry is noted).

ABBREVIATIONS

Conservation Area Listed Building Local Planning Authority National Park I PA ΝP Registered Park and Garden Scheduled Monument RPG Unitary Authority World Heritage Site

OWNER TYPE:

LIST ENTRY NUMBER:

WOKINGHAM (UA)



© Historic England

SITE NAME:	Ruins of St Bartholomews Church, Arborfield, Arborfield and Newland
DESIGNATION:	Scheduled Monument, 2 LBs
CONDITION:	Very bad
OCCUPANCY:	N/A
PRIORITY CATEGORY:	A (A)

1006975

Religious organisation

Old parish church, now a roofless ruin. Originally C13 in flint and stone, with substantial probable C18 brick rebuilding. One wall partially standing, with fragments of later brick segments. Very overgrown. Risk of further collapse. A project to see the ruins conserved, explained and maintained needs to be agreed and put into action.

Contact: Clare Charlesworth 01483 252041

and the same of

© Historic England

SITE NAME:	Former Infirmary Stables, Arborfield Garrison, Arborfield, Barkham
DESIGNATION:	Scheduled Monument
CONDITION:	Very bad
OCCUPANCY:	Vacant/not in use
PRIORITY CATEGORY:	A (A)
OWNER TYPE:	Government or agency

A specialised 'horse hospital' built 1911-12. The building is redundant by virtue of changes in army practices (reduced cavalry activity). A sustainable future needs to be found and repairs undertaken. Planning permission has been granted for the development of Arborfield Garrison and this will include a requirement to repair the stables. A condition survey has been carried out to help facilitate this.

LIST ENTRY NUMBER: 1006949 Contact: Clare Charlesworth 01483 252041

SITE NAME:	Ring ditch cropmark east of St Patrick's Avenue, Ch	arvil	
DESIGNATION:	Scheduled Monument	LIST ENTRY NUMBER:	1006965
CONDITION:	Extensive significant problems	TREND:	Declining
PRINCIPAL VULNERABILITY:	Arable ploughing	NEW ENTRY?:	No
OWNER TYPE:	Educational (state sector)	CONTACT:	Andy White 01483 252047
SITE NAME:	Cropmark complex south west of St Patrick's Aven	ue, Sonning	
DESIGNATION:	Scheduled Monument	LIST ENTRY NUMBER:	1006964
CONDITION:	Extensive significant problems	TREND:	Declining
PRINCIPAL VULNERABILITY:	Arable ploughing	NEW ENTRY?:	No
OWNER TYPE:	Educational (state sector)	CONTACT:	Andy White 01483 252047
SITE NAME:	Cropmark site east of Broadmoor Lane, Sonning		
DESIGNATION:	Scheduled Monument	LIST ENTRY NUMBER:	1006963
CONDITION:	Generally satisfactory but with significant localised problems	TREND:	Declining
PRINCIPAL VULNERABILITY:	Arable ploughing	NEW ENTRY?:	No
OWNER TYPE:	Educational (state sector)	CONTACT:	Andy White 01483 252047



© Historic England

SITE NAME:	Bearwood College, Arborfield and Newland / Barkham
DESIGNATION:	Registered Park and Garden grade II*, 5 LBs
CONDITION:	Extensive significant problems
VULNERABILITY:	High
TREND:	Declining
NEW ENTRY?:	No
OWNER TYPE:	Mixed, multiple owners
LIST ENTRY NUMBER:	1000414

This C19 landscape park and woodland surrounds a Victorian country house standing on formal terraces, with gardens by William Sawrey Gilpin and Pulham. The school which now occupies the house helped secure its future after World War I. The landscape park is now subdivided into a golf course, and a western portion has permission for the development of a football training facility. The production of a Conservation Management Plan is linked to the current development proposals, to provide guidance and resources to restore part of the historic gardens and woodland.

Contact: Kay Richardson 01483 252000

PRIORITY CATEGORIES

- Immediate risk of further rapid deterioration or loss of fabric; no
- solution agreed. Immediate risk of further rapid deterioration or loss of fabric; solution agreed but not yet implemented.
- Slow decay; no solution agreed.
- Slow decay; solution agreed but F not yet implemented.
- Under repair or in fair to good repair, but no user identified; or under threat of vacancy with no obvious new user (applicable only to buildings capable of beneficial
- Repair scheme in progress and (where applicable) end use or user identified; or functionally redundant buildings with new use agreed but not yet implemented.

Last year's priority category is shown in brackets (otherwise,

I PA ΝP New Entry is noted). RPG

ABBREVIATIONS Conservation Area Listed Building Local Planning Authority National Park Registered Park and Garden Scheduled Monument Unitary Authority World Heritage Site

This document is one in a series of publications produced as part of Historic England's national Heritage at Risk programme. More information about Heritage at Risk and other titles in the series can be found at HistoricEngland.org.uk/har

Heritage at Risk

Published October 2016

1 Waterhouse Square

138–142 Holborn

London EC1N 2ST

© Copyright Historic England 2016

Product code: 52041

