# Heritage at **Risk**




West Midlands Register 2015

# Contents

Heritage at Risk	111
The Register	VII
Content and criteria	VII
Criteria for inclusion on the Register	IX
Reducing the risks	XI
Key statistics	XIV
Publications and guidance	XV
Key to the entries	XVII
Entries on the Register by local planning authority	XIX
Herefordshire, County of (UA)	Ι
Shropshire (UA)	4
Staffordshire	28
East Staffordshire Lichfield Newcastle-under-Lyme Peak District (NP) South Staffordshire Stafford Staffordshire Moorlands Tamworth	28 30 31 32 32 33 34 36
Stoke-on-Trent, City of (UA)	37
Telford and Wrekin (UA)	40
Warwickshire	42
North Warwickshire Nuneaton and Bedworth Rugby Stratford-on-Avon Warwick West Midlands	42 44 45 47 51 54
Birmingham Coventry Dudley Sandwell Walsall Wolverhampton, City of <i>Worcestershire</i> Bromsgrove	54 58 61 63 64 65 67 67
Malvern Hills Redditch Worcester Wychavon Wyre Forest	69 72 72 73 77

Ш

# Heritage at Risk





West Midlands Summary 2015



or the first time, we've compared all sites on the Heritage at Risk Register – from domestic houses to hillforts – to help us better understand which types of site are most commonly at risk. There are things that make each region special, and once lost, will mean a sense of our region's character is lost too. Comparing the West Midlands to the national Register shows that 34.5% of all castles and 16.1% of all enclosures are in our region. There are 450 entries on the West Midlands 2015 Heritage at Risk Register, making up 8.2% of the national total of 5,478 entries. The Register provides an annual snapshot of historic sites known to be at risk from neglect, decay or inappropriate development. Our local HAR team, led by Sarah Lewis, continues to work with owners, funders and other stakeholders to find the right solutions for sites on the Register.

### Veryan Heal Planning Director, West Midlands



In 2014 the West Midlands followed national trends with an overall decrease in scheduled monuments and secular listed buildings on the Heritage at Risk Register but an increase in listed places of worship, registered

parks and gardens and conservation areas.

Analysis of the type of heritage which is most at risk in the West Midlands shows that the **castles** which punctuate the Marches on our border with Wales are particularly vulnerable. Like much of the archaeology and many of the buildings and structures on the Register, few castles are capable of economic use and some have been at risk for many years. Imaginative solutions as well as grant aid are needed to tackle their condition. We are exploring potential for a new charitable trust model working with volunteers to deliver repair and management of Marcher castles.

Our Heritage at Risk team develops and implements solutions for heritage at risk with funding from **Historic England grants**. Management Agreements help owners with the cost of achieving step-changes in the management of archaeology. We also fund condition assessments, options appraisals, feasibility studies and major repairs. Partnerships continue to be central to our strategy. Local authorities are key partners, we work with them to identify conservation areas at risk and now have an almost complete set of conservation area assessments. We continue to fund Partnership Schemes in Conservation Areas with a new scheme approved this year in Stoke Town. We are currently delivering training and advice to encourage local authorities to use their enforcement powers.

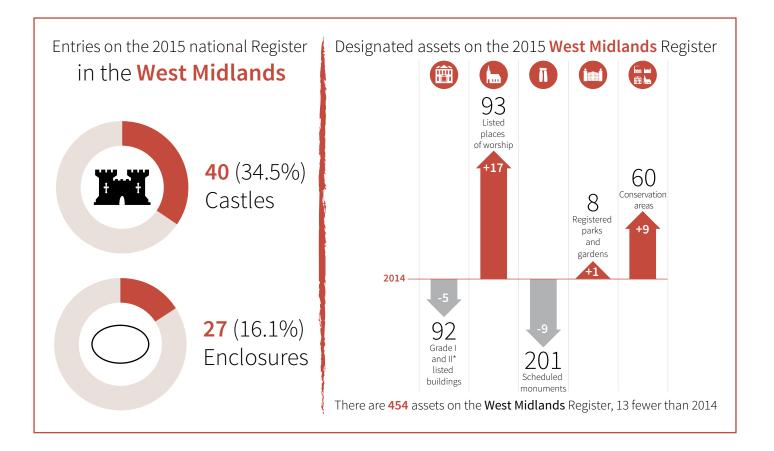
Partnerships with **other funders** such as The Prince's Regeneration Trust, the Heritage Lottery Fund, National Trust and Natural England have seen the development of numerous projects. These include a major scheme for the Wedgwood Institute in Burslem, a new use for the Master's House in Ledbury, the repair of the packhorse bridge at Todenham in Warwickshire and of lead mining remains in Shropshire.

93 of our 1,466 **listed places of worship** are at risk. The majority face repair costs of over £125k. To help tackle the challenge this presents for congregations, we continue to fund Support Officers in the Dioceses of Hereford, Worcester and Lichfield. The Support Officers help parishes manage their buildings, plan for the future and apply for grant aid from the main provider, the Heritage Lottery Fund, and the new Listed Places of Worship Roof Repair Fund.

### Sarah Lewis

Principal Adviser, Heritage at Risk

**Cover image:** After centuries of residential use this small, attractive, Queen Anne country house now lies neglected and falling into a state of significant disrepair. **Hales Hall near Cheadle, Staffordshire** was last used as a social club for the caravan site which occupies part of the grounds, but is now empty and at risk. The property, including former stables and outbuildings, is for sale and badly needs a new owner prepared to take on the challenge of repairing and finding a new use for it.



# The Conservatory Hilton Park, Hilton, Staffordshire





### Background and history

The conservatory is part of the surviving nucleus of the 18th century Hilton Park Estate. The hall and stables are now occupied by assorted businesses. Tracts of the surrounding land are given over to the M54 and M6 motorways and a service station. This garden building lies a short distance from

the hall and was built c 1825. Its plan is circular with a glazed hemispherical roof, with one half constructed in cast iron and the other in timber. The supporting walls are rendered masonry. The building was originally heated by an external furnace: heat was dissipated through underfloor ducts and the smoke discharged via a central stack disguised as a fluted column. The conservatory has not been used or maintained in any meaningful way for several decades. As a consequence of this neglect, it was practically at the point of collapse. Its state of disrepair was such that even conservative repair required the complete dismantling and rebuilding of what survived. The masonry walls, arches and central column remained in place but all of the cast iron components were dismantled and repaired off site.

### Is it at risk?

Following a successful grant application, Historic England awarded money for repairs. Work started on site in 2013 and was completed in March 2015. The conservatory was then removed from the Heritage at Risk Register.

### What's the current situation?

The Hilton Park Company who manages the estate on behalf of its owners intends to use the conservatory for corporate events and weddings. The cost of the project was over £375,000.

# Stoke Town Conservation Area

# Stoke-on-Trent, Staffordshire

### **Background and history**

This is a compact conservation area of mainly Edwardian or late Victorian commercial buildings. Municipal and industrial buildings, the church, and other key landmarks are still in place. Surviving historic fabric reflects the economic and social history of the last hundred years in Stoke Town. The historic significance of the town is high with the former Spode pottery works having an international reputation.

### Is it at risk?

The conservation area is at risk. Poor property maintenance and vacant upper floors are a result of low property values and a low-value trading environment. Some 72% of the buildings are 'at risk' or vulnerable.

### What's the current situation?

The City of Stoke on Trent Council and Historic England are jointly funding a Partnership Scheme (PSiCA) which



sets out to address this. Repairs will be focussed on buildings around the Spode Factory, the regeneration of which is critical to the improvement of the conservation area. Further 'gateway' locations and clusters of historic buildings have also been identified for funding in order to maximise the scheme's impact on regeneration and to act as exemplars to encourage future investment.

# **Historic England Angel Awards**

The Historic England Angel Awards were founded in 2011, co-funded by the Andrew Lloyd Webber Foundation. They celebrate local people's extraordinary efforts to save historic buildings and places. Over the past five years, the Angel Awards have showcased inspirational friends groups, communities, worshippers, owners and craftspeople.

From 2016, we'll be looking for projects that champion the historic environment in many ways. These could include:

- community action projects
- heritage research, survey or education projects
- heritage professionals
- lifetime achievements
- and of course, rescues of heritage sites

Shortlisted Angels will continue to be put to the vote in the ever-popular People's Favourite Award.

Look out for news at www.HistoricEngland.org.uk/ AngelAwards

# For more information contact:

Sarah Lewis, Historic England West Midlands The Axis, 10 Holliday Street, Birmingham, B1 1TG Telephone: 0121 625 6870 Email: west.midlands@HistoricEngland.org.uk Twitter: @HE\_WestMids For a different format of this document contact our customer services department on:

Telephone: 0370 333 0608 Textphone: 0800 015 0516 Email: customers@HistoricEngland.org.uk Product code: 52015

Find out what's at risk by searching or downloading the online Heritage at Risk Register at: HistoricEngland.org.uk/har

# THE REGISTER Content and criteria

# DESIGNATION Definition

All the historic environment matters but there are some elements which warrant extra protection through the planning system. These are included in the <u>National</u> <u>Heritage List for England</u> (NHLE), an online searchable database of designated assets. Since I 882, when the first Act protecting ancient monuments and archaeological remains was passed, government has been developing the designation system. Listing, which is applied to buildings, emerged from the post-Blitz 1940s Planning Acts. There are now nearly 400,000 designated assets on the NHLE including listed buildings, scheduled monuments, registered parks and gardens, registered battlefields and protected wreck sites.

Historic England, as the government's expert adviser, is responsible for making recommendations – but it is still the Secretary of State at the Department for Culture Media and Sport who makes the decisions on whether an asset is designated. Understanding and appreciation develop constantly, which makes keeping the designation base up-to-date a never-ending challenge.

While still responding to threat-driven cases, our approach is now more strategic, based around thematic and area-based projects. Recent developments have seen a greater striving for openness and transparency in the process of designating a site, and better communication of what makes something special.

Alongside the nationally designated assets found on the National Heritage List for England are locally designated assets. Best known are conservation areas, but local authorities can also create lists of locally valued assets. Most archaeological sites of significance are not scheduled, but rely on local identification and management for their protection.

# LISTED BUILDINGS

Listing is by far the most commonly encountered type of designation. A listed building (or structure) is one that has been designated as being of special architectural or historic interest. The older and rarer a building is, the more likely it is to be listed. Buildings less than 30 years old are listed only if they are of very high quality and under threat. Listing is mandatory: if special interest is believed to be present, then the Department for Culture Media and Sport has a duty to add the building to the List.

Listed buildings are graded I, II\* and II. Grade I buildings are of outstanding interest, and II\* are particularly

important buildings of more than special interest; together they amount to 8% of all listed buildings. The remaining 92% are of special interest and are listed grade II.

There are over 376,000 listed entries on the NHLE of buildings of special architectural or historic interest. Entries on the statutory list sometimes group together a number of separate buildings: a terrace will be counted as one entry, rather than as separate units. Entries on this Register reflect how buildings are grouped and recorded on the statutory list.

Structures can occasionally be dual designated (both listed as buildings and scheduled as monuments). In such cases, scheduling controls take precedence.

# SCHEDULED MONUMENTS

Scheduled monuments include single archaeological sites and complex archaeological landscapes. 19,850 examples have been designated because of their national importance. Scheduled monuments are not graded. They cover human activity from the prehistoric era, such as burial mounds, to 20th century military and industrial remains. For the millennia before written history, archaeology is the only testament to innumerable generations of people of whom there is no other record.

The later 20th century saw unprecedented changes to the landscape. As a result, some types of historic site that once were commonplace began to become rare. Those that survive often represent just small islands of what once characterised broad sweeps of our towns and countryside. Although protected by law, scheduled monuments are still at risk from a wide range of processes and intense pressures outside of the planning system. These include damage from cultivation, forestry and – often most seriously of all – wholly natural processes such as scrub growth, animal burrowing and coastal erosion. Scheduling is discretionary, and many archaeological sites of potential importance are not designated. Instead, they are managed through the planning system and other regimes.

# REGISTERED PARKS AND GARDENS

There are 1,635 designed landscapes on the current Historic England Register of Historic Parks and Gardens of Special Historic Interest. These registered landscapes are graded I, II\* or II, and include private gardens, public parks and cemeteries, rural parkland and other green spaces. They are valued for their design and cultural importance, and are distinct from natural heritage designations.

Inclusion on the Historic England Register of Historic Parks and Gardens brings no statutory controls, but there is a clear presumption in favour of upholding their significance in government planning guidance, so they do gain protection. Local authorities are required to consult Historic England on applications affecting sites registered as grade I or II\*, and the Gardens Trust on sites of all grades. The setting of other designated heritage assets can also protect registered landscapes.

# **REGISTERED BATTLEFIELDS**

Historic England's Register of Historic Battlefields was set up in 1995, and is our youngest category of designation. Its aim is to protect and promote those sites where history was made through military engagement which can be securely identified on the ground. They range from the Battle of Maldon (991) to Sedgemoor (1685): almost half date from the period of the civil wars in the mid-17th century. These special places, where thousands were often killed, deserve our recognition and respect. Recently, additions have been made to the Register of Historic Battlefields for the first time since its creation. There are now 46 registered battlefields.

Protection is needed to prevent encroachment through inappropriate development, or insensitive (and damaging) metal detecting, which can permanently alter the archaeological record. As with registered parks and gardens, there is a clear presumption in favour of protecting registered battlefields in government planning policy.

# PROTECTED WRECK SITES

England's 49 protected wreck sites represent a tiny proportion of the 33,000 or so pre-1945 wrecks and recorded casualties that are known to lie in the territorial waters. Wreck sites can be of importance for different reasons: the distinctive design or construction of a ship, the story it can tell about its past, its association with notable people or events and its cargo. The Protection of Wrecks Act 1973 empowers the appropriate Secretary of State to designate a restricted area around a vessel to protect it or its contents from unauthorised interference, and Historic England administers the attendant licensing scheme for divers seeking access.

# CONSERVATION AREAS

Conservation areas are designated by local authorities and are areas of particular architectural or historic interest, the character or appearance of which it is desirable to preserve or enhance. For almost 50 years, ever since the 1967 Civic Amenities Act, conservation areas have proved a highly effective mechanism for managing change on an area-wide basis. There are currently 9,853 conservation areas in England including town and city centres, suburbs, industrial areas, rural landscapes, cemeteries and residential areas. They form the historic backcloth to national and local life and are a crucial component of local identity.

# Criteria for inclusion on the Register

### **RISK ASSESSMENTS**

Heritage assets included on the Register are risk assessed according to the nature of the site rather than the type of designation. Building or structure assessments are used for secular listed buildings and structural scheduled monuments, typically masonry remains. Archaeology assessments are used for scheduled earthworks and below-ground remains. Thus a scheduled monument may appear on the Register in either or both the building and structure and the archaeology sections depending upon what puts it at risk. Listed buildings that are in use as places of worship are assessed using the places of worship assessment. Registered parks and gardens, conservation areas, battlefields and protected wreck sites have their own assessments because they each have their own particular characteristics and factors that may put them at risk.

# **BUILDINGS AND STRUCTURES**

To be considered for inclusion on the Register, buildings or structures must be:

- designated and included on the National Heritage List for England
- a grade I or II\* listed building
- a grade II listed building in London
- a structural scheduled monument with upstanding remains
- in secular (non-worship) use

Buildings or structures are assessed on the basis of condition and, where applicable, occupancy (or use) reflecting the fact that a building which is occupied is generally less vulnerable than one that is not.

Occupancy (or use) is assessed as 'vacant', 'part occupied', 'occupied', 'not applicable', or occasionally, 'unknown'. Many structures fall into the 'not applicable' category for example: ruins, walls, gates, headstones or boundary stones.

Condition is assessed as 'very bad', 'poor', 'fair' or 'good'. The condition of buildings or structures on the Register is typically very bad or poor, but can be fair or, very occasionally, good. This reflects the fact that some buildings or structures are vulnerable because they are empty, underused or face redundancy without a new use to secure their future. Assessing vulnerability in the case of buildings in fair condition necessarily involves judgement and discretion. A few buildings remain on the Register in good condition, having been repaired or mothballed, but still awaiting a new use or occupancy.

Buildings or structures are removed from the Register when they are fully repaired/consolidated, and their future secured either through occupation and use, or through the adoption of appropriate management.

# PLACES OF WORSHIP

To be considered for inclusion on the Register places of worship must be designated and listed grade I, II\* or II on the National Heritage List for England, and be used as a public place of worship at least six times a year.

Places of worship are assessed on the basis of condition only. If a place of worship is in very bad or poor condition it is added to the Register. This includes places of worship which are generally in fair or good condition but have major problems with one key element, like the tower.

Historic England has visited and assessed listed places of worship considered to be in poor or very bad condition according to local assessments. Those that are identified as at risk are included on the Register.

Once on the Register, places of worship can move through the condition categories (e.g. from very bad to poor, to fair, even good) as repairs are implemented and the condition improves, until they are fully repaired and can be removed from the Register. This means that there are some places of worship in good condition on the Register but with outstanding issues still to be resolved at the time when they were assessed.

# ARCHAEOLOGY

To be considered for inclusion on the Register archaeological sites must be designated as scheduled monuments and included on the National Heritage List for England. Archaeology assessments cover scheduled earthworks and buried archaeology. The risk assessment is based on their condition and vulnerability, the trend in their condition, and their likely future vulnerability. A site's condition is expressed in terms of the scale and severity of adverse effects on it ranging from 'extensive significant problems', to 'minor localised problems'.

Archaeological entries are removed from the Register once sufficient progress has been made to address the identified issues, and a significant reduction in the level of risk has been demonstrated.

# PARKS AND GARDENS

To be considered for inclusion on the Register parks and gardens must be designated as grade I, II\* or grade II and included on the National Heritage List for England. Parks and gardens are assessed in terms of condition and vulnerability. Steps being taken by owners to address problems are also taken into consideration.

Parks and gardens assessed as being at risk are typically affected by development and neglect. They have frequently been altered by development or are faced with major change. The original function of these landscapes has often changed and divided ownership leads to the loss of their cohesive historic design.

Park and garden entries are removed from the Register once steps have been taken to address issues and positive progress is being made.

# BATTLEFIELDS

To be considered for inclusion on the Register battlefields must be designated and included on the National Heritage List for England. Battlefields deemed to be at risk of loss of cultural significance are included on the Register.

The principal risks and threats are:

- development pressure e.g. encroachment of buildings
- pressures of particular use within the site e.g. arable cultivation
- damage e.g. unregulated metal detecting

Battlefields are removed from the Register either when damaging activities cease, are managed, or when threats recede due to effective planning.

# WRECK SITES

To be considered for inclusion on the Register wrecks must be designated and included on the National Heritage List for England. Wreck sites are assessed based on their current condition, vulnerability and the way they are being managed.

Wrecks are vulnerable to both environmental and human impacts. Risks that contribute to inclusion on the Register range from unauthorised access to erosion and fishing damage.

The monitoring process ensures that the significance of the site is identified and maintained. In spite of the inherent difficulties in caring for this type of site, careful management must be maintained.

Wrecks are removed from the Register once an appropriate management and monitoring regime is operational.

# **CONSERVATION AREAS**

Historic England has asked every local authority in England to complete (and update as appropriate) a survey of its conservation areas, highlighting current condition, threats and trends. Conservation areas that are deteriorating, or are in very bad or poor condition and not expected to change significantly in the next three years, are defined as being at risk.

The approach taken to assess conservation areas at risk has been refined since the first survey in 2008/2009. The information provides a detailed assessment of each conservation area. An overall category for condition, vulnerability and trend is included for each conservation area on this Register. Conservation areas identified as at risk in 2009, but not reassessed since using the revised methodology, are included on the Register but with limited information.

Conservation areas are removed from the Register once plans have been put in place to address the issues that led to the conservation area being at risk, and once positive progress is being made.

# Reducing the risks

One of the primary aims of the Historic England Corporate Plan 2015-2018 is reducing the risk to heritage assets. In order to achieve this aim we are working to:

- better understand the nature and extent of risk
- encourage others to save and re-use heritage at risk
- build the capacity of the sector to deliver solutions for heritage at risk
- provide advice and grants to help remove heritage from the Register

Dedicated Heritage at Risk teams in our nine regional offices are tasked with achieving this aim.

Whilst each type of heritage asset and individual site will require its own approach and solution, there are some general approaches that are relevant to all 'at risk' assets. Finding solutions for heritage at risk requires working in close partnership with owners, local planning authorities and a wide variety of other organisations. The provision of clear advice is essential to further understanding of heritage at risk.

Maintenance and occupation or use (where appropriate) are essential in preventing heritage from becoming at risk. Maintenance of assets already at risk can prevent them from decaying further. Without maintenance, the cost of repair and consolidation escalates, the challenge for owners and occupiers increases, and the scope for affordable solutions declines.

The Heritage at Risk Register helps us understand what factors lead to heritage assets becoming at risk, what action is most likely to influence their condition and where resources can be focused to best effect. Historic Environment Records and local heritage at risk registers, maintained by local authorities, are additional repositories of information on local historic assets. They underpin the work of local authority historic environment services and can help improve the protection, conservation and management of heritage assets.

Historic England provides a wide range of published guidance on reducing the risks, including: finding partners, funding, new uses for heritage assets, and enforcing urgent works and repairs. These are available to download from our website,

www.historicengland.org.uk. Key publications and guidance are listed on pages XV-XVI.

# **BUILDINGS AND STRUCTURES**

Our nine regional teams can help existing and potential owners, developers and local authorities with the assessment of risk and the identification of appropriate programmes of repair. They can advise on the benefits of additional survey and assessment, help with feasibility studies and with brokering solutions. In particularly difficult cases, they can draw on the additional expertise of our national advisers specialising in structural engineering, quantity surveying, development economics, enforcement and planning law. Historic England can help with access to funding as we work closely with grant providers including the Heritage Lottery Fund and Natural England. We have two principal grant streams ourselves: Repair Grants for Heritage at Risk for all asset types and Section 17 Management Agreements which are smaller grants for scheduled monuments. More information on funding can be found on the <u>Historic England</u> website.

We know how useful our own Register is in managing risk, prioritising action and engaging partners. We are therefore working with Civic Voice and voluntary groups to enable the compilation of local heritage at risk registers. We are also working with local authorities to encourage them to develop strategies for tackling buildings in poor condition. These strategies should include the use of enforcement powers; 'Stopping the Rot' is our published guidance on this. Our Heritage at Risk Solicitor can provide training and support for local authorities considering enforcement action. In certain circumstances we can also provide grant aid to underwrite the cost of serving Urgent Works and Repairs Notices.

Building preservation trusts (BPTs) offer a tried and tested way of saving buildings at risk. We have close links with the <u>Architectural Heritage Fund</u> and fund their regional support officers to work across the country. They help BPTs and other not-for-profit organisations to access funding, carry out feasibility studies and develop solutions for buildings at risk. The <u>United Kingdom Association of Preservation Trusts</u> also provides information about support officers and BPTs. Guidance and case studies are available on the <u>Historic England</u> website.

# PLACES OF WORSHIP

Regular maintenance helps to keep all buildings in good condition but those suffering major problems need repairs to minimise the risks to both the structure and the contents. Keeping drains and gutters clear so that water is taken away from the building efficiently is the most important thing congregations can do as this stops small problems developing into unnecessary crises. The overflowing gutter soon soaks the wall beneath, rots the roof timbers behind it and makes the whole building vulnerable.

In some areas congregations group together to engage reputable contractors at competitive rates to clear gutters and rainwater goods. Such cooperation enables them to get good quality work carried out at reasonable prices by firms that understand historic buildings. The Maintenance Cooperatives project run by the Society for the Protection of Ancient Buildings will further help to connect, inform and empower those people who look after places of worship.

The Heritage Lottery Fund runs the <u>Grants for Places</u> of <u>Worship</u> scheme. The main focus of the scheme is fabric repairs but it also provides funds for modest changes to enhance community use of the building. Historic England's architects and surveyors, based in our regional Heritage at Risk teams, provide technical advice to the Heritage Lottery Fund on fabric repairs to ensure appropriate conservation standards are met.

The Government's Listed Places of Worship scheme, enabling the reclaiming of VAT on eligible repairs, maintenance and authorised alterations, is available to all listed places of worship, whether they have obtained grants or are funding work themselves. Local and national charities also offer grants. The Government's Listed Places of Worship Roof Repair Fund offers grants to help make listed places of worship weathertight, safe and open for use.

Historic England supports congregations wanting to keep their places of worship in use and recognises the need for appropriate new facilities such as kitchens and toilets that are sensitive to the building's special character. <u>New Work in Historic Places of Worship</u> helps congregations understand how changes can be achieved.

A network of support officers, employed locally but part funded by Historic England, offers direct advice and encouragement to congregations. Projects to effect repairs and develop necessary new facilities for both the community and visitors are breathing a new lease of life into these treasured parts of our heritage.

# ARCHAEOLOGY

The excellent progress which is being made with reducing the number of scheduled monuments on the Register continues to demonstrate the value which owners and land managers are placing upon the positive management of archaeological sites.

The large majority of the 19,832 scheduled monuments in England are on land classified as agricultural. Effective information sharing with Natural England and Defra is therefore of great importance for prioritising management action and for targeting agrienvironment grant schemes to best effect. This is especially important under the New Environmental Land Management Scheme (NELMS) which commenced in 2015. Natural England shared our corporate target of removing 25% of the scheduled monuments on the 2010 Register by 2015, which was achieved with 35% being removed. We also continue to work closely with the Heritage Lottery Fund to identify the nationally important monuments deserving of grant-aid for enhanced conservation, presentation and access projects.

Loss and damage as a consequence of arable cultivation remains the greatest source of risk to scheduled monuments on the Register. The Conservation of Scheduled Monuments in Cultivation (COSMIC) project will provide updated risk assessments for all sites affected by arable cultivation on the Register. It provides bespoke prescriptions for reducing the risks from cultivation damage. In some cases, the COSMIC mitigation recommendations have already been acted upon by our local teams, resulting in over 130 entries being removed from the 2014 Register.

Analysis of entries on the Register shows that prehistoric barrows are one of the most 'at risk' types of archaeological site on the Register. Unmanaged woodland, tree, scrub and bracken growth remains one of the most widespread causes of long-term damage to both urban and rural archaeological sites - even if the effects are not as visible or as immediately destructive as other processes. In most cases simple, low cost but regular maintenance is the key. The delivery of this will always be reliant upon the help and goodwill of landowners.

# PARKS AND GARDENS

Although a statutory list, the Register of Historic Parks and Gardens of Special Historic Interest in England in itself brings no additional statutory powers, instead it is used in the development control process to provide a valuable tool for the protection of the sites it includes. The Government's National Planning Policy Framework (NPPF) stresses the desirability of sustaining and enhancing the significance of all heritage assets and finding viable uses consistent with their conservation.

The NPPF states that great weight must be given to the conservation of sites included on the Register of Historic Parks and Gardens of Special Historic Interest and that substantial harm or loss of such features can only be justified in exceptional cases.

A great many historic parks and gardens are either privately owned or held in trust. In addition, local authorities are responsible for nearly all the public parks and cemeteries in our towns and cities. Registered parks and gardens are typically large, complex heritage assets, many of them in multiple ownership. It can take years to identify and implement proposals to improve their condition and trajectory. To help reduce the risks, Historic England encourages and works with owners to develop conservation management strategies. Landscape architects working in our Heritage at Risk teams can help tailor conservation management plans and funding packages for individual landscape features or whole sites. We work with partners, such as Natural England and the Heritage Lottery Fund, to help source funding to secure sustainable futures for parks and gardens at risk.

# BATTLEFIELDS

As with registered parks and gardens, the Register of Historic Battlefields brings no additional statutory controls to registered battlefields, but the National Planning Policy Framework makes it clear that registered battlefields are of equal significance to scheduled monuments, buildings listed grade I and II\*, registered parks and gardens and protected wreck sites. Therefore, the positive conservation and management of registered battlefields is a core element of current heritage legislation.

Historic England continues to work with owners to develop management plans for registered battlefields and, in appropriate cases, contribute towards the cost of management plans. We work to develop positive landscape strategies with owners and partners such as Defra through Environmental Stewardship schemes. In some circumstances, we may encourage the conversion from arable to pasture of especially sensitive locations to protect battlefield archaeology from the effects of ploughing and as part of a wider drive to prevent unauthorised or damaging metal detecting.

Historic England also continues to encourage greater access to battlefields and the improvement of their amenity value and visitors' understanding of the impact these dramatic historic events had on our development as a nation.

Local authorities can also invite comments from the Battlefields Trust on planning applications affecting the setting of registered battlefield sites.

# WRECK SITES

At the strategic level, the major sources of risk to protected wreck sites have been identified. In terms of high priority sites, practical requirements have also been implemented through conservation management plans and appropriate intervention.

Risks to protected historic wreck sites can often be reduced through education, provision of marker buoys, or planning policies that take full account of their national importance. However, some sites require significant resources to stabilise their condition or to carry out detailed archaeological assessments of their conservation requirements. Although Historic England has statutory power to allocate funds to promote the preservation and maintenance of protected wreck sites, its financial resources can solve only a small proportion of the problems. In spite of the inherent difficulties with caring for this type of site, careful management must be maintained if we are to avoid the loss of wreck sites. It is therefore close cooperation between the owners of protected wreck sites (where known), authorised divers and all organisations charged with care for the marine and coastal environment, that will make the real difference to their long term survival.

Practical advice on the management of historic wreck sites, whether at the coast edge or under water, is available from <u>Historic England</u>.

# CONSERVATION AREAS

The reasons conservation areas become at risk are difficult to address as they can cover large areas of land; they include streets, spaces, archaeology and trees as well as buildings and structures and therefore involve many different owners and approaches to management. Looking after conservation areas is a responsibility shared by those of us who live, work or do business in them as well as those of us whose job it is to manage them or make decisions about their future.

Local authorities complete the Conservation Areas Survey, providing us with an understanding of what is particularly affecting the character and appearance of conservation areas, what is working well or what is putting them at risk. Strong planning policies, guidance and a clear management strategy for individual conservation areas, backed up by effective enforcement, are all critical in managing change in these areas. Local authorities across the country continue to see their resources reduced, and this is making their task more difficult to deliver. Armed with the information provided by conservation area surveys, we, local authorities and other partners will have the evidence to direct resources much more accurately towards those conservation areas at greatest risk.

There are opportunities for members of the local community to get involved with protecting and enhancing their conservation area, either individually or through groups. Some local groups have helped to prepare character appraisals and management plans for conservation areas whilst others have carried out their own assessments to identify management issues.

# Key statistics

# BUILDINGS AND STRUCTURES

- Nationally, 3.9% of grade I and II\* listed buildings (excluding places of worship) are on the Register. In the West Midlands the percentage is 4.7% (92 listed secular buildings).
- 14 building or structure entries have been removed from the 2014 West Midlands Register because their futures have been secured, and 7 have been added.
- 59.3% of buildings or structures (112) on the West Midlands baseline 1999 Register have been removed because their futures have been secured, compared with the national figure of 60.8%.

# PLACES OF WORSHIP

- Nationally, 6.3% of listed places of worship are on the Register. In the West Midlands, 6.3% (93) are on the Register.
- 6 places of worship have been removed from the West Midlands Register following repair work, and 23 have been added.

# ARCHAEOLOGY

- 2,701 (13.6%) of England's 19,850 scheduled monuments are on the Register. 201 (14.2%) of the 1,416 scheduled monuments in the West Midlands are on the Register.
- 16 archaeology entries have been removed from the 2014 West Midlands Register for positive reasons, and 11 have been added.
- 45.4% of archaeology entries (118) on the West Midlands baseline 2009 Register have been removed for positive reasons, compared with the national figure of 38.6%.

 Nationally, damage from arable cultivation is the greatest cause of risk affecting 39% of archaeological entries on the Register. In the West Midlands the proportion is 35%.

# PARKS AND GARDENS

- 94 (5.8%) of England's 1,633 registered parks and gardens are on the Register. Of the 152 registered parks and gardens in the West Midlands, 8 (5.3%) are on the Register.
- I park and garden entry has been added to the 2015 West Midlands Register.

# BATTLEFIELDS

• Of the 46 registered battlefields in England, 6 (13.0%) are on the Register. Of the 6 registered battlefields in the West Midlands, none are on the Register.

# WRECK SITES

• There are 49 protected wreck sites around England's coast, 4 of which are at risk. There are no protected wreck sites in the West Midlands.

# CONSERVATION AREAS

- 8,298 of England's 9,853 conservation areas have been surveyed by local authorities and 505 (6.1%) are on the Register. Of the 796 conservation areas in the West Midlands, 738 have been surveyed and 60 (8.1%) are on the Register.
- 2 conservation areas have been removed from the 2014 West Midlands Register for positive reasons and 13 have been added.

# HISTORIC ENGLAND FUNDING

• £966,000 in grant was spent on 19 entries on the West Midlands Register during 2014/15.

Risk assessments of heritage assets are based on the nature of the site. Buildings and structures include listed buildings (excluding listed places of worship) and structural scheduled monuments; archaeology assessments cover earthworks and buried archaeology.

# Publications and guidance

Historic England has produced the following publications relating to heritage at risk, including:

Assessment of Heritage at Risk from Environmental Threat: Key Message (2013)

Buildings at Risk: a New Strategy (1998)

Caring for Places of Worship 2010 (2010) - a report on the condition of England's listed places of worship and the needs of the congregations

COSMIC 3 – Grappling with a 140-Year-Old Conservation Problem (2014) – Historic England Research News 21, available online

Counting our Heritage: a Heritage at Risk Survey for High Peak Staffordshire Moorlands by Community Volunteers (2013)

Historic England's Heritage at Risk National Strategy (2011-2015) (2012)

Heritage at Risk 2010 – report (2010)

Heritage at Risk: Conservation Areas (2009)

Heritage at Risk 2015 – national summary leaflet and regional summary leaflets for: East Midlands, East of England, London, North East, North West, South East, South West, West Midlands, and Yorkshire

Heritage at Risk Register 2015 – detailed listings for: East Midlands, East of England, London, North East, North West, South East, South West, West Midlands, and Yorkshire can be downloaded from our website or viewed on an interactive database: www.HistoricEngland.org.uk/risk

Monuments at Risk (2008) – summary of scheduled monuments at risk for: East Midlands, East of England, London, North East, North West, South East, South West, West Midlands, and Yorkshire

The Monuments at Risk initiative 2003-08 (2010)

Protected Wreck Sites at Risk: A Risk Management Handbook (2007)

Saving London: 20 Years of Heritage at Risk in the Capital (2010)

Stopping the Rot: A Guide to Enforcement Action to Save Historic Buildings (2011)

Vacant Historic Buildings: An Owner's Guide to Temporary Uses, Maintenance and Mothballing (2011)

### HERITAGE AT RISK ON THE WEB

To find out more about the Heritage at Risk programme visit

http://www.HistoricEngland.org.uk/risk where you will find an interactive database providing detailed information on all heritage sites at risk nationally. Details of all nationally designated historic places in England are available in one place on the National Heritage List for England online database: http://list.HistoricEngland.org.uk .

Further information about the different classes of designated heritage assets, including listed buildings, scheduled monuments, registered parks and gardens, registered battlefields and protected wreck sites can be viewed at the same address: http://list.HistoricEngland.org.uk.

# CONSERVATION POLICIES AND GUIDANCE

The following publications are among the numerous guidance documents available on our website: <u>http://www.historicengland.org.uk/publications</u>

Caring for Historic Graveyard and Cemetery Monuments (2011)

Caring for Our Shipwreck Heritage: Guidelines on the First Aid Treatment and Conservation Management of Finds Recovered from Designated Wreck Sites Resulting from Licensed Investigations (2012)

Caring for Places of Worship (2010) – a practical booklet for everyone involved in caring for England's listed places of worship

Constructive Conservation in Practice (2008)

Constructive Conservation: Sustainable Growth for Historic Places (2013)

Conservation Principles, Policies and Guidance for the Sustainable Management of the Historic Environment (2008)

The Conservation, Repair and Management of War Memorials (2014)

Creativity and Care: New Works in English Cathedrals (2009)

The Disposal of Historic Buildings: Guidance Note for Government Departments and Non Departmental Public Bodies (2010)

Enabling Development and the Conservation of Significant Places (2008)

Farming the Historic Landscape: Caring for Archaeological Sites on Arable Land (2004) Farming the Historic Landscape: Caring for Archaeological Sites in Grassland (2004)

Guidance notes and application forms for grants to local authorities:

- Grants to Local Authorities to Underwrite Urgent Works Notices (1998)
- Acquisition Grants to Local Authorities to Underwrite Repairs Notices (1998)
- Repair Grants for Heritage at Risk (2015)

Heritage Crime Prevention: A guide for Owners, Tenants and Managers of Heritage Assets (2013)

Heritage Crime Risk: Quick Assessment Tool (2013)

Heritage Works: the use of Historic Buildings in Regeneration (2013)

Managing Local Authority Heritage Assets: Some Guiding Principles for Decision Makers (2003)

New Uses for Former Places of Worship (2010)

New Work in Historic Places of Worship (2012)

Options for the Disposal of Redundant Churches and Other Places of Worship (2010)

Paradise Preserved: An Introduction to the Assessment, Evaluation, Conservation and Management of Historic Cemeteries (2007)

Pillars of the Community: the transfer of local authority heritage assets (2014)

Practical Building Conservation – revised ten-part series: Glass & Glazing; Metals, Mortars, Renders & Plasters; Stone; Timber; Building Environment; Concrete; Conservation Basics; Earth, Brick & Terracotta; Roofing (2012–2014)

Scheduled Monument Consent: A Guide for Owners and Occupiers (2009)

Shared Interest: Celebrating Investment in the Historic Environment (2006)

Theft of Metal from Church Buildings (2011)

Understanding Place: Conservation Area Designation, Appraisal and Management (2011)

Valuing Places: Good Practice in Conservation Areas (2011)

# Key to the entries

This Register includes the following risk assessment types

- Building or structure (grade I and II\* listed buildings and structural scheduled monuments)
- Place of worship (grade I, II\* and II listed buildings)
- Archaeology (scheduled monuments – earthworks and buried archaeology)
- Park and garden
   (Registered parks and gardens)
- Conservation area
   (Conservation areas)

# ORDER

Entries are grouped and ordered alphabetically, first by County (dark grey bands) or Unitary Authority (light grey bands), and then by Local Planning Authority (National Park/Unitary Authority/District or Borough).

A blank band denotes the end of a county and the beginning of a unitary authority.

Sites that straddle more than one local planning authority are included under the lead authority.

Within each planning authority, entries are grouped by risk assessment type in the following order:

- Buildings or structures
- Places of worship
- Archaeology
- Parks and gardens
- Conservation areas

Within each risk assessment type, entries are ordered alphabetically by parish, locality and street/site name (except for conservation areas which are ordered by site name only).

# DESIGNATION

The principal designation is noted for each entry and includes:

- Listed Building (LB) grade I or II\*
- Listed Place of Worship grade I, II\* or II
- Scheduled Monument (SM)
- Registered Park and Garden (RPG) grade I, II\* or II
- Conservation Area (CA)

Other designations that apply to the designated site, including location within a World Heritage Site (WHS), are also noted.

If an entry is dual designated (both listed and scheduled), 'and' rather than a comma is used (eg 'Scheduled Monument and Listed Building grade I'). If a scheduled monument entry is dual designated with a number of listed buildings, each is separated by a semicolon.

The National Heritage List Entry Number is included for all entries (except conservation areas). If a site is dual designated, all relevant List Entry Numbers are noted.

# CONDITION

For buildings (including places of worship), condition is graded as: 'very bad', 'poor', 'fair' and 'good'.

For sites that cover areas (scheduled monuments (archaeology assessments) and parks and gardens) one overall condition category is recorded. The category may relate only to the part of the site or monument that is at risk and not the whole site:

- extensive significant problems
- generally unsatisfactory with major localised problems
- generally satisfactory but with significant localised problems
- generally satisfactory but with minor localised problems
- optimal
- unknown (noted for a number of scheduled monuments that are below-ground and where their condition cannot be established).

For conservation areas, condition is categorised as: 'very bad', 'poor', 'fair' and 'optimal'.

If a site has suffered from heritage crime it is noted in the summary. Heritage crime is defined as any offence which harms the heritage asset or its setting and includes arson, graffiti, lead theft and vandalism.

# OCCUPANCY/USE

For buildings (excluding places of worship) that can be occupied or have a use, the main vulnerability is vacancy or under-use. Occupancy (or use) is noted as follows:

- vacant
- part occupied
- occupied
- unknown
- not applicable

# VULNERABILITY

Principal vulnerability is noted for archaeology assessments and may relate only to the part of the site that is at risk, and include:

- animal burrowing
- arable ploughing
- coastal erosion
- collapse
- deterioration in need of management
- scrub/tree growth
- visitor erosion

For parks and gardens and conservation areas, vulnerability is noted as high, medium or low.

# PRIORITY CATEGORY

Priority for action is assessed on a scale of A to F, where 'A' is the highest priority for a site which is deteriorating rapidly with no solution to secure its future, and 'F' is the lowest priority.

For buildings and structures and places of worship the following priority categories are used as an indication of trend and as a means of prioritising action:

- A Immediate risk of further rapid deterioration or loss of fabric; no solution agreed
- B Immediate risk of further rapid deterioration or loss of fabric; solution agreed but not yet implemented
- C Slow decay; no solution agreed
- D Slow decay; solution agreed but not yet implemented
- E Under repair or in fair to good repair, but no user identified; or under threat of vacancy with no obvious new user (applicable only to buildings capable of beneficial use)
- F Repair scheme in progress and (where applicable) end use or user identified; or functionally redundant buildings with new use agreed but not yet implemented.

2014 priority categories are given in brackets, otherwise 'New entry' is noted.

'New entry – re-assessed' indicates an existing site on the Register that has been re-assessed using a different risk assessment methodology and is included on this year's Register under the new assessment type.

# TREND

Trend for archaeology entries and parks and gardens may relate only to the part of the site that is at risk and is categorised as:

- declining
- stable
- improving
- unknown

For conservation areas trend is categorised as:

- deteriorating
- deteriorating significantly
- no significant change
- improving
- improving significantly
- unknown

# OWNERSHIP

A principal ownership category is given for each entry, and if sites are in divided ownership, a 'multiple' ownership category is noted.

# CONTACT

This is the member of the Historic England local team who acts as a first point of contact for the case, and to whom enquiries should be addressed.

For conservation areas, the contact is the conservation/planning officer at the relevant local planning authority (indicated by 'LPA').

We are not in any sense agents for the owners of the sites included, but we will endeavour to put people in touch with them where appropriate.

- CA Conservation Area
- HE Historic England
- HLF Heritage Lottery Fund
- LB Listed Building
- LPA Local Planning Authority
- NP National Park
- RPG Registered Park and Garden
- SM Scheduled Monument
- UA Unitary Authority
- WHS World Heritage Site

# Entries on the Register by local planning authority

Local planning authority	Building and structure entries	Place of worship entries	Archaeology entries	Park and garden entries	Battlefield entries	Wreck site entries	Conservation area entries
HEREFORDSHIRE, COUNTY	OF (UA)	1		•			
Herefordshire, County of (UA)	20	25	23	I	0	0	3
SHROPSHIRE (UA)							
Shropshire (UA)	26	13	44	0	0	0	2
STAFFORDSHIRE		-		-			
Cannock Chase	0	0	0	0	0	0	0
East Staffordshire	2	0	5	0	0	0	2
Lichfield	2	0	5	0	0	0	1
Newcastle-under-Lyme	3	0	I	0	0	0	I
Peak District (NP)	I	0	2	0	0	0	0
South Staffordshire	I	0	4	0	0	0	I
Stafford	3	0	2	0	0	0	3
Staffordshire Moorlands	6	1	2	0	0	0	3
Tamworth	2	0		0	0	0	
STOKE-ON-TRENT, CITY O	1		-	-		-	1 -
Stoke-on-Trent, City of (UA)	7	4	0	0	0	0	5
TELFORD AND WREKIN (U	A)	l					
Telford and Wrekin (UA)	2	3	8	0	0	0	0
WARWICKSHIRE						-	-
North Warwickshire	8	0	6	0	0	0	0
Nuneaton and Bedworth	2	0	0	0	0	0	
Rugby	0		9		0	0	
Stratford-on-Avon	5	6	14	0	0	0	
Warwick	3	2	9	2	0	0	
WEST MIDLANDS				_		-	
Birmingham	10	6		0	0	0	8
Coventry	9		2	0	0	0	
Dudley	,	6	2	0	0	0	
Sandwell	2	0	2	0	0	0	
Solihull	0	0	0	0	0	0	
Walsall		2	0	0	0	0	
Walsall / Sandwell <sup>†</sup>	0	0	0	1	0	0	
Wolverhampton, City of		4	0	0		0	
WORCESTERSHIRE	I	<u> </u>	0	0	0	0	/
Bromsgrove	2	3	2	I	0	0	1
Malvern Hills	2		4		0	0	
Redditch	0		4	0		0	
Worcester	2			0		0	
Wychavon	6	9	8	U	0	0	
Wyre Forest	2						
vvyre Forest	2	0	0	0	0	0	
TOTAL	131	93	158	8	0	0	60

 $^\dagger$  Sites that cross local planning authority boundaries

SITE NAME:

DESIGNATION:

CONDITION:

OCCUPANCY:

D

Е

OWNER TYPE:

LIST ENTRY NUMBER:

PRIORITY CATEGORY:

### HEREFORDSHIRE, COUNTY OF (UA)



© Historic England

<b>x</b> 7		
SITE NAME:	Gatehouse buildings at Wigmore Abbey, Grange, Adforton	Remains of a late C12 and C14 abbey. The Gatehouse comprises two buildings, one is without a roof and in ver poor condition. Survey work to inform conservation is
DESIGNATION:	Scheduled Monument and Listed Building grade I, 2 LBs	required. Structural assessment by Historic England has indicated that elements of collapse are likely.
CONDITION:	Very bad	
OCCUPANCY:	N/A	
PRIORITY CATEGORY:	A (A)	
OWNER TYPE:	Private	
LIST ENTRY NUMBER:	1005359 and 1179921	Contact: Sarah Lewis 0121 625 6886



#	SITE NAME:	Ruined Church of St Mary, Avenbury	A ruined C12 church. The tower stands to full height, the roof survived to the mid C20 but has fallen in. The walls of
	DESIGNATION:	Scheduled Monument and Listed Building grade II*	the nave and chancel are half collapsed and survive only to a few feet in places. Fragments of decorated interior plaster survive. This building is in very bad condition. Vegetation
	CONDITION:	Very bad	clearance has been carried out by the owners under a Section 17 Management Agreement. The walls are
HTTP:	OCCUPANCY:	N/A	generally stable but are highly exposed.
	PRIORITY CATEGORY:	A (A)	
	OWNER TYPE:	Private	
	LIST ENTRY NUMBER:	1005356 and 1349633	Contact: Bill Klemperer 0121 625 6847

20Ĭ5.





© Historic England



	( //
OWNER TYPE:	Religious organisation
LIST ENTRY NUMBER:	1017690
SITE NAME:	Belmont House, Clehonger
DESIGNATION:	Listed Building grade II*
CONDITION:	Fair
OCCUPANCY:	Part occupied/part in use
PRIORITY CATEGORY:	E (E)

Commercial company

1167079

Churchyard cross in St Bridget's

Scheduled Monument, LB grade

churchyard, Bridstow

Very bad

D (New entry)

N/A

Late C18 country house by James Wyatt, extended and remodelled by EW Pugin c1860. The basement is used as a club house for the golf course, but the rest of the building is

Contact: Imogen Sambrook 0121 625 6854

Contact: Bill Klemperer 0121 625 6847

Remains of a scheduled medieval churchyard cross

including base and some of the shaft. The fragile nature of the stone steps surrounding this medieval cross is being

addressed through a Section 17 Management Agreement funded by Historic England. Large open vertical joints and

unstable stones at various levels on the north side of the

cross have led to it being placed on the Heritage at Risk Register. Works are due to take place towards the end of

a roof and in very

unused. Some holding repairs have been carried out and the building is watertight. There are some areas of weathering and deterioration. Resolution lies in finding and funding an appropriate and sustainable solution for building, this should be encouraged through the planning process.

© Historic England



SITE NAME:         Clifford Castle, Clifford         Late C13 castle. Some propping and fencing carried out the past and most recently in 2013. New owners have carried out further beneficial vegetation clearance. An archaeological survey has been commissioned and structural inspection has been carried out. Undermining the tower is a particular concern. A repair scheme is in the tower is a particular concer				
DESIGNATION:       Scheduled Monument and Listed Building grade I       carried out further beneficial vegetation clearance. An archaeological survey has been commissioned and structural inspection has been carried out. Undermining the tower is a particular concern. A repair scheme is in discussion with the owner.         PRIORITY CATEGORY:       B (B)         OWNER TYPE:       Private	ALL ALL	SITE NAME:	Clifford Castle, Clifford	Late C13 castle. Some propping and fencing carried out in
OCCUPANCY:       N/A       the tower is a particular concern. A repair scheme is in discussion with the owner.         PRIORITY CATEGORY:       B (B)         OWNER TYPE:       Private		DESIGNATION:		carried out further beneficial vegetation clearance. An archaeological survey has been commissioned and
OCCUPANCY:     N/A     discussion with the owner.       PRIORITY CATEGORY:     B (B)       OWNER TYPE:     Private		CONDITION:	Poor	structural inspection has been carried out. Undermining of
OWNER TYPE: Private		OCCUPANCY:	N/A	
		PRIORITY CATEGORY:	B (B)	
LIST ENTRY NUMBER: 1001774 and 1167903 Contact: Chris Miners 0121 625 6835		OWNER TYPE:	Private	
		LIST ENTRY NUMBER:	1001774 and 1167903	Contact: Chris Miners 0121 625 6835

© Historic England

### PRIORITY CATEGORIES

- Immediate risk of further rapid deterioration or loss of fabric; no
- solution agreed. Immediate risk of further rapid В deterioration or loss of fabric; solution agreed but not yet implemented.
- C Slow decay; no solution agreed.
- Slow decay; solution agreed but  $\ \ F$  not yet implemented.
- Under repair or in fair to good repair, but no user identified; or under threat of vacancy with no obvious new user (applicable only to buildings capable of beneficial use)
- Repair scheme in progress and (where applicable) end use or user identified; or functionally redundant buildings with new use agreed but not yet implemented.
- NOTE Last year's priority category is shown in brackets (otherwise, New Entry is noted).

- Conservation Area Listed Building CA
- LB I PA
- Local Planning Authority National Park NP
- RPG
- Registered Park and Garden Scheduled Monument SM
- ŬA Unitary Authority World Heritage Site
- WHS

HERITAGE AT RISK 2015 / WEST N	11DLANDS / HEREFORE	DSHIRE, COUNTY OF (UA)	
SEPARE OF	SITE NAME:	Craswall Priory ruins, Craswall	The remains of one of only three Grandmontine houses in
	DESIGNATION:	Scheduled Monument and Listed Building grade II	England dating from 1220 to 1225. Severely exposed position has contributed to priory's decline. A Section 17 Management Agreement is in place for ongoing
	CONDITION:	Poor	management of vegetation and urgent repairs to the piscine have been completed. Further consolidation and the repair
	OCCUPANCY:	N/A	of exposed and deteriorating architectural details may be
	PRIORITY CATEGORY:	B (A)	addressed under a new Natural England stewardship scheme.
	OWNER TYPE:	Private, multiple owners	
© Historic England	LIST ENTRY NUMBER:	1014536 and 1342128	Contact: Imogen Sambrook 0121 625 6854
Ser Contraction of the second	SITE NAME:	Hereford city walls, Hereford	Medieval city walls which have been fully recorded. A
The second second	DESIGNATION:	Scheduled Monument, 2 LBs, CA	programme of consolidation work has been carried out to some sections in the Council's ownership, but other sections affected by vegetation still need addressing.
	CONDITION:	Poor	Sections in disputed ownership are particularly vulnerable. The Council has produced a Conservation Management
	OCCUPANCY:	N/A	Plan which identifies repair needs and a future plan of
	PRIORITY CATEGORY:	С (В)	action. Contact is ongoing with various parties to address the most vulnerable areas.
	OWNER TYPE:	Local authority, multiple owners	
© Historic England Archive	LIST ENTRY NUMBER:	1005528	Contact: Imogen Sambrook 0121 625 6854
	SITE NAME:	Huntington Castle, Huntington	Castle remains C13 or earlier. Repaired in 1403 and
	DESIGNATION:	Scheduled Monument and Listed Building grade II	abandoned in 1460 (although one tower still in use as a prison in 1521). The motte and inner bailey are surrounded by a ditch and outer bailey. Traces of a curtain wall and
	CONDITION:	Fair	C13 semi circular tower have survived in a fair condition although they are very overgrown. Work to control
	OCCUPANCY:	N/A	vegetation is being carried out by the owner. Unstable
	PRIORITY CATEGORY:	C (C)	earthworks need a long term management plan which will hopefully be addressed through a Countryside Stewardship
A second s	OWNER TYPE:	Private	Agreement.
© Historic England	LIST ENTRY NUMBER:	1002939 and 1157544	Contact: Imogen Sambrook 0121 625 6854
Contra i	SITE NAME:	Remains of Limebrook Priory, Limebrook, Lingen	C13 nunnery of which only a single ruined building survives. Sheep are damaging the site. A Historic England structural assessment has been carried out and a scheme of works
	DESIGNATION:	Scheduled Monument and Listed Building grade II	has been identified for agreement with the owner.
A Martine	CONDITION:	Poor	
	OCCUPANCY:	N/A	
	PRIORITY CATEGORY:	D (F)	
A Listenia England	OWNER TYPE:	Private	
© Historic England	LIST ENTRY NUMBER:	1001722 and 1157383	Contact: Imogen Sambrook 0121 625 6854
	SITE NAME:	Lyonshall Castle, Lyonshall	C13 keep enclosed by inner bailey and outer enclosures. The owners are undertaking maintenance of earthwork site
	DESIGNATION:	Scheduled Monument and Listed Building grade II	in accordance with Historic England advice. Much vegetation control has been carried out. A survey was
	CONDITION:	Poor	carried out to inform repairs and masonry consolidation. The property has recently changed hands and the new
	OCCUPANCY:	N/A	owners hope to carry out the works with a Section 17
	PRIORITY CATEGORY:	C (C)	Management Agreement.
	OWNER TYPE:	Private	

© Historic England

	Building grade II	vegetation control has been carried out. A survey was
CONDITION:	Poor	carried out to inform repairs and masonry consolidation The property has recently changed hands and the new
OCCUPANCY:	N/A	owners hope to carry out the works with a Section 17
PRIORITY CATEGORY:	C (C)	Management Agreement.
OWNER TYPE:	Private	
LIST ENTRY NUMBER:	1001720 and 1301287	Contact: Imogen Sambrook 0121 625 6854

PRIORITY	CATEGORIES
----------	------------

- A Immediate risk of further rapid deterioration or loss of fabric; no solution agreed.
  B Immediate risk of further rapid deterioration or loss of fabric; solution agreed but not yet implemented.
  C Slow decay; no solution agreed.

 D Slow decay; solution agreed but F not yet implemented.
 E Under repair or in fair to good repair, but no user lidentified; or under threat of vacancy with no obvious new user (applicable only to buildings capable of beneficial use) use).

Repair scheme in progress and (where applicable) end use or user identified; or functionally redundant buildings with new use agreed but not yet implemented.

NOTE Last year's priority category is shown in brackets (otherwise, New Entry is noted).

### ABBREVIATIONS

- CA Conservation Area LB Listed Building LPA Local Planning Authon NP National Park RPG Registered Park and 0 SM Scheduled Monumen UA Unitary Authority WHS World Heritage Site
  - Conservation Area Listed Building Local Planning Authority National Park Registered Park and Garden Scheduled Monument

2

	SITE NAME:	Outbuilding east of Marstow Court (formerly listed as the Granary at Marstow), Marstow	Reputedly associated with manor of the Knights Hospitallers who held lands in Marstow and probably originally a house, C15. Built of sandstone rubble under a
	DESIGNATION:	Listed Building grade II*	Welsh slate roof with C18 and C19 alterations. The building is now in agricultural use. The stonework and
	CONDITION:	Poor	pointing are generally in poor condition, there are slipped
	OCCUPANCY:	Vacant/not in use	and missing roof slates and the windows and doors are in poor condition. A scheme for conversion has been
产生。自己不同	PRIORITY CATEGORY:	D (D)	approved.
The formation of the	OWNER TYPE:	Private	
© Historic England	LIST ENTRY NUMBER:	1214715	Contact: Imogen Sambrook 0121 625 6854
	SITE NAME:	Barn and attached cowhouse built onto Glibes Farmhouse, Michaelchurch Escley	A four bay barn with an extra bay for a cow house, and further loft bay linking to farmhouse which has collapsed. Probably C18 in date. A temporary metal sheet roof
	DESIGNATION:	Listed Building grade II*	protects the building which is unused and in need of comprehensive repair. The owner has no proposals for the
Contraction of the	CONDITION:	Very bad	repair of the building, and its future is uncertain.
	OCCUPANCY:	Vacant/not in use	
	PRIORITY CATEGORY:	C (C)	
	OWNER TYPE:	Private	
© Historic England	LIST ENTRY NUMBER:	1223446	Contact: Sarah Lewis 0121 625 6886
	SITE NAME:	Glibes Farmhouse, Michaelchurch Escley	A remote farmhouse probably C17 with C18 alterations. The walls are of thin coursed rubble stone. The roof was o
	DESIGNATION:	Listed Building grade II*	stone tiles but has been temporarily replaced in metal sheet. The building is unoccupied and in need of
	CONDITION:	Poor	comprehensive repair. A programme of urgent works including repair of the temporary roof and rebuilding of
	OCCUPANCY:	Vacant/not in use	fallen masonry has improved its condition but the chimney
	PRIORITY CATEGORY:	C (C)	stacks are deteriorating and further long term repairs are necessary.
	OWNER TYPE:	Private	
© Historic England	LIST ENTRY NUMBER:	1223549	Contact: Sarah Lewis 0121 625 6886
	SITE NAME:	Dovecote south of Much Cowarne, Much Cowarne	A round stone dovecote, probably medieval, with conical tiled roof and the remains of a C17 or C18 wooden louvre
	DESIGNATION:	Listed Building grade II*	Originally connected with Cowarne Court which no longer exists, the dovecote is now isolated in the corner of a field.
	CONDITION:	Poor	There are holes in the roof at eaves allowing small trees to take root in the wall top resulting in structural deformity
	OCCUPANCY:	N/A	below. The interior is in good condition with all nesting
	PRIORITY CATEGORY:	A (A)	boxes in situ. A structural assessment has been carried out and an Historic England grant aided repair scheme is being
	OWNER TYPE:	Private	developed.
© Historic England	LIST ENTRY NUMBER:	1349680	Contact: Chris Miners 0121 625 6835
	SITE NAME:	Urishay Castle, Peterchurch	Remains of C12 motte castle, a ruined C17 house and a partly ruined C16 chapel. The chapel is stable and in good
	DESIGNATION:	Scheduled Monument and Listed Building grade II*	condition, the C17 house is not. Without a roof the masonry is disintegrating. Lintels are failing and in danger of
	CONDITION:	Poor	collapse. Requires assessment of structure to establish survival of medieval fabric and future strategy.
	OCCUPANCY:	N/A	· · · · · · · · · · · · · · · · · · ·
	PRIORITY CATEGORY:	A (A)	
	OWNER TYPE:	Private	
© Historic England	LIST ENTRY NUMBER:	1014547 and 1099487	Contact: Sarah Lewis 0121 625 6886

### PRIORITY CATEGORIES

- Immediate risk of further rapid deterioration or loss of fabric; no А
- B Immediate risk of further rapid deterioration or loss of fabric; solution agreed.
   C Slow decay; no solution agreed.

 D Slow decay; solution agreed but F not yet implemented.
 E Under repair or in fair to good repair, but no user identified; or under threat of vacancy with no obvious new user (applicable only to buildings capable of beneficial use) use).

Repair scheme in progress and (where applicable) end use or user identified; or functionally redundant buildings with new use agreed but not yet implemented.

NOTE Last year's priority category is shown in brackets (otherwise, New Entry is noted).

- CA Conservation Area LB Listed Building LPA Local Planning Authon NP National Park RPG Registered Park and 0 SM Scheduled Monumen UA Unitary Authority WHS World Heritage Site
  - Conservation Area Listed Building Local Planning Authority National Park Registered Park and Garden Scheduled Monument



© Historic England

© Historic England

© Historic England

SITE NAME:	Snodhill Castle, Snodhill, Peterchurch	Snodhill Castle was a key element in the Norman line of defence through the English and Welsh Marches. The
DESIGNATION:	Scheduled Monument and Listed Building grade II*	standing remains are in very bad condition with recent falls of masonry from the walls and undermining by badgers. Historic England has carried out a full survey of the site. A
CONDITION:	Very bad	professional team has been appointed to draw up proposals for urgent stabilisation works which will form the
OCCUPANCY:	N/A	basis for working out funding options in the autumn.
PRIORITY CATEGORY:	A (A)	
OWNER TYPE:	Charity (heritage)	
LIST ENTRY NUMBER:	1015168 and 1172756	Contact: Sarah Lewis 0121 625 6886



A	SITE NAME:	Court Cottage (formerly Court Farmhouse), Preston Wynne	A former hall house dating from CI4 which retains a spere truss and cruck truss of high architectural quality. This
	DESIGNATION:	Listed Building grade II*	building is now used for storage with residential accommodation in the later C17 house which was added
	CONDITION:	Poor	to the south end. Grant aid achieved essential stabilisation and roofing works but the condition of the building
	OCCUPANCY:	Vacant/not in use	continues to decline.
	PRIORITY CATEGORY:	C (C)	
	OWNER TYPE:	Private	
	LIST ENTRY NUMBER:	1099380	Contact: Sarah Lewis 0121 625 6886

LIST ENTRY NOPIDER:	1099380	Contact: Saran Lewis 0121 623 6666
SITE NAME:	Penyard Castle, Weston under Penyard	Remains of C14 castle in split ownership and land use. Part medieval and post medieval. The remains in private
DESIGNATION:	Scheduled Monument and Listed Building grade II	ownership are in a fair state. A programme of vegetation control was undertaken by the Forestry Commission. A repair grant from Historic England for stabilisation of the
CONDITION:	Very bad	medieval fabric is under discussion, with the survey now completed.
OCCUPANCY:	N/A	completed.
PRIORITY CATEGORY:	A (A)	
OWNER TYPE:	Mixed, multiple owners	
LIST ENTRY NUMBER:	1005385 and 1099662	Contact: Imogen Sambrook 0121 625 6854

X	SITE NAME:	Post-Medieval house at Willey Court, Willey	This monument includes the buried, earthwork and upstanding remains of the post-medieval house and
and the	DESIGNATION:	Scheduled Monument	gardens at Willey Court. Actively involved in management, the owners are in negotiations with Historic England to
	CONDITION:	Poor	determine an appropriate strategy for consolidation and management of the site, following on from previous
Star Margar	OCCUPANCY:	N/A	successful agreements.
	PRIORITY CATEGORY:	A (A)	
and the second	OWNER TYPE:	Private	
oric England	LIST ENTRY NUMBER:	1017251	Contact: Imogen Sambrook 0121 625 6854

© Histor



SITE NAME:	Chuch of St Andrew, Wolferlow	Early C12 church restored in 1863 by Kempson. Of stone construction under a clay tile roof with timber framed
DESIGNATION:	Listed Building grade II*	tower and shingle spire. The church has not been used for worship since 2006 and sits in an isolated location.
CONDITION:	Poor	Rainwater goods are absent and the roof has slipped and broken tiles. A sale has now been agreed by The Church
OCCUPANCY:	Vacant/not in use	Commissioners and a proposal for re-use as a dwelling has
PRIORITY CATEGORY:	C (C)	been approved but not implemented.
OWNER TYPE:	Religious organisation	
LIST ENTRY NUMBER:	1217197	Contact: John Yates 0121 625 6846

- А
- Immediate risk of further rapid deterioration or loss of fabric; no solution agreed. Immediate risk of further rapid deterioration or loss of fabric; solution agreed but not yet implemented В implemented.
- C Slow decay; no solution agreed.

D Е

Slow decay; solution agreed but F not yet implemented. Under repair or in fair to good repair, but no user identified; or under threat of vacancy with no obvious new user (applicable only to buildings capable of beneficial use) use).

Repair scheme in progress and (where applicable) end use or user identified; or functionally redundant buildings with new use agreed but not yet implemented.

NOTE Last year's priority category is shown in brackets (otherwise, New Entry is noted).

- CA Conservation Area LB Listed Building LPA Local Planning Authon NP National Park RPG Registered Park and 0 SM Scheduled Monumen UA Unitary Authority WHS World Heritage Site Conservation Area Listed Building Local Planning Authority National Park Registered Park and Garden Scheduled Monument

Large parish church created in c1634 from the derelict Abbey church of the dissolved Cistercian Dore Abbey. Th c1220 transepts crossing and chancel remain with a C17 tower inserted on the south east angle of the crossing. There are now repair problems with the roof and drainag from this tower as well as the sandstone ashlar walling. Th sandstone slates of all the main roofs have been renewed except the north transept chapel roof which still has the original slates. These have now failed and are leaking and need urgent re-slating.	
	:: Chris Miners 0121 625 6835

© Historic England

	SITE NAME:	Church of St Bartholomew, Church Lane, Ashperton	Large parish church at the edge of a small village. Cruciform plan of nave chancel and transepts all of the C14. The west
	DESIGNATION:	Listed Place of Worship grade II*	tower added in the C18. Tower roof and valley gutter leaks causing rot to the tower roof structure. The partly cement rendered walls are causing dampness in the walls and floor of the main body of the church. A Heritage
	CONDITION:	Very bad	
	PRIORITY CATEGORY:	B (B)	Lottery Fund grant has been applied for.
	OWNER TYPE:	Religious organisation	
and all have	LIST ENTRY NUMBER:	1098909	Contact: Chris Miners 0121 625 6835

© Historic England

	SITE NAME:	Church of St Peter, Birley with Upper Hill	Small parish church in a large level churchyard in the mide of a scattered village. CI2 and CI3 nave and chancel and
	DESIGNATION:	Listed Place of Worship grade I	late C14 south chapel. The west tower is c1200. Historic England and Heritage Lottery Fund grant-aided repairs have
	CONDITION:	Poor	remedied tower roof problems and the stonework to the chancel and vestry. However the sandstone rubble stonework is still poor on the tower and south chapel
	PRIORITY CATEGORY:	A (A)	
	OWNER TYPE:	Religious organisation	gable.
	LIST ENTRY NUMBER: 1081970	1081970	Contact: Chris Miners 0121 625 6835

© Historic England

© His

	SITE NAME:	Church of Holy Trinity, Main Street, Bosbury	Large rural parish church. Circa 1200 aisled nave and east chancel with C15 south entrance porch and c1510 chantry chapel, with C19 north vestry. It has a C13 detached bell tower with a C19 roof to the south. Walls of sandstone rubble with ashlar dressings, tiled roofs to the chapel. The north aisle roof and the tower slate roof need urgent renewal to stop decay. The north vestry has structural movement at the external corners and there is ground level damp causing internal decay. A Heritage Lottery Fund repair grant has been applied for and project development
	DESIGNATION:	Listed Place of Worship grade I, CA	
	CONDITION:	Very bad	
	PRIORITY CATEGORY:	B (B)	
-1	OWNER TYPE:	Religious organisation	
	LIST ENTRY NUMBER:	1098890	work is complete.
listoric England			Contact: Chris Miners 0121 625 6835



SITE NAME:	Church of St Michael, Brampton Abbotts	A small rural C15 parish church. The sandstone roof slates over the nave and chancel are in a poor codition with
DESIGNATION:	Listed Place of Worship grade II*	water ingress causing falls of ceiling plaster. The building is currently closed for worship but the Churches
CONDITION:	Poor	ConservationTrust Regeneration Group is working with Brampton Abbotts Regenation Group to develop
PRIORITY CATEGORY:	C (New entry)	uses for the building, alongside worship.
OWNER TYPE:	Religious organisation	
LIST ENTRY NUMBER:	1099258	Contact: Chris Miners 0121 625 6835

© Historic England

### PRIORITY CATEGORIES

Immediate risk of further rapid deterioration or loss of fabric; no А

- Immediate risk of further rapid deterioration or loss of fabric; solution agreed but not yet В implemented.
- C Slow decay; no solution agreed.

 D Slow decay; solution agreed but F not yet implemented.
 E Under repair or in fair to good repair, but no user lidentified; or under threat of vacancy with no obvious new user (applicable only to buildings capable of beneficial use) use).

Repair scheme in progress and (where applicable) end use or user identified; or functionally redundant buildings with new use agreed but not yet implemented.

NOTE Last year's priority category is shown in brackets (otherwise, New Entry is noted).

- CA LB LPA NP RPG SM
- Conservation Area Listed Building Local Planning Authority National Park Registered Park and Garden Scheduled Monument

- UA Unitary Authority WHS World Heritage Site

	SITE NAME:	Chapel at Brockhampton Park, Brockhampton	Tiny chapel in the grounds of Brockhampton Park. Built 1798 by Byfield in the Gothic Revival style of a nave and
	DESIGNATION:	Listed Place of Worship grade II*, RPG grade II	west tower. Grey sandstone ashlar with battlemented parapets on the 'show' sides but coursed rubble and conventional eaves to the north. Structurally deflected slate
	CONDITION:	Poor	roof. The ashlar mouldings are heavily eroded.
	PRIORITY CATEGORY:	C (C)	
	OWNER TYPE:	Religious organisation	
	LIST ENTRY NUMBER:	1349630	Contact: Chris Miners 0121 625 6835
land			

© Historic Englar



ì	SITE NAME:	Church of St Peter, Bromyard and Winslow	Large medieval civic church in the centre of Bromyard. The 2006 and 2011 Quinquennial Inspections identified
	DESIGNATION:	Listed Place of Worship grade I, CA	stonework and roof repairs as necessary. A programme of work has been agreed and it is hoped that this will commence soon. The roof valleys have been repaired but
THE REAL	CONDITION: Poor PRIORITY CATEGORY: D (D)	Poor	now the slate roofs are the main problem with fixing failures. A Listed Places of Worship Roof Repair Fund grant
		D (D)	has been awarded.
	OWNER TYPE:	Religious organisation	
	LIST ENTRY NUMBER:	1307758	Contact: Chris Miners 0121 625 6835

© Historic England

	SITE NAME:	Bollingham Chapel, A4111, Eardisley	Small chapel of three bay nave and chancel. Rebuilt between 1865 and 1867 adding south porch and bellcote. The nave roof is C14 and the roof is covered with sandstone slates. These are heavily overgrown with moss and ferns decaying the slates. The interior is now netted to catch falls of plaster from the roof lining.
A SI	DESIGNATION:	Listed Place of Worship grade II*	
	CONDITION:	Very bad	
	PRIORITY CATEGORY:	A (New entry)	cater hans of plaster if off the root infing.
	OWNER TYPE:	Religious organisation	
	LIST ENTRY NUMBER:	157325	Contact: Chris Miners 0121 625 6835

© Historic England

	SITE NAME:	Church of St John the Baptist, Upper Road, Eastnor	Large parish church. Rebuilt by GG Scott in 1852 except for the CI4 west tower, CI3 arcade and CI2 south
	DESIGNATION:	Listed Place of Worship grade I, CA	doorway. Generally sandstone ashlar in the C13 style and with tiled roofs. The sandstone ashlar of the tower is in poor condition with cracking, erosion and open jointing.
	CONDITION:	Poor	
	PRIORITY CATEGORY:	C (C)	
	OWNER TYPE:	Religious organisation	
	LIST ENTRY NUMBER:	1266756	Contact: Chris Miners 0121 625 6835

© Historic England



SITE NAME:	Church of St Michael, Felton
DESIGNATION:	Listed Place of Worship grade II
CONDITION:	Poor
PRIORITY CATEGORY:	B (B)
OWNER TYPE:	Religious organisation
LIST ENTRY NUMBER:	177507

Small rural parish church rebuilt in the Decorated style by T Nicholson in 1853 re-using older fabric. The oak shingled spire was added in 1891. The walls are sandstone rubble with ashlar dressings and the roofs are tiled. The tower parapet gutters leak and have decayed the tower roof structure. The chancel valley gutter is also leaking and needing repair. A Heritage Lottery Fund repair grant has been awarded and project development works are nearly complete.

Contact: Chris Miners 0121 625 6835

© Historic England

### PRIORITY CATEGORIES

- Immediate risk of further rapid deterioration or loss of fabric; no А
- solution agreed. Immediate risk of further rapid deterioration or loss of fabric; В solution agreed but not yet implemented.
- C Slow decay; no solution agreed.
- Slow decay; solution agreed but F not yet implemented.

D

Е

use).

Under repair or in fair to good repair, but no user identified; or under threat of vacancy with no obvious new user (applicable only to buildings capable of beneficial

Repair scheme in progress and (where applicable) end use or user identified; or functionally redundant buildings with new use agreed but not yet implemented.

NOTE Last year's priority category is shown in brackets (otherwise, New Entry is noted).

- CA
- LB LPA
- Conservation Area Listed Building Local Planning Authority National Park NP RPG
- Registered Park and Garden Scheduled Monument SM
- UA Unitary Authority WHS World Heritage Site

	SITE NAME:	Church of St John the Baptist, Grendon Bishop	Parish church built in the 1780s which now looks Victorian in character. The church has severe damp problems,
	DESIGNATION:	Listed Place of Worship grade II	slipped tiles are allowing water into the chancel.
	CONDITION:	Very bad	
	PRIORITY CATEGORY:	A (A)	
	OWNER TYPE:	Religious organisation	
	LIST ENTRY NUMBER:	1307407	Contact: Chris Miners 0121 625 6835

© Historic England

SITE NAME: Church of St Dubricius, Hentland Small rural parish church with CI I vestiges CI4 nave and chancel. Restored by JP Sed	Idon in 1853 and
DESIGNATION: Listed Place of Worship grade II* with C19 vestry and porch. The late C14 t structural cracking on the west side. Interr	nal plaster falls
CONDITION: Poor have happened in the nave and chancel we sandstone rubble walls are heavily eroded.	
PRIORITY CATEGORY: A (A) slate roof pitches and the plain clay tiled pi	itches have
OWNER TYPE: Religious organisation slipped or missing slates and tiles.	
LIST ENTRY NUMBER: 1288593 Contact: Chris Miners 0121 625 6835	

© Historic England

	SITE NAME:	Church of St Peter, St Peter's Square, Hereford	Large urban parish church in the city centre of Hereford. C13 tower and 4 bay arcade, chancel and south chapel all
TI	DESIGNATION:	Listed Place of Worship grade II*, CA	from c1300. Extensively rebuilt by Thomas Nicholson between 1880 and 1885. The valley between the nave and north aisle leaks and the south pitch slate roof needs
	CONDITION:	Poor	urgent renewal.
AVIA IL TO	PRIORITY CATEGORY:	A (A)	
	OWNER TYPE:	Religious organisation	
	LIST ENTRY NUMBER:	1196883	Contact: Chris Miners 0121 625 6835
© Historic England			

SITE NAME: Small but lengthy parish church on an isolated hillside Church of St Mary, Hope under setting next to the A49. Heavily restored by Kempson in Dinmore 1877 and 1896 but the small west tower and north chapel DESIGNATION: Listed Place of Worship grade II\* still have C12 and C13 fabric. The north chapel gable has structural movement, the cast iron gutters are cracked, CONDITION: Poor rusting and leaking. The tower sandstone rubble is heavily PRIORITY CATEGORY: eroded. C (C) OWNER TYPE: Religious organisation LIST ENTRY NUMBER: Contact: Chris Miners 0117 975 1308 1301623

© Historic England

	SITE NAME:	Church of St Andrew and St Mary, How Caple	Parish church in a hillside setting overlooking the River Wye. C14 chancel with a later low pitched roof. The
	DESIGNATION:	Listed Place of Worship grade II*	tower, nave and chancel are all from 1693 to 1695 and the windows C19. The rainwater goods are undersized and
	CONDITION:	Poor	failing. The ashlar stonework of the tower is delaminating and falling. The parapet stonework of the tower is
176 H 3 8 1	PRIORITY CATEGORY:	C (C)	structurally unsound next to the vice door.
	OWNER TYPE:	Religious organisation	
	LIST ENTRY NUMBER:	1166452	Contact: Chris Miners 0121 625 6835

© Historic England

### PRIORITY CATEGORIES

Immediate risk of further rapid deterioration or loss of fabric; no А

- solution agreed. Immediate risk of further rapid deterioration or loss of fabric; В solution agreed but not yet implemented.
- C Slow decay; no solution agreed.
- Slow decay; solution agreed but F not yet implemented.

D

Е

Under repair or in fair to good repair, but no user identified; or under threat of vacancy with no obvious new user (applicable only to buildings capable of beneficial use).

Repair scheme in progress and (where applicable) end use or user identified; or functionally redundant buildings with new use agreed but not yet implemented.

NOTE Last year's priority category is shown in brackets (otherwise, New Entry is noted).

- Conservation Area Listed Building Local Planning Authority National Park CA
- LB LPA
- NP RPG
- Registered Park and Garden Scheduled Monument SM
- UA Unitary Authority WHS World Heritage Site

	SITE NAME:	Church of St Michael, Knill	Small rural parish church on the border with Wales. Heavy
	DESIGNATION:	Listed Place of Worship grade II*	moss growth is obscuring a sandstone slate covered nave and chancel roof with many faults that are leading to water
	CONDITION:	Poor	ingress. Access difficulties onto the tower roof are lead to faults derived from a lack of maintenance.
	PRIORITY CATEGORY:	C (New entry)	
	OWNER TYPE:	Religious organisation	
	LIST ENTRY NUMBER:	1081487	Contact: Chris Miners 0121 625 6835
ALC: NOT THE REPORT OF			

© Historic England

l with C13 west tone ashlar
ling is falling off stonework needs
rk. An Historic Grant for Places
Grant for Places are expected to

© Historic England

Mr	SITE NAME:	Church of St Peter, Pipe and Lyde	Small parish church set at the end of a small village and facing the A49. Late C12 nave and C14 chancel largely
No.	DESIGNATION:	Listed Place of Worship grade II*	rebuilt by F Kempson in 1874 who also added the broach spire to the C13 tower. The roof needs repair and work
	CONDITION:	Poor	also needed to the tower. A Historic England and Heritage Lottery Fund Repair Grant for Places of Worship has been
	PRIORITY CATEGORY:	F (D)	allocated to remedy the problem and the repair work is
	OWNER TYPE:	Religious organisation	being completed on site.
- Win	LIST ENTRY NUMBER:	1172739	Contact: Chris Miners 0121 625 6835

© Historic England

	SITE NAME:	Church of St Andrew, Pixley	Small single-cell rural parish church in a farmyard setting.
	DESIGNATION:	Listed Place of Worship grade II*	C13 core with C14 chancel and roof, the integral bellcote is C19 with C17 windows. A Historic England and Heritage
	CONDITION:	Poor	Lottery Fund grant-aided project repaired the roof, bellcote and rainwater system but structural instability needs repair in the north east corner and the timber-
	PRIORITY CATEGORY:	C (C)	
	OWNER TYPE:	Religious organisation	framed entrance porch.
	LIST ENTRY NUMBER:	1098989	Contact: Chris Miners 0121 625 6835

© Historic England



	SITE NAME:	Church of St Mary, Staunton on Wye	Large rural parish church high in a hillside village overlooking the River Wye. C12 core in the nave, the west
	DESIGNATION:	Listed Place of Worship grade I	tower C13 with the chancel and porch from the C18. The hipped tiled roof has holes and the nave sandstone slate
	CONDITION:	Poor	roof has slipped slates. The gutter on the north side has failed. The internal plaster is damp affected and part fallen.
	PRIORITY CATEGORY:	A (A)	fance. The internal plaster is damp anceted and part land
	OWNER TYPE:	Religious organisation	
	LIST ENTRY NUMBER:	1166457	Contact: Chris Miners 0121 625 6835

© Historic England

### PRIORITY CATEGORIES

### Immediate risk of further rapid deterioration or loss of fabric; no А

- Immediate risk of further rapid deterioration or loss of fabric; solution agreed but not yet В implemented.
- C Slow decay; no solution agreed.

 D Slow decay; solution agreed but F not yet implemented.
 E Under repair or in fair to good repair, but no user latentified; or under threat of vacancy with no obvious new user (applicable only to buildings capable of beneficial use) use).

Repair scheme in progress and (where applicable) end use or user identified; or functionally redundant buildings with new use agreed but not yet implemented.

NOTE Last year's priority category is shown in brackets (otherwise, New Entry is noted).

- CA Conservation Area LB Listed Building LPA Local Planning Authon NP National Park RPG Registered Park and 0 SM Scheduled Monumen UA Unitary Authority WHS World Heritage Site Conservation Area Listed Building Local Planning Authority National Park Registered Park and Garden Scheduled Monument

E Ve	SITE NAME:	Church of St Mary, Stoke Edith	Large parish church, rebuilt by the Foleys of Stoke Edith Park in 1740 in the Palladian style by Henry Flitcroft. The
	DESIGNATION:	Listed Place of Worship grade I	Park in 1740 in the Palladian style by Henry Flitcroft. The C14 tower with truncated spire was retained. The roof
	CONDITION:	Very bad	leaks causing rot in the nave beam and falls in the ornate plasterwork. The ashlar facings are eroding severely. A few
	PRIORITY CATEGORY:	A (A)	stones have fallen from the tower and spire.
	OWNER TYPE:	Religious organisation	
1 1	LIST ENTRY NUMBER:	1099825	Contact: Chris Miners 0121 625 6835

© Historic England

	SITE NAME:	Church of St Mary, Turnastone	Small parish church in a large level churchyard in the centre
	DESIGNATION:	Listed Place of Worship grade II*	of a tiny village. Integral C12 nave and C13 chancel. C16 east window where structural cracking in the sandstone
	CONDITION:	Poor	rubble has affected the east gable.
	PRIORITY CATEGORY:	A (A)	
	OWNER TYPE:	Religious organisation	
	LIST ENTRY NUMBER:	1224950	Contact: Chris Miners 0121 625 6835
A DECEMBER OF			

© Historic England

	SITE NAME:	Church of St Michael, Upper Sapey	Small rural parish church in a sloping churchyard at the edge of a small village. Middle to late C12 chancel and nave
	DESIGNATION:	Listed Place of Worship grade II*	with surviving north and south doorways. Restored in 1860 with tower and timber broached spire added. There have
	CONDITION:	Very bad	been recent grant-aided repairs to the roof but the spire boarding, together with stonework and structural issues at
	PRIORITY CATEGORY:	B (A)	the east end, now needs urgent repair. A Heritage Lottery
	OWNER TYPE:	Religious organisation	Fund Grant for Places of Worship for the required repairs has been awarded and the specification is being developed.
	LIST ENTRY NUMBER:	1275895	Contact: Chris Miners 0121 625 6835

© Historic England

	SITE NAME:	Church of St Peter and St Paul, Church Road, Weobley	Large parish church at the edge of the village of Weobley. C13 nave and flanking aisles with C14 chancel extension
	DESIGNATION:	Listed Place of Worship grade I, CA	and north west tower. Flaking sandstone ashlar on the tower and spire is not practical to repair at present but is being managed by high level metal guards and ground level
	CONDITION:	Poor	fencing.
	PRIORITY CATEGORY:	C (C)	
	OWNER TYPE:	Religious organisation	
	LIST ENTRY NUMBER:	1301343	Contact: Chris Miners 0121 625 6835

© Historic England



MIN.	SITE NAME:	Church of St Lawrence, Church Lane, Weston under Penyard	Rural parish church overlooking a small village. Core of late C12 nave and north arcade, C13 chancel and C14 tower
- MAR	DESIGNATION:	Listed Place of Worship grade II*	and porch. The sandstone roof slates are failing with splits and falls on the nave and aisle roof pitches. A Listed Places
1	CONDITION:	Poor	of Worship Roof Repair Fund grant has been awarded for repairs in March 2015.
	PRIORITY CATEGORY:	D (C)	
	OWNER TYPE:	Religious organisation	
2	LIST ENTRY NUMBER:	1348828	Contact: Chris Miners 0121 625 6835

© Historic England

### PRIORITY CATEGORIES

- Immediate risk of further rapid deterioration or loss of fabric; no А
- Immediate risk of further rapid deterioration or loss of fabric; solution agreed but not yet В implemented.
- C Slow decay; no solution agreed.
- D Slow decay; solution agreed but F not yet implemented.
   E Under repair or in fair to good repair, but no user latentified; or under threat of vacancy with no obvious new user (applicable only to buildings capable of beneficial use) use).

Repair scheme in progress and (where applicable) end use or user identified; or functionally redundant buildings with new use agreed but not yet implemented.

NOTE Last year's priority category is shown in brackets (otherwise, New Entry is noted).

- CA Conservation Area LB Listed Building LPA Local Planning Authon NP National Park RPG Registered Park and 0 SM Scheduled Monumen UA Unitary Authority WHS World Heritage Site Conservation Area Listed Building Local Planning Authority National Park Registered Park and Garden Scheduled Monument

SITE NAME:	Site of Rotherwas House, earthwork remains of fo	rmal gardens, and F	Rotherwas Chapel, Dinedor
DESIGNATION:	Scheduled Monument, LB grade II*	LIST ENTRY NUMBER:	1014880
CONDITION:	Generally unsatisfactory with major localised problems	TREND:	Declining
PRINCIPAL VULNERABILITY:	Deterioration - in need of management	NEW ENTRY?:	No
OWNER TYPE:	Mixed, multiple owners	CONTACT:	Imogen Sambrook 0121 625 6854
SITE NAME:	Promontory fort on Dorstone Hill, Dorstone		
DESIGNATION:	Scheduled Monument	LIST ENTRY NUMBER:	1014544
CONDITION:	Generally satisfactory but with significant localised problems	TREND:	Declining
PRINCIPAL VULNERABILITY:	Scrub/tree growth	NEW ENTRY?:	No
OWNER TYPE:	Private	CONTACT:	Imogen Sambrook 0121 625 6854
SITE NAME:	Roman settlement, Ford and Stoke Prior / Humber		
DESIGNATION:	Scheduled Monument	LIST ENTRY NUMBER:	1005322
CONDITION:	Unknown	TREND:	Unknown
PRINCIPAL VULNERABILITY:	Arable ploughing	NEW ENTRY?:	No
OWNER TYPE:	Private	CONTACT:	Imogen Sambrook 0121 625 6854
SITE NAME:	Moated site 360m north of Joanshill Farm, Fownho	pe / Mordiford	
DESIGNATION:	Scheduled Monument	LIST ENTRY NUMBER:	1019853
CONDITION:	Generally unsatisfactory with major localised problems	TREND:	Declining
PRINCIPAL VULNERABILITY:	Deterioration - in need of management	NEW ENTRY?:	Yes
OWNER TYPE:	Private	CONTACT:	Imogen Sambrook 0121 625 6854
SITE NAME:	Ring ditches and rectilinear enclosures east of Tup	sley, Hampton Bish	ор
DESIGNATION:	Scheduled Monument	LIST ENTRY NUMBER:	1005348
CONDITION:	Unknown	TREND:	Declining
PRINCIPAL VULNERABILITY:	Arable ploughing	NEW ENTRY?:	No
OWNER TYPE:	Other not for profit group	CONTACT:	Imogen Sambrook 0121 625 6854
SITE NAME:	Row Ditch (entrenchment), Hereford		
DESIGNATION:	Scheduled Monument, part in CA	LIST ENTRY NUMBER:	1001780
CONDITION:	Generally unsatisfactory with major localised problems	TREND:	Declining
PRINCIPAL VULNERABILITY:	Dumping	NEW ENTRY?:	No
OWNER TYPE:	Private, multiple owners	CONTACT:	Imogen Sambrook 0121 625 6854
SITE NAME:	Huntington Castle, Huntington		
DESIGNATION:	Scheduled Monument and Listed Building grade II	LIST ENTRY NUMBER:	1002939 and 11575 <del>44</del>
CONDITION:	Generally satisfactory but with significant localised problems	TREND:	Improving
PRINCIPAL VULNERABILITY:	Scrub/tree growth	NEW ENTRY?:	No
OWNER TYPE:	Private	CONTACT:	Imogen Sambrook 0121 625 6854

### PRIORITY CATEGORIES

### Immediate risk of further rapid deterioration or loss of fabric; no А

- Immediate risk of further rapid deterioration or loss of fabric; solution agreed but not yet В
- implemented. C Slow decay; no solution agreed.

 D Slow decay; solution agreed but F not yet implemented.
 E Under repair or in fair to good repair, but no user identified; or under threat of vacancy with no obvious new user (applicable only to buildings capable of beneficial use) use).

Repair scheme in progress and (where applicable) end use or user identified; or functionally redundant buildings with new use agreed but not yet implemented.

NOTE Last year's priority category is shown in brackets (otherwise, New Entry is noted).

- CA Conservation Area LB Listed Building LPA Local Planning Authon NP National Park RPG Registered Park and 0 SM Scheduled Monumen UA Unitary Authority WHS World Heritage Site Conservation Area Listed Building Local Planning Authority National Park Registered Park and Garden Scheduled Monument

SITE NAME:	Motte castle 280m south of New Buildings Farm, k	Kentchurch	
DESIGNATION:	Scheduled Monument	LIST ENTRY NUMBER:	1016354
CONDITION:	Generally unsatisfactory with major localised problems	TREND:	Declining
PRINCIPAL VULNERABILITY:	Deterioration - in need of management	NEW ENTRY?:	Yes
OWNER TYPE:	Private	CONTACT:	Imogen Sambrook 0121 625 6854
SITE NAME:	Kingsland Castle, Kingsland		
DESIGNATION:	Scheduled Monument, CA	LIST ENTRY NUMBER:	1007318
CONDITION:	Generally satisfactory but with significant localised problems	TREND:	Declining
PRINCIPAL VULNERABILITY:	Stock erosion - extensive	NEW ENTRY?:	No
OWNER TYPE:	Private	CONTACT:	Imogen Sambrook 0121 625 6854
SITE NAME:	Offa's Dyke: section north west of Holme Marsh e	xtending 615 yards	(560 metres) to the railway, Lyonshal
DESIGNATION:	Scheduled Monument	LIST ENTRY NUMBER:	1001735
CONDITION:	Generally satisfactory but with significant localised problems	TREND:	Declining
PRINCIPAL VULNERABILITY:	Development requiring planning permission	NEW ENTRY?:	No
OWNER TYPE:	Private, multiple owners	CONTACT:	Alison MacDonald 0121 625 6827
SITE NAME:	Ringwork 750 metres west of Grove Farm, Much I	Dewchurch	
DESIGNATION:	Scheduled Monument	LIST ENTRY NUMBER:	1014893
CONDITION:	Generally unsatisfactory with major localised problems	TREND:	Declining
PRINCIPAL VULNERABILITY:	Arable clipping	NEW ENTRY?:	No
OWNER TYPE:	Private	CONTACT:	Imogen Sambrook 0121 625 6854
SITE NAME:	Bowl barrow 460 metres south of Milton Cross, P	embridge	
DESIGNATION:	Scheduled Monument	LIST ENTRY NUMBER:	1014103
CONDITION:	Generally unsatisfactory with major localised problems	TREND:	Declining
PRINCIPAL VULNERABILITY:	Arable ploughing	NEW ENTRY ?:	No
OWNER TYPE:	Private	CONTACT:	Imogen Sambrook 0121 625 6854
SITE NAME:	Bowl barrow 490 metres south east of Milton Cro	ss, Pembridge	
DESIGNATION:	Scheduled Monument	LIST ENTRY NUMBER:	1014112
CONDITION:	Generally unsatisfactory with major localised problems	TREND:	Declining
PRINCIPAL VULNERABILITY:	Arable ploughing	NEW ENTRY?:	No
OWNER TYPE:	Private	CONTACT:	Imogen Sambrook 0121 625 6854
SITE NAME:	Bowl barrow 550 metres south east of Milton Cro	ss, Pembridge	
DESIGNATION:	Scheduled Monument	LIST ENTRY NUMBER:	1014895
CONDITION:	Generally unsatisfactory with major localised problems	TREND:	Declining
PRINCIPAL VULNERABILITY:	Arable ploughing	NEW ENTRY?:	No
OWNER TYPE:	Private	CONTACT:	Imogen Sambrook 0121 625 6854

### PRIORITY CATEGORIES

### Immediate risk of further rapid deterioration or loss of fabric; no А

- Immediate risk of further rapid deterioration or loss of fabric; solution agreed but not yet В
- implemented. C Slow decay; no solution agreed.

 D Slow decay; solution agreed but F not yet implemented.
 E Under repair or in fair to good repair, but no user identified; or under threat of vacancy with no obvious new user (applicable only to buildings capable of beneficial use) use).

Repair scheme in progress and (where applicable) end use or user identified; or functionally redundant buildings with new use agreed but not yet implemented.

NOTE Last year's priority category is shown in brackets (otherwise, New Entry is noted).

- CA Conservation Area LB Listed Building LPA Local Planning Authon NP National Park RPG Registered Park and 0 SM Scheduled Monumen UA Unitary Authority WHS World Heritage Site
  - Conservation Area Listed Building Local Planning Authority National Park Registered Park and Garden Scheduled Monument

SITE NAME:	North Herefordshire Rowe Ditch, Pembridge / Sta	unton on Arrow	
DESIGNATION:	Scheduled Monument	LIST ENTRY NUMBER:	1005382
CONDITION:	Generally satisfactory but with significant localised problems	TREND:	Declining
PRINCIPAL VULNERABILITY:	Scrub/tree growth	NEW ENTRY?:	No
OWNER TYPE:	Private, multiple owners	CONTACT:	Imogen Sambrook 0121 625 6854
SITE NAME:	Shell keep castle and associated fishponds at Snodh	ill, Peterchurch	
DESIGNATION:	Scheduled Monument and Listed Building grade II*	LIST ENTRY NUMBER:	1015168 and 1172756
CONDITION:	Extensive significant problems	TREND:	Declining
PRINCIPAL VULNERABILITY:	Deterioration - in need of management	NEW ENTRY?:	No
OWNER TYPE:	Mixed, multiple owners	CONTACT:	Sarah Lewis 0121 625 6886
SITE NAME:	Sutton Walls (camp), Sutton / Marden		
DESIGNATION:	Scheduled Monument	LIST ENTRY NUMBER:	1001747
CONDITION:	Extensive significant problems	TREND:	Declining
PRINCIPAL VULNERABILITY:	Other	NEW ENTRY?:	No
OWNER TYPE:	Private	CONTACT:	Imogen Sambrook 0121 625 6854
ITE NAME:	Roman fort at Coppice House, Tedstone Wafer		
DESIGNATION:	Scheduled Monument	LIST ENTRY NUMBER:	1005363
CONDITION:	Unknown	TREND:	Unknown
RINCIPAL VULNERABILITY:	Gardening	NEW ENTRY?:	No
OWNER TYPE:	Private, multiple owners	CONTACT:	Imogen Sambrook 0121 625 6854
	Private, multiple owners Wall Hills Camp, Thornbury	CONTACT:	Imogen Sambrook 0121 625 6854
DITE NAME:		CONTACT:	Imogen Sambrook 0121 625 6854
DITE NAME: DESIGNATION:	Wall Hills Camp, Thornbury		-
SITE NAME: DESIGNATION: CONDITION:	Wall Hills Camp, Thornbury Scheduled Monument	LIST ENTRY NUMBER:	1001748
DITE NAME: DESIGNATION: CONDITION: PRINCIPAL VULNERABILITY:	Wall Hills Camp, Thornbury Scheduled Monument Extensive significant problems	LIST ENTRY NUMBER: TREND:	1001748 Declining
SITE NAME: DESIGNATION: CONDITION: PRINCIPAL VULNERABILITY: DWNER TYPE:	Wall Hills Camp, Thornbury         Scheduled Monument         Extensive significant problems         Arable ploughing	LIST ENTRY NUMBER: TREND: NEW ENTRY?: CONTACT:	1001748 Declining No
DITE NAME: DESIGNATION: CONDITION: PRINCIPAL VULNERABILITY: DWNER TYPE: DITE NAME:	Wall Hills Camp, Thornbury         Scheduled Monument         Extensive significant problems         Arable ploughing         Mixed, multiple owners	LIST ENTRY NUMBER: TREND: NEW ENTRY?: CONTACT:	1001748 Declining No
DITE NAME: DESIGNATION: CONDITION: PRINCIPAL VULNERABILITY: DWNER TYPE: DITE NAME: DESIGNATION:	Wall Hills Camp, Thornbury         Scheduled Monument         Extensive significant problems         Arable ploughing         Mixed, multiple owners         Motte and bailey, west of St Mary's Church, Walter	LIST ENTRY NUMBER: TREND: NEW ENTRY?: CONTACT:	1001748 Declining No Imogen Sambrook 0121 625 6854
DESIGNATION: CONDITION: PRINCIPAL VULNERABILITY: DWNER TYPE: DESIGNATION: CONDITION:	Wall Hills Camp, Thornbury         Scheduled Monument         Extensive significant problems         Arable ploughing         Mixed, multiple owners         Motte and bailey, west of St Mary's Church, Walter         Scheduled Monument         Generally unsatisfactory with major localised	LIST ENTRY NUMBER:         TREND:         NEW ENTRY?:         CONTACT:	1001748 Declining No Imogen Sambrook 0121 625 6854
ITE NAME: DESIGNATION: CONDITION: PRINCIPAL VULNERABILITY: DWINER TYPE: ITE NAME: DESIGNATION: CONDITION: RINCIPAL VULNERABILITY:	Wall Hills Camp, Thornbury         Scheduled Monument         Extensive significant problems         Arable ploughing         Mixed, multiple owners         Motte and bailey, west of St Mary's Church, Walter         Scheduled Monument         Generally unsatisfactory with major localised problems	LIST ENTRY NUMBER: TREND: NEW ENTRY?: CONTACT: CONTACT: STONE LIST ENTRY NUMBER: TREND:	1001748 Declining No Imogen Sambrook 0121 625 6854 1001778 Declining
ITE NAME: DESIGNATION: CONDITION: RINCIPAL VULNERABILITY: DWNER TYPE: ITE NAME: DESIGNATION: CONDITION: RINCIPAL VULNERABILITY: DWNER TYPE:	Wall Hills Camp, Thornbury         Scheduled Monument         Extensive significant problems         Arable ploughing         Mixed, multiple owners         Motte and bailey, west of St Mary's Church, Walter         Scheduled Monument         Generally unsatisfactory with major localised problems         Scrub/tree growth	LIST ENTRY NUMBER: TREND: CONTACT: CONT	1001748 Declining No Imogen Sambrook 0121 625 6854 1001778 Declining No
DWNER TYPE: SITE NAME: DESIGNATION: CONDITION: PRINCIPAL VULNERABILITY: DESIGNATION: CONDITION: PRINCIPAL VULNERABILITY: PRINCIPAL VULNERABILITY: DESIGNATION: SITE NAME: DESIGNATION:	Wall Hills Camp, Thornbury         Scheduled Monument         Extensive significant problems         Arable ploughing         Mixed, multiple owners         Motte and bailey, west of St Mary's Church, Walter         Scheduled Monument         Generally unsatisfactory with major localised problems         Scrub/tree growth         Private	LIST ENTRY NUMBER: TREND: CONTACT: CONT	1001748 Declining No Imogen Sambrook 0121 625 6854 1001778 Declining No
SITE NAME: DESIGNATION: CONDITION: PRINCIPAL VULNERABILITY: DWNER TYPE: CONDITION: PRINCIPAL VULNERABILITY: CONDITION: PRINCIPAL VULNERABILITY: DWNER TYPE: CONDITION:	Wall Hills Camp, Thornbury         Scheduled Monument         Extensive significant problems         Arable ploughing         Mixed, multiple owners         Motte and bailey, west of St Mary's Church, Walter         Scheduled Monument         Generally unsatisfactory with major localised problems         Scrub/tree growth         Private         Weobley Castle, Weobley	LIST ENTRY NUMBER: TREND: CONTACT: CONTACT: CONTACT: TREND: TREND: CONTACT: CONTACT:	1001748 Declining No Imogen Sambrook 0121 625 6854 1001778 Declining No Imogen Sambrook 0121 625 6854
ITE NAME: DESIGNATION: CONDITION: PRINCIPAL VULNERABILITY: DWNER TYPE: DESIGNATION: CONDITION: PRINCIPAL VULNERABILITY: DWNER TYPE: DWNER TYPE: DESIGNATION: DESIGNATION:	Wall Hills Camp, Thornbury         Scheduled Monument         Extensive significant problems         Arable ploughing         Mixed, multiple owners         Motte and bailey, west of St Mary's Church, Walter         Scheduled Monument         Generally unsatisfactory with major localised problems         Scrub/tree growth         Private         Weobley Castle, Weobley         Scheduled Monument, CA         Generally satisfactory but with significant localised	LIST ENTRY NUMBER: TREND: CONTACT:	1001748 Declining No Imogen Sambrook 0121 625 6854 1001778 Declining No Imogen Sambrook 0121 625 6854

### PRIORITY CATEGORIES

### Immediate risk of further rapid deterioration or loss of fabric; no А

- Immediate risk of further rapid deterioration or loss of fabric; solution agreed but not yet В
- implemented. C Slow decay; no solution agreed.

 D Slow decay; solution agreed but F not yet implemented.
 E Under repair or in fair to good repair, but no user identified; or under threat of vacancy with no obvious new user (applicable only to buildings capable of beneficial use) use).

Repair scheme in progress and (where applicable) end use or user identified; or functionally redundant buildings with new use agreed but not yet implemented.

NOTE Last year's priority category is shown in brackets (otherwise, New Entry is noted).

- CA Conservation Area LB Listed Building LPA Local Planning Authon NP National Park RPG Registered Park and 0 SM Scheduled Monumen UA Unitary Authority WHS World Heritage Site Conservation Area Listed Building Local Planning Authority National Park Registered Park and Garden Scheduled Monument

HERITAGE AT RISK 2015 / WEST I	MIDLANDS / HEREFOR	DSHIRE, COUNTY OF (UA)			
SITE NAME:	Roman town of <i>J</i>	Ariconium, Weston under Penyar	d		
DESIGNATION:	Scheduled Monument		LIST ENTRY NUMBER:	1005364	
CONDITION:	Generally unsatisfactory with major localised problems		TREND:	Declining	
PRINCIPAL VULNERABILITY:	Arable ploughing		NEW ENTRY?:	No	
OWNER TYPE:	Private		CONTACT:	Imogen Sambrook 0121 625 6854	
SITE NAME:	Offa's Dyke: Upperton Farm, two sections extending south from Yazor, Yazor		ing 195 yards (180	g 195 yards (180 metres) and 370 yards (340 metres)	
DESIGNATION:	Scheduled Monu	ment	LIST ENTRY NUMBER:	1001736	
CONDITION:	Generally satisfactory but with significant localised problems		TREND:	Declining	
PRINCIPAL VULNERABILITY:	Arable clipping		NEW ENTRY?:	No	
OWNER TYPE:	Private, multiple	owners	CONTACT:	Alison MacDonald 0121 625 6827	
ALL STREET	SITE NAME:	Shobdon		al gardens (much modified) and mid C18	
	DESIGNATION:	Registered Park and Garden grade II, 10 LBs, 3 SMs	landscape park, part of which is open to the public. Although some garden buildings survive, their cont much altered; commercial fruit growing, a caravan chicken farm, commercial forestry and intensive ag characterise the historic park.		
	CONDITION:	Extensive significant problems			
	VULNERABILITY:	Medium			
Real President	TREND:	Stable			
and the second	NEW ENTRY ?:	No			
Historic England	OWNER TYPE:	Mixed, multiple owners			
	LIST ENTRY NUMBER:	1000894			
SITE NAME:	Kington				
DESIGNATION:	Conservation Ar	ea, 122 LBs, SM	NEW ENTRY ?:	No	
CONDITION:	Very bad		TREND:	Deteriorating	
VULNERABILITY:	Low		CONTACT:	Sarah Lowe (LPA) 01432 261950	
SITE NAME:	Ross-on-Wye, R	oss-on-Wye / Bridstow			
DESIGNATION:	Conservation Ar	ea, 151 LBs, 4 SMs	NEW ENTRY ?:	No	
CONDITION:	Very bad		TREND:	Deteriorating	
VULNERABILITY:	High		CONTACT:	Sarah Lowe (LPA) 01432 261950	
SITE NAME:	Widemarsh Con	nmon, Hereford			
DESIGNATION:	Conservation Ar	ea, 2 LBs	NEW ENTRY?:	No	
CONDITION:	Very bad		TREND:	Deteriorating	
VULNERABILITY:	High		CONTACT:	Sarah Lowe (LPA) 01432 261950	

### PRIORITY CATEGORIES

Immediate risk of further rapid deterioration or loss of fabric; no А

- Immediate risk of further rapid deterioration or loss of fabric; solution agreed but not yet В
- implemented. C Slow decay; no solution agreed.

 D Slow decay; solution agreed but F not yet implemented.
 E Under repair or in fair to good repair, but no user identified; or under threat of vacancy with no obvious new user (applicable only to buildings capable of beneficial use) use).

Repair scheme in progress and (where applicable) end use or user identified; or functionally redundant buildings with new use agreed but not yet implemented.

NOTE Last year's priority category is shown in brackets (otherwise, New Entry is noted).

- CA Conservation Area LB Listed Building LPA Local Planning Authon NP National Park RPG Registered Park and 0 SM Scheduled Monumen UA Unitary Authority WHS World Heritage Site
  - Conservation Area Listed Building Local Planning Authority National Park Registered Park and Garden Scheduled Monument

#### SHROPSHIRE (UA)

© Historic England	OCCUPANCY: PRIORITY CATEGORY: OWNER TYPE: LIST ENTRY NUMBER:	N/A A (A) Private 1020662 and 1175344	Contact: John Tiernan 0121 625 6839
© Historic England	PRIORITY CATEGORY: OWNER TYPE:	A (A) Private	
			scheme.
PBC:	OCCUPANCY:	N/A	scheme.
			scheme.
to all it.	CONDITION:	Very bad	England funding may be available via existing Stewardship scheme.
Exal I	DESIGNATION:	Scheduled Monument and Listed Building grade II, 2 LBs, CA	undermined masonry. A survey was commissioned by Historic England as a basis for designing a programme of urgent repair works for discussion with the owner. Natura
	SITE NAME:	Alberbury Castle, Alberbury, Alberbury with Cardeston	Remains of tower keep from C13 castle. Rapidly eroding with rampant ivy cover and mortar erosion and
	LIST ENTRY NUMBER:	1006285 and 1366883	Contact: Sarah Lewis 0121 625 6886
- 0	OWNER TYPE:	Private	
© Historic England Archive	PRIORITY CATEGORY:	A (A)	
	OCCUPANCY:	N/A	
NWA BEEN AND	CONDITION:	Poor	
	DESIGNATION:	Scheduled Monument and Listed Building grade I, part in LB grade II	from high level. The owner is considering consolidation an re-roofing for domestic use.
	SITE NAME:	Wattlesborough Castle (uninhabited parts), Alberbury with Cardeston	Remains of a large square tower of castle with fine quality detailing, now without roof. Probably late C13 for Sir Robert Corbet. There has been a recent fall of masonry

	SITE NAME:	Barn to west of Hall Farmhouse, Aston Eyre	Used as a barn for many years, this building is in fact a medieval hall with a solar wing and dates from the CI5.
	DESIGNATION:	Listed Building grade II*	Consent has been given for conversion back to residential use. The owner is carrying out repairs and has undertaken
	CONDITION:	Poor	a detailed recording of the stonework. Structural repairs and re-roofing have been carried out so the building is now
	OCCUPANCY:	Vacant/not in use	wind and weather proof.
	PRIORITY CATEGORY:	F (F)	
	OWNER TYPE:	Private	
	LIST ENTRY NUMBER:	1053205	Contact: Sarah Lewis 0121 625 6886

© Historic England Archive	



SITE NAME:

DESIGNATION:

CONDITION:

OCCUPANCY:

OWNER TYPE:

PRIORITY CATEGORY:

LIST ENTRY NUMBER:

© Historic England

and the second	SITE NAME:	Rockley Farmhouse, Chirbury with Brompton	Early C17 farmhouse with mid C20 alterations. The farmhouse is run-down but watertight. It is in need of basic
	DESIGNATION:	Listed Building grade II*	repair and maintenance work.
	CONDITION:	Poor	
1-1-	OCCUPANCY:	Occupied/in use	
· · · · · · · · · · · · · · · · · · ·	PRIORITY CATEGORY:	C (C)	
	OWNER TYPE:	Commercial company	
Historic England Archive	LIST ENTRY NUMBER:	1054405	Contact: John Yates 0121 625 6846

48 Mill Street, Bridgnorth

Vacant/not in use

Fair

E (E)

Private

1177762

Listed Building grade II\*, CA

### PRIORITY CATEGORIES

©Н

- Immediate risk of further rapid deterioration or loss of fabric; no А
- solution agreed. Immediate risk of further rapid deterioration or loss of fabric; В solution agreed but not yet implemented.
- C Slow decay; no solution agreed.
- Slow decay; solution agreed but F not yet implemented.

D

Е

- Under repair or in fair to good repair, but no user identified; or under threat of vacancy with no obvious new user (applicable only to buildings capable of beneficial use).
- Repair scheme in progress and (where applicable) end use or user identified; or functionally redundant buildings with new use agreed but not yet implemented.
- NOTE Last year's priority category is shown in brackets (otherwise, New Entry is noted).

c1675, this three storey building forms part of a

building fronting the road was in poor condition but extensive repairs have been completed with the benefit of

vacant, but the owners have plans for re-use and the building will be removed from the Register when it is

occupied once more.

Contact: John Tiernan 0121 625 6839

a Historic England grant. This part of the property is still

commercial premises used as an antique centre. The oldest

### ABBREVIATIONS

- CA LB
- LPA
- Conservation Area Listed Building Local Planning Authority National Park NP RPG
  - Registered Park and Garden Scheduled Monument
- SM

UA Unitary Authority WHS World Heritage Site

HERITAGE AT RISK 2015 / WEST I		· · /		
	SITE NAME:	Trinity Hospital, Hospital Lane, Clun	Known as The Hospital of the Holy and Undivided Trinit these almshouses were founded in 1607 by Henry	
	DESIGNATION:	Listed Building grade II*, CA	Howard, Earl of Northampton and built in 1618. A Warden's house and chapel were added in the second half	
	CONDITION:	Poor	of the C19. Parts of the perimeter wall - which incorporates a mortuary and encloses the building complex	
A STREET	OCCUPANCY:	N/A	- are in very poor condition and some sections have	
	PRIORITY CATEGORY:	C (New entry)	collapsed. Large sections of the wall are colonised by vegetation and saplings which threatens further instability	
	OWNER TYPE:	Charity (non-heritage)	and loss of integrity.	
© Historic England	LIST ENTRY NUMBER:	1054455	Contact: John Tiernan 0121 625 6839	
	SITE NAME:	Old Hall and attached garden wall, Old Marton, Ellesmere Rural	Large farmhouse, mid to late C16 with later additions and alterations. Timber-framed with painted brick and rendered infill. The owner has repaired the roof and	
	DESIGNATION:	Listed Building grade II*	repairs to the timber frame and infill panels have commenced. The adjoining C18 garden wall, of red brick	
	CONDITION:	Poor	with moulded stone coping, has partially collapsed.	
	OCCUPANCY:	Vacant/not in use		
	PRIORITY CATEGORY:	F (F)		
	OWNER TYPE:	Private		
© Historic England	LIST ENTRY NUMBER:	307787	Contact: Sarah Lewis 0121 625 6886	
and the second	SITE NAME:	Ludlow town walls, Ludlow	Medieval town wall in multiple ownership. Historic England	
	DESIGNATION:	Scheduled Monument and Listed Buildings - 8 grade II, 2 CAs	has helped to fund a town walls management plan and the repair of substantial sections in local authority ownership. A Town Walls Trust has been established to promote the	
	CONDITION:	Poor	protection and care of the walls. A major section of wall	
	OCCUPANCY:	N/A	below the parish church collapsed in spring 2013, responsibility for repair is under dispute. Other small	
	PRIORITY CATEGORY:	C (C)	collapses have taken place on the south section where ownership is also disputed.	
	OWNER TYPE:	Mixed, multiple owners		
© Historic England	LIST ENTRY NUMBER:	1006278 and 1219038; 1289747; 1291656; 1202827; 1202825: 1202826: 1219077;	Contact: Sarah Lewis 0121 625 6886	

	SITE NAME:	Remains of Lea Castle at Lower Lea Farm, Lea, Lydham	Fragmentary remains of a C12 castle surviving in the middle of a working farm. This was formerly a castle of the Bishops
	DESIGNATION:	Scheduled Monument and Listed Building grade II, 2 LBs	of Hereford. Victorian house abuts the castle remains which are heavily overgrown. Urgent need to reduce ivy growth, to be followed by repair and consolidation of
A 17 4 23 4 20 /	CONDITION:	Poor	masonry. An application for Historic England grant aid is expected.
	OCCUPANCY:	N/A	expected.
	PRIORITY CATEGORY:	C (C)	
	OWNER TYPE:	Private	
© Historic England L	LIST ENTRY NUMBER:	1021064 and 1054509	Contact: John Tiernan 0121 625 6839

1202825; 1202826; 1219077;

1282007



States -	SITE NAME:	Charlcotte Furnace, Neenton	CI7 blast furnace for the manufacture of pig iron from
	DESIGNATION:	Scheduled Monument	ironstone, using charcoal as fuel. A relic of the long extinct local iron industry. There are structural problems and areas
	CONDITION:	Poor	of unconsolidated masonry in need of long term repair. Temporary propping has been carried out and
A CONTRACTOR	OCCUPANCY:	N/A	management agreements have been used to control
	PRIORITY CATEGORY:	D (D)	vegetation but a longer term repair solution is needed.
12	OWNER TYPE:	Private	
	LIST ENTRY NUMBER:	1004785	Contact: Jenny Marriott 01691 780677

© Historic England

### PRIORITY CATEGORIES

Immediate risk of further rapid deterioration or loss of fabric; no А

- Immediate risk of further rapid deterioration or loss of fabric; solution agreed but not yet В implemented.
- C Slow decay; no solution agreed.

 D Slow decay; solution agreed but F not yet implemented.
 E Under repair or in fair to good repair, but no user identified; or under threat of vacancy with no obvious new user (applicable only to buildings capable of beneficial use) use).

Repair scheme in progress and (where applicable) end use or user identified; or functionally redundant buildings with new use agreed but not yet implemented.

NOTE Last year's priority category is shown in brackets (otherwise, New Entry is noted).

- CA Conservation Area LB Listed Building LPA Local Planning Authon NP National Park RPG Registered Park and 0 SM Scheduled Monumen UA Unitary Authority WHS World Heritage Site Conservation Area Listed Building Local Planning Authority National Park Registered Park and Garden Scheduled Monument

	SITE NAME:	Pentre Isaf, Oswestry	Pentre Isaf is a farm complex with an attractive courtyard
	DESIGNATION:	Listed Building grade II*	of outbuildings. The grade II* stone farmhouse is CI7 but hides within it a CI5 timber-framed hall. The owner is
-	CONDITION:	Fair	making good progress with a comprehensive programme of repairs.
	OCCUPANCY:	Vacant/not in use	
TIME	PRIORITY CATEGORY:	F (F)	
	OWNER TYPE:	Private	
	LIST ENTRY NUMBER:	1054276	Contact: Sarah Lewis 0121 625 6886

© Historic England

<b>新</b> ""	SITE NAME:	Pitchford Hall, Pitchford	A large timber- framed country house built c1560-70 for
L	DESIGNATION:	Listed Building grade I, RPG grade II	Adam Ottley but with an earlier C14 or C15 core. This is an outstanding example of a timber- framed building. The owner has completed some works but maintenance of the
	CONDITION:	Fair	roof, rainwater goods and infill panels is required. The property is vacant, but discussions have been opened
	OCCUPANCY:	Vacant/not in use	about a maintenance regime and the development of plans
	PRIORITY CATEGORY:	C (C)	for re-use.
	OWNER TYPE:	Private	
	LIST ENTRY NUMBER:	1177907	Contact: Sarah Lewis 0121 625 6886

© Historic England



© Historic England



SITE NAME:

DESIGNATION:

CONDITION:

OCCUPANCY.

OWNER TYPE:

PRIORITY CATEGORY:

LIST ENTRY NUMBER:

grade II, CA

Vacant/not in use

Poor

B(A)

1367373

LIST ENTRY NOMBER:	11//90/	Contact: Sarah Lewis 0121 625 6886
SITE NAME:	Nag's Head engine house, Pontesbury	An engine house on the Pontesford coalfield which provided coal for the Pontesford lead smelters which
DESIGNATION:	Scheduled Monument	served the south Shropshire lead mines. The building is in very poor condition and invasion of the structure by ivy
CONDITION:	Very bad	and overhanging trees is an additional threat. The monument has been identified as part of a project in the
OCCUPANCY:	N/A	Stiperstones and Corndon Hill Landscape Partnership funded by the Heritage Lottery Fund. A survey, record and design of a repair programme have been complete
PRIORITY CATEGORY:	A (A)	
OWNER TYPE:	Private	and negotiations are underway with the owner.
LIST ENTRY NUMBER:	1018467	Contact: John Tiernan 0121 625 6839

An elegant country house, mainly C18 extended in the Brogyntyn Hall, Brogyntyn Park, Selattyn and Gobowen C19; most of the interior is of this date. The property stands at the centre of the grade II park with pleasure Listed Building grade II\*, RPG grounds, a walled garden, lodges, cottages and model farm. Last used as offices, the property has been unoccupied for over a decade. Rainwater and dry rot are the principal threats. Current ownership does not include the whole of the park. Planning permission for an enabling development of housing in the grounds has been permitted to secure the repair of the hall subject to a S.106 agreement. Commercial company

Contact: Sarah Lewis 0121 625 6886

© Historic England



	SITE NAME:	Town walls, Shrewsbury	Medieval town walls C13. Coursed and squared sandstone.
	DESIGNATION:	Scheduled Monument, CA	The defences are subject to ongoing repair but certain sections are deteriorating. Soft sandstone continues to
No.	CONDITION:	Poor	weather and erode along roadsides and scrub is affecting the base of the walls in some areas. A Conservation
19	OCCUPANCY:	N/A	Management Plan has been produced and actions from this
14	PRIORITY CATEGORY:	D (C)	should now be implemented.
T	OWNER TYPE:	Local authority, multiple owners	
	LIST ENTRY NUMBER:	1003710	Contact: Imogen Sambrook 0121 625 6854

© Historic England

### PRIORITY CATEGORIES

- Immediate risk of further rapid deterioration or loss of fabric; no А
- solution agreed. Immediate risk of further rapid deterioration or loss of fabric; В solution agreed but not yet implemented.
- C Slow decay; no solution agreed.
- Slow decay; solution agreed but F not yet implemented.

D

Е

Under repair or in fair to good repair, but no user identified; or under threat of vacancy with no obvious new user (applicable only to buildings capable of beneficial use).

Repair scheme in progress and (where applicable) end use or user identified; or functionally redundant buildings with new use agreed but not yet implemented.

NOTE Last year's priority category is shown in brackets (otherwise, New Entry is noted).

- Conservation Area Listed Building Local Planning Authority National Park CA
- LB I PA
- NP
- RPG Registered Park and Garden Scheduled Monument
- SM
- UA WHS Unitary Authority World Heritage Site

	SITE NAME:	Apprentice House of former Ditherington Flax Mill, Spring Gardens, Ditherington, Shrewsbury	Former apprentice house for flaxmill circa 1812, now disused. Historic England is working in partnership with t Local Authority. Outline planning approval was secured f the whole site in 2010, and this will form the basis of the
	DESIGNATION:	Listed Building grade II*, CA	masterplan and future redevelopment proposals. The Friends group is flourishing.
	CONDITION:	Poor	6 I 6
	OCCUPANCY:	Vacant/not in use	
	PRIORITY CATEGORY:	D (D)	
© Historic England	OWNER TYPE:	Government or agency	
	LIST ENTRY NUMBER:	1254855	Contact: John Yates 0121 625 6846
	SITE NAME:	Former Ditherington Flax Mill and attached former malt kiln, flax dressing building and flax warehouse, Spring Gardens, Ditherington, Shrewsbury	Former flax mill, five storeys, built 1797 as the first iron frame structure in the world. Converted to maltings in 1897. Also includes the flax dressing building c 1803 and a flax warehouse. Historic England is working in partnership with the Local Authority. Outline planning approval was
	DESIGNATION:	Listed Building grade I, CA	secured for the whole site in 2010, and this will form the basis of the masterplan and future redevelopment
	CONDITION:	Poor	proposals. A masterplan for the site was approved in 2010. A Heritage Lottery Fund grant has been awarded, and the
	OCCUPANCY:	Vacant/not in use	project design is currently under review. The Friends group
© Historic England	PRIORITY CATEGORY:	B (B)	is flourishing.
	OWNER TYPE:	Government or agency	
	LIST ENTRY NUMBER:	1270576	Contact: John Yates 0121 625 6846
	SITE NAME:	Stove House and Dye House at former Ditherington Flax Mill, Spring Gardens, Ditherington, Shrewsbury	Former drying stove house and dye house of flax mill, r disused. These buildings are an early and significant component of the flax mill complex. Historic England is working in partnership with the Local Authority. Outlin
	DESIGNATION:	Listed Building grade II*, CA	planning approval was secured for the whole site in 2010,
and the second s		,, _,	and this will form the basis of the masterplan and future
	CONDITION:	Poor	and this will form the basis of the masterplan and future redevelopment proposals. The Friends group is flourishing.
	CONDITION: OCCUPANCY:		
		Poor	
© Historic England	OCCUPANCY:	Poor Vacant/not in use	
© Historic England	OCCUPANCY: PRIORITY CATEGORY:	Poor Vacant/not in use B (B)	
© Historic England	OCCUPANCY: PRIORITY CATEGORY: OWNER TYPE:	Poor Vacant/not in use B (B) Government or agency	Contact: John Yates 0121 625 6846 Country house, 1822-28 by Sir John Soane. After decades of neglect, compulsorily purchased by the Local Planning
© Historic England	OCCUPANCY: PRIORITY CATEGORY: OWNER TYPE: LIST ENTRY NUMBER:	Poor Vacant/not in use B (B) Government or agency 1270566 Pell Wall Hall, Newport Road,	Contact: John Yates 0121 625 6846 Country house, 1822-28 by Sir John Soane. After decades of neglect, compulsorily purchased by the Local Planning Authority and passed to a trust who repaired the building shell and restored structural elements of the original Soane building with Historic England grant. The property has
© Historic England	OCCUPANCY: PRIORITY CATEGORY: OWNER TYPE: LIST ENTRY NUMBER: SITE NAME:	Poor Vacant/not in use B (B) Government or agency 1270566 Pell Wall Hall, Newport Road, Sutton upon Tern Listed Building grade II*, RPG	redevelopment proposals. The Friends group is flourishing. Contact: John Yates 0121 625 6846 Country house, 1822-28 by Sir John Soane. After decades of neglect, compulsorily purchased by the Local Planning Authority and passed to a trust who repaired the building shell and restored structural elements of the original Soane building with Historic England grant. The property has changed hands several times. There has been some
© Historic England	OCCUPANCY: PRIORITY CATEGORY: OWNER TYPE: LIST ENTRY NUMBER: SITE NAME: DESIGNATION:	Poor Vacant/not in use B (B) Government or agency 1270566 Pell Wall Hall, Newport Road, Sutton upon Tern Listed Building grade II*, RPG grade II	Contact: John Yates 0121 625 6846 Country house, 1822-28 by Sir John Soane. After decades of neglect, compulsorily purchased by the Local Planning Authority and passed to a trust who repaired the building shell and restored structural elements of the original Soane building with Historic England grant. The property has
© Historic England	OCCUPANCY: PRIORITY CATEGORY: OWNER TYPE: LIST ENTRY NUMBER: SITE NAME: DESIGNATION: CONDITION:	Poor Vacant/not in use B (B) Government or agency 1270566 Pell Wall Hall, Newport Road, Sutton upon Tern Listed Building grade II*, RPG grade II Fair	redevelopment proposals. The Friends group is flourishing. Contact: John Yates 0121 625 6846 Country house, 1822-28 by Sir John Soane. After decades of neglect, compulsorily purchased by the Local Planning Authority and passed to a trust who repaired the building shell and restored structural elements of the original Soane building with Historic England grant. The property has changed hands several times. There has been some
P Historic England          © Historic England	OCCUPANCY: PRIORITY CATEGORY: OWNER TYPE: LIST ENTRY NUMBER: SITE NAME: DESIGNATION: CONDITION: OCCUPANCY:	Poor Vacant/not in use B (B) Government or agency 1270566 Pell Wall Hall, Newport Road, Sutton upon Tern Listed Building grade II*, RPG grade II Fair Vacant/not in use	redevelopment proposals. The Friends group is flourishing. Contact: John Yates 0121 625 6846 Country house, 1822-28 by Sir John Soane. After decades of neglect, compulsorily purchased by the Local Planning Authority and passed to a trust who repaired the building shell and restored structural elements of the original Soane building with Historic England grant. The property has changed hands several times. There has been some

PRIORITY CATEGORIES

- Immediate risk of further rapid deterioration or loss of fabric; no А
- B Immediate risk of further rapid deterioration or loss of fabric; solution agreed.
   C Slow decay; no solution agreed.

 D Slow decay; solution agreed but F not yet implemented.
 E Under repair or in fair to good repair, but no user identified; or under threat of vacancy with no obvious new user (applicable only to buildings capable of beneficial use) use).

Repair scheme in progress and (where applicable) end use or user identified; or functionally redundant buildings with new use agreed but not yet implemented.

NOTE Last year's priority category is shown in brackets (otherwise, New Entry is noted).

- CA Conservation Area LB Listed Building LPA Local Planning Authon NP National Park RPG Registered Park and 0 SM Scheduled Monumen UA Unitary Authority WHS World Heritage Site Conservation Area Listed Building Local Planning Authority National Park Registered Park and Garden Scheduled Monument



No. of Street,	SITE NAME:	Hawkstone Windmill, Hawkstone Park, Weston- under-Redcastle	Late C18 windmill located just outside the registered park at Hawkstone Hall which was designed by William Emes in the mid C18. The windmill sits above the Hawk Lake in the
	DESIGNATION:	Listed Building grade II*	part of the Park which is now a golf course and benefits from extensive views. The building is boarded up, internal
	CONDITION:	Poor	machinery and floor structures have largely collapsed though principal floor beams survive. A temporary roof
	OCCUPANCY:	Vacant/not in use	erected in 1996 has saved the building but its condition is
	PRIORITY CATEGORY:	C (C)	deteriorating.
	OWNER TYPE:	Commercial company	
	LIST ENTRY NUMBER:	1264219	Contact: Jenny Marriott 01691 780677

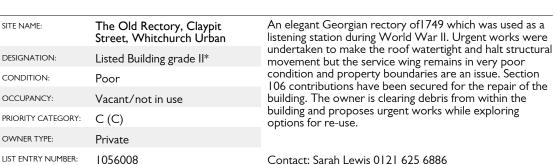


© Historic England Archive

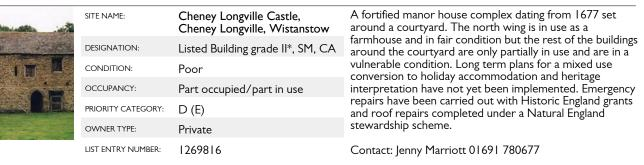
© Historic England

	SITE NAME:	Red Castle, Hawkstone Park, Weston-under-Redcastle	Remains of C12/C13 medieval castle in a largely restored C18 landscape. Masonry in vulnerable condition and
	DESIGNATION:	Scheduled Monument and Listed Buildings - 2 grade II, RPG grade I	deteriorating. Invasive vegetation needs to be brought under control. A management plan for the site is nearing completion and its recommednations will be assessed and implemented as appropriate.
	CONDITION:	Poor	
	OCCUPANCY:	Vacant/not in use	
	PRIORITY CATEGORY:	A (C)	
	OWNER TYPE:	Commercial company	
	LIST ENTRY NUMBER:	1020850 and 1237180; 1264271	Contact: Jenny Marriott 01691 780677





© Historic England



© Historic England



SITE NAME:	Hargreaves Farmhouse, Winnington, Wollaston	Timber-framed farmhouse dating from early CI7 with CI9 additions including a stone extension. The property has
DESIGNATION:	Listed Building grade II*	been unoccupied for over 20 years and is very dilapidated. The roof is holed, many infill panels are missing and parts of
CONDITION:	Very bad	the frame have collapsed. The erection of scaffolding has provided support and a temporary roof so that the
OCCUPANCY:	Vacant/not in use	structure is protected and dry. The property is currently
PRIORITY CATEGORY:	C (C)	for sale.
OWNER TYPE:	Private	
LIST ENTRY NUMBER:	1055173	Contact: Bill Klemperer 0121 625 6847

© Historic England

PRIORITY CATEGORIES

- Immediate risk of further rapid deterioration or loss of fabric; no
- solution agreed. Immediate risk of further rapid В deterioration or loss of fabric; solution agreed but not yet implemented.
- C Slow decay; no solution agreed.
- Slow decay; solution agreed but F not yet implemented. Under repair or in fair to good

D

Е

repair, but no user identified; or under threat of vacancy with no obvious new user (applicable only to buildings capable of beneficial use)

Repair scheme in progress and (where applicable) end use or user identified; or functionally redundant buildings with new use agreed but not yet implemented.

NOTE Last year's priority category is shown in brackets (otherwise, New Entry is noted).

- Conservation Area Listed Building
- LB I PA
- Local Planning Authority National Park NP
- Registered Park and Garden Scheduled Monument RPG
- SM ŬA
- Unitary Authority World Heritage Site WHS
- 18

	SITE NAME:	Snailbeach New Smeltmill, Worthen with Shelve	The monument comprises a smelt mill and slag mill built in 1862 for the Snailbeach Mining Company. The slag mill
	DESIGNATION:	Scheduled Monument and Listed Buildings - 2 grade II	has been stabilised but standing remains of the smelt mill furnaces are in very poor condition due to invasive uncontrolled vegetation. Extensive vegetation clearance
	CONDITION:	Very bad	and emergency propping has been carried out under an Historic England Management Agreement.
	OCCUPANCY:	N/A	
	PRIORITY CATEGORY:	B (B)	
	OWNER TYPE:	Private	
© Historic England	LIST ENTRY NUMBER:	1017764 and 1307989; 1055031	Contact: Jenny Marriott 01691 780677



	SITE NAME:	Candle House, Snailbeach Lead Mine, Worthen with Shelve	This building is part of the scheduled site of the Snailbeach Lead Mine and was where miners collected their candles
	DESIGNATION:	Scheduled Monument and Listed Buildings - 10 grade II, LB grade II, CA	before going underground. It dates from the early C19 and is constructed from coursed rubble with brick dressings under a Welsh slate roof. The structure is very simple and substantially intact, but with large holes in the roof and in a
	CONDITION:	Very bad	derelict state. Subject to the owner's agreement, it is hoped that the building may be acquired by the Shropshi Mines Trust and reunited with the other mining structure
	OCCUPANCY:	Vacant/not in use	
	PRIORITY CATEGORY:	A (A)	which have already been restored with grant aid.
B-Iodo	OWNER TYPE:	Private	
	LIST ENTRY NUMBER:	1014866 and 1261135; 1055011; 1055012; 1176609; 1176636; 1176648; 1176660;	Contact: Sarah Lewis 0121 625 6886



and the second second	SITE NAME:	Church of St Catherine, Tugford	This CI2 century church has a nave and chancel with a raised west tower and a south porch. Urgent works are
	DESIGNATION:	Listed Place of Worship grade II*	required to address high level masonry repairs, the renew of roof coverings, rainwater goods and the installation of a
TTT	CONDITION:	Poor	subterranean drainage system. A grant has been awarded under the Listed Places of Worship Roof Repairs Fund in
11	PRIORITY CATEGORY:	D (New entry)	March 2015 and repair works are anticipated to start or
	OWNER TYPE:	Religious organisation	site in autumn 2015.
	LIST ENTRY NUMBER:	1383393	Contact: John Tiernan 0121 625 6839

© Historic England

© Historic England

This C12 century church consists of a nave and chancel SITE NAME: Church of St Mary, Ashford Carbonel with a west end bellcote and a south porch. Both the nave and chancel are original but were subsequently extended Listed Place of Worship grade within the first century of construction. The church was DESIGNATION: II\*, CA restored by Ewan Christian in 1881-2 during which time the roofs were recovered with stone tiles laid in diminishing CONDITION: Poor courses: tile fixings on the nave north slope are now failing PRIORITY CATEGORY: and tiles are starting to slide off. A Heritage Lottery Fund D (New entry) grant has been awarded and works to re-lay the nave north OWNER TYPE: Religious organisation slope and porch roof are anticipated to start on site in spring 2016. LIST ENTRY NUMBER: 1383628 Contact: John Tiernan 0121 625 6839

© Historic England

16 · ·	SITE NAME:	Church of St Mary, Bitterley	This late C13 church consisting of a nave and chancel and west tower was heavily restored by Thomas Nicholson between 1880 and 1881: he added the timber south porcl and the timber framed top stage of the tower and its shor broad shingled spire. All of the roofs and the spire
	DESIGNATION:	Listed Place of Worship grade II*	
	CONDITION:	Poor	
	PRIORITY CATEGORY:	C (New entry)	coverings are failing and require renewal as do the cast iron
+ ii	OWNER TYPE:	Religious organisation	rainwater goods. The surface water drainage system is largely ineffective and also needs to be replaced. Limite
	LIST ENTRY NUMBER:	1383652	high level masonry repairs are also required.
- M			Contact: John Tiernan 0121 625 6839

1366969; 1367007; 1055013

© Historic England

#### PRIORITY CATEGORIES

Immediate risk of further rapid deterioration or loss of fabric; no А

D

Е

- solution agreed. Immediate risk of further rapid deterioration or loss of fabric; В solution agreed but not yet implemented.
- C Slow decay; no solution agreed.
- Slow decay; solution agreed but  $\ \ F$  not yet implemented.
- Under repair or in fair to good repair, but no user identified; or under threat of vacancy with no obvious new user (applicable only to buildings capable of beneficial use).

Repair scheme in progress and (where applicable) end use or user identified; or functionally redundant buildings with new use agreed but not yet implemented.

#### NOTE Last year's priority category is shown in brackets (otherwise, New Entry is noted).

# ABBREVIATIONS

Conservation Area Listed Building CA LB

- I PA
  - Local Planning Authority National Park NP
  - RPG Registered Park and Garden Scheduled Monument
  - SM
  - ŬA Unitary Authority World Heritage Site WHS

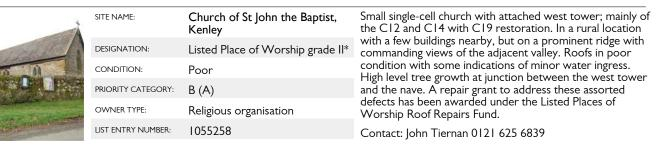
19

1-10-	SITE NAME:	Parish Church, Boraston	This C12 century church was mostly rebuilt between 1884
	DESIGNATION:	Listed Place of Worship grade II, CA	and 1887 by Henry Curzon at the expense of Lord Northwick of Burford House. Built as a chapel of Burford, it consists of a nave with a west tower and shingled spire, a
in the second	CONDITION:	Poor	south porch and an apsidal chancel. Differential settlement has occurred at the east end of the church and is thought
	PRIORITY CATEGORY:	C (New entry)	to be the result of ineffective surface water drainage. Parts
LINERAL	OWNER TYPE:	Religious organisation	of the plain clay tile roof coverings need attention and the oak shingle covering to the spire requires renewal.
Some Alternation	LIST ENTRY NUMBER:	1383416	Contact: John Tiernan 0121 625 6839

© Historic England

	SITE NAME:	Heath Chapel, Stoke St Milborough, Heath	This small Norman chapel consists of a nave and lower chancel with broad full height clasping buttresses and
1	DESIGNATION:	Listed Place of Worship grade I, SM	lesenes, a continuous mid-height string course, tiny round head windows and a richly decorated south doorway. The church was repaired following the Society for the
	CONDITION:	Poor	Protection of Ancient Buildings principles by Basil Stallybrass in 1912. A repairs scheme to re-lay the chancel
	PRIORITY CATEGORY:	D (C)	roof has recently been completed but works to renew the
	OWNER TYPE:	Religious organisation	nave roof covering, to carry out assorted masonry consolidation and repointing works and install a surface
	LIST ENTRY NUMBER:	1383722	water drainage system are still urgently required.
gland			Contact: John Tiernan 0121 625 6839

© Historic Engla



© Historic England

	SITE NAME:	Church of the Holy Trinity, Minsterley	This church was built as a chapel of Westbury between 1688-9 and consists of a nave and chancel in one with a
	DESIGNATION:	Listed Place of Worship grade II*	west end bellcote and a south porch. Its use of classical and baroque elements, the extensive use of brickwork, raking buttresses without offsets and steeply pitched tiled roof creates an attractive if unusual composition. The use of Portland cement based mortar in conjunction with soft rec
L X	CONDITION:	Poor	
	PRIORITY CATEGORY:	D (New entry)	
	OWNER TYPE:	Religious organisation	bricks and Grinshill ashlar is causing the masonry to decay at an accelerated rate. The latest Quinquennial Inspection
	LIST ENTRY NUMBER:	1055228	report makes recommendations for dealing with these and other defects.

© Historic England



SITE NAME:	Church of St John the Baptist, Myndtown	This small medieval church consists of a nave and chancel with a west end bellcote and a timber framed south porch
DESIGNATION:	Listed Place of Worship grade II*	which was reconstructed in 1859. The slated roofs and rainwater goods are in very poor condition and the gable
CONDITION:	Poor	abutment between nave and chancel roof is defective and requires reconstruction. The north side of the church is
PRIORITY CATEGORY:	C (C)	covered by a rough cast render which is in poor condition
OWNER TYPE:	Religious organisation	and there is extensive cracking to the interior.
LIST ENTRY NUMBER:	1054598	Contact: John Tiernan 0121 625 6839

© Historic England

# PRIORITY CATEGORIES

Immediate risk of further rapid deterioration or loss of fabric; no А

- solution agreed. Immediate risk of further rapid deterioration or loss of fabric; В solution agreed but not yet implemented.
- C Slow decay; no solution agreed.
- Slow decay; solution agreed but F not yet implemented.

D

Е

Under repair or in fair to good repair, but no user identified; or under threat of vacancy with no obvious new user (applicable only to buildings capable of beneficial use).

Repair scheme in progress and (where applicable) end use or user identified; or functionally redundant buildings with new use agreed but not yet implemented.

NOTE Last year's priority category is shown in brackets (otherwise, New Entry is noted).

Contact: John Tiernan 0121 625 6839

- Conservation Area Listed Building Local Planning Authority National Park CA
- LB LPA
- NP RPG
- Registered Park and Garden Scheduled Monument
- SM
- UA Unitary Authority WHS World Heritage Site

		(- )	
12	SITE NAME:	Church of St John the Baptist, Nash	This CI3 church with a nave and chancel under one continuous roof and west tower was built in a single phase
	DESIGNATION:	Listed Place of Worship grade II*	of works. Built as a chapel of Burford, it was given a broached spire in the C14 and a north aisle in 1865. The
and als	CONDITION:	Poor	nave roof structure also dates from C19 and sections of the plaster infill panels between the rafters have started to
	PRIORITY CATEGORY:	C (New entry)	become detached and fall to the floor without warning.
I start I	OWNER TYPE:	Religious organisation	The nave, chancel and north aisle roofs are all affected. Parts of the north aisle timber floor have failed due to
and the	LIST ENTRY NUMBER:	1383565	damp conditions and the spire timber cladding all requires renewal.
			renewai.

© Historic England

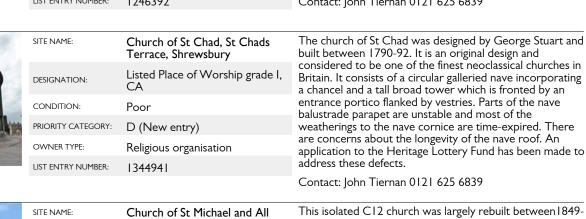
© Historic England



			Contact. John Theman 0121 025 0057
T	SITE NAME:	Abbey Church of the Holy Cross, Abbey Foregate, Shrewsbury	The parish church of the Holy Cross was formed by the nave and west tower of the former Benedictine Abbey Church. C17 and C19 additions explain the present
	DESIGNATION:	Listed Place of Worship grade I, CA	configuration and appearance of the church, which was constructed in red sandstone: there are assorted defects associated with the variable quality of some of the
	CONDITION:	Poor	particular building stones used. Parts of the chancel and transept parapets are in urgent need of repair and renewal.
	PRIORITY CATEGORY:	C (C)	
	OWNER TYPE:	Religious organisation	
	LIST ENTRY NUMBER:	1246392	Contact: John Tiernan 0121 625 6839

Contact: John Tiernan 0121 625 6839

© Historic England



SITE NAME:	Church of St Michael and All Angels, Smethcott	This isolated C12 church was largely rebuilt between 1849- 50 by J P Harrison in a Decorated style and incorporates
DESIGNATION:	Listed Place of Worship grade II	medieval walling and some C12 features. The church consists of a chancel and a nave with a south porch and a
CONDITION: PRIORITY CATEGORY:	Poor	west end bellcote. The roofs are covered by plain clay tiles interspersed with courses of scalloped tiles which are all
	C (New entry)	are now in need of relaying. Rainwater goods are both
OWNER TYPE:	Religious organisation	inadequate and defective and in need of complete renewal. A new surface water drainage installation is also required.
LIST ENTRY NUMBER:	777	Contact: John Tiernan 0121 625 6839

© Historic England



	SITE NAME:	Church of St Lucia, Upton Magna	This CI2 church has a chancel and a nave with a west tower and a south porch. Some of the primary masonry
	DESIGNATION:	Listed Place of Worship grade II*, CA	survives in the chancel but the church was substantially rebuilt and enriched by the architect G E Street between 1860-1. The condition of the plaster infill ceiling
	CONDITION:	Poor	panels to the nave and north aisle roofs is fragile and hazardous to those who use the church. There is water
	PRIORITY CATEGORY:	C (New entry)	ingress at the nave roof abutment to the tower and
	OWNER TYPE:	Religious organisation	defective drainage is responsible for damp walls at a low level.
	LIST ENTRY NUMBER:	1267600	Contact: John Tiernan 0121 625 6839

© Historic England

# PRIORITY CATEGORIES

- Immediate risk of further rapid deterioration or loss of fabric; no А
- solution agreed. Immediate risk of further rapid В deterioration or loss of fabric; solution agreed but not yet implemented.
- C Slow decay; no solution agreed.
- Slow decay; solution agreed but F not yet implemented.

D

Е

Under repair or in fair to good repair, but no user identified; or under threat of vacancy with no obvious new user (applicable only to buildings capable of beneficial use).

Repair scheme in progress and (where applicable) end use or user identified; or functionally redundant buildings with new use agreed but not yet implemented.

NOTE Last year's priority category is shown in brackets (otherwise, New Entry is noted).

- CA
- LB LPA
- Conservation Area Listed Building Local Planning Authority National Park NP
- RPG Registered Park and Garden Scheduled Monument
- SM
- UA Unitary Authority WHS World Heritage Site

SITE NAME: Little Shrawardine motte and bailey castle, Alberbury with Cardeston			
DESIGNATION:	Scheduled Monument	LIST ENTRY NUMBER:	1019198
CONDITION:	Generally unsatisfactory with major localised problems	TREND:	Declining
PRINCIPAL VULNERABILITY:	Natural erosion - extensive	NEW ENTRY?:	No
OWNER TYPE:	Private	CONTACT:	Jenny Marriott 01691 780677
SITE NAME:	Ringwork 540 metres north of Lane Farm, Alberbu	ry with Cardeston	
DESIGNATION:	Scheduled Monument	LIST ENTRY NUMBER:	1019831
CONDITION:	Generally unsatisfactory with major localised problems	TREND:	Unknown
PRINCIPAL VULNERABILITY:	Arable ploughing	NEW ENTRY?:	No
OWNER TYPE:	Private	CONTACT:	Jenny Marriott 01691 780677
SITE NAME:	Stanwardine moated site and associated fishpond, E	Baschurch	
DESIGNATION:	Scheduled Monument	LIST ENTRY NUMBER:	1017240
CONDITION:	Generally unsatisfactory with major localised problems	TREND:	Declining
PRINCIPAL VULNERABILITY:	Scrub/tree growth	NEW ENTRY?:	No
OWNER TYPE:	Private	CONTACT:	Jenny Marriott 01691 780677
SITE NAME:	Lower Cleeton moat, a moat and fishponds 380 me	etres south east of	Cleeton Court, Bitterley
DESIGNATION:	Scheduled Monument	LIST ENTRY NUMBER:	1010496
CONDITION:	Generally satisfactory but with significant localised problems	TREND:	Declining
PRINCIPAL VULNERABILITY:	Scrub/tree growth	NEW ENTRY?:	No
OWNER TYPE:	Mixed, multiple owners	CONTACT:	Jenny Marriott 01691 780677
SITE NAME:	White Ladies (St Leonard's) Priory, Boscobel		
DESIGNATION:	Scheduled Monument	LIST ENTRY NUMBER:	1015290
CONDITION:	Generally satisfactory but with significant localised problems	TREND:	Declining
PRINCIPAL VULNERABILITY:	Vandalism	NEW ENTRY?:	No
OWNER TYPE:	Mixed, multiple owners	CONTACT:	Bill Klemperer 0121 625 6847
SITE NAME:	Bowl barrow 450 metres north west of Felton Farr	n, Bromfield	
DESIGNATION:	Scheduled Monument	LIST ENTRY NUMBER:	1007712
CONDITION:	Unknown	TREND:	Unknown
PRINCIPAL VULNERABILITY:	Arable ploughing	NEW ENTRY?:	No
OWNER TYPE:	Commercial company	CONTACT:	Jenny Marriott 01691 780677
SITE NAME:	Roman camp north of Bromfield Farm, Bromfield		
DESIGNATION:	Scheduled Monument	LIST ENTRY NUMBER:	1006273
CONDITION:	Unknown	TREND:	Unknown
PRINCIPAL VULNERABILITY:	Mineral extraction/related subsidence	NEW ENTRY?:	No
OWNER TYPE:	Commercial company, multiple owners	CONTACT:	Jenny Marriott 01691 780677

#### PRIORITY CATEGORIES

#### Immediate risk of further rapid deterioration or loss of fabric; no А

- B Immediate risk of further rapid deterioration or loss of fabric; solution agreed.
   C Slow decay; no solution agreed.

 D Slow decay; solution agreed but F not yet implemented.
 E Under repair or in fair to good repair, but no user identified; or under threat of vacancy with no obvious new user (applicable only to buildings capable of beneficial use) use).

Repair scheme in progress and (where applicable) end use or user identified; or functionally redundant buildings with new use agreed but not yet implemented.

NOTE Last year's priority category is shown in brackets (otherwise, New Entry is noted).

- CA Conservation Area LB Listed Building LPA Local Planning Authon NP National Park RPG Registered Park and 0 SM Scheduled Monumen UA Unitary Authority WHS World Heritage Site
  - Conservation Area Listed Building Local Planning Authority National Park Registered Park and Garden Scheduled Monument

SITE NAME:	Castle Tump, a motte castle and causeway, 150	metres west of Teme	Bridge, Burford
DESIGNATION:	Scheduled Monument	LIST ENTRY NUMBER:	1008392
CONDITION:	Generally unsatisfactory with major localised problems	TREND:	Declining
PRINCIPAL VULNERABILITY:	Stock erosion - extensive	NEW ENTRY?:	No
OWNER TYPE:	Private	CONTACT:	Jenny Marriott 01691 780677
SITE NAME:	Motte and bailey castle 150 metres north east o	f Wilmington, Chirbu	ry with Brompton
DESIGNATION:	Scheduled Monument	LIST ENTRY NUMBER:	1012864
CONDITION:	Generally unsatisfactory with major localised problems	TREND:	Declining
PRINCIPAL VULNERABILITY:	Animal burrowing - extensive	NEW ENTRY?:	No
OWNER TYPE:	Mixed, multiple owners	CONTACT:	Jenny Marriott 01691 780677
SITE NAME:	Offa's Dyke: section 2/3 mile (1170 metres) long with Brompton	, north from souther	n boundary of Rownal Covert, Chirbu
DESIGNATION:	Scheduled Monument, part in SM	LIST ENTRY NUMBER:	1003013
CONDITION:	Generally unsatisfactory with major localised problems	TREND:	Declining
PRINCIPAL VULNERABILITY:	Scrub/tree growth	NEW ENTRY?:	No
OWNER TYPE:	Other not for profit group	CONTACT:	Alison MacDonald 0121 625 6827
SITE NAME:	Offa's Dyke: section one mile 750 yards (2290 n metres) north of Lack Brook - Also in Powys: V	netres) from Dudston /ales, Chirbury with B	Covert to a point 300 yards (274 Brompton
DESIGNATION:	Scheduled Monument	LIST ENTRY NUMBER:	1003797
CONDITION:	Generally unsatisfactory with major localised problems	TREND:	Declining
PRINCIPAL VULNERABILITY:	Deterioration - in need of management	NEW ENTRY?:	No
OWNER TYPE:	Private	CONTACT:	Alison MacDonald 0121 625 6827
SITE NAME:	Offa's Dyke: two sections running 400 yards (37 Chirbury with Brompton	0 metres) south of Ca	amlad Stream - Also in Powys: Wales,
DESIGNATION:	Scheduled Monument, part in SM	LIST ENTRY NUMBER:	1006259
CONDITION:	Generally unsatisfactory with major localised problems	TREND:	Declining
PRINCIPAL VULNERABILITY:	Deterioration - in need of management	NEW ENTRY?:	No
OWNER TYPE:	Mixed, multiple owners	CONTACT:	Alison MacDonald 0121 625 6827
SITE NAME:	Motte castle 80 metres north east of Home Far	n, Church Stretton	
DESIGNATION:	Scheduled Monument, CA	LIST ENTRY NUMBER:	1008396
CONDITION:	Extensive significant problems	TREND:	Declining
PRINCIPAL VULNERABILITY:	Stock erosion - extensive	NEW ENTRY?:	No
OWNER TYPE:	Private	CONTACT:	Jenny Marriott 01691 780677
SITE NAME:	Bowl barrow 390 metres south east of Stanley G	Cottage, Clunbury	
DESIGNATION:	Scheduled Monument	LIST ENTRY NUMBER:	1016664
CONDITION:	Unknown	TREND:	Unknown
PRINCIPAL VULNERABILITY:	Arable ploughing	NEW ENTRY?:	No
OWNER TYPE:	Private	CONTACT:	Jenny Marriott 01691 780677

#### PRIORITY CATEGORIES

#### Immediate risk of further rapid deterioration or loss of fabric; no А

- B Immediate risk of further rapid deterioration or loss of fabric; solution agreed.
   C Slow decay; no solution agreed.

 D Slow decay; solution agreed but F not yet implemented.
 E Under repair or in fair to good repair, but no user identified; or under threat of vacancy with no obvious new user (applicable only to buildings capable of beneficial use) use).

Repair scheme in progress and (where applicable) end use or user identified; or functionally redundant buildings with new use agreed but not yet implemented.

NOTE Last year's priority category is shown in brackets (otherwise, New Entry is noted).

- CA Conservation Area LB Listed Building LPA Local Planning Authon NP National Park RPG Registered Park and 0 SM Scheduled Monumen UA Unitary Authority WHS World Heritage Site Conservation Area Listed Building Local Planning Authority National Park Registered Park and Garden Scheduled Monument

SITE NAME:	Norton Camp: a large multivallate hillfort, Culming	ton / Craven Arms	
DESIGNATION:	Scheduled Monument	LIST ENTRY NUMBER:	1021073
CONDITION:	Extensive significant problems	TREND:	Declining
PRINCIPAL VULNERABILITY:	Animal burrowing - extensive	NEW ENTRY?:	No
OWNER TYPE:	Mixed, multiple owners	CONTACT:	Jenny Marriott 01691 780677
SITE NAME:	The Mount motte and bailey castle, 120 metres no	rth east of Hill Hou	use Farm, Diddlebury
DESIGNATION:	Scheduled Monument	LIST ENTRY NUMBER:	1012856
CONDITION:	Generally unsatisfactory with major localised problems	TREND:	Declining
PRINCIPAL VULNERABILITY:	Animal burrowing - extensive	NEW ENTRY?:	No
OWNER TYPE:	Private	CONTACT:	Jenny Marriott 01691 780677
SITE NAME:	Moated site and associated ridge and furrow cultive Church, Hadnall	ation remains, 145	metres south of St Mary Magdalene'
DESIGNATION:	Scheduled Monument	LIST ENTRY NUMBER:	1019650
CONDITION:	Generally unsatisfactory with major localised problems	TREND:	Declining
PRINCIPAL VULNERABILITY:	Deterioration - in need of management	NEW ENTRY?:	No
OWNER TYPE:	Private	CONTACT:	Jenny Marriott 01691 780677
SITE NAME:	Roman villa north east of Cottage Coppice, Harley	/ Much Wenlock	
DESIGNATION:	Scheduled Monument	LIST ENTRY NUMBER:	1002934
CONDITION:	Generally satisfactory but with minor localised problems	TREND:	Declining
PRINCIPAL VULNERABILITY:	Arable clipping	NEW ENTRY?:	No
OWNER TYPE:	Commercial company	CONTACT:	Jenny Marriott 01691 780677
SITE NAME:	Offa's Dyke: section 90 metres south of Brynorgan	n, Llanfair Waterdin	e
DESIGNATION:	Scheduled Monument	LIST ENTRY NUMBER:	1020905
CONDITION:	Generally satisfactory but with significant localised problems	TREND:	Stable
PRINCIPAL VULNERABILITY:	Scrub/tree growth	NEW ENTRY?:	No
OWNER TYPE:	Private	CONTACT:	Alison MacDonald 0121 625 6827
SITE NAME:	Offa's Dyke: section 890 metres north west and 32	20 metres west of L	ittle Selley, Llanfair Waterdine
DESIGNATION:	Scheduled Monument	LIST ENTRY NUMBER:	1020903
CONDITION:	Generally unsatisfactory with major localised problems	TREND:	Improving
PRINCIPAL VULNERABILITY:	Stock erosion - extensive	NEW ENTRY?:	No
OWNER TYPE:	Mixed, multiple owners	CONTACT:	Alison MacDonald 0121 625 6827
SITE NAME:	Motte and bailey castle 100 metres west of Holy T	rinity Church, Lydh	nam
DESIGNATION:	Scheduled Monument	LIST ENTRY NUMBER:	1013486
CONDITION:	Generally unsatisfactory with major localised problems	TREND:	Declining
PRINCIPAL VULNERABILITY:	Stock erosion - extensive	NEW ENTRY?:	No
OWNER TYPE:	Private	CONTACT:	Jenny Marriott 01691 780677

#### PRIORITY CATEGORIES

#### Immediate risk of further rapid deterioration or loss of fabric; no А

- B Immediate risk of further rapid deterioration or loss of fabric; solution agreed.
   C Slow decay; no solution agreed.

 D Slow decay; solution agreed but F not yet implemented.
 E Under repair or in fair to good repair, but no user identified; or under threat of vacancy with no obvious new user (applicable only to buildings capable of beneficial use) use).

Repair scheme in progress and (where applicable) end use or user identified; or functionally redundant buildings with new use agreed but not yet implemented.

NOTE Last year's priority category is shown in brackets (otherwise, New Entry is noted).

- CA Conservation Area LB Listed Building LPA Local Planning Authon NP National Park RPG Registered Park and 0 SM Scheduled Monumen UA Unitary Authority WHS World Heritage Site Conservation Area Listed Building Local Planning Authority National Park Registered Park and Garden Scheduled Monument

SITE NAME:	Nickless moat, Milson		
DESIGNATION:	Scheduled Monument	LIST ENTRY NUMBER:	1009552
CONDITION:	Generally unsatisfactory with major localised problems	TREND:	Declining
PRINCIPAL VULNERABILITY:	Deterioration - in need of management	NEW ENTRY?:	No
OWNER TYPE:	Private, multiple owners	CONTACT:	Jenny Marriott 01691 780677
SITE NAME:	Callow Hill Camp: a small multivallate hillfort, Mins	terley	
DESIGNATION:	Scheduled Monument	LIST ENTRY NUMBER:	1019828
CONDITION:	Generally unsatisfactory with major localised problems	TREND:	Declining
PRINCIPAL VULNERABILITY:	Vandalism	NEW ENTRY?:	No
OWNER TYPE:	Government or agency	CONTACT:	Jenny Marriott 01691 780677
SITE NAME:	Roman villa at Linley Hall, More		
DESIGNATION:	Scheduled Monument, part in RPG grade II	LIST ENTRY NUMBER:	1006253
CONDITION:	Unknown	TREND:	Unknown
PRINCIPAL VULNERABILITY:	Arable ploughing	NEW ENTRY?:	No
OWNER TYPE:	Mixed, multiple owners	CONTACT:	Jenny Marriott 01691 780677
SITE NAME:	Offa's Dyke: section 175 metres east of Cefn Brony	ydd, Newcastle on	Clun
DESIGNATION:	Scheduled Monument	LIST ENTRY NUMBER:	1020899
CONDITION:	Generally unsatisfactory with major localised problems	TREND:	Declining
PRINCIPAL VULNERABILITY:	Stock erosion - moderate	NEW ENTRY?:	No
OWNER TYPE:	Mixed, multiple owners	CONTACT:	Alison MacDonald 0121 625 6827
SITE NAME:	Small enclosed settlement on Fron, 340 metres we	st of St John's Chu	rch, Newcastle on Clun
DESIGNATION:	Scheduled Monument	LIST ENTRY NUMBER:	1021069
CONDITION:	Generally unsatisfactory with major localised problems	TREND:	Declining
PRINCIPAL VULNERABILITY:	Scrub/tree growth	NEW ENTRY?:	No
OWNER TYPE:	Private, multiple owners	CONTACT:	Jenny Marriott 01691 780677
SITE NAME:	Offa's Dyke: section 400 metres south west of Spri Waterdine	inghill Farm, Newca	astle on Clun / Clun / Llanfair
DESIGNATION:	Scheduled Monument	LIST ENTRY NUMBER:	1020901
CONDITION:	Generally satisfactory but with significant localised problems	TREND:	Declining
PRINCIPAL VULNERABILITY:	Stock erosion - extensive	NEW ENTRY?:	No
OWNER TYPE:	Private, multiple owners	CONTACT:	Alison MacDonald 0121 625 6827
SITE NAME:	Roman villa 150 yards (140 metres) south east of L	ea Hall, Pontesbury	y
DESIGNATION:	Scheduled Monument	LIST ENTRY NUMBER:	1006246
CONDITION:	Extensive significant problems	TREND:	Unknown
PRINCIPAL VULNERABILITY:	Arable ploughing	NEW ENTRY?:	No
OWNER TYPE:	Private, multiple owners	CONTACT:	Jenny Marriott 01691 780677

#### PRIORITY CATEGORIES

#### Immediate risk of further rapid deterioration or loss of fabric; no А

- B Immediate risk of further rapid deterioration or loss of fabric; solution agreed.
   C Slow decay; no solution agreed.

 D Slow decay; solution agreed but F not yet implemented.
 E Under repair or in fair to good repair, but no user identified; or under threat of vacancy with no obvious new user (applicable only to buildings capable of beneficial use) use).

Repair scheme in progress and (where applicable) end use or user identified; or functionally redundant buildings with new use agreed but not yet implemented.

NOTE Last year's priority category is shown in brackets (otherwise, New Entry is noted).

- CA Conservation Area LB Listed Building LPA Local Planning Authon NP National Park RPG Registered Park and 0 SM Scheduled Monumen UA Unitary Authority WHS World Heritage Site
  - Conservation Area Listed Building Local Planning Authority National Park Registered Park and Garden Scheduled Monument

SITE NAME:	Wat's Dyke, 420m long section, 190m west of th Selattyn and Gobowen	e junction between F	Preeshenlle Lane and St Martin's Road
DESIGNATION:	Scheduled Monument	LIST ENTRY NUMBER:	1020617
CONDITION:	Generally satisfactory but with minor localised problems	TREND:	Declining
PRINCIPAL VULNERABILITY:	Stock erosion - moderate	NEW ENTRY?:	Yes
OWNER TYPE:	Private	CONTACT:	Jenny Marriott 01691 780677
ITE NAME:	Roman camps south west of Stoneyford Cottages	s, Shifnal	
DESIGNATION:	Scheduled Monument	LIST ENTRY NUMBER:	1006249
CONDITION:	Unknown	TREND:	Unknown
RINCIPAL VULNERABILITY:	Arable ploughing	NEW ENTRY?:	No
OWNER TYPE:	Private	CONTACT:	Jenny Marriott 01691 780677
ITE NAME:	Roman fort 300 metres east of Drayton Lodge Fa	ırm, Shifnal	
DESIGNATION:	Scheduled Monument	LIST ENTRY NUMBER:	1020283
CONDITION:	Unknown	TREND:	Unknown
PRINCIPAL VULNERABILITY:	Arable ploughing	NEW ENTRY?:	No
DWNER TYPE:	Private	CONTACT:	Jenny Marriott 01691 780677
ITE NAME:	Uxacona Roman site (see also Telford and Wrekin Unitary Authority), Shifnal / St. Georges and Priorslee / Lilleshall and Donnington		
DESIGNATION:	Scheduled Monument	LIST ENTRY NUMBER:	1003811
CONDITION:	Unknown	TREND:	Unknown
PRINCIPAL VULNERABILITY:	Arable ploughing	NEW ENTRY?:	No
OWNER TYPE:	Private, multiple owners	CONTACT:	Jenny Marriott 01691 780677
SITE NAME:	Roman military site at Rhyn Park, St. Martin's		
DESIGNATION:	Scheduled Monument	LIST ENTRY NUMBER:	1003716
CONDITION:	Unknown	TREND:	Unknown
PRINCIPAL VULNERABILITY:	Arable ploughing	NEW ENTRY?:	No
OWNER TYPE:	Private	CONTACT:	Jenny Marriott 01691 780677
SITE NAME:	Camp Ring motte and bailey castle, enclosure, fis Farm, Stanton Lacy	npond and ridge and	furrow 400 metres east of Culmingto
DESIGNATION:	Scheduled Monument	LIST ENTRY NUMBER:	1012855
CONDITION:	Generally unsatisfactory with major localised problems	TREND:	Declining
PRINCIPAL VULNERABILITY:	Stock erosion - extensive	NEW ENTRY?:	No
OWNER TYPE:	Private	CONTACT:	Jenny Marriott 01691 780677
ITE NAME:	Medieval fishpond reservoir north east of Haughmond Abbey and south west of the hamlet of Haughton, Uffington / Upton Magna		
DESIGNATION:	Scheduled Monument	LIST ENTRY NUMBER:	1002953
CONDITION:	Generally unsatisfactory with major localised problems	TREND:	Declining
PRINCIPAL VULNERABILITY:	Animal burrowing - extensive	NEW ENTRY?:	No
		CONTACT:	Jenny Marriott 01691 780677

#### PRIORITY CATEGORIES

#### Immediate risk of further rapid deterioration or loss of fabric; no А

B Immediate risk of further rapid deterioration or loss of fabric; solution agreed.
 C Slow decay; no solution agreed.

 D Slow decay; solution agreed but F not yet implemented.
 E Under repair or in fair to good repair, but no user identified; or under threat of vacancy with no obvious new user (applicable only to buildings capable of beneficial use) use).

Repair scheme in progress and (where applicable) end use or user identified; or functionally redundant buildings with new use agreed but not yet implemented.

NOTE Last year's priority category is shown in brackets (otherwise, New Entry is noted).

- CA Conservation Area LB Listed Building LPA Local Planning Authon NP National Park RPG Registered Park and 0 SM Scheduled Monumen UA Unitary Authority WHS World Heritage Site Conservation Area Listed Building Local Planning Authority National Park Registered Park and Garden Scheduled Monument

SITE NAME:	Robury Ring: a small enclosed settlement on Wentr	or Prolley Moor,	Wentnor
DESIGNATION:	Scheduled Monument	LIST ENTRY NUMBER:	1021072
CONDITION:	Unknown	TREND:	Unknown
PRINCIPAL VULNERABILITY:	Other	NEW ENTRY?:	No
OWNER TYPE:	Private	CONTACT:	Jenny Marriott 01691 780677
SITE NAME:	Hawcocks Mount ringwork castle 200 metres north	east of Hawcock	s Farm, Westbury
DESIGNATION:	Scheduled Monument	LIST ENTRY NUMBER:	1013494
CONDITION:	Generally unsatisfactory with major localised problems	TREND:	Declining
PRINCIPAL VULNERABILITY:	Deterioration - in need of management	NEW ENTRY?:	No
OWNER TYPE:	Private	CONTACT:	Jenny Marriott 01691 780677
SITE NAME:	Ringwork and bailey castle 350m south west of Lyn	dale, Westbury	
DESIGNATION:	Scheduled Monument	LIST ENTRY NUMBER:	1013483
CONDITION:	Generally unsatisfactory with major localised problems	TREND:	Declining
PRINCIPAL VULNERABILITY:	Arable clipping	NEW ENTRY?:	Yes
OWNER TYPE:	Private	CONTACT:	Jenny Marriott 01691 780677
SITE NAME:	Red Castle: an enclosure castle in Hawkstone Park,	Weston-under-Re	edcastle
DESIGNATION:	Scheduled Monument and Listed Buildings - 2 grade II, RPG grade I	LIST ENTRY NUMBER:	1020850 and 1237180; 1264271
CONDITION:	Extensive significant problems	TREND:	Declining
PRINCIPAL VULNERABILITY:	Scrub/tree growth	NEW ENTRY?:	Yes
OWNER TYPE:	Commercial company	CONTACT:	Jenny Marriott 01691 780677
SITE NAME:	Upper Barn moat, Wistanstow		
DESIGNATION:	Scheduled Monument	LIST ENTRY NUMBER:	1012455
CONDITION:	Generally unsatisfactory with major localised problems	TREND:	Declining
PRINCIPAL VULNERABILITY:	Scrub/tree growth	NEW ENTRY?:	No
OWNER TYPE:	Private	CONTACT:	Jenny Marriott 01691 780677
SITE NAME:	Bowl barrow 120 metres south west of Dorrington	Cottage, Pipe Gat	te, Woore
DESIGNATION:	Scheduled Monument	LIST ENTRY NUMBER:	1016829
CONDITION:	Unknown	TREND:	Unknown
PRINCIPAL VULNERABILITY:	Arable ploughing	NEW ENTRY?:	No
OWNER TYPE:	Private	CONTACT:	Jenny Marriott 01691 780677
SITE NAME:	Bowl barrow at The Napp, Worthen with Shelve		
DESIGNATION:	Scheduled Monument	LIST ENTRY NUMBER:	1017347
CONDITION:	Generally satisfactory but with significant localised problems	TREND:	Declining
PRINCIPAL VULNERABILITY:	Animal burrowing - extensive	NEW ENTRY?:	No
OWNER TYPE:	Private	CONTACT:	Jenny Marriott 01691 780677

# PRIORITY CATEGORIES

#### Immediate risk of further rapid deterioration or loss of fabric; no А

- B Immediate risk of further rapid deterioration or loss of fabric; solution agreed.
   C Slow decay; no solution agreed.

 D Slow decay; solution agreed but F not yet implemented.
 E Under repair or in fair to good repair, but no user identified; or under threat of vacancy with no obvious new user (applicable only to buildings capable of beneficial use) use).

Repair scheme in progress and (where applicable) end use or user identified; or functionally redundant buildings with new use agreed but not yet implemented.

NOTE Last year's priority category is shown in brackets (otherwise, New Entry is noted).

- CA Conservation Area LB Listed Building LPA Local Planning Authon NP National Park RPG Registered Park and 0 SM Scheduled Monumen UA Unitary Authority WHS World Heritage Site Conservation Area Listed Building Local Planning Authority National Park Registered Park and Garden Scheduled Monument

#### HERITAGE AT RISK 2015 / WEST MIDLANDS / SHROPSHIRE (UA) / EAST STAFFORDSHIRE

SITE NAME:	Snailbeach New Smeltmill, 350 metres north east o	f Green Acres, W	orthen with Shelve
DESIGNATION:	Scheduled Monument and Listed Buildings - 2 grade	LIST ENTRY NUMBER:	1017764 and 1307989; 1055031
CONDITION:	Generally satisfactory but with significant localised problems	TREND:	Declining
PRINCIPAL VULNERABILITY:	Scrub/tree growth	NEW ENTRY?:	No
OWNER TYPE:	Private, multiple owners	CONTACT:	Jenny Marriott 01691 780677
SITE NAME:	Two bowl barrows 290 metres north of Upper Ho	use Farm, Worthe	n with Shelve
DESIGNATION:	Scheduled Monument	LIST ENTRY NUMBER:	1016666
CONDITION:	Unknown	TREND:	Unknown
PRINCIPAL VULNERABILITY:	Arable ploughing	NEW ENTRY?:	No
OWNER TYPE:	Private	CONTACT:	Jenny Marriott 01691 780677
SITE NAME:	Clee View, Highley		
DESIGNATION:	Conservation Area	NEW ENTRY?:	No
CONDITION:	Poor	TREND:	Deteriorating
VULNERABILITY:	Medium	CONTACT:	Andy Wigley (LPA) 01743 252561
site name:	Llanymynech, Llanymynech and Pant		
DESIGNATION:	Conservation Area, 12 LBs, 2 SMs	NEW ENTRY?:	No
CONDITION:	Very bad	TREND:	Deteriorating significantly
VULNERABILITY:	Low	CONTACT:	Andy Wigley (LPA) 01743 252561

# STAFFORDSHIRE

# EAST STAFFORDSHIRE

	SITE NAME:	Sinai Park, Burton on Trent, Branston	Mid C17 timber framed house, one wing of which was repaired some years ago. The remainder is in very poor condition and continues to deteriorate. It is in critical
7	DESIGNATION:	Listed Building grade II*, SM	condition with areas of partial collapse but no agreed plans
///ii	CONDITION:	Very bad	for its repair. The owners are in discussion with the Heritage Lottery Fund with regard to bringing forward
	OCCUPANCY:	Part occupied/part in use	scheme for its restoration.
	PRIORITY CATEGORY:	A (A)	
	OWNER TYPE:	Private	
	LIST ENTRY NUMBER:	1038484	Contact: Julie Taylor 0121 625 6848

© Historic England



© Historic England

The second second	SITE NAME:	Gates and gatepiers at Hoar Cross Hall, Maker Lane, Hoar Cross, Yoxall	Pair of gates and gate piers of circa 1700, which were moved to their present site around 1870. The wrought iron gates are corroding while the wall and gate piers need
A AVAILABLE AND	DESIGNATION:	Listed Building grade II*, CA	repair. Inspection undertaken by an Historic England engineer has led to a detailed survey being carried out to
	CONDITION:	Very bad	inform repairs. There is on-going engagement with the owners to encourage them to make a grant application to
	OCCUPANCY:	N/A	Historic England to assist funding the repairs.
	PRIORITY CATEGORY:	C (C)	
	OWNER TYPE:	Commercial company	
	LIST ENTRY NUMBER:	1038479	Contact: Imogen Sambrook 0121 625 6854

#### PRIORITY CATEGORIES

- Immediate risk of further rapid deterioration or loss of fabric; no А
- Immediate risk of further rapid deterioration or loss of fabric; solution agreed but not yet В implemented.
- C Slow decay; no solution agreed.

 D Slow decay; solution agreed but F not yet implemented.
 E Under repair or in fair to good repair, but no user identified; or under threat of vacancy with no obvious new user (applicable only to buildings capable of beneficial use) use).

# Repair scheme in progress and (where applicable) end use or user identified; or functionally redundant buildings with new use agreed but not yet implemented.

# NOTE Last year's priority category is shown in brackets (otherwise, New Entry is noted).

# ABBREVIATIONS CA LB LPA NP RPG SM

- Conservation Area Listed Building Local Planning Authority National Park Registered Park and Garden Scheduled Monument
- UA Unitary Authority WHS World Heritage Site

# HERITAGE AT RISK 2015 / WEST MIDLANDS / EAST STAFFORDSHIRE

Disknown         Disknown         Disknown           Bailed Parl Mannane         Disknown         No           Bailed Parl Will Marken         Arable ploughing         No           COMMERTITE         Commercial company         ContrACT:         Ian George 0121 625 6859           Strematic         Timber circle, hengi-form monument and part of a pit alignment at Cat-Ume, Barton-under-Needwood         Disknown           Disknown         Unknown         BHND:         Unknown           Strematic         Timber circle, hengi-form monument and part of a pit alignment at Cat-Ume, Barton-under-Needwood           Disknown         Unknown         BHND:         Unknown           Scheduled Monument         UST INTERTITE         No           COMMERTITE:         Enclosure 350 yards (320 metres) north of Tivey's House, Dunstall         Ian George 0121 625 6859           Strematic:         Scheduled Monument         UST INTERTITE         No           CONTIGN:         Unknown         Immeral extraction/related subsidence         New ENTRE:         No           CONTIGN:         Unknown         Immeral extraction/related subsidence         New ENTRE:         No           CONTIGN:         Unknown         Unknown         Immeral extraction/related subsidence         New ENTRE:         No           CONTIGN:	SITE NAME:	Enclosures and cursus 300 yards (270 metres) so	outh east of Efflinch, B	arton-under-Needwood		
RERICIPAL VULNERABILITI:         Arable ploughing         NEW ENTRY:         No           OWNER TYPE:         Commercial company         CONTACT:         Ian George 0121 625 6859           STE NAME:         Timber circle, hengi-form monument and part of a pit alignment at Cat-bure, Barton-under-Needwood           DEBIGNATION:         Scheduled Monument         LSI ENTRY NUMBER         IO19109           CONTACT:         Mineral extraction/related subsidence         No         No           RERIGENATION:         Onknown         TERMS:         Unknown           Stername:         Enclosure 350 yards (320 metres) north of Tivey's House:         Lon Goorge 0121 625 6859           STERMAR:         Scheduled Monument         LSI ENTRY NUMBER         Lonknown           DEBIGNATION:         Oknown         TERMS:         Unknown           Stername:         Bowl barrow 330 metres east of Weaver Farm, Weither NUMBER         Io06075           Stername:         Bowl barrow 330 metres east of Weaver Farm, Weither NUMBER         Io09412           Stername:         Scheduled Monument         LSI ENTRY NUMBER         Io09412           Conname:         Scheduled Monument         LSI ENTRY NUMBER         Io09412           Conname:         Scheduled Monument         LSI ENTRY NUMBER         Io06094           Conname:	DESIGNATION:	Scheduled Monument	LIST ENTRY NUMBER:	1006073		
OWNERTIFECommercial companyCONTACT:In George 0121 625 6859STEINAME:Timber circle, hengi-form monument and part of a UST PATRY NAURES1019 109DESIGNATION:Scheduled MonumentInter NATRY NAURES1019 109CONTACT:UnknownTEND:UnknownRENCRAL VULNERABUTY:Mineral extraction/related subsidenceNev ENTRY:NoOWNERTIFE:Enclosure 350 gards (320 metres) north of TimeysUST ENTRY: NAURES106075DESIGNATION:Scheduled MonumentUST ENTRY: NAURESUnknownMineral extraction/related subsidenceNEV ENTRY:NoRENCRAL VULNERABUTY:Mineral extraction/related subsidenceNoRENCRAL VULNERABUTY:Mineral extraction/related subsidenceNoRENCRAL VULNERABUTY:Mineral extraction/related subsidenceNoRENCRAL VULNERABUTY:Mineral extraction/related subsidenceNoRENCRAL VULNERABUTY:Gode JanowNoRENCRAL VULNERABUTY:Mineral extraction/related subsidenceNoCONTACT:Box barrow 330 metres east of Weaver Farm, WeitNoRENCRAL VULNERABUTY:Gode JanowNoCONTACT:Box barrow 330 metres east of Weaver Farm, WeitNoCONTACT:Gode JanowNoCONTACT:Box barrow 330 metres east of Weaver Farm, WeitNoCONTACT:Gode JanowNoStendule JanowCONTACT:Gode JanowNoStendule JanowCONTACT:Gode JanowNoStendule JanowCONTACT:Other <t< td=""><td>CONDITION:</td><td>Unknown</td><td>TREND:</td><td>Unknown</td></t<>	CONDITION:	Unknown	TREND:	Unknown		
Timber circle, hengi-form monument and part of a pit alignment at Catholme, Barton-under-Needwood       DesiGNATION     Scheduled Monument     LIST ENTRY NUMBER     1019109       CONDITION     Unknown     TREND:     Unknown       REINCRAL VULNERABILITY:     Mineral extraction/related subsidence     New ENTRY:     No       OWNER TYPE:     Private, multiple owners     CONTACT:     Ian George 0121 625 6859       STEE NAME:     Enclosure 350 yards (320 metres) north of Tivey's House, Dunstall     Unknown       DESIGNATION:     Scheduled Monument     LIST ENTRY NUMBER:     1006075       CONDITION     Unknown     TREND:     Unknown       REINCRAL VULNERABILITY:     Mineral extraction/related subsidence     New ENTRY:     No       OWNER TYPE:     Mixed, multiple owners     CONTACT:     Imogen Sambrook 0121 625 6854       STEE NAME:     Bowl barrow 330 metres east of Weaver Farm, Wotton     Declining       DESIGNATION:     Scheduled Monument     LIST ENTRY NUMBER:     1009412       CONDITION:     Generally unsatisfactory with major localised     TREND:     Declining       REINCRAL VULNERABILITY:     Other     New ENTRY:     No       OWNER TYPE:     Private     CONTACT:     Imogen Sambrook 0121 625 6854       STE NAME:     Conclar enclosures 100 yards (90 metres) south wet NTRY:     No	PRINCIPAL VULNERABILITY:	Arable ploughing	NEW ENTRY?:	No		
DERSEMANTION:         Scheduled Monument         LIST ENTRY NAMMERE         1019109           CONDITION         Unknown         TREND:         Unknown           RRINCIPAL VULNERABILITY:         Mineral extraction/related subsidence         NEW KINTER:         No           OWNER HYPE:         Private, multiple owners         CONTACT:         Ian George 0121 625 6859           StrietNAME:         Enclosure 350 yards (320 metres) north of Tivey's House, Dunstall         Unknown           DERSEMATION:         Scheduled Monument         UST ENTRY NUMBER:         1006075           CONNERT TYPE:         Unknown         TREND:         Unknown           REINCIPAL VULNERABILITY:         Mineral extraction/related subsidence         NEW ENTRY:         No           OWNERT TYPE:         Bowl barrow 330 metres east of Weaver Farm, Wootton         Imogen Sambrook 0121 625 6854           DERSIGNATION:         Scheduled Monument         UST ENTRY NUMBER:         1009412           CONDITION:         Generally unsatisfactory with major localised problems         REWON         Declining           REINCIPAL VULNERABILITY:         Other         No         Scheduled Monument         UST ENTRY NUMBER:         No           CONDITION:         Generally unsatisfactory with major localised problems         REWON         No         Schecolue Monument	OWNER TYPE:	Commercial company	CONTACT:	lan George 0121 625 6859		
CONDITIONUnknownTREND:UnknownRRINCIPAL VULNERABULTY:Mineral extraction/related subsidenceNEW ENTRY:NoRRINCIPAL VULNERABULTY:Mineral extraction/related subsidenceNEW ENTRY:NoOWNER TYPE:Enclosure 350 yards (320 metres) north of Tive/s' House, Dunstall1006075StreamScheduled MonumentUST ENTRY NUMBER1006075DERIGNATION:Scheduled MonumentUST ENTRY NUMBER1006075CONTROM:UnknownTREND:UnknownRRINCEAL VULNERABULTY:Mineral extraction/related subsidenceNEW ENTRY:NoOWNER TYPE:Mixed, multiple ownersCONTACT:Imogen Sambrook 0121 625 6854STEE NAME:Bowl barrow 330 metres east of Weaver Farm, Worther:NoDESIGNATION:Scheduled MonumentUST ENTRY NUMBER1009412CONTACT:Imogen Sambrook 0121 625 6854Instruction:DecliningCONTACT:Generally unsatisfactory with major localisedINEW ENTRY:NoOWNER TYPE:OtherNEW ENTRY:NoOWNER TYPE:PrivateCircular enclosures 100 yards (90 metres) souther:VoncornCONTACT:Imogen Sambrook 0121 625 6854Imogen Sambrook 0121 625 6854STE NAME:Circular enclosures 100 yards (90 metres) souther:VoncornCONTACT:Imogen Sambrook 0121 625 6854Imogen Sambrook 0121 625 6854STE NAME:Circular enclosures 100 yards (90 metres) souther:NoCONTACT:Imogen Sambrook 0121 625 6854Imogen Sambrook 0121 625 6854 <td< td=""><td>SITE NAME:</td><td colspan="5">Timber circle, hengi-form monument and part of a pit alignment at Catholme, Barton-under-Needwood</td></td<>	SITE NAME:	Timber circle, hengi-form monument and part of a pit alignment at Catholme, Barton-under-Needwood				
RRINCIPAL VULNERABILITY:         Mineral extraction/related subsidence         NEW ENTRY:         No           OWNER TYPE:         Private, multiple owners         CONTACT:         Ian George 0121 625 6859           STRET NAME:         Enclosure 350 yards (320 metres) north of Tivey's House, Dunstall         1006075           DEBIGNATION:         Scheduled Monument         LIST ENTRY NUMBER:         1006075           CONDITION:         Unknown         TREND:         Unknown           RRINCIPAL VULNERABILITY:         Mineral extraction/related subsidence         NEW ENTRY:         No           OWNER TYPE:         Mixed, multiple owners         CONTACT:         Imogen Sambrook 0121 625 6854           STEE NAME:         Bowl barrow 330 metres east of Weaver Farm, Vooton         Imogen Sambrook 0121 625 6854           SCHEDUIDN:         Scheduled Monument         LIST ENTRY NUMBER:         1009412           CONTACT:         Imogen Sambrook 0121 625 6854           STEE NAME:         Other         NEW ENTRY:         No           OWNER TYPE:         Other         NEW ENTRY:         No           CONTACT:         Imogen Sambrook 0121 625 6854         Imogen Sambrook 0121 625 6854           SCHENDING:         Scheduled Monument         LIST ENTRY NUMBER:         No           CONTACT:         Imogen Sambroo	DESIGNATION:	Scheduled Monument	LIST ENTRY NUMBER:	1019109		
OWNERT TYPE:Private, multiple ownersCONTACT:Ian George 0121 625 6859DERIGNATION:Enclosure 350 yards (320 metres) north of Tivey S-Use, Dustall1006075DERIGNATION:Scheduled MonumentUSE TNTRY NUMBLE1006075DERIGNATION:UnknownTEND:UnknownRINDERLY ULUERABILITY:Mineral extraction/related subsidenceNoRINDERLY ULUERABILITY:Mineral extraction/related subsidenceNoOWNER TYPE:Bowl barrow 330 metres east of Weaver Farm, WotterImagen Sambrook 0121 625 6854CONTACT:Bowl barrow 330 metres east of Weaver Farm, Wotter1009412DERIGNATION:Scheduled MonumentUST ENTRY NUMBLE1009412CONDITION:Generally unsatisfactory with major localised problemsTREND:DecliningRINCARLY ULUERABILITY:OtherNoImagen Sambrook 0121 625 6854RINCARLY ULUERABILITY:Atable ploughingNoImagen Sambrook 0121 625 6854RINCARLY ULUERABILITY:Atable ploughingNoImagen Sambrook 0121 625 6854RINCARLY ULUERABILITY:Atable ploughingNoImagen Sambrook 0121 625 6854RINCARLY ULUERABILI	CONDITION:	Unknown	TREND:	Unknown		
SITE NAME         Enclosure 350 yards (320 metres) north of Tivey's House, Dunstall           DESIGNATION:         Scheduled Monument         LIST ENTRY NUMBER         1006075           DESIGNATION:         Unknown         TREND:         Unknown           RRINCIPAL VULNERABILITY:         Mineral extraction/related subsidence         NEW ENTRY:         No           OWNER TYPE:         Mineral extraction/related subsidence         NEW ENTRY:         No           OWNER TYPE:         Bowl barrow 330 metres east of Weaver Farm, Wootton         Imogen Sambrook 0121 625 6854           DESIGNATION:         Scheduled Monument         LIST ENTRY NUMBER:         1009412           CONDITION:         Generally unsatisfactory with major localised problems         TREND:         Declining           RRINCIPAL VULNERABILITY:         Other         NEW ENTRY:         No           OWNER TYPE:         Private         Contact:         Imogen Sambrook 0121 625 6854           SITE NAME:         Circular enclosures 100 yards (90 metres) south wet ENTRY: NUMBER:         1006094           CONTACT:         Imogen Sambrook 0121 625 6854         SITE NAME:         1006094           CONTACT:         Unknown         TREND:         Unknown           RRINCIPAL VULNERABILITY:         Arable ploughing         NEW ENTRY:         No	PRINCIPAL VULNERABILITY:	Mineral extraction/related subsidence	NEW ENTRY?:	No		
Designation:         Scheduled Monument         LIST ENTRY NUMBER:         1006075           CONDITION:         Unknown         TREND:         Unknown         No           RRINCIPAL VULNERABILTY:         Mineral extraction/related subsidence         NEW ENTRY:         No           OWNER TYPE:         Mixed, multiple owners         CONTACT:         Imogen Sambrook 0121 625 6854           STEE NAME:         Bowl barrow 330 metres east of Weaver Farm, Woutter         Imogen Sambrook 0121 625 6854           DESIGNATION:         Scheduled Monument         LIST ENTRY NUMBER:         1009412           Condition:         Generally unsatisfactory with major localised problems         TREND:         Declining           RRINCIPAL VULNERABILITY:         Other         NEW ENTRY:         No           OWNER TYPE:         Other         NEW ENTRY:         No           OWNER TYPE:         Other         NEW ENTRY:         No           OWNER TYPE:         Oricular enclosures 100 yards (90 metres) south west of Bonthorn, Wychnor         Imogen Sambrook 0121 625 6854           STEE NAME:         Cincular enclosures 100 yards (90 metres) for thern?         No           CONDITION:         Unknown         TREND:         Imogen Sambrook 0121 625 6854           STEE NAME:         Cincular enclosures 100 yards (90 metres) for thern? <td< td=""><td>OWNER TYPE:</td><td>Private, multiple owners</td><td>CONTACT:</td><td>lan George 0121 625 6859</td></td<>	OWNER TYPE:	Private, multiple owners	CONTACT:	lan George 0121 625 6859		
CONDITION:UnknownTREND:UnknownRINCCIPAL VOLINERABLITY:Mineral extraction/related subsidenceNEW ENTRY:NoDEMINICIPAL VOLINERABLITY:Mixed, multiple ownersCONTACT:Imogen Sambrook 0121 625 6854DEMINICIPAL VOLINERABLITY:Body barrow 330 metres east of Weaver Farm, WUEE1009412DEMINICIPAL VOLINERABLITY:Scheduled MonumentUST ENTRY NUMBER1009412CONDITION:Generally unsatisfactory with major localised problemsTREND:DecliningRINCIPAL VOLINERABLITY:OtherNEW ENTRY:NoOWNER TYPE:OtherNEW ENTRY:NoCONDITION:Scheduled MonumentLIST ENTRY NUMBER1006094DEMINICIPAL VOLINERABLITY:Kehduled MonumentUST ENTRY:MinoryDEMINICIPAL VOLINERABLITY:Arable ploughingNEW ENTRY:NoCONDITION:Cincure enclosures 100 yards (90 metres) south west TRY:NoCONDITION:PrivateCONTACT:UnknownCONTACT:UnknownNoCONTACT:NoDEMINITY:Arable ploughingNEW ENTRY:NoDEMINITY:Conservation Area, 2 LBsNew ENTRY:NoDEMINITY:HighConTACT:Bervirating South So	SITE NAME:	Enclosure 350 yards (320 metres) north of Tive;	's House, Dunstall			
RRINCIPAL VULNERABILITY:         Mineral extraction/related subsidence         New ENTRY:         No           OWN RET TYPE:         Mixed, multiple owners         CONTACT:         Imogen Sambrook 0121 625 6854           STEE NAME:         Bowl barrow 330 metres east of Weaver Farm, Wottom         1009412           DESIGNATION:         Scheduled Monument         UST ENTRY NUMBER:         1009412           CONDITION:         Generally unsatisfactory with major localised problems         Insend:         Declining           RRINCIPAL VULNERABILITY:         Other         No         Declining           OWNER TYPE:         Private         Contract:         Imogen Sambrook 0121 625 6854           STE NAME:         Circular enclosures 100 yards (90 metres) south weithers?         No           DESIGNATION:         Scheduled Monument         UST ENTRY NUMBER:         1006094           CONDITION:         Group enclosures 100 yards (90 metres) south weithers?         Unknown           RRINCIPAL VULNERABILITY:         Arable ploughing         No           CONDITION:         Unknown         Imogen Sambrook 0121 625 6854           STE NAME:         Conservation Area, 2 LBs         No           CONDITION:         Conservation Area, 2 LBs         NeW ENTRY:         No           CONDITION:         Very bad <td< td=""><td>DESIGNATION:</td><td>Scheduled Monument</td><td>LIST ENTRY NUMBER:</td><td>1006075</td></td<>	DESIGNATION:	Scheduled Monument	LIST ENTRY NUMBER:	1006075		
OWNER TYPE:       Mixed, multiple owners       CONTACT:       Imagen Sambrook 0121 625 6854         SITE NAME:       Bowl barrow 330 metres east of Weaver Farm, Wootton       Imagen Sambrook 0121 625 6854         SITE NAME:       Bowl barrow 330 metres east of Weaver Farm, Wootton       Imagen Sambrook 0121 625 6854         DEBIGNATION:       Scheduled Monument       LIST ENTRY NUMBER:       1009412         condition:       Generally unsatisfactory with major localised       TREND:       Declining         problems       Private       CONTACT:       Mogen Sambrook 0121 625 6854         SITE NAME:       Circular enclosures 100 yards (90 metres) south wet ENTRY:       No         DEBIGNATION:       Scheduled Monument       LIST ENTRY NUMBER:       1006094         CONTION:       Scheduled Monument       LIST ENTRY NUMBER:       1006094         CONTION:       Scheduled Monument       LIST ENTRY NUMBER:       1006094         CONTION:       Unknown       TREND:       Unknown         RRINCIPAL VULNERABILITY:       Arable ploughing       New ENTRY:       No         OWNER TYPE:       Private       CONTACT:       Imogen Sambrook 0121 625 6854         STE NAME:       Clarence Street/Anglesey Road, Burton upon Trent;       No         CONDITION:       Very bad       RENO: <t< td=""><td>CONDITION:</td><td>Unknown</td><td>TREND:</td><td>Unknown</td></t<>	CONDITION:	Unknown	TREND:	Unknown		
STRE NAME:       Bowl barrow 330 metres east of Weaver Farm, Wotton         DESIGNATION:       Scheduled Monument       LIST ENTRY NUMBER:       1009412         CONDITION:       Generally unsatisfactory with major localised problems       TREND:       Declining         RRINCIPAL VULNERABILITY:       Other       NEW ENTRY:       No         OWNER TYPE:       Private       CONTACT:       Imogen Sambrook 0121 625 6854         STRE NAME:       Circular enclosures 100 yards (90 metres) south west of Bonthorn, Wychnor       1006094         DESIGNATION:       Scheduled Monument       LIST ENTRY NUMBER:       1006094         CONTIGN:       Unknown       TREND:       Unknown         RRINCIPAL VULNERABILITY:       Arable ploughing       NEW ENTRY:       No         OWNER TYPE:       Private       CONTACT:       Imogen Sambrook 0121 625 6854         STRE NAME:       Clarence Street/Anglesey Road, Burton upon Trent;       No         OWNER TYPE:       Private       CONTACT:       Imogen Sambrook 0121 625 6854         STRE NAME:       Clarence Street/Anglesey Road, Burton upon Trent;       No         CONDITION:       Very bad       TREND:       Deteriorating         VULNERABILITY:       Very bad       REND:       Deteriorating         VULNERABILITY:	PRINCIPAL VULNERABILITY:	Mineral extraction/related subsidence	NEW ENTRY?:	No		
DESIGNATION:       Scheduled Monument       UST ENTRY NUMBER:       1009412         CONDITION:       Generally unsatisfactory with major localised problems       TREND:       Declining         PRINCIPAL VULNERABILITY:       Other       NEW ENTRY:       No         OWNER TYPE:       Other       CONTACT:       Imogen Sambrook 0121 625 6854         STE NAME:       Circular enclosures 100 yards (90 metres) south wet entry:       1006094         CONDITION:       Scheduled Monument       UST ENTRY NUMBER:       1006094         CONDITION:       Unknown       TREND:       Unknown         PRINCIPAL VULNERABILITY:       Arable ploughing       NEW ENTRY:       No         OWNER TYPE:       Private       Conservation Area, 2 LBs       New ENTRY:       No         CONDITION:       Very bad       TREND:       Deteriorating         VULNERABILITY:       High       Contact::       Ben Williscroft (LPA) 01283 50862         STE NAME:       George Street, Burton, Burton upon Trent, Burtor:       Ben Williscroft (LPA) 01283 50862         STE NAME:       George Street, Burton, Burton upon Trent, Burtor:       Ben Williscroft (LPA) 01283 50862         STE NAME:       George Street, Burton, Burton upon Trent, Burtor:       No         DESIGNATION:       Conservation Area, 7 LBs       New E	OWNER TYPE:	Mixed, multiple owners	CONTACT:	Imogen Sambrook 0121 625 6854		
CONDITION:Generally unsatisfactory with major localised problemsTREND:DecliningRINCIPAL VULNERABILITY:OtherNEW ENTRY:NoOWNER TYPE:PrivateCONTACT:Imogen Sambrook 0121 625 6854SITE NAME:Circular enclosures 100 yards (90 metres) south wet of Bonthorn, Wet NO1006094DESIGNATION:Scheduled MonumentLIST ENTRY NUMBER1006094CONDITION:UnknownTREND:UnknownCONDITION:Arable ploughingNew ENTRY:NoOWNER TYPE:PrivateConservation Area, 2 LBsNew ENTRY:NoDESIGNATION:Conservation Area, 2 LBsNEW ENTRY:DeterioratingVULNERABILITY:HighCONTACT:Ben Williscroft (LPA) 01283 50862STE NAME:George Street, Burton, Burton upon Trent, BurtorBen Williscroft (LPA) 01283 50862STE NAME:Conservation Area, 7 LBsNew ENTRY:NoDESIGNATION:Very badNEW ENTRY:NoSTE NAME:Conservation Area, 7 LBsNew ENTRY:NoCONTICTON:Very badTREND:Improving	SITE NAME:	Bowl barrow 330 metres east of Weaver Farm,	Wootton			
ProblemsproblemsNoticeDecliningPRINCIPAL VULNERABILITY:OtherNEW ENTRY:NoOWNER TYPE:PrivateCONTACT:Imogen Sambrook 0121 625 6854SITE NAME:Circular enclosures 100 yards (90 metres) south west of Bonthorn, WychnorImogen Sambrook 0121 625 6854DESIGNATION:Scheduled MonumentLIST ENTRY NUMBER:1006094CONDITION:UnknownTREND:UnknownPRINCIPAL VULNERABILITY:Arable ploughingNEW ENTRY:NoOWNER TYPE:PrivateCONTACT:Imogen Sambrook 0121 625 6854STE NAME:Clarence Street/Anglesey Road, Burton upon Trent, AngleseyImogen Sambrook 0121 625 6854CONDITION:Very badNEW ENTRY:NoDESIGNATION:Conservation Area, 2 LBsNEW ENTRY:NoVULNERABILITY:HighCONTACT:Ben Williscroft (LPA) 01283 50862STE NAME:George Street, Burton, Burton upon Trent, BurtorNoDESIGNATION:Conservation Area, 7 LBsNew ENTRY:NoDESIGNATION:Very badREND:Improving	DESIGNATION:	Scheduled Monument	LIST ENTRY NUMBER:	1009412		
OWNER TYPE:PrivateCONTACT:Imogen Sambrook 0121 625 6854STE NAME:Circular enclosures 100 yards (90 metres) south wet of Bonthorn, Wet NUMBER106094DESIGNATION:Scheduled MonumentUIST ENTRY NUMBER1006094CONDITION:UnknownTREND:UnknownPRINCIPAL VULNERABILITY:Arable ploughingNEW ENTRY?:NoOWNER TYPE:PrivateConservation Area, 2 LBsNEW ENTRY?:NoSTEE NAME:George Street, Burton, Burton upon Treet, Burton:New ENTRY?:NoVULNERABILITY:HighCONTACT:Ben Williscroft (LPA) 01283 50862VULNERABILITY:George Street, Burton, Burton upon Treet, Burton:NoDESIGNATION:Conservation Area, 7 LBsNoVEW ENTRY?:NoNoDESIGNATION:Very badTREND:NoDESIGNATION:Very badTREND:NoDESIGNATION:Yery badTREND:NoDESIGNATION:Very badTREND:NoDESIGNATION:Yery badTREND:No	CONDITION:		TREND:	Declining		
SITE NAME:       Circular enclosures 100 yards (90 metres) south west of Bonthorn, Wychnor         DESIGNATION:       Scheduled Monument       LIST ENTRY NUMBER:       1006094         CONDITION:       Unknown       TREND:       Unknown         PRINCIPAL VULNERABILITY:       Arable ploughing       New ENTRY?:       No         OWNER TYPE:       Private       CONTACT:       Imogen Sambrook 0121 625 6854         SITE NAME:       Clarence Street/Anglesey Road, Burton upon Trent, Anglesey       No         DESIGNATION:       Conservation Area, 2 LBs       New ENTRY?:       No         CONDITION:       Very bad       TREND:       Deteriorating         VULNERABILITY:       High       Conservation Area, 7 LBs       Ben Williscroft (LPA) 01283 50862         SITE NAME:       Conservation Area, 7 LBs       New ENTRY?:       No         DESIGNATION:       Very bad       TREND:       Improving	PRINCIPAL VULNERABILITY:	Other	NEW ENTRY?:	No		
DESIGNATION:       Scheduled Monument       LIST ENTRY NUMBER:       1006094         CONDITION:       Unknown       TREND:       Unknown         PRINCIPAL VULNERABILITY:       Arable ploughing       NEW ENTRY:       No         OWNER TYPE:       Private       CONTACT:       Imogen Sambrook 0121 625 6854         SITE NAME:       Clarence Street/Anglesey Road, Burton upon Trent, Anglesey       New ENTRY:       No         DESIGNATION:       Conservation Area, 2 LBs       NEW ENTRY:       No         CONDITION:       Very bad       TREND:       Deteriorating         VULNERABILITY:       High       ConTACT:       Ben Williscroft (LPA) 01283 50862         SITE NAME:       George Street, Burton, Burton upon Trent, Burton       Sontact:       Ben Williscroft (LPA) 01283 50862         SITE NAME:       George Street, Burton, Burton upon Trent, Burton       No       Sontact:       No         DESIGNATION:       Very bad       NEW ENTRY:       No       No         DESIGNATION:       Very bad       NEW ENTRY:       No	OWNER TYPE:	Private	CONTACT:	Imogen Sambrook 0121 625 6854		
CONDITION:UnknownTREND:UnknownPRINCIPAL VULNERABILITY:Arable ploughingNEW ENTRY:NoOWNER TYPE:PrivateConstantConstantSITE NAME:Clarence Street/Anglesey Road, Burton upon Trent, BurtonNEW ENTRY:NoDESIGNATION:Conservation Area, 2 LBsNEW ENTRY:NoCONDITION:Very badTREND:DeterioratingVULNERABILITY:HighConservation Area, 7 LBsNEW ENTRY:DESIGNATION:Conservation Area, 7 LBsNEW ENTRY:NoDESIGNATION:Very badNEW ENTRY:NoDESIGNATION:Conservation Area, 7 LBsNEW ENTRY:NoCONDITION:Very badTREND:New ENTRY:NoDESIGNATION:Conservation Area, 7 LBsNEW ENTRY:NoCONDITION:Very badTREND:Improving	SITE NAME:	Circular enclosures 100 yards (90 metres) south	west of Bonthorn, V	√ychnor		
PRINCIPAL VULNERABILITY:       Arable ploughing       NEW ENTRY?:       No         OWNER TYPE:       Private       CONTACT:       Imogen Sambrook 0121 625 6854         SITE NAME:       Clarence Street/Anglesey Road, Burton upon Trent, Anglesey       NEW ENTRY?:       No         DESIGNATION:       Conservation Area, 2 LBs       NEW ENTRY?:       No         CONDITION:       Very bad       TREND:       Deteriorating         VULNERABILITY:       High       Contact:       Ben Williscroft (LPA) 01283 50862         SITE NAME:       George Street, Burton, Burton upon Trent, Burton       NEW ENTRY?:       No         DESIGNATION:       Conservation Area, 7 LBs       NEW ENTRY?:       No         CONDITION:       Very bad       TREND:       Improving	DESIGNATION:	Scheduled Monument	LIST ENTRY NUMBER:	1006094		
OWNER TYPE:       Private       CONTACT:       Imogen Sambrook 0121 625 6854         SITE NAME:       Clarence Street/Anglesey Road, Burton upon Trent, Anglesey       New ENTRY?:       No         DESIGNATION:       Conservation Area, 2 LBs       NEW ENTRY?:       No         CONDITION:       Very bad       TREND:       Deteriorating         vulnerAbilitY:       High       CONTACT:       Ben Williscroft (LPA) 01283 50862         SITE NAME:       George Street, Burton, Burton upon Trent, Burton       New ENTRY?:       No         DESIGNATION:       Conservation Area, 7 LBs       NEW ENTRY?:       No         CONDITION:       Very bad       TREND:       Improving	CONDITION:	Unknown	TREND:	Unknown		
SITE NAME:       Clarence Street/Anglesey Road, Burton upon Trent, Anglesey         DESIGNATION:       Conservation Area, 2 LBs       New ENTRY?:       No         CONDITION:       Very bad       TREND:       Deteriorating         vulnerABILITY:       High       Conservation Area, 7 LBs       Ben Williscroft (LPA) 01283 50862         SITE NAME:       George Street, Burton, Burton upon Trent, Burton       New ENTRY?:       No         DESIGNATION:       Conservation Area, 7 LBs       New ENTRY?:       No         CONDITION:       Very bad       TREND:       Improving	PRINCIPAL VULNERABILITY:	Arable ploughing	NEW ENTRY?:	No		
DESIGNATION:       Conservation Area, 2 LBs       NEW ENTRY?:       No         CONDITION:       Very bad       TREND:       Deteriorating         vullNERABILITY:       High       CONTACT:       Ben Williscroft (LPA) 01283 50862         SITE NAME:       George Street, Burton, Burton upon Trent, Burton       NEW ENTRY?:       No         DESIGNATION:       Conservation Area, 7 LBs       NEW ENTRY?:       No         CONDITION:       Very bad       TREND:       Improving	OWNER TYPE:	Private	CONTACT:	Imogen Sambrook 0121 625 6854		
CONDITION:       Very bad       TREND:       Deteriorating         VULNERABILITY:       High       CONTACT:       Ben Williscroft (LPA) 01283 50862         SITE NAME:       George Street, Burton, Burton upon Trent, Burton       Very bad       New ENTRY?:       No         DESIGNATION:       Very bad       Very bad       Improving       Improving	SITE NAME:	Clarence Street/Anglesey Road, Burton upon Tr	ent, Anglesey			
VULNERABILITY:       High       CONTACT:       Ben Williscroft (LPA) 01283 50862         SITE NAME:       George Street, Burton, Burton upon Trent, Burton          DESIGNATION:       Conservation Area, 7 LBs       NEW ENTRY?:       No         CONDITION:       Very bad       TREND:       Improving	DESIGNATION:	Conservation Area, 2 LBs	NEW ENTRY?:	No		
SITE NAME:     George Street, Burton, Burton upon Trent, Burton       DESIGNATION:     Conservation Area, 7 LBs       CONDITION:     Very bad	CONDITION:	Very bad	TREND:	Deteriorating		
DESIGNATION:     Conservation Area, 7 LBs     NEW ENTRY?:     No       CONDITION:     Very bad     TREND:     Improving	VULNERABILITY:	High	CONTACT:	Ben Williscroft (LPA) 01283 50862		
CONDITION: Very bad TREND: Improving	SITE NAME:	George Street, Burton, Burton upon Trent, Burt	on			
,	DESIGNATION:	Conservation Area, 7 LBs	NEW ENTRY?:	No		
VULNERABILITY: High CONTACT: Ben Williscroft (LPA) 01283 50862	CONDITION:	Very bad	TREND:	Improving		
	VULNERABILITY:	High	CONTACT:	Ben Williscroft (LPA) 01283 50862		

#### PRIORITY CATEGORIES

#### Immediate risk of further rapid deterioration or loss of fabric; no А

- B Immediate risk of further rapid deterioration or loss of fabric; solution agreed.
   C Slow decay; no solution agreed.

 D Slow decay; solution agreed but F not yet implemented.
 E Under repair or in fair to good repair, but no user identified; or under threat of vacancy with no obvious new user (applicable only to buildings capable of beneficial use) use).

Repair scheme in progress and (where applicable) end use or user identified; or functionally redundant buildings with new use agreed but not yet implemented.

NOTE Last year's priority category is shown in brackets (otherwise, New Entry is noted).

- CA Conservation Area LB Listed Building LPA Local Planning Authon NP National Park RPG Registered Park and 0 SM Scheduled Monumen UA Unitary Authority WHS World Heritage Site

  - Conservation Area Listed Building Local Planning Authority National Park Registered Park and Garden Scheduled Monument

#### HERITAGE AT RISK 2015 / WEST MIDLANDS / LICHFIELD

#### LICHFIELD



SITE NAME: Angel Croft Hotel, front railings and gates, Beacon Street, Lichfield DESIGNATION: Listed Building grade II\*, CA CONDITION: Poor OCCUPANCY: Vacant/not in use PRIORITY CATEGORY: B (B) OWNER TYPE: Private

1187354

LIST ENTRY NUMBER:

A fine three storey hotel, built circa 1750 in brick with ashlar dressings. The railings and gates are included in its listing and are also in poor condition. The building has been empty for some time. There has been water damage to ceilings as a result of break-ins but this has now dried out and the building appears to have stabilised. Permission has been granted for conversion to apartments with an agreement to secure the repair of the gates and railings. There is no confirmed start date for commencement of works on-site.

Contact: Julie Taylor 0121 625 6848

© Historic England



	SITE NAME:	Church Tower north of Church of St John, St Johns Hill, Shenstone	C13 derelict church tower with later alterations. There no plans for future use of the church at the moment. L Planning Authority building inspectors have visited and structure is considered stable at present. An Historic	
Sec.	DESIGNATION:	Listed Building grade II*, CA	structure is considered stable at present. An Historic England architect has visited and advised on the removal of	
	CONDITION:	Very bad	ivy. The Local Planning Authority is in discussion with the Parish Council and church to agree a repair scheme.	
10,00	OCCUPANCY:	N/A		
	PRIORITY CATEGORY:	A (A)		
	OWNER TYPE:	Religious organisation		
	LIST ENTRY NUMBER:	1038830	Contact: John Tiernan 0121 625 6839	

© Historic England

SITE NAME:	Site of round barrow near River Tame, Alrewas		
DESIGNATION:	Scheduled Monument	LIST ENTRY NUMBER:	1006090
CONDITION:	Unknown	TREND:	Unknown
PRINCIPAL VULNERABILITY:	Other	NEW ENTRY ?:	No
OWNER TYPE:	Commercial company, multiple owners	CONTACT:	Imogen Sambrook 0121 625 6854
SITE NAME:	Air photographic site south west of Elford, Fisher	wick	
DESIGNATION:	Scheduled Monument	LIST ENTRY NUMBER:	1006100
CONDITION:	Unknown	TREND:	Unknown
PRINCIPAL VULNERABILITY:	Arable ploughing	NEW ENTRY ?:	No
OWNER TYPE:	Local authority, multiple owners	CONTACT:	Imogen Sambrook 0121 625 6854
SITE NAME:	Causewayed enclosure, Fradley and Streethay		
DESIGNATION:	Scheduled Monument	LIST ENTRY NUMBER:	1002964
CONDITION:	Unknown	TREND:	Unknown
PRINCIPAL VULNERABILITY:	Arable ploughing	NEW ENTRY ?:	No
OWNER TYPE:	Private, multiple owners	CONTACT:	Imogen Sambrook 0121 625 6854
SITE NAME:	Settlement sites and enclosures 500 yards (460 m	etres) north east of	Sittles Farm, Fradley and Streethay
DESIGNATION:	Scheduled Monument	LIST ENTRY NUMBER:	1006091
CONDITION:	Unknown	TREND:	Unknown
PRINCIPAL VULNERABILITY:	Arable ploughing	NEW ENTRY ?:	No
OWNER TYPE:	Private	CONTACT:	Imogen Sambrook 0121 625 6854

# PRIORITY CATEGORIES

#### Immediate risk of further rapid deterioration or loss of fabric; no А

D

Е

- solution agreed. Immediate risk of further rapid deterioration or loss of fabric; В solution agreed but not yet implemented.
- C Slow decay; no solution agreed.

Slow decay; solution agreed but F not yet implemented.

Under repair or in fair to good repair, but no user identified; or under threat of vacancy with no obvious new user (applicable only to buildings capable of beneficial use).

Repair scheme in progress and (where applicable) end use or user identified; or functionally redundant buildings with new use agreed but not yet implemented.

NOTE Last year's priority category is shown in brackets (otherwise, New Entry is noted).

- CA
- LB LPA
- Conservation Area Listed Building Local Planning Authority National Park NP RPG
  - Registered Park and Garden Scheduled Monument
- SM UA WHS
  - Unitary Authority World Heritage Site

#### HERITAGE AT RISK 2015 / WEST MIDLANDS / LICHFIELD / NEWCASTLE-UNDER-LYME

SITE NAME:	Manor House, Hamstall Ridware		
DESIGNATION:	Scheduled Monument, 3 LBs, CA	LIST ENTRY NUMBER:	1006119
CONDITION:	Extensive significant problems	TREND:	Declining
PRINCIPAL VULNERABILITY:	Collapse	NEW ENTRY?:	No
OWNER TYPE:	Private, multiple owners	CONTACT:	Imogen Sambrook 0121 625 6854
SITE NAME:	Fazeley and Bonehill, Fazeley / Drayton Bassett		
DESIGNATION:	Conservation Area, 12 LBs	NEW ENTRY?:	No
CONDITION:	Very bad	TREND:	No significant change
VULNERABILITY:	Low	CONTACT:	Debbie Boffin (LPA) 01543 308203

# NEWCASTLE-UNDER-LYME

	SITE NAME:	Model farm complex south west of Betley Old Hall, Main Street, Betley	Early C19 model farm including a range of cowhouses, a granary, cartshed, stables and watermill. The owner is currently repairing the buildings for agricultural and storage
	DESIGNATION:	Listed Building grade II*, CA	use. Repairs to the granary have been completed. The front range and vaults have been stabilised. Repairs are on-
	CONDITION:	Fair	going to the bottom yard range.
	OCCUPANCY:	Vacant/not in use	
	PRIORITY CATEGORY:	F (F)	
	OWNER TYPE:	Private	
ric England	LIST ENTRY NUMBER:	1 188395	Contact: Julie Taylor 0121 625 6848



© Historic England Archive

© Historic England

© Historic

Remains of a medieval castle dating mainly from the early SITE NAME: Heighley Castle, Heighley Lane, CI3. Only fragments of walling survive due to it being partly demolished in the Civil War. The castle is heavily Madeley Scheduled Monument and Listed overgrown with masonry eroding and is generally in a very DESIGNATION: Building grade II poor condition. A Historic England Section 17 Management Agreement is to be considered with the owner for CONDITION: Poor vegetation clearance prior to undertaking a condition OCCUPANCY: N/A survey and masonry consolidation. PRIORITY CATEGORY: A (A) OWNER TYPE: Private LIST ENTRY NUMBER: 1011070 and 1353703 Contact: Jenny Marriott 01691 780677



SITE NAME:	Gatehouse, walls and bollards to Maer Hall, Maer	Late C18 gatehouse, walls and bollards forming the approach to Maer Hall. The Hall is set in an early C19 park
DESIGNATION:	Listed Building grade II*, CA	by John Webb. The property is associated with the Wedgwood and Darwin families. The condition of the
CONDITION:	Poor	gatehouse continues to deteriorate with repairs to the roof, gables and stonework required. Further negotiations
OCCUPANCY:	N/A	are underway regarding repairs.
PRIORITY CATEGORY:	C (C)	
OWNER TYPE:	Private	
LIST ENTRY NUMBER:	1027834	Contact: Julie Taylor 0121 625 6848

SITE NAME:	Heighley Castle, Madeley		
DESIGNATION:	Scheduled Monument and Listed Building grade II	LIST ENTRY NUMBER:	1011070 and 1353703
CONDITION:	Extensive significant problems	TREND:	Declining
PRINCIPAL VULNERABILITY:	Scrub/tree growth	NEW ENTRY?:	Yes
OWNER TYPE:	Private	CONTACT:	Jenny Marriott 01691 780677

# PRIORITY CATEGORIES

#### Immediate risk of further rapid deterioration or loss of fabric; no А

- solution agreed. Immediate risk of further rapid В deterioration or loss of fabric; solution agreed but not yet implemented.
- C Slow decay; no solution agreed.

Slow decay; solution agreed but F not yet implemented.

D

Е

Under repair or in fair to good repair, but no user identified; or under threat of vacancy with no obvious new user (applicable only to buildings capable of beneficial use).

Repair scheme in progress and (where applicable) end use or user identified; or functionally redundant buildings with new use agreed but not yet implemented.

NOTE Last year's priority category is shown in brackets (otherwise, New Entry is noted).

- CA
- Conservation Area Listed Building Local Planning Authority National Park LB LPA
- NP RPG
- Registered Park and Garden Scheduled Monument SM
- UA Unitary Authority WHS World Heritage Site

#### HERITAGE AT RISK 2015 / WEST MIDLANDS / NEWCASTLE-UNDER-LYME / PEAK DISTRICT (NP) / SOUTH STAFFORDSHIRE

SITE NAME:	Butterton, Newcastle under Lyme, Whitmore		
DESIGNATION:	Conservation Area, 5 LBs	NEW ENTRY ?:	No
CONDITION:	Very bad	TREND:	No significant change
VULNERABILITY:	Medium	CONTACT:	Louise Wallace (LPA) 01782 717717

# PEAK DISTRICT (NP)

© Histo

· · /			
000	SITE NAME:	Critchlow Monument, Sheen, Staffordshire Moorlands	Chest tomb and railing c1853. In poor condition.
	DESIGNATION:	Listed Building grade II*, CA	
	CONDITION:	Poor	
	OCCUPANCY:	N/A	
	PRIORITY CATEGORY:	C (C)	
C. D. H. H. H. H.	OWNER TYPE:	Private	
oric England	LIST ENTRY NUMBER:	1374551	Contact: Imogen Sambrook 0121 625 6854

SITE NAME: Bowl barrow 450 metres east of Stanshope, Alstonefield, Staffordshire Moorlands LIST ENTRY NUMBER: DESIGNATION Scheduled Monument 1010798 Generally satisfactory but with significant localised CONDITION: TREND: Declining problems PRINCIPAL VULNERABILITY: NEW ENTRY ?: Animal burrowing - localised/limited No OWNER TYPE: CONTACT: Imogen Sambrook 0121 625 6854 Private SITE NAME: Copper mines on Ecton Hill, Wetton, Staffordshire Moorlands DESIGNATION: LIST ENTRY NUMBER: Scheduled Monument 1021175 Generally satisfactory but with minor localised CONDITION: TREND: Improving problems PRINCIPAL VULNERABILITY: NEW ENTRY ?: No Scrub/tree growth OWNER TYPE: Mixed, multiple owners CONTACT: lan George 0121 625 6859

# SOUTH STAFFORDSHIRE

	SITE NAME:	Stable Court at Four Ashes Hall, Four Ashes, Enville	Stable court incorporating extensive farm outbuilding ranges at Four Ashes Hall dating from the mid to late C18
	DESIGNATION:	Listed Building grade II*	with C20 alterations. One range has virtually collapsed and the roofs are in very bad state. A programme of urgent
	CONDITION:	Very bad	repairs to the main frontage of the building was completed in 2006 with a Historic England grant, but the rest of the
	OCCUPANCY:	Vacant/not in use	building remains in very poor condition. A Historic England
	PRIORITY CATEGORY:	A (A)	architect has visited and discussions on a funding package continue.
	OWNER TYPE:	Private	
© Historic England Archive	LIST ENTRY NUMBER:	1277027	Contact: John Tiernan 0121 625 6839

SITE NAME:	Roman fort west of Eaton House, Brewood and Coven		
DESIGNATION:	Scheduled Monument	LIST ENTRY NUMBER:	1006098
CONDITION:	Unknown	TREND:	Unknown
PRINCIPAL VULNERABILITY:	Arable ploughing	NEW ENTRY?:	No
OWNER TYPE:	Private	CONTACT:	Imogen Sambrook 0121 625 6854

#### PRIORITY CATEGORIES

#### Immediate risk of further rapid deterioration or loss of fabric; no А

D

Е

- solution agreed. Immediate risk of further rapid В deterioration or loss of fabric; solution agreed but not yet implemented.
- C Slow decay; no solution agreed.

Slow decay; solution agreed but F not yet implemented.

Under repair or in fair to good repair, but no user identified; or under threat of vacancy with no obvious new user (applicable only to buildings capable of beneficial use).

Repair scheme in progress and (where applicable) end use or user identified; or functionally redundant buildings with new use agreed but not yet implemented.

NOTE Last year's priority category is shown in brackets (otherwise, New Entry is noted).

# ABBREVIATIONS

- CA
- LB LPA
- Conservation Area Listed Building Local Planning Authority National Park
- NP RPG
- Registered Park and Garden Scheduled Monument SM

UA Unitary Authority WHS World Heritage Site

#### HERITAGE AT RISK 2015 / WEST MIDLANDS / SOUTH STAFFORDSHIRE / STAFFORD

SITE NAME:	Site of Pennocrucium, east of Stretton Bridge, Brewood and Coven / Lapley, Stretton and Wheaton Aston			
DESIGNATION:	Scheduled Monument	LIST ENTRY NUMBER:	1006121	
CONDITION:	Unknown	TREND:	Unknown	
PRINCIPAL VULNERABILITY:	Arable ploughing	NEW ENTRY?:	No	
OWNER TYPE:	Private, multiple owners	CONTACT:	Imogen Sambrook 0121 625 6854	
SITE NAME:	Rodbaston Old Hall moated site and fishpond, Pen	kridge		
DESIGNATION:	Scheduled Monument	LIST ENTRY NUMBER:	1011893	
CONDITION:	Generally satisfactory but with significant localised problems	TREND:	Declining	
PRINCIPAL VULNERABILITY:	Scrub/tree growth	NEW ENTRY?:	No	
OWNER TYPE:	Educational (independent)	CONTACT:	Jenny Marriott 01691 780677	
SITE NAME:	Roman camp, Kinvaston, Penkridge / Lapley, Strett	on and Wheaton A	ston	
DESIGNATION:	Scheduled Monument	LIST ENTRY NUMBER:	1006104	
CONDITION:	Unknown	TREND:	Unknown	
PRINCIPAL VULNERABILITY:	Stock erosion - moderate	NEW ENTRY?:	No	
OWNER TYPE:	Government or agency	CONTACT:	Imogen Sambrook 0121 625 6854	
SITE NAME:	Penkridge			
DESIGNATION:	Conservation Area	NEW ENTRY?:	No	
CONDITION:	Very bad	TREND:	Deteriorating	
VULNERABILITY:	Low	CONTACT:	Planning Policy Team (LPA) 01902 696000	

# STAFFORD

	SITE NAME:	Trentham Tower, Sandon Park, Sandon, Sandon and Burston	Folly tower of circa 1840 located in the centre of the C18- C19 Upper Park, approximately 700 metres north east of
	DESIGNATION:	Listed Building grade II*, RPG grade II	the house. It forms part of one of the stone towers from Trentham Hall, designed by Sir Charles Barry and moved to this location after Trentham's demolition in 1910-12.
	CONDITION:	Poor	There are a number of structural concerns and assorted masonry defects present. A repairs contract to address
	OCCUPANCY:	N/A	these issues, funded under a Natural England Stewardship
	PRIORITY CATEGORY:	F(C)	scheme, has started and should be complete by October 2015.
	OWNER TYPE:	Private	
© Historic England	LIST ENTRY NUMBER:	189768	Contact: Imogen Sambrook 0121 625 6854



	SITE NAME:	Engine House and Boiler House at Mill Meece Pumping Station, Standon	Former pumping station that now operates as a museum which was built around 1914 for the Staffordshire Potter Waterworks Company. The building was designed by
	DESIGNATION:	Listed Building grade II*	William Campbell and constructed by Thomas Godwin and Son. The engine house and boiler house form part of an
	OCCUPANCY: ( PRIORITY CATEGORY: /	Poor	exceptionally complete pumping station site in which the integrated process of water pumping is still readable.
		Occupied/in use	Repairs are urgently required to the roof.
		A (New entry)	
		Utility	
	LIST ENTRY NUMBER:	1039047	Contact: Julie Taylor 0121 625 6848

© Historic England

# PRIORITY CATEGORIES

- Immediate risk of further rapid deterioration or loss of fabric; no А
- Immediate risk of further rapid deterioration or loss of fabric; solution agreed but not yet В implemented.
- C Slow decay; no solution agreed.

 D Slow decay; solution agreed but F not yet implemented.
 E Under repair or in fair to good repair, but no user identified; or under threat of vacancy with no obvious new user (applicable only to buildings capable of beneficial use) use).

Repair scheme in progress and (where applicable) end use or user identified; or functionally redundant buildings with new use agreed but not yet implemented.

NOTE Last year's priority category is shown in brackets (otherwise, New Entry is noted).

- CA Conservation Area LB Listed Building LPA Local Planning Authon NP National Park RPG Registered Park and 0 SM Scheduled Monumen UA Unitary Authority WHS World Heritage Site
  - Conservation Area Listed Building Local Planning Authority National Park Registered Park and Garden Scheduled Monument

#### HERITAGE AT RISK 2015 / WEST MIDLANDS / STAFFORD / STAFFORDSHIRE MOORLANDS

	SITE NAME:	Remains of Trentham Hall, the Grand Entrance and Orangery, Park Drive, Trentham Gardens, Swynnerton	The remains of a country house of 1833-42 by Sir Charles Barry and Orangery of 1808, situated in an C18/C19 park by Lancelot Brown. Emergency repairs have been carried out and the adjacent Italian gardens have been successfully
	DESIGNATION:	Listed Building grade II*, RPG grade II*, CA	restored. However, several heritage assets on the site are still in need of repair and viable new uses.
	CONDITION:	Poor	
	OCCUPANCY:	Vacant/not in use	
© Historic England Archive PRIORITY CATEGORY: A (A)	A (A)		
	OWNER TYPE:	Commercial company	
	LIST ENTRY NUMBER:	1190243	Contact: Julie Taylor 0121 625 6848

SITE NAME:	Moated site in Reynold's Orchard, Eccleshall		
DESIGNATION:	Scheduled Monument	LIST ENTRY NUMBER:	1011051
CONDITION:	Generally unsatisfactory with major localised problems	TREND:	Declining
PRINCIPAL VULNERABILITY:	Animal burrowing - extensive	NEW ENTRY?:	No
OWNER TYPE:	Commercial company	CONTACT:	Jenny Marriott 01691 780677
SITE NAME:	Bowl barrow north of Hargreaves Wood, Swynr	nerton	
DESIGNATION:	Scheduled Monument	LIST ENTRY NUMBER:	1009315
CONDITION:	Unknown	TREND:	Unknown
PRINCIPAL VULNERABILITY:	Arable ploughing	NEW ENTRY?:	No
OWNER TYPE:	Private	CONTACT:	Imogen Sambrook 0121 625 6854
SITE NAME:	Foregate and St Georges		
DESIGNATION:	Conservation Area	NEW ENTRY?:	Yes
CONDITION:	Very bad	TREND:	Improving significantly
VULNERABILITY:	Medium	CONTACT:	Penny McKnight (LPA) 01785 619337
SITE NAME:	Trentham, Swynnerton		
DESIGNATION:	Conservation Area, 30 LBs, RPG grade II*	NEW ENTRY?:	No
CONDITION:	Very bad	TREND:	No significant change
VULNERABILITY:	Low	CONTACT:	Penny McKnight (LPA) 01785 619337
SITE NAME:	Walk Mill, Eccleshall		
DESIGNATION:	Conservation Area, LB grade II	NEW ENTRY?:	No
CONDITION:	Very bad	TREND:	Deteriorating significantly
VULNERABILITY:	Medium	CONTACT:	Penny McKnight (LPA) 01785 619337

# STAFFORDSHIRE MOORLANDS

	SITE NAME:	Biddulph Old Hall, Biddulph	Substantial remains of a mansion constructed in the 1580s
ALL ALL	DESIGNATION:	Scheduled Monument, part in LB grade II*	for Francis Biddulph. It came under siege by the Parliamentarians in 1643 when the east range was destroyed and the house fired. The tower and rest of the
S CUTT	CONDITION:	Poor	remains are in need of consolidation. Works were partially completed with the aid of a Historic England grant but have
Partie 1	OCCUPANCY:	N/A	stalled for some years now.
	PRIORITY CATEGORY:	C (C)	
to the	OWNER TYPE:	Private	
© Historic England	LIST ENTRY NUMBER:	1014688	Contact: Sarah Lewis 0121 625 6886

© Historic England

あためのないので、

# PRIORITY CATEGORIES

- C Slow decay; no solution agreed.
- A Immediate risk of further rapid deterioration or loss of fabric; no solution agreed.
   B Immediate risk of further rapid deterioration or loss of fabric; solution agreed but not yet implemented.
   C Slow decay: no solution agreed.
   D Slow decay; solution agreed but F not yet implemented.
   C Slow decay: no solution agreed.
   D Slow decay; solution agreed but F not yet implemented.
   D Slow decay; solution agreed but not yet implemented.
   D Slow decay; solution agreed but F not yet implemented.
   D Slow decay; solution agreed but not yet implemented.
   D Slow decay; solution agreed but not yet implemented.
   D Slow decay; solution agreed but not yet implemented. use).

Repair scheme in progress and (where applicable) end use or user identified; or functionally redundant buildings with new use agreed but not yet implemented.

NOTE Last year's priority category is shown in brackets (otherwise, New Entry is noted).

- CA LB
- LB LPA NP RPG SM
- Conservation Area Listed Building Local Planning Authority National Park Registered Park and Garden Scheduled Monument
- UA Unitary Authority WHS World Heritage Site

#### HERITAGE AT RISK 2015 / WEST MIDLANDS / STAFFORDSHIRE MOORLANDS

	SITE NAME:	Prospect Tower and attached wing, Knypersley, Biddulph	Built in 1828 by John Bateman as a gamekeeper's house and eye-catcher on the Knypersley Hall estate. It is a three
	DESIGNATION:	Listed Building grade II*	storey octagonal structure in red sandstone with side wing and crenellated parapets. The building has been disused for
	CONDITION:	Poor	about 25 years and the fabric is gradually deteriorating. The County Council is considering alternative options for reuse
	OCCUPANCY:	Vacant/not in use	but have been challenged by the presence of bats.
	PRIORITY CATEGORY:	C (C)	
	OWNER TYPE:	Local authority	
ic England	LIST ENTRY NUMBER:	1037810	Contact: Imogen Sambrook 0121 625 6854

	SITE NAME:	Hales Hall, Oakamoor Road, Cheadle	Baroque style, small country house built in 1712 for Mrs Grosvenor the granddaughter of Sir Matthew Hale, Lord
	DESIGNATION:	Listed Building grade II*	Chief Justice of England (1670-1676). The condition of the house has deteriorated, with water ingress from the roof
	CONDITION:	Poor	being of particular concern. Hales Hall is currently for sale.
	OCCUPANCY:	Part occupied/part in use	
	PRIORITY CATEGORY:	A (New entry)	
	OWNER TYPE:	Private	
±	LIST ENTRY NUMBER:	1204735	Contact: Julie Taylor 0121 625 6848

Country house, walls and gatehouse, c1810, set in early SITE NAME: Alton Towers and attached C19 valley gardens. Derelict when listed. A complete garden walls and gatehouse, Alton Park, Farley condition survey was undertaken and emergency work completed. A Conservation Management Plan has been Listed Building grade II\*, RPG prepared and phased programme of further works is on-DESIGNATION: grade l going. CONDITION: Poor OCCUPANCY: Vacant/not in use PRIORITY CATEGORY: E (E) © Historic England Archive OWNER TYPE: Commercial company LIST ENTRY NUMBER: 1374685 Contact: Julie Taylor 0121 625 6848

	SITE NAME:	Sharpecliffe Hall, Ipstones	A large country house dated 1673 but restored and
	DESIGNATION:	Listed Building grade II*	enlarged in the C19. It may hide earlier fabric. Some repairs have been undertaken in recent years but essential roof
	CONDITION:	Poor	repairs to the wings are still needed.
	OCCUPANCY:	Vacant/not in use	
	PRIORITY CATEGORY:	C (E)	
	OWNER TYPE:	Private	
	LIST ENTRY NUMBER:	3746	Contact: Julie Taylor 0121 625 6848

© Historic England

© Historic

© Historic England



SITE NAME:	The Gazebo west of Whitehough, Ipstones	An early C18 gazebo in the grounds of the C17 farmhouse at Whitehough. Some repairs were undertaken in the
DESIGNATION:	Listed Building grade II*	1990s with grant assistance from Historic England. However, further repair works are now required to the
CONDITION:	Fair	roof, stonework and joinery to complete the restoration.
OCCUPANCY:	Vacant/not in use	
PRIORITY CATEGORY:	C (C)	
OWNER TYPE:	Private	
LIST ENTRY NUMBER:	1374612	Contact: Julie Taylor 0121 625 6848

© Historic England

#### PRIORITY CATEGORIES

- Immediate risk of further rapid deterioration or loss of fabric; no А
- solution agreed. Immediate risk of further rapid deterioration or loss of fabric; В solution agreed but not yet implemented.
- C Slow decay; no solution agreed.
- Slow decay; solution agreed but F not yet implemented. Under repair or in fair to good repair, but no user identified; or under threat of vacancy with no

D

Е

use).

Repair scheme in progress and (where applicable) end use or user identified; or functionally redundant buildings with new use agreed but not yet implemented. obvious new user (applicable only to buildings capable of beneficial

NOTE Last year's priority category is shown in brackets (otherwise, New Entry is noted).

- CA
- LB LPA
- Conservation Area Listed Building Local Planning Authority National Park
- NP RPG
  - Registered Park and Garden Scheduled Monument
- SM UA WHS
  - Unitary Authority World Heritage Site

#### HERITAGE AT RISK 2015 / WEST MIDLANDS / STAFFORDSHIRE MOORLANDS / TAMWORTH



NAME:	Church of St Chad, A 53, Longsdon	Do co
INATION:	Listed Place of Worship grade II*	wa sp
DITION:	Poor	рс an
RITY CATEGORY:	C (C)	fai
IER TYPE:	Religious organisation	blo
NTRY NUMBER:	1037805	С

esigned by Gerald Horsley and built in 1903, this church onsists of a west tower with spire, nave and chancel and ras inspired by Norman Shaw's All Saints at Leek. The pire masonry is colonised by saplings and requires reointing. The rainwater goods are blocked and ineffective nd some of the roof tiles are starting to delaminate and ail. The gullies to the surface water system are also locked and ineffective.

ontact: John Tiernan 0121 625 6839

© Historic England

SITE NAME:	Paynsley Hall moated site and outer enclosure, Draycott in the Moors			
DESIGNATION:	Scheduled Monument, LB grade II	LIST ENTRY NUMBER:	1011050	
CONDITION:	Generally unsatisfactory with major localised problems	TREND:	Declining	
PRINCIPAL VULNERABILITY:	Dumping	NEW ENTRY?:	No	
OWNER TYPE:	Private	CONTACT:	Imogen Sambrook 0121 625 6854	
SITE NAME:	Dieu-la-Cres Abbey (remains of), Leek			
DESIGNATION:	Scheduled Monument, 2 LBs	LIST ENTRY NUMBER:	1006107	
CONDITION:	Extensive significant problems	TREND:	Declining	
PRINCIPAL VULNERABILITY:	Collapse	NEW ENTRY?:	No	
OWNER TYPE:	Private	CONTACT:	Imogen Sambrook 0121 625 6854	
SITE NAME:	Alton and Farley			
DESIGNATION:	Conservation Area	NEW ENTRY ?:	No	
CONDITION:	Poor	TREND:	Deteriorating	
VULNERABILITY:	Low	CONTACT:	Gill Bayliss (LPA) 01538 395400	
SITE NAME:	Cheadle			
DESIGNATION:	Conservation Area	NEW ENTRY?:	No	
CONDITION:	Very bad	TREND:	Deteriorating	
VULNERABILITY:	Low	CONTACT:	Gill Bayliss (LPA) 01538 395400	
SITE NAME:	Leek			
DESIGNATION:	Conservation Area	NEW ENTRY ?:	No	
CONDITION:	Very bad	TREND:	Deteriorating	
VULNERABILITY:	Low	CONTACT:	Gill Bayliss (LPA) 01538 395400	

# TAMWORTH



D

Е

SITE NAME:	The Moat House, Lichfield Street
DESIGNATION:	Listed Building grade II*
CONDITION:	Poor
OCCUPANCY:	Part occupied/part in use
PRIORITY CATEGORY:	C (C)
OWNER TYPE:	Commercial company
LIST ENTRY NUMBER:	1208600

One of Tamworth's oldest and most interesting buildings. The Moat House is Elizabethan in style, built of brick with stone details; the interior features include a fine staircase and an elaborate plaster ceiling to the first floor gallery. The ground floor is currently used as a public house and restaurant. The roof is leaking and damaging the plaster ceiling. The Council has given grant aid to help stabilise the ceiling but repairs are still needed.

Contact: Julie Taylor 0121 625 6848

#### PRIORITY CATEGORIES

- Immediate risk of further rapid deterioration or loss of fabric; no А
- solution agreed. Immediate risk of further rapid В deterioration or loss of fabric; solution agreed but not yet implemented.
- С Slow decay; no solution agreed.
- Slow decay; solution agreed but F not yet implemented.

Under repair or in fair to good repair, but no user identified; or under threat of vacancy with no obvious new user (applicable only to buildings capable of beneficial use)

Repair scheme in progress and (where applicable) end use or user identified; or functionally redundant buildings with new use agreed but not yet implemented.

NOTE Last year's priority category is shown in brackets (otherwise, New Entry is noted).

# ABBREVIATIONS

WHS

- Conservation Area Listed Building CA
- LB I PA
- Local Planning Authority National Park NP
- Registered Park and Garden Scheduled Monument RPG
- SM ŬA
  - Unitary Authority World Heritage Site

#### HERITAGE AT RISK 2015 / WEST MIDLANDS / TAMWORTH / STOKE-ON-TRENT, CITY OF (UA)

	SITE NAME:	Deanery wall, Lower Gungate, Tamworth	A C14 masonry wall which was part of St Editha's Deanery. An Historic England engineer has inspected the three
	DESIGNATION:	Scheduled Monument and Listed Buildings - 2 grade II, 3 LBs, CA	surviving sections of wall, parts of which are in urgent need of maintenance and repair. The removal of plant growth, pointing and resetting of stones to wall tops are all
	CONDITION:	Poor	required. As a boundary wall, the ownership is uncertain and liability for repair unclear. Investigation is necessary
	OCCUPANCY:	N/A	
	PRIORITY CATEGORY:	C (C)	
	OWNER TYPE:	Unknown	
Historic England	LIST ENTRY NUMBER:	1006059 and 1197033; 1207833	Contact: Imogen Sambrook 0121 625 6854

SITE NAME:	Saxon defences		
DESIGNATION:	Scheduled Monument, LB grade II, part in CA	LIST ENTRY NUMBER:	1006088
CONDITION:	Unknown	TREND:	Unknown
PRINCIPAL VULNERABILITY:	Other	NEW ENTRY?:	No
OWNER TYPE:	Local authority	CONTACT:	Imogen Sambrook 0121 625 6854

and the second s	SITE
	DES
ATTER PROPERTY AND	CO
	oc
	PRIC
A DESCRIPTION OF A DESC	

© Historic England

STOKE-ON-TRENT, CITY OF (UA)

いたが、どう

©۲

	SITE NAME:	Former Wedgwood Institute (Public Library), Queen Street, Burslem	An art school and library built in 1869 in brick and terracotta with richly ornamented facade. The building is now closed and some emergency repairs have been carried
	DESIGNATION:	Listed Building grade II*	out. Proposals for the future use of the building are in the process of being finalised. The first phase of repair works
ALC: N	CONDITION:	Poor	to the external fabric started on site in February 2015 and are due to be completed by the end of July 2015.
Ħ	OCCUPANCY:	Vacant/not in use	
Щ	PRIORITY CATEGORY:	F (D)	
	OWNER TYPE:	Local authority	
	LIST ENTRY NUMBER:	1195840	Contact: John Tiernan 0121 625 6839

- TURNIN	SITE NAME:	Bethesda Methodist Chapel, Albion Street, Hanley	A former Methodist chapel built in the CI9 with intact interiors known as "the Cathedral of the Potteries". The
	DESIGNATION:	Listed Building grade II*	Historic Chapels Trust have completed external repairs with the help of grants from Historic England and the
PIL	CONDITION:	Poor	Heritage Lottery Fund. Further repairs have also been undertaken to some of the outbuildings. A final phase of
	OCCUPANCY:	Vacant/not in use	work to allow the re-use of the building is now in
	PRIORITY CATEGORY:	F (F)	development.
	OWNER TYPE:	Charity (heritage)	
© Historic England	LIST ENTRY NUMBER:	1195821	Contact: Julie Taylor 0121 625 6848
	SITE NAME:	Bottle oven and factory, Price and Kensington Teapot Works, Newcastle Street, Longport	An early C19 pottery complex with a bottle oven that has been repaired and only one range now occupied. A fire in the three storey range has resulted in the demolition of
	DESIGNATION:	Listed Building grade II*	walls above the second floor and the removal of the roof structure. Theft of slates and tiles from the roofs of many
	CONDITION:	Very bad	of the other buildings means that the complex is exposed

1	hart		-
	112	H R	35
	10	4	
a la		A SHALL BE	* a_
	C.	-Al	

SITE NAME:	Bottle oven and factory, Price and Kensington Teapot Works, Newcastle Street, Longport	An early C19 pottery complex with a bottle oven tha been repaired and only one range now occupied. A fi the three storey range has resulted in the demolition
DESIGNATION:	Listed Building grade II*	walls above the second floor and the removal of the r structure. Theft of slates and tiles from the roofs of m
CONDITION:	Very bad	of the other buildings means that the complex is expo and highly vulnerable. Urgent works are required to
OCCUPANCY:	Part occupied/part in use	stabilise the buildings while a new use is sought.
PRIORITY CATEGORY:	A (A)	
OWNER TYPE:	Commercial company	
LIST ENTRY NUMBER:	1290799	Contact: Sarah Lewis 0121 625 6886

© Historic England

f

# PRIORITY CATEGORIES

- Immediate risk of further rapid deterioration or loss of fabric; no А
- solution agreed. Immediate risk of further rapid deterioration or loss of fabric; В solution agreed but not yet implemented.
- C Slow decay; no solution agreed.
- D Slow decay; solution agreed but F not yet implemented.
   E Under repair or in fair to good repair, but no user identified; or under threat of vacancy with no obvious new user (applicable only to buildings capable of beneficial use)

use).

Repair scheme in progress and (where applicable) end use or user identified; or functionally redundant buildings with new use agreed but not yet implemented.

NOTE Last year's priority category is shown in brackets (otherwise, New Entry is noted).

- CA LB
- **L**PA
- Conservation Area Listed Building Local Planning Authority National Park Registered Park and Garden Scheduled Monument NP RPG SM
- UA Unitary Authority WHS World Heritage Site

#### HERITAGE AT RISK 2015 / WEST MIDLANDS / STOKE-ON-TRENT, CITY OF (UA)

SITE NAME:

DESIGNATION:

		, , ,	
	SITE NAME:	Chatterley Whitfield Colliery, Biddulph Road, Stoke-on-Trent	Large redundant C19/C20 colliery in need of major repair and regeneration. The site includes 15 scheduled structures
	DESIGNATION:	Scheduled Monument, 5 LBs	and 5 listed buildings. A heritage based regeneration programme has been started based on a masterplan but a
	CONDITION:	Very bad	long-term solution still needs to be agreed. Progress witth the re-use of buildings and reclamation works has been
	OCCUPANCY:	Vacant/not in use	slow however. Discussions on private sector engagemen
	PRIORITY CATEGORY:	A (A)	and longer term proposals are ongoing.
	OWNER TYPE:	Local authority	
© Historic England	LIST ENTRY NUMBER:	1015947	Contact: Bill Klemperer 0121 625 6847



	SITE NAME:	Pithead baths and canteen, Biddulph Road, Stoke-on-Trent	Originally opened in the 1860s, Chatterley Whitfield became the first mine in Britain to draw more than a
-	DESIGNATION:	Listed Building grade II*, SM	million tons of coal in a year in 1937. The pithead baths and canteen were erected at this time and are of special
Non Al	CONDITION:	Very bad	interest as an example of large scale provision for miners in the early C20. On the closure of the mine the buildings
	OCCUPANCY:	Vacant/not in use	were used to accommodate a museum. The whole colliery
	PRIORITY CATEGORY:	A (A)	site is now vacant and these buildings are in very poor condition.
	OWNER TYPE:	Local authority	
	LIST ENTRY NUMBER:	1260223	Contact: Bill Klemperer 0121 625 6847

Hulton Abbey, Leek Road,

Stoke-on-Trent

Scheduled Monument



© Historic England

© Historic England

	SITE NAME:	Church of St John the Baptist, Cross Hill, Burslem	This church was largely rebuilt in 1717 but retains its medieval tower. Non-breathable paint on the nave is
		1210131	
	LIST ENTRY NUMBER:	1210451	Contact: Julie Taylor 0121 625 6848
- Care	OWNER TYPE:	Religious organisation	clearly established.
Lettere	PRIORITY CATEGORY:	E (E)	vandalised. The fabric is now sound, but the building remains at risk until responsibility for future upkeep is
	OCCUPANCY:	N/A	Planning Authority regularly repair the doors when they are
	CONDITION:	Fair	Local Planning Authority. Further repairs to doors and the rear window have also been completed and the Local
	DESIGNATION:	Listed Building grade I	Trentham Park. A package of urgent roof repairs was carried out with funding from Historic England and the
	SHE MANE:	Trentham	1808 and set opposite to one of the entrances to
	SITE NAME:	Mausoleum, Stone Road,	A mausoleum built for the Dukes of Sutherland around
	LIST ENTRY NUMBER:	1021284	Contact: Imogen Sambrook 0121 625 6854
	OWNER TYPE:	Local authority	
	PRIORITY CATEGORY:	C (C)	
	OCCUPANCY:	N/A	stone decay and require repair.
	CONDITION:	Poor	amenity space. Below ground remains are not at risk but the hard capped wall tops are vulnerable to weathering and
Empression and an and and			



SITE NAME:	Church of St John the Baptist, Cross Hill, Burslem	This church was largely rebuilt in 1717 but retains its medieval tower. Non-breathable paint on the nave is
DESIGNATION:	Listed Place of Worship grade II	trapping moisture in brickwork, leading to significant internal damp problems and deterioration of outer brick
CONDITION:	Poor	face. Dry rot to timber of apse stained glass windows has spread into walls and inappropriate use of cement tiles on
PRIORITY CATEGORY:	C (C)	the hipped roof is leading to structural problems. The
OWNER TYPE:	Religious organisation	building has multiple fabric defects. This church has been the victim of heritage crime.
LIST ENTRY NUMBER:	1291065	Contact: John Tiernan 0121 625 6839

© Historic England

© Historic England

# PRIORITY CATEGORIES

- Immediate risk of further rapid deterioration or loss of fabric; no А
- Immediate risk of further rapid deterioration or loss of fabric; solution agreed but not yet В implemented.
- C Slow decay; no solution agreed.

D

Е

Slow decay; solution agreed but F not yet implemented. Under repair or in fair to good repair, but no user identified; or under threat of vacancy with no obvious new user (applicable only to buildings capable of beneficial use) use).

Repair scheme in progress and (where applicable) end use or user identified; or functionally redundant buildings with new use agreed but not yet implemented.

NOTE Last year's priority category is shown in brackets (otherwise, New Entry is noted).

# ABBREVIATIONS

The remains of Hulton Abbey, which was founded in 1223,

church which now survive as stub walls. The site is owned

comprise the transepts and chancel at the east end of

by Stoke-on-Trent Council and managed as a public

- CA
- LB LPA NP RPG
- Conservation Area Listed Building Local Planning Authority National Park
- Registered Park and Garden Scheduled Monument SM
- UA Unitary Authority WHS World Heritage Site

#### HERITAGE AT RISK 2015 / WEST MIDLANDS / STOKE-ON-TRENT, CITY OF (UA)

THE REAL	SITE NAME:	Joseph, Hall Street, Burslem Listed Place of Worship grade II Poor D (A) I 925 to the designs of the architect J S Brocklesbury a finely decorated interior. Historic England grant ai repairs, carried out in 2012, to the sanctuary and ambulatory roofs have addressed assorted building defects but the nave roof and its asphalt lined eaves are failing and require renewal. Extensive repointing nave clerestory and buttresses is also urgently requi	This is a large brick-built, Italianate style church built in 1925 to the designs of the architect J S Brocklesbury. It has
	DESIGNATION:	Listed Place of Worship grade II	a finely decorated interior. Historic England grant aided repairs, carried out in 2012, to the sanctuary and
	CONDITION:	Poor	ambulatory roofs have addressed assorted building fabric
	PRIORITY CATEGORY:	D (A)	are failing and require renewal. Extensive repointing of the
	OWNER TYPE:	Religious organisation	grant has been awarded under the Listed Places of
	LIST ENTRY NUMBER:	1297960	Worship Roof Repairs Fund and repair works are due to start in autumn 2015.

© Historic England



SITE NAME:	Church of St John the Evangelist, High Street, Goldenhill	This church was built in 1841 by Stanley of Shelton, a local architect, in the Byzantine Romanesque style. Blocked or defective rainwater goods in several locations have caused
DESIGNATI	ON: Listed Place of Worship grad	e II damage to the internal finishes and there are significant areas of rising damp. The nave roof has minor defects. The
CONDITIO	<sup>N:</sup> Poor	church has suffered from heritage crime. The external masonry is slowly deteriorating. The latest Quinquennial
PRIORITY C	ATEGORY: C (C)	Inspection report makes recommendations for a
OWNER TY	PE: Religious organisation	steeplejack inspection of both the tower and spire. The church is now going through the process of being closed.
LIST ENTRY	NUMBER: 1220492	Contact: John Tiernan 0121 625 6839

Contact: John Tiernan 0121 625 6839

© Historic England

	SITE NAME:	All Saints Church, Leek Road, Hanley	All Saints is an Arts and Crafts Gothic church designed by Gerald Horsley in 1910. Built with red brick buttressed
	DESIGNATION:	Listed Place of Worship grade II	walls with sandstone dressings and steeply pitched roofs with both plain clay and replacement concrete tiles. Failed
A	CONDITION:	Poor	abutment flashings at the east end of the church and defective rainwater goods threaten the integrity and
	PRIORITY CATEGORY:	B (A)	viability of this largely unaltered building. Unused for the
a mailine	OWNER TYPE:	Religious organisation	past three years, a scheme to create an enclosed place of worship within the unheated church is now proposed. The
	LIST ENTRY NUMBER:	1245925	Parochial Church Council are to submit an application to the Heritage Lottery Fund.
ngland			Contact: John Tiernan 0121 625 6839

© Historic England

SITE NAME:	Caldon Canal, Stoke-on-Trent		
DESIGNATION:	Conservation Area	NEW ENTRY?:	No
CONDITION:	Very bad	TREND:	Improving
VULNERABILITY:	Medium	CONTACT:	Jane Corfield (LPA) 01782 236680
SITE NAME:	Longton Town Centre, Longton		
DESIGNATION:	Conservation Area	NEW ENTRY ?:	No
CONDITION:	Very bad	TREND:	Improving
VULNERABILITY:	Medium	CONTACT:	Jane Corfield (LPA) 01782 236680
SITE NAME:	Newcastle Street, Middleport		
DESIGNATION:	Conservation Area	NEW ENTRY ?:	No
CONDITION:	Poor	TREND:	No significant change
VULNERABILITY:	High	CONTACT:	Jane Corfield (LPA) 01782 236680
SITE NAME:	Stoke Town, Stoke		
DESIGNATION:	Conservation Area	NEW ENTRY?:	No
CONDITION:	Very bad	TREND:	No significant change
VULNERABILITY:	High	CONTACT:	Jane Corfield (LPA) 01782 236680
	1.18.1		

#### PRIORITY CATEGORIES

#### Immediate risk of further rapid deterioration or loss of fabric; no А

Immediate risk of further rapid deterioration or loss of fabric; solution agreed but not yet В implemented.

C Slow decay; no solution agreed.

 D Slow decay; solution agreed but F not yet implemented.
 E Under repair or in fair to good repair, but no user identified; or under threat of vacancy with no obvious new user (applicable only to buildings capable of beneficial use) use).

Repair scheme in progress and (where applicable) end use or user identified; or functionally redundant buildings with new use agreed but not yet implemented.

NOTE Last year's priority category is shown in brackets (otherwise, New Entry is noted).

- CA LB
- LB LPA NP RPG SM
- Conservation Area Listed Building Local Planning Authority National Park Registered Park and Garden Scheduled Monument
- UA Unitary Authority WHS World Heritage Site

#### HERITAGE AT RISK 2015 / WEST MIDLANDS / STOKE-ON-TRENT, CITY OF (UA) / TELFORD AND WREKIN (UA)

SITE NAME:	Trent & Mersey Canal, Stoke-on-Trent		
DESIGNATION:	Conservation Area	NEW ENTRY ?:	No
CONDITION:	Very bad	TREND:	Improving
VULNERABILITY:	Medium	CONTACT:	Jane Corfield (LPA) 01782 236680

# TELFORD AND WREKIN (UA)

	· · ·		
and the state	SITE NAME:	Bedlam Furnace, The Gorge	The Bedlam Furnace, located in the Ironbridge Gorge, was
States -	DESIGNATION:	Scheduled Monument, LB grade II*, CA, WHS	built in the 1750s and remained active in to the C19. It is the likely source of the cast members used in the nearby world famous iron bridge. Exposure to the elements has
all all	CONDITION:	Poor	led to water damage and the failure of repairs undertaken in the late 1990s. The Ironbridge Gorge Museum Trust
	OCCUPANCY:	N/A	plans consolidation works for collapsing masonry and has
	PRIORITY CATEGORY:	A (A)	applied to Historic England for a Repair Grant which will look to erect a protective canopy over the monument.
	OWNER TYPE:	Local authority, multiple owners	
oric England	LIST ENTRY NUMBER:	1006234	Contact: John Tiernan 0121 625 6839

© Histor ng

E.	SITE NAME:	Charlton Castle, Wrockwardine	A medieval moated site which is very overgrown and has
	DESIGNATION:	Scheduled Monument	several uprooted trees damaging the earthworks. There are some elements of standing masonry exposed. The site
	CONDITION:	Very bad	needs an assessment of condition and the development of
	OCCUPANCY:	N/A	an appropriate management regime. There is potential to fund this through an Historic England Management
	PRIORITY CATEGORY:	C (C)	Agreement.
	OWNER TYPE:	Private	
	LIST ENTRY NUMBER:	1019649	Contact: Jenny Marriott 01691 780677

© Historic England Archive

	SITE NAME:	Church of St Mary the Virgin, Salthouse Road, Jackfield	This church was designed by A W Blomfield and built in 1863. It consists of an aisle less nave, pseudo transepts, a
	DESIGNATION:	Listed Place of Worship grade II, CA, WHS	chancel and a north east tower with an open bell stage; all constructed in polychrome brickwork with steeply pitched tiled roofs. Assorted grant aided repairs to the tower and
	CONDITION:	Poor	the chancel and transept roofs, funded by the Heritage Lottery Fund and Historic England, were successfully
	PRIORITY CATEGORY:	D (F)	completed in September 2014 but the steeply pitched nave
	OWNER TYPE:	Religious organisation	roof is still in need of urgent repair.
	LIST ENTRY NUMBER:	1038241	Contact: John Tiernan 0121 625 6839

© Stainburn Taylor architects



SITE NAME:	Church of St Peter, Church Road, Oakengates	The church of St Peter was designed by Francis Halley Shifnal and built between 1825-7 to replace a C12 cha
DESIGNATION:	Listed Place of Worship grade II	which consisted of the present nave and west tower to which the chancel was added in 1903. The church is
CONDITION:	Poor	constructed in brindle brickwork with stone dressings and has slate covered roofs. Concealed ferrous metal dowels
PRIORITY CATEGORY:	A (A)	have disrupted the masonry to the tower bell lights which
OWNER TYPE:	Religious organisation	has resulted in sections of masonry shearing off. The vestry has settled and rotated away from the chancel wall. All of
LIST ENTRY NUMBER:	1033297	the roofs require re-laying and the rainwater goods overhauling and repairing.

© Historic England

Contact: John Tiernan 0121 625 6839

#### PRIORITY CATEGORIES

- Immediate risk of further rapid deterioration or loss of fabric; no А
- Immediate risk of further rapid deterioration or loss of fabric; solution agreed but not yet В implemented.
- C Slow decay; no solution agreed.

D

Е

Slow decay; solution agreed but F not yet implemented. Under repair or in fair to good repair, but no user identified; or under threat of vacancy with no obvious new user (applicable only to buildings capable of beneficial use) use).

Repair scheme in progress and (where applicable) end use or user identified; or functionally redundant buildings with new use agreed but not yet implemented.

# NOTE Last year's priority category is shown in brackets (otherwise, New Entry is noted).

- CA LB LPA NP RPG SM
- Conservation Area Listed Building Local Planning Authority National Park Registered Park and Garden Scheduled Monument
- UA Unitary Authority WHS World Heritage Site

#### HERITAGE AT RISK 2015 / WEST MIDLANDS / TELFORD AND WREKIN (UA)

	SITE NAME:	Church of St Peter, Wrockwardine	This C12 cruciform church has a nave and chancel, transepts and a crossing tower with later medieval chapels
	DESIGNATION:	Listed Place of Worship grade I, CA	added to the north and south sides of the chancel. Although much altered with prominent structural reinforcement in the form of angle buttresses to the tower
4 AVA	CONDITION:	Poor	and by subsequent restoration and repair schemes, assorted works are now urgently required to address
	PRIORITY CATEGORY:	D (C)	defective tiled roof coverings, rainwater goods and high
	OWNER TYPE:	Religious organisation	level stonework. A Heritage Lottery Fund grant for high level masonry repairs to the crossing tower was awarded in
;land	LIST ENTRY NUMBER:	1030939	March 2015 and work is likely to start in 2016.
			Contact: John Tiernan 0121 625 6839

© Historic Engla

SITE NAME:	Enclosed Iron Age farmstead immediately adjace	ent to The Croft, Pave	Lane, Chetwynd Aston and Woodcot
DESIGNATION:	Scheduled Monument	LIST ENTRY NUMBER:	1020275
CONDITION:	Unknown	TREND:	Unknown
PRINCIPAL VULNERABILITY:	Arable ploughing	NEW ENTRY?:	No
OWNER TYPE:	Private, multiple owners	CONTACT:	Jenny Marriott 01691 780677
SITE NAME:	Roman camp on Red Hill, Lilleshall and Donning	gton	
DESIGNATION:	Scheduled Monument	LIST ENTRY NUMBER:	1006269
CONDITION:	Unknown	TREND:	Unknown
PRINCIPAL VULNERABILITY:	Development requiring planning permission	NEW ENTRY?:	No
OWNER TYPE:	Private	CONTACT:	Jenny Marriott 01691 780677
SITE NAME:	St Leonard's Priory immediately adjacent to the	Church of St Mary an	d St Leonard, Wombridge, Oakengate
DESIGNATION:	Scheduled Monument	LIST ENTRY NUMBER:	1020661
CONDITION:	Generally unsatisfactory with major localised problems	TREND:	Declining
PRINCIPAL VULNERABILITY:	Scrub/tree growth	NEW ENTRY?:	No
OWNER TYPE:	Religious organisation	CONTACT:	Bill Klemperer 0121 625 6847
SITE NAME:	Canal aqueduct over River Tern, Rodington		
DESIGNATION:	Scheduled Monument, LB grade I	LIST ENTRY NUMBER:	1006275
CONDITION:	Extensive significant problems	TREND:	Declining
PRINCIPAL VULNERABILITY:	Collapse	NEW ENTRY?:	No
OWNER TYPE:	Private	CONTACT:	Jenny Marriott 01691 780677
SITE NAME:	Uxacona Roman site (See also Shropshire Unita and Donnington	ry Authority), Shifnal /	/ St. Georges and Priorslee / Lilleshall
DESIGNATION:	Scheduled Monument	LIST ENTRY NUMBER:	1006272
CONDITION:	Unknown	TREND:	Unknown
PRINCIPAL VULNERABILITY:	Development requiring planning permission	NEW ENTRY?:	No
OWNER TYPE:	Private, multiple owners	CONTACT:	Bill Klemperer 0121 625 6847
SITE NAME:	Site revealed by aerial photography north of Ca	stle Farm, St. Georges	and Priorslee
DESIGNATION:	Scheduled Monument	LIST ENTRY NUMBER:	1006274
CONDITION:	Unknown	TREND:	Unknown
PRINCIPAL VULNERABILITY:	Development requiring planning permission	NEW ENTRY?:	No
OWNER TYPE:	Mixed, multiple owners	CONTACT:	Jenny Marriott 01691 780677

#### PRIORITY CATEGORIES

# А

- В
- implemented. C Slow decay; no solution agreed.

 Immediate risk of further rapid deterioration or loss of fabric; no solution agreed.
 D
 Slow decay; solution agreed but not yet implemented.
 F

 Immediate risk of further rapid deterioration or loss of fabric; solution agreed but not yet implemented.
 D
 Slow decay; solution agreed but not yet implemented.
 F

 Slow decay; solution agreed but deterioration or loss of fabric; solution agreed but not yet implemented.
 D
 Slow decay; solution agreed but under repair or in fair to good repair, but no user identified; or obvious new user (applicable only to buildings capable of beneficial user)

 use).

Repair scheme in progress and (where applicable) end use or user identified; or functionally redundant buildings with new use agreed but not yet implemented.

NOTE Last year's priority category is shown in brackets (otherwise, New Entry is noted).

- CA Conservation Area LB Listed Building LPA Local Planning Authon NP National Park RPG Registered Park and 0 SM Scheduled Monumen UA Unitary Authority WHS World Heritage Site
  - Conservation Area Listed Building Local Planning Authority National Park Registered Park and Garden Scheduled Monument

#### HERITAGE AT RISK 2015 / WEST MIDLANDS / TELFORD AND WREKIN (UA) / NORTH WARWICKSHIRE

SITE NAME:	Churchyard of St James's Church, Stirchley and Bro	okside	
DESIGNATION:	Scheduled Monument, LB grade I	LIST ENTRY NUMBER:	1020852
CONDITION:	Unknown	TREND:	Unknown
PRINCIPAL VULNERABILITY:	Vandalism	NEW ENTRY?:	No
OWNER TYPE:	Local authority	CONTACT:	Jenny Marriott 01691 780677
SITE NAME:	Moated site and a fishpond 160 metres and 280 me	tres south of The l	Farm, Charlton, Wrockwardine
DESIGNATION:	Scheduled Monument	LIST ENTRY NUMBER:	1019649
CONDITION:	Generally satisfactory but with significant localised problems	TREND:	Declining
PRINCIPAL VULNERABILITY:	Plant growth	NEW ENTRY?:	No
OWNER TYPE:	Mixed, multiple owners	CONTACT:	Jenny Marriott 01691 780677


# WARWICKSHIRE

# NORTH WARWICKSHIRE

	SITE NAME:	Beech House, 19 Market Street, Atherstone	A fine town house in the Queen Anne style dated 1708. The interiors are largely unaltered and most of the original
	DESIGNATION:	Listed Building grade II*, CA	features are intact. The property has been vacant for several years and is slowly decaying. Discussions are
<u>F, 4 4 1 1</u>	CONDITION:	Poor	ongoing with the owner and the Local Planning Authority, and a new planning application is expected shortly.
	OCCUPANCY:	Vacant/not in use	and a new planning application is expected shortly.
	PRIORITY CATEGORY:	C (C)	
	OWNER TYPE:	Commercial company	
© Historic England	LIST ENTRY NUMBER:	1185175	Contact: Nick Molyneux 0121 625 6857

©

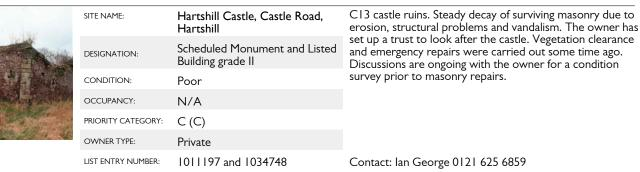
© Historic England



SITE NAME:	Grendon Bridge, Grendon / Polesworth	Stone bridge, probably C15 constructed in sandstone. Now in poor condition with parts of the parapet missing. A
DESIGNATION:	Scheduled Monument and Listed Building grade II*	condition survey is needed to assess the scale of repairs. Discussions are ongoing with the owners about a possible management agreement and grant aid.
CONDITION:	Poor	
OCCUPANCY:	N/A	
PRIORITY CATEGORY:	C (C)	
OWNER TYPE:	Private	
LIST ENTRY NUMBER:	1005756 and 1186247	Contact: Imogen Sambrook 0121 625 6854



© Historic England



# PRIORITY CATEGORIES

# Immediate risk of further rapid deterioration or loss of fabric; no А

- solution agreed. Immediate risk of further rapid В deterioration or loss of fabric; solution agreed but not yet implemented.
- C Slow decay; no solution agreed.
- Slow decay; solution agreed but F not yet implemented.

D

Е

Under repair or in fair to good repair, but no user identified; or under threat of vacancy with no obvious new user (applicable only to buildings capable of beneficial use).

Repair scheme in progress and (where applicable) end use or user identified; or functionally redundant buildings with new use agreed but not yet implemented.

#### NOTE Last year's priority category is shown in brackets (otherwise, New Entry is noted).

# ABBREVIATIONS

- CA
- LB LPA
- Conservation Area Listed Building Local Planning Authority National Park
- NP RPG
- Registered Park and Garden Scheduled Monument SM
- UA Unitary Authority WHS World Heritage Site

#### HERITAGE AT RISK 2015 / WEST MIDLANDS / NORTH WARWICKSHIRE

©Ні

©Н

© Historic

©

	SITE NAME:	Maxstoke Priory, Church Road,	Substantial remains of an early CI4 Augustinian monastery
Historic England	LIST ENTRY NUMBER:	1019978 and 1116550; 1034721	Contact: Ian George 0121 625 6859
listeric Fusion d	OWNER TYPE:	Private	
and a particular	PRIORITY CATEGORY:	E (E)	
	OCCUPANCY:	Vacant/not in use	
A CONTRACTOR OF THE OWNER OWNER OF THE OWNER OWNE	CONDITION:	Very bad	
	DESIGNATION:	Scheduled Monument and Listed Buildings - I grade II*; I grade II, CA	and early C19 wing. A scheme for the residential conversion of the building has commenced. Final repairs and reuse have yet to be achieved.
	SITE NAME:	Kingsbury Hall , Kingsbury	A manor house of c1500 with late C16 and C18 rebuilding

	SITE NAME:	Maxstoke Priory, Church Road, Maxstoke	Substantial remains of an early C14 Augustinian monastery including infirmary, precinct walls, outer gatehouse with
	DESIGNATION:	Scheduled Monument and Listed Buildings - 6 grade II*, 2 LBs	attached barn and farmhouse. The buildings are steadily decaying, the precinct wall is in very poor condition and the infirmary structure is propped. Natural England are funding
	CONDITION:	Poor	some répairs under a Higher Level Stewardship scheme.
	OCCUPANCY:	N/A	
	PRIORITY CATEGORY:	D (D)	
and the second second	OWNER TYPE:	Private, multiple owners	
Historic England Archive	LIST ENTRY NUMBER:	1011195 and 1034822; 1034823; 1365129; 1034821; 1116038; 1320105	Contact: Imogen Sambrook 0121 625 6854

	SITE NAME:	Stables range north east of Middleton Hall, Middleton	Originally stables and lodging block c1570. Timber-framed with brick infill panels. Consists of a four bay main range
	DESIGNATION:	Listed Building grade II*	with a two bay cross wing at the north end and a two storey gabled porch to the left of the centre. Courtyard of
	CONDITION:	Poor	farm buildings to rear. The structure is in need of stabilisation. The building is vacant but a condition surve has been undertaken.
	OCCUPANCY:	Vacant/not in use	
	PRIORITY CATEGORY:	C (C)	
	OWNER TYPE:	Charity (heritage)	
ic England	LIST ENTRY NUMBER:	1365197	Contact: Nick Molyneux 0121 625 6857

Naveral	SITE NAME:	Moat, footbridge and gatepiers to Shustoke Hall Farmhouse, Moat House Lane, Shustoke	Homestead moat, footbridge and gate piers c1686, with late C18 service wing which is in poor condition. Substantial sections of overgrown walls and buttresses
	DESIGNATION:	Listed Building grade II*	were previously leaning outwards and required rebuilding. Much of this work has been carried out over the last two
- ANDER	CONDITION:	Poor	years with the brick upper parapet to the south arm awaiting rebuilding (hopefully to be addressed in the
	OCCUPANCY:	N/A	2015/16 financial year). Significant progress has been made
STREET, MARK	PRIORITY CATEGORY:	F (F)	since 2013 with repointing, but further work is needed to remove the site from the Register.
	OWNER TYPE:	Private	
∋ Historic England	LIST ENTRY NUMBER:	1226189	Contact: Imogen Sambrook 0121 625 6854



2	SITE NAME:	Alvecote priory and dovecote, Shuttington	The listed and scheduled remains of a CI2 Benedictine Monastery; the primary structure on site represents the
	DESIGNATION:	Scheduled Monument, 2 LBs	CI4 remodelling of the building and suffers from vandalism, natural deterioration, and nighthawking. An associated
	CONDITION:	Poor	medieval dovecote is also affected by plant growth and issues with dewatering. The Local Authority is working
	OCCUPANCY:	N/A	with Historic England to establish a management plan for
	PRIORITY CATEGORY:	D (C)	the site and carry out repairs to the standing remains of the priory and dovecote.
	OWNER TYPE:	Local authority, multiple owners	
	LIST ENTRY NUMBER:	1020623	Contact: Imogen Sambrook 0121 625 6854

© Historic England

# PRIORITY CATEGORIES

- А
- В
- C Slow decay; no solution agreed.
- Immediate risk of further rapid deterioration or loss of fabric; no solution agreed. Immediate risk of further rapid deterioration or loss of fabric; solution agreed but not yet implemented. Slow decay; solution agreed but F Under repair or in fair to good repair, but no user identified; or under threat of vacancy with no obvious new user (applicable only to buildings capable of beneficial user. use).

Repair scheme in progress and (where applicable) end use or user identified; or functionally redundant buildings with new use agreed but not yet implemented.

NOTE Last year's priority category is shown in brackets (otherwise, New Entry is noted).

- CA Conservation Area LB Listed Building LPA Local Planning Authon NP National Park RPG Registered Park and 0 SM Scheduled Monumen UA Unitary Authority WHS World Heritage Site Conservation Area Listed Building Local Planning Authority National Park Registered Park and Garden Scheduled Monument

HERITAGE AT RISK 2015 / WEST MIDLANDS / NORTH WARWICKSHIRE / NUNEATON AND BEDWORTH

SITE NAME:	Double moated site 60 metres east of Baxterley ch	urch, Baxterley		
DESIGNATION:	Scheduled Monument	LIST ENTRY NUMBER:	1014683	
CONDITION: Extensive significant problems		TREND:	Declining	
PRINCIPAL VULNERABILITY:	Scrub/tree growth	NEW ENTRY?:	No	
OWNER TYPE:	Private	CONTACT:	Imogen Sambrook 0121 625 6854	
SITE NAME:	Oldbury Camp univallate hillfort, Hartshill			
DESIGNATION:	Scheduled Monument	LIST ENTRY NUMBER:	1018855	
CONDITION:	Generally satisfactory but with significant localised problems	TREND:	Declining	
PRINCIPAL VULNERABILITY:	Scrub/tree growth	NEW ENTRY?:	No	
OWNER TYPE:	Utility	CONTACT:	Imogen Sambrook 0121 625 6854	
SITE NAME:	Roman Camp, Mancetter			
DESIGNATION:	Scheduled Monument, part in CA	LIST ENTRY NUMBER:	1005736	
CONDITION:	Unknown	TREND:	Unknown	
PRINCIPAL VULNERABILITY:	Other	NEW ENTRY?:	No	
OWNER TYPE:	Local authority	CONTACT:	Imogen Sambrook 0121 625 6854	
SITE NAME:	Manduessedum Roman villa and settlement with as	sociated industrial	complex, Mancetter / Witherley	
DESIGNATION:	Scheduled Monument	LIST ENTRY NUMBER:	1017585	
CONDITION:				
55.12H1014.	Unknown	TREND:	Unknown	
	Unknown Arable ploughing	TREND: NEW ENTRY?:	Unknown No	
PRINCIPAL VULNERABILITY:				
PRINCIPAL VULNERABILITY: OWNER TYPE:	Arable ploughing	NEW ENTRY?: CONTACT:	No Imogen Sambrook 0121 625 6854	
PRINCIPAL VULNERABILITY: OWNER TYPE: SITE NAME:	Arable ploughing Private	NEW ENTRY?: CONTACT:	No Imogen Sambrook 0121 625 6854	
PRINCIPAL VULNERABILITY: OWNER TYPE: SITE NAME: DESIGNATION:	Arable ploughing Private Merevale Abbey, a Cistercian monastery, associate	NEW ENTRY?: CONTACT: d water control fea	No Imogen Sambrook 0121 625 6854 Itures and industrial remains, Mereva	
PRINCIPAL VULNERABILITY: OWNER TYPE: SITE NAME: DESIGNATION: CONDITION:	Arable ploughing Private Merevale Abbey, a Cistercian monastery, associate Scheduled Monument, 6 LBs, part in RPG grade II* Generally unsatisfactory with major localised	NEW ENTRY?: CONTACT: d water control fea LIST ENTRY NUMBER:	No Imogen Sambrook 0121 625 6854 Itures and industrial remains, Mereva 1014682	
PRINCIPAL VULNERABILITY: OWNER TYPE: SITE NAME: DESIGNATION: CONDITION: PRINCIPAL VULNERABILITY:	Arable ploughing Private Merevale Abbey, a Cistercian monastery, associate Scheduled Monument, 6 LBs, part in RPG grade II* Generally unsatisfactory with major localised problems	NEW ENTRY?: CONTACT: d water control fea LIST ENTRY NUMBER: TREND:	No Imogen Sambrook 0121 625 6854 Itures and industrial remains, Mereva 1014682 Declining	
PRINCIPAL VULNERABILITY: OWNER TYPE: SITE NAME: DESIGNATION: CONDITION: PRINCIPAL VULNERABILITY: OWNER TYPE:	<ul> <li>Arable ploughing</li> <li>Private</li> <li>Merevale Abbey, a Cistercian monastery, associated</li> <li>Scheduled Monument, 6 LBs, part in RPG grade II*</li> <li>Generally unsatisfactory with major localised problems</li> <li>Collapse</li> </ul>	NEW ENTRY?: CONTACT: d water control fea LIST ENTRY NUMBER: TREND: NEW ENTRY?:	No Imogen Sambrook 0121 625 6854 tures and industrial remains, Mereva 1014682 Declining No	
PRINCIPAL VULNERABILITY: OWNER TYPE: SITE NAME: DESIGNATION: CONDITION: PRINCIPAL VULNERABILITY: OWNER TYPE: SITE NAME:	<ul> <li>Arable ploughing</li> <li>Private</li> <li>Merevale Abbey, a Cistercian monastery, associate</li> <li>Scheduled Monument, 6 LBs, part in RPG grade II*</li> <li>Generally unsatisfactory with major localised problems</li> <li>Collapse</li> <li>Mixed, multiple owners</li> </ul>	NEW ENTRY?: CONTACT: d water control fea LIST ENTRY NUMBER: TREND: NEW ENTRY?:	No Imogen Sambrook 0121 625 6854 tures and industrial remains, Mereva 1014682 Declining No	
PRINCIPAL VULNERABILITY: OWNER TYPE: SITE NAME: DESIGNATION: CONDITION: PRINCIPAL VULNERABILITY: OWNER TYPE: SITE NAME: DESIGNATION:	<ul> <li>Arable ploughing</li> <li>Private</li> <li>Merevale Abbey, a Cistercian monastery, associated</li> <li>Scheduled Monument, 6 LBs, part in RPG grade II*</li> <li>Generally unsatisfactory with major localised problems</li> <li>Collapse</li> <li>Mixed, multiple owners</li> <li>Alvecote priory and dovecote, Shuttington</li> </ul>	NEW ENTRY?: CONTACT: d water control fea LIST ENTRY NUMBER: TREND: NEW ENTRY?: CONTACT:	No Imogen Sambrook 0121 625 6854 Itures and industrial remains, Mereva 1014682 Declining No Jenny Marriott 01691 780677	
PRINCIPAL VULNERABILITY: OWNER TYPE: SITE NAME: DESIGNATION: CONDITION: PRINCIPAL VULNERABILITY: SITE NAME: DESIGNATION: CONDITION: PRINCIPAL VULNERABILITY:	<ul> <li>Arable ploughing</li> <li>Private</li> <li>Merevale Abbey, a Cistercian monastery, associate</li> <li>Scheduled Monument, 6 LBs, part in RPG grade II*</li> <li>Generally unsatisfactory with major localised problems</li> <li>Collapse</li> <li>Mixed, multiple owners</li> <li>Alvecote priory and dovecote, Shuttington</li> <li>Scheduled Monument, 2 LBs</li> <li>Generally satisfactory but with significant localised</li> </ul>	NEW ENTRY?: CONTACT: UST ENTRY NUMBER: TREND: NEW ENTRY?: CONTACT: UST ENTRY NUMBER:	No Imogen Sambrook 0121 625 6854 Atures and industrial remains, Mereva 1014682 Declining No Jenny Marriott 01691 780677	

# NUNEATON AND BEDWORTH

SITE

DESI

CON

oco

PRIC

ow LIST

Е

	-
	New
T	

NAME:	Park Farmhouse, Arbury Park, Nuneaton
IGNATION:	Listed Building grade II*
NDITION:	Very bad
CUPANCY:	Vacant/not in use
ORITY CATEGORY:	A (A)
/NER TYPE:	Private
ENTRY NUMBER:	1365048

Late C15 farmhouse with C16 and C17 alterations, to the north west of Arbury Park. In a very bad condition. Following a building survey, works were carried out to support and protect the structure while schemes and options for future use were considered and discussed by the Estate with Historic England. Temporary measures have subsequently begun to fail and the Estate is now looking to undertake further urgent action to protect the building, particularly its vulnerable timber frame, from further deterioration.

Contact: Imogen Sambrook 0121 625 6854

#### PRIORITY CATEGORIES

© Historic England

- Immediate risk of further rapid deterioration or loss of fabric; no А
- solution agreed. Immediate risk of further rapid deterioration or loss of fabric; В solution agreed but not yet implemented.
- C Slow decay; no solution agreed.
- D Slow decay; solution agreed but F not yet implemented. Under repair or in fair to good repair, but no user identified; or under threat of vacancy with no

obvious new user (applicable only to buildings capable of beneficial use).

Repair scheme in progress and (where applicable) end use or user identified; or functionally redundant buildings with new use agreed but not yet implemented.

#### NOTE Last year's priority category is shown in brackets (otherwise, New Entry is noted).

- CA
- LB LPA
- Conservation Area Listed Building Local Planning Authority National Park NP RPG
  - Registered Park and Garden Scheduled Monument
- SM
- UA Unitary Authority WHS World Heritage Site
- 44

#### HERITAGE AT RISK 2015 / WEST MIDLANDS / NUNEATON AND BEDWORTH / RUGBY



SITE NAME:	The Tea House, Arbury Park, Nuneaton	Mid C18 summerhouse located c500 metres east of Arbury Hall. The Tea House is situate
DESIGNATION:	Listed Building grade II*, RPG grade II*	north east shore of a small lake on the easter C18 park. In a very bad state of repair (the re collapsed), and continues to deteriorate. Act
CONDITION:	Very bad	urgently to halt decay and save what is left of There are currently no plans to repair the str
OCCUPANCY:	Vacant/not in use	
PRIORITY CATEGORY:	A (A)	
OWNER TYPE:	Private	
LIST ENTRY NUMBER:	1299615	Contact: Imogen Sambrook 0121 625 6854

d c500 metres east north louse is situated on the e on the eastern edge of the of repair (the roof has eteriorate. Action needed what is left of the building. o repair the structure.

© Historic England

### RUGBY



	SITE NAME:	Church of St John the Baptist, The Crescent, Brinklow
-	DESIGNATION:	Listed Place of Worship grade II*, CA
	CONDITION:	Poor
E.	PRIORITY CATEGORY:	C (C)
t	OWNER TYPE:	Religious organisation
÷(	LIST ENTRY NUMBER:	1034957

This sandstone church with its prominent tower has medieval origins and is characterised by its Perpendicular windows. The roof has some tiles dislodged and the overall condition of the nave's roof is poor especially on the south side, where the stonework at high level is particularly poor. Previous cementitious repairs are increasing the stone erosion. The gutters are poor causing internal problems at high level. There is evidence of damp plaster at high level, some of which has fallen off.

Contact: Cristina Gardiner 0121 625 6850

© Historic England

SITE NAME:	Brandon Castle, Brandon and Bretford				
DESIGNATION:	Scheduled Monument, CA	LIST ENTRY NUMBER:	1011371		
CONDITION:	Generally unsatisfactory with major localised problems	TREND:	Declining		
PRINCIPAL VULNERABILITY:	Animal burrowing - extensive	NEW ENTRY?:	No		
OWNER TYPE:	Commercial company	CONTACT:	Imogen Sambrook 0121 625 6854		
SITE NAME:	Barrow cemetery 400 metres north east of Bret	ford, Brandon and Br	etford / King's Newnham		
DESIGNATION:	Scheduled Monument	LIST ENTRY NUMBER:	1005722		
CONDITION:	Unknown	TREND:	Unknown		
PRINCIPAL VULNERABILITY:	Arable ploughing	NEW ENTRY?:	No		
OWNER TYPE:	Private, multiple owners	CONTACT:	Imogen Sambrook 0121 625 6854		
SITE NAME:	Prehistoric pit alignment and associated features Farm, Church Lawford / Thurlaston	Prehistoric pit alignment and associated features on Lawford Heath, adjacent to the northernmost Blue Boar Farm, Church Lawford / Thurlaston			
DESIGNATION:	Scheduled Monument	LIST ENTRY NUMBER:	1020937		
CONDITION:	Unknown	TREND:	Unknown		
PRINCIPAL VULNERABILITY:	Arable ploughing	NEW ENTRY?:	No		
OWNER TYPE:	Private	CONTACT:	Imogen Sambrook 0121 625 6854		
SITE NAME:	Bowl barrow 470 metres south west of Coton H	House, Churchover			
DESIGNATION:	Scheduled Monument	LIST ENTRY NUMBER:	1016883		
CONDITION:	Generally unsatisfactory with major localised problems	TREND:	Declining		
PRINCIPAL VULNERABILITY:	Deterioration - in need of management	NEW ENTRY?:	No		
OWNER TYPE:	Private	CONTACT:	Imogen Sambrook 0121 625 6854		

#### PRIORITY CATEGORIES

#### Immediate risk of further rapid deterioration or loss of fabric; no А

D

Е

solution agreed. Immediate risk of further rapid deterioration or loss of fabric; В solution agreed but not yet implemented.

C Slow decay; no solution agreed.

Slow decay; solution agreed but F not yet implemented.

Under repair or in fair to good repair, but no user identified; or under threat of vacancy with no obvious new user (applicable only to buildings capable of beneficial use).

Repair scheme in progress and (where applicable) end use or user identified; or functionally redundant buildings with new use agreed but not yet implemented.

NOTE Last year's priority category is shown in brackets (otherwise, New Entry is noted).

- Conservation Area Listed Building Local Planning Authority National Park CA
- LB LPA
- NP RPG
- Registered Park and Garden Scheduled Monument SM
- UA Unitary Authority WHS World Heritage Site

#### HERITAGE AT RISK 2015 / WEST MIDLANDS / RUGBY

SITE NAME:	Ryton House, Ryton-on- Dunsmore	listed Regency vil	la. Late C20 extensions to villa extend e boundary belt, historic drive,
	Dutan Llaura Dutan an	Small Regency lar	ndscape surrounding the shell of grade
Private		CONTACT:	Imogen Sambrook 0121 625 6854
Arable plough	ing	NEW ENTRY?:	No
Unknown		TREND:	Unknown
Scheduled Mo	nument	LIST ENTRY NUMBER:	1016846
Bowl barrow	900 metres north of Copston Farr	n, Wolvey	
Private		CONTACT:	Imogen Sambrook 0121 625 6854
Arable plough	ing	NEW ENTRY?:	No
Unknown		TREND:	Unknown
Scheduled Mo	nument	LIST ENTRY NUMBER:	1016845
Bowl barrow	490 metres north west of Abbey F	arm, Wolvey	
Private		CONTACT:	Imogen Sambrook 0121 625 6854
Arable clipping	5	NEW ENTRY?:	No
Generally unsa problems	atisfactory with major localised	TREND:	Declining
Scheduled Mo	nument	LIST ENTRY NUMBER:	1016885
Bowl barrow	on Lammas Hill, Wolston		
Private		CONTACT:	Imogen Sambrook 0121 625 6854
Arable plough	ing	NEW ENTRY?:	No
Unknown		TREND:	Unknown
Scheduled Mo	nument	LIST ENTRY NUMBER:	1005717
Prehistoric cir	cular earthworks, King's Newnhar	n	
Commercial c	ompany, multiple owners	CONTACT:	Imogen Sambrook 0121 625 6854
Metal detectin	g - unlicensed	NEW ENTRY?:	No
Unknown		TREND:	Declining
Scheduled Mo	nument	LIST ENTRY NUMBER:	1005759
	Scheduled Mo Unknown Metal detectin Commercial c Prehistoric cir Scheduled Mo Unknown Arable plough Private Bowl barrow Scheduled Mo Generally unsa problems Arable clipping Private Bowl barrow Scheduled Mo Unknown Arable plough Private Bowl barrow Scheduled Mo Unknown Arable plough Private	Metal detecting - unlicensed         Commercial company, multiple owners         Prehistoric circular earthworks, King's Newnhan         Scheduled Monument         Unknown         Arable ploughing         Private         Bowl barrow on Lammas Hill, Wolston         Scheduled Monument         Generally unsatisfactory with major localised problems         Arable clipping         Private         Bowl barrow 490 metres north west of Abbey F         Scheduled Monument         Unknown         Arable ploughing         Private         Bowl barrow 490 metres north west of Abbey F         Scheduled Monument         Unknown         Arable ploughing         Private         Bowl barrow 900 metres north of Copston Farm         Scheduled Monument         Unknown         Arable ploughing         Private         Bowl barrow 900 metres north of Copston Farm         Scheduled Monument         Unknown         Arable ploughing         Private	Scheduled MonumentUST ENTRY NUMBER:UnknownTREND:Metal detecting - unlicensedNEW ENTRY?Commercial company, multiple ownersCONTACT:Prehistoric circular earthworks, King's NewnhamScheduled MonumentUnknownTREND:Arable ploughingNEW ENTRY?PrivateCONTACT:Bowl barrow on Lammas Hill, WolstonScheduled MonumentScheduled MonumentUIST ENTRY NUMBER:Generally unsatisfactory with major localised problemsTREND:Arable clippingNEW ENTRY?PrivateCONTACT:Bowl barrow 490 metres north west of Abbey Farttry NUMBER:UnknownTREND:Arable ploughingNEW ENTRY?PrivateCONTACT:Bowl barrow 900 metres north of Copston Farttry NUMBER:PrivateCONTACT:Bowl barrow 900 metres north of Copston Farttry NUMBER:UnknownTREND:Arable ploughingNEW ENTRY?:PrivateCONTACT:PrivateCONTACT:PrivateCONTACT:PrivateCONTACT:PrivateCONTACT:PrivateCONTACT:PrivateCONTACT:PrivateCONTACT:PrivateCONTACT:PrivateCONTACT:PrivateCONTACT:PrivateCONTACT:PrivateCONTACT:PrivateCONTACT:PrivateCONTACT:PrivateCONTACT:PrivateCONTACT:PrivateCONTACT: </td



© Historic England

	Private		CONTACT:	Imogen Sambrook 0121 625 6854	
1 4 1 1 1 1 1 1 1 1 1 1 1 1 1 1 1 1 1 1	SITE NAME:	Ryton House, Ryton-on- Dunsmore	listed Regency vill	ll Regency landscape surrounding the shell of gr d Regency villa. Late C20 extensions to villa ext	
	DESIGNATION:	Registered Park and Garden grade II, LB grade II	over gardens. The boundary belt, historic c shrubberies and lakes badly neglected. Sett compromised by roads and residential deve	akes badly neglected. Setting	
	CONDITION:	Generally unsatisfactory with major localised problems	Future uncertain.		
	VULNERABILITY:	High			
	TREND:	Declining			
	NEW ENTRY?:	No			
	OWNER TYPE:	Mixed, multiple owners			
	LIST ENTRY NUMBER:	1001343	Contact: Kim Aus	ston 0117 975 0696	

#### PRIORITY CATEGORIES

- Immediate risk of further rapid deterioration or loss of fabric; no А
- Immediate risk of further rapid deterioration or loss of fabric; solution agreed but not yet В
- implemented. C Slow decay; no solution agreed.

 D Slow decay; solution agreed but F not yet implemented.
 E Under repair or in fair to good repair, but no user identified; or under threat of vacancy with no obvious new user (applicable only to buildings capable of beneficial use) use).

Repair scheme in progress and (where applicable) end use or user identified; or functionally redundant buildings with new use agreed but not yet implemented.

NOTE Last year's priority category is shown in brackets (otherwise, New Entry is noted).

- CA Conservation Area LB Listed Building LPA Local Planning Authon NP National Park RPG Registered Park and 0 SM Scheduled Monumen UA Unitary Authority WHS World Heritage Site Conservation Area Listed Building Local Planning Authority National Park Registered Park and Garden Scheduled Monument

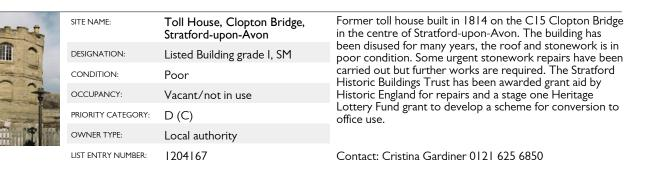
#### STRATFORD-ON-AVON An early CI5 bridge over the river Avon thought to have SITE NAME: Bidford Bridge, Bidford-onbeen built by the monks of Bordesley Abbey. Constructed Avon from limestone, it has been repeatedly repaired over the Scheduled Monument, LB grade centuries. The bridge is vulnerable to vehicle damage. DESIGNATION: Inappropriate historic repairs and stone erosion are problems. CONDITION: Poor OCCUPANCY: N/A PRIORITY CATEGORY: C (C) OWNER TYPE: Local authority © Historic England LIST ENTRY NUMBER: 1005766 Contact: Neil Rimmington 0121 625 6856



© Historic England

	SITE NAME:	The Old Rectory Farmhouse, Friars Lane, Lower Brailes, Brailes	Rectory of late C16 with earlier origins. A support scaffolding and temporary roof were grant aided by Historic England more than 10 years ago but the structure
X	DESIGNATION:	Listed Building grade II*	has continued to deteriorate. The property has been empty for some years and was in a serious state of decay.
	CONDITION:	Poor	The owner commenced repairs last year and work is now well under way. It is hoped that the project will be
ETABLES T	OCCUPANCY:		completed in the coming year.
	PRIORITY CATEGORY:	F (A)	
10 <u>19</u> 19 19 19 19 19 19 19 19 19 19 19 19 19	OWNER TYPE:	Private	
	LIST ENTRY NUMBER:	1024377	Contact: Nick Molyneux 0121 625 6857

	SITE NAME:	Park, Ettington of the Shirley family. It has suffered from natural eros	The ruined chapel of St Nicholas is the family mausoleum of the Shirley family. It has suffered from natural erosion
	DESIGNATION:	Scheduled Monument, LB grade I	structural decay of standing masonry and other issues associated with rainwater goods and cementitious repairs.
	CONDITION:	Poor	The owners are in discussions with Historic England about repairs and management options.
	OCCUPANCY:	N/A	repairs and management options.
	PRIORITY CATEGORY:	D (A)	
		Private	
listoric England	LIST ENTRY NUMBER:	1005744	Contact: Imogen Sambrook 0121 625 6854



© Historic England

© His

	SITE NAME:	Umberslade Baptist Chapel, Spring Lane, Tanworth-in-Arden	Exceptionally fine Nonconformist estate chapel of 1877 by George Ingall for GF Muntz of Umberslade Park. The
	DESIGNATION:	Listed Building grade II*	chapel has not been used as a place of worship for many years and has been acquired by the Historic Chapels Trust
	CONDITION:	Fair	who plan to restore it for educational/community uses and occasional services. Main phase of repairs to external fabric
	OCCUPANCY:	Vacant/not in use	completed, but funding for restoration of the interior is
	PRIORITY CATEGORY:	F (F)	required.
	OWNER TYPE:	Charity (heritage)	
England	LIST ENTRY NUMBER:	1382428	Contact: Sarah Lewis 0121 625 6886

© Historic England

# PRIORITY CATEGORIES

- Immediate risk of further rapid deterioration or loss of fabric; no
- solution agreed. Immediate risk of further rapid В deterioration or loss of fabric; solution agreed but not yet implemented.
- C Slow decay; no solution agreed.
- Slow decay; solution agreed but  $\ \ F$  not yet implemented.

D

Е

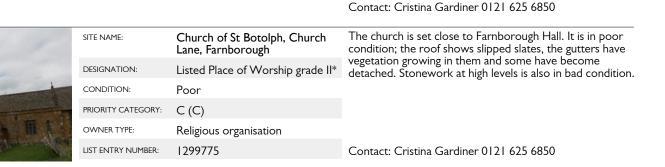
- Under repair or in fair to good repair, but no user identified; or under threat of vacancy with no obvious new user (applicable only to buildings capable of beneficial use)
- Repair scheme in progress and (where applicable) end use or user identified; or functionally redundant buildings with new use agreed but not yet implemented.
- NOTE Last year's priority category is shown in brackets (otherwise, New Entry is noted).

- Conservation Area Listed Building CA
- LB LPA
- Local Planning Authority National Park NP
- RPG Registered Park and Garden Scheduled Monument
- SM ŬA
- Unitary Authority World Heritage Site WHS

	SITE NAME:	Church of St Lawrence, Barton- on-the-Heath	The church has a probable Anglo-Danish origin dating from the CII and CI2. The church was remodelled in the CI4
	DESIGNATION:	Listed Place of Worship grade II*	and C15 but was also restored and altered in 1851 by William Butterfield. The addition of the porch, the gable
	CONDITION:	Poor	crosses, the arch between the chapel and the nave and changes to the roof, with a scissor braced roof, are all
	PRIORITY CATEGORY:	D (New entry)	attributable to Butterfield. The church is constructed in
	OWNER TYPE:	Religious organisation	square and coursed ironstone. The church roof is failing and the rain water drainage is poor. The church has been
	LIST ENTRY NUMBER:	1024311	given a Heritage Lottery Fund Grant for Places of Worship and repairs should commence in 2015.
			and repairs should commence in 2015.

© Historic England

î



© Historic England

	SITE NAME:	Church of St Giles, Church Lane, Gaydon	Small ironstone ashlar church with moulded cornices, designed by Squirrill of Leamington and dating from 1852.
	DESIGNATION:	Listed Place of Worship grade II	The church is modest in size but in poor condition externally due to the friability of the Horton Stone. Some
	CONDITION:	Poor	parts of the church appear in poor structural condition especially on the east gable. There are large cracks in the
	PRIORITY CATEGORY:	A (A)	masonry and the one on the south west corner is
	OWNER TYPE:	Religious organisation	particularly bad. The gutters are also poor.
	LIST ENTRY NUMBER:	1184784	Contact: Cristina Gardiner 0121 625 6850

© Historic England

Ditritory.	SITE NAME:	Church of St Peter, Warwick Road, Kineton	The prominently located Church of St. Peter, Kineton dates from the CI3, with alteration from the CI4, CI5 and
1	DESIGNATION:	Listed Place of Worship grade II*	C18. It was remodelled and repaired in 1873-89 but the soft local iron stone has not lasted well, the stonework at
Contract 1 1 11	CONDITION: PC	Poor	high level is extremely poor with parts detatching on an ongoing basis from both tower and main body of the
00	PRIORITY CATEGORY:	A (New entry)	church. Some of the rain shedding stone hoods to windows
	OWNER TYPE:	Religious organisation	have been eroded and architectural elements like stone mullions are delaminated and fractured in several locations
THE REAL POINT	LIST ENTRY NUMBER:	1381924	impairing the large nave windows.
			Contact: Cristina Gardiner 0121 625 6850

© Historic England



SITE NAME:	Church of St Mary the Virgin, Church Hill, Ullenhall	Built in sandstone ashlar with local Horton (iron) stone, the church was designed by John P Seddon in 1875. In Early
DESIGNATION:	Listed Place of Worship grade II	English style the church has good proportions and distinctive detailing; the tower has a broached octagonal
CONDITION:	Poor	bell stage and a slender and elegant spire that compleme the church. The high level stone work on the tower is po
PRIORITY CATEGORY:	D (New entry)	as is the rain water drainage. The church has been given a
OWNER TYPE:	Religious organisation	Grant for Places of Worship from the Heritage Lottery Fund: preparatory work has commenced and the repairs
LIST ENTRY NUMBER:	1382494	should take place in 2015 and 2016.

Contact: Cristina Gardiner 0121 625 6850

© Historic England

PRIORITY CATEGORIES

- Immediate risk of further rapid deterioration or loss of fabric; no А
- solution agreed. Immediate risk of further rapid deterioration or loss of fabric; В solution agreed but not yet implemented.
- C Slow decay; no solution agreed.
- Slow decay; solution agreed but F not yet implemented.

D

Е

Under repair or in fair to good repair, but no user identified; or under threat of vacancy with no obvious new user (applicable only to buildings capable of beneficial use).

Repair scheme in progress and (where applicable) end use or user identified; or functionally redundant buildings with new use agreed but not yet implemented.

NOTE Last year's priority category is shown in brackets (otherwise, New Entry is noted).

- CA
- LB LPA
- Conservation Area Listed Building Local Planning Authority National Park NP RPG
  - Registered Park and Garden Scheduled Monument
- SM
- UA Unitary Authority WHS World Heritage Site



NAME:	Church of St Peter, Wormleighton	Ch Iar
IGNATION:	Listed Place of Worship grade I	ea: in :
NDITION:	Poor	Th co
DRITY CATEGORY:	D (New entry)	un
'NER TYPE:	Religious organisation	W sho
ENTRY NUMBER:	1299347	Сс

hurch with C12 and C13 origins although the aisles were rgely rebuilt in the C14 together with the chancel. The ist and south walls were rebuilt in the C18. Constructed squared rubble and course ironstone with slate roofs. he tower and north and south aisle roofs are in very poor ondition and drainage from the tower is inadequate and nsightly. The church is in receipt of a Grant for Places of Vorship from the Heritage Lottery Fund and repairs nould commence in 2015-16.

ontact: Cristina Gardiner 0121 625 6850

© Historic England

SITE NAME:	Oversley Castle, Alcester				
DESIGNATION:	Scheduled Monument	LIST ENTRY NUMBER:	1005750		
CONDITION:	Unknown	TREND:	Unknown		
PRINCIPAL VULNERABILITY:	Arable ploughing	NEW ENTRY?:	No		
OWNER TYPE:	Commercial company	CONTACT:	Imogen Sambrook 0121 625 6854		
SITE NAME:	Beaudesert Castle: motte and bailey castle and two fishponds, Beaudesert				
DESIGNATION:	Scheduled Monument	LIST ENTRY NUMBER:	1012703		
CONDITION:	Generally unsatisfactory with major localised problems	TREND:	Declining		
PRINCIPAL VULNERABILITY:	Deterioration - in need of management	NEW ENTRY?:	No		
OWNER TYPE:	Commercial company	CONTACT:	Imogen Sambrook 0121 625 6854		
SITE NAME:	Castle Hill Motte, Brailes				
DESIGNATION:	Scheduled Monument	LIST ENTRY NUMBER:	1018858		
CONDITION:	Generally satisfactory but with significant localised problems	TREND:	Declining		
PRINCIPAL VULNERABILITY:	Stock erosion - extensive	NEW ENTRY?:	No		
OWNER TYPE:	Commercial company	CONTACT:	Imogen Sambrook 0121 625 6854		
SITE NAME:	Double ditched enclosure east of Thornton Farm,	Ettington			
DESIGNATION:	Scheduled Monument	LIST ENTRY NUMBER:	1002990		
CONDITION:	Unknown	TREND:	Unknown		
PRINCIPAL VULNERABILITY:	Arable ploughing	NEW ENTRY?:	No		
OWNER TYPE:	Private	CONTACT:	Imogen Sambrook 0121 625 6854		
SITE NAME:	Enclosures north of Old Pasture Farm, Hampton L	ucy			
DESIGNATION:	Scheduled Monument	LIST ENTRY NUMBER:	1005714		
CONDITION:	Unknown	TREND:	Unknown		
PRINCIPAL VULNERABILITY:	Arable ploughing	NEW ENTRY?:	No		
OWNER TYPE:	Private	CONTACT:	Imogen Sambrook 0121 625 6854		
SITE NAME:	Site of building and enclosure 460 metres east of H	latton Rock Farm, I	Hampton Lucy		
DESIGNATION:	Scheduled Monument	LIST ENTRY NUMBER:	1005741		
CONDITION:	Unknown	TREND:	Unknown		
PRINCIPAL VULNERABILITY:	Arable ploughing	NEW ENTRY?:	No		
OWNER TYPE:	Commercial company, multiple owners	CONTACT:	Imogen Sambrook 0121 625 6854		

# PRIORITY CATEGORIES

#### Immediate risk of further rapid deterioration or loss of fabric; no А

- solution agreed. Immediate risk of further rapid deterioration or loss of fabric; В solution agreed but not yet implemented.
- C Slow decay; no solution agreed.

D Slow decay; solution agreed but F not yet implemented.

Е

Under repair or in fair to good repair, but no user identified; or under threat of vacancy with no obvious new user (applicable only to buildings capable of beneficial use).

Repair scheme in progress and (where applicable) end use or user identified; or functionally redundant buildings with new use agreed but not yet implemented.

NOTE Last year's priority category is shown in brackets (otherwise, New Entry is noted).

- CA
- LB LPA
- Conservation Area Listed Building Local Planning Authority National Park NP RPG
  - Registered Park and Garden Scheduled Monument
- SM
- UA Unitary Authority WHS World Heritage Site

SITE NAME:	Medieval settlement remains at Hodnell Manor, Ho	odnell and Wills Pas	stures	
DESIGNATION:	Scheduled Monument LIST ENTRY NUMBER: 1020421			
CONDITION:	Generally satisfactory but with significant localised problems	TREND:	Declining	
PRINCIPAL VULNERABILITY:	Dumping	NEW ENTRY?:	No	
OWNER TYPE:	Private	CONTACT:	Imogen Sambrook 0121 625 6854	
SITE NAME:	Rectangular Earthwork on Nebsworth, Ilmington			
DESIGNATION:	Scheduled Monument	LIST ENTRY NUMBER:	1005734	
CONDITION:	Generally unsatisfactory with major localised problems	TREND:	Declining	
PRINCIPAL VULNERABILITY:	Animal burrowing - extensive	NEW ENTRY?:	No	
OWNER TYPE:	Mixed, multiple owners	Imogen Sambrook 0121 625 6854		
SITE NAME:	Multivallate hillfort on Meon Hill, Quinton			
DESIGNATION:	Scheduled Monument	LIST ENTRY NUMBER:	1011372	
CONDITION:	Unknown	TREND:	Unknown	
PRINCIPAL VULNERABILITY:	Arable ploughing	NEW ENTRY?:	No	
OWNER TYPE:	Mixed, multiple owners	CONTACT:	Imogen Sambrook 0121 625 6854	
SITE NAME:	Nadbury Camp, Ratley and Upton / Warmington			
DESIGNATION:	Scheduled Monument	LIST ENTRY NUMBER:	1003724	
CONDITION:	Unknown		Unknown	
		NEW ENTRY?: No CONTACT: Imogen Sambrook 0121 6	No	
			Imogen Sambrook 0121 625 6854	
SITE NAME:	Enclosures 1200 metres north of Salford Priors, Salford Priors			
DESIGNATION:	Scheduled Monument	LIST ENTRY NUMBER:	1005721	
CONDITION:	Unknown TREND: Unkr		Unknown	
PRINCIPAL VULNERABILITY:	, «acto Fro 6,		No	
OWNER TYPE:	Private	CONTACT:	Imogen Sambrook 0121 625 6854	
SITE NAME:	Romano-British cemetery and settlement site, Stre	etton-on-Fosse		
DESIGNATION:	Scheduled Monument, 2 LBs	LIST ENTRY NUMBER:	1003725	
CONDITION:	Generally satisfactory but with significant localised problems	TREND:	Declining	
PRINCIPAL VULNERABILITY:	Other	NEW ENTRY?:	No	
OWNER TYPE:	Mixed, multiple owners	CONTACT:	Imogen Sambrook 0121 625 6854	
SITE NAME:	Settlement site west of Welford Weir, Temple Gr	afton		
DESIGNATION:	Scheduled Monument	LIST ENTRY NUMBER:	1005719	
CONDITION:	Unknown	TREND:	Unknown	
PRINCIPAL VULNERABILITY:	Arable ploughing	NEW ENTRY?:	No	
OWNER TYPE:	Private, multiple owners	CONTACT:	Imogen Sambrook 0121 625 6854	
SITE NAME:	Enclosures 550 metres east of King's Mead, Welles	sbourne		
DESIGNATION:	Scheduled Monument	LIST ENTRY NUMBER:	1005716	
	Unknown TREND: Unknown			
CONDITION:				
CONDITION: PRINCIPAL VULNERABILITY:	Other	NEW ENTRY?:	No	

#### PRIORITY CATEGORIES

Immediate risk of further rapid deterioration or loss of fabric; no А

B Immediate risk of further rapid deterioration or loss of fabric; solution agreed.
 C Slow decay; no solution agreed.

D Slow decay; solution agreed but F not yet implemented.
 E Under repair or in fair to good repair, but no user lidentified; or under threat of vacancy with no obvious new user (applicable only to buildings capable of beneficial use)

use).

Repair scheme in progress and (where applicable) end use or user identified; or functionally redundant buildings with new use agreed but not yet implemented.

NOTE Last year's priority category is shown in brackets (otherwise, New Entry is noted).

- CA Conservation Area LB Listed Building LPA Local Planning Authon NP National Park RPG Registered Park and 0 SM Scheduled Monumen UA Unitary Authority WHS World Heritage Site
- Conservation Area Listed Building Local Planning Authority National Park Registered Park and Garden Scheduled Monument

SITE NAME:	Lower Shuckburgh	Lower Shuckburgh				
DESIGNATION:	Conservation Area	NEW ENTRY ?:	No			
CONDITION:	TION: Poor		No significant change			
VULNERABILITY:	High	CONTACT:	Clare Eynon (LPA) 01789 260326			
SITE NAME:	Southam					
DESIGNATION:	Conservation Area	NEW ENTRY?:	No			
DESIGNATION: CONDITION:	Conservation Area Poor	NEW ENTRY?: TREND:	No Deteriorating			

# WARWICK

© Historic England



	SITE NAME:	Hunningham Bridge, Hunningham / Weston under	Hunningham Bridge is a mid C17 structure of sandstone ashlar spanning the river Leam and is currently in use as a
		Wetherley	public highway. The structure is currently in a poor
	DESIGNATION:	Scheduled Monument, 2 LBs	condition with cracking, erosion and open jointing along both parapets. Incidents in spring 2015 have resulted in
	CONDITION:	Poor	two demolished sections of the parapet. Discussions with the Local Authority are in progress to address these issues.
and such	OCCUPANCY:	N/A	the Local / within ty are in progress to address these issues.
	PRIORITY CATEGORY:	A (New entry)	
	OWNER TYPE:	Local authority	
	LIST ENTRY NUMBER:	1005770	Contact: Imogen Sambrook 0121 625 6854

forward.

Remains of Old Castle Bridge, Mill Street, Warwick

Scheduled Monument and Listed

Building grade II\*, RPG grade I

Mixed, multiple owners

1005772 and 1035499

Masters House, Warwick

Listed Building grade II\*, SM

Very bad

Very bad

A (A)

Private

1264050

Vacant/not in use

N/A

C (C)

LIST ENTRY NUMBER:

SITE NAME:

DESIGNATION:

CONDITION:

OCCUPANCY:

OWNER TYPE:

PRIORITY CATEGORY:

LIST ENITRY NILIMBER



© Historic England Archive



© Historic England Archive



100	LIST EINTRT NUMBER:	entrinomber: 1364850 hegotiating the purchase of the site.	negotiating the purchase of the site.
			Contact: John Tiernan 0121 625 6839
L	SITE NAME:	Church of St Mary, Church Lane, Stoneleigh	St Mary's Church is a grade I listed building constructed in red sandstone ashlar in a rural village setting. The church is
	DESIGNATION:	Listed Place of Worship grade I	fundamentally Norman and described by Pevsner as "very ambitious for its date". The nave is very wide for the
	CONDITION:	Poor	Norman period and has good quality decorations. The nave roof is in very poor condition. Internally the ceiling
	PRIORITY CATEGORY:	B (New entry)	and the high level masonry is mouldy. The church has been
	OWNER TYPE:	Religious organisation	given a Grant for Places of Worship from the Heritage Lottery Fund: development work is now under way and
	LIST ENTRY NUMBER:	1035159	repairs should take place in 2016.

Contact: Cristina Gardiner 0121 625 6850

Late medieval bridge. Ownership of the remains is split

three ways. Earlier proposals for stabilisation were very costly and beyond available resources. It has been

proposed that ownership should be transferred to a trust

The Leper Hospital of St Michael was founded in the C12;

the Master's House survives and is a timber-framed building

of CI5 date built upon CI2 foundations. The timber frame and roof are in very poor condition and there are general

structural problems throughout the building which has

grant to fund the preparation of a specification which will inform future repairs to the building when the site is

developed. The Local Authority is currently engaged in

- 6 4 1- -

been propped to prevent collapse and covered in tarpaulins. Historic England has provided a development

. . . . . . .

who would co-ordinate restoration and funding package but this has not progressed. A fresh survey of condition

and repair costs has been suggested to move things

Contact: lan George 0121 625 6859

© Historic England

# PRIORITY CATEGORIES

- Immediate risk of further rapid deterioration or loss of fabric; no
- solution agreed. Immediate risk of further rapid В deterioration or loss of fabric; solution agreed but not yet implemented.
- C Slow decay; no solution agreed.
- Slow decay; solution agreed but  $\ \ F$  not yet implemented.

D

Е

Under repair or in fair to good repair, but no user identified; or under threat of vacancy with no obvious new user (applicable only to buildings capable of beneficial use)

Repair scheme in progress and (where applicable) end use or user identified; or functionally redundant buildings with new use agreed but not yet implemented.

NOTE Last year's priority category is shown in brackets (otherwise, New Entry is noted).

# ABBREVIATIONS

- Conservation Area Listed Building LB
- I PA
- Local Planning Authority National Park NP
- RPG Registered Park and Garden Scheduled Monument

SM ÍΙΑ

Unitary Authority World Heritage Site WHS

51

#### HERITAGE AT RISK 2015 / WEST MIDLANDS / WARWICK

	SITE NAME:	Church of St Michael, Rugby Road, Weston under Wetherley	Parish church in red sandstone ashlar situated in an elevated position with evidence of a C12 church in the north and south walls of the chancel. The red sandstone
	DESIGNATION:	Listed Place of Worship grade I	stonework is in extremely poor condition at all levels with delamination, open joints and hollow sections, erosion,
	PRIORITY CATEGORY: A (A	Very bad	cracking and inappropriate repairs. Some structural cracks are present. Deformation on the south elevation appears
		A (A)	stable.
		Religious organisation	
	LIST ENTRY NUMBER:	1325524	Contact: Cristina Gardiner 0121 625 6850
istoric England			

© Historic England

1

State of the

SITE NAME:	Roman settlement at Glasshouse Wood, Ashow / Kenilworth		
DESIGNATION:	Scheduled Monument, part in RPG grade II*	LIST ENTRY NUMBER:	1005723
CONDITION:	Generally satisfactory but with significant localised problems	TREND:	Declining
PRINCIPAL VULNERABILITY:	Digging	NEW ENTRY?:	No
OWNER TYPE:	Mixed, multiple owners	CONTACT:	Imogen Sambrook 0121 625 6854
SITE NAME:	Circular ditches enclosures south west of Wiggerland Wood Farm, Bishop's Tachbrook		
DESIGNATION:	Scheduled Monument	LIST ENTRY NUMBER:	1003740
CONDITION: Unknown		TREND:	Unknown
PRINCIPAL VULNERABILITY:	PAL VULNERABILITY: Arable ploughing NEW EN		No
OWNER TYPE:	Private	CONTACT:	Imogen Sambrook 0121 625 6854
SITE NAME:	Guy's Cave hermitage and other rock cut chamber	s at Guy's Cliffe, Le	ek Wootton and Guy's Cliffe
DESIGNATION:	Scheduled Monument, LB grade II, RPG grade II	LIST ENTRY NUMBER:	1019129
CONDITION:	Generally unsatisfactory with major localised problems	TREND:	Declining
PRINCIPAL VULNERABILITY:	Deterioration - in need of management	NEW ENTRY?:	No
OWNER TYPE:	Religious organisation	CONTACT:	lan George 0121 625 6859
SITE NAME:	Wedgnock Park pale, dam, two watermill sites, bridge and hollow way 200 metres north east of Goodrest Farm, Leek Wootton and Guy's Cliffe		
DESIGNATION:	Scheduled Monument	LIST ENTRY NUMBER:	1013159
CONDITION:	Generally satisfactory but with significant localised problems	TREND:	Declining
PRINCIPAL VULNERABILITY:	Permitted development	NEW ENTRY?:	No
OWNER TYPE:			
	Private	CONTACT:	Imogen Sambrook 0121 625 6854
SITE NAME:	Private Enclosures 410 metres north east of Sherbourne p		
DESIGNATION:	Enclosures 410 metres north east of Sherbourne p	arish church, Sherb	ourne
DESIGNATION: CONDITION:	Enclosures 410 metres north east of Sherbourne p Scheduled Monument	arish church, Sherb LIST ENTRY NUMBER:	ourne 1005711
DESIGNATION: CONDITION: PRINCIPAL VULNERABILITY:	Enclosures 410 metres north east of Sherbourne p Scheduled Monument Unknown	arish church, Sherb list entry number: trend:	ourne 1005711 Unknown
DESIGNATION: CONDITION: PRINCIPAL VULNERABILITY: OWNER TYPE:	Enclosures 410 metres north east of Sherbourne p Scheduled Monument Unknown Arable ploughing	arish church, Sherb List entry NUMBER: Trend: New entry?:	iourne 1005711 Unknown No
DESIGNATION: CONDITION: PRINCIPAL VULNERABILITY: OWNER TYPE: SITE NAME:	Enclosures 410 metres north east of Sherbourne p Scheduled Monument Unknown Arable ploughing Private	arish church, Sherb List entry NUMBER: Trend: New entry?:	iourne 1005711 Unknown No
DESIGNATION: CONDITION: PRINCIPAL VULNERABILITY: OWNER TYPE: SITE NAME: DESIGNATION:	Enclosures 410 metres north east of Sherbourne p Scheduled Monument Unknown Arable ploughing Private Warwick Castle (uninhabited parts), Warwick	arish church, Sherb List entry NUMBER: Trend: New entry?: Contact:	ourne 1005711 Unknown No Imogen Sambrook 0121 625 6854
DESIGNATION: CONDITION: PRINCIPAL VULNERABILITY: DWNER TYPE: SITE NAME: DESIGNATION: CONDITION:	Enclosures 410 metres north east of Sherbourne p Scheduled Monument Unknown Arable ploughing Private Warwick Castle (uninhabited parts), Warwick Scheduled Monument, part in RPG grade I Generally unsatisfactory with major localised	arish church, Sherb List entry NUMBER: Trend: NEW ENTRY?: CONTACT: LIST ENTRY NUMBER:	ourne 1005711 Unknown No Imogen Sambrook 0121 625 6854
SITE NAME: DESIGNATION: CONDITION: PRINCIPAL VULNERABILITY: OWNER TYPE: SITE NAME: DESIGNATION: CONDITION: PRINCIPAL VULNERABILITY: OWNER TYPE:	<ul> <li>Enclosures 410 metres north east of Sherbourne p</li> <li>Scheduled Monument</li> <li>Unknown</li> <li>Arable ploughing</li> <li>Private</li> <li>Warwick Castle (uninhabited parts), Warwick</li> <li>Scheduled Monument, part in RPG grade I</li> <li>Generally unsatisfactory with major localised problems</li> </ul>	arish church, Sherb List entry number: Trend: New entry?: Contact: List entry number: Trend:	ourne 1005711 Unknown No Imogen Sambrook 0121 625 6854 1005757 Declining

#### PRIORITY CATEGORIES

#### Immediate risk of further rapid deterioration or loss of fabric; no А

Immediate risk of further rapid deterioration or loss of fabric; solution agreed but not yet В

implemented. C Slow decay; no solution agreed.

D Slow decay; solution agreed but F not yet implemented.
 E Under repair or in fair to good repair, but no user lidentified; or under threat of vacancy with no obvious new user (applicable only to buildings capable of beneficial use)

use).

Repair scheme in progress and (where applicable) end use or user identified; or functionally redundant buildings with new use agreed but not yet implemented.

NOTE Last year's priority category is shown in brackets (otherwise, New Entry is noted).

- CA Conservation Area LB Listed Building LPA Local Planning Authon NP National Park RPG Registered Park and 0 SM Scheduled Monumen UA Unitary Authority WHS World Heritage Site

  - Conservation Area Listed Building Local Planning Authority National Park Registered Park and Garden Scheduled Monument

#### HERITAGE AT RISK 2015 / WEST MIDLANDS / WARWICK

SITE NAME:	Enclosures 550 metres, SSW of Manor House Farm, Wasperton				
DESIGNATION:	Scheduled Monur	ment	LIST ENTRY NUMBER:	1005713	
CONDITION:	Unknown		TREND:	Unknown	
PRINCIPAL VULNERABILITY:	Mineral extraction/related subsidence		NEW ENTRY?:	No	
OWNER TYPE:	Private		CONTACT:	Imogen Sambrook 0121 625 6854	
SITE NAME:	Enclosures and d	rove road 90 metres south of Mar	nor House Farm, W	/asperton	
DESIGNATION:	Scheduled Monur	Scheduled Monument		1005712	
CONDITION:	Unknown		TREND:	Unknown	
PRINCIPAL VULNERABILITY:	Arable ploughing		NEW ENTRY?:	No	
OWNER TYPE:	Mixed, multiple owners		CONTACT:	Imogen Sambrook 0121 625 6854	
SITE NAME:	Enclosures and pits north of Hail End Bridge, Wasp		perton		
DESIGNATION:	Scheduled Monur	Scheduled Monument		1005715	
CONDITION:	Unknown	Unknown		Unknown	
PRINCIPAL VULNERABILITY:	Mineral extractio	n/related subsidence	NEW ENTRY?:	No	
OWNER TYPE:	Private		CONTACT:	Imogen Sambrook 0121 625 6854	
	SITE NAME:	Stoneleigh Abbey, Stoneleigh / Ashow	deer park and wo	Complex multi-phase landscape, incorporating Medieva deer park and work by Repton, Nesfield and Percy Car	
	DESIGNATION:	Registered Park and Garden grade II*, 30 LBs, 2 SMs	Deer park now a golf course. Business park and re enclaves built within historic landscape. Also conta Agricultural Society's permanent showground. Imp		
	CONDITION:	Generally satisfactory but with significant localised problems	programme of re water features th	estoration of cascades, bridges and other prough Natural England's Environmental eme which is complete, with a further	
and the second se					

© Historic England

© Historic England



VULNERABILITY:

NEW ENTRY ?:

OWNER TYPE:

LIST ENTRY NUMBER:

TREND:

High

No

Improving

1000377

Mixed, multiple owners

and the second se	SITE NAME:	Guy's Cliffe, Warwick / Leek Wootton and Guy's Cliffe / Old Milverton	Picturesque landscape either side of the River Avon. Main house is a ruinous shell. Chapel now a Masonic temple. Derelict gardens periodically cleared by volunteers. Most of
	DESIGNATION:	Registered Park and Garden grade II, 9 LBs, SM	park ploughed and majority of parkland trees lost. Urban expansion (of Warwick), affecting the park, has been mooted although in the latest iteration of the Warwick
	CONDITION:	Extensive significant problems	Local Plan the threat appears to have been removed.
	VULNERABILITY:	High	
	TREND:	Stable	
	NEW ENTRY?:	No	
	OWNER TYPE:	Mixed, multiple owners	
	LIST ENTRY NUMBER:	1001602	Contact: Kim Auston 0117 975 0696

#### PRIORITY CATEGORIES

Immediate risk of further rapid deterioration or loss of fabric; no А

D

Е

- Immediate risk of further rapid deterioration or loss of fabric; solution agreed but not yet В implemented.
- C Slow decay; no solution agreed.

Slow decay: solution agreed but F not yet implemented. Under repair or in fair to good repair, but no user identified; or under threat of vacancy with no obvious new user (applicable only to buildings capable of beneficial use) use).

Repair scheme in progress and (where applicable) end use or user identified; or functionally redundant buildings with new use agreed but not yet implemented.

NOTE Last year's priority category is shown in brackets (otherwise, New Entry is noted).

# ABBREVIATIONS

phase planned. Other parts of the historic estate remain

vulnerable eg route of High Speed 2 (HS2) railway.

Contact: Kim Auston 0117 975 0696

- CA LB
- LPA NP RPG SM
- Conservation Area Listed Building Local Planning Authority National Park

  - Registered Park and Garden Scheduled Monument
- UA Unitary Authority WHS World Heritage Site

OWNER TYPE:

SITE NAME:

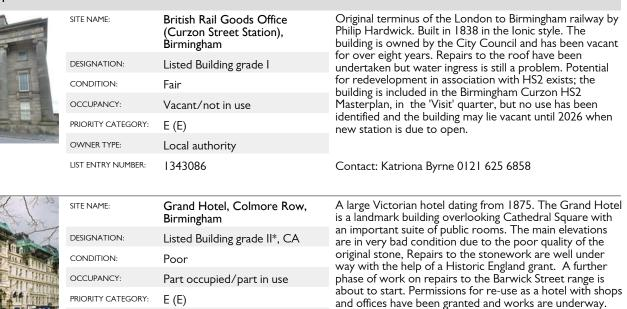
DESIGNATION:

CONDITION:

LIST ENTRY NUMBER

## WEST MIDLANDS

## **BIRMINGHAM**



© Historic England

© Historic England



© Historic England



© Historic England



	OCCUPANCY: PRIORITY CATEGORY: OWNER TYPE: LIST ENTRY NUMBER:	Vacant/not in use C (C) Commercial company 1276278	problems; pigeons occupy upper undertook urgent works, including gained Listed Building Consent for restaurant. However works have building is for sale/lease again sinc deteriorating.
			Contact: Katriona Byrne 0121 62
	SITE NAME:	Perrott's Folly, Waterworks Road, Edgbaston	Built in 1758 by John Perrott as a (long demolished). Six storey stru
	DESIGNATION:	Listed Building grade II*	tower attached. Adjoining waterv inspiration for Tolkien's 'The Two
	CONDITION:	Fair	to address immediate structural p business plan for long-term future
	OCCUPANCY:	Vacant/not in use	repairs is necessary.

C Historic England

## PRIORITY CATEGORIES

- Immediate risk of further rapid deterioration or loss of fabric; no
- solution agreed. Immediate risk of further rapid deterioration or loss of fabric: solution agreed but not yet implemented.
- Slow decay; no solution agreed. С
- Slow decay; solution agreed but F not yet implemented.

PRIORITY CATEGORY:

LIST ENTRY NUMBER:

OWNER TYPE:

D

Е

- Under repair or in fair to good repair, but no user identified; or under threat of vacancy with no obvious new user (applicable only to buildings capable of beneficial use)
- Repair scheme in progress and (where applicable) end use or user identified; or functionally redundant buildings with new use agreed but not yet implemented.
- NOTE Last year's priority category is shown in brackets (otherwise. New Entry is noted).

Contact: Cristina Gardiner 0121 625 6850

#### ABBREVIATIONS

- Conservation Area Listed Building LB
- I PA
- Local Planning Authority National Park NP
- RPG
- Registered Park and Garden Scheduled Monument SM ΪA
- Unitary Authority World Heritage Site WHS
- 54



OCCUPANCY: Part occupied/part in use PRIORITY CATEGORY C (C) OWNER TYPE: Commercial company LIST ENTRY NUMBER: 1075607

Birmingham

Fair

Fair

C (C)

1076123

Other not for profit group

Commercial company

Methodist Central Hall,

Listed Building grade II\*, CA

The Red Lion Public House,

Soho Road, Birmingham

Listed Building grade II\*

Corporation Street,

1391246

Contact: Katriona Byrne 0121 625 6858

extensive vegetation at upper levels.

Contact: Sarah Lewis 0121 625 6886

Public house, 1901-2 by James & Lister Lea for the Holt Brewery Company. Built of red brick with terracotta facade, the building is of unusual richness and completeness with interior detailing comparable with best surviving examples nationally. Leaking roofs have caused significant floors. A new owner ng repairs to roof, and or re-use as a public house e not been carried out and nce 2014. Condition is

A substantial building constructed in 1903/4 by E and JA

Harper in red brick and terracotta. The ground floor is in

granted for conversion to mixed office/residential use, but was not implemented and has expired. Birmingham City

Council negotiated with the owner to undo unauthorised

various retail uses, some vacant, the upper floors are vacant. Planning approval and Listed Building Consent was

works but the building continues to deteriorate with

25 6858

folly adjacent to his house ucture with circular stair works tower said to be o Towers'. Urgent repairs problems completed. A e use and completion of

#### HERITAGE AT RISK 2015 / WEST MIDLANDS / BIRMINGHAM

-	SITE NAME:	303, Icknield Street, Hockley	Built 1883, by Martin and Chamberlain, in brick and terracotta with tiled roof as master's house to the lcknield
	DESIGNATION:	Listed Building grade II*	
HI J. HI	CONDITION:	Very bad	Street School. Now derelict and in poor state of repair with risk of rapid deterioration. Upper storey windows and door now boarded up. Contact has been made with the
	OCCUPANCY:	Vacant/not in use	leasees to seek solution.
	PRIORITY CATEGORY:	A (A)	
	OWNER TYPE:	Local authority, multiple owners	
	LIST ENTRY NUMBER:	1291556	Contact: Cristina Gardiner 0121 625 6850

© Historic England

© Historic England



SITE NAME:	Horseshoe shaped former stables and stores (City of Birmingham Engineers Depot), 23 Sheepcote Street, Ladywood	Former stables, originally Corporation Depot 1873, winning competition entry by W H Ward. All four buildings are in poor condition. The Roundhouse is mainly vacant and clearly deteriorating. The Canal and River Trust is	
DESIGNATION:	Listed Building grade II*	working with the National Trust on a mixed use scheme for re-use with a visitor centre and canal related activities.	
CONDITION:	Poor		
OCCUPANCY:	Part occupied/part in use		
PRIORITY CATEGORY:	C (C)		
OWNER TYPE:	Private		
LIST ENTRY NUMBER:	1220997	Contact: Cristina Gardiner 0121 625 6850	

SITE NAME: Public Baths, Moseley Municipal baths with lavish terracotta decoration and T complete interiors. The baths were opened in 1907 as an DESIGNATION: Listed Building grade II\* addition to the Free Library (1895) forming an impressive group of public buildings. Á masterplan for future use of the CONDITION: Poor building has been prepared by the City Council but plans to OCCUPANCY: bid for Heritage Lottery Fund grant have been abandoned. Part occupied/part in use Discussion is now focused on urgent interim works to keep PRIORITY CATEGORY: C (C) the building watertight pending a resurrection of the Heritage Lottery Fund bid. OWNER TYPE: Local authority LIST ENTRY NUMBER: 1076274 Contact: Cristina Gardiner 0121 625 6850 © Historic England

-	SITE NAME:	Former School of Art, 496-500 Moseley Road, Moseley	Moseley School of Art was designed by Bidlake and built in 1899. It was bought from the Council in the 1960s by the
	DESIGNATION:	Listed Building grade II*	Moseley Muslim Community Association (MMCA). The building is now suffering from neglect; spalling stonework
	CONDITION:	Poor	and leaking roofs are problems. Historic England and the Architectural Heritage Fund have worked with the MMCA
	OCCUPANCY:	Occupied/in use	to take a project for more intensive use forward and a
	PRIORITY CATEGORY:	D (C)	stage one Heritage Lottery Fund grant has been awarded
	OWNER TYPE:	Religious organisation	
nive	LIST ENTRY NUMBER:	343 02	Contact: Cristina Gardiner 0121 625 6850

© Historic England Archiv



SITE NAME:	100 Sampson Road, Sparkhill	Built in 1901 as the vicarage to St Agatha's Church in
DESIGNATION:	Listed Building grade II*	Sparkbrook and designed in an Arts and Craft style by local Birmingham architect, WH Bidlake. Formerly converted to
CONDITION:	Fair	flats by a Housing Association, the building is now in private ownership but has been subject to vandalism, a small fire
OCCUPANCY:	Part occupied/part in use	and is now suffering from dry rot and isolated structural
PRIORITY CATEGORY:	E (E)	issues. Localised repairs have been carried out but the property has been for sale since 2013 and continues to
OWNER TYPE:	Private	deteriorate with missing tiles, decaying windows etc.
LIST ENTRY NUMBER:	1076179	Contact: Katriona Byrne 0121 625 6858

© Historic England

PRIORITY CATEGORIES

- Immediate risk of further rapid deterioration or loss of fabric; no А
- solution agreed. Immediate risk of further rapid deterioration or loss of fabric; В solution agreed but not yet implemented.
- C Slow decay; no solution agreed.
- Slow decay; solution agreed but F not yet implemented.

D

Е

Under repair or in fair to good repair, but no user identified; or under threat of vacancy with no obvious new user (applicable only to buildings capable of beneficial use).

Repair scheme in progress and (where applicable) end use or user identified; or functionally redundant buildings with new use agreed but not yet implemented.

NOTE Last year's priority category is shown in brackets (otherwise, New Entry is noted).

- CA
- LB LPA
- Conservation Area Listed Building Local Planning Authority National Park
- NP RPG Registered Park and Garden Scheduled Monument
- SM
- UA WHS Unitary Authority World Heritage Site

#### HERITAGE AT RISK 2015 / WEST MIDLANDS / BIRMINGHAM

	SITE NAME:	Edward Road Baptist Church, Edward Road, Birmingham	This is a good example of the Birmingham Terracotta School's work which combines Romanesque and
0 89.	DESIGNATION:	Listed Place of Worship grade II	Perpendicular details. There is evidence of damp at high level, the roof needs attention, the gutters need cleaning
	CONDITION:	Poor	and the joints to brick and terracotta blocks are badly eroded.
	PRIORITY CATEGORY:	C (C)	
	OWNER TYPE:	Religious organisation	
	LIST ENTRY NUMBER:	1343405	Contact: Cristina Gardiner 0121 625 6850

© Historic England

© Historic England

·	SITE NAME:	Church of St George, Westbourne Crescent, Edgbaston, Birmingham	Constructed in three separate phases to the design of J J Scoles (1836-38), Charles Edge (1855-7) and J A Chatwin (1884-5) in a light colour Alvechurch sandstone and a slate
	DESIGNATION:	Listed Place of Worship grade II, CA	roof. The two southern aisles were part of the original first phase and the chancel north-east vestry and tower were added to these in the second phase. The current large nave
	CONDITION:	Poor	and chancel replaced the former south aisle. The stonework at high level is in very poor condition and in
	PRIORITY CATEGORY:	C (New entry)	need of urgent repairs because of expanding ferrous fixings.
	OWNER TYPE:	Religious organisation	
	LIST ENTRY NUMBER:	1211414	Contact: Cristina Gardiner 0121 625 6850

A	SITE NAME:	lcknield Street School, Icknield Street, Hockley	School designed in 1883 by Martin and Chamberlain. The building is occupied as an Ashram for the purpose of
and the second	DESIGNATION:	Listed Place of Worship grade II*	worship and community use. The roof to the fire-damaged area has been repaired, but more comprehensive repair of
	CONDITION:	Poor	the building is needed. Rainwater goods are in poor shape and unsympathetic security measures detract from the
	PRIORITY CATEGORY:	A (A)	appearance of the building.
WILE - BALL	OWNER TYPE:	Local authority, multiple owners	
	LIST ENTRY NUMBER:	1076315	Contact: Cristina Gardiner 0121 625 6850

© Historic England

	SITE NAME:	Roman Catholic Church of St Thomas More, Horse Shoes Lane, Sheldon	St Thomas More in Sheldon, Birmingham is designated as a good example of a modern Roman Catholic church designed by Richard Gilbert Scott, with innovative and high
	DESIGNATION:	Listed Place of Worship grade II	quality design and detailing. The exterior of the church expresses the Vatican II fan shape plan form, with concret
	CONDITION:	Poor	rib's and stained glass windows by John Chrestien. The interior is well designed and has good quality fittings. The
	PRIORITY CATEGORY:	D (New entry)	church received an Historic England and Heritage Lotter Fund Repair Grant for Places of Worship and work is du to commence in 2015.
	OWNER TYPE:	Religious organisation	
and the second s	LIST ENTRY NUMBER:	1410131	Contact: Cristina Gardiner 0121 625 6850
© Historic England			

4	SITE NAME:	Bethel United Church, Coventry Road, Small Heath	An Italianate brick church built in 1911 and designed by JL Ball. Holes in the roof have allowed water to damage plasterwork to the nave ceiling. There is a need for maintenance with some brickwork decay. Some windows are in poor condition and some have been replaced with uPVC.
	DESIGNATION:	Listed Place of Worship grade II	
	CONDITION:	Poor	
	PRIORITY CATEGORY:	A (A)	
	OWNER TYPE:	Religious organisation	
	LIST ENTRY NUMBER:	234443	Contact: Cristina Gardiner 0121 625 6850

© Historic England

## PRIORITY CATEGORIES

## Immediate risk of further rapid deterioration or loss of fabric; no А

- Immediate risk of further rapid deterioration or loss of fabric; solution agreed but not yet В implemented.
- C Slow decay; no solution agreed.
- D Slow decay; solution agreed but F not yet implemented.
   E Under repair or in fair to good repair, but no user lidentified; or under threat of vacancy with no obvious new user (applicable only to buildings capable of beneficial use) use).

Repair scheme in progress and (where applicable) end use or user identified; or functionally redundant buildings with new use agreed but not yet implemented.

NOTE Last year's priority category is shown in brackets (otherwise, New Entry is noted).

- CA Conservation Area LB Listed Building LPA Local Planning Authon NP National Park RPG Registered Park and 0 SM Scheduled Monumen UA Unitary Authority WHS World Heritage Site Conservation Area Listed Building Local Planning Authority National Park Registered Park and Garden Scheduled Monument

#### HERITAGE AT RISK 2015 / WEST MIDLANDS / BIRMINGHAM

	SITE NAME:	Bishop Latimer Memorial Church of All Saints, Handsworth New Road, Winson Green	A very large brick church designed by Bidlake and erected in 1903, with important interior. The church is located in a multi-cultural part of the city with a range of social and economic issues. The church has received a series of grants
	DESIGNATION:	Listed Place of Worship grade II*	because of the threat of church closure. The proposed tenant intends to keep the building in use as a place of
THUE AND ST	CONDITION:	Poor	
	PRIORITY CATEGORY:	С (В)	
	OWNER TYPE:	Religious organisation	
© Historic England	LIST ENTRY NUMBER:	34306	Contact: Cristina Gardiner 0121 625 6850
© Historic England	CONDITION: PRIORITY CATEGORY: OWNER TYPE:	Listed Place of Worship grade II* Poor C (B) Religious organisation	for repairs in the past, but the last in 2010 was stopped because of the threat of church closure. The proposed tenant intends to keep the building in use as a place of worship and is in negotiations with Historic England over grant aid.

SITE NAME:	Kent's Moat		
DESIGNATION:	Scheduled Monument	LIST ENTRY NUMBER:	1020538
CONDITION:	Generally satisfactory but with significant localised problems	TREND:	Declining
PRINCIPAL VULNERABILITY:	Deterioration - in need of management	NEW ENTRY?:	No
OWNER TYPE:	Local authority	CONTACT:	Imogen Sambrook 0121 625 6854
SITE NAME:	Barnsley Road		
DESIGNATION:	Conservation Area, 4 LBs	NEW ENTRY?:	No
CONDITION:	Very bad	TREND:	Deteriorating significantly
VULNERABILITY:	Medium	CONTACT:	Simon Delahunty-Forrest (LPA) 0121 464 8258
SITE NAME:	Digbeth / Deritend		
DESIGNATION:	Conservation Area, 12 LBs	NEW ENTRY?:	No
CONDITION:	Very bad	TREND:	Improving
VULNERABILITY:	Low	CONTACT:	Simon Delahunty-Forrest (LPA) 0121 464 8258
SITE NAME:	Four Oaks		
DESIGNATION:	Conservation Area, 27 LBs	NEW ENTRY?:	No
CONDITION:	Poor	TREND:	Deteriorating
VULNERABILITY:	Medium	CONTACT:	Simon Delahunty-Forrest (LPA) 0121 464 8258
SITE NAME:	Ideal Village, Bordesley Green		
DESIGNATION:	Conservation Area	NEW ENTRY?:	No
CONDITION:	Very bad	TREND:	Deteriorating
VULNERABILITY:	Medium	CONTACT:	Simon Delahunty-Forrest (LPA) 0121 464 8258
SITE NAME:	Lozells and Soho Hill		
DESIGNATION:	Conservation Area, 37 LBs	NEW ENTRY?:	No
CONDITION:	Very bad	TREND:	No significant change
VULNERABILITY:	High	CONTACT:	Simon Delahunty-Forrest (LPA) 0121 464 8258
SITE NAME:	School Road		
DESIGNATION:	Conservation Area, LB grade II	NEW ENTRY?:	No
CONDITION:	Poor	TREND:	Deteriorating
VULNERABILITY:	Low	CONTACT:	Simon Delahunty-Forrest (LPA) 0121 464 8258

## PRIORITY CATEGORIES

Immediate risk of further rapid deterioration or loss of fabric; no А

Immediate risk of further rapid deterioration or loss of fabric; solution agreed but not yet В

implemented. C Slow decay; no solution agreed.

use).

D Slow decay; solution agreed but F not yet implemented.
 E Under repair or in fair to good repair, but no user identified; or under threat of vacancy with no obvious new user (applicable only to buildings capable of beneficial use)

Repair scheme in progress and (where applicable) end use or user identified; or functionally redundant buildings with new use agreed but not yet implemented.

NOTE Last year's priority category is shown in brackets (otherwise, New Entry is noted).

- CA Conservation Area LB Listed Building LPA Local Planning Authon NP National Park RPG Registered Park and 0 SM Scheduled Monumen UA Unitary Authority WHS World Heritage Site Conservation Area Listed Building Local Planning Authority National Park Registered Park and Garden Scheduled Monument

## HERITAGE AT RISK 2015 / WEST MIDLANDS / BIRMINGHAM / COVENTRY

SITE NAME:	Steelhouse		
DESIGNATION:	Conservation Area, 8 LBs	NEW ENTRY?:	No
CONDITION:	Very bad	TREND:	Unknown
VULNERABILITY:	Medium	CONTACT:	Simon Delahunty-Forrest (LPA) 0121 464 8258
SITE NAME:	Warwick Bar		
SITE NAME: DESIGNATION:	Warwick Bar Conservation Area, 7 LBs	NEW ENTRY?:	No
		NEW ENTRY?: TREND:	No Deteriorating
DESIGNATION:	Conservation Area, 7 LBs		

## COVENTRY



	SITE NAME:	Cook Street Gate	The only remaining functional medieval gate to Coventry.
	DESIGNATION:	Scheduled Monument, LB grade I, part in RPG grade II, CA	Construction of the gate began in the early C14 and was completed later that century following a licence to crenellate in 1363. Inappropriate historic repairs,
	CONDITION:	Poor	vulnerability to vehicle damage and stone erosion are issues.
	OCCUPANCY:	N/A	
	PRIORITY CATEGORY:	C (C)	
	OWNER TYPE:	Local authority	
	LIST ENTRY NUMBER:	1005908	Contact: John Tiernan 0121 625 6839

© Historic England



© Historic England Archive



© Acanthus Clews Architects



		Michael, Coventry	destroyed by a bombing raid in November 1940. Areas of
	DESIGNATION:	Listed Building grade I, CA	the exposed freestanding walls had become unstable. Historic England grant aid has contributed to the tower and
	CONDITION:	Poor	wall head masonry repairs which have now been successfully concluded: other repair works to the crypt
8	OCCUPANCY:	N/A	chapels to eliminate water ingress are due to commence in
A	PRIORITY CATEGORY:	F (F)	summer 2015 and be completed by December 2015.
	OWNER TYPE:	Religious organisation	
	LIST ENTRY NUMBER: 1076651		Contact: John Tiernan 0121 625 6839
high	SITE NAME:	Basement on site of Old Star Inn, Earl Street, Coventry	Late medieval cellar of an inn now incorporated in the Civic Centre. Significant erosion of the sandstone took place as a
1	DESIGNATION:	Listed Building grade II*	result of water damage. The stone vault was temporarily propped in 2008 and damaged stonework repaired. Since
	CONDITION:	Fair	then the stone structure has been steadily drying out. The

CONDITION:	Fair	then the stone structure has been steadily drying out. The next phase of work will be to replace the eroded ribs on
OCCUPANCY:	Vacant/not in use	the vault.
PRIORITY CATEGORY:	D (D)	
OWNER TYPE:	Local authority	
LIST ENTRY NUMBER:	1115642	Contact: Sarah Lewis 0121 625 6886

Coventry City Walls

Poor

N/A

B (B)

SITE NAME:

1002979

Local authority

Scheduled Monument, 2 LBs,

Ruined Cathedral Church of St

part in RPG grade II, 2 CAs

© Historic England

## PRIORITY CATEGORIES

- Immediate risk of further rapid deterioration or loss of fabric; no А
- solution agreed. Immediate risk of further rapid В deterioration or loss of fabric; solution agreed but not yet implemented.
- C Slow decay; no solution agreed.
- Slow decay; solution agreed but F not yet implemented.

D

Е

Under repair or in fair to good repair, but no user identified; or under threat of vacancy with no obvious new user (applicable only to buildings capable of beneficial use).

Repair scheme in progress and (where applicable) end use or user identified; or functionally redundant buildings with new use agreed but not yet implemented.

NOTE Last year's priority category is shown in brackets (otherwise, New Entry is noted).

## ABBREVIATIONS

Remains include several stretches of the CI4 city defences.

management plan for the walls. The Local Authority is now

A Historic England grant was used to fund a conservation

looking to implement the recommendations of the

The iconic ruins of the original Coventry Cathedral,

Contact: John Tiernan 0121 625 6839

management plan.

- Conservation Area Listed Building CA LB
- LPA
- Local Planning Authority National Park NP
- RPG Registered Park and Garden Scheduled Monument
- SM
- UA WHS Unitary Authority World Heritage Site

	SITE NAME:	The Old Grammar School (St Johns Hospital), Hales Street, Coventry	Former chapel of the C12 hospital of St John, used as a grammar school after 1545. The building is being repaired and converted as a part of the extension of the adjoining
	DESIGNATION:	Listed Building grade I	Transport Museum with Heritage Lottery Funding. Work commenced in February 2014 and is nearing completion
	CONDITION:	Poor	externally.
	OCCUPANCY:	Vacant/not in use	
Fallen	PRIORITY CATEGORY:	F (F)	
	OWNER TYPE:	Other not for profit group	
Historic England	LIST ENTRY NUMBER:	32043	Contact: Nick Molyneux 0121 625 6857
16 A	SITE NAME:	The Charterhouse, London Road	Founded as a Carthusian Monastery dedicated to St Anne, the surviving building is a mixture of stone, brick and
	DESIGNATION:	Listed Building grade I and Scheduled Monument, CA	timber-frame construction incorporating centuries of change and adaptation. Exceptional and vulnerable wall paintings survive from the C15 and C16. The clay tile roof
	CONDITION:	Poor	is in poor condition and there is evidence of water damage within the building. Now in the ownership of the Historic
Bin Hit US	OCCUPANCY:	Part occupied/part in use	Coventry Trust, the building is part of a major regeneration
	PRIORITY CATEGORY:	C (C)	project supported by a stage one Heritage Lottery Fund grant.
	OWNER TYPE:	Charity (heritage)	5
Historic England	LIST ENTRY NUMBER:	1076621 and 1005901	Contact: John Tiernan 0121 625 6839
	SITE NAME:	The Charterhouse, precinct walls, London Road, Coventry	The inner precinct wall built of sandstone was extended in the centuries after the Reformation when the
	DESIGNATION:	Scheduled Monument and Listed Buildings - I grade I; I grade II*, LB grade II, CA	Charterhouse became a dwelling. It is now in very bad condition with sections which have collapsed and others which are destabilised by vegetation growth. Now owned by Historic Coventry Trust. A Historic England grant has
Real Provention	CONDITION:	Very bad	been offered and accepted and assorted masonry repair
	OCCUPANCY:	N/A	works are now in progress.
	PRIORITY CATEGORY:	F (B)	
Historic England	OWNER TYPE:	Charity (heritage)	
	LIST ENTRY NUMBER:	1005901 and 1076621; 1342917	Contact: John Tiernan 0121 625 6839
	SITE NAME:	Nonconformist Chapel to the Cemetery, London Road, Coventry	Cemetery chapel 1846-47, probably by GH Stokes, at southern end of the mid C19 cemetery, landscaped by Joseph Paxton in an informal style. The building remains
	DESIGNATION:	Listed Building grade II*, RPG grade I, CA	without a use and in a vulnerable condition. The Historic Coventry Trust has plans for the cemetery to become part of a Heritage Park, their options appraisal completed as
222	CONDITION:	Fair	part of these plans has identified potential for re-use of the chapel as an office. The Trust is in negotiations with the
	OCCUPANCY:	Vacant/not in use	City Council regarding asset transfer for the cemetery and
	PRIORITY CATEGORY:	E (E)	the chapel.
Historic England	OWNER TYPE:	Local authority	
		1076624	Contact: Sarah Lewis 0121 625 6886

## PRIORITY CATEGORIES

# A Immediate risk of further rapid deterioration or loss of fabric; no

- B Immediate risk of further rapid deterioration or loss of fabric; solution agreed.
   C Slow decay; no solution agreed.

 D Slow decay; solution agreed but F not yet implemented.
 E Under repair or in fair to good repair, but no user identified; or under threat of vacancy with no obvious new user (applicable only to buildings capable of beneficial use) use).

Repair scheme in progress and (where applicable) end use or user identified; or functionally redundant buildings with new use agreed but not yet implemented.

NOTE Last year's priority category is shown in brackets (otherwise, New Entry is noted).

- CA Conservation Area LB Listed Building LPA Local Planning Authon NP National Park RPG Registered Park and 0 SM Scheduled Monumen UA Unitary Authority WHS World Heritage Site Conservation Area Listed Building Local Planning Authority National Park Registered Park and Garden Scheduled Monument

## 

HERITAGE AT RISK 2015 / WEST	MIDLANDS / COVENTR	Y		
	SITE NAME: Numbers 36 and 37 and archway in between (Whitefriars Gate), 36 and 37 Much Park Street		A C14 postern gatehouse of the Carmelite Friary of sandstone and tile with later repairs in brick. Damaged by arson attack in 2008 and repaired, the building has remained vacant since then and is slowly deteriorating.	
	DESIGNATION:	Listed Building grade II*	Inappropriate window coverings, erosion of sands mortar joints, continuing threat of vandalism and a	
	CONDITION:			n the ceiling of the archway are all issues.
	OCCUPANCY:	Vacant/not in use	Coventry Trust.	use is being explored by the Historic
	PRIORITY CATEGORY: C (C)			
© Coventry HER 2014	OWNER TYPE:	Local authority		
	LIST ENTRY NUMBER: 1087114		Contact: Sarah L	ewis 0121 625 6886
~	SITE NAME:	Church of St John the Baptist, Fleet Street, Coventry	The Church of St John the Baptist is located at the he Spon Street in the city centre. Built in the mid C14, in	
	designation:	Listed Place of Worship grade I, CA	with a crossing to	and is largely Perpendicular in appearance ower, transepts, clerestories to nave and s. Changes of plan are visible in several
TRADIT IN THEIR	CONDITION:	Poor	places together v	with alterations to the fabric. The red n its construction is of variable quality and
ALALALALA	PRIORITY CATEGORY:	C (New entry)	maintenance and	l repair is an ongoing issue, in particular,
	OWNER TYPE:	Religious organisation		the nave clerestory. Transept roofs will vering due to material failure.
	LIST ENTRY NUMBER:	1342889		ernan 0121 625 6839
© Historic England				
SITE NAME:	Allesley Castle			
DESIGNATION:	Scheduled Monur	ment	LIST ENTRY NUMBER:	1005907
CONDITION:	Generally unsatisfactory with major localised problems		TREND:	Declining
PRINCIPAL VULNERABILITY:	Deterioration - ir	n need of management	NEW ENTRY?:	Yes
OWNER TYPE:	Local authority		CONTACT:	Imogen Sambrook 0121 625 6854
SITE NAME:	Priory ruins			
DESIGNATION:	Scheduled Monument, 2 LBs, CA		LIST ENTRY NUMBER:	1005902
CONDITION:	Generally satisfactory but with significant localised problems		TREND:	Declining
PRINCIPAL VULNERABILITY:	Vandalism		NEW ENTRY?:	No
OWNER TYPE:	Local authority		CONTACT:	Imogen Sambrook 0121 625 6854
SITE NAME:	Lady Herbert's G	Garden, Coventry		
DESIGNATION:	Conservation Are	ea, 8 LBs, RPG grade II, 2 SMs	NEW ENTRY?:	Yes
CONDITION:	Very bad		TREND:	Deteriorating significantly
VULNERABILITY:	Low		CONTACT:	Chris Patrick (LPA) 02476831271
SITE NAME:	London Road, Co	oventry		
DESIGNATION:	Conservation Are	ea, 8 LBs, part in RPG grade I, SM	NEW ENTRY?:	Yes
CONDITION:	Very bad		TREND:	Improving
VULNERABILITY:	Low		CONTACT:	Chris Patrick (LPA) 02476831271
SITE NAME:	Naul's End, Cove	entry		
DESIGNATION:	Conservation Are	ea, 2 LBs	NEW ENTRY?:	Yes
CONDITION:	Poor		TREND:	Deteriorating
	Poor			

## PRIORITY CATEGORIES

## Immediate risk of further rapid deterioration or loss of fabric; no А

B Immediate risk of further rapid deterioration or loss of fabric; solution agreed.
 C Slow decay; no solution agreed.

 D Slow decay; solution agreed but F not yet implemented.
 E Under repair or in fair to good repair, but no user identified; or under threat of vacancy with no obvious new user (applicable only to buildings capable of beneficial use) use).

Repair scheme in progress and (where applicable) end use or user identified; or functionally redundant buildings with new use agreed but not yet implemented.

NOTE Last year's priority category is shown in brackets (otherwise, New Entry is noted).

- CA Conservation Area LB Listed Building LPA Local Planning Authon NP National Park RPG Registered Park and 0 SM Scheduled Monumen UA Unitary Authority WHS World Heritage Site Conservation Area Listed Building Local Planning Authority National Park Registered Park and Garden Scheduled Monument

## DUDLEY



SITE NAME:	Triangular Crane, Bumble Hole Boat Yard, Dudley	C19 triangular boat crane, in poor condition. Historic England funded a report on the condition and repair of the
DESIGNATION:	Scheduled Monument, CA	monument. A grant application for repairs was made but later withdrawn as no other funding was available for
CONDITION:	Poor	repairs. The crane collapsed in 2002 and sections of structure remain stored in the yard. A joint initiative is
OCCUPANCY:	N/A	needed for the repair/reinstatement of the structure. An
PRIORITY CATEGORY:	A (A)	interpretation project has been carried out culminating on several panels, erected along the Boshboil Arm.
OWNER TYPE:	Private	
LIST ENTRY NUMBER:	1005884	Contact: Cristina Gardiner 0121 625 6850

© Historic England

	SITE NAME:	Church of St John, High Street, Brierley Hill	A good example of a neo-Norman Commissioners' Church built in 1844-45 by Thomas Smith. Built in dark brick with
	DESIGNATION:	Listed Place of Worship grade II	yellow dressings it has sandstone carved faces to the kneelers. Stone coped shallow pitched gables and Welsh
	CONDITION:	Poor	slate roof. The church is in poor condition: the gutters and downpipes are defunct, the brickwork shows open joints
	PRIORITY CATEGORY:	C (C)	as do the sandstone copings to the gables.
	OWNER TYPE:	Religious organisation	
	LIST ENTRY NUMBER:	1229092	Contact: Cristina Gardiner 0121 625 6850

© Historic England

	SITE NAME:	Church of St Edmund, Castle Street, Dudley	Situated in the centre of Dudley, this is a red brick church built in the Palladian style in the 1720s. Shallow tile roofs
- A A	DESIGNATION:	Listed Place of Worship grade II*, CA	fall to parapets finished with stone dressings which are also a distinctive feature of the round headed windows and the tower. Vegetation growing out of the tower is impacting on
EN A	CONDITION:	Poor	tower. Vegetation growing out of the tower is impacting on high level stonework and is a significant cause for concern.
	PRIORITY CATEGORY:	C (C)	
	OWNER TYPE:	Religious organisation	
nic Fordered	LIST ENTRY NUMBER:	1287455	Contact: Cristina Gardiner 0121 625 6850

© Historic England

	SITE NAME:	Parish Church of St Thomas, High Street, Dudley	Large Georgian church built in Perpendicular style designed by William Brooks 1815-18. The current church is a
	DESIGNATION:	Listed Place of Worship grade II*, CA	replacement of a medieval chapel, the remains of which are visible in the crypt. The last quinquennial report carried out in 2012 identified poor condition of the high level limestone
	CONDITION:	Poor	stonework which is shaling away in large sections. The church has been awarded a Heritage Lottery Fund grant for
	PRIORITY CATEGORY:	B (B)	the above repairs and roof access improvements so that
	OWNER TYPE:	Religious organisation	maintenance can be carried out more easily.
	LIST ENTRY NUMBER:	1075998	Contact: Cristina Gardiner 0121 625 6850

© Historic England

	SITE NAME:	Church of St James the Great, Salop Street, Dudley	A Commissioners' Church of the mid C19, designed by William Bourner. Sister church to St John the Evangelist,
	DESIGNATION:	Listed Place of Worship grade II	Kate's Hill. The church is built of limestone with ashlar stone dressings. A Repair Grant for Places of Worship for
	CONDITION:	Poor	stonework repairs was offered by Historic England and the Heritage Lottery Fund in March 2013.
	PRIORITY CATEGORY:	D (D)	Hontage Lottery Fund in Filaren 2013.
	OWNER TYPE:	Religious organisation	
	LIST ENTRY NUMBER:	1270305	Contact: Cristina Gardiner 0121 625 6850

© Historic England

## PRIORITY CATEGORIES

- Immediate risk of further rapid deterioration or loss of fabric; no А
- Immediate risk of further rapid deterioration or loss of fabric; solution agreed but not yet В implemented.
- C Slow decay; no solution agreed.
- D Slow decay; solution agreed but F not yet implemented.
   E Under repair or in fair to good repair, but no user identified; or under threat of vacancy with no obvious new user (applicable only to buildings capable of beneficial use) use).

Repair scheme in progress and (where applicable) end use or user identified; or functionally redundant buildings with new use agreed but not yet implemented.

NOTE Last year's priority category is shown in brackets (otherwise, New Entry is noted).

- CA Conservation Area LB Listed Building LPA Local Planning Authon NP National Park RPG Registered Park and 0 SM Scheduled Monumen UA Unitary Authority WHS World Heritage Site Conservation Area Listed Building Local Planning Authority National Park Registered Park and Garden Scheduled Monument

HERITAGE AT RISK 2015 / WEST MIDLANDS / DUDLEY

	SITE NAME:	Church of St John the Evangelist, St Johns Road, Dudley	St John's was designed in the Gothic lancet style by William Bourner and is the sister church to St James, Eve Hill, also in Dudley. The church opened in 1849 but due to safety
	DESIGNATION:	Listed Place of Worship grade II	reasons worship now takes place in the parish hall. A feasibility study for re-use for worship, concerts, a cafe and community and educational use has been carried out. An
	CONDITION:	Poor	community and educational use has been carried out. An application has been made to close the church.
	PRIORITY CATEGORY:	C (C)	application has been made to close the charch.
	OWNER TYPE:	Religious organisation	
	LIST ENTRY NUMBER:	1393300	Contact: Cristina Gardiner 0121 625 6850
© Historic England			

	SITE NAME:	Presbyterian Chapel, Lower High Street, Stourbridge	A red brick Presbyterian chapel built in 1788 with round headed windows, stone detailing, and a projecting porch.
	DESIGNATION:	Listed Place of Worship grade II, CA	Brickwork and cast iron windows are in poor condition.
	CONDITION:	Poor	
	PRIORITY CATEGORY:	C (C)	
	OWNER TYPE:	Religious organisation	
	LIST ENTRY NUMBER:	1343195	Contact: Cristina Gardiner 0121 625 6850

© Historic England

SITE NAME:	The Redhouse, Whitehouse and Newhouse glassworks		
DESIGNATION:	Scheduled Monument, LB grade II*, CA	LIST ENTRY NUMBER:	1021378
CONDITION:	Generally unsatisfactory with major localised problems	TREND:	Declining
PRINCIPAL VULNERABILITY:	Deterioration - in need of management	NEW ENTRY?:	No
OWNER TYPE:	Mixed, multiple owners	CONTACT:	lan George 0121 625 6859
SITE NAME:	Wychbury Camp (see also Bromsgrove, Worces	tershire), Hagley	
DESIGNATION:	Scheduled Monument	LIST ENTRY NUMBER:	1005900
CONDITION:	Generally unsatisfactory with major localised problems	TREND:	Declining
PRINCIPAL VULNERABILITY:	Deterioration - in need of management	NEW ENTRY?:	No
OWNER TYPE:	Private, multiple owners	CONTACT:	Imogen Sambrook 0121 625 6854
SITE NAME:	Brierley Hill High Street		
DESIGNATION:	Conservation Area, 2 LBs	NEW ENTRY?:	No
CONDITION:	Very bad	TREND:	Improving
VULNERABILITY:	Low	CONTACT:	Jayne Pilkington (LPA) 01384 814168
SITE NAME:	Stourbridge Branch Canal (Canal Street)		
DESIGNATION:	Conservation Area, 4 LBs	NEW ENTRY?:	No
CONDITION:	Very bad	TREND:	Improving
VULNERABILITY:	Low	CONTACT:	Jayne Pilkington (LPA) 01384 814168
site name:	Wollaston		
DESIGNATION:	Conservation Area, 4 LBs	NEW ENTRY?:	No
CONDITION:	Very bad	TREND:	Deteriorating
VULNERABILITY:	Medium	CONTACT:	Jayne Pilkington (LPA) 01384 814168

## PRIORITY CATEGORIES

## Immediate risk of further rapid deterioration or loss of fabric; no А

- Immediate risk of further rapid deterioration or loss of fabric; solution agreed but not yet В implemented.
- C Slow decay; no solution agreed.

 D Slow decay; solution agreed but F not yet implemented.
 E Under repair or in fair to good repair, but no user lidentified; or under threat of vacancy with no obvious new user (applicable only to buildings capable of beneficial use) use).

Repair scheme in progress and (where applicable) end use or user identified; or functionally redundant buildings with new use agreed but not yet implemented.

NOTE Last year's priority category is shown in brackets (otherwise, New Entry is noted).

- CA Conservation Area LB Listed Building LPA Local Planning Authon NP National Park RPG Registered Park and 0 SM Scheduled Monumen UA Unitary Authority WHS World Heritage Site
  - Conservation Area Listed Building Local Planning Authority National Park Registered Park and Garden Scheduled Monument

## HERITAGE AT RISK 2015 / WEST MIDLANDS / DUDLEY / SANDWELL

SITE NAME:	Wordsley Church		
DESIGNATION:	Conservation Area, 4 LBs	NEW ENTRY ?:	No
CONDITION:	Poor	TREND:	Deteriorating
VULNERABILITY:	Medium	CONTACT:	Jayne Pilkington (LPA) 01384 814168

## SANDWELL

	SITE NAME:	Soho Foundry, Foundry Lane, Smethwick	Foundry built in 1795: the world's first integrated steam engine manufactory, established by Boulton & Watt.
	DESIGNATION:	Listed Building grade II*	Historic England and the Local Authority grant-aided a temporary roof to stabilise the structure in 2009.
	CONDITION:	Poor	Discussions continue with the owners and the local authority to ensure maintenance of the temporary roof and
	OCCUPANCY:	Vacant/not in use	to find a new use.
	PRIORITY CATEGORY:	C (C)	
	OWNER TYPE:	Commercial company	
© Historic England Archive	LIST ENTRY NUMBER:	26845	Contact: Nick Molyneux 0121 625 6857

a fail a	SITE NAME:	Waterloo Hotel, Shireland Road, Smethwick	Kendrick for loca	otel was built in 1907 by Wood and I brewers, Mitchells & Butler, in the
	DESIGNATION:	Listed Building grade II*		th terracotta dressings. This is a near le of an Edwardian showpiece pub and
	CONDITION:	Fair		l, which retains many interior features ately tiled basement grill room. Planning
	OCCUPANCY:	Part occupied/part in use	permission was g	ranted in 2013 for conversion of the
	PRIORITY CATEGORY:	E (E)		partments and works have commenced er is expecting to have repaired and
	OWNER TYPE:	Commercial company		ner public areas of the building for use by
© Historic England	LIST ENTRY NUMBER:	1261644	,	ylor 0121 625 6848
SITE NAME:	Chances Glasswo	orks, Smethwick		
DESIGNATION:	Scheduled Monur	ment, 5 LBs	LIST ENTRY NUMBER:	1021387
CONDITION:	Generally unsatisf problems	Generally unsatisfactory with major localised problems		Declining
PRINCIPAL VULNERABILITY:	Deterioration - in	n need of management	NEW ENTRY?:	No
OWNER TYPE:	Commercial com	pany, multiple owners	CONTACT:	lan George 0121 625 6859
SITE NAME:	Engine Arm Aque	educt, Warley		
DESIGNATION:	Scheduled Monument, LB grade II*		LIST ENTRY NUMBER:	1005904
CONDITION:	Generally unsatist problems	Generally unsatisfactory with major localised problems		Declining
PRINCIPAL VULNERABILITY:	Deterioration - in	n need of management	NEW ENTRY?:	No
OWNER TYPE:	Utility		CONTACT:	Cristina Gardiner 0121 625 6850
SITE NAME:	High Street, Wes	st Bromwich, Black Country		
DESIGNATION:	Conservation Are	ea	NEW ENTRY?:	No
CONDITION:	Very bad		TREND:	Improving
VULNERABILITY:	Low		CONTACT:	Mark Stretton (LPA) 0121 569 4033
SITE NAME:	Market Place, Wo	ednesbury, Black Country		
DESIGNATION:	Conservation Are	ea	NEW ENTRY?:	No
CONDITION:	Poor		TREND:	Deteriorating

## PRIORITY CATEGORIES

implemented. C Slow decay; no solution agreed.

 A Immediate risk of further rapid deterioration or loss of fabric; no solution agreed.
 B Immediate risk of further rapid deterioration or loss of fabric; solution agreed but not yet implemented.
 C Slow decay; no solution agreed.
 S Slow decay; solution agreed but not yet implemented.
 C Slow decay; no solution agreed.
 S Slow decay; solution agreed but not yet implemented.
 S Slow decay; solution agreed.
 S Slow decay; solution agreed but not yet implemented. use).

Repair scheme in progress and (where applicable) end use or user identified; or functionally redundant buildings with new use agreed but not yet implemented.

NOTE Last year's priority category is shown in brackets (otherwise, New Entry is noted).

- CA Conservation Area LB Listed Building LPA Local Planning Authon NP National Park RPG Registered Park and 0 SM Scheduled Monumen UA Unitary Authority WHS World Heritage Site
  - Conservation Area Listed Building Local Planning Authority National Park Registered Park and Garden Scheduled Monument

#### WALSALL



SITE NAME:	Great Barr Hall and chapel, Great Barr	Gothic country house of 1777 with 1863 chapel attributed to George Gilbert Scott. Set in a registered late C18
DESIGNATION:	Listed Building grade II*, RPG grade II, CA	landscaped park. The hall was extended and converted into a hospital in the early C20 but has been vacant since 1978. Extensive fire damage and vandalism has contributed to
CONDITION:	Very bad	general decay and the extensive loss of fabric. The new owners are in negotiation with the Local Authority.
OCCUPANCY:	Vacant/not in use	owners are in negotiation with the Local Autionty.
PRIORITY CATEGORY:	A (A)	
OWNER TYPE:	Commercial company	
LIST ENTRY NUMBER:	1076395	Contact: Julie Taylor 0121 625 6848

© Walsall Metropolitan Borough Council



	SITE NAME:	Church of St Matthew, Church Hill, Walsall	St Matthew's was rebuilt in the 1820s by Francis Goodwin. Its soaring spire is a local landmark and its Bath stone
	DESIGNATION:	Listed Place of Worship grade II*, CA	facades stand out in the street scene. The style of the church is predominantly Perpendicular but C13 remains survive in the crypt. High level repairs are needed all over
E	CONDITION:	Poor	this complex building. A Repair Grant for Places of Worship from the Heritage Lottery Fund and Historic
	PRIORITY CATEGORY:	С (В)	England enabled repairs to the north aisle and east end but
	OWNER TYPE:	Religious organisation	other sections are now in need.
1. C.	LIST ENTRY NUMBER:	1116151	Contact: Cristina Gardiner 0121 625 6850

© Historic England

© Historic England



Life and Light Mission Church (former Trinity Methodist SITE NAME: Built as a Methodist church in the 1860s, this large rendered church is in the Classical style, with round headed windows and pilasters, making it prominent on the street Church), Union Street, Willenhall frontage. The render is loose in many areas allowing water to enter the building. A Repair Grant for Places of Worship Listed Place of Worship grade II, was offered by the Heritage Lottery Fund in March 2013 DESIGNATION: CA and Stage One project development has been completed. CONDITION: Poor PRIORITY CATEGORY: B (B) OWNER TYPE: Religious organisation LIST ENTRY NUMBER: 1077170 Contact: Cristina Gardiner 0121 625 6850

SITE NAME:	Bloxwich High Street		
DESIGNATION:	Conservation Area	NEW ENTRY?:	No
CONDITION:	Very bad	TREND:	No significant change
VULNERABILITY:	Low	CONTACT:	Planning Policy Team (LPA) 01922 658020
SITE NAME:	Bradford Street, Walsall		
DESIGNATION:	Conservation Area, 5 LBs	NEW ENTRY ?:	No
CONDITION:	Very bad	TREND:	No significant change
VULNERABILITY:	Low	CONTACT:	Planning Policy Team (LPA) 01922 658020
SITE NAME:	Bridge Street, Walsall		
DESIGNATION:	Conservation Area, 10 LBs	NEW ENTRY?:	No
CONDITION:	Very bad	TREND:	Improving
VULNERABILITY:	Low	CONTACT:	Planning Policy Team (LPA) 01922 658020

## PRIORITY CATEGORIES

#### Immediate risk of further rapid deterioration or loss of fabric; no А

D

Е

solution agreed. Immediate risk of further rapid deterioration or loss of fabric; В solution agreed but not yet implemented.

C Slow decay; no solution agreed.

Slow decay; solution agreed but F not yet implemented.

Under repair or in fair to good repair, but no user identified; or under threat of vacancy with no obvious new user (applicable only to buildings capable of beneficial use).

Repair scheme in progress and (where applicable) end use or user identified; or functionally redundant buildings with new use agreed but not yet implemented.

NOTE Last year's priority category is shown in brackets (otherwise, New Entry is noted).

## ABBREVIATIONS

- CA
- LB LPA
- Conservation Area Listed Building Local Planning Authority National Park NP RPG
  - Registered Park and Garden Scheduled Monument
- SM UA WHS
  - Unitary Authority World Heritage Site

## HERITAGE AT RISK 2015 / WEST MIDLANDS / WALSALL / WOLVERHAMPTON, CITY OF

SITE NAME:	Caldmore Green, Walsall		
DESIGNATION:	Conservation Area, LB grade II	NEW ENTRY ?:	No
CONDITION:	Very bad	TREND:	No significant change
VULNERABILITY:	Low	CONTACT:	Planning Policy Team (LPA) 01922 658020
SITE NAME:	Church Hill, Walsall		
DESIGNATION:	Conservation Area, 17 LBs, RPG grade II*	NEW ENTRY ?:	No
CONDITION:	Very bad	TREND:	Improving
VULNERABILITY:	Low	CONTACT:	Planning Policy Team (LPA) 01922 658020
SITE NAME:	Elmore Green, Bloxwich		
DESIGNATION:	Conservation Area, 3 LBs, SM	NEW ENTRY ?:	No
CONDITION:	Very bad	TREND:	No significant change
VULNERABILITY:	Low	CONTACT:	Planning Policy Team (LPA) 01922 658020
SITE NAME:	Willenhall		
DESIGNATION:	Conservation Area, 10 LBs	NEW ENTRY ?:	No
CONDITION:	Poor	TREND:	Deteriorating
VULNERABILITY:	Low	CONTACT:	Planning Policy Team (LPA) 01922 658020

## WALSALL / SANDWELL

	SITE NAME:	Great Barr Hall, Walsall	Parkland and pleasure grounds, partly by Humphry Repton
	DESIGNATION:	Registered Park and Garden grade II, 3 LBs, part in CA	and John Nash. Much of historic park built over as mental hospital in C 20, in turn replaced by modern housing estate circa 2005. Pleasure grounds overgrown and neglected;
The second of the	CONDITION:	Extensive significant problems	remaining area of park also in poor condition. Hall is dilapidated and also at risk. In 2010 English Heritage
AND DEMANDED	VULNERABILITY:	High	reviewed the area covered by the registered park and
a state of the	TREND:	Declining	enlarged it. Change of ownership in spring 2012. Propos for Enabling Development remain under consideration b
	NEW ENTRY ?:	No	the Local Authority. Part of the park is in the district of Sandwell.
© Historic England	OWNER TYPE:	Mixed, multiple owners	
	LIST ENTRY NUMBER:	1001202	Contact: Kim Auston 0117 975 0696

## WOLVERHAMPTON, CITY OF

|--|

© Historic England

R	SITE NAME:	The Greyhound and Punchbowl Inn (formerly Stoke Heath Manor House), High Street, Bilston	Mid C16 manor house, restored in the1930s. Of timber framed construction, strengthened with concrete skin in the 1930s. Now suffering complex structural problems to the supporting concrete frame requiring a long term
	DESIGNATION:	Listed Building grade II*	solution. Historic England engineer has prepared a preliminary report. A more detailed structural survey and
	CONDITION:	Poor	investigation will be required to establish the most appropriate method of repair.
	OCCUPANCY:	Occupied/in use	
	PRIORITY CATEGORY:	C (C)	
	OWNER TYPE:	Commercial company	
	LIST ENTRY NUMBER:	1201819	Contact: Imogen Sambrook 0121 625 6854

PRIORITY CATEGORIES

## A Immediate risk of further rapid deterioration or loss of fabric; no

- Immediate risk of further rapid deterioration or loss of fabric; solution agreed but not yet В
- implemented. C Slow decay; no solution agreed.

 D Slow decay; solution agreed but F not yet implemented.
 E Under repair or in fair to good repair, but no user identified; or under threat of vacancy with no obvious new user (applicable only to buildings capable of beneficial use) use).

Repair scheme in progress and (where applicable) end use or user identified; or functionally redundant buildings with new use agreed but not yet implemented.

NOTE Last year's priority category is shown in brackets (otherwise, New Entry is noted).

- CA LB
- LPA
- Conservation Area Listed Building Local Planning Authority National Park Registered Park and Garden Scheduled Monument NP RPG SM
- UA Unitary Authority WHS World Heritage Site

#### HERITAGE AT RISK 2015 / WEST MIDLANDS / WOLVERHAMPTON, CITY OF

	SITE NAME:	Church of St Leonard, Church Street, Wolverhampton	This church was built in 1825 to designs by Francis Goodwin, and restored in the 1880s by Ewan Christian. It
	DESIGNATION:	Listed Place of Worship grade II	is in the neoclassical style, finished in render with elegant round headed windows and a fine octagonal tower. The
	CONDITION:	Poor	interior has decorative plaster ceilings and balconies. Leaking parapet gutters are affecting the render externally
	PRIORITY CATEGORY:	C (C)	and the plaster internally.
	OWNER TYPE:	Religious organisation	
	LIST ENTRY NUMBER:	1282492	Contact: Cristina Gardiner 0121 625 6850

© Historic England

		SITE NAME: DESIGNATION: CONDITION: PRIORITY CATEGORY: OWNER TYPE:	Church of St Martin and attached cloister and vicarage, Dixon Street, Wolverhampton Listed Place of Worship grade II Poor C (New entry) Religious organisation	Church, cloister and vicarage built 1938-9 by Lavander and Twentyman. Brick Modernist church with pantile roofs, coped gables and parapets. The elevations are plain except for the statue of St Martin by Donald Potter on the west facade above the entrance. The interior is remarkably intact. The church was originally lined with asbestos, which is still in place. The roof and gutters are in need of repair so that leaks do not disturb the asbestos below. Previous water ingress meant the building had to be closed until the leaks were patched up but a comprehensive repair is now
		LIST ENTRY NUMBER:	1282500	needed.
ic England				Contact: Cristina Gardiner 0121 625 6850
All Inc.		SITE NAME:	Catholic Church of St Mary and St John, Snow Hill,	Roman Catholic church built 1851-5 by Charles Hansom and extended 1879-80. Built in ashlar with a slate roof, it



Wolverhampton DESIGNATION: Listed Place of Worship grade II\* CONDITION: Poor PRIORITY CATEGORY: D (New entry) OWNER TYPE: Religious organisation LIST ENTRY NUMBER: 1208140

© Historic England

© Historic

M A	SITE NAME:	Church of St Luke, Upper Villiers Street, Wolverhampton	Gothic Revival church by GT Robinson of Leamington built in polychromatic brickwork in 1860. The church is large
	DESIGNATION:	Listed Place of Worship grade II*	and its soaring, decorated spire is a local landmark in the Blakenhall area. Dry rot was addressed some years ago,
A CANA	CONDITION:	Very bad	but many other issues remain for this very large building.
AL N	PRIORITY CATEGORY:	A (A)	
-A-B-B-B-B-B-B-B-B-B-B-B-B-B-B-B-B-B-B-	OWNER TYPE:	Religious organisation	
	LIST ENTRY NUMBER:	1293038	Contact: Cristina Gardiner 0121 625 6850

#### © Historic England

SITE NAME:	Bilston Canal Corridor		
DESIGNATION:	Conservation Area	NEW ENTRY?:	Yes
CONDITION:	Very bad	TREND:	No significant change
VULNERABILITY:	Low	CONTACT:	Jon Beesley (LPA) 01902 555622
SITE NAME:	Bilston Town Centre		
	Distoir Town Centre		
DESIGNATION:	Conservation Area	NEW ENTRY?:	Yes
DESIGNATION: CONDITION:		NEW ENTRY?: TREND:	Yes Deteriorating
	Conservation Area		

## PRIORITY CATEGORIES

#### Immediate risk of further rapid deterioration or loss of fabric; no А

D

Е

- solution agreed. Immediate risk of further rapid deterioration or loss of fabric; В solution agreed but not yet implemented.
- C Slow decay; no solution agreed.

Slow decay; solution agreed but F not yet implemented.

Under repair or in fair to good repair, but no user identified; or under threat of vacancy with no obvious new user (applicable only to buildings capable of beneficial use).

Repair scheme in progress and (where applicable) end use or user identified; or functionally redundant buildings with new use agreed but not yet implemented.

NOTE Last year's priority category is shown in brackets (otherwise, New Entry is noted).

## ABBREVIATIONS

has an apsidal chancel and French Gothic treatment. It has a rich interior with excellent fittings and is a good example

of a mid-Victorian Catholic church. High level stonework is very poor, causing a hazard and the gutters and rain water

pipes are also in need of repair. The church has been awarded a Heritage Lottery Fund Grant for Places of Worship and works should commence in 2015/16.

Contact: Cristina Gardiner 0121 625 6850

- CA LB
- LPA
- Conservation Area Listed Building Local Planning Authority National Park NP RPG
- SM
- Registered Park and Garden Scheduled Monument
- UA Unitary Authority WHS World Heritage Site

HERITAGE AT RISK 2015 / WEST MIDLANDS / WOLVERHAMPTON, CITY OF / BROMSGROVE

SITE NAME:	Bushbury Hill		
DESIGNATION:	Conservation Area	NEW ENTRY ?:	Yes
CONDITION:	Very bad	TREND:	Improving
VULNERABILITY:	Medium	CONTACT:	Jon Beesley (LPA) 01902 555622
SITE NAME:	Cleveland Road		
DESIGNATION:	Conservation Area	NEW ENTRY?:	Yes
CONDITION:	Very bad	TREND:	Deteriorating significantly
VULNERABILITY:	Medium	CONTACT:	Jon Beesley (LPA) 01902 555622
SITE NAME:	Park		
DESIGNATION:	Conservation Area	NEW ENTRY ?:	Yes
CONDITION:	Poor	TREND:	Deteriorating
VULNERABILITY:	Medium	CONTACT:	Jon Beesley (LPA) 01902 555622
SITE NAME:	Springfield Brewery		
DESIGNATION:	Conservation Area	NEW ENTRY ?:	Yes
CONDITION:	Very bad	TREND:	Improving significantly
VULNERABILITY:	High	CONTACT:	Jon Beesley (LPA) 01902 555622
SITE NAME:	The Oaks (Merridale Road)		
DESIGNATION:	Conservation Area	NEW ENTRY ?:	Yes
CONDITION:	Very bad	TREND:	Deteriorating
VULNERABILITY:	High	CONTACT:	Jon Beesley (LPA) 01902 555622
SITE NAME:	Union Mill		
DESIGNATION:	Conservation Area	NEW ENTRY ?:	Yes
CONDITION:	Very bad	TREND:	Improving
VULNERABILITY:	Medium	CONTACT:	Jon Beesley (LPA) 01902 555622
SITE NAME:	Worcester Street		
DESIGNATION:	Conservation Area	NEW ENTRY ?:	Yes
CONDITION:	Very bad	TREND:	No significant change
ULNERABILITY:	Medium	CONTACT:	Jon Beesley (LPA) 01902 555622

## WORCESTERSHIRE

#### **BROMSGROVE**



SITE NAME:	Standing cross in St Leonards churchyard, Frankley
DESIGNATION:	Scheduled Monument, LB grade
CONDITION:	Poor
OCCUPANCY:	N/A
PRIORITY CATEGORY:	C (C)
OWNER TYPE:	Religious organisation
LIST ENTRY NUMBER:	1017255

A C15 churchyard cross of sandstone restored in 1915. It comprises a plinth of one octagonal stone step on which sits a single octagonal base stone with a rectangular section shaft topped by a cross head. The decorated shaft and cross head are heavily weathered, the cross head shows cracking to the underside and mossy growth on upper surfaces, there is a limited amount of delamination on the west face.

Contact: Imogen Sambrook 0121 625 6854

© Historic England

## PRIORITY CATEGORIES

- Immediate risk of further rapid deterioration or loss of fabric; no А
- solution agreed. Immediate risk of further rapid deterioration or loss of fabric; В solution agreed but not yet implemented.
- C Slow decay; no solution agreed.
- D Slow decay; solution agreed but F not yet implemented.

Е

use).

Under repair or in fair to good repair, but no user identified; or under threat of vacancy with no obvious new user (applicable only to buildings capable of beneficial

Repair scheme in progress and (where applicable) end use or user identified; or functionally redundant buildings with new use agreed but not yet implemented.

## NOTE Last year's priority category is shown in brackets (otherwise, New Entry is noted).

- CA LB
- LPA
- Conservation Area Listed Building Local Planning Authority National Park NP RPG
  - Registered Park and Garden Scheduled Monument
- SM
- UA Unitary Authority WHS World Heritage Site

#### HERITAGE AT RISK 2015 / WEST MIDLANDS / BROMSGROVE

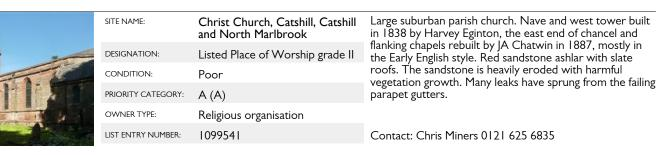
	SITE NAME:	Temple of Theseus, Hagley Hall, Hagley	Doric temple of 1758 designed by James 'Athenian' Stewart. It stands in the Grade I registered landscape park
	DESIGNATION:	Listed Building grade I, RPG grade I	800 metres north of the Hall. It is separated from the rest of the estate by the A456; this relatively isolated location has rendered it vulnerable to vandalism so security fencing
	CONDITION:	Poor	has been erected. Discussions continue with the owner on a strategy to secure the future of the building. A new visitor
	OCCUPANCY:	N/A	centre on the estate gained planning permission in 2014.
	PRIORITY CATEGORY:	C (C)	
	OWNER TYPE:	Private	
toric England	LIST ENTRY NUMBER:	1348599	Contact: Katriona Byrne 0121 625 6858



	SITE NAME:	Church of St Laurence, Bear Hill, Alvechurch	Large parish church. Mostly rebuilt 1860 to 1861 by W Butterfield retaining only a C15 tower which was re-
	DESIGNATION:	Listed Place of Worship grade II*, CA	modelled in 1676. Badly eroded or damp affected sandstone on the north side and at low level on the tower. Rainwater goods poor, especially on the tower.
	CONDITION:	Poor	
	PRIORITY CATEGORY:	C (C)	
	OWNER TYPE:	Religious organisation	
	LIST ENTRY NUMBER:	1100225	Contact: Chris Miners 0121 625 6835

© Historic England

© Histo



© Historic England

	SITE NAME:	Church of St Bartholomew, High House Lane, Tutnall and Cobley	Parish church; nave and west tower and spire with Baroque bell stage from 1777 by Francis Hiorn. The chancel was added in 1880. The sandstone ashlar is heavily eroded. The
	DESIGNATION:	Listed Place of Worship grade II*	downpipes are leaking and seriously degrading the stone behind.
	CONDITION:	Poor	
	PRIORITY CATEGORY:	C (C)	
r. Contractor	OWNER TYPE:	Religious organisation	
	LIST ENTRY NUMBER:	1100167	Contact: Chris Miners 0121 625 6835
Uistoris England			

© Historic England

SITE NAME:	Moated site 130 metres north east of Moorgreen Farm, Alvechurch			
DESIGNATION:	Scheduled Monument	1017527		
CONDITION:	Generally satisfactory but with significant localised problems	TREND:	Declining	
PRINCIPAL VULNERABILITY:	Scrub/tree growth	NEW ENTRY?:	No	
OWNER TYPE:	Private, multiple owners	CONTACT:	Imogen Sambrook 0121 625 6854	

## PRIORITY CATEGORIES

## Immediate risk of further rapid deterioration or loss of fabric; no А

D

Е

- solution agreed. Immediate risk of further rapid deterioration or loss of fabric; В solution agreed but not yet implemented.
- C Slow decay; no solution agreed.

Slow decay; solution agreed but F not yet implemented.

Under repair or in fair to good repair, but no user identified; or under threat of vacancy with no obvious new user (applicable only to buildings capable of beneficial use).

Repair scheme in progress and (where applicable) end use or user identified; or functionally redundant buildings with new use agreed but not yet implemented.

NOTE Last year's priority category is shown in brackets (otherwise, New Entry is noted).

- CA
- LB LPA
- Conservation Area Listed Building Local Planning Authority National Park NP RPG
- Registered Park and Garden Scheduled Monument SM
- UA Unitary Authority WHS World Heritage Site

## HERITAGE AT RISK 2015 / WEST MIDLANDS / BROMSGROVE / MALVERN HILLS

HERITAGE AT RISK 2015 / WEST I	MIDLAINDS / BROMISGR	OVE / MALVERIN HILLS			
SITE NAME:	Moated site at Blackgreves Farm, Wythall				
DESIGNATION:	Scheduled Monument, LB grade II		LIST ENTRY NUMBER:	1017804	
CONDITION:	Generally unsatisfactory with major localised problems		TREND:	Declining	
PRINCIPAL VULNERABILITY:	Plant growth		NEW ENTRY ?:	No	
OWNER TYPE:	Other not for pro	Other not for profit group		Imogen Sambrook 0121 625 6854	
	SITE NAME:	Hewell Grange, Tutnall and Cobley / Bentley Pauncefoot	Multi-phase landscape, including work influenced by Humphry Repton. Another major period of activity		
	DESIGNATION:	Registered Park and Garden grade II*, 15 LBs	war developmer on legibility of de	of C19 when current house built. Post- it by Prison Service has had a major impac sign. Management plan and partnership	
	CONDITION:	Extensive significant problems	with County Gardens Trust has led to renewed intere and care for designed landscape, including restoration		
THE PERMIT	VULNERABILITY:	High	bridge to island and the commissioning of a Statement	and the commissioning of a Statement of	
A The State	TREND:	Stable	Significance for t landscape.	he ruined mansion at the heart of the	
	NEW ENTRY ?:	No			
© Historic England	OWNER TYPE:	Mixed, multiple owners			
	LIST ENTRY NUMBER:	1000886	Contact: Kim Au	ston 0117 975 0696	

SITE NAME:	Bromsgrove Town Centre		
DESIGNATION:	Conservation Area, 53 LBs	NEW ENTRY?:	No
CONDITION:	Very bad	TREND:	Improving
VULNERABILITY:	Low	CONTACT:	Mary Worsfold (LPA) 01527 881329

## MALVERN HILLS

	SITE NAME:	Stone Farmhouse and attached Hop Kiln, Bromyard Road, Broadwas	An attractive C15 timber framed farmhouse which originated as a cruck framed hall house and was enlarged ir the C16 and C19; there is a late C19 brick hop kiln
	DESIGNATION:	Listed Building grade II*	attached on the rear gable. The building has a high quality medieval roof and attractive carved timberwork. The
	CONDITION:	Poor	condition of the hop kiln roof is very bad, the house roof is poor in places and the timber frame is missing from one
	OCCUPANCY:	Part occupied/part in use	gable and is in poor condition elsewhere.
	PRIORITY CATEGORY:	A (New entry)	
	OWNER TYPE:	Unknown	
	LIST ENTRY NUMBER:	1082977	Contact: Sarah Lewis 0121 625 6886



© Historic England

© Historic England

	SITE NAME:	Mythe Bridge (that part in Civil Parish of Bushley), Tewkesbury Road, Bushley	Road bridge over the River Severn. Built 1823-26 by Thomas Telford. Cast iron bridge of 6 segmental arched lattice beams, latticed roadway beam with latticed
	DESIGNATION:	Listed Building grade II*	ironwork filling the spandrels. Each abutment has inner and outer sandstone piers separated by 6 brick arched tunnel
	CONDITION:	Poor	vaults with cast iron colonettes. The ironwork of the balustrades is rusting at the connections. The sandstone
	OCCUPANCY:	N/A	piers, especially above the roadway level, are severely
	PRIORITY CATEGORY:	C (C)	fractured and eroded, and some are covered in excessive and harmful ivy growth. Also included in the South West
	OWNER TYPE:	Local authority	Heritage at Risk Register.
	LIST ENTRY NUMBER:	1238445	Contact: Ruth Garner 0117 975 0687

## PRIORITY CATEGORIES

- A Immediate risk of further rapid deterioration or loss of fabric; no
- Immediate risk of further rapid deterioration or loss of fabric; solution agreed but not yet В
- implemented. C Slow decay; no solution agreed.
- D Slow decay; solution agreed but F not yet implemented.
   E Under repair or in fair to good repair, but no user identified; or under threat of vacancy with no obvious new user (applicable only to buildings capable of beneficial use) use).

Repair scheme in progress and (where applicable) end use or user identified; or functionally redundant buildings with new use agreed but not yet implemented.

NOTE Last year's priority category is shown in brackets (otherwise, New Entry is noted).

- CA Conservation Area LB Listed Building LPA Local Planning Authon NP National Park RPG Registered Park and 0 SM Scheduled Monumen UA Unitary Authority WHS World Heritage Site

  - Conservation Area Listed Building Local Planning Authority National Park Registered Park and Garden Scheduled Monument

## HERITAGE AT RISK 2015 / WEST MIDLANDS / MALVERN HILLS

HERITAGE AT RISK 2015 / WEST N				
_ 1	SITE NAME:	Church of St Bartholomew, Bayton	Small rural parish church in an exposed hilltop location. Mainly C12 core of the nave and the chancel masonry. C15	
	DESIGNATION:	Listed Place of Worship grade II*, CA	nave roof. West tower added 1817. The roof tiling is at the end of its economic life and water ingress is beginning to take its toll on the internal plasterwork. Chronic damp	
	CONDITION:	Poor	problem at low level resulting in stone erosion and the	
	PRIORITY CATEGORY:	D (New entry)	wood block flooring is adversely affected. Considerable erosion of masonry around some windows and cement	
	OWNER TYPE:	Religious organisation	mortar pointing over lime is causing masonry erosion elsewhere. Heritage Lottery Fund grant awarded and is in	
AN UN MINISTER OF THE OWNER			the development stage.	
© Historic England			Contact: Chris Miners 0117 975 1308	
	SITE NAME:	Church of St Faith, Berrow	Rural parish church. West tower, nave with south aisle and	
1	DESIGNATION:	Listed Place of Worship grade II*	gabled north entrance porch, lower east chancel with C12 origins. Chancel C14, the south aisle, tower and porch	
	CONDITION:	Poor	C15. Mid-C19 restoration. Coursed sandstone rubble with ashlar dressings. Generally clay tile roofs except for	
1 Tell	PRIORITY CATEGORY:	D (C)	sandstone slates on the north nave and porch pitches. Cas	
	OWNER TYPE:	Religious organisation	iron rainwater goods. Cracking in walling, generally located to the south side of the church. Structural stitching is	
	LIST ENTRY NUMBER:	1098847	needed. Damp within the walling and floors causing interna	
			decay. A Heritage Lottery Fund repair grant has been awarded.	
© Historic England			Contact: Chris Miners 0121 625 6835	
5	SITE NAME:	Church of St Michael, Great Witley	Large parish church attached to Witley Court. Notable for one of the finest English baroque church interiors. The slate	
<b>.</b>	DESIGNATION:	Listed Place of Worship grade I, RPG grade II*	roof is failing with rusted fixings and slipped slates that imperil the painted interior below. A Heritage Lottery Fun- and Historic England Repair Grant for Places of Worship	
	CONDITION:	Poor	has been offered for repairs, the development has been completed and repairs will soon be underway.	
	PRIORITY CATEGORY:	B (A)	completed and repairs will soon be underway.	
	OWNER TYPE:	Religious organisation		
	LIST ENTRY NUMBER:	1082655	Contact: Chris Miners 0121 625 6835	
© Historic England Archive				
	SITE NAME:	Church of St Michael, Knighton on Teme	Small rural parish church. C12 nave and chancel. Nave extended to encompass a detached bell tower in early	
	SITE NAME: DESIGNATION:	Church of St Michael, Knighton on Teme Listed Place of Worship grade I		
		on Teme	extended to encompass a detached bell tower in early C13, chancel extended and re-modelled in 1880. Red sandstone rubble walls with some tufa tiled roofs. The bell turret and spire were clad in cedar shingles when it was	
	DESIGNATION:	on Teme Listed Place of Worship grade I	extended to encompass a detached bell tower in early C13, chancel extended and re-modelled in 1880. Red sandstone rubble walls with some tufa tiled roofs. The bell turret and spire were clad in cedar shingles when it was simplified in 1954. These have severely eroded and have been attacked by woodpeckers which have left many holes	
	designation: condition:	on Teme Listed Place of Worship grade I Poor	extended to encompass a detached bell tower in early C13, chancel extended and re-modelled in 1880. Red sandstone rubble walls with some tufa tiled roofs. The bell turret and spire were clad in cedar shingles when it was simplified in 1954. These have severely eroded and have been attacked by woodpeckers which have left many holes on all the faces. This has let in rainwater to rot the	
	DESIGNATION: CONDITION: PRIORITY CATEGORY:	on Teme Listed Place of Worship grade I Poor D (D)	extended to encompass a detached bell tower in early C13, chancel extended and re-modelled in 1880. Red sandstone rubble walls with some tufa tiled roofs. The bell turret and spire were clad in cedar shingles when it was simplified in 1954. These have severely eroded and have been attacked by woodpeckers which have left many holes	



SITE NAME:	Christ Church, Avenue Road, Barnards Green, Malvern	Large parish church built in 1875 by Barry & Sons in the Decorated style. Grey rock-faced sandstone walling with
DESIGNATION:	Listed Place of Worship grade II, CA	lofty west steeple. The fixings of both the tiles and the battens of the upper, steeper, roof pitches are failing. Falls of tiles are smashing the lower shallower slated pitches. A
CONDITION:	Poor	Heritage Lottery Fund Grant for Places of Worship for the repair works has been offered and the development phase
PRIORITY CATEGORY:	D (D)	has been completed.
OWNER TYPE:	Religious organisation	
LIST ENTRY NUMBER:	1391823	Contact: Chris Miners 0121 625 6835

© Historic England

## PRIORITY CATEGORIES

- Immediate risk of further rapid deterioration or loss of fabric; no А
- Immediate risk of further rapid deterioration or loss of fabric; solution agreed but not yet В implemented.
- C Slow decay; no solution agreed.

 D Slow decay; solution agreed but F not yet implemented.
 E Under repair or in fair to good repair, but no user identified; or under threat of vacancy with no obvious new user (applicable only to buildings capable of beneficial use) use).

Repair scheme in progress and (where applicable) end use or user identified; or functionally redundant buildings with new use agreed but not yet implemented.

NOTE Last year's priority category is shown in brackets (otherwise, New Entry is noted).

- CA Conservation Area LB Listed Building LPA Local Planning Authon NP National Park RPG Registered Park and 0 SM Scheduled Monumen UA Unitary Authority WHS World Heritage Site Conservation Area Listed Building Local Planning Authority National Park Registered Park and Garden Scheduled Monument

#### HERITAGE AT RISK 2015 / WEST MIDLANDS / MALVERN HILLS

	SITE NAME:	Holy Trinity Church, Worcester Road, Link Top, Malvern	Large suburban parish church. Built in 1851 by SW Daukes in the late C13 style. Malvern granite stone with stone tiles over the chancel and nave, slates elsewhere. The stone
		Listed Place of Worship grade II, CA	slates have failed on the nave and chancel. The chancel stone slates have just been renewed together with urgent repairs to the belfry. The nave re-slating remains to be
	CONDITION:	Poor	carried out. A Historic England and Heritage Lottery Fund Repair Grant for Places of Worship has been offered for
	PRIORITY CATEGORY:	F (D)	this work and the development stage has been completed.
	OWNER TYPE:	Religious organisation	Repairs are underway in 2015.
© Historic England	LIST ENTRY NUMBER:	1392674	Contact: Chris Miners 0121 625 6835
4	SITE NAME:	Church of St Andrew, Stanford with Orleton	Small parish church. Sandstone rubble C12 nave with south porch and buttressing from the C14 and brick chancel from
	DESIGNATION:	Listed Place of Worship grade II*	a 1718 rebuild. Tiled roofs and a boarded bellcote with pyramid slate roof over the nave. Structural work has been
	DESIGNATION: CONDITION:	Listed Place of Worship grade II* Very bad	a 1718 rebuild. Tiled roofs and a boarded bellcote with pyramid slate roof over the nave. Structural work has been carried out on the church with success at the west end but
ATA		1.5	a 1718 rebuild. Tiled roofs and a boarded bellcote with pyramid slate roof over the nave. Structural work has been
	CONDITION:	Very bad	a 1718 rebuild. Tiled roofs and a boarded bellcote with pyramid slate roof over the nave. Structural work has been carried out on the church with success at the west end but severe structural movement cracking is still evident at the

© Historic England

SITE NAME:			
SITE TO VIE.	Enclosure 110 yards (100 metres) north of St Ba	tholomew's Church,	Grimley
DESIGNATION:	Scheduled Monument	LIST ENTRY NUMBER:	1005296
CONDITION:	Unknown	TREND:	Unknown
PRINCIPAL VULNERABILITY:	Arable ploughing	NEW ENTRY?:	No
OWNER TYPE:	Religious organisation	CONTACT:	Imogen Sambrook 0121 625 6854
SITE NAME:	Enclosure west of Church Farm, Grimley		
DESIGNATION:	Scheduled Monument	LIST ENTRY NUMBER:	1005315
CONDITION:	Unknown	TREND:	Unknown
PRINCIPAL VULNERABILITY:	Arable ploughing	NEW ENTRY?:	No
OWNER TYPE:	Religious organisation	CONTACT:	Imogen Sambrook 0121 625 6854
SITE NAME:	Motte and bailey castle at Castle Green, Leigh		
DESIGNATION:	Scheduled Monument	LIST ENTRY NUMBER:	1018010
CONDITION:	Generally unsatisfactory with major localised problems	TREND:	Declining
	Determinantian in more defension and	NEW ENTRY ?:	
PRINCIPAL VULNERABILITY:	Deterioration - in need of management		Yes
	Private	CONTACT:	Yes Imogen Sambrook 0121 625 6854
PRINCIPAL VULNERABILITY: OWNER TYPE: SITE NAME:	-		
OWNER TYPE:	Private		
OWNER TYPE: SITE NAME: DESIGNATION:	Private Moated site at Earl's Court, Rushwick	CONTACT:	Imogen Sambrook 0121 625 6854
OWNER TYPE:	Private Moated site at Earl's Court, Rushwick Scheduled Monument Generally unsatisfactory with major localised	CONTACT: LIST ENTRY NUMBER:	Imogen Sambrook 0121 625 6854

## PRIORITY CATEGORIES

## Immediate risk of further rapid deterioration or loss of fabric; no А

- Immediate risk of further rapid deterioration or loss of fabric; solution agreed but not yet В implemented.
- C Slow decay; no solution agreed.

 D Slow decay; solution agreed but F not yet implemented.
 E Under repair or in fair to good repair, but no user identified; or under threat of vacancy with no obvious new user (applicable only to buildings capable of beneficial use) use).

Repair scheme in progress and (where applicable) end use or user identified; or functionally redundant buildings with new use agreed but not yet implemented.

NOTE Last year's priority category is shown in brackets (otherwise, New Entry is noted).

- CA Conservation Area LB Listed Building LPA Local Planning Authon NP National Park RPG Registered Park and 0 SM Scheduled Monumen UA Unitary Authority WHS World Heritage Site Conservation Area Listed Building Local Planning Authority National Park Registered Park and Garden Scheduled Monument

## HERITAGE AT RISK 2015 / WEST MIDLANDS / MALVERN HILLS / REDDITCH / WORCESTER

HERITAGE AT RISK 2015 / WEST N	MIDLANDS / MALVERN	HILLS / REDDITCH / WORCESTER	
	SITE NAME:	Witley Court, Great Witley / Hillhampton / Little Witley	Pre-eminent C19 landscape in multiple ownership. Parts of the registered park and garden are well cared for but there
	DESIGNATION: Registered Park and Gard grade II*, 18 LBs, SM		are concerns about intrusive development in the park, loss of parkland trees and a lack of a historically informed management plan for the greater area of the park.
	CONDITION:	Generally unsatisfactory with major localised problems	
	VULNERABILITY:	High	
	TREND:	Declining	
© Historic England	NEW ENTRY ?:	Yes	
	OWNER TYPE:	Mixed, multiple owners	
	LIST ENTRY NUMBER:	1000901	Contact: Kim Auston 0117 975 0696

SITE NAME:	Tenbury Wells, Tenbury		
DESIGNATION:	Conservation Area, 55 LBs, part in SM	NEW ENTRY?:	No
CONDITION:	Very bad	TREND:	Improving
VULNERABILITY:	Medium	CONTACT:	Nicky Wardroper (LPA) 01684 862326

## REDDITCH

SITE NAME:	Feckenham manorial moated site, Feckenham		
DESIGNATION:	Scheduled Monument	LIST ENTRY NUMBER:	1018361
CONDITION:	Generally satisfactory but with significant localised problems	TREND:	Declining
PRINCIPAL VULNERABILITY:	Visitor erosion - moderate	NEW ENTRY?:	No
OWNER TYPE:	Local authority	CONTACT:	Imogen Sambrook 0121 625 6854

City walls: section extending 130ft (40m) from the back of No 27 New Street to Windsor

Scheduled Monument, CA

Row

Poor

N/A

A (New entry)

Local authority

1005282

## WORCESTER



SITE NAME:

DESIGNATION:

CONDITION:

OCCUPANCY:

OWNER TYPE:

PRIORITY CATEGORY:

LIST ENTRY NUMBER:

© Historic England



SITE NAME:	Waiting Room, Shrub Hill Station, Worcester	This ornate waiting room, circa 1880, is of cast iron frame construction with infill panels of glazed ceramic tiles. A
DESIGNATION:	Listed Building grade II*	scheme for full restoration and re-use progressed well but has stalled. The structure is fenced off on the platform.
CONDITION:	Fair	Repairs need to be completed.
OCCUPANCY:	Vacant/not in use	
PRIORITY CATEGORY:	D (F)	
OWNER TYPE:	Utility	
LIST ENTRY NUMBER:	1390157	Contact: Cristina Gardiner 0121 625 6850

© Historic England

## PRIORITY CATEGORIES

- Immediate risk of further rapid deterioration or loss of fabric; no А
- solution agreed. Immediate risk of further rapid deterioration or loss of fabric; В solution agreed but not yet implemented.
- C Slow decay; no solution agreed.
- Slow decay; solution agreed but F not yet implemented.

D

Е

Under repair or in fair to good repair, but no user identified; or under threat of vacancy with no obvious new user (applicable only to buildings capable of beneficial use).

Repair scheme in progress and (where applicable) end use or user identified; or functionally redundant buildings with new use agreed but not yet implemented.

NOTE Last year's priority category is shown in brackets (otherwise, New Entry is noted).

## ABBREVIATIONS

Medieval city walls in multiple ownership, which results in

completed. Sections of the wall have been repaired with

Contact: Imogen Sambrook 0121 625 6854

Historic England grant aid.

the lack of a co-ordinated approach. A variety of repair and maintenance has taken place in the past. A Conservation Management Plan for the medieval defences has been

- CA
- LB LPA
- Conservation Area Listed Building Local Planning Authority National Park NP RPG
  - Registered Park and Garden Scheduled Monument
- SM
- UA Unitary Authority WHS World Heritage Site

#### HERITAGE AT RISK 2015 / WEST MIDLANDS / WORCESTER / WYCHAVON

SITE NAME:

DESIGNATION:

CONDITION:

OCCUPANCY:

PRIORITY CATEGORY:

SITE NAME:	Moated monastic grange and fishpond complex at Middle Battenhall Farm, 450 metres north of Upper Battenhall Farm, St. Peter the Great County				
DESIGNATION:	Scheduled Monument	LIST ENTRY NUMBER:	1017310		
CONDITION:	Generally satisfactory but with minor localised problems	TREND:	Stable		
PRINCIPAL VULNERABILITY:	Development requiring planning permission	NEW ENTRY?:	No		
OWNER TYPE:	Private	CONTACT:	Imogen Sambrook 0121 625 6854		
SITE NAME:	Lowesmoor, Worcester				
DESIGNATION:	Conservation Area, 15 LBs	NEW ENTRY?:	No		
CONDITION:	Very bad	TREND:	Improving		

Eckington Bridge, Birlingham /

Scheduled Monument and Listed

Defford / Eckington

Building grade II\*

Poor

N/A

D (C)

## WYCHAVON



© Historic England



	OWNER TYPE:	Local authority	
	LIST ENTRY NUMBER:	1005264 and 1116724	Contact: Neil Rimmington 0121 625 6856
	SITE NAME:	31 High Street, Droitwich Spa	The solar wing of a C14 timber framed town house. The
	DESIGNATION:	Listed Building grade II*, SM, CA	front range is rendered but incorporates exceptional timber work in the roof and ceiling structures. C17
	CONDITION:	Very bad	extensions to the rear are in very bad condition with structural failure to the timber frame and walls. Failed
1	OCCUPANCY:	Part occupied/part in use	rainwater goods and a roof in poor condition are letting
*	PRIORITY CATEGORY:	C (C)	water into the structure and rotting the frame. The buildin is only partly occupied. A Historic England repair grant is
	OWNER TYPE:	Private	being applied for.
7	LIST ENTRY NUMBER:	1296659	Contact: Chris Miners 0117 975 1308

Fine example of early C16 bridge of six arches built in

by traffic lights. The bridge has suffered from frequent

deck of bridge to reduce impact. A further scheme of

traffic collisions and chemical erosion from roadsalt

penetration of structure. The Local Authority has undertaken stonework repairs and waterproofed concrete

repair has been agreed for 2016.

sandstone. It is a narrow single track road bridge controlled

© Historic England



D

Е

SITE NAME:	Abbot Chyryton wall, Boat Lane, Evesham	Part of the outer precinct wall of Evesham Abbey, built by abbot William de Chyryton 1317-44, which originally
DESIGNATION:	Scheduled Monument and Listed Building grade II	extended from river to abbey. Previous grant aided consolidation has partially failed due to vandalism. Some parts of wall still in very bad condition, and wall footings ar diminishing. Discussions are ongoing to agree a long term solution.
CONDITION:	Very bad	
OCCUPANCY:	N/A	
PRIORITY CATEGORY:	A (A)	
OWNER TYPE:	Private	
LIST ENTRY NUMBER:	1005501 and 1350435	Contact: Neil Rimmington 0121 625 6856

© Historic England

## PRIORITY CATEGORIES

- Immediate risk of further rapid deterioration or loss of fabric; no А
- solution agreed. Immediate risk of further rapid deterioration or loss of fabric; В solution agreed but not yet implemented.
- C Slow decay; no solution agreed.

Slow decay; solution agreed but F not yet implemented.

Under repair or in fair to good repair, but no user identified; or under threat of vacancy with no obvious new user (applicable only to buildings capable of beneficial use)

Repair scheme in progress and (where applicable) end use or user identified; or functionally redundant buildings with new use agreed but not yet implemented.

NOTE Last year's priority category is shown in brackets (otherwise, New Entry is noted).

## ABBREVIATIONS

WHS

- CA
- LB I PA
- Conservation Area Listed Building Local Planning Authority National Park NP
- RPG
  - Registered Park and Garden Scheduled Monument
- SM ŬA
  - Unitary Authority World Heritage Site

## HERITAGE AT RISK 2015 / WEST MIDLANDS / WYCHAVON

the second second				
	SITE NAME:	Abbot Reginalds Wall, Evesham Abbey, Evesham	Abbot Reginalds wall forms part of the main ecclesiastical complex of Evesham Abbey, fragments of which still	
	DESIGNATION:	Scheduled Monument and Listed Buildings - I grade I; I grade II*, CA	survive. The rebuilding of the collapsed section and repairs to adjoining wall have been completed with grant aid. Sections of wall are still in poor condition and in need of ar overall repair strategy.	
Carl State of Carl	CONDITION:	Poor		
	OCCUPANCY:	N/A		
L	PRIORITY CATEGORY:	C (C)		
© Historic England	OWNER TYPE:	Private, multiple owners		
	LIST ENTRY NUMBER:	1005298 and 1081349; 1081350	Contact: Imogen Sambrook 0121 625 6854	
hadred	SITE NAME:	The Bell Tower, Market Place, Evesham	Late medieval detached bell tower, formerly part of Evesham Abbey. It is a beautiful example of late Gothic	
	DESIGNATION:	Listed Building grade I, CA	carved ornamentation and has become the icon for Evesham. Although looking superficially sound, all faces and	
	CONDITION:	Poor	elements need carefully conservation and repair. Recent falls of stone triggered detailed surveys which revealed	
State The state	OCCUPANCY:	Part occupied/part in use	dangerous levels of decay of the limestone, with much loss	
	PRIORITY CATEGORY:	F (C)	of historic features. A Heritage Lottery Fund grant for repairs has been accepted and repairs are underway, with	
	OWNER TYPE:	Religious organisation	completion in December 2015.	
© Historic England	LIST ENTRY NUMBER:	1081353	Contact: Chris Miners 0121 625 6835	
AL	SITE NAME:	West porch of Bengeworth Old Church, Church Street, Bengeworth, Evesham	The old church of St Peter was pulled down in 1870, leaving the remains of the porch that stood under the west tower. It is constructed of rubble masonry, which has beer	
	DESIGNATION:	Scheduled Monument and Listed Building grade II, CA	pointed with cement in the past and is now cracking. Is include missing roof tiles, salt erosion causing stone da by road and structural cracking on south east corner.	
8 Diala	CONDITION:	Poor	roof structure is also at risk. The Town Council has	
	CONDITION: OCCUPANCY:		roof structure is also at risk. The Town Council has removed the damaging ivy previously covering the south elevation. Historic England is seeking to help the Council	
		Poor	roof structure is also at risk. The Town Council has removed the damaging ivy previously covering the south	
© Historic England	OCCUPANCY:	Poor N/A	roof structure is also at risk. The Town Council has removed the damaging ivy previously covering the south elevation. Historic England is seeking to help the Council	
© Historic England	OCCUPANCY: PRIORITY CATEGORY:	Poor N/A C (C)	roof structure is also at risk. The Town Council has removed the damaging ivy previously covering the south elevation. Historic England is seeking to help the Council	
© Historic England	OCCUPANCY: PRIORITY CATEGORY: OWNER TYPE:	Poor N/A C (C) Religious organisation	roof structure is also at risk. The Town Council has removed the damaging ivy previously covering the south elevation. Historic England is seeking to help the Council with an offer of grant aid for the repairs. Contact: Imogen Sambrook 0121 625 6854 Tiny church in the old rectory garden with three-bay	
© Historic England	OCCUPANCY: PRIORITY CATEGORY: OWNER TYPE: LIST ENTRY NUMBER:	Poor N/A C (C) Religious organisation 1005299 and 1095958	roof structure is also at risk. The Town Council has removed the damaging ivy previously covering the south elevation. Historic England is seeking to help the Council with an offer of grant aid for the repairs. Contact: Imogen Sambrook 0121 625 6854	
© Historic England	OCCUPANCY: PRIORITY CATEGORY: OWNER TYPE: LIST ENTRY NUMBER: SITE NAME:	Poor N/A C (C) Religious organisation 1005299 and 1095958 Church of St James, Bredicot	roof structure is also at risk. The Town Council has removed the damaging ivy previously covering the south elevation. Historic England is seeking to help the Council with an offer of grant aid for the repairs. Contact: Imogen Sambrook 0121 625 6854 Tiny church in the old rectory garden with three-bay nave/chancel, south porch and bellcote. Walls are rubble with ashlar dressings and tiled roof. Restored in 1843 by Perkins. The sandstone of the window masonry is heavily	
Istoric England	OCCUPANCY: PRIORITY CATEGORY: OWNER TYPE: LIST ENTRY NUMBER: SITE NAME: DESIGNATION:	Poor N/A C (C) Religious organisation 1005299 and 1095958 Church of St James, Bredicot Listed Place of Worship grade II	roof structure is also at risk. The Town Council has removed the damaging ivy previously covering the south elevation. Historic England is seeking to help the Council with an offer of grant aid for the repairs. Contact: Imogen Sambrook 0121 625 6854 Tiny church in the old rectory garden with three-bay nave/chancel, south porch and bellcote. Walls are rubble with ashlar dressings and tiled roof. Restored in 1843 by	
Istoric England	OCCUPANCY: PRIORITY CATEGORY: OWNER TYPE: LIST ENTRY NUMBER: SITE NAME: DESIGNATION: CONDITION:	Poor N/A C (C) Religious organisation 1005299 and 1095958 Church of St James, Bredicot Listed Place of Worship grade II Poor	roof structure is also at risk. The Town Council has removed the damaging ivy previously covering the south elevation. Historic England is seeking to help the Council with an offer of grant aid for the repairs. Contact: Imogen Sambrook 0121 625 6854 Tiny church in the old rectory garden with three-bay nave/chancel, south porch and bellcote. Walls are rubble with ashlar dressings and tiled roof. Restored in 1843 by Perkins. The sandstone of the window masonry is heavily	
Iteration is a second secon	OCCUPANCY: PRIORITY CATEGORY: OWNER TYPE: LIST ENTRY NUMBER: SITE NAME: DESIGNATION: CONDITION: PRIORITY CATEGORY:	Poor N/A C (C) Religious organisation 1005299 and 1095958 Church of St James, Bredicot Listed Place of Worship grade II Poor A (A)	roof structure is also at risk. The Town Council has removed the damaging ivy previously covering the south elevation. Historic England is seeking to help the Council with an offer of grant aid for the repairs. Contact: Imogen Sambrook 0121 625 6854 Tiny church in the old rectory garden with three-bay nave/chancel, south porch and bellcote. Walls are rubble with ashlar dressings and tiled roof. Restored in 1843 by Perkins. The sandstone of the window masonry is heavily	



	SITE NAME:	Church of St John the Baptist, Church Walk, Crowle	The original medieval church was demolished and rebuilt in the 1880s to designs by Frederick Preedy in the Decorated
	DESIGNATION:	Listed Place of Worship grade II*, CA	style with a tall west tower. The church is constructed from lias limestone rubble with ashlar dressings under a plain clay tile roof with decorative ridges. The roof and
	CONDITION:	Poor	rainwater goods are in poor condition and minor repairs are required to the stonework. An Historic England and
	PRIORITY CATEGORY:	D (D)	Heritage Lottery Fund Repair Grant for Places of Worship
	OWNER TYPE:	Religious organisation	was offered in February 2013 but no work has resulted.
	LIST ENTRY NUMBER:	1081275	Contact: Chris Miners 0117 975 1308

© Historic England

## PRIORITY CATEGORIES

- Immediate risk of further rapid deterioration or loss of fabric; no А
- B Immediate risk of further rapid deterioration or loss of fabric; solution agreed.
   C Slow decay; no solution agreed.

- D Slow decay; solution agreed but F not yet implemented.
   E Under repair or in fair to good repair, but no user lidentified; or under threat of vacancy with no obvious new user (applicable only to buildings capable of beneficial use) use).

Repair scheme in progress and (where applicable) end use or user identified; or functionally redundant buildings with new use agreed but not yet implemented.

# NOTE Last year's priority category is shown in brackets (otherwise, New Entry is noted).

- CA Conservation Area LB Listed Building LPA Local Planning Authon NP National Park RPG Registered Park and 0 SM Scheduled Monumen UA Unitary Authority WHS World Heritage Site
  - Conservation Area Listed Building Local Planning Authority National Park Registered Park and Garden Scheduled Monument

#### HERITAGE AT RISK 2015 / WEST MIDLANDS / WYCHAVON

-	SITE NAME:	Church of St Andrew, St Andrew's Street, Droitwich Spa	Large parish church in the centre of Droitwich. Sandstone ashlar with roofs of mixed materials. Nave and chancel
MATH	DESIGNATION:	Listed Place of Worship grade I, CA	flanked by tall aisles, with a truncated integral north tower set in the north range. A parish centre is attached on the south side. Tiled roof and the rainwater system of the
	CONDITION:	Poor	north east chapel are leaking, causing decay in the C15 ceiling below. Other roofs and high level walls were
	PRIORITY CATEGORY:	C (C)	repaired with Historic England grant aid 10 years ago.
	OWNER TYPE:	Religious organisation	
0	LIST ENTRY NUMBER:	1167974	Contact: Chris Miners 0121 625 6835
oric England			

© Histo



SITE NAME:	Church of St Peter, Flyford Flavell	Small parish church. The nave, chancel and north transept are mostly from the rebuild by Hopkins in 1883
DESIGNATION:	Listed Place of Worship grade II	incorporating older materials, but the west tower is CI5. There is structural movement on the west face of the
CONDITION:	Poor	tower, and excessive vegetation growth on all parts of the church. A Listed Places of Worship Roof Repair Fund grant
PRIORITY CATEGORY	= D (C)	was awarded in March 2015.
OWNER TYPE:	Religious organisation	
LIST ENTRY NUMBER:	1039144	Contact: Chris Miners 0121 625 6835

© Historic England

1. T. A-	SITE NAME:	Church of St John the Baptist, Grafton Flyford	Medieval church dating from the C13 to C14 with Perpendicular window tracery. It was restored in 1875 by
A local	DESIGNATION:	Listed Place of Worship grade II*	Hopkins. There are patches of weathered stonework on the tower and chancel as well as vegetation and moss
	CONDITION:	Poor	growth on the tower, nave, vestry and chancel. Leaking guttering on the vestry has resulted in the saturation of
T. Halles	PRIORITY CATEGORY:	A (A)	surrounding stonework and there are some structural
ALC: NO	OWNER TYPE:	Religious organisation	cracks in the east elevation of the vestry.
-	LIST ENTRY NUMBER:	374 36	Contact: Chris Miners 0121 625 6835

© Historic England

	SITE NAME:	Church of St James, Hartlebury	Large parish church. Mostly rebuilt by Rickman who rebuilt
	DESIGNATION:	Listed Place of Worship grade II*, CA	the chancel and its chapels in 1825 and the nave and aisles in 1837 retaining the C16 tower. Sandstone ashlar and roofs of mixed materials. Leaks in the nave roof have
No. 14	CONDITION:	Poor	caused a section of decorative ribbed vaulted plasterwor to fall. Repairs now underway in 2015.
	PRIORITY CATEGORY:	B (A)	
	OWNER TYPE:	Religious organisation	
	LIST ENTRY NUMBER:	1288150	Contact: Chris Miners 0121 625 6835

© Historic England

SITE NAME:	Church of St Peter, Hinton on the Green	Small parish church. CI2 nave, CI5 west tower and nave battlements, chancel and porch CI9. Lias coursed rubble
DESIGNATION:	Listed Place of Worship grade II*	with ashlar dressings and tiled roofs. Tower has structural cracking and past falls of ashlar. A Listed Places of Worship
	Roof Repair Fund grant was awarded in 2015.	
PRIORITY CATEGORY:	B (A)	
OWNER TYPE:	Religious organisation	
LIST ENTRY NUMBER:	1215987	Contact: Chris Miners 0121 625 6835

© Historic England

## PRIORITY CATEGORIES

## Immediate risk of further rapid deterioration or loss of fabric; no А

- Immediate risk of further rapid deterioration or loss of fabric; solution agreed but not yet В implemented.
- C Slow decay; no solution agreed.
- D Slow decay; solution agreed but F not yet implemented.
   E Under repair or in fair to good repair, but no user identified; or under threat of vacancy with no obvious new user (applicable only to buildings capable of beneficial use) use).

Repair scheme in progress and (where applicable) end use or user identified; or functionally redundant buildings with new use agreed but not yet implemented.

NOTE Last year's priority category is shown in brackets (otherwise, New Entry is noted).

- CA Conservation Area LB Listed Building LPA Local Planning Authon NP National Park RPG Registered Park and 0 SM Scheduled Monumen UA Unitary Authority WHS World Heritage Site
  - Conservation Area Listed Building Local Planning Authority National Park Registered Park and Garden Scheduled Monument

#### HERITAGE AT RISK 2015 / WEST MIDLANDS / WYCHAVON

1	SITE NAME:	Abbey Church of Holy Cross, Church Walk, Pershore	Large urban parish church and former Benedictine Abbey with classic cruciform abbey church plan from the C12 and
	DESIGNATION:	Listed Place of Worship grade I, CA	C13, but now without the nave and north transept. Restored by GG Scott 1864. Walling is mostly limestone ashlar from C13, the high Lierne vaulting from the late C13.
	CONDITION:	Poor	Roofs are now tiles except for the stone slates on the hipped apse roof. Water ingress into the north east
	PRIORITY CATEGORY:	D (D)	transept valley has decayed the supporting timber structure
	OWNER TYPE:	Religious organisation	and the stonework below. A Heritage Lottery Fund Grant for Places of Worship has been awarded.
	LIST ENTRY NUMBER:	1387027	Contact: Chris Miners 0121 625 6835
Historic England			

©Н

	SITE NAME:	Church of St Michael, Main Street, South Littleton	Small parish church. Circa 1200 nave, C14 chancel and north transept, and C15 west tower and south porch.
	DESIGNATION:	Listed Place of Worship grade II*, CA	Roofs, porch and chancel severely restored by Preedy in 1883. Lias coursed rubble with limestone ashlar dressings and clay tiled roof. The stonework is failing on the north
	CONDITION:	Poor	side together with excessive vegetation growth and rainwater goods that need urgent renewal.
TEL CAR	PRIORITY CATEGORY:	A (A)	Tainwater goods that need digent renewal.
	OWNER TYPE:	Religious organisation	
	LIST ENTRY NUMBER:	1081303	Contact: Chris Miners 0121 625 6835

© Historic England

SITE NAME:	Settlement site NNE of Fernhill Farm, Charlton		
DESIGNATION:	Scheduled Monument	LIST ENTRY NUMBER:	1005287
CONDITION:	Generally unsatisfactory with major localised problems	TREND:	Unknown
PRINCIPAL VULNERABILITY:	Arable ploughing	NEW ENTRY?:	No
OWNER TYPE:	Private	CONTACT:	Imogen Sambrook 0121 625 6854
SITE NAME:	Enclosures north east of Fernhill Farm, Charlton /	Cropthorne	
DESIGNATION:	Scheduled Monument	LIST ENTRY NUMBER:	1005286
CONDITION:	Unknown	TREND:	Unknown
PRINCIPAL VULNERABILITY:	Arable ploughing	NEW ENTRY?:	No
OWNER TYPE:	Private	CONTACT:	Imogen Sambrook 0121 625 6854
SITE NAME:	Roman settlement at Bays Meadow, Droitwich Spa	l	
DESIGNATION:	Scheduled Monument	LIST ENTRY NUMBER:	1020620
CONDITION:	Generally satisfactory but with minor localised problems	TREND:	Declining
PRINCIPAL VULNERABILITY:	Scrub/tree growth	NEW ENTRY?:	No
OWNER TYPE:	Private, multiple owners	CONTACT:	Imogen Sambrook 0121 625 6854
SITE NAME:	Evesham Abbey (remains of), Evesham		
DESIGNATION:	Scheduled Monument, 4 LBs, CA	LIST ENTRY NUMBER:	1005297
CONDITION:	Generally unsatisfactory with major localised problems	TREND:	Declining
PRINCIPAL VULNERABILITY:	Deterioration - in need of management	NEW ENTRY?:	No
OWNER TYPE:	Local authority	CONTACT:	Neil Rimmington 0121 625 6856
SITE NAME:	Settlement site north of Spring Hill, Fladbury		
DESIGNATION:	Scheduled Monument	LIST ENTRY NUMBER:	1005352
CONDITION:	Unknown	TREND:	Unknown
		NEW ENTRY?:	No
PRINCIPAL VULNERABILITY:	Arable ploughing	INEVV EINTRT:	INO

## PRIORITY CATEGORIES

Immediate risk of further rapid deterioration or loss of fabric; no А

Immediate risk of further rapid deterioration or loss of fabric; solution agreed but not yet В

implemented. C Slow decay; no solution agreed.

D Slow decay; solution agreed but F not yet implemented.
 E Under repair or in fair to good repair, but no user lidentified; or under threat of vacancy with no obvious new user (applicable only to buildings capable of beneficial use)

use).

Repair scheme in progress and (where applicable) end use or user identified; or functionally redundant buildings with new use agreed but not yet implemented.

NOTE Last year's priority category is shown in brackets (otherwise, New Entry is noted).

## ABBREVIATIONS

CA Conservation Area LB Listed Building LPA Local Planning Authon NP National Park RPG Registered Park and 0 SM Scheduled Monumen UA Unitary Authority WHS World Heritage Site

- Conservation Area Listed Building Local Planning Authority National Park Registered Park and Garden Scheduled Monument

#### HERITAGE AT RISK 2015 / WEST MIDLANDS / WYCHAVON / WYRE FOREST

SITE NAME:	Moated site 120 metres south east of Huntingdrop Farm, Hanbury				
DESIGNATION:	Scheduled Monument		LIST ENTRY NUMBER:	1017311	
CONDITION:	Extensive significant problems		TREND:	Declining	
PRINCIPAL VULNERABILITY:	Deterioration - in need of management		NEW ENTRY?:	No	
OWNER TYPE:	Private		CONTACT:	Imogen Sambrook 0121 625 6854	
SITE NAME:	Motte castle, moated site, and medieval agricultural remains at Crookbarrow Farm, Whittington				
DESIGNATION:	Scheduled Monument, LB grade II		LIST ENTRY NUMBER:	1014900	
CONDITION:	Generally unsatisfactory with major localised problems		TREND:	Declining	
PRINCIPAL VULNERABILITY:	Scrub/tree growth		NEW ENTRY?:	Yes	
OWNER TYPE:	Private		CONTACT:	Imogen Sambrook 0121 625 6854	
SITE NAME:	Double ditched enclosure north east of Wick village, Wick				
DESIGNATION:	Scheduled Monument		LIST ENTRY NUMBER:	1005310	
CONDITION:	Unknown		TREND:	Unknown	
PRINCIPAL VULNERABILITY:	Arable ploughing		NEW ENTRY?:	No	
OWNER TYPE:	Private		CONTACT:	Imogen Sambrook 0121 625 6854	
© Historic England	SITE NAME:	Westwood Park, Westwood / Hampton Lovett	Gardens and pleasure grounds mostly late C19 and early C20. Vast majority of park in intensive cultivation, denuc of parkland trees. Some post-war development in vicinit of main house. Residential development and expansion of business park affect setting, particularly to north and eas		
	DESIGNATION:	Registered Park and Garden grade II, 11 LBs			
	CONDITION:	Generally unsatisfactory with major localised problems			
	VULNERABILITY:	High			
	TREND:	Stable			
	NEW ENTRY?:	No			
	OWNER TYPE:	Mixed, multiple owners			

## WYRE FOREST

© Historic England



SITE NAME:	Baches Forge, Churchill Lane, Churchill, Churchill and Blakedown	Early C19 hand forge building, comprising two brick structures which form part of a water powered spade and shovel mill. The machinery is still in working order and is looked after by owners and a small local trust. The buildings are now stable but an overall management plan addressing the condition of the monument and surviving plant is required.		
designation:	Scheduled Monument and Listed Buildings - 3 grade II			
CONDITION:	Poor			
OCCUPANCY:	N/A			
PRIORITY CATEGORY:	C (D)			
OWNER TYPE:	Private, multiple owners			
LIST ENTRY NUMBER:	1005274 and 1348320; 1100650; 1100651	Contact: Neil Rimmington 0121 625 6856		

## PRIORITY CATEGORIES

## Immediate risk of further rapid deterioration or loss of fabric; no А

- solution agreed. Immediate risk of further rapid deterioration or loss of fabric; solution agreed but not yet В implemented.
- C Slow decay; no solution agreed.

LIST ENTRY NUMBER:

1000899

 D Slow decay; solution agreed but F not yet implemented.
 E Under repair or in fair to good repair, but no user identified; or under threat of vacancy with no obvious new user (applicable only to buildings capable of beneficial use) use).

Repair scheme in progress and (where applicable) end use or user identified; or functionally redundant buildings with new use agreed but not yet implemented.

# NOTE Last year's priority category is shown in brackets (otherwise, New Entry is noted).

Contact: Kim Auston 0117 975 0696

- CA LB LPA NP RPG SM
- Conservation Area Listed Building Local Planning Authority National Park Registered Park and Garden Scheduled Monument
- UA Unitary Authority WHS World Heritage Site

#### HERITAGE AT RISK 2015 / WEST MIDLANDS / WYRE FOREST

	SITE NAME:	Ribbesford House, Ribbesford	Mid C16 country house with late C17 and early C19 alterations. The building is largely unoccupied and has bee	
	DESIGNATION:	Listed Building grade II*	alterations. The building is largely unoccupied and has been neglected for many years with significant areas open to the elements. Urgent works are required in order to prevent	
	CONDITION:	Very bad	elements. Urgent works are required in order to prevent further deterioration	
	OCCUPANCY:	Part occupied/part in use		
	PRIORITY CATEGORY:	C (C)		
	OWNER TYPE:	Private		
	LIST ENTRY NUMBER:	1329928	Contact: Cristina Gardiner 0121 625 6850	

© Historic England Archive

SITE NAME:	Gilgal, Stourport-on-Severn, East of Stourport Town Centre			
DESIGNATION:	Conservation Area	NEW ENTRY?:	No	
CONDITION:	Very bad	TREND:	Deteriorating significantly	
VULNERABILITY:	Medium	CONTACT:	Peter Bassett (LPA) 01562 732928	

## PRIORITY CATEGORIES

Immediate risk of further rapid deterioration or loss of fabric; no А

- Immediate risk of further rapid deterioration or loss of fabric; solution agreed but not yet В
- implemented. C Slow decay; no solution agreed.

 D Slow decay; solution agreed but F not yet implemented.
 E Under repair or in fair to good repair, but no user identified; or under threat of vacancy with no obvious new user (applicable only to buildings capable of beneficial use) use).

Repair scheme in progress and (where applicable) end use or user identified; or functionally redundant buildings with new use agreed but not yet implemented.

NOTE Last year's priority category is shown in brackets (otherwise, New Entry is noted).

- CA Conservation Area LB Listed Building LPA Local Planning Authon NP National Park RPG Registered Park and 0 SM Scheduled Monumen UA Unitary Authority WHS World Heritage Site Conservation Area Listed Building Local Planning Authority National Park Registered Park and Garden Scheduled Monument

This document is one in a series of publications produced as part of Historic England's national **Heritage at Risk** programme. More information about **Heritage at Risk** and other titles in the series can be found at **HistoricEngland.org.uk/har** 

Heritage at Risk Published October 2015 1 Waterhouse Square 138–142 Holborn London EC1N 2ST © Copyright Historic England 2015 Product code: 52016



West Midlands Register 2015