Heritage at **Risk**



East Midlands Register 2015

Contents

Heritage at Risk Ш **The Register** VII Content and criteria VII Criteria for inclusion on the Register IX XI Reducing the risks XIV Key statistics XV Publications and guidance XVII Key to the entries XIX Entries on the Register by local planning authority Derby, City of (UA) I 2 Derbyshire 2 Amber Valley Bolsover 4 5 Chesterfield 6 **Derbyshire Dales** Erewash 7 High Peak 8 North East Derbyshire 9 Peak District (NP) 10 South Derbyshire Leicester, City of (UA) 14 Leicestershire 16 Blaby 16 Charnwood 17 Harborough 19 Hinckley and Bosworth 20 Melton 21 North West Leicestershire 22 23 Lincolnshire 23 Boston East Lindsey 25 32 Lincoln 34 North Kesteven South Holland 36 South Kesteven 39 43 West Lindsey 49 Northamptonshire Daventry 49 East Northamptonshire 52 54 Kettering Northampton 54 South Northamptonshire 55 Wellingborough 56

Nottingham, City of (UA)	57
Nottinghamshire	59
Ashfield	59
Bassetlaw	60
Broxtowe	63
Gedling	64
Mansfield	65
Newark and Sherwood	66
Rushcliffe	69
Rutland (UA)	70

Heritage at Risk



East Midlands Summary 2015



here are 402 entries on the East Midlands 2015 Heritage at Risk Register, making up 7.3% of the national total of 5,478 entries. The Register provides an annual snapshot of historic sites known to be at risk from neglect, decay or inappropriate development. For the first time, we've compared all sites on the Heritage at Risk Register – from houses to hillforts – to help us better understand which types of sites are most commonly at risk. There are things that make each region special and once lost will mean a sense of our region's character is lost too. Our local HAR team, led by Ben Robinson, continues to work with owners, funders and other stakeholders to find the right solutions for sites on the Register.

Anthony Streeten Planning Director, East Midlands



Last year I reported that many places of worship had been added to the Register as a result of our extensive condition survey. Others have entered the Register for the first time this year. Nevertheless, we are greatly encouraged that our commitment

to Diocesan Historic Church Support Officer posts and our work with the Heritage Lottery Fund is leading to repair projects. Fourteen churches that were on the 2014 Register are no longer at risk.

We also work in partnership to address threats to historic places. The Conservation Areas Survey is an important component of this work, helping to identify emerging problems and priority areas. Following highly successful grant-aided projects in Derby we are now providing grants for conservation areas at risk in Boston, Grantham and Sleaford.

We have fewer scheduled monuments at risk in the East Midlands than the national average. However, the poor condition of many 'barrows' (burial mounds) illustrates typical threats facing other rural archaeological monuments. Most retain priceless information about people and places without written histories. Having survived for millennia it is distressing that they are so vulnerable today.

There are solutions. Our work to better understand the effects of ploughing and to encourage good management

has paid dividends. Engagement with Natural England's stewardship schemes is proving particularly important. Similar focus can be brought to bear on other rural site types.

Park and garden buildings, so essential to our finest designed landscapes, are notably threatened in the East Midlands. The issues associated with neglected and at risk ornamental garden buildings, though worrying, are often relatively easy to understand.

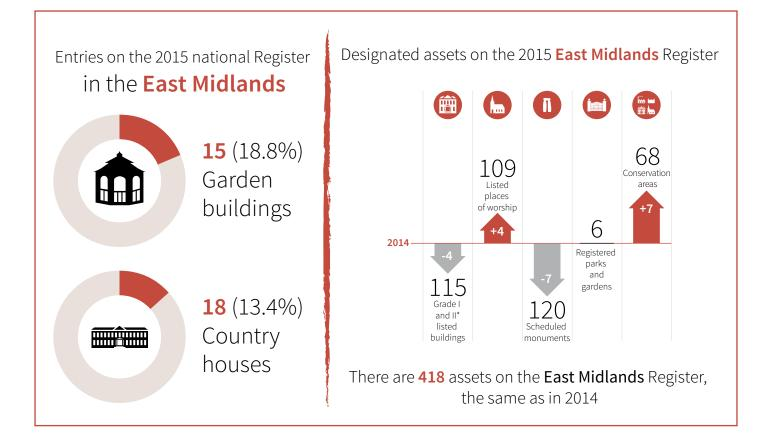
The problems facing some of the region's country houses, historic homes and industrial buildings are often very much more complex. Too many buildings that should be capable of regeneration remain long term entries on the Register. Thankfully there are success stories. Great progress has been made at places such as Stydd Hall and Cromford Mill this year.

Historic England is often uniquely placed to assist with technical advice and grants for repairs, particularly when this will facilitate larger projects, providing leverage to attract substantial investment from others. Solutions, however, depend on the total commitment of owners.

Sadly, a few owners are reluctant to accept responsibility for the condition of their buildings. In these cases, Historic England can assist local planning authorities in exercising their statutory powers to prompt action. The East Midlands team will be supporting both 'carrot' and 'stick' approaches to tackle heritage at risk over the next year.

Ben Robinson Principal Adviser, Heritage at Risk

Cover image: The Averys took on **Stydd Hall**, a Grade II* listed building in Derbyshire, knowing that it was a building at risk. In fact, it had entered the very first national Buildings at Risk Register in 1998 and had remained an apparently immovable entry since then. But thanks to its new owners and grant support from Historic England a programme of repairs is now nearing completion and Stydd Hall is enjoying a new lease of life.



Stydd Hall Yeaveley, Derbyshire



Background and history

The 17th century Stydd Hall was built on the ruins of a medieval Knights Hospitaller preceptory. Preceptories were the home bases of this crusading order and generated funds for missions overseas. Stydd preceptory was closed by

Henry VIII and the site was acquired by landed gentry.

The present hall incorporates the remnants of one of the preceptory buildings. The ruins of the preceptory chapel stand close by and buried archaeological remains surround the buildings.

Stydd Hall became a farmhouse, but its condition gradually became so bad that it was placed on the first national Buildings at Risk Register in 1998.

Is it at risk?

Historic England worked with the previous owners to address the condition of the hall and the surrounding scheduled monument. But with much work still to do the owners decided to sell.

Tenant farmers, Mr and Mrs Avery, had to make a quick decision; buy Stydd Hall or abandon their home. They knew that it was 'at risk' and that much work would be required to bring it to a good state of repair.

What is the current situation?

Historic England has provided grant aid and technical support to the Averys. The leaking roof has now been re-slated. Structural timbers have been repaired and rainwater dispersal has been improved. All are critical concerns for the well-being of a building and its occupants!

Further repairs began in the summer of 2015. More will be required, but we are confident that Stydd Hall will soon be removed from the Heritage at Risk Register, its future secure.

Squires Monument Burton Lazars, Leicestershire

Background and history

Squires' Monument is one of the most prominent churchyard monuments in Leicestershire. Surprisingly, it doesn't commemorate a member of highest Georgian society, but a local weaver.

When William Squires passed away in 1781, he had amassed a personal fortune of £600. Part of this sum was to be used to build an elaborate pedestal tomb. The remainder was intended to educate the poor and provide for his family. Sadly, when his monument was completed there was little left to fulfil these wishes.

Is it at risk?

Squires' Monument entered the Buildings at Risk Register in 1998. Stonework was decaying and architectural detail was being lost. It has now been repaired and has been removed from the Heritage at Risk Register.

What's the current situation?

Research established that the Squires family had no surviving members. Responsibility for the repair of



the monument therefore passed to the District Church Council. Repairs commenced in 2014 with grants from Historic England and Melton Borough Council.

William Squires' desire to be remembered created an important and picturesque local landmark. Its conservation has ensured that it will survive long into the future.

Historic England Angel Awards

The Historic England Angel Awards were founded in 2011, co-funded by the Andrew Lloyd Webber Foundation. They celebrate local people's extraordinary efforts to save historic buildings and places. Over the past five years, the Angel Awards have showcased inspirational friends groups, communities, worshippers, owners and craftspeople.

From 2016, we'll be looking for projects that champion the historic environment in many ways. These could include:

- community action projects
- heritage research, survey or education projects
- heritage professionals
- lifetime achievements
- and of course, rescues of heritage sites

Shortlisted Angels will continue to be put to the vote in the ever-popular People's Favourite Award.

Look out for news at www.HistoricEngland.org.uk/ AngelAwards

For more information contact:

Ben Robinson, Historic England East Midlands 2nd floor, Windsor House, Cliftonville, Northampton, NN1 5BE Telephone: 01604 735 460 Email: eastmidlands@HistoricEngland.org.uk Twitter: @HE_EastMids For a different format of this document contact our customer services department on:

Telephone: 0370 333 0608 Textphone: 0800 015 0516 Email: customers@HistoricEngland.org.uk Product code: 51991

Find out what's at risk by searching or downloading the online Heritage at Risk Register at: HistoricEngland.org.uk/har

THE REGISTER Content and criteria

DESIGNATION Definition

All the historic environment matters but there are some elements which warrant extra protection through the planning system. These are included in the <u>National</u> <u>Heritage List for England</u> (NHLE), an online searchable database of designated assets. Since I 882, when the first Act protecting ancient monuments and archaeological remains was passed, government has been developing the designation system. Listing, which is applied to buildings, emerged from the post-Blitz 1940s Planning Acts. There are now nearly 400,000 designated assets on the NHLE including listed buildings, scheduled monuments, registered parks and gardens, registered battlefields and protected wreck sites.

Historic England, as the government's expert adviser, is responsible for making recommendations – but it is still the Secretary of State at the Department for Culture Media and Sport who makes the decisions on whether an asset is designated. Understanding and appreciation develop constantly, which makes keeping the designation base up-to-date a never-ending challenge.

While still responding to threat-driven cases, our approach is now more strategic, based around thematic and area-based projects. Recent developments have seen a greater striving for openness and transparency in the process of designating a site, and better communication of what makes something special.

Alongside the nationally designated assets found on the National Heritage List for England are locally designated assets. Best known are conservation areas, but local authorities can also create lists of locally valued assets. Most archaeological sites of significance are not scheduled, but rely on local identification and management for their protection.

LISTED BUILDINGS

Listing is by far the most commonly encountered type of designation. A listed building (or structure) is one that has been designated as being of special architectural or historic interest. The older and rarer a building is, the more likely it is to be listed. Buildings less than 30 years old are listed only if they are of very high quality and under threat. Listing is mandatory: if special interest is believed to be present, then the Department for Culture Media and Sport has a duty to add the building to the List.

Listed buildings are graded I, II* and II. Grade I buildings are of outstanding interest, and II* are particularly

important buildings of more than special interest; together they amount to 8% of all listed buildings. The remaining 92% are of special interest and are listed grade II.

There are over 376,000 listed entries on the NHLE of buildings of special architectural or historic interest. Entries on the statutory list sometimes group together a number of separate buildings: a terrace will be counted as one entry, rather than as separate units. Entries on this Register reflect how buildings are grouped and recorded on the statutory list.

Structures can occasionally be dual designated (both listed as buildings and scheduled as monuments). In such cases, scheduling controls take precedence.

SCHEDULED MONUMENTS

Scheduled monuments include single archaeological sites and complex archaeological landscapes. 19,850 examples have been designated because of their national importance. Scheduled monuments are not graded. They cover human activity from the prehistoric era, such as burial mounds, to 20th century military and industrial remains. For the millennia before written history, archaeology is the only testament to innumerable generations of people of whom there is no other record.

The later 20th century saw unprecedented changes to the landscape. As a result, some types of historic site that once were commonplace began to become rare. Those that survive often represent just small islands of what once characterised broad sweeps of our towns and countryside. Although protected by law, scheduled monuments are still at risk from a wide range of processes and intense pressures outside of the planning system. These include damage from cultivation, forestry and – often most seriously of all – wholly natural processes such as scrub growth, animal burrowing and coastal erosion. Scheduling is discretionary, and many archaeological sites of potential importance are not designated. Instead, they are managed through the planning system and other regimes.

REGISTERED PARKS AND GARDENS

There are 1,635 designed landscapes on the current Historic England Register of Historic Parks and Gardens of Special Historic Interest. These registered landscapes are graded I, II* or II, and include private gardens, public parks and cemeteries, rural parkland and other green spaces. They are valued for their design and cultural importance, and are distinct from natural heritage designations.

Inclusion on the Historic England Register of Historic Parks and Gardens brings no statutory controls, but there is a clear presumption in favour of upholding their significance in government planning guidance, so they do gain protection. Local authorities are required to consult Historic England on applications affecting sites registered as grade I or II*, and the Gardens Trust on sites of all grades. The setting of other designated heritage assets can also protect registered landscapes.

REGISTERED BATTLEFIELDS

Historic England's Register of Historic Battlefields was set up in 1995, and is our youngest category of designation. Its aim is to protect and promote those sites where history was made through military engagement which can be securely identified on the ground. They range from the Battle of Maldon (991) to Sedgemoor (1685): almost half date from the period of the civil wars in the mid-17th century. These special places, where thousands were often killed, deserve our recognition and respect. Recently, additions have been made to the Register of Historic Battlefields for the first time since its creation. There are now 46 registered battlefields.

Protection is needed to prevent encroachment through inappropriate development, or insensitive (and damaging) metal detecting, which can permanently alter the archaeological record. As with registered parks and gardens, there is a clear presumption in favour of protecting registered battlefields in government planning policy.

PROTECTED WRECK SITES

England's 49 protected wreck sites represent a tiny proportion of the 33,000 or so pre-1945 wrecks and recorded casualties that are known to lie in the territorial waters. Wreck sites can be of importance for different reasons: the distinctive design or construction of a ship, the story it can tell about its past, its association with notable people or events and its cargo. The Protection of Wrecks Act 1973 empowers the appropriate Secretary of State to designate a restricted area around a vessel to protect it or its contents from unauthorised interference, and Historic England administers the attendant licensing scheme for divers seeking access.

CONSERVATION AREAS

Conservation areas are designated by local authorities and are areas of particular architectural or historic interest, the character or appearance of which it is desirable to preserve or enhance. For almost 50 years, ever since the 1967 Civic Amenities Act, conservation areas have proved a highly effective mechanism for managing change on an area-wide basis. There are currently 9,853 conservation areas in England including town and city centres, suburbs, industrial areas, rural landscapes, cemeteries and residential areas. They form the historic backcloth to national and local life and are a crucial component of local identity.

Criteria for inclusion on the Register

RISK ASSESSMENTS

Heritage assets included on the Register are risk assessed according to the nature of the site rather than the type of designation. Building or structure assessments are used for secular listed buildings and structural scheduled monuments, typically masonry remains. Archaeology assessments are used for scheduled earthworks and below-ground remains. Thus a scheduled monument may appear on the Register in either or both the building and structure and the archaeology sections depending upon what puts it at risk. Listed buildings that are in use as places of worship are assessed using the places of worship assessment. Registered parks and gardens, conservation areas, battlefields and protected wreck sites have their own assessments because they each have their own particular characteristics and factors that may put them at risk.

BUILDINGS AND STRUCTURES

To be considered for inclusion on the Register, buildings or structures must be:

- designated and included on the National Heritage List for England
- a grade I or II* listed building
- a grade II listed building in London
- a structural scheduled monument with upstanding remains
- in secular (non-worship) use

Buildings or structures are assessed on the basis of condition and, where applicable, occupancy (or use) reflecting the fact that a building which is occupied is generally less vulnerable than one that is not.

Occupancy (or use) is assessed as 'vacant', 'part occupied', 'occupied', 'not applicable', or occasionally, 'unknown'. Many structures fall into the 'not applicable' category for example: ruins, walls, gates, headstones or boundary stones.

Condition is assessed as 'very bad', 'poor', 'fair' or 'good'. The condition of buildings or structures on the Register is typically very bad or poor, but can be fair or, very occasionally, good. This reflects the fact that some buildings or structures are vulnerable because they are empty, underused or face redundancy without a new use to secure their future. Assessing vulnerability in the case of buildings in fair condition necessarily involves judgement and discretion. A few buildings remain on the Register in good condition, having been repaired or mothballed, but still awaiting a new use or occupancy.

Buildings or structures are removed from the Register when they are fully repaired/consolidated, and their future secured either through occupation and use, or through the adoption of appropriate management.

PLACES OF WORSHIP

To be considered for inclusion on the Register places of worship must be designated and listed grade I, II* or II on the National Heritage List for England, and be used as a public place of worship at least six times a year.

Places of worship are assessed on the basis of condition only. If a place of worship is in very bad or poor condition it is added to the Register. This includes places of worship which are generally in fair or good condition but have major problems with one key element, like the tower.

Historic England has visited and assessed listed places of worship considered to be in poor or very bad condition according to local assessments. Those that are identified as at risk are included on the Register.

Once on the Register, places of worship can move through the condition categories (e.g. from very bad to poor, to fair, even good) as repairs are implemented and the condition improves, until they are fully repaired and can be removed from the Register. This means that there are some places of worship in good condition on the Register but with outstanding issues still to be resolved at the time when they were assessed.

ARCHAEOLOGY

To be considered for inclusion on the Register archaeological sites must be designated as scheduled monuments and included on the National Heritage List for England. Archaeology assessments cover scheduled earthworks and buried archaeology. The risk assessment is based on their condition and vulnerability, the trend in their condition, and their likely future vulnerability. A site's condition is expressed in terms of the scale and severity of adverse effects on it ranging from 'extensive significant problems', to 'minor localised problems'.

Archaeological entries are removed from the Register once sufficient progress has been made to address the identified issues, and a significant reduction in the level of risk has been demonstrated.

PARKS AND GARDENS

To be considered for inclusion on the Register parks and gardens must be designated as grade I, II* or grade II and included on the National Heritage List for England. Parks and gardens are assessed in terms of condition and vulnerability. Steps being taken by owners to address problems are also taken into consideration.

Parks and gardens assessed as being at risk are typically affected by development and neglect. They have frequently been altered by development or are faced with major change. The original function of these landscapes has often changed and divided ownership leads to the loss of their cohesive historic design.

Park and garden entries are removed from the Register once steps have been taken to address issues and positive progress is being made.

BATTLEFIELDS

To be considered for inclusion on the Register battlefields must be designated and included on the National Heritage List for England. Battlefields deemed to be at risk of loss of cultural significance are included on the Register.

The principal risks and threats are:

- development pressure e.g. encroachment of buildings
- pressures of particular use within the site e.g. arable cultivation
- damage e.g. unregulated metal detecting

Battlefields are removed from the Register either when damaging activities cease, are managed, or when threats recede due to effective planning.

WRECK SITES

To be considered for inclusion on the Register wrecks must be designated and included on the National Heritage List for England. Wreck sites are assessed based on their current condition, vulnerability and the way they are being managed.

Wrecks are vulnerable to both environmental and human impacts. Risks that contribute to inclusion on the Register range from unauthorised access to erosion and fishing damage.

The monitoring process ensures that the significance of the site is identified and maintained. In spite of the inherent difficulties in caring for this type of site, careful management must be maintained.

Wrecks are removed from the Register once an appropriate management and monitoring regime is operational.

CONSERVATION AREAS

Historic England has asked every local authority in England to complete (and update as appropriate) a survey of its conservation areas, highlighting current condition, threats and trends. Conservation areas that are deteriorating, or are in very bad or poor condition and not expected to change significantly in the next three years, are defined as being at risk.

The approach taken to assess conservation areas at risk has been refined since the first survey in 2008/2009. The information provides a detailed assessment of each conservation area. An overall category for condition, vulnerability and trend is included for each conservation area on this Register. Conservation areas identified as at risk in 2009, but not reassessed since using the revised methodology, are included on the Register but with limited information.

Conservation areas are removed from the Register once plans have been put in place to address the issues that led to the conservation area being at risk, and once positive progress is being made.

Reducing the risks

One of the primary aims of the Historic England Corporate Plan 2015-2018 is reducing the risk to heritage assets. In order to achieve this aim we are working to:

- better understand the nature and extent of risk
- encourage others to save and re-use heritage at risk
- build the capacity of the sector to deliver solutions for heritage at risk
- provide advice and grants to help remove heritage from the Register

Dedicated Heritage at Risk teams in our nine regional offices are tasked with achieving this aim.

Whilst each type of heritage asset and individual site will require its own approach and solution, there are some general approaches that are relevant to all 'at risk' assets. Finding solutions for heritage at risk requires working in close partnership with owners, local planning authorities and a wide variety of other organisations. The provision of clear advice is essential to further understanding of heritage at risk.

Maintenance and occupation or use (where appropriate) are essential in preventing heritage from becoming at risk. Maintenance of assets already at risk can prevent them from decaying further. Without maintenance, the cost of repair and consolidation escalates, the challenge for owners and occupiers increases, and the scope for affordable solutions declines.

The Heritage at Risk Register helps us understand what factors lead to heritage assets becoming at risk, what action is most likely to influence their condition and where resources can be focused to best effect. Historic Environment Records and local heritage at risk registers, maintained by local authorities, are additional repositories of information on local historic assets. They underpin the work of local authority historic environment services and can help improve the protection, conservation and management of heritage assets.

Historic England provides a wide range of published guidance on reducing the risks, including: finding partners, funding, new uses for heritage assets, and enforcing urgent works and repairs. These are available to download from our website,

www.historicengland.org.uk. Key publications and guidance are listed on pages XV-XVI.

BUILDINGS AND STRUCTURES

Our nine regional teams can help existing and potential owners, developers and local authorities with the assessment of risk and the identification of appropriate programmes of repair. They can advise on the benefits of additional survey and assessment, help with feasibility studies and with brokering solutions. In particularly difficult cases, they can draw on the additional expertise of our national advisers specialising in structural engineering, quantity surveying, development economics, enforcement and planning law. Historic England can help with access to funding as we work closely with grant providers including the Heritage Lottery Fund and Natural England. We have two principal grant streams ourselves: Repair Grants for Heritage at Risk for all asset types and Section 17 Management Agreements which are smaller grants for scheduled monuments. More information on funding can be found on the <u>Historic England</u> website.

We know how useful our own Register is in managing risk, prioritising action and engaging partners. We are therefore working with Civic Voice and voluntary groups to enable the compilation of local heritage at risk registers. We are also working with local authorities to encourage them to develop strategies for tackling buildings in poor condition. These strategies should include the use of enforcement powers; '<u>Stopping the Rot</u>' is our published guidance on this. Our Heritage at Risk Solicitor can provide training and support for local authorities considering enforcement action. In certain circumstances we can also provide grant aid to underwrite the cost of serving Urgent Works and Repairs Notices.

Building preservation trusts (BPTs) offer a tried and tested way of saving buildings at risk. We have close links with the <u>Architectural Heritage Fund</u> and fund their regional support officers to work across the country. They help BPTs and other not-for-profit organisations to access funding, carry out feasibility studies and develop solutions for buildings at risk. The <u>United Kingdom Association of Preservation Trusts</u> also provides information about support officers and BPTs. Guidance and case studies are available on the <u>Historic England</u> website.

PLACES OF WORSHIP

Regular maintenance helps to keep all buildings in good condition but those suffering major problems need repairs to minimise the risks to both the structure and the contents. Keeping drains and gutters clear so that water is taken away from the building efficiently is the most important thing congregations can do as this stops small problems developing into unnecessary crises. The overflowing gutter soon soaks the wall beneath, rots the roof timbers behind it and makes the whole building vulnerable.

In some areas congregations group together to engage reputable contractors at competitive rates to clear gutters and rainwater goods. Such cooperation enables them to get good quality work carried out at reasonable prices by firms that understand historic buildings. The Maintenance Cooperatives project run by the Society for the Protection of Ancient Buildings will further help to connect, inform and empower those people who look after places of worship.

The Heritage Lottery Fund runs the <u>Grants for Places</u> of <u>Worship</u> scheme. The main focus of the scheme is fabric repairs but it also provides funds for modest changes to enhance community use of the building. Historic England's architects and surveyors, based in our regional Heritage at Risk teams, provide technical advice to the Heritage Lottery Fund on fabric repairs to ensure appropriate conservation standards are met.

The Government's Listed Places of Worship scheme, enabling the reclaiming of VAT on eligible repairs, maintenance and authorised alterations, is available to all listed places of worship, whether they have obtained grants or are funding work themselves. Local and national charities also offer grants. The Government's Listed Places of Worship Roof Repair Fund offers grants to help make listed places of worship weathertight, safe and open for use.

Historic England supports congregations wanting to keep their places of worship in use and recognises the need for appropriate new facilities such as kitchens and toilets that are sensitive to the building's special character. <u>New Work in Historic Places of Worship</u> helps congregations understand how changes can be achieved.

A network of support officers, employed locally but part funded by Historic England, offers direct advice and encouragement to congregations. Projects to effect repairs and develop necessary new facilities for both the community and visitors are breathing a new lease of life into these treasured parts of our heritage.

ARCHAEOLOGY

The excellent progress which is being made with reducing the number of scheduled monuments on the Register continues to demonstrate the value which owners and land managers are placing upon the positive management of archaeological sites.

The large majority of the 19,832 scheduled monuments in England are on land classified as agricultural. Effective information sharing with Natural England and Defra is therefore of great importance for prioritising management action and for targeting agrienvironment grant schemes to best effect. This is especially important under the New Environmental Land Management Scheme (NELMS) which commenced in 2015. Natural England shared our corporate target of removing 25% of the scheduled monuments on the 2010 Register by 2015, which was achieved with 35% being removed. We also continue to work closely with the Heritage Lottery Fund to identify the nationally important monuments deserving of grant-aid for enhanced conservation, presentation and access projects.

Loss and damage as a consequence of arable cultivation remains the greatest source of risk to scheduled monuments on the Register. The Conservation of Scheduled Monuments in Cultivation (COSMIC) project will provide updated risk assessments for all sites affected by arable cultivation on the Register. It provides bespoke prescriptions for reducing the risks from cultivation damage. In some cases, the COSMIC mitigation recommendations have already been acted upon by our local teams, resulting in over 130 entries being removed from the 2014 Register.

Analysis of entries on the Register shows that prehistoric barrows are one of the most 'at risk' types of archaeological site on the Register. Unmanaged woodland, tree, scrub and bracken growth remains one of the most widespread causes of long-term damage to both urban and rural archaeological sites - even if the effects are not as visible or as immediately destructive as other processes. In most cases simple, low cost but regular maintenance is the key. The delivery of this will always be reliant upon the help and goodwill of landowners.

PARKS AND GARDENS

Although a statutory list, the Register of Historic Parks and Gardens of Special Historic Interest in England in itself brings no additional statutory powers, instead it is used in the development control process to provide a valuable tool for the protection of the sites it includes. The Government's National Planning Policy Framework (NPPF) stresses the desirability of sustaining and enhancing the significance of all heritage assets and finding viable uses consistent with their conservation.

The NPPF states that great weight must be given to the conservation of sites included on the Register of Historic Parks and Gardens of Special Historic Interest and that substantial harm or loss of such features can only be justified in exceptional cases.

A great many historic parks and gardens are either privately owned or held in trust. In addition, local authorities are responsible for nearly all the public parks and cemeteries in our towns and cities. Registered parks and gardens are typically large, complex heritage assets, many of them in multiple ownership. It can take years to identify and implement proposals to improve their condition and trajectory. To help reduce the risks, Historic England encourages and works with owners to develop conservation management strategies. Landscape architects working in our Heritage at Risk teams can help tailor conservation management plans and funding packages for individual landscape features or whole sites. We work with partners, such as Natural England and the Heritage Lottery Fund, to help source funding to secure sustainable futures for parks and gardens at risk.

BATTLEFIELDS

As with registered parks and gardens, the Register of Historic Battlefields brings no additional statutory controls to registered battlefields, but the National Planning Policy Framework makes it clear that registered battlefields are of equal significance to scheduled monuments, buildings listed grade I and II*, registered parks and gardens and protected wreck sites. Therefore, the positive conservation and management of registered battlefields is a core element of current heritage legislation.

Historic England continues to work with owners to develop management plans for registered battlefields and, in appropriate cases, contribute towards the cost of management plans. We work to develop positive landscape strategies with owners and partners such as Defra through Environmental Stewardship schemes. In some circumstances, we may encourage the conversion from arable to pasture of especially sensitive locations to protect battlefield archaeology from the effects of ploughing and as part of a wider drive to prevent unauthorised or damaging metal detecting.

Historic England also continues to encourage greater access to battlefields and the improvement of their amenity value and visitors' understanding of the impact these dramatic historic events had on our development as a nation.

Local authorities can also invite comments from the Battlefields Trust on planning applications affecting the setting of registered battlefield sites.

WRECK SITES

At the strategic level, the major sources of risk to protected wreck sites have been identified. In terms of high priority sites, practical requirements have also been implemented through conservation management plans and appropriate intervention.

Risks to protected historic wreck sites can often be reduced through education, provision of marker buoys, or planning policies that take full account of their national importance. However, some sites require significant resources to stabilise their condition or to carry out detailed archaeological assessments of their conservation requirements. Although Historic England has statutory power to allocate funds to promote the preservation and maintenance of protected wreck sites, its financial resources can solve only a small proportion of the problems. In spite of the inherent difficulties with caring for this type of site, careful management must be maintained if we are to avoid the loss of wreck sites. It is therefore close cooperation between the owners of protected wreck sites (where known), authorised divers and all organisations charged with care for the marine and coastal environment, that will make the real difference to their long term survival.

Practical advice on the management of historic wreck sites, whether at the coast edge or under water, is available from <u>Historic England</u>.

CONSERVATION AREAS

The reasons conservation areas become at risk are difficult to address as they can cover large areas of land; they include streets, spaces, archaeology and trees as well as buildings and structures and therefore involve many different owners and approaches to management. Looking after conservation areas is a responsibility shared by those of us who live, work or do business in them as well as those of us whose job it is to manage them or make decisions about their future.

Local authorities complete the Conservation Areas Survey, providing us with an understanding of what is particularly affecting the character and appearance of conservation areas, what is working well or what is putting them at risk. Strong planning policies, guidance and a clear management strategy for individual conservation areas, backed up by effective enforcement, are all critical in managing change in these areas. Local authorities across the country continue to see their resources reduced, and this is making their task more difficult to deliver. Armed with the information provided by conservation area surveys, we, local authorities and other partners will have the evidence to direct resources much more accurately towards those conservation areas at greatest risk.

There are opportunities for members of the local community to get involved with protecting and enhancing their conservation area, either individually or through groups. Some local groups have helped to prepare character appraisals and management plans for conservation areas whilst others have carried out their own assessments to identify management issues.

Key statistics

BUILDINGS AND STRUCTURES

- Nationally, 3.9% of grade I and II* listed buildings (excluding places of worship) are on the Register. In the East Midlands the percentage is 6.9% (115 listed secular buildings).
- 6 building or structure entries have been removed from the 2014 East Midlands Register because their futures have been secured, and 5 have been added.
- 53.4% of buildings or structures (86) on the East Midlands baseline 1999 Register have been removed because their futures have been secured, compared with the national figure of 60.8%.

PLACES OF WORSHIP

- Nationally, 6.3% of listed places of worship are on the Register. In the East Midlands, 6.0% (109) are on the Register.
- 14 places of worship have been removed from the East Midlands Register following repair work, and 19 have been added.

ARCHAEOLOGY

- 2,701 (13.6%) of England's 19,850 scheduled monuments are on the Register. 120 (7.8%) of the 1,539 scheduled monuments in the East Midlands are on the Register.
- 10 archaeology entries have been removed from the 2014 East Midlands Register for positive reasons, and 2 have been added.
- 30.4% of archaeology entries (38) on the East Midlands baseline 2009 Register have been

removed for positive reasons, compared with the national figure of 38.6%.

• Nationally, damage from arable cultivation is the greatest cause of risk affecting 39% of archaeological entries on the Register. In the East Midlands the proportion is 79%.

PARKS AND GARDENS

94 (5.8%) of England's 1,633 registered parks and gardens are on the Register. Of the 139 registered parks and gardens in the East Midlands, 6 (4.3%) are on the Register, the same as last year.

BATTLEFIELDS

• Of the 46 registered battlefields in England, 6 (13.0%) are on the Register. None of the 6 registered battlefields in the East Midlands are on the Register.

WRECK SITES

• Of the 49 protected wreck sites around England's coast, 4 (8.2%) are on the Register. There are no protected wreck sites off the coast of the East Midlands.

CONSERVATION AREAS

- 8,298 of England's 9,853 conservation areas have been surveyed by local authorities and 505 (6.1%) are on the Register. Of the 1,088 conservation areas in the East Midlands, 940 have been surveyed and 68 (7.2%) are on the Register.
- 8 conservation areas have been added to the 2015 East Midlands Register.

HISTORIC ENGLAND FUNDING

• £952,000 in grant was spent on 30 entries on the East Midlands Register during 2014/15.

Risk assessments of heritage assets are based on the nature of the site. Buildings and structures include listed buildings (excluding listed places of worship) and structural scheduled monuments; archaeology assessments cover earthworks and buried archaeology.

Publications and guidance

Historic England has produced the following publications relating to heritage at risk, including:

Assessment of Heritage at Risk from Environmental Threat: Key Message (2013)

Buildings at Risk: a New Strategy (1998)

Caring for Places of Worship 2010 (2010) - a report on the condition of England's listed places of worship and the needs of the congregations

COSMIC 3 – Grappling with a 140-Year-Old Conservation Problem (2014) – Historic England Research News 21, available online

Counting our Heritage: a Heritage at Risk Survey for High Peak Staffordshire Moorlands by Community Volunteers (2013)

Historic England's Heritage at Risk National Strategy (2011-2015) (2012)

Heritage at Risk 2010 – report (2010)

Heritage at Risk: Conservation Areas (2009)

Heritage at Risk 2015 – national summary leaflet and regional summary leaflets for: East Midlands, East of England, London, North East, North West, South East, South West, West Midlands, and Yorkshire

Heritage at Risk Register 2015 – detailed listings for: East Midlands, East of England, London, North East, North West, South East, South West, West Midlands, and Yorkshire can be downloaded from our website or viewed on an interactive database: www.HistoricEngland.org.uk/risk

Monuments at Risk (2008) – summary of scheduled monuments at risk for: East Midlands, East of England, London, North East, North West, South East, South West, West Midlands, and Yorkshire

The Monuments at Risk initiative 2003-08 (2010)

Protected Wreck Sites at Risk: A Risk Management Handbook (2007)

Saving London: 20 Years of Heritage at Risk in the Capital (2010)

Stopping the Rot: A Guide to Enforcement Action to Save Historic Buildings (2011)

Vacant Historic Buildings: An Owner's Guide to Temporary Uses, Maintenance and Mothballing (2011)

HERITAGE AT RISK ON THE WEB

To find out more about the Heritage at Risk programme visit

http://www.HistoricEngland.org.uk/risk where you will find an interactive database providing detailed information on all heritage sites at risk nationally. Details of all nationally designated historic places in England are available in one place on the National Heritage List for England online database: http://list.HistoricEngland.org.uk .

Further information about the different classes of designated heritage assets, including listed buildings, scheduled monuments, registered parks and gardens, registered battlefields and protected wreck sites can be viewed at the same address: http://list.HistoricEngland.org.uk.

CONSERVATION POLICIES AND GUIDANCE

The following publications are among the numerous guidance documents available on our website: <u>http://www.historicengland.org.uk/publications</u>

Caring for Historic Graveyard and Cemetery Monuments (2011)

Caring for Our Shipwreck Heritage: Guidelines on the First Aid Treatment and Conservation Management of Finds Recovered from Designated Wreck Sites Resulting from Licensed Investigations (2012)

Caring for Places of Worship (2010) – a practical booklet for everyone involved in caring for England's listed places of worship

Constructive Conservation in Practice (2008)

Constructive Conservation: Sustainable Growth for Historic Places (2013)

Conservation Principles, Policies and Guidance for the Sustainable Management of the Historic Environment (2008)

The Conservation, Repair and Management of War Memorials (2014)

Creativity and Care: New Works in English Cathedrals (2009)

The Disposal of Historic Buildings: Guidance Note for Government Departments and Non Departmental Public Bodies (2010)

Enabling Development and the Conservation of Significant Places (2008)

Farming the Historic Landscape: Caring for Archaeological Sites on Arable Land (2004) Farming the Historic Landscape: Caring for Archaeological Sites in Grassland (2004)

Guidance notes and application forms for grants to local authorities:

- Grants to Local Authorities to Underwrite Urgent Works Notices (1998)
- Acquisition Grants to Local Authorities to Underwrite Repairs Notices (1998)
- Repair Grants for Heritage at Risk (2015)

Heritage Crime Prevention: A guide for Owners, Tenants and Managers of Heritage Assets (2013)

Heritage Crime Risk: Quick Assessment Tool (2013)

Heritage Works: the use of Historic Buildings in Regeneration (2013)

Managing Local Authority Heritage Assets: Some Guiding Principles for Decision Makers (2003)

New Uses for Former Places of Worship (2010)

New Work in Historic Places of Worship (2012)

Options for the Disposal of Redundant Churches and Other Places of Worship (2010)

Paradise Preserved: An Introduction to the Assessment, Evaluation, Conservation and Management of Historic Cemeteries (2007)

Pillars of the Community: the transfer of local authority heritage assets (2014)

Practical Building Conservation – revised ten-part series: Glass & Glazing; Metals, Mortars, Renders & Plasters; Stone; Timber; Building Environment; Concrete; Conservation Basics; Earth, Brick & Terracotta; Roofing (2012–2014)

Scheduled Monument Consent: A Guide for Owners and Occupiers (2009)

Shared Interest: Celebrating Investment in the Historic Environment (2006)

Theft of Metal from Church Buildings (2011)

Understanding Place: Conservation Area Designation, Appraisal and Management (2011)

Valuing Places: Good Practice in Conservation Areas (2011)

Key to the entries

This Register includes the following risk assessment types

- Building or structure (grade I and II* listed buildings and structural scheduled monuments)
- Place of worship (grade I, II* and II listed buildings)
- Archaeology (scheduled monuments – earthworks and buried archaeology)
- Park and garden
 (Registered parks and gardens)
- Conservation area
 (Conservation areas)

ORDER

Entries are grouped and ordered alphabetically, first by County (dark grey bands) or Unitary Authority (light grey bands), and then by Local Planning Authority (National Park/Unitary Authority/District or Borough).

A blank band denotes the end of a county and the beginning of a unitary authority.

Sites that straddle more than one local planning authority are included under the lead authority.

Note: since January 2013 the East Midlands team has absorbed responsibility for heritage at risk in North Lincolnshire (UA) and North East Lincolnshire (UA) alongside other planning advisory work. Entries are included on the Yorkshire Register in order to maintain consistency of statistical trends.

Within each planning authority, entries are grouped by risk assessment type in the following order:

- Buildings or structures
- Places of worship
- Archaeology
- Parks and gardens
- Conservation areas

Within each risk assessment type, entries are ordered alphabetically by parish, locality and street/site name (except for conservation areas which are ordered by site name only).

DESIGNATION

The principal designation is noted for each entry and includes:

- Listed Building (LB) grade I or II*
- Listed Place of Worship grade I, II* or II
- Scheduled Monument (SM)
- Registered Park and Garden (RPG) grade I, II* or II
- Conservation Area (CA)

Other designations that apply to the designated site, including location within a World Heritage Site (WHS), are also noted.

If an entry is dual designated (both listed and scheduled), 'and' rather than a comma is used (eg 'Scheduled Monument and Listed Building grade I'). If a scheduled monument entry is dual designated with a number of listed buildings, each is separated by a semicolon.

The National Heritage List Entry Number is included for all entries (except conservation areas). If a site is dual designated, all relevant List Entry Numbers are noted.

CONDITION

For buildings (including places of worship), condition is graded as: 'very bad', 'poor', 'fair' and 'good'.

For sites that cover areas (scheduled monuments (archaeology assessments) and parks and gardens) one overall condition category is recorded. The category may relate only to the part of the site or monument that is at risk and not the whole site:

- extensive significant problems
- generally unsatisfactory with major localised problems
- generally satisfactory but with significant localised problems
- generally satisfactory but with minor localised problems
- optimal
- unknown (noted for a number of scheduled monuments that are below-ground and where their condition cannot be established).

For conservation areas, condition is categorised as: 'very bad', 'poor', 'fair' and 'optimal'.

If a site has suffered from heritage crime it is noted in the summary. Heritage crime is defined as any offence which harms the heritage asset or its setting and includes arson, graffiti, lead theft and vandalism.

OCCUPANCY/USE

For buildings (excluding places of worship) that can be occupied or have a use, the main vulnerability is vacancy or under-use. Occupancy (or use) is noted as follows:

- vacant
- part occupied
- occupied
- unknown
- not applicable

VULNERABILITY

Principal vulnerability is noted for archaeology assessments and may relate only to the part of the site that is at risk, and include:

- animal burrowing
- arable ploughing
- coastal erosion
- collapse
- deterioration in need of management
- scrub/tree growth
- visitor erosion

For parks and gardens and conservation areas, vulnerability is noted as high, medium or low.

PRIORITY CATEGORY

Priority for action is assessed on a scale of A to F, where 'A' is the highest priority for a site which is deteriorating rapidly with no solution to secure its future, and 'F' is the lowest priority.

For buildings and structures and places of worship the following priority categories are used as an indication of trend and as a means of prioritising action:

- A Immediate risk of further rapid deterioration or loss of fabric; no solution agreed
- B Immediate risk of further rapid deterioration or loss of fabric; solution agreed but not yet implemented
- C Slow decay; no solution agreed
- D Slow decay; solution agreed but not yet implemented
- E Under repair or in fair to good repair, but no user identified; or under threat of vacancy with no obvious new user (applicable only to buildings capable of beneficial use)
- F Repair scheme in progress and (where applicable) end use or user identified; or functionally redundant buildings with new use agreed but not yet implemented.

2014 priority categories are given in brackets, otherwise 'New entry' is noted.

'New entry – re-assessed' indicates an existing site on the Register that has been re-assessed using a different risk assessment methodology and is included on this year's Register under the new assessment type.

TREND

Trend for archaeology entries and parks and gardens may relate only to the part of the site that is at risk and is categorised as:

- declining
- stable
- improving
- unknown

For conservation areas trend is categorised as:

- deteriorating
- deteriorating significantly
- no significant change
- improving
- improving significantly
- unknown

OWNERSHIP

A principal ownership category is given for each entry, and if sites are in divided ownership, a 'multiple' ownership category is noted.

CONTACT

This is the member of the Historic England local team who acts as a first point of contact for the case, and to whom enquiries should be addressed.

For conservation areas, the contact is the conservation/planning officer at the relevant local planning authority (indicated by 'LPA').

We are not in any sense agents for the owners of the sites included, but we will endeavour to put people in touch with them where appropriate.

- CA Conservation Area
- HE Historic England
- HLF Heritage Lottery Fund
- LB Listed Building
- LPA Local Planning Authority
- NP National Park
- RPG Registered Park and Garden
- SM Scheduled Monument
- UA Unitary Authority
- WHS World Heritage Site

Entries on the Register by local planning authority

Local planning authority	Building and structure entries	Place of worship entries	Archaeology entries	Park and garden entries	Battlefield entries	Wreck site entries	Conservation area entries
DERBY, CITY OF (UA)							
Derby, City of (UA)	4	3	0	0	0	0	2
DERBYSHIRE							
Amber Valley	7	1	0	0	0	0	0
Bolsover	2	I	0	0	0	0	2
Chesterfield	3	0	0	0	0	0	0
Derbyshire Dales	4	3	2	0	0	0	0
Erewash	0	0	0	0	0	0	3
High Peak	5	3	0	0	0	0	I
North East Derbyshire	I	I	I	0	0	0	3
Peak District (NP)	0	0	2	0	0	0	0
South Derbyshire	8	5	2	I	0	0	0
LEICESTER, CITY OF (UA)		1	1		1		
Leicester, City of (UA)	6	4	0	0	0	0	4
LEICESTERSHIRE		· · · · ·		· · · · · · · · · · · · · · · · · · ·			
Blaby	0	1	0	0	0	0	0
Charnwood	5	2	1	1	0	0	2
Harborough		3		0		0	0
Hinckley and Bosworth	1	1	0	0	0	0	4
Melton	0	6	0	0	0	0	0
North West Leicestershire	2		0	0		0	0
Oadby and Wigston	0		0	0		0	0
LINCOLNSHIRE							
Boston	2	5		0	0	0	2
East Lindsey	9	10	23	0		0	6
Lincoln	2			0		0	6
North Kesteven	3		6	0		0	2
South Holland	4		4	0		0	2
South Kesteven	7			J I	0	0	
West Lindsey	, , , , , , , , , , , , , , , , , , , ,	6	12		0	0	2
NORTHAMPTONSHIRE		0	12	1	0	0	Z
Corby	0	0	0	0	0	0	0
Daventry	8	5	3	0	0	0	0
East Northamptonshire	5		2	0		0	0
Kettering		0	0	0		0	0
Northampton	2		0	0		0	0
South Northamptonshire	3	2	6	0		0	0
	3	0		0		0	0
Wellingborough NOTTINGHAM, CITY OF (U	<u> </u>	0	Ζ	0	0	0	I
		2	0	0	0	0	14
Nottingham, City of (UA)	0	2	0	0	0	0	4
Ashfield	0		I	· ·	0	0	1
Bassetlaw	9			Î	0	0	2
Broxtowe	3			0		0	3
Gedling	2			0		0	0
Mansfield	0			0		0	
Newark and Sherwood	3		5	0		0	3
		3	2	0	0	0	0
RUTLAND (UA)		-		-		_	
Rutland (UA)	2	0	0	0	0	0	0
					÷		

HERITAGE AT RISK 2015 / EAST MIDLANDS / DERBY, CITY OF (UA)

	SITE NAME:	Darley Abbey Mills (South Complex) Long Mill, East Mill	Former manufacturing cotton textiles factory built by the Evans family of Darley Abbey. Long Mill was rebuilt and
	LIST ENTRY NUMBER:	1067809	Contact: Eilis Scott 01629 653848
	OWNER TYPE:	Commercial company	
) Derby City Council	PRIORITY CATEGORY:	C (C)	
	OCCUPANCY:	Occupied/in use	
	CONDITION:	Poor	
	DESIGNATION:	Listed Building grade II*, CA, WHS	eroded brickwork and bowed east gable.
	SITE NAME:	Darley Abbey Mills (North Complex) preparation building, cottage, workshop and cart sheds, Old Lane, Darley Abbey, Derby	Known as the proto-fireproof building, this range forms to northernmost part of the former manufacturing cotton textile factory built by the Evans family of Darley Abbey. Dating from c1790, the L shaped brick range is in poor condition with water ingress through roof, poor gutterin
	LIST ENTRY NUMBER:	1067808	Contact: Eilis Scott 01629 653848
	OWNER TYPE:	Commercial company	
) Derby City Council	PRIORITY CATEGORY:	C (C)	
	OCCUPANCY:	Occupied/in use	
	CONDITION:	Fair	
	DESIGNATION:	Listed Building grade II*, CA, WHS	England grant in 2012, but the roof needs wholesale renewal. There is extensive decay of parapets indicating leaking gutters. Spalling to brickwork at high level.
4.13 - 18 18 18 18 18 18	SITE NAME:	Darley Abbey Mills (North Complex) North Mill, engine house, boiler house, Old Lane, Darley Abbey, Derby	Former manufacturing cotton textile factory built by the Evans family of Darley Abbey. North Mill, thought to dat from the mid-1820s, is a three-storey brick building with attic. Temporary high level repairs funded via a Historic
) Historic England Archive	LIST ENTRY NUMBER:	1215234	Contact: Louise Brennan 01604 735460
	OWNER TYPE:	Local authority	
	PRIORITY CATEGORY:	C (C)	course were made in early 2014. A feasibility study has been commissioned.
	OCCUPANCY:	Part occupied/part in use	the parking around the building in association with the go
	CONDITION:	Fair	holistic approach to the redevelopment of the site and remains committed to finding a solution. Improvements
the	DESIGNATION:	Derby Listed Building grade II*	internal condition is poor, but the building is in fair condition overall. The building is largely vacant and its future use uncertain. The City Council is looking for an
	SITE NAME:	Allestree Hall, Allestree Park,	House, 1802. Landscaped park now a golf course. The



© Historic England

8 8	SITE NAME:	Darley Abbey Mills (South Complex) Long Mill, East Mill and West Mill, Old Lane, Darley Abbey, Derby	Former manufacturing cotton textiles factory built by the Evans family of Darley Abbey. Long Mill was rebuilt and enlarged following fire damage in 1788. West Mill was added c1819-21. The exteriors of both buildings are
	DESIGNATION:	Listed Building grade I, CA, WHS	steadily decaying with significant loss of render to upper storeys (Long Mill), cavernous stone decay and localised evidence of faulty rainwater goods leading to water ingress.
CONDITION: Poor OCCUPANCY: Vacant/not in use PRIORITY CATEGORY: D (C)	Poor	Significant roof repairs required to all three mill buildings. Conversion works to Long and West Mills for office	
	Vacant/not in use	accommodation and a wedding venue anticipated to be	
	PRIORITY CATEGORY:	D (C)	complete this summer.
	OWNER TYPE:	Commercial company	
	LIST ENTRY NUMBER:	1279399	Contact: Eilis Scott 01629 653848

PRIORITY CATEGORIES

Immediate risk of further rapid deterioration or loss of fabric; no А

- Immediate risk of further rapid deterioration or loss of fabric; solution agreed but not yet В implemented.
- C Slow decay; no solution agreed.

 D Slow decay; solution agreed but F not yet implemented.
 E Under repair or in fair to good repair, but no user identified; or under threat of vacancy with no obvious new user (applicable only to buildings capable of beneficial use) use).

Repair scheme in progress and (where applicable) end use or user identified; or functionally redundant buildings with new use agreed but not yet implemented.

NOTE Last year's priority category is shown in brackets (otherwise, New Entry is noted).

- CA Conservation Area LB Listed Building LPA Local Planning Authon NP National Park RPG Registered Park and 0 SM Scheduled Monumen UA Unitary Authority WHS World Heritage Site Conservation Area Listed Building Local Planning Authority National Park Registered Park and Garden Scheduled Monument

HERITAGE AT RISK 2015 / EAST MIDLANDS / DERBY, CITY OF (UA) / AMBER VALLEY

SITE	SITE NAME:	Church of St Mary, Church Lane, Chaddesden	Church, rebuilt in 1357 by Henry Chaddesden, Archdeacon of Leicester. There are C15 alterations and a
	DESIGNATION:	Listed Place of Worship grade I	C19 restoration. The south facing slated roofs of the nave, south aisle and chancel are in poor condition and there are
a start and	CONDITION:	Poor	numerous slipped and displaced slates. Coverings appear to have reached the end of their lives. The tower roof
1	PRIORITY CATEGORY:	C (New entry)	covering also has defects and there are some signs of water
TIM	OWNER TYPE:	Religious organisation	ingress internally. The congregation has been encouraged to apply for grant funding.
	LIST ENTRY NUMBER:	1215913	Contact: Jon Breckon 01604 735449

© Historic England

SITE NAME:	SITE NAME:	Church of St Thomas the Apostle, Pear Tree Road, Derby	Large urban parish church of rock faced masonry of c.1881 by J Peacock. By 2013 tiled roofs, weatherings and flashings
	DESIGNATION:	Listed Place of Worship grade II	were defective and there was considerable water ingress and woody rooted vegetation at high level. A Heritage
an.	CONDITION:	Very bad	Lottery Fund grant was awarded to develop repairs in 2014 and this work has recently been completed. It is hoped that
	PRIORITY CATEGORY:	C (New entry)	grant aided work will commence in autumn 2015 or spring
	OWNER TYPE:	Religious organisation	2016.
	LIST ENTRY NUMBER:	1230642	Contact: Amanda White 01572 737021

© Historic England

	SITE NAME:	Church of St Werburgh, Church Street, Spondon	A large urban parish church of medieval origin with fabric dating from C14 (including the tower and spire) but much
A Street of the second	DESIGNATION:	Listed Place of Worship grade II, CA	restored/re-built in the early and late Victorian periods. The east tower parapet has suffered significant movement and the spire top requires rebuilding. A Heritage Lottery
CONDITION: PRIORITY CATEGO	CONDITION:	Very bad	Fund grant was awarded in March 2013, investigations were completed in 2014 and work should commence
	PRIORITY CATEGORY:	D (D)	during summer 2015.
1200	OWNER TYPE:	Religious organisation	
	LIST ENTRY NUMBER:	1216070	Contact: Amanda White 01572 737021

© Historic England

SITE NAME:	City Centre, Derby		
DESIGNATION:	Conservation Area, 83 LBs, WHS	NEW ENTRY?:	No
CONDITION:	Very bad	TREND:	Improving
VULNERABILITY:	Low	CONTACT:	Chloe Oswald (LPA) 01332 640809
SITE NAME:	Green Lane and St Peter's, Arboretum Ward		
SITE NAME: DESIGNATION:	Green Lane and St Peter's, Arboretum Ward Conservation Area	NEW ENTRY?:	No
		NEW ENTRY?: TREND:	No Deteriorating significantly
DESIGNATION:	Conservation Area		

DERBYSHIRE

AMBER VALLEY

© Historic England Archive	SITE NAME:	Codnor Castle remains, Castle Lane, Aldercar and Langley Mill	Castle ruins, early C13 and later. Affected by open-cast coal mining operations nearby. A major repair works
	DESIGNATION:	Scheduled Monument and Listed Building grade II, CA	programme was completed in 2008. Plans for long term management and maintenance are not yet resolved.
	CONDITION:	Good	
	OCCUPANCY:	N/A	
	PRIORITY CATEGORY:	E (E)	
	OWNER TYPE:	Commercial company	
	LIST ENTRY NUMBER:	1007047 and 1109025	Contact: Ben Robinson 01604 735460

PRIORITY CATEGORIES

- Immediate risk of further rapid deterioration or loss of fabric; no А
- Immediate risk of further rapid deterioration or loss of fabric; solution agreed but not yet В implemented.
- C Slow decay; no solution agreed.
- D Slow decay; solution agreed but F not yet implemented.
 E Under repair or in fair to good repair, but no user identified; or under threat of vacancy with no obvious new user (applicable only to buildings capable of beneficial use) use).
 - Repair scheme in progress and (where applicable) end use or user identified; or functionally redundant buildings with new use agreed but not yet implemented.
- NOTE Last year's priority category is shown in brackets (otherwise, New Entry is noted).

- CA LB
- LB LPA NP RPG SM
- Conservation Area Listed Building Local Planning Authority National Park Registered Park and Garden Scheduled Monument
- UA Unitary Authority WHS World Heritage Site

© Historic England	SITE NAME:	Horseshoe Weir, Bridge Foot, Belper	Massive gritstone weir and sluices, associated with adjacent Mill complex (North Mill listed grade I) 1796-7. Weir to
		Listed Building grade II*, CA, WHS	west side of bridge has suffered partial collapse. There is some self-seeded woody growth within the bank walls to the north and also to south banks to the section of the
	CONDITION:	Fair	river to the east of the road bridge. Growth to the north is displacing masonry.
	OCCUPANCY:	N/A	displacing mason y.
	PRIORITY CATEGORY:	C (C)	
	OWNER TYPE:	Commercial company	
	LIST ENTRY NUMBER:	1335702	Contact: Amanda White 01572 737021
	SITE NAME:	North Mill, Bridge Foot, Belper	Mill, 1803-4. Important example of early 'fireproof'
		Listed Building grade L CA	construction. Used for offices and part leased for museum

		, o , I	
BIEBE	DESIGNATION:	Listed Building grade I, CA, WHS	construction. Used for offices and part leased for museum use. Amber Valley Borough Council and Historic England are deeply concerned about the condition of the roof.
80806	CONDITION:	Poor	Discussions with the owner secured some temporary repairs and the introduction of mechanical ventilation.
	OCCUPANCY:	Part occupied/part in use	Temporary repairs are failing. Wholesale re-roofing is
	PRIORITY CATEGORY:	C (C)	required. Regular monitoring by Amber Valley Borough Council and Historic England is ongoing.
	OWNER TYPE:	Commercial company	
	LIST ENTRY NUMBER:	1186846	Contact: Amanda White 01572 737021

term.

© Historic England



SITE NAME:

DESIGNATION:

CONDITION:

OCCUPANCY.

OWNER TYPE:

PRIORITY CATEGORY:

LIST ENTRY NUMBER:





A military royal castle from C12-C14, which overlooks the SITE NAME: Remains of Horsley Castle, strategically important Derwent valley. The base of the small Norman keep partially survives. The area was quarried extensively in C19. Substantial masonry still Horsley DESIGNATION: Scheduled Monument, CA remains, and walls are up to five metres high in places. The CONDITION: Poor remains are in woodland under heavy scrub/ivy cover. OCCUPANCY: N/A There is some loss of stonework to base of keep and vegetation is extensive and intrusive. PRIORITY CATEGORY: C (C) OWNER TYPE: Private LIST ENTRY NUMBER: 1009293 Contact: Jon Breckon 01604 735449

Road archway and footbridge (including offices), Bridge Foot,

Listed Building grade II*, CA,

Commercial company

Belper

WHS

Fair

N/A

E (E)

1087395

© Historic England



SITE NAME:	South Wingfield Station Building, Holm Lane, South Wingfield	Built in 1839-40 to the designs of Francis Thompson, a pioneering engineer of the railway era, for the North Midland Railway. The line is considered to be one of the
DESIGNATION:	Listed Building grade II*, CA	best preserved examples of the early phase of railway development in England. The station is one of the earliest
CONDITION:	Very bad	railway stations in England, and therefore the world. It is the sole survivor of Thompson's stations between Derby
OCCUPANCY:	Part occupied/part in use	and Leeds. The building is in very poor condition generally.
PRIORITY CATEGORY:	A (New entry)	Historic England is supporting the Local Authority in seeking a positive solution.
OWNER TYPE:	Private	
LIST ENTRY NUMBER:	1045917	Contact: Amanda White 01572 737021

© Historic England

PRIORITY CATEGORIES

- Immediate risk of further rapid deterioration or loss of fabric; no
- solution agreed. Immediate risk of further rapid В deterioration or loss of fabric; solution agreed but not yet implemented.
- C Slow decay; no solution agreed.
- Slow decay; solution agreed but F not yet implemented. Under repair or in fair to good

D

Е

repair, but no user identified; or under threat of vacancy with no obvious new user (applicable only to buildings capable of beneficial use)

Repair scheme in progress and (where applicable) end use or user identified; or functionally redundant buildings with new use agreed but not yet implemented.

NOTE Last year's priority category is shown in brackets (otherwise, New Entry is noted).

ABBREVIATIONS

Footbridge linking former mills. Late C18-early C19. The

suggesting signage installed by Derbyshire County Council has been successful. The roof has been turnerised and

patched and requires complete renewal in the medium

Contact: Amanda White 01572 737021

archway served a defensive role, with gun embrasures protecting the former Counting House in West Mill. There

is concern regarding the threat of damage by traffic, however there has been no damage for some years,

- CA
- LB I PA
- Conservation Area Listed Building Local Planning Authority National Park NP
- RPG
- Registered Park and Garden Scheduled Monument SM
- UA WHS Unitary Authority World Heritage Site

HERITAGE AT RISK 2015 / EAST MIDLANDS / AMBER VALLEY / BOLSOVER

	SITE NAME:	South Wingfield Manor Farmhouse, South Wingfield	Farmhouse east of the inner gateway of South Wingfield Manor, mid-C18, with stone slate and pantile roofs. Some		
	DESIGNATION:	Listed Building grade I and Scheduled Monument, CA	slipped stone slates leaving holes in the roof and the possibility of water ingress. There is also vegetation growth on parts of the property.		
	CONDITION:	Poor			
	OCCUPANCY:	Unknown			
T	PRIORITY CATEGORY:	C (C)			
The second	OWNER TYPE:	Private			
	LIST ENTRY NUMBER:	1109156 and 1014829	Contact: Ben Robinson 01604 735460		

Church, dating from 1848 by architect H Moffatt. Church room and vestry added in 1910. Rainwater goods have SITE NAME: Church of the Holy Trinity, Derby Road, Belper localised defects and require repair. There are a number of Listed Place of Worship grade II, isolated defects at joints of downpipes. The disposal of DESIGNATION: CA, WHS water at ground level is currently inadequate. Water discharge via a downpipe to a drain on the later extension CONDITION: Poor is ineffective. The church has also been the subject of PRIORITY CATEGORY: C (C) heritage crime. OWNER TYPE: Religious organisation LIST ENTRY NUMBER: 1087346 Contact: Jon Breckon 01604 735449

© Historic England

© Historic England

BOLSOVER

© His

A STATE OF	SITE NAME:	Four watch houses (conduit houses), Old Bolsover	Four C17 conduit houses in four separate ownerships and consolidated as roofless ruins. Located on Castle Lane,
	DESIGNATION:	Scheduled Monument and Listed Buildings - 4 grade II*, CA	High Street and (two) New Station Road. Repairs have been carried out in the past on two houses, but there are on-going problems with antisocial behaviour and vegetation
	CONDITION:	Poor	growth (including Japanese Knotweed). Historic England has awarded a grant for the repair of two houses and a
P in the	OCCUPANCY:	N/A	second grant is to be offered for the others once
the particular in	PRIORITY CATEGORY:	A (A)	ownership matters have been resolved. Work should commence in late summer 2015.
storic England	OWNER TYPE:	Local authority	
	LIST ENTRY NUMBER:	1007045 and 1054750; 1108981; 1108954; 1372046	Contact: Amanda White 01572 737021



© Historic England

	LIST ENTRY NUMBER:	1007045 and 1054750; 1108981; 1108954; 1372046	Contact: Amanda White 01572 737021
	SITE NAME:	Engine house, chimney and headstocks to the former Pleasley Colliery, Chesterfield Road, Pleasley	Disused colliery buildings, late C19 with headstocks and winding engines. Major programme of repairs funded by East Midlands Development Agency commenced in November 2009 and were completed in 2011, although
	DESIGNATION:	Scheduled Monument and Listed Building grade II	further substantial works are required. Winner of an Historic England Heritage Angels Award in 2011.
and the second	CONDITION:	Fair	
	OCCUPANCY:	N/A	
	PRIORITY CATEGORY:	C (F)	
	OWNER TYPE:	Government or agency	
	LIST ENTRY NUMBER:	1015641 and 1045855	Contact: Ben Robinson 01604 735460

PRIORITY CATEGORIES

Immediate risk of further rapid deterioration or loss of fabric; no А

D

Е

- solution agreed. Immediate risk of further rapid deterioration or loss of fabric; В
- solution agreed but not yet implemented.
- C Slow decay; no solution agreed.
- Slow decay; solution agreed but F not yet implemented.
- Under repair or in fair to good repair, but no user identified; or under threat of vacancy with no obvious new user (applicable only to buildings capable of beneficial use).

Repair scheme in progress and (where applicable) end use or user identified; or functionally redundant buildings with new use agreed but not yet implemented.

NOTE Last year's priority category is shown in brackets (otherwise, New Entry is noted).

- CA LB
- LPA
- Conservation Area Listed Building Local Planning Authority National Park NP RPG
- Registered Park and Garden Scheduled Monument SM
- UA Unitary Authority WHS World Heritage Site

HERITAGE AT RISK 2015 / EAST MIDLANDS / BOLSOVER / CHESTERFIELD



A large parish church of late CI3 with CI4, CI7 and C20 contributions. St Mary's was devastated by fires in the 1890s and the 1960s and has more recently suffered significant subsidence as a result of past mining activities. Tower underpinning of c1990 has deteriorated, the chamber is damp and tower and spire masonry requires significant re-pointing and localised repair. A repair project has been developed with a Heritage Lottery Fund grant. It is hoped, funding permitting, that repairs - to include concrete treatment and localised masonry stitching should start by late summer 2015.

Contact: Amanda White 01572 737021

© Historic England

SITE NAME:	Bolsover, Old Bolsover		
DESIGNATION:	Conservation Area, 50 LBs, RPG grade II*, 3 SMs	NEW ENTRY?:	No
CONDITION:	Very bad	TREND:	Deteriorating
VULNERABILITY:	Medium	CONTACT:	Kim Wyatt (LPA) 01246 242288
SITE NAME:	Clowne, Clowne / Whitwell		
DESIGNATION:	Conservation Area, 5 LBs, SM	NEW ENTRY?:	No
DESIGNATION: CONDITION:	Conservation Area, 5 LBs, SM Very bad	NEW ENTRY?: TREND:	No Deteriorating
	, ,		

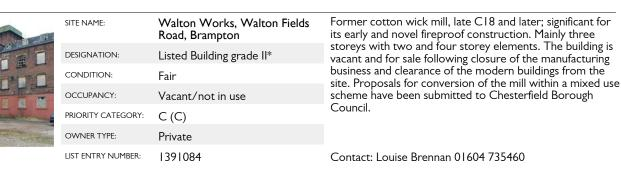
CHESTERFIELD

1	SITE NAME:	Brampton Manor Barn, Old Hall Road	Medieval barn. Massive cruck trusses under stone / slate roof. Multiple slate failures allowing water to penetrate
	DESIGNATION:	Scheduled Monument and Listed Building grade II	and significant cracking (historic) to gable elevation. Lower section of rear wall damp no doubt due to adjacent land at a higher level and C20 render / pebbledash application.
	CONDITION:	Poor	Historic England is discussing the condition and use of the building with the tenant and owner.
the Print of Long to South	OCCUPANCY:	Part occupied/part in use	
	PRIORITY CATEGORY:	C (C)	
20	OWNER TYPE:	Private	
gland	LIST ENTRY NUMBER:	1004600 and 1031926	Contact: Amanda White 01572 737021

No.	SITE NAME:	Gazebo at Brampton Manor, Old Hall Road, Brampton	Gazebo. Early C18 with stone slated 'fish scale' roof. The ground floor is used for storage. The upper floor has
	DESIGNATION:	Listed Building grade II*	suffered significant graffiti and some of the ceiling boarding is missing or otherwise defective. Slating appears to be in
	CONDITION:	Poor	fair order but the building is infested with ivy. There appears to be no rainwater goods (by design). The roof is
and the second	OCCUPANCY:	Part occupied/part in use	at risk of mechanical damage by adjacent tree growth and
	PRIORITY CATEGORY:	C (New entry)	the building is at risk of being totally shrouded in ivy if not managed or removed.
in the	OWNER TYPE:	Commercial company	
	LIST ENTRY NUMBER:	1088267	Contact: Amanda White 01572 737021

© Historic England

© Historic Engla



© Historic England

PRIORITY CATEGORIES

- Immediate risk of further rapid deterioration or loss of fabric; no
- solution agreed. Immediate risk of further rapid В deterioration or loss of fabric; solution agreed but not yet implemented.
- C Slow decay; no solution agreed.
- Slow decay; solution agreed but $\ \ F$ not yet implemented. Under repair or in fair to good

D

Е

repair, but no user identified; or under threat of vacancy with no obvious new user (applicable only to buildings capable of beneficial use).

Repair scheme in progress and (where applicable) end use or user identified; or functionally redundant buildings with new use agreed but not yet implemented.

NOTE Last year's priority category is shown in brackets (otherwise, New Entry is noted).

ABBREVIATIONS

- Conservation Area Listed Building LB
- LPA
- Local Planning Authority National Park NP
- RPG
- Registered Park and Garden Scheduled Monument SM
- ŬA

Unitary Authority World Heritage Site WHS

DERBYSHIRE DALES



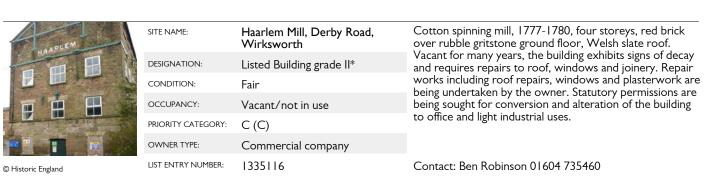
SITE NAME:	Cromford Mill, Buildings I, 17, 18, 26 and Aqueduct, Mill Road, Cromford	Cotton mills, built from 1771. Gritstone with Welsh slate roofs. The shells of all buildings have been largely repaired. Buildings 18 and 26 were the original mills on the site, with
DESIGNATION:	Listed Building grade I, CA, WHS	the former once five storeys, now three storeys. Plans for future use(s) of all buildings remain to be finalised, though a masterplan has been developed. Significant repair work and
CONDITION:	Fair	internal refurbishment has now been carried out on Building 17 and it is no longer at risk.
OCCUPANCY:	Part occupied/part in use	
PRIORITY CATEGORY:	E (E)	
OWNER TYPE:	Charity (heritage)	
LIST ENTRY NUMBER:	1248010	Contact: Eilis Scott 01629 653848



A share		Stable block and Coach House at Longford Hall Farm, Long Lane, Longford	Stable block circa 1760-65 attributed to the Derby architect Joseph Pickford. Red brickwork with stone dressings. Whitehurst of Derby clock on central pediment.
20	DESIGNATION:	Listed Building grade II*, CA	Fine stable interior with Tuscan columns. The building continues to deteriorate rapidly. Repeated incidents of
	CONDITION:	Very bad	heritage crime have caused damage to dressings, loss of historic fabric and water ingress.
1	OCCUPANCY:	Vacant/not in use	
	PRIORITY CATEGORY:	A (A)	
14	OWNER TYPE:	Private	
	LIST ENTRY NUMBER:	1281396	Contact: Ben Robinson 01604 735460

© Historic England

© Historic England



Stydd Hall and attached garden

wall, Stydd Lane, Yeaveley

Listed Building grade II*, SM

Poor

F (C)

Private

1204898

Occupied/in use

SITE NAME:

DESIGNATION:

CONDITION:

OCCUPANCY:

OWNER TYPE:

D

Е

PRIORITY CATEGORY:

LIST ENTRY NUMBER:

© Historic England



SITE NAME:	Church of St John, Long Lane, Alkmonton	Simple mid-C19 church of field pebbles with decorative tiled roofs. Internally there is a rare, high quality, painted
DESIGNATION:	Listed Place of Worship grade II	scheme; plaster ceilings are painted in imitation of timber, the chancel arch, window and door surrounds are painted
CONDITION:	Poor	in imitation of ashlar. There is a long history of movement and a Heritage Lottery Fund grant was awarded for
PRIORITY CATEGORY:	C (C)	extensive development work in 2011. Structural
OWNER TYPE:	Religious organisation	monitoring, drainage surveys, paint and tree assessments completed. A second Heritage Lottery Fund grant has been
LIST ENTRY NUMBER:	1335021	awarded to develop a repair grant.
		Contact: Amanda White 01572 737021

© Historic England

PRIORITY CATEGORIES

- Immediate risk of further rapid deterioration or loss of fabric; no
- solution agreed. Immediate risk of further rapid В deterioration or loss of fabric; solution agreed but not yet implemented.
- С Slow decay; no solution agreed.
- Slow decay; solution agreed but $\ \ F$ not yet implemented. Under repair or in fair to good
- repair, but no user identified; or under threat of vacancy with no obvious new user (applicable only to buildings capable of beneficial use)

Repair scheme in progress and (where applicable) end use or user identified; or functionally redundant buildings with new use agreed but not yet implemented.

NOTE Last year's priority category is shown in brackets (otherwise. New Entry is noted).

ABBREVIATIONS

Medieval tower house with C17 and circa 1840 alterations.

Historic England grant-aided urgent repairs of the main

England then grant aided further work to the attached

tower and garden wall. This repair work commenced in May 2015 and should be completed by mid-summer 2015.

coverings, ceiling repairs and rainwater disposal improvements) were completed in June 2014. Historic

Contact: Amanda White 01572 737021

house (comprising structural roof repairs, renewal of roof

- Conservation Area Listed Building
- LB I PA
- Local Planning Authority National Park NP
- RPG Registered Park and Garden Scheduled Monument
- SM
- UÁ Unitary Authority World Heritage Site WHS

HERITAGE AT RISK 2015 / EAST MIDLANDS / DERBYSHIRE DALES / EREWASH

	SITE NAME:	Church of St Peter, The Green, Edensor	Church, with fabric from C12 and C15. Rebuilt in 1867 by GG Scott. The condition of the church is generally good
	DESIGNATION:	Listed Place of Worship grade I, RPG grade I, CA	with the exception of the north nave wall. This is showing significant efflorescence, probably due to water ingress over a sustained period of time. Defective rainwater goods
and the second	CONDITION:	Poor	are thought to be the cause. Guttering to the north aisle has recently been renewed and the stonework is beginn
	PRIORITY CATEGORY:	C (C)	to dry out.
Hobi La	OWNER TYPE:	Religious organisation	
	LIST ENTRY NUMBER:	1088158	Contact: Jon Breckon 01604 735449
© Historic England			

SITE NAME:	Church of St Mary, Rakes Lane, Tissington and Lea Hall	Medieval C12 church with rebuilding in 1854, constructed of coursed limestone with gritstone dressings and slate
DESIGNATION:	Listed Place of Worship grade II*, CA	roofs. Fabric appears to be in good condition generally and the church is well maintained. However, there is localised damp staining including to the tympanum over the south
CONDITION:	Poor	door and the nave roof requires re-slating in the near future.
PRIORITY CATEGORY:	C (C)	
OWNER TYPE:	Religious organisation	
LIST ENTRY NUMBER:	0927	Contact: Jon Breckon 01604 735449

© Historic England

SITE NAME:	Bradley Park bowl barrow, Bradley		
DESIGNATION:	Scheduled Monument	LIST ENTRY NUMBER:	1008067
CONDITION:	Extensive significant problems	TREND:	Declining
PRINCIPAL VULNERABILITY:	Arable ploughing	NEW ENTRY?:	No
OWNER TYPE:	Private	CONTACT:	Ben Robinson 01604 735460
SITE NAME:	Wyaston hlaew, Edlaston and Wyaston		
DESIGNATION:	Scheduled Monument	LIST ENTRY NUMBER:	1009099
CONDITION:	Extensive significant problems	TREND:	Declining
PRINCIPAL VULNERABILITY:	Arable ploughing	NEW ENTRY?:	No
OWNER TYPE:	Private	CONTACT:	Ben Robinson 01604 735460
EREWASH			
SITE NAME:	Ilkeston Town Centre, Ilkeston		
DESIGNATION:	Conservation Area, 11 LBs	NEW ENTRY?:	Yes
CONDITION:	Poor	TREND:	Deteriorating
VULNERABILITY:	Low	CONTACT:	James White (LPA) 0115 9072244
SITE NAME:	Long Eaton Town Centre, Long Eaton		
DESIGNATION:	Conservation Area, 7 LBs	NEW ENTRY?:	Yes
CONDITION:	Poor	TREND:	Deteriorating
VULNERABILITY:	Medium	CONTACT:	James White (LPA) 0115 9072244
SITE NAME:	Morley		
DESIGNATION:	Conservation Area, 9 LBs, SM	NEW ENTRY?:	Yes
CONDITION:	Poor	TREND:	Deteriorating
VULNERABILITY:	Medium	CONTACT:	James White (LPA) 0115 9072244

PRIORITY CATEGORIES

Immediate risk of further rapid deterioration or loss of fabric; no А

- Immediate risk of further rapid deterioration or loss of fabric; solution agreed but not yet В implemented.
- C Slow decay; no solution agreed.

 D Slow decay; solution agreed but F not yet implemented.
 E Under repair or in fair to good repair, but no user identified; or under threat of vacancy with no obvious new user (applicable only to buildings capable of beneficial use) use).

Repair scheme in progress and (where applicable) end use or user identified; or functionally redundant buildings with new use agreed but not yet implemented.

NOTE Last year's priority category is shown in brackets (otherwise, New Entry is noted).

- CA Conservation Area LB Listed Building LPA Local Planning Authon NP National Park RPG Registered Park and 0 SM Scheduled Monumen UA Unitary Authority WHS World Heritage Site Conservation Area Listed Building Local Planning Authority National Park Registered Park and Garden Scheduled Monument

HERITAGE AT RISK 2015 / EAST MIDLANDS / HIGH PEAK

HIGH PEAK

SITE NAME:	The Crescent, Buxton	1780-1790. Lodging Houses and hotel designed by John
DESIGNATION:	Listed Building grade I, RPG grade II, CA	Carr of York for the 5th Duke of Devonshire as part of the speculative development of Buxton as a spa resort. External repairs were completed 1993-96 after
CONDITION:	Poor	intervention by the Secretary of State. Permission has been given to convert to a luxury spa hotel. The scheme has
OCCUPANCY:	Vacant/not in use	attracted substantial funding from Heritage Lottery Fund
PRIORITY CATEGORY:	D (D)	and Historic England. Work on a first phase enabling contract is now complete and the envelope of the Pump
OWNER TYPE:	Local authority, multiple owners	Room has been repaired. The main repair and conversion is anticipated to start in 2015.
LIST ENTRY NUMBER:	1257876	Contact: Louise Brennan 01604 735460

© Historic England Archive

© Historic England

© Historic England



	SITE NAME:	Stodhart Tunnel, Hayfield Road, Chapel-en-le-Frith	Tramway tunnel entrance, 1796. Considered to be oldest surviving rail-related tunnel in the world. Some stones
	DESIGNATION:	Listed Building grade II*	missing, repointing and vegetation removal needed. Water penetrating the tunnel roof and attached walls are bowing
	CONDITION:	Poor	due to tree roots. Concern over the distorted tunnel lining which requires propping. Local trust formed to take
	OCCUPANCY:	N/A	forward repairs, they have referred land ownership
	PRIORITY CATEGORY:	B (B)	problems to Land Registry.
	OWNER TYPE:	Private	
	LIST ENTRY NUMBER:	1334843	Contact: Jon Breckon 01604 735449

Cowdale Quarry retains elements of the complete SITE NAME: Cowdale quarry, limestone extraction and processing site, King Sterndale industrial process of lime quarrying and processing within their original setting. Some of the standing structures are in a very bad condition. Intrusive tree and scrub growth is DESIGNATION: Scheduled Monument widespread. A new planning application for a major mineral water bottling plant has been submitted. CONDITION: Very bad OCCUPANCY: N/A PRIORITY CATEGORY: A (A) OWNER TYPE: Private LIST ENTRY NUMBER: 1399726 Contact: Ben Robinson 01604 735460

-	SITE NAME:	Torr Vale Mill, New Mills	CA Proposals for comprehensive repair and re-use have not yet come to fruition. However, the owner runs a manufacturing business in part of one block and is converting another range of buildings to holiday
1	DESIGNATION:	Listed Building grade II*, CA	Proposals for comprehensive repair and re-use have not yet come to fruition. However, the owner runs a
	CONDITION:	Very bad	
	OCCUPANCY:	Part occupied/part in use	accommodation. Historic England worked with the owner
SPECIAL C	PRIORITY CATEGORY:	B (B)	to complete a condition survey of the roof of building B. Preferred repair options have been identified.
	OWNER TYPE:	Commercial company	
No. The g	LIST ENTRY NUMBER:	972	Contact: Ben Robinson 01604 735460

© Historic England



SITE NAME:	Terminal (trans-shipment) Warehouse, Peak Forest Canal, Whaley Bridge	Stone built warehouse of three bays dated 1832. Central bay straddles canal, outer bays formerly housed northern terminus sidings of the Cromford & High Peak Railway. The
DESIGNATION:	Listed Building grade II*, CA	building is currently vacant. The Canal and River Trust are now exploring options for re-use with the Local Authority
CONDITION:	Fair	and Historic England.
OCCUPANCY:	Vacant/not in use	
PRIORITY CATEGORY:	C (C)	
OWNER TYPE:	Charity (heritage)	
LIST ENTRY NUMBER:	1088081	Contact: Rosemary Thompson 01604 735460

© Historic England

PRIORITY CATEGORIES

- Immediate risk of further rapid deterioration or loss of fabric; no А
- solution agreed. Immediate risk of further rapid deterioration or loss of fabric; В solution agreed but not yet implemented.
- C Slow decay; no solution agreed.
- Slow decay; solution agreed but F not yet implemented. Under repair or in fair to good repair, but no user identified; or under threat of vacancy with no

D

Е

use).

Repair scheme in progress and (where applicable) end use or user identified; or functionally redundant buildings with new use agreed but not yet implemented. obvious new user (applicable only to buildings capable of beneficial

NOTE Last year's priority category is shown in brackets (otherwise, New Entry is noted).

- CA LB
- LPA
- Conservation Area Listed Building Local Planning Authority National Park
- NP RPG Registered Park and Garden Scheduled Monument
- SM
- UA Unitary Authority WHS World Heritage Site

HERITAGE AT RISK 2015 / EAST MIDLANDS / HIGH PEAK / NORTH EAST DERBYSHIRE

DESIGNATION:

CONDITION:

OWNER TYPE:

PRIORITY CATEGORY:

LIST ENTRY NUMBER:

A THE ST	SITE NAME:	Christ Church, Macclesfield Road, Burbage	A large church of Romanesque Revival style dating from 1860. The building, by Henry Currey, was funded by the
1911	DESIGNATION:	Listed Place of Worship grade II	seventh Duke of Devonshire. Repairs to the south aisle and north slope of the nave have recently been completed
	CONDITION:	Poor	following a fundraising campaign. The church was awarded a grant from the Listed Places of Worship Roof Fund in
	PRIORITY CATEGORY:	B (A)	March, and re-roofing of the chancel, organ chamber and
1111-	OWNER TYPE:	Religious organisation	north east vestry roof is planned this year. The interior suffers from significant condensation.
	LIST ENTRY NUMBER:	1259182	Contact: Jon Breckon 01604 735449

© Historic England

	SITE NAME:	Church of St Edmund, Back Street, Castleton	Parish church of C12 origin with later fabric. The nave roof structure is exposed and has modern infill panels.
	DESIGNATION:	Listed Place of Worship grade II*, CA	Rainwater disposal is problematic; there are large damp patches internally and significant condensation sometimes occurs. The nave roof was re-covered with Historic
111110	CONDITION:	Poor	England and Heritage Lottery Fund Repair Grant funding in c1996. Remedial work was also funded in 2010. A
	PRIORITY CATEGORY:	C (C)	Heritage Lottery Fund grant for further investigative wo
	OWNER TYPE:	Religious organisation	was declined in 2013. Historic England continues to liaise with the Parochial Church Council to find a positive
© Historic England	LIST ENTRY NUMBER:	1087866	solution.
			Contact: Jon Breckon 01604 735449
4	SITE NAME:	Church of the Holy Trinity, Grindsbrook Main Street, Edale	Parish church built in 1885-6 by W Dawes, with the tower completed in 1890. It is constructed of coursed squared
2004			and rock-faced gritstone with gritstone dressings and tiled

Listed Place of Worship grade II,

CA

Poor

C (New entry)

1334535

Religious organisation

and rock-faced gritstone with gritstone dressings and tiled roofs. Generally well maintained church and grounds but there are clear failures in the south nave roof coverings and rainwater disposal goods. A repair project is being developed with a Heritage Lottery Fund grant (awarded 2014).

Contact: Amanda White 01572 737021

© Historic England

SITE NAME:	Howard Town, Glossop		
DESIGNATION:	Conservation Area, 2 LBs	NEW ENTRY?:	Yes
CONDITION:	Very bad	TREND:	Unknown
VULNERABILITY:	Low	CONTACT:	Joanne Brooks (LPA) 0345 129 77 77

NORTH EAST DERBYSHIRE

	10		
TT.	24.0.2		27
	the second	3	TE
书	t de		主

	SITE NAME:	Coke ovens, Dronfield
7	DESIGNATION:	Scheduled Monument
	CONDITION:	Very bad
	OCCUPANCY:	N/A
-	PRIORITY CATEGORY:	D (D)
Z	OWNER TYPE:	Private
	LIST ENTRY NUMBER:	1018379

Coke ovens, C19. Divided ownership and in gradual decline. Conservation plan and commissioned survey completed but future management remains unresolved.

Contact: Ben Robinson 01604 735460

© Historic England

PRIORITY CATEGORIES

Immediate risk of further rapid deterioration or loss of fabric; no А

D

Е

use).

- solution agreed. Immediate risk of further rapid deterioration or loss of fabric; В solution agreed but not yet implemented.
- C Slow decay; no solution agreed.
- Slow decay; solution agreed but F not yet implemented.

Repair scheme in progress and (where applicable) end use or user identified; or functionally redundant buildings with new use agreed but not yet implemented. Under repair or in fair to good repair, but no user identified; or under threat of vacancy with no obvious new user (applicable only to buildings capable of beneficial

NOTE Last year's priority category is shown in brackets (otherwise, New Entry is noted).

- Conservation Area Listed Building Local Planning Authority National Park CA LB
- LPA
- NP RPG
- Registered Park and Garden Scheduled Monument SM
- UA Unitary Authority WHS World Heritage Site

HERITAGE AT RISK 2015 / EAST I	MIDLANDS / NORTH EA	ST DERBYSHIRE / PEAK DISTRICT (NP)			
	SITE NAME:	Church of St John the Evangelist, Eckington	Church dating from 1838-40. The chancel is used for worship and the remainder of the building for community		
	DESIGNATION:	Listed Place of Worship grade II, CA	grass and moss to	lipped slates, blocked gutters and gulleys o north roofs, woody growths in tower eded saplings and some ivy growth at wa	
A SAME	CONDITION:	Poor	bases and signific	ant ivy growth up the east face of the	
Contract Disease in the local distance	PRIORITY CATEGORY:	C (C)	tower. There are many significant open joints in ma particularly to the tower, tower parapets and aisle e		
	OWNER TYPE:	Religious organisation	masonry. The west wall of the north aisle has suffered movement. A grant from the Listed Places of Worship		
	LIST ENTRY NUMBER:	1054778	Roof Fund was a	warded in March 2015.	
© Historic England			Contact: Jon Bre	ckon 01604 735449	
SITE NAME:	Ruins of Trinity (Chapel, Brackenfield			
DESIGNATION:	Scheduled Monur	nent, LB grade II	LIST ENTRY NUMBER:	1007037	
CONDITION:	Extensive significa	nt problems	TREND:	Declining	
PRINCIPAL VULNERABILITY:	Scrub/tree growt	h	NEW ENTRY ?:	No	
OWNER TYPE:	Private		CONTACT:	Ben Robinson 01604 735460	
SITE NAME:	Clay Cross Towr	n Centre, Clay Cross			
DESIGNATION:	Conservation Are	ea, LB grade II	NEW ENTRY?:	No	
CONDITION:	Very bad		TREND:	Improving	
VULNERABILITY:	High		CONTACT:	Lisa Walton (LPA) 01246 217180	
SITE NAME:	Eckington and Re	nishaw Park, Eckington, Eckington	/ Killamarsh		
DESIGNATION:	Conservation Are	ea, 38 LBs, RPG grade I, part in SM	NEW ENTRY?:	No	
CONDITION:	Very bad		TREND:	Improving	
VULNERABILITY:	Medium		CONTACT:	Lisa Walton (LPA) 01246 217180	
SITE NAME:	Morton				
DESIGNATION:	Conservation Are	ea, 5 LBs	NEW ENTRY?:	No	
CONDITION:	Poor		TREND:	No significant change	
VULNERABILITY:	High		CONTACT:	Lisa Walton (LPA) 01246 217180	
PEAK DISTRICT (NP)					
SITE NAME:	Padley Hall: a me	dieval great house, Grindleford, De	erbyshire Dales		
DESIGNATION:	Scheduled Monur	nent, LB grade I, part in CA	LIST ENTRY NUMBER:	1017587	
CONDITION:	Generally satisfac problems	tory but with minor localised	TREND:	Improving	
PRINCIPAL VULNERABILITY:	Other		NEW ENTRY?:	Yes	
OWNER TYPE:	Religious organisa	tion	CONTACT:	Amanda White 01572 737021	
SITE NAME:	Alport smelt mill	, Harthill, Derbyshire Dales			
DESIGNATION:	Scheduled Monur	nent	LIST ENTRY NUMBER:	1009704	

SITE NAME:	Padley Hall: a medieval great house, Grindleford, Derbyshire Dales		
DESIGNATION:	Scheduled Monument, LB grade I, part in CA	LIST ENTRY NUMBER:	1017587
CONDITION:	Generally satisfactory but with minor localised problems	TREND:	Improving
PRINCIPAL VULNERABILITY:	Other	NEW ENTRY?:	Yes
OWNER TYPE:	Religious organisation	CONTACT:	Amanda White 01572 737021
SITE NAME:	Alport smelt mill, Harthill, Derbyshire Dales		
SITE NAME: DESIGNATION:	Alport smelt mill, Harthill, Derbyshire Dales Scheduled Monument	LIST ENTRY NUMBER:	1009704
		LIST ENTRY NUMBER: TREND:	1009704 Declining
DESIGNATION:	Scheduled Monument		

PRIORITY CATEGORIES

Immediate risk of further rapid deterioration or loss of fabric; no А

- B Immediate risk of further rapid deterioration or loss of fabric; solution agreed.
 C Slow decay; no solution agreed.

use).

D Slow decay; solution agreed but F not yet implemented.
 E Under repair or in fair to good repair, but no user identified; or under threat of vacancy with no obvious new user (applicable only to buildings capable of beneficial use)

Repair scheme in progress and (where applicable) end use or user identified; or functionally redundant buildings with new use agreed but not yet implemented.

NOTE Last year's priority category is shown in brackets (otherwise, New Entry is noted).

- CA Conservation Area LB Listed Building LPA Local Planning Authon NP National Park RPG Registered Park and 0 SM Scheduled Monumen UA Unitary Authority WHS World Heritage Site Conservation Area Listed Building Local Planning Authority National Park Registered Park and Garden Scheduled Monument

LIST ENTRY NUMBER:

SITE NAME:

DESIGNATION:

DESIGNATION:

CONDITION:

OCCUPANCY:

OWNER TYPE:

PRIORITY CATEGORY:

LIST ENTRY NUMBER:

SOUTH DERBYSHIRE



SITE NAME Coalbrookdale footbridge, (on former Egginton Estate), Egginton DESIGNATION: Listed Building grade II* CONDITION: Very bad OCCUPANCY: N/A PRIORITY CATEGORY: A (A) OWNER TYPE: Private

1140125

Footbridge, 1812. Cast-iron curved bridge. Bears the inscription 'Coalbrookdale 1812'. Structurally unsound. Sections of the ironwork are missing or corroded. The upstream flood arches have partially collapsed. The brick abutment walls are in need of consolidation and repair and the sluice gate appears to be non-functional. Initial discussions held with the landowner about options and funding.

Contact: Jon Breckon 01604 735449

© Historic England



SITE NAME:	Elvaston Castle, Borrowash Road, Elvaston	Country house, 1633, altered C18 and early C19, has formal gardens to the south, south east, pleasure grounds
DESIGNATION:	Listed Building grade II*, RPG grade II*	to the north and north east, and a range of courtyards and outbuildings to the west. Gardens were laid out 1830-1851 by William Barron. Permanent repairs to garden structures,
CONDITION:	Fair	survey report and strategic options report all complete with grant from Historic England. A 10 year vision and Plan
OCCUPANCY:	Part occupied/part in use	for Elvaston has been produced. Roof repairs have been
PRIORITY CATEGORY:	C (C)	carried out and funding is being sought for a major repair and refurbishment project.
OWNER TYPE:	Local authority	
LIST ENTRY NUMBER:	1334604	Contact: Ben Robinson 01604 735460

© Historic England



© South Derbyshire District Council



© Historic England

early C20 and used as offices of the Ministry of Agriculture, CONDITION: Fair Fisheries and Food from 1946 to 1986. The hall is now OCCUPANCY: Part occupied/part in use surrounded by poor quality C20 buildings. Roofs are in need of repair. PRIORITY CATEGORY: C (C) OWNER TYPE: Private LIST ENTRY NUMBER: 1088368 Contact: Jon Breckon 01604 735449 SITE NAME: Four bottle kilns at TG Greens Pottery, John Street, Church Gresley, Swadlincote

Shardlow Hall, London Road,

Shardlow and Great Wilne

Listed Building grade II*, CA

Listed Building grade II*

Vacant/not in use

Very bad

A (A)

Private

1280950

Four C19 pottery kilns and surrounding building complex. Buildings are vacant and have suffered from theft and damage to roof resulting in severe water ingress. Roof trusses are suffering from decay due to wetness and the truss ends are particularly at risk. If decay is allowed to continue there is a risk of collapse. Historic England has discussed proposals for consolidation and urgent repair with the owner and Local Planning Authority.

Small country house built in 1684. Some remodelling was undertaken in 1726 by Francis Smith of Warwick, and again

in 1768 by Joseph Pickford when Palladian flanking wings

were added. Was in use as a Preparatory school in the

Contact: Ben Robinson 01604 735460

n Derbyshire District Council	SITE NAME:	Swarkestone Bridge, Stanton by Bridge / Swarkestone	River bridge and causeway combine to form the largest surviving stone bridge in England. Spans River Trent.
	DESIGNATION:	Scheduled Monument and Listed Building grade I, part in CA	Medieval. Alterations in C18. Bridge at risk from the volume of traffic. Unacceptable damage to parapets occurring from regular road traffic accidents. Further traffic
	CONDITION:	Fair	calming measures and enforcement of weight restrictior are required. Repair and maintenance programme underway.
	OCCUPANCY:	N/A	
	PRIORITY CATEGORY:	F (F)	
	OWNER TYPE:	Local authority	
	LIST ENTRY NUMBER:	1007076 and 1088337	Contact: Ben Robinson 01604 735460

PRIORITY CATEGORIES

© South

- Immediate risk of further rapid deterioration or loss of fabric; no
- solution agreed. Immediate risk of further rapid В deterioration or loss of fabric; solution agreed but not yet implemented.
- С Slow decay; no solution agreed.
- Slow decay; solution agreed but F not yet implemented.

D

Е

- Under repair or in fair to good repair, but no user identified; or under threat of vacancy with no obvious new user (applicable only to buildings capable of beneficial use)
- Repair scheme in progress and (where applicable) end use or user identified; or functionally redundant buildings with new use agreed but not yet implemented.
- NOTE Last year's priority category is shown in brackets (otherwise, New Entry is noted).

- Conservation Area Listed Building LB
- I PA
- Local Planning Authority National Park NP
- Registered Park and Garden Scheduled Monument RPG
- SM ΪA
- Unitary Authority World Heritage Site WHS

HERITAGE AT RISK 2015 / EAST MIDLANDS / SOUTH DERBYSHIRE



© Historic England

© Historic England

	SITE NAME:	Remains of Swarkestone Old Hall, Derby Road, Swarkestone	Remains of Swarkestone Old Hall and complex of walls relating to the gardens of the Old Hall, CI 6. All buildings
	DESIGNATION:	ESIGNATION: Listed Building grade II*, RPG work particularly pre	are in a state of decay with dislodged bricks and stone work particularly prevalent to the tops of walls and in openings. Owner working with Natural England through
	CONDITION:	Poor	Environmental Stewardship Scheme to address these issues. Cows now replaced by sheep thereby reducing
	OCCUPANCY:	N/A	attrition to walls.
	PRIORITY CATEGORY:	D (D)	
erk.	OWNER TYPE:	E: Private	
	LIST ENTRY NUMBER:	1280604	Contact: Ben Robinson 01604 735460



SITE NAME:	Walton Hall, attached stables and garden wall, Main Street, Walton upon Trent	Small early C18 country house in red brick with stone detailing, a delightful symmetrical box. The house is generally in good condition, some repairs needed to
DESIGNATION:	Listed Building grade II*, CA	window joinery. The stables have structural cracks to brickwork, are generally in a poor state of repair and have
CONDITION:	Fair	no use. Grade II outbuildings are in a poor condition.
OCCUPANCY:	Part occupied/part in use	
PRIORITY CATEGORY:	C (C)	
OWNER TYPE:	Private	
LIST ENTRY NUMBER:	1159300	Contact: Rosemary Thompson 01604 735460
	DESIGNATION: CONDITION: OCCUPANCY: PRIORITY CATEGORY: OWNER TYPE:	and garden wall, Main Street, Walton upon TrentDESIGNATION:Listed Building grade II*, CACONDITION:FairOCCUPANCY:Part occupied/part in usePRIORITY CATEGORY:C (C)OWNER TYPE:Private

	SITE NAME:	Weston Hall, Main Street, Weston upon Trent	A large and ambitious country house c1625-30, which was only partly built. Reputedly used as a barracks for soldiers
	DESIGNATION:	Listed Building grade II*	when Civil War fighting broke out in Weston in 1644. The upper floors are vacant, and in need of repair, with decay in
	CONDITION:	Fair	floor structures. Permission for various works to upgrade the kitchen and bar facilities was granted in 2011. Whilst
	OCCUPANCY:	Part occupied/part in use	the business on the lower floors is doing well the upper floors remain unused.
	PRIORITY CATEGORY:	C (C)	
	OWNER TYPE:	Commercial company	
© South Derbyshire District Council	LIST ENTRY NUMBER:	1088352	Contact: Jon Breckon 01604 735449



© Historic England



	SITE NAME:	Church of St George and St Mary, Church Street, Church Gresley	Largely C14 church, incorporating part of a C12 monastic church. The tower is C15 and the rest is C18 and C19. The church lies to the north of a former colliery site and
	DESIGNATION:	Listed Place of Worship grade II*	there is a history of structural movement, including to the stair turret. A Heritage Lottery Fund grant was awarded in
	CONDITION:	Poor	March 2013 to develop a repair project. Grant aided wincluded tree management, localised drainage and turre
	PRIORITY CATEGORY:	C (D)	repairs completed in 2015. The condition of the
	OWNER TYPE:	Religious organisation	nave/chancel slate roof appears to be in poor condition and it is for this reason that St George's remains on the
	LIST ENTRY NUMBER:	1204963	Register.
			Contact: Amanda White 01572 737021
	SITE NAME:	All Saints Church, Dalbury, Dalbury Lees	Parish church dating from C13 with minor C18 alterations. Restored in 1844 and north aisle added. The stonework is
	DESIGNATION:	Listed Place of Worship grade II*	in poor condition with widespread use of cementitious pointing and areas of open jointing. The roofs on the nave
	CONDITION:	Poor	and chancel are in poor condition, along with the rainwater goods. Internally there is evidence of damp causing rot in
	PRIORITY CATEGORY:	D (C)	the box pews and deterioration of the pulpit and adjacent
		D It is a second s	area. Some repairs have been carried out.
	OWNER TYPE:	Religious organisation	

Contact: Jon Breckon 01604 735449

© Historic England

PRIORITY CATEGORIES

- Immediate risk of further rapid deterioration or loss of fabric; no А
- Immediate risk of further rapid deterioration or loss of fabric; solution agreed but not yet В implemented.
- C Slow decay; no solution agreed.

LIST ENTRY NUMBER:

 D Slow decay: solution agreed but F not yet implemented.
 E Under repair or in fair to good repair, but no user identified; or under threat of vacancy with no obvious new user (applicable only to buildings capable of beneficial use) use).

1334550

Repair scheme in progress and (where applicable) end use or user identified; or functionally redundant buildings with new use agreed but not yet implemented.

NOTE Last year's priority category is shown in brackets (otherwise, New Entry is noted).

- Conservation Area Listed Building Local Planning Authority National Park
- CA LB LPA NP RPG SM

 - Registered Park and Garden Scheduled Monument
- UA Unitary Authority WHS World Heritage Site

HERITAGE AT RISK 2015 / EAST MIDLANDS / SOUTH DERBYSHIRE

	SITE NAME:	Church of St Mary, Hatton Lane, Marston on Dove	Parish church dating from C13, early C14 and C15. Restored in C19. The church had significant ivy growth on
	DESIGNATION:	Listed Place of Worship grade I	the tower, particularly on the north side which had spread internally within the porch. There are significant problems
	CONDITION:	Very bad	with the high level stonework at tower parapet level and rainwater goods are in poor condition. A Heritage Lottery
	PRIORITY CATEGORY:	C (C)	Fund grant was awarded in 2014 to develop repair
	OWNER TYPE:	Religious organisation	proposals and development stage investigations and remedial work have taken place. Ivy has been removed
	LIST ENTRY NUMBER:	1334544	from the north and the stump treated. It is hoped repairs will commence in spring 2016.

© Historic England

© Historic England



	SITE NAME:	Church of St James, London Road, Shardlow and Great Wilne	Parish church, 1846, by HI Stevens consisting of four-bay nave with western tower and lower short chancel. There are various masonry defects including isolated open joints
	DESIGNATION:	Listed Place of Worship grade II, CA	and weathered stonework. Of greater concern are the numerous cracks to the second and third stages of the tower and through the tower parapet. There appears to be
	CONDITION:	Poor	a long history of cramp damage, some previous repairs have failed. Downpipes appear in fair order although there
	PRIORITY CATEGORY:	A (A)	is localised rust at joints and some gulleys are blocked.
	OWNER TYPE:	Religious organisation	
	LIST ENTRY NUMBER:	1088362	Contact: Jon Breckon 01604 735449

Contact: Amanda White 01572 737021



	SITE NAME:	Emmanuel Church, Church Street, Swadlincote	A cruciform plan church with polygonal east end, 1846, by HI Stevens. The masonry is generally sound, although there
	DESIGNATION:	Listed Place of Worship grade II, CA	is evidence of damp at low level. Sections of downpipe are missing, broken or displaced and some gulleys are blocked. There are numerous missing, slipped or displaced slates to
	CONDITION:	Very bad	all slopes. Internally, ceiling boards and internal plaster work has been affected by water ingress. A Heritage
	PRIORITY CATEGORY:	C (C)	Lottery Fund grant was awarded in late 2014 to
	OWNER TYPE:	Religious organisation	development a repair project.
	LIST ENTRY NUMBER:	1334524	Contact: Amanda White 01572 737021

© Historic England

SITE NAME:	Swarkestone Lows round barrow cemeter Lowes Farm, Swarkestone	ry and part of an aggregate f	ield system 300m north west of The
DESIGNATION:	Scheduled Monument	LIST ENTRY NUMBER:	1019060
CONDITION:	Extensive significant problems	TREND:	Declining
PRINCIPAL VULNERABILITY:	Arable ploughing	NEW ENTRY ?:	No
OWNER TYPE:	Private	CONTACT:	Ben Robinson 01604 735460
SITE NAME:	Twyford henge and Round Hill bowl barro	w, Twyford and Stenson	
DESIGNATION:	Scheduled Monument	LIST ENTRY NUMBER:	1011436
CONDITION:	Extensive significant problems	TREND:	Declining
PRINCIPAL VULNERABILITY:	Animal burrowing - moderate	NEW ENTRY ?:	No
OWNER TYPE:	Private	CONTACT:	Ben Robinson 01604 735460



	SITE NAME:	Elvaston Castle, Elvaston	A unique Victorian fantasy, the great work of designer
	DESIGNATION:	Registered Park and Garden grade II*, 19 LBs	William Barron, which showcased the use of native and exotic evergreen trees as a winter garden. Later one of the country's earliest country parks. High use and lack of
	CONDITION:	Generally unsatisfactory with major localised problems	investment over many years has seen major decline in the condition of infrastructure, built and planted features. Historic England has grant-aided repair to listed structures
	VULNERABILITY:	High	within the garden and appraisals to help inform the future
	TREND:	Declining	direction of site. Funding is being sought for a major project focusing on the castle and its service buildings.
OT BATA	NEW ENTRY?:	No	
	OWNER TYPE:	Mixed, multiple owners	
	LIST ENTRY NUMBER:	1000404	Contact: Ben Robinson 01604 735460

PRIORITY CATEGORIES

© Historic England

- Immediate risk of further rapid deterioration or loss of fabric; no А
- Immediate risk of further rapid deterioration or loss of fabric; solution agreed but not yet В
- implemented. C Slow decay; no solution agreed.
- D Slow decay; solution agreed but F not yet implemented.
 E Under repair or in fair to good repair, but no user identified; or under threat of vacancy with no obvious new user (applicable only to buildings capable of beneficial use) use).

Repair scheme in progress and (where applicable) end use or user identified; or functionally redundant buildings with new use agreed but not yet implemented.

NOTE Last year's priority category is shown in brackets (otherwise, New Entry is noted).

ABBREVIATIONS			
CA	Conservation Area		
LB	Listed Building		
I PA	Local Planning Auth		

- Local Planning Authority National Park Registered Park and Garden Scheduled Monument NP RPG SM
- UA Unitary Authority WHS World Heritage Site

LEICESTER, CITY OF (UA) Foundations of former Augustinian monastery founded in SITE NAME Abbey ruins, Abbey Park 1143. The ruins are located in Abbey grounds, added to Scheduled Monument and Listed northern end of the C19 public park in the 1930s. Precinct DESIGNATION Buildings - 3 grade I, part in RPG walls are in generally fair condition although further grade II* vegetation management and maintenance is required. The site includes grade I remains of Cavendish House, which is CONDITION: Fair also at risk. Work continues. OCCUPANCY: N/A PRIORITY CATEGORY: F (F) OWNER TYPE: Local authority © Historic England Archive 1012149 and 1074051: Contact: Ben Robinson 01604 735460 LIST ENTRY NUMBER: 1074052; 1361406 SITE NAME: County Court including remains Building on the site of Leicester Castle built by Robert Le of Leicester Castle - John Bossu c1168. The present brick facade dates to c1695. Converted to courts in 1856, now redundant. Slighted in O'Gaunts cellar, Castle Yard the Civil War. The John O'Gaunt cellar is in urgent need of Listed Building grade I and repair. Ingress of water placing the fabric at risk. A DESIGNATION Scheduled Monument conservation plan for the whole Court has been prepared, and the City Council is looking at options to bring about CONDITION: Fair the repair and re-use of the buildings. OCCUPANCY: Vacant/not in use PRIORITY CATEGORY: C (C) © Historic England OWNER TYPE: Local authority LIST ENTRY NUMBER: 1200622 and 1012147 Contact: Ben Robinson 01604 735460 Former HSBC bank, 1872-74 by Joseph Goddard in the HSBC Bank, 31, Granby Street, SITE NAME: French Gothic Revival style. Large banking hall with Leicester elaborate timber roof and fine stained glass. Consents are DESIGNATION: Listed Building grade II*, CA in place for internal and external alterations, including a new two storey extension. The main banking hall has yet to CONDITION: Fair be refurbished but is used as a temple. The upper floors OCCUPANCY. Part occupied/part in use remain vacant and the basement is in the process of being converted. The roofs have been repaired and the building PRIORITY CATEGORY: E (E) is now wind and water tight. OWNER TYPE: Commercial company LIST ENTRY NUMBER: 1074047 Contact: Ben Robinson 01604 735460 © Leicester City Council Former bank 1900-1902, by the Leicester architect S SITE NAME: Former Bank, 2, St Martins, Perkin Pick, in the Baroque Revival style. Later additions in Leicester monumental ashlar stone and fine internal fittings to **FH** DESIGNATION: Listed Building grade II*, CA commercial banking hall design. The upper floors are in residential use, but the main banking hall is empty. New CONDITION: Fair uses agreed, consents in place and repair works have been completed, though alterations to facilitate the new uses is OCCUPANCY: Part occupied/part in use still needed. PRIORITY CATEGORY: F (F) OWNER TYPE: Commercial company LIST ENTRY NUMBER: 1074810 Contact: Ben Robinson 01604 735460 © Leicester City Council

Immediate risk of further rapid deterioration or loss of fabric; no

D

Е

PRIORITY CATEGORIES

- solution agreed. Immediate risk of further rapid deterioration or loss of fabric; solution agreed but not yet implemented.
- Slow decay; no solution agreed. С

Slow decay; solution agreed but F not yet implemented.

Under repair or in fair to good repair, but no user identified; or under threat of vacancy with no obvious new user (applicable only to buildings capable of beneficial use)

Repair scheme in progress and (where applicable) end use or user identified; or functionally redundant buildings with new use agreed but not yet implemented.

NOTE Last year's priority category is shown in brackets (otherwise. New Entry is noted).

ABBREVIATIONS

- Conservation Area Listed Building
- LB I PA
- Local Planning Authority National Park NP
- Registered Park and Garden Scheduled Monument RPG
- SM ΪA
- Unitary Authority World Heritage Site WHS

14

HERITAGE AT RISK 2015 / EAST MIDLANDS / LEICESTER, CITY OF (UA)

-	SITE NAME:	St Saviour's Church, St Saviour's Road, Leicester	Former church built 1875-7 by Sir GG Scott. Brick in the Early English style with a broach spire, gable and rose
	DESIGNATION:	Listed Building grade II*	window which dominates the locality. No longer in ecclesiastical use and vacant. There are some structural
	CONDITION:	Poor	issues and its future use remains uncertain.
- I - He	OCCUPANCY:	Vacant/not in use	
	PRIORITY CATEGORY:	C (C)	
	OWNER TYPE:	Religious organisation	
	LIST ENTRY NUMBER:	1074774	Contact: Ben Robinson 01604 735460

© Historic England

© Historic England

	SITE NAME:	Magazine Gateway Regimental Museum, The Newarke, Leicester	The Eastern Gate of The Newarke, a fortified religious college, built circa 1410. Last used as a regimental museum but vacant since 1999. The City Council has drafted a
	DESIGNATION:	Scheduled Monument and Listed Buildings - 3 grade I; I grade II, 13 LBs	conservation statement and options appraisal to guide its re-use. Some repairs undertaken in 2011.
	CONDITION:	Fair	
	OCCUPANCY:	Vacant/not in use	
	PRIORITY CATEGORY:	E (E)	
	OWNER TYPE:	Local authority	
	LIST ENTRY NUMBER:	1012147 and 1200622; 1184902; 1074069; 1200655	Contact: Ben Robinson 01604 735460

	SITE NAME:	Church of St Mary De Castro, Castle Yard, Leicester	Founded c1107 as a collegiate chapel attached to Leicester Castle. Fabric dates from early C13 and C14, with later
	DESIGNATION:	Listed Place of Worship grade I, SM	C15 and C18 alterations, and 1853-4 restoration by Sir George Gilbert Scott. A Heritage Lottery Fund grant was awarded in 2011 for a detailed assessment of the spire which was known to be in poor condition. The condition of masonry was such that urgent dismantling was
	CONDITION:	Poor	
	PRIORITY CATEGORY:	C (C)	necessary. This commenced in late 2013 and was
	OWNER TYPE:	Religious organisation	completed in summer 2014. Discussions have commenced regarding proposals for a new spire and improved facilities.
HILL WE WANTED TO THE	LIST ENTRY NUMBER:	1074070	Contact: Eilis Scott 01629 653848
© Historic England			

© Historic England

© Historic England

Synagogue and schoolrooms by A Wakerley, 1897-8 and SITE NAME: Leicester Hebrew Congregation, Highfield Street, 1901 with C20 fire escape. Tower dome roof coverings were defective and the fire escape has suffered Leicester considerable movement. Subsoil is clay and there is a large DESIGNATION: Listed Place of Worship grade II tree close by. A Heritage Lottery Repair grant was awarded in March 2012 for investigations and urgent CONDITION: Poor repairs to the fire escape, tower and domed roof. Tower PRIORITY CATEGORY: A (A) and roof repairs were completed in summer 2014. The structural repair of the fire escape has been postponed in OWNER TYPE: Religious organisation anticipation of a larger scheme to improve access to the synagogue generally. LIST ENTRY NUMBER: 1389696 Contact: Amanda White 01572 737021 Built in 1823-7 by William Parsons; the chancel was added SITE NAME: Serbian Orthodox Church of St George, Rutland Street,

by Sir Arthur Blomfield in 1879. Now in use as a Serbian Órthodox place of worship in the centre of Leicester. Work to roof coverings and timber repairs, rainwater Listed Place of Worship grade goods and drainage was funded in two phases via Heritage Lottery Fund Repair Grants, completed in 2014. Some work to stonework and gutters to the chancel is still needed. The church fabric remains at risk from water penetration caused by the blockages of the high level rainwater disposal system, due to the proximity of churchyard trees which are not being adequately managed.

Contact: Penny Evans 01604 735415

PRIORITY CATEGORIES

- Immediate risk of further rapid deterioration or loss of fabric; no
- solution agreed. Immediate risk of further rapid В deterioration or loss of fabric; solution agreed but not yet implemented.
- С Slow decay; no solution agreed.
- Slow decay; solution agreed but F not yet implemented.

DESIGNATION:

CONDITION:

OWNER TYPE:

D

Е

PRIORITY CATEGORY:

LIST ENTRY NUMBER:

Leicester

II*, CA

Fair

C (A)

1299776

Religious organisation

Under repair or in fair to good repair, but no user identified; or under threat of vacancy with no obvious new user (applicable only to buildings capable of beneficial use)

Repair scheme in progress and (where applicable) end use or user identified; or functionally redundant buildings with new use agreed but not yet implemented.

NOTE Last year's priority category is shown in brackets (otherwise. New Entry is noted).

ABBREVIATIONS

- Conservation Area Listed Building LB
- I PA

ΪA

- Local Planning Authority National Park NP
- Registered Park and Garden Scheduled Monument RPG
- SM
- Unitary Authority World Heritage Site WHS

HERITAGE AT RISK 2015 / EAST MIDLANDS / LEICESTER, CITY OF (UA) / BLABY

har -	SITE NAME:	Church of St Peter, St Peter's Road, Leicester	Church, 1872-79 by GE Street in a Gothic style. A fan scaffold has been erected over the west (main) door to
	DESIGNATION:	Listed Place of Worship grade II	protect occupants from falling fragments. The tower stair appears to have moved and its roof covering is in poor
	CONDITION:	Very bad	condition. Slated roofs appear to be in poor condition generally; there is some slate slippage and water ingress at
	PRIORITY CATEGORY:	A (A)	abutments. Roof coverings are at an age whereby re-
	OWNER TYPE:	Religious organisation	covering is thought likely. Drains are thought to be defective. An application has been made to the Heritage
the same the	LIST ENTRY NUMBER:	1361047	Lottery Fund for a repair grant.
			Contact: Eilis Scott 01629 653848

© Historic England

SITE NAME:	All Saints, Leicester		
DESIGNATION:	Conservation Area	NEW ENTRY?:	No
CONDITION:	Very bad	TREND:	Improving
VULNERABILITY:	Low	CONTACT:	Sam Peppin Vaughan (LPA) 0116 252 7293
SITE NAME:	Churchgate, Leicester		
DESIGNATION:	Conservation Area	NEW ENTRY ?:	No
CONDITION:	Very bad	TREND:	Deteriorating significantly
VULNERABILITY:	Low	CONTACT:	Sam Peppin Vaughan (LPA) 0116 252 7293
SITE NAME:	Greyfriars, Cathedral Guildhall, Leicester		
DESIGNATION:	Conservation Area, LB grade II*	NEW ENTRY ?:	No
CONDITION:	Very bad	TREND:	Improving significantly
VULNERABILITY:	Low	CONTACT:	Sam Peppin Vaughan (LPA) 0116 252 7293
SITE NAME:	Market Place, Leicester		
DESIGNATION:	Conservation Area	NEW ENTRY ?:	No
CONDITION:	Very bad	TREND:	Improving
VULNERABILITY:	Low	CONTACT:	Sam Peppin Vaughan (LPA) 0116 252 7293

LEICESTERSHIRE

BLABY

	SITE NAME:	St Peters Church, Church Lane, Whetstone	Parish church, with C13 and C14 fabric and alterations in the C15. Restored in 1856 and further work carried out in
	DESIGNATION:	Listed Place of Worship grade I	1895-7 following the collapse of the spire. South slated roofs and associated rainwater goods have recently been repaired with a Heritage Lottery Fund grant. Further repairs to rainwater goods serving the north nave are planned shortly.
100	CONDITION:	Fair	
· · ·	PRIORITY CATEGORY:	F (D)	
	OWNER TYPE:	Religious organisation	
	LIST ENTRY NUMBER:	1245457	Contact: Amanda White 01572 737021

© Historic England

Immediate	risk of further rapid	
deterioratio	on or loss of fabric; no	

solution agreed. Immediate risk of further rapid deterioration or loss of fabric; solution agreed but not yet В

PRIORITY CATEGORIES

А

- implemented. C Slow decay; no solution agreed.
- D Slow decay; solution agreed but F not yet implemented.
 E Under repair or in fair to good repair, but no user identified; or under threat of vacancy with no obvious new user (applicable only to buildings capable of beneficial use) use).

Repair scheme in progress and (where applicable) end use or user identified; or functionally redundant buildings with new use agreed but not yet implemented.

NOTE Last year's priority category is shown in brackets (otherwise, New Entry is noted).

- CA Conservation Area LB Listed Building LPA Local Planning Authon NP National Park RPG Registered Park and 0 SM Scheduled Monumen UA Unitary Authority WHS World Heritage Site

 - Conservation Area Listed Building Local Planning Authority National Park Registered Park and Garden Scheduled Monument

HERITAGE AT RISK 2015 / EAST MIDLANDS / CHARNWOOD

OWNER TYPE:

LIST ENTRY NUMBER:

CHARNWOOD



SITE NAME The Temple of Venus, Garendon Park, Ashby Road, Loughborough Listed Building grade II*, RPG DESIGNATION: grade II CONDITION: Fair OCCUPANCY. Vacant/not in use PRIORITY CATEGORY: C (C)

Private

1116109

Temple designed by Ambrose Phillipps, 1730s. Located in open parkland, one kilometre SSW of site of Garendon Hall. Aligned on triumphal arch to west along avenue of alternating deciduous and coniferous trees. Temple not used, but in fair condition although not regularly maintained.

Contact: Ben Robinson 01604 735460

© Historic England

© Historic England



	SITE NAME:	The Triumphal Arch, Garendon Park, Ashby Road, Loughborough	Triumphal entrance archway designed by Ambrose Phillipps, 1730s. Located on edge of pleasure grounds around White Lodge, 1100 metres south west of site of	
	DESIGNATION:	Listed Building grade I, RPG grade II	Garendon Hall. Aligned on Temple of Venus to east alor avenue of alternating deciduous and coniferous trees. Ar and lodge in fair condition although not regularly	
	CONDITION:	Fair	maintained.	
	OCCUPANCY:	N/A		
	PRIORITY CATEGORY:	C (C)		
	OWNER TYPE:	Private		
	LIST ENTRY NUMBER:	1361136	Contact: Ben Robinson 01604 735460	

SITE NAME: Taylor's Bell Foundry (on east Bell foundry, 1859, with later C19 and early C20 additions side of Cobden Street), and alterations. The only historic purpose-built bell foundry in England still in use for bell making. Roof coverings in Freehold Street, Loughborough poor condition and there is evidence of water ingress. A DESIGNATION: Listed Building grade II* condition survey, part funded by a Historic England grant, was completed in the autumn of 2013. A further grant CONDITION: Poor application to tackle emergency repairs is anticipated. OCCUPANCY: Preliminary discussions have been held with the Heritage Occupied/in use Lottery Fund regarding a major access project. PRIORITY CATEGORY: C (C) OWNER TYPE: Commercial company LIST ENTRY NUMBER: 1236293 Contact: Amanda White 01572 737021

© Historic England



Bell foundry, 1859, with later C19 and early C20 additions SITE NAME: Taylor's Bell Foundry (on west side of Cobden Street), and alterations. The only historic purpose-built bell foundry in England still in use for bell making. Roof Freehold Street, Loughborough coverings in poor condition and there is evidence of water DESIGNATION: Listed Building grade II* ingress. A condition survey, part funded by a Historic England grant, was completed in the autumn of 2013. A CONDITION: Poor further grant application to tackle emergency repairs is anticipated. Preliminary discussions have been held with the OCCUPANCY: Occupied/in use Heritage Lottery Fund regarding a major access project. PRIORITY CATEGORY: C (C) OWNER TYPE: Commercial company LIST ENTRY NUMBER: 1264685 Contact: Amanda White 01572 737021

© Historic England

PRIORITY CATEGORIES

- Immediate risk of further rapid deterioration or loss of fabric; no
- solution agreed. Immediate risk of further rapid В deterioration or loss of fabric; solution agreed but not yet implemented.
- С Slow decay; no solution agreed.
- Slow decay; solution agreed but F not yet implemented.

D

Е

Under repair or in fair to good repair, but no user identified; or under threat of vacancy with no obvious new user (applicable only to buildings capable of beneficial use)

Repair scheme in progress and (where applicable) end use or user identified; or functionally redundant buildings with new use agreed but not yet implemented.

NOTE Last year's priority category is shown in brackets (otherwise, New Entry is noted).

- Conservation Area Listed Building
- LB I PA
- Local Planning Authority National Park NP
- RPG Registered Park and Garden Scheduled Monument
- SM ΪA
- Unitary Authority World Heritage Site WHS

A	SITE NAME:	Ulverscroft Priory ruins, Priory Lane, Ulverscroft	The Priory of St Mary was founded in 1134 by Robert, Earl of Leicester, and was later taken over by the Augustinian	
	DESIGNATION:	Scheduled Monument and Listed Building grade I	order in 1174. Visible remains date to C13, C14 and C15. Parts of the outbuildings have been restored as two cottages. The Parlour/Prior's lodgings are propped and has	
- AAVAA	CONDITION:	Very bad	a temporary roof. A schedule of repairs has been	
ALLA BA	OCCUPANCY:	Part occupied/part in use	prepared. Discussions are in progress concerning a long term sustainable use.	
	PRIORITY CATEGORY:	D (D)		
	OWNER TYPE:	Private		
© Historic England	LIST ENTRY NUMBER:	1008554 and 1295073	Contact: Ben Robinson 01604 735460	
	SITE NAME:	Church of St Mary the Virgin and St John the Baptist, Church Street, Rothley	The Church of St Mary and St John is believed to be o Norman foundation and has contributions from C12, and 15. The chancel was rebuilt and the church	
	DESIGNATION:	Listed Place of Worship grade II*, CA	comprehensively restored in 1877/8. The building is generally in good / fair order and is clearly well maintained. Heritage Lottery Funded tower masonry repairs will	
	CONDITION:	Poor	complete during summer 2015. High level access provided an opportunity to view the tower roof more closely; it is in	
	PRIORITY CATEGORY:	C (New entry)	poor condition and in need of replacement.	
	OWNER TYPE:	Religious organisation		
© Historic England	LIST ENTRY NUMBER:	1230285	Contact: Amanda White 01572 737021	
	SITE NAME:	Church of St Paul, Church Hill, Woodhouse	Victorian parish church. The chancel has an historic crack through the north wall and stained glass has been removed	
	DESIGNATION:	Listed Place of Worship grade II*, CA	from the westernmost window as a precautionary measure. The crack has been monitored for a number of years and movement observed during this time has been	
	CONDITION:	Poor	limited. Further investigation is required. Crack stitching and localised repair is certainly necessary. Historic England	
LL	PRIORITY CATEGORY:	C (New entry)	has encouraged an application to the Heritage Lottery Fund	

© Historic England

OWNER TYPE:

LIST ENTRY NUMBER:

SITE NAME:	Roman villa north of Hamilton Grounds Farm, Barkby Thorpe			
DESIGNATION:	Scheduled Monur	Scheduled Monument		1005073
CONDITION:	Extensive significa	ant problems	TREND:	Declining
PRINCIPAL VULNERABILITY:	Arable ploughing		NEW ENTRY?:	No
OWNER TYPE:	Private		CONTACT:	Ben Robinson 01604 735460
	SITE NAME:	Garendon Park, Shepshed	A remnant Arcadian landscape c1730, complete with triumphal arch and temple (both buildings at risk), designe by Ambrose Phillipps, a member of the Society of Dilettanti. Now seriously degraded and setting under threat from major local planning proposal, urban expansio and associated infrastructure. Historic England engaged in ongoing discussion to find a sustainable future for site.	
	DESIGNATION:	Registered Park and Garden grade II, 12 LBs, SM		
- I- O-	CONDITION:	Generally satisfactory but with significant localised problems		
	VULNERABILITY:	High		
	TREND:	Declining		
	NEW ENTRY?:	No		
© Historic England	OWNER TYPE:	Private		
	LIST ENTRY NUMBER:	1000379	Contact: Ben Ro	binson 01604 735460

Religious organisation

1074609

PRIORITY CATEGORIES

- Immediate risk of further rapid deterioration or loss of fabric; no А
- Immediate risk of further rapid deterioration or loss of fabric; solution agreed but not yet В implemented.
- C Slow decay; no solution agreed.

 D Slow decay: solution agreed but F not yet implemented.
 E Under repair or in fair to good repair, but no user identified; or under threat of vacancy with no obvious new user (applicable only to buildings capable of beneficial use) use).

Repair scheme in progress and (where applicable) end use or user identified; or functionally redundant buildings with new use agreed but not yet implemented.

NOTE Last year's priority category is shown in brackets (otherwise, New Entry is noted).

for development work and repair.

Contact: Amanda White 01572 737021

- CA LB LPA NP RPG SM
- Conservation Area Listed Building Local Planning Authority National Park Registered Park and Garden Scheduled Monument

- UA Unitary Authority WHS World Heritage Site

HERITAGE AT RISK 2015 / EAST MIDLANDS / CHARNWOOD / HARBOROUGH

SITE NAME:	Shelthorpe		
DESIGNATION:	Conservation Area	NEW ENTRY?:	No
CONDITION:	Poor	TREND:	Deteriorating
VULNERABILITY:	Low	CONTACT:	Mark Fennell (LPA) 01509 634748
SITE NAME:	Shepshed		
DESIGNATION:	Conservation Area, 12 LBs	NEW ENTRY?:	No
CONDITION:	Poor	TREND:	Deteriorating
VULNERABILITY:	L	CONTACT:	Maule Faunall (LDA) OLEOO (24740
	Low	CONTACT:	Mark Fennell (LPA) 01509 634748

HARBOROUGH

K ANNO	SITE NAME:	Withcote Hall, Oakham Road, Withcote	Country house, early C18, incorporating earlier building. Built of golden coloured ironstone with Swithland slate
	DESIGNATION:	Listed Building grade II*	roofs. West entrance front of seven bays. East elevation has derelict wing. Condition survey carried out.
	CONDITION:	Poor	
With L	OCCUPANCY:	Part occupied/part in use	
	PRIORITY CATEGORY:	A (A)	
1	OWNER TYPE:	Private	
© Historic England	LIST ENTRY NUMBER:	1074844	Contact: Ben Robinson 01604 735460

	SITE NAME:	Church of St Mary, Gilmorton Road, Ashby Magna	Church of late C13 but restored and provided with a new chancel in 1861. The church comprises a four-stage
	DESIGNATION:	Listed Place of Worship grade II*	embattled west tower, nave with north aisle and blind clerestory and chancel with north vestry. Walls are of
	CONDITION:	Poor	random granite rubble with field pebble 'galletting' and limestone dressings. The masonry appears in fair order generally; however the rainwater goods are in a poor
	PRIORITY CATEGORY:	A (A)	
	OWNER TYPE:	Religious organisation	condition with the downpipes displaced on the south side of the nave.
	LIST ENTRY NUMBER:	1061550	Contact: Jon Breckon 01604 735449

© Historic England

St. Pra.

	SITE NAME:	Church of St Thomas, Main road, Catthorpe	Church comprising fabric of early C14 and C15 but restored 1886 by W Basset Smith. The church comprises a
Car P	DESIGNATION:	Listed Place of Worship grade II*, CA	three-stage C15 embattled west tower with an extruded staircase turret to south, nave with south porch and chancel with north chapel and vestry. The church has
	CONDITION:	Very bad	significant masonry defects including badly weathered copings to tower battlements. The rainwater goods are in
	PRIORITY CATEGORY:	A (A)	poor condition.
	OWNER TYPE:	Religious organisation	
Constant West Street Toront	LIST ENTRY NUMBER:	1061441	Contact: Jon Breckon 01604 735449
Historic England			

© Historic England



CH COM	SITE NAME:	Church of St Peter, Loddington Road, Tilton on the Hill, Tilton	A grand parish church in a prominent position in the village. The earliest fabric dates from the late C12; the spire and
	DESIGNATION:	Listed Place of Worship grade I, CA	south aisle are mid to late C14 and the whole was restored in 1854 by RC Hussey. Urgent spire masonry repairs were undertaken and with a Heritage Lottery Fund grant in 2014
No.	CONDITION:	Very bad	The Heritage Lottery Fund awarded a Stage 1 pass in late June 2014 for a second scheme of repairs to include urgent
	PRIORITY CATEGORY:	A (B)	work to tower masonry. Development work has
1	OWNER TYPE:	Religious organisation	commenced and work may commence in late 2015 or early 2016.
	LIST ENTRY NUMBER:	1074839	Contact: Amanda White 01572 737021

© Historic England

PRIORITY CATEGORIES

- Immediate risk of further rapid deterioration or loss of fabric; no А
- Immediate risk of further rapid deterioration or loss of fabric; solution agreed but not yet В implemented.
- C Slow decay; no solution agreed.

use).

D Slow decay; solution agreed but F not yet implemented.
 E Under repair or in fair to good repair, but no user identified; or under threat of vacancy with no obvious new user (applicable only to buildings capable of beneficial use)

Repair scheme in progress and (where applicable) end use or user identified; or functionally redundant buildings with new use agreed but not yet implemented.

NOTE Last year's priority category is shown in brackets (otherwise, New Entry is noted).

- CA Conservation Area LB Listed Building LPA Local Planning Authon NP National Park RPG Registered Park and 0 SM Scheduled Monumen UA Unitary Authority WHS World Heritage Site Conservation Area Listed Building Local Planning Authority National Park Registered Park and Garden Scheduled Monument

HERITAGE AT RISK 2015 / EAST MIDLANDS / HARBOROUGH / HINCKLEY AND BOSWORTH

SITE NAME:	Moated site at Ingarsby, Hungarton		
DESIGNATION:	Scheduled Monument	LIST ENTRY NUMBER:	1010839
CONDITION:	Extensive significant problems	TREND:	Declining
PRINCIPAL VULNERABILITY:	Vehicle damage/erosion - extensive	NEW ENTRY ?:	No
OWNER TYPE:	Utility	CONTACT:	Ben Robinson 01604 735460

HINCKLEY A	ND BOS	WORTH
------------	--------	-------

	SITE NAME:	Stables and kennels to Bradgate House, Bradgate Hill, Groby	Complex of brick stables and kennels built 1856 to accommodate the 7th Earl of Stamford's 47 horses.
	DESIGNATION:	Listed Building grade II*	Vaguely Jacobean style. Largely ruinous before 1988. Now derelict and in very bad condition. Future uses constrained
	CONDITION:	Very bad	by location near to mineral workings. Consolidation works completed but some areas have deteriorated further.
	OCCUPANCY:	Vacant/not in use	Structural failure is visible at the junction of main tower and
	PRIORITY CATEGORY:	A (B)	courtyard ranges.
	OWNER TYPE:	Commercial company	
Hinckley and Bosworth Borough	LIST ENTRY NUMBER:	1361383	Contact: Rosemary Thompson 01604 735460

© Hi Council

1



SITE NAME: Church of St John the St John's is a large church mostly dating to Evangelist, Church Lane, Sutton an earlier building. The church comprises	a three-stage
Cheney embattled west tower with short stair turn	
DESIGNATION: Listed Place of Worship grade II*, CA and small extension to the north; nave wit buttressed and coped gabled south porch transepts and relatively narrow but tall cha	n; east and west ancel. There are
CONDITION: Poor some significant masonry defects including and open joints and the rainwater goods a	g failed copings
PRIORITY CATEGORY: A (A) condition.	
OWNER TYPE: Religious organisation	
LIST ENTRY NUMBER: 1074247 Contact: Jon Breckon 01604 735449	

© Historic England

SITE NAME:	Barwell, Arthur Street, Barwell		
DESIGNATION:	Conservation Area	NEW ENTRY?:	Yes
CONDITION:	Poor	TREND:	Deteriorating
VULNERABILITY:	Medium	CONTACT:	Paul Grundy (LPA) 01455 255671
SITE NAME:	Earl Shilton		
DESIGNATION:	Conservation Area	NEW ENTRY ?:	Yes
CONDITION:	Fair	TREND:	Deteriorating
VULNERABILITY:	Medium	CONTACT:	Paul Grundy (LPA) 01455 255671
SITE NAME:	Hinckley Hollycroft, Hinckley		
DESIGNATION:	Conservation Area	NEW ENTRY ?:	No
CONDITION:	Very bad	TREND:	Deteriorating
VULNERABILITY:	Medium	CONTACT:	Paul Grundy (LPA) 01455 255671
SITE NAME:	Hinckley Town Centre		
DESIGNATION:	Conservation Area, 23 LBs, SM	NEW ENTRY?:	No
CONDITION:	Very bad	TREND:	Deteriorating
VULNERABILITY:	Medium	CONTACT:	Paul Grundy (LPA) 01455 255671

PRIORITY CATEGORIES

Immediate risk of further rapid deterioration or loss of fabric; no А

- Immediate risk of further rapid deterioration or loss of fabric; solution agreed but not yet В implemented.
- C Slow decay; no solution agreed.

 D Slow decay; solution agreed but F not yet implemented.
 E Under repair or in fair to good repair, but no user lidentified; or under threat of vacancy with no obvious new user (applicable only to buildings capable of beneficial use) use).

Repair scheme in progress and (where applicable) end use or user identified; or functionally redundant buildings with new use agreed but not yet implemented.

NOTE Last year's priority category is shown in brackets (otherwise, New Entry is noted).

- CA Conservation Area LB Listed Building LPA Local Planning Authon NP National Park RPG Registered Park and 0 SM Scheduled Monumen UA Unitary Authority WHS World Heritage Site
 - Conservation Area Listed Building Local Planning Authority National Park Registered Park and Garden Scheduled Monument

MELTON

TILLION			
	SITE NAME:	Church of All Saints, Church Lane, Asfordby	A large rural parish church with fabric dating from the C14 with C15 and C19 work. Restored by GG Scott in 1866-67
	DESIGNATION:	Listed Place of Worship grade I, CA	(chancel) and again in 1868-9 (main body of the church). The roof coverings require renewal and repair. Water ingress has been a long-term problem as evidenced by
	CONDITION:	Poor	timber decay. Some repairs have been carried out but further work is required.
	PRIORITY CATEGORY:	A (A)	iui ulei work is required.
	OWNER TYPE:	Religious organisation	
	LIST ENTRY NUMBER:	1360866	Contact: Jon Breckon 01604 735449
© Historic England			

A	SITE NAME:	Church of St Bartholomew, Welby Lane, Welby, Asfordby	A simple church with a nave and aisle under one roof, with a two-stage west tower/bellcote. Fabric dates from the
1 to t	DESIGNATION:	Listed Place of Worship grade II*	C14 and Č17, with a restoration in 1860-62 by R Johnson. A Heritage Lottery Fund grant was awarded to re-slate the
	CONDITION:	Poor	nave and chancel and to address the cause and symptoms of movement in all walls. Work commenced in late spring
	PRIORITY CATEGORY:	F (C)	2015 and should complete by autumn 2015.
	OWNER TYPE:	Religious organisation	
	LIST ENTRY NUMBER:	1075115	Contact: Amanda White 01572 737021

© Historic England

	SITE NAME:	Church of St Mary, Main Street, Freeby	A C14 church with significant structural problems and general repair needs. Extensive monitoring suggests the
	DESIGNATION:	Listed Place of Worship grade I, CA	building is currently stable but underlying geology means movement could take place during prolonged dry conditions. Structural, roof, masonry and drainage repairs
	CONDITION:	Very bad	are underway with Historic England and Heritage Lottery Fund grants. Upon completion of this work, St Mary's will
	PRIORITY CATEGORY:	F (A)	be vested in the care of the Churches Conservation Trust.
	OWNER TYPE:	Religious organisation	The Trust will fund further repairs including to stained and plain glass, tiled floors, fixtures and fittings. Repairs should
	LIST ENTRY NUMBER:	1360855	complete by late 2015.
© Historic England			Contact: Amanda White 01572 737021

	SITE NAM
1	DESIGNAT
	CONDITIO
A 41	PRIORITY
A State	OWNER T

	1900099	
		Contact: Amanda White 01572 737021
SITE NAME:	Church of St Peter, Main Street, Kirby Bellars	A large church, thought to have been a former priory church, of CI3 origin with CI4, CI5 and CI6 work.
DESIGNATION:	Listed Place of Worship grade I	Restored late C18, in 1820, and again late C19. Walling is ironstone and the spire is limestone. By 2011, tower
CONDITION:	Poor	masonry was severely eroded; spire lucarnes had suffered movement and emergency work, including temporary
PRIORITY CATEGORY:	C (A)	strapping of displaced tower masonry had already been
OWNER TYPE:	Religious organisation	undertaken. Spire repairs were undertaken in 2013 with grant assistance from the Heritage Lottery Fund. Tower
LIST ENTRY NUMBER:	1261717	repairs remain urgently necessary.

© Historic England

© Historic England



SITE NAME:	Church of St John the Baptist, Church Lane, Muston	Church, C13 nave and aisles, C14 tower and chancel. Restored 1875-6 by C Kirk. The roofs are covered in
DESIGNATION:	Listed Place of Worship grade II*	different materials (the south aisle is covered in felt). There are no flashings to the south porch roof. The redundant
CONDITION:	Poor	boiler room roof is part filled with rubble. Repointing is required to the ironstone tower and there is poor
PRIORITY CATEGORY:	C (C)	cementitious pointing to walls elsewhere. Rainwater goods
OWNER TYPE:	Religious organisation	are blocked with vegetation and there is a large shrub growing out of the south porch parapet. The congregation
LIST ENTRY NUMBER:	1360899	has received a grant from the Listed Places of Worship Roof Fund early in 2015.

Contact: Jon Breckon 01604 735449

Contact: Amanda White 01572 737021

PRIORITY CATEGORIES

Immediate risk of further rapid deterioration or loss of fabric; no А

- Immediate risk of further rapid deterioration or loss of fabric; solution agreed but not yet В implemented.
- C Slow decay; no solution agreed.

 D Slow decay: solution agreed but F not yet implemented.
 E Under repair or in fair to good repair, but no user identified; or under threat of vacancy with no obvious new user (applicable only to buildings capable of beneficial use) use).

Repair scheme in progress and (where applicable) end use or user identified; or functionally redundant buildings with new use agreed but not yet implemented.

NOTE Last year's priority category is shown in brackets (otherwise, New Entry is noted).

- CA LB
- LPA NP RPG SM
- Conservation Area Listed Building Local Planning Authority National Park Registered Park and Garden Scheduled Monument
- UA Unitary Authority WHS World Heritage Site

HERITAGE AT RISK 2015 / EAST MIDLANDS / MELTON / NORTH WEST LEICESTERSHIRE

	SITE NAME:	Church of St Peter, Main Street, Redmile	Parish church, C13 fabric with C14 tower and chancel. C15 and C19 re-modelling. The south aisle roof was re-covered
	DESIGNATION:	Listed Place of Worship grade II*, CA	in felt during the 1980s; however by 2011 the covering had reached the end of its life. A Heritage Lottery Fund grant was awarded in December 2011 for urgent works and
	CONDITION:	Fair	these were completed in summer 2013. Internally there are substantial full height vertical cracks in the masonry at the west end of the north nave and south clerestory wall.
	PRIORITY CATEGORY:	C (C)	
	OWNER TYPE:	Religious organisation	These are thought to be stable and the result of past local mining activity and it is for this reason St Peter's remains in
	LIST ENTRY NUMBER:	1075013	the Register.
			Contact: Amanda White 01572 737021

© Historic England

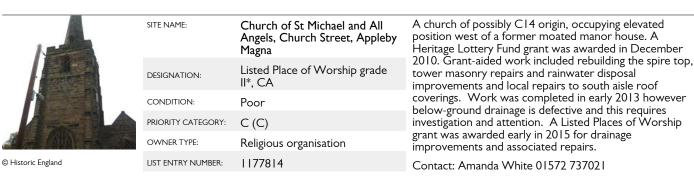
NORTH WEST LEICESTERSHIRE

	SITE NAME:	Snibston Colliery, Ashby Road	Buildings, structures, machinery and buried remains of
	DESIGNATION:	Scheduled Monument	former Snibston Colliery, now part of the Snibston Discovery Museum. Colliery and adjoining railway built
4	CONDITION:	Fair	1832-4 bý the engineers Géorge and Robert Stephenson. Leicestershire County Council has completed a major
	OCCUPANCY:	N/A	scheme of repairs under Scheduled Monument Consent.
	PRIORITY CATEGORY:	E (E)	Further repairs are necessary and the future of the colliery is under consideration as part of Leicestershire County
	OWNER TYPE:	Local authority	Council's review of the entire Snibston Museum site.
	LIST ENTRY NUMBER:	1018472	Contact: Ben Robinson 01604 735460

© Historic England

© No Cour

	SITE NAME:	Former Midland Railway Station, Station Road, Ashby-de-la- Zouch	Former railway station, opened in 1849 and closed in 1964, it was subsequently converted to offices. Tracks ran both sides of the building. The building is in a Greek Classical
	DESIGNATION:	Listed Building grade II*, CA	style and may be by the little known architect Robert Chaplin who designed the nearby hotel and the now
	CONDITION:	Fair	demolished spa baths in the same style. It has suffered fro heritage crime and is vacant. The scheme for conversion, approved in 2012, has yet to be implemented.
	OCCUPANCY:	Vacant/not in use	
	PRIORITY CATEGORY:	E (E)	
	OWNER TYPE:	Private	
North West Leicestershire District uncil	LIST ENTRY NUMBER:	1361623	Contact: Ben Robinson 01604 735460





92	SITE NAME:	Church of St John the Baptist, Market Place, Whitwick	Parish church, late C13, with nave, aisles, chancel, south porch and tower. In 2008 the nave, north and south aisle
	DESIGNATION:	Listed Place of Worship grade II*	roofs were repaired and associated rainwater goods were renewed with Historic England and Heritage Lottery Fund
M	CONDITION:	Poor	grant aid. High level tower masonry repairs were also completed. Fabric is generally in good order. However,
	PRIORITY CATEGORY:	C (C)	there is vegetation in some gutters and the north-east
	OWNER TYPE:	Religious organisation	buttress to the north aisle and adjacent masonry is saturated. There is considerable algae and moss growth.
	LIST ENTRY NUMBER:	1178164	The church was awarded a grant from the Listed Places of Worship Roof Fund in March 2015.

Contact: Jon Breckon 01604 735449

PRIORITY CATEGORIES

© Historic England

Immediate risk of further rapid deterioration or loss of fabric; no А

- solution agreed. Immediate risk of further rapid deterioration or loss of fabric; В solution agreed but not yet implemented.
- C Slow decay; no solution agreed.
- Slow decay; solution agreed but F not yet implemented.

D

Е

Under repair or in fair to good repair, but no user identified; or under threat of vacancy with no obvious new user (applicable only to buildings capable of beneficial use).

Repair scheme in progress and (where applicable) end use or user identified; or functionally redundant buildings with new use agreed but not yet implemented.

NOTE Last year's priority category is shown in brackets (otherwise, New Entry is noted).

- CA LB
- LPA
- Conservation Area Listed Building Local Planning Authority National Park NP
- RPG Registered Park and Garden Scheduled Monument SM
- UA Unitary Authority WHS World Heritage Site

HERITAGE AT RISK 2015 / EAST MIDLANDS / NORTH WEST LEICESTERSHIRE / BOSTON

	SITE NAME:	Measham Baptist Church, Chapel Street, Measham	Chapel of 1841. Built of red brick in Flemish bond, with stone pediment cornice and stone first floor sill band to
	DESIGNATION:	Listed Place of Worship grade II, CA	front elevation. The chapel is well maintained and masonry is generally in fair order. However there is a clear history of movement. Internally there are several raking cracks to
	CONDITION:	Poor	walls and numerous cracks across the ceiling. A small section of ceiling plaster/cornice has been lost. Historic England grant aided a condition assessment of the ceiling i
	PRIORITY CATEGORY:	A (A)	
	OWNER TYPE:	Religious organisation	2014 and have encouraged an application for repairs.
	LIST ENTRY NUMBER:	1307227	Contact: Amanda White 01572 737021
ngland			

© Historic Eng

there is	SITE NAME:	Church of St Peter, Church Street, Swepstone	Church of early C14 origin, with C15 additions. The west tower was rebuilt in 1842, as was the chancel in 1869.
	DESIGNATION:	Listed Place of Worship grade II*	Repair works completed in 2015 but a heritage crime attack means additional urgent works are necessary. The
	CONDITION:	Poor	congregation is developing plans and seeking funding.
	PRIORITY CATEGORY:	C (New entry)	
1	OWNER TYPE:	Religious organisation	
	LIST ENTRY NUMBER:	1178132	Contact: Jon Breckon 01604 735449

© Historic England

LINCOLNSHIRE

BOSTON

© His

	SITE NAME:	All Saints Church, Main Road, Benington	Early C13 ashlar faced church with late C14 tower. Restored by James Fowler in 1873. Closed as a church in
	DESIGNATION:	Listed Building grade I	2003. Urgent repairs undertaken to north aisle roof in 2012. Further repair work still needed. Plans to use the
	CONDITION:	Poor	building as a centre for heritage activities, plus other rural service and community uses, are progressing. A
	OCCUPANCY:	N/A	development grant was secured from the Heritage Lott Fund for this purpose in March 2013, and a Stage 2 bid now being prepared. Planning permission has been secu
	PRIORITY CATEGORY:	B (B)	
	OWNER TYPE:	Charity (heritage)	for conversion to a new use.
listoric England	LIST ENTRY NUMBER:	1062077	Contact: David Walsh 01472 399976

Brick tower, c1460 with C17 and C19 alterations. There Rochford Tower, Rochford SITE NAME: are vertical cracks in the brickwork on the north and west Tower Lane, Fishtoft elevations. The infill in the original west window is Scheduled Monument and Listed collapsing inwards. Brickwork on the parapet is unstable DESIGNATION: Building grade I, LB grade II together with the unroofed interior. Minimal repairs were carried out in 1988, including repointing the south east CONDITION: Very bad turret. Nothing has been done since. OCCUPANCY: N/A PRIORITY CATEGORY: A (A) OWNER TYPE: Private LIST ENTRY NUMBER: 1016693 and 1062088 Contact: Ben Robinson 01604 735460



SITE NAME:	Church of St Peter and St Paul, Church Lane, Algarkirk	Grade I listed parish church dating from the C12. The roof slopes were in poor condition and required extensive re-
DESIGNATION:	Listed Place of Worship grade I	roofing and this was completed in 2014 under a Heritage Lottery Fund Repair Grant for Places of Worship.
CONDITION:	Poor	Improvement to the below-ground drainage system is required. The church is also experiencing structural
PRIORITY CATEGORY:	D (C)	movement, cracking to walling and damage to windows.
OWNER TYPE:	Religious organisation	The church has suffered from heritage crime in the recent past. Further grant-aid for external and internal repairs has
LIST ENTRY NUMBER:	1164857	been offered by the Heritage Lottery Fund.
		Contact: Penny Evans 01604 735415

© Historic England

PRIORITY CATEGORIES

- Immediate risk of further rapid deterioration or loss of fabric; no А
- solution agreed. Immediate risk of further rapid deterioration or loss of fabric; В solution agreed but not yet implemented.
- C Slow decay; no solution agreed.
- Slow decay; solution agreed but F not yet implemented.

D

Е

Under repair or in fair to good repair, but no user identified; or under threat of vacancy with no obvious new user (applicable only to buildings capable of beneficial use).

Repair scheme in progress and (where applicable) end use or user identified; or functionally redundant buildings with new use agreed but not yet implemented.

NOTE Last year's priority category is shown in brackets (otherwise, New Entry is noted).

- CA LB
- LPA
- Conservation Area Listed Building Local Planning Authority National Park NP RPG
- Registered Park and Garden Scheduled Monument
- SM
- UA Unitary Authority WHS World Heritage Site

HERITAGE AT RISK 2015 / EAST MIDLANDS / BOSTON

	SITE NAME:	Church of All Saints, Old Main Road, Fosdyke	Church of 1871 in the Geometric style constructed from red brick with ashlar dressings and slate roof with covered	
	DESIGNATION:	Listed Place of Worship grade II	spire. The building is in poor condition. Rainwater goods are defective and numerous downpipes and gutters leak.	
	CONDITION:	Poor	There is evidence of movement between the tower and aisle; defects in the valley gutter between the two have	
	1 Barris	PRIORITY CATEGORY:	C (C)	allowed water to penetrate inside. There is a large crack to
		OWNER TYPE:	Religious organisation	the east window and signs of movement elsewhere.
		LIST ENTRY NUMBER:	1360494	Contact: Jon Breckon 01604 735449

© Historic England



SITE NAME:	Church of St Mary, Middlegate Road, Frampton	A large church late C12 early C13, C14. Restorations in 1796 and, in 1890, by C H Fowler. Massive tower and C13
DESIGNATION:	Listed Place of Worship grade I, CA	broach spire, embraced by north and south aisles. Steep roofs to nave and south transept and lower, tile-clad chancel, shortened from the C14. The church has suffered
CONDITION:	Poor	from heritage crime. South aisle and transept roofs are leaking and require recovering, and rainwater disposal
PRIORITY CATEGORY:	C (C)	needs improvement. A Listed Places of Worship Roof Fund
OWNER TYPE:	Religious organisation	grant was awarded in March 2015 and work is anticipated to be complete by spring 2016.
LIST ENTRY NUMBER:	1360476	Contact: Penny Evans 01604 735415

© Historic England

	SITE NAME:	Church of St James, Church End Road, Freiston	Large church dating from C11, forming part of Freiston Priory established in C12. The church is tightly bounded by
	DESIGNATION:	Listed Place of Worship grade I	modern agricultural activities and itself forms only a part of the wider undesignated remains of the priory. There is
	CONDITION:	Poor	significant direct risk of damage to fabric and loss of associated archaeological remains comprising part of the
	PRIORITY CATEGORY:	A (A)	setting of the church.
	OWNER TYPE:	Religious organisation	
	LIST ENTRY NUMBER:	1308415	Contact: Ben Robinson 01604 735460

© Historic England

	SITE NAME:	Church of St Mary, Station Road, Sutterton	A large limestone Fenland church of C12, C13, C14 C15; it contains extensive Romanesque survivals. The crossing
	DESIGNATION:	Listed Place of Worship grade I	tower, aisles and south transept were remodelled by Edward Browning 1861-3. The north transept has a large
	CONDITION:	Very bad	CI5 traceried window for which the older roof beams were cut, causing a structural weakness. The north
	PRIORITY CATEGORY:	C (New entry)	transept clerestories contain C13 paired lights. Its roof has
	OWNER TYPE:	Religious organisation	been leaking for many years and the timbers are affected by rot; the gable wall is potentially unstable. The stonework
	LIST ENTRY NUMBER:	1360517	needs extensive repointing; some C19 stone is poor quality and needs replacement.

© Historic England

Contact: Penny Evans 01604 735415

SITE NAME:	Multon Hall moated site, Frampton		
DESIGNATION:	Scheduled Monument	LIST ENTRY NUMBER:	1018584
CONDITION:	Extensive significant problems	TREND:	Declining
PRINCIPAL VULNERABILITY:	Arable ploughing	NEW ENTRY?:	No
OWNER TYPE:	Private	CONTACT:	Ben Robinson 01604 735460
SITE NAME:	Boston, Boston Town Centre		
DESIGNATION:	Conservation Area, 225 LBs	NEW ENTRY?:	No
CONDITION:	Very bad	TREND:	Improving
VULNERABILITY:	Medium	CONTACT:	Chris Holliday (LPA) 01205 314337

PRIORITY CATEGORIES

Immediate risk of further rapid deterioration or loss of fabric; no А

- Immediate risk of further rapid deterioration or loss of fabric; solution agreed but not yet В implemented.
- C Slow decay; no solution agreed.

use).

D Slow decay; solution agreed but F not yet implemented.
 E Under repair or in fair to good repair, but no user identified; or under threat of vacancy with no obvious new user (applicable only to buildings capable of beneficial use)

Repair scheme in progress and (where applicable) end use or user identified; or functionally redundant buildings with new use agreed but not yet implemented.

NOTE Last year's priority category is shown in brackets (otherwise, New Entry is noted).

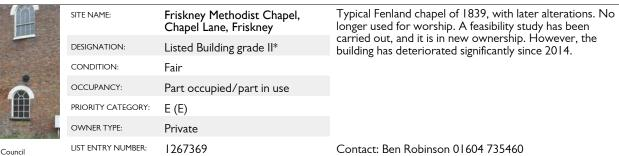
- CA LB LPA NP RPG SM
- Conservation Area Listed Building Local Planning Authority National Park Registered Park and Garden Scheduled Monument
- UA Unitary Authority WHS World Heritage Site

SITE NAME:	Kirton		
DESIGNATION:	Conservation Area, 10 LBs	NEW ENTRY?:	No
CONDITION:	Poor	TREND:	Deteriorating
VULNERABILITY:	High	CONTACT:	Chris Holliday (LPA) 01205 314337

EAST LINDSEY

© Hi

Historic England	SITE NAME:	Church Close (The Old Parsonage), High Street, Coningsby	Former rectory, now house. C14 and C15 with later additions and alterations. Rare domestic example of a C14 cruck framed hall, with high status carvings. Only the C19
	DESIGNATION:	Listed Building grade I	wing is occupied. Water ingress from roof, decaying timberwork, and cracks in brickwork. A condition survey
	CONDITION:	Poor	and development appraisal was carried out in 2014, funded by Historic England.
	OCCUPANCY:	Part occupied/part in use	
	PRIORITY CATEGORY:	C (C)	
	OWNER TYPE:	Private	
	LIST ENTRY NUMBER:	1215282	Contact: Penny Evans 01604 735415



© East Lindsey District Council



SITE NAME:

	DESIGNATION:	Scheduled Monument and Listed Buildings - 5 grade I, 2 LBs, CA	Horncastle Library. The condition of each section of the monument varies, but uncontrolled vegetation growth and
	CONDITION:	Poor	weathering threatens the exposed sections. The ownership and management responsibilities of certain sections are not
	OCCUPANCY:	N/A	yet fully resolved.
	PRIORITY CATEGORY:	C (C)	
OWNER	OWNER TYPE:	Other not for profit group	
	LIST ENTRY NUMBER:	1005034 and 1063769; 1251668; 1262504; 1262720; 1262704	Contact: Ben Robinson 01604 735460

Remains of Roman wall,

Horncastle



	SITE NAME:	St Margaret's Church, Church Lane, Keddington	Former church, early CI2 to CI4. Restored 1862. Externa repairs required, fair condition overall. Local Planning	
	DESIGNATION:	Listed Building grade II*	Authority has granted consent for conversion to residential use. Re-roofed and some repairs undertaken. Still vacant.	
	CONDITION:	Fair		
	OCCUPANCY:	Vacant/not in use		
1.00	PRIORITY CATEGORY:	F (F)		
	OWNER TYPE:	Private		
	LIST ENTRY NUMBER:	1359987	Contact: Ben Robinson 01604 735460	

© East Lindsey District Council

ontact: Ben Kobinson 01604 /35460

Roman curtain wall, late C3 to mid C4, which survives as

ownerships. One visible section has been incorporated into

both standing masonry and as buried remains in various

PRIORITY CATEGORIES

- Immediate risk of further rapid deterioration or loss of fabric; no А
- solution agreed. Immediate risk of further rapid deterioration or loss of fabric; В solution agreed but not yet implemented.
- C Slow decay; no solution agreed.
- Slow decay; solution agreed but $\ \ F$ not yet implemented.

D

Е

Under repair or in fair to good repair, but no user identified; or under threat of vacancy with no obvious new user (applicable only to buildings capable of beneficial use).

Repair scheme in progress and (where applicable) end use or user identified; or functionally redundant buildings with new use agreed but not yet implemented.

NOTE Last year's priority category is shown in brackets (otherwise, New Entry is noted).

- CA
- LB LPA
- Conservation Area Listed Building Local Planning Authority National Park
- NP RPG
- Registered Park and Garden Scheduled Monument SM
- UA Unitary Authority WHS World Heritage Site

	SITE NAME:	The Sycamores, Westgate, Louth	House, early C19, in Elizabethan style. Some repairs recently carried out, further repairs still necessary and
	DESIGNATION:	Listed Building grade II*, CA	overall condition is deteriorating. Temporary roof coverings have been replaced.
	CONDITION:	Poor	
	OCCUPANCY:	Part occupied/part in use	
	PRIORITY CATEGORY:	C (C)	
A Section of the section	OWNER TYPE:	Private	
© Historic England	LIST ENTRY NUMBER:	1063180	Contact: Ben Robinson 01604 735460

	SITE NAME:	Church of All Saints, Church Lane, Maltby Le Marsh	Former parish church, late CI3 to early CI4, tower rebuilt in 1700, chancel altered 1788. The building has been sold
	DESIGNATION:	Listed Building grade II*	and Planning Permission has been granted for change of use to an artist's studio. Some repairs have been carried out.
	CONDITION:	Fair	
	OCCUPANCY:	Vacant/not in use	
	PRIORITY CATEGORY:	D (D)	
	OWNER TYPE:	Private	
rict Council	LIST ENTRY NUMBER:	46990	Contact: Jon Breckon 01604 735449

Country house and stable block, 1845. Approached from Revesby Abbey and stable yard, SITE NAME: the south by a 1km drive, set in a medieval deer park, Main Road, Revesby landscaped in late C18. House, gardens and stable privately Listed Building grade I, RPG owned. Current owner has made progress with repairs to DESIGNATION: grade II, CA the stable block, but the main house is still at serious risk. CONDITION: Very bad OCCUPANCY: Vacant/not in use PRIORITY CATEGORY: A (F) OWNER TYPE: Private © Historic England LIST ENTRY NUMBER: 1288157 Contact: Ben Robinson 01604 735460

and	SITE NAME:	Wall to the South of Holy Trinity Church, Tattershall	The upstanding remains of the wall to the south of the Church of the Holy Trinity are believed to be part of the
	DESIGNATION:	Scheduled Monument, 6 LBs, CA	former Tattershall College. Of C15 or C16 origin, and brick built. Previous extensive ivy growth has been checked and controlled, but vegetative growth remains intrusive.
	CONDITION:	Poor	Large sections of the wall are open-jointed, and wall heads are exposed in areas. There has been historic settlement.
	OCCUPANCY:	N/A	Burrowing animals are disturbing the ground close to
	PRIORITY CATEGORY:	C (C)	footings. A Historic England grant has been offered for a condition assessment and related investigations.
	OWNER TYPE:	Religious organisation	, i i i i i i i i i i i i i i i i i i i
	LIST ENTRY NUMBER:	1018394	Contact: Penny Evans 01604 735415

© Historic Engla

© Historic England

© East Lindsey Distri



	SITE NAME:	The Tower on the Moor, Horncastle Road, Woodhall Spa	brickwork requires consolidation. The new owner has removed high level vegetation and cleared scrub from the ground level remains A condition survey has been undertaken. An application for a Historic England repair
	DESIGNATION:	Scheduled Monument and Listed Building grade II*	removed high level vegetation and cleared scrub from the ground level remains A condition survey has been
	CONDITION:	Poor	undertaken. An application for a Historic England repair grant has been received.
Contraction of the second	OCCUPANCY:	N/A	grant has been received.
	PRIORITY CATEGORY:	D (C)	
	OWNER TYPE:	Private	
	LIST ENTRY NUMBER:	1017216 and 1359921	Contact: Penny Evans 01604 735415

PRIORITY CATEGORIES

Immediate risk of further rapid deterioration or loss of fabric; no А

- solution agreed. Immediate risk of further rapid deterioration or loss of fabric; В solution agreed but not yet implemented.
- C Slow decay; no solution agreed.
- Slow decay; solution agreed but F not yet implemented.

D

Е

Under repair or in fair to good repair, but no user identified; or under threat of vacancy with no obvious new user (applicable only to buildings capable of beneficial use).

Repair scheme in progress and (where applicable) end use or user identified; or functionally redundant buildings with new use agreed but not yet implemented.

NOTE Last year's priority category is shown in brackets (otherwise, New Entry is noted).

- CA
- LB LPA
- Conservation Area Listed Building Local Planning Authority National Park
- NP RPG Registered Park and Garden Scheduled Monument
- SM
- UA Unitary Authority WHS World Heritage Site

	SITE NAME:	Church of St Peter and St Paul, High Street, Burgh Le Marsh	This large stone parish church has a tall four-stage tower. Some of the tower pinnacles are unstable and have been
	DESIGNATION:	Listed Place of Worship grade I, CA	taken down for safety. The nave roof is a C16 tie beam timber structure suffering timber decay due to roof leaks. The covering is no longer watertight as the material nears
	CONDITION:	Poor	the end of life.
	PRIORITY CATEGORY:	C (New entry)	
the second	OWNER TYPE:	Religious organisation	
	LIST ENTRY NUMBER:	1222765	Contact: Penny Evans 01604 735415
oric England			

© Histor



© Historic England

	SITE NAME:	Church of St Helen, Biscathorpe, Gayton Le Wold	Small rural parish church of 1847 by WA Nicholson of Lincoln in a Gothic style. Lined stucco render with ashlar
ANNIN .	DESIGNATION:	Listed Place of Worship grade II*	dressings and a slated roof. There is localised render failure and broken glass. Localised slate roof defects are evident,
<u>p ko ji</u>	CONDITION:	Poor	and there is evidence of water ingress through the tower and nave roofs. Isolated iron cramp damage.
	PRIORITY CATEGORY:	C (C)	and have roots, isolated iron cramp damage.
	OWNER TYPE:	Religious organisation	
	LIST ENTRY NUMBER:	1168152	Contact: Ben Robinson 01604 735460

© Historic England

Sec. 1	SITE NAME:	Church of St Margaret, Church Lane, Greetham with Somersby House- previously the rectory and birthplace of Tennyso	
T.	DESIGNATION:	Listed Place of Worship grade II*	House- previously the rectory and birthplace of Tennyson. The church is largely C15, restored in the C19, including
	CONDITION:	Poor	the timber ceiling in the nave and tiled flooring. Walls are of the local Spilsby green sandstone, roofs are Welsh slate.
interapt .	PRIORITY CATEGORY: F (D) The upper part of the tower is in CI8 b	The upper part of the tower is in C18 brickwork. Re-	
Meret -	OWNER TYPE:	Religious organisation	roofing works are needed to the nave and tower and below-ground drainage needs attention. Repairs are on site
10-	LIST ENTRY NUMBER:	47772	in 2015 with a Repair Grant for Places of Worship from the Heritage Lottery Fund.
			Contact: Penny Evans 01604 735415

© Historic England

A substantial church of Spilsby greensand with much SITE NAME: Church of St Edith, Tinkle Street, Grimoldby eroded stone. Its CI6 roof structure still survives, but this ancient timberwork is suffering from extensive dampness DESIGNATION: Listed Place of Worship grade I due to defective roof coverings and very bad high level rainwater disposal arrangements. Structural movement to CONDITION: Very bad tower and south aisle gives cause for concern. A Grant for PRIORITY CATEGORY: D (C) Places of Worship has been offered by the Heritage Lottery Fund in 2015 and project development work is in OWNER TYPE-Religious organisation progress. LIST ENTRY NUMBER: 1359986 Contact: Penny Evans 01604 735415

© Historic England

PRIORITY CATEGORIES

- Immediate risk of further rapid deterioration or loss of fabric; no А
- solution agreed. Immediate risk of further rapid В deterioration or loss of fabric; solution agreed but not yet implemented.
- C Slow decay; no solution agreed.
- Slow decay; solution agreed but F not yet implemented.

D

Е

Under repair or in fair to good repair, but no user identified; or under threat of vacancy with no obvious new user (applicable only to buildings capable of beneficial use)

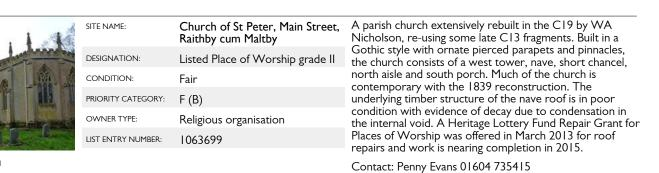
Repair scheme in progress and (where applicable) end use or user identified; or functionally redundant buildings with new use agreed but not yet implemented.

NOTE Last year's priority category is shown in brackets (otherwise, New Entry is noted).

- Conservation Area Listed Building CA
- LB I PA
- Local Planning Authority National Park NP
- RPG Registered Park and Garden Scheduled Monument SM
- UÁ
- UA Unitary Authority WHS World Heritage Site

	SITE NAME:	Church of St Andrew, Holegate, Halton Holegate	A large parish church. The nave rises with high clerestory windows above north and south aisles. Early work dates
	DESIGNATION:	Listed Place of Worship grade II*	from C14 with an early C15 west tower. Fine internal ceiling to chancel and angels affixed to corbel brackets in
	CONDITION:	Very bad	nave. The tower has had recent repairs; the roofs to the main church are leaking and require renewal. With funding
	PRIORITY CATEGORY:	B (B)	from the Heritage Lottery Fund Repair Grant for Places of
	OWNER TYPE:	Religious organisation	Worship scheme and WREN, work on the nave roof is on site in 2015. Further phases are needed to repair the aisle
	LIST ENTRY NUMBER:	1359727	and porch roofs. Stonework is also in bad condition.
			Contact: Penny Evans 01604 735415

© Historic England



© Historic England

	SITE NAME:	Church of St Helen, Main Road, Theddlethorpe St. Helen
	DESIGNATION:	Listed Place of Worship grade II*
	CONDITION:	Poor
21 1 1	PRIORITY CATEGORY:	A (A)
RD .	OWNER TYPE:	Religious organisation
	LIST ENTRY NUMBER:	1147259

Church of St Margaret, Church

Listed Place of Worship grade II,

Lane, Thimbleby

Very bad

1147090

A (New entry)

Religious organisation

SITE NAME:

DESIGNATION:

CONDITION:

OWNER TYPE:

PRIORITY CATEGORY:

LIST ENTRY NUMBER:

© Historic England

© Historic England

South nave rainwater is eroding south aisle buttress stonework. Contact: Penny Evans 01604 735415 The present church is a rebuilding by James Fowler of 1879, of Spilsby sandstone with Ancaster Limestone dressings. The spire and belfry turret stonework has been seriously eroded by migrating magnesian sulphate salts; apparently the result of a chemical reaction between the magnesian limestone content in the bedding mortar of the turret interior brickwork and the brickwork under damp conditions. The spire was considered unsafe and dismantled in 2014. The turret stonework is in very poor

condition. Ground drainage is not functioning and the

This parish church dates from the CI4; CI5 tower constructed of squared green sandstone with limestone bands, chancel and aisles were rebuilt by SS Teulon in 1866 using mixed stone rubble. Clerestory stonework is eroding and render lumps are falling onto south aisle roof. East nave wall is holed; stone fall has damaged the chancel roof slating. Gutters and downpipes are in very bad condition and are not discharging water away from the building.

rainwater disposal system is inadequate. Contact: Penny Evans 01604 735415

A church has stood on this site since 1562; the present SITE NAME: Church of All Saints, Wood Enderby church was rebuilt in 1787 and measures 26ft by 17ft, comprising chancel and nave. This church is suffering from DESIGNATION: Listed Place of Worship grade II dampness due to problems with roofing, walling render, underground drainage, and condensation. A grant from the CONDITION: Poor Heritage Lottery Fund has been offered and repair work PRIORITY CATEGORY: D (C) will be carried out in 2015. OWNER TYPE-Religious organisation LIST ENTRY NUMBER: Contact: Penny Evans 01604 735415 1287679

© Historic England

PRIORITY CATEGORIES

- Immediate risk of further rapid deterioration or loss of fabric; no
- solution agreed. Immediate risk of further rapid deterioration or loss of fabric: solution agreed but not yet implemented.
- C Slow decay; no solution agreed.
- Slow decay; solution agreed but F not yet implemented.

D

Е

Under repair or in fair to good repair, but no user identified; or under threat of vacancy with no obvious new user (applicable only to buildings capable of beneficial use)

Repair scheme in progress and (where applicable) end use or user identified; or functionally redundant buildings with new use agreed but not yet implemented.

NOTE Last year's priority category is shown in brackets (otherwise. New Entry is noted).

- Conservation Area Listed Building
- LB I PA
- NP
- Local Planning Authority National Park
- RPG
- Registered Park and Garden Scheduled Monument SM ΪA
- Unitary Authority World Heritage Site WHS

SITE NAME:	Settlement site, Aswardby		
DESIGNATION:	Scheduled Monument	LIST ENTRY NUMBER:	1004955
CONDITION:	Extensive significant problems	TREND:	Declining
PRINCIPAL VULNERABILITY:	Arable ploughing	NEW ENTRY?:	No
OWNER TYPE:	Private	CONTACT:	Ben Robinson 01604 735460
SITE NAME:	Neolithic long barrow 350m south west of Syca	more Farm, Binbrook	
DESIGNATION:	Scheduled Monument	LIST ENTRY NUMBER:	1018893
CONDITION:	Extensive significant problems	TREND:	Declining
PRINCIPAL VULNERABILITY:	Arable ploughing	NEW ENTRY?:	No
OWNER TYPE:	Private	CONTACT:	Ben Robinson 01604 735460
SITE NAME:	Slight univallate hillfort on Swinhope Hill 430m r	north west of Glen Inr	nes House, Binbrook
DESIGNATION:	Scheduled Monument	LIST ENTRY NUMBER:	1018839
CONDITION:	Extensive significant problems	TREND:	Declining
PRINCIPAL VULNERABILITY:	Arable ploughing	NEW ENTRY?:	No
OWNER TYPE:	Private	CONTACT:	Ben Robinson 01604 735460
SITE NAME:	Neolithic long barrow 280m south of Burgh Top	o Farm, Burgh on Bain	
DESIGNATION:	Scheduled Monument	LIST ENTRY NUMBER:	1013904
CONDITION:	Generally unsatisfactory with major localised problems	TREND:	Declining
PRINCIPAL VULNERABILITY:	Arable clipping	NEW ENTRY ?:	No
OWNER TYPE:	Private	CONTACT:	Ben Robinson 01604 735460
SITE NAME:	Neolithic long barrow, three Bronze Age bowl b Calcethorpe with Kelstern	parrows and enclosure	e 600m and 785m east of Poke Holes,
DESIGNATION:	Scheduled Monument	LIST ENTRY NUMBER:	1018892
CONDITION:	Extensive significant problems	TREND:	Declining
PRINCIPAL VULNERABILITY:	Arable ploughing	NEW ENTRY?:	No
OWNER TYPE:	Private	CONTACT:	Ben Robinson 01604 735460
SITE NAME:	Neolithic long barrow 525m north east of Valley St. Andrew	House: one of a grou	up known as Deadmen's Graves, Clax
DESIGNATION:	Scheduled Monument	LIST ENTRY NUMBER:	1017464
CONDITION:	Extensive significant problems	TREND:	Declining
PRINCIPAL VULNERABILITY:	Arable ploughing	NEW ENTRY?:	No
OWNER TYPE:	Private	CONTACT:	Ben Robinson 01604 735460
SITE NAME:	Bowl barrow 600m WSW of New Buildings, Do	onington on Bain	
DESIGNATION:	Scheduled Monument	LIST ENTRY NUMBER:	1013893
CONDITION:	Extensive significant problems	TREND:	Declining
PRINCIPAL VULNERABILITY:	Arable ploughing	NEW ENTRY?:	No
OWNER TYPE:	Private	CONTACT:	Ben Robinson 01604 735460

PRIORITY CATEGORIES

Immediate risk of further rapid deterioration or loss of fabric; no А

- B Immediate risk of further rapid deterioration or loss of fabric; solution agreed.
 C Slow decay; no solution agreed.

 D Slow decay; solution agreed but F not yet implemented.
 E Under repair or in fair to good repair, but no user identified; or under threat of vacancy with no obvious new user (applicable only to buildings capable of beneficial use) use).

Repair scheme in progress and (where applicable) end use or user identified; or functionally redundant buildings with new use agreed but not yet implemented.

NOTE Last year's priority category is shown in brackets (otherwise, New Entry is noted).

- CA Conservation Area LB Listed Building LPA Local Planning Authon NP National Park RPG Registered Park and 0 SM Scheduled Monumen UA Unitary Authority WHS World Heritage Site Conservation Area Listed Building Local Planning Authority National Park Registered Park and Garden Scheduled Monument

	Bowl barrow 420m ESE of South Walk Farm, Ga	ayton Le vvoid	
esignation:	Scheduled Monument	LIST ENTRY NUMBER:	1013925
ONDITION:	Generally unsatisfactory with major localised problems	TREND:	Declining
RINCIPAL VULNERABILITY:	Arable clipping	NEW ENTRY?:	No
WNER TYPE:	Private	CONTACT:	Ben Robinson 01604 735460
TE NAME:	St Peter's Church, Low Toynton		
ESIGNATION:	Scheduled Monument, LB grade II*	LIST ENTRY NUMBER:	1004937
ONDITION:	Generally unsatisfactory with major localised problems	TREND:	Declining
RINCIPAL VULNERABILITY:	Scrub/tree growth	NEW ENTRY?:	No
OWNER TYPE:	Private	CONTACT:	Ben Robinson 01604 735460
TE NAME:	Bowl barrow 100m south west of Gally Hill Farr	n, Ludford	
ESIGNATION:	Scheduled Monument	LIST ENTRY NUMBER:	1013891
ONDITION:	Generally unsatisfactory with major localised problems	TREND:	Declining
RINCIPAL VULNERABILITY:	Animal burrowing - moderate	NEW ENTRY?:	No
OWNER TYPE:	Private	CONTACT:	Ben Robinson 01604 735460
ITE NAME:	Neolithic long barrow 680m west of Maidenwell	l House, Maidenwell	
ESIGNATION:	Scheduled Monument	LIST ENTRY NUMBER:	1018891
ONDITION:	Extensive significant problems	TREND:	Declining
RINCIPAL VULNERABILITY:	Arable ploughing	NEW ENTRY?:	No
WNER TYPE:	Private	CONTACT:	Ben Robinson 01604 735460
ITE NAME:	Neolithic long barrow 850m ENE of Ruckland H	louse, Maidenwell	
ESIGNATION:	Scheduled Monument	LIST ENTRY NUMBER:	1013913
CONDITION:	Extensive significant problems	TREND:	Declining
RINCIPAL VULNERABILITY:	Arable ploughing	NEW ENTRY?:	No
OWNER TYPE:	Private	CONTACT:	Ben Robinson 01604 735460
TE NAME:	Neolithic long barrow 870m ENE of Ruckland H	louse, Maidenwell	
esignation:	Scheduled Monument	LIST ENTRY NUMBER:	1015203
ONDITION:	Extensive significant problems	TREND:	Declining
RINCIPAL VULNERABILITY:	Arable ploughing	NEW ENTRY?:	No
WNER TYPE:	Private	CONTACT:	Ben Robinson 01604 735460
TE NAME:	Neolithic long barrow 300m south east of Flint I	Hill House, Scamblesb	y
esignation:	Scheduled Monument	LIST ENTRY NUMBER:	1015196
CONDITION:	Extensive significant problems	TREND:	Declining
RINCIPAL VULNERABILITY:	Arable ploughing	NEW ENTRY?:	No
OWNER TYPE:	Private	CONTACT:	Ben Robinson 01604 735460
TE NAME:	Neolithic long barrow and two Bronze Age bow	/l barrows 250m nort	h east of Cold Harbour Farm, Stenigo
DESIGNATION:	Scheduled Monument	LIST ENTRY NUMBER:	1016670
CONDITION:	Extensive significant problems	TREND:	Declining
RINCIPAL VULNERABILITY:	Arable ploughing	NEW ENTRY?:	No

A Immediate risk of further rapid deterioration or loss of fabric; no solution agreed.
 B Immediate risk of further rapid deterioration or loss of fabric; solution agreed but not yet implemented.
 C Slow decay; no solution agreed.

D Slow decay; solution agreed but not yet implemented.
 E Under repair or in fair to good repair, but no user identified; or under threat of vacancy with no obvious new user (applicable only to buildings capable of beneficial use)

use).

Kepair scheme in progress and (where applicable) end use or user identified; or functionally redundant buildings with new use agreed but not yet implemented.

Last year's priority category is shown in brackets (otherwise, New Entry is noted).

- LB Listed Building LPA Local Planning Authol NP National Park RPG Registered Park and (SM Scheduled Monumen UA Unitary Authority WHS World Heritage Site Listed Building Local Planning Authority National Park Registered Park and Garden Scheduled Monument

SITE NAME:	Small multivallate hillfort 340m south east	of North Road Farm, Tatte	rshall Thorpe
DESIGNATION:	Scheduled Monument	LIST ENTRY NUMBER:	1018353
CONDITION:	Extensive significant problems	TREND:	Declining
PRINCIPAL VULNERABILITY:	Arable ploughing	NEW ENTRY?:	No
OWNER TYPE:	Private	CONTACT:	Ben Robinson 01604 735460
SITE NAME:	Neolithic long barrow 300m east of Fordir	ngton House Farm, Ulceby v	with Fordington
DESIGNATION:	Scheduled Monument	LIST ENTRY NUMBER:	1013902
CONDITION:	Extensive significant problems	TREND:	Declining
PRINCIPAL VULNERABILITY:	Arable ploughing	NEW ENTRY?:	No
OWNER TYPE:	Private	CONTACT:	Ben Robinson 01604 735460
SITE NAME:	Neolithic long barrow 320m north west o	f Skendleby Psalter, Ulceby	with Fordington
DESIGNATION:	Scheduled Monument	LIST ENTRY NUMBER:	1013918
CONDITION:	Extensive significant problems	TREND:	Declining
PRINCIPAL VULNERABILITY:	Arable ploughing	NEW ENTRY?:	No
OWNER TYPE:	Private	CONTACT:	Ben Robinson 01604 735460
SITE NAME:	Neolithic long barrow 750m north west o Fordington	f Lodge Farm: also known a	s Giants Hills III, Ulceby with
DESIGNATION:	Scheduled Monument	LIST ENTRY NUMBER:	1014935
CONDITION:	Extensive significant problems	TREND:	Declining
PRINCIPAL VULNERABILITY:	Arable ploughing	NEW ENTRY?:	No
OWNER TYPE:	Private	CONTACT:	Ben Robinson 01604 735460
SITE NAME:	Iron Age and Romano-British enclosure, so	outh of village, Welton Le V	Vold
DESIGNATION:	Scheduled Monument	LIST ENTRY NUMBER:	1004936
CONDITION:	Extensive significant problems	TREND:	Declining
PRINCIPAL VULNERABILITY:	Arable ploughing	NEW ENTRY?:	No
OWNER TYPE:	Private	CONTACT:	Ben Robinson 01604 735460
SITE NAME:	Neolithic long barrow 575m WSW of Mar	nor Warren Farm, Welton I	_e Wold
DESIGNATION:	Scheduled Monument	LIST ENTRY NUMBER:	1013908
CONDITION:	Extensive significant problems	TREND:	Declining
PRINCIPAL VULNERABILITY:	Arable ploughing	NEW ENTRY?:	No
OWNER TYPE:	Private	CONTACT:	Ben Robinson 01604 735460
SITE NAME:	Two Neolithic long barrows 400m west o	f Field Farm, West Ashby	
DESIGNATION:	Scheduled Monument	LIST ENTRY NUMBER:	1013915
CONDITION:	Extensive significant problems	TREND:	Declining
	Arable ploughing	NEW ENTRY?:	No
PRINCIPAL VULNERABILITY:		CONTACT:	Ben Robinson 01604 735460
	Private		
OWNER TYPE:	Private Small multivallate hillfort 460m east of Old	l Abbey Farm, Woodhall Sp	a
PRINCIPAL VULNERABILITY: OWNER TYPE: SITE NAME: DESIGNATION:		I Abbey Farm, Woodhall Spi List entry number:	a 1017880
OWNER TYPE:	Small multivallate hillfort 460m east of Old		
OWNER TYPE: SITE NAME: DESIGNATION:	Small multivallate hillfort 460m east of Old Scheduled Monument	LIST ENTRY NUMBER:	1017880
OWNER TYPE: SITE NAME: DESIGNATION: CONDITION:	Small multivallate hillfort 460m east of Old Scheduled Monument Extensive significant problems	LIST ENTRY NUMBER: TREND:	1017880 Declining

PRIORITY CATEGORIES

Immediate risk of further rapid deterioration or loss of fabric; no А

B Immediate risk of further rapid deterioration or loss of fabric; solution agreed.
 C Slow decay; no solution agreed.

 D Slow decay; solution agreed but F not yet implemented.
 E Under repair or in fair to good repair, but no user identified; or under threat of vacancy with no obvious new user (applicable only to buildings capable of beneficial use) use).

Repair scheme in progress and (where applicable) end use or user identified; or functionally redundant buildings with new use agreed but not yet implemented.

NOTE Last year's priority category is shown in brackets (otherwise, New Entry is noted).

- CA Conservation Area LB Listed Building LPA Local Planning Authon NP National Park RPG Registered Park and 0 SM Scheduled Monumen UA Unitary Authority WHS World Heritage Site
 - Conservation Area Listed Building Local Planning Authority National Park Registered Park and Garden Scheduled Monument

SITE NAME:	Alford, town centre, Alford		
DESIGNATION:	Conservation Area, 46 LBs	NEW ENTRY ?:	No
CONDITION:	Very bad	TREND:	Deteriorating
VULNERABILITY:	Medium	CONTACT:	Robert Walker (LPA) 01507 613142
SITE NAME:	Binbrook, village centre, Binbrook		
DESIGNATION:	Conservation Area, 9 LBs, SM	NEW ENTRY?:	No
CONDITION:	Poor	TREND:	Deteriorating
VULNERABILITY:	Medium	CONTACT:	Robert Walker (LPA) 01507 613142
SITE NAME:	Horncastle		
DESIGNATION:	Conservation Area, 113 LBs, SM	NEW ENTRY?:	No
CONDITION:	Fair	TREND:	Deteriorating
VULNERABILITY:	Medium	CONTACT:	Robert Walker (LPA) 01507 613142
SITE NAME:	Old Bolingbroke, Bolingbroke		
DESIGNATION:	Conservation Area, 9 LBs, SM	NEW ENTRY?:	Yes
CONDITION:	Optimal	TREND:	Deteriorating
VULNERABILITY:	High	CONTACT:	Robert Walker (LPA) 01507 613142
SITE NAME:	Spilsby, town centre, Spilsby		
DESIGNATION:	Conservation Area, 32 LBs, SM	NEW ENTRY?:	Yes
CONDITION:	Poor	TREND:	Deteriorating
VULNERABILITY:	Medium	CONTACT:	Robert Walker (LPA) 01507 613142
SITE NAME:	Wainfleet, All Saints and St Marys, Wainfle	et All Saints / Wainfleet S	St. Mary / Croft
DESIGNATION:	Conservation Area, 24 LBs, 2 SMs	NEW ENTRY?:	No
CONDITION:	Very bad	TREND:	Deteriorating
VULNERABILITY:	Medium	CONTACT:	Robert Walker (LPA) 01507 613142

LINCOLN



SITE NAME: Greyfriars former monastic building, Broadgate Scheduled Monument, LB grade DESIGNATION: I, CA CONDITION Poor OCCUPANCY: Vacant/not in use PRIORITY CATEGORY: A (New entry) OWNER TYPE: Local authority LIST ENTRY NUMBER: 1005029 Contact: Ben Robinson 01604 735460

The building is believed to be one of the earliest Franciscan churches in Europe and the oldest friary building in England. It was remodelled for other functions, both before and after the Dissolution, including use as a school, mechanical institute and latterly, a museum. The main clay tile roof covering is in a poor condition, with extensive failures of tiles and water ingress a concern. Repairs to the Welsh slate roof of the small C19 extension have been undertaken, but the main roof requires renewal, the building is vacant and no new use has yet been identified.

© Historic England



	SITE NAME:	Colonia wall and lower west gate, The Park, Lincoln	The remains of the lower west gate of the Roman colonia and adjoining walls. The remains were excavated in the
	DESIGNATION:	Scheduled Monument and Listed Building grade I, CA	1970s and now serve as a thoroughfare. Weathering and vandalism have caused significant fabric loss. Vegetation is encroaching on the length of colonia wall north of the gate.
	CONDITION:	Very bad	Discussions held with Lincoln City Council regarding a repair and landscaping project.
	OCCUPANCY:	N/A	
10.00	PRIORITY CATEGORY:	A (A)	
ile-	OWNER TYPE:	Local authority	
	LIST ENTRY NUMBER:	1004986 and 1388731	Contact: Ben Robinson 01604 735460

PRIORITY CATEGORIES

© Historic England

- Immediate risk of further rapid deterioration or loss of fabric; no А
- solution agreed. Immediate risk of further rapid deterioration or loss of fabric; в solution agreed but not yet implemented.
- C Slow decay; no solution agreed.
- Slow decay; solution agreed but F not yet implemented. D Under repair or in fair to good repair, but no user identified; or under threat of vacancy with no Е obvious new user (applicable only to buildings capable of beneficial

use).

- Repair scheme in progress and (where applicable) end use or user identified; or functionally redundant buildings with new use agreed but not yet implemented.
- NOTE Last year's priority category is shown in brackets (otherwise, New Entry is noted).

- CA
- LB LPA
- Conservation Area Listed Building Local Planning Authority National Park
- NP RPG
- Registered Park and Garden Scheduled Monument SM
- UA WHS
 - Unitary Authority World Heritage Site

HERITAGE AT RISK 2015 / EAST MIDLANDS / LINCOLN

19	SITE NAME:	Church of St Swithin, Free School Lane, Lincoln	Built in the 1860s-70s by James Fowler of Louth and considered by Pevsner to be 'without doubt his most
1	DESIGNATION:	Listed Place of Worship grade II*, CA	important church'. In the Early English style. A Repair Grant for Places of Worship was offered in December 2011. Repairs to the chancel roof and parapet gutters and high
1	CONDITION:	Poor	level stonework were completed in 2013 and a medieval sculpture on the east gable was conserved. However, there
MIMINAR	PRIORITY CATEGORY:	C (C)	is still extensive wall stonework decay and the condition of
AT AL AN	OWNER TYPE:	Religious organisation	the chancel windows is still a major concern.
	LIST ENTRY NUMBER:	1388543	Contact: Penny Evans 01604 735415
1			

© Historic England

ŧ

SITE NAME:	Church of St Mary le Wigford, High Street, Lincoln	The church is Lincoln's oldest, with a CII tower, CI3 nave, chancel, north aisle and CI8 south aisle. The church
DESIGNATION:	Listed Place of Worship grade I, CA	is situated in the centre of Lincoln and its site is bounded by the railway line to the south, a major road to the north and road junction to the west. In the restoration of 1975 the
CONDITION:	Poor	churchyard was closed and landscaped into part of the paved public realm. The building is suffering from water
PRIORITY CATEGORY:	F (New entry)	ingress, poor rainwater disposal and difficult access for high
OWNER TYPE:	Religious organisation	level maintenance. A repair grant was offered by the Heritage Lottery Fund and work is on site in 2015.
 LIST ENTRY NUMBER:	1388597	Contact: Penny Evans 01604 735415

© Historic England

SITE NAME:	Church of St Peter at Gowts, High Street, Lincoln	Ancient church with CII nave and tower. Some general erosion of stonework and pointing. The tower in particular
DESIGNATION:	Listed Place of Worship grade I, CA	has evidence of past structural movement possibly related to decay in the bell frame. Further investigation of cause and monitoring may be required.
CONDITION:	Poor	
PRIORITY CATEGORY:	C (C)	
OWNER TYPE:	Religious organisation	
LIST ENTRY NUMBER:	1388599	Contact: Ben Robinson 01604 735460

© Historic England

	SITE NAME:	Cathedral Church of the Blessed Virgin Mary, Minster Yard, Lincoln	One of England's finest cathedrals and an iconic Lincolnshire landmark. Established in 1072, with works C12, C13, C14 and C15. Ongoing programmes of repair
	DESIGNATION:	Listed Place of Worship grade I, CA	are addressing the progressive decay of historic fabric. The overall condition of high level masonry and some roofs remain of particular concern due to the large repairs deficit
	CONDITION:	Fair	identified in the Cathedrals Fabric Survey. Historic England funded repairs to the southwest and northwest turrets in
	PRIORITY CATEGORY:	F (F)	2014.
	OWNER TYPE:	Religious organisation	
Vorks Department at Lincoln	LIST ENTRY NUMBER:	1388680	Contact: Ben Robinson 01604 735460

© Works Department at Lincoln Cathedral	LIST ENTRY NUMBER: 1388680	Contact: Ben Robinson 01604 735460		
SITE NAME:	Lincoln Roman colonia wall at Cecil Street			
DESIGNATION:	Scheduled Monument, 7 LBs, CA	LIST ENTRY NUMBER:	1003569	
CONDITION:	Extensive significant problems	TREND:	Declining	
PRINCIPAL VULNERABILITY:	Deterioration - in need of management	NEW ENTRY?:	No	
OWNER TYPE:	Local authority	CONTACT:	Ben Robinson 01604 735460	
SITE NAME:	Carline, Lincoln			
DESIGNATION:	Conservation Area, LB grade II*	NEW ENTRY?:	No	
CONDITION:	Poor	TREND:	Deteriorating	
VULNERABILITY:	Medium	CONTACT:	Sarah Harrison (LPA) 01522 873760	

PRIORITY CATEGORIES

Immediate risk of further rapid deterioration or loss of fabric; no А

- Immediate risk of further rapid deterioration or loss of fabric; solution agreed but not yet В implemented.
- C Slow decay; no solution agreed.

 D Slow decay; solution agreed but F not yet implemented.
 E Under repair or in fair to good repair, but no user lacentified; or under threat of vacancy with no obvious new user (applicable only to buildings capable of beneficial use) use).

Repair scheme in progress and (where applicable) end use or user identified; or functionally redundant buildings with new use agreed but not yet implemented.

NOTE Last year's priority category is shown in brackets (otherwise, New Entry is noted).

- CA LB LPA NP RPG SM
- Conservation Area Listed Building Local Planning Authority National Park Registered Park and Garden Scheduled Monument
- UA Unitary Authority WHS World Heritage Site

HERITAGE AT RISK 2015 / EAST MIDLANDS / LINCOLN / NORTH KESTEVEN

SITE NAME:	Cathedral and City Centre, Lincoln		
DESIGNATION:	Conservation Area, 321 LBs, 21 SMs	NEW ENTRY?:	No
CONDITION:	Poor	TREND:	Deteriorating significantly
VULNERABILITY:	Medium	CONTACT:	Sarah Harrison (LPA) 01522 873760
SITE NAME:	Gowts Bridge, Lincoln		
DESIGNATION:	Conservation Area, LB grade II	NEW ENTRY ?:	No
CONDITION:	Poor	TREND:	Deteriorating
VULNERABILITY:	Medium	CONTACT:	Sarah Harrison (LPA) 01522 873760
SITE NAME:	Lindum and Arboretum, Lincoln		
DESIGNATION:	Conservation Area, 20 LBs, RPG grade II	NEW ENTRY ?:	No
CONDITION:	Poor	TREND:	Deteriorating
VULNERABILITY:	Medium	CONTACT:	Sarah Harrison (LPA) 01522 873760
SITE NAME:	Swanpool, Lincoln		
DESIGNATION:	Conservation Area	NEW ENTRY?:	No
CONDITION:	Poor	TREND:	Deteriorating
VULNERABILITY:	Medium	CONTACT:	Sarah Harrison (LPA) 01522 873760
SITE NAME:	West Parade and Brayford, Lincoln		
DESIGNATION:	Conservation Area, 9 LBs, SM	NEW ENTRY?:	No
CONDITION:	Poor	TREND:	Deteriorating significantly
VULNERABILITY:	Medium	CONTACT:	Sarah Harrison (LPA) 01522 873760

NORTH KESTEVEN

	1	1	1:	
	T	E.	1 0	
		P. C.	X	H
1		志	T	
		AL.		1

Early CI4 castle with CI7 farmhouse and later SITE NAME Somerton Castle and outbuildings, Castle Lane, Boothby Graffoe outbuildings. Stone has fallen from a vault in the northeast tower and extensive water penetration is likely. The south west tower is eroding badly on the north side where it is exposed to the elements. Detached towers have been Scheduled Monument and Listed DESIGNATION: Buildings - 2 grade I, LB grade I surveyed and some vegetation has been cut back in anticipation of a full repair programme. The new owner consulted Historic England and the Local Planning CONDITION: Very bad OCCUPANCY: Unknown Authority on pre-application proposals and now has permission and consents for repairs and development. PRIORITY CATEGORY: F (A) Repair and alteration works are now taking place. OWNER TYPE: Private LIST ENTRY NUMBER: 1005015 and 1360511; 1061975 Contact: Ben Robinson 01604 735460

© Historic England



	SITE NAME:	The Manor House, Sleaford, Helpringham	Largely C17 and earlier, with C18 and C19 alterations. Severe structural problems to oldest wing, dendro-dated
	DESIGNATION:	Listed Building grade II*, CA	to C15. An Urgent Works Notice, underwritten by Historic England, has been served and implemented
	CONDITION:	Very bad	previously. Further repairs are now required. Proposals for renovation and new enabling development have been
	OCCUPANCY:	Vacant/not in use	received by the Local Planning Authority. Negotiations with
	PRIORITY CATEGORY:	A (A)	the owner regarding the scope and detail of the proposals are ongoing.
	OWNER TYPE:	Private	
	LIST ENTRY NUMBER:	1061814	Contact: Rosemary Thompson 01604 735460

© North Kesteven District Council

6	0.11121.11121	THVate	
	LIST ENTRY NUMBER:	1061814	

PRIORITY CATEGORIES

- Immediate risk of further rapid deterioration or loss of fabric; no А
- solution agreed. Immediate risk of further rapid deterioration or loss of fabric; В solution agreed but not yet implemented.
- C Slow decay; no solution agreed.
- Slow decay; solution agreed but F not yet implemented.

D

Е

use).

Under repair or in fair to good repair, but no user identified; or under threat of vacancy with no obvious new user (applicable only to buildings capable of beneficial

Repair scheme in progress and (where applicable) end use or user identified; or functionally redundant buildings with new use agreed but not yet implemented.

NOTE Last year's priority category is shown in brackets (otherwise, New Entry is noted).

- Conservation Area Listed Building Local Planning Authority National Park CA
- LB I PA
- NP RPG
- Registered Park and Garden Scheduled Monument SM
- ŬA Unitary Authority World Heritage Site WHS

HERITAGE AT RISK 2015 / EAST MIDLANDS / NORTH KESTEVEN



© Historic England Archive

	SITE NAME:	Church of All Saints, Main Street, Beckingham	Grade I listed medieval church. The chancel, organ chamber/vestry, nave and north aisle have all been re-
	LIST ENTRY NUMBER:	1062154	Contact: Ben Robinson 01604 735460
	OWNER TYPE:	Commercial company	
	PRIORITY CATEGORY:	D (D)	
	OCCUPANCY:	Part occupied/part in use	
	CONDITION:	Poor	
	DESIGNATION:	Listed Building grade II*	Phoenix Trust. Building sold. Planning Permission and Listed Building Consent given for mixed use conversion.
	SITE NAME:	Former maltings of Bass Industrial Estate, Mareham Lane, Sleaford	Maltings, 1892-1905. Only partly used and deteriorating. Although partly destroyed by fire this is a robust building. A feasibility study has been undertaken in collaboration with

	SITE NAME:	Church of All Saints, Main Street, Beckingham	Grade I listed medieval church. The chancel, organ chamber/vestry, nave and north aisle have all been re-
tut n	DESIGNATION:	Listed Place of Worship grade I	roofed with Historic England and Heritage Lottery Fund grant aid. Repairs to the south aisle and south porch roofs
	CONDITION:	Poor	have been previously undertaken and repairs to the tower roof and associated timber work have recently been
1 The site	PRIORITY CATEGORY:	C (C)	completed. Further repairs are needed including work to
	OWNER TYPE:	Religious organisation	the pew platform and chancel.
	LIST ENTRY NUMBER:	1360525	Contact: Ben Robinson 01604 735460

© Historic England

	SITE NAME:	Church of St Swithin, Main Road, Leadenham	Grade I listed church dating from the C13 with nave, clerestory, chancel, arcaded north and south aisles and a
	DESIGNATION:	Listed Place of Worship grade I, CA	tower with pinnacles surmounted with a crocketed spire. The significant painted ceiling to the chancel was designed and implemented by Pugin in 1841 and was restored in
	CONDITION:	Poor	2008. Water ingress via roof coverings had caused extensive damage and urgent recovering was necessary
	PRIORITY CATEGORY:	F (F)	Repair Grant for Places of Worship was offered and the
	OWNER TYPE:	Religious organisation	first phase of roof repairs was completed in summer 2014. The second phase of roofing work grant-aided by the
	LIST ENTRY NUMBER:	1147388	Heritage Lottery Fund started on site in 2015.
c England			Contact: Penny Evans 01604 735415

© Historic

SITE NAME:	Haverholme Priory, Ewerby and Evedon			
DESIGNATION:	Scheduled Monument, 3 LBs	LIST ENTRY NUMBER:	1004984	
CONDITION:	Extensive significant problems	TREND:	Declining	
PRINCIPAL VULNERABILITY:	Arable ploughing	NEW ENTRY?:	No	
OWNER TYPE: Private		CONTACT:	Ben Robinson 01604 735460	
SITE NAME:	Settlement site 650yds (600m) east of Holme Hour	se, Heckington		
DESIGNATION:	Scheduled Monument	LIST ENTRY NUMBER:	1004927	
CONDITION:	Extensive significant problems Arable ploughing		Declining	
PRINCIPAL VULNERABILITY:			No	
OWNER TYPE:	Private	CONTACT:	Ben Robinson 01604 735460	
SITE NAME:	Roman villa west of Hill Holt Farm, Norton Disney	,		
DESIGNATION:	Scheduled Monument	LIST ENTRY NUMBER:	1005018	
CONDITION:	Extensive significant problems	TREND:	Declining	
PRINCIPAL VULNERABILITY:	Arable ploughing	NEW ENTRY?:	No	
OWNER TYPE:	Private	CONTACT:	Ben Robinson 01604 735460	

PRIORITY CATEGORIES

Immediate risk of further rapid deterioration or loss of fabric; no А

- Immediate risk of further rapid deterioration or loss of fabric; solution agreed but not yet В implemented.
- C Slow decay; no solution agreed.

 D Slow decay; solution agreed but F not yet implemented.
 E Under repair or in fair to good repair, but no user lacentified; or under threat of vacancy with no obvious new user (applicable only to buildings capable of beneficial use) use).

Repair scheme in progress and (where applicable) end use or user identified; or functionally redundant buildings with new use agreed but not yet implemented.

NOTE Last year's priority category is shown in brackets (otherwise, New Entry is noted).

- CA Conservation Area LB Listed Building LPA Local Planning Authon NP National Park RPG Registered Park and 0 SM Scheduled Monumen UA Unitary Authority WHS World Heritage Site

 - Conservation Area Listed Building Local Planning Authority National Park Registered Park and Garden Scheduled Monument

HERITAGE AT RISK 2015 / EAST MIDLANDS / NORTH KESTEVEN / SOUTH HOLLAND

SITE NAME:	Butt Mound bowl barrow, Butt Lees, Silk Willou	ighby	
DESIGNATION:	Scheduled Monument	LIST ENTRY NUMBER:	1018899
CONDITION:	Generally unsatisfactory with major localised problems	TREND:	Declining
PRINCIPAL VULNERABILITY:	Arable clipping	NEW ENTRY?:	No
OWNER TYPE:	Private	CONTACT:	Ben Robinson 01604 735460
SITE NAME:	Folk Moot bowl barrow, Butt Lees, Silk Willoug	hby	
DESIGNATION:	Scheduled Monument	LIST ENTRY NUMBER:	1018900
CONDITION:	Generally unsatisfactory with major localised problems	TREND:	Declining
PRINCIPAL VULNERABILITY:	Arable clipping	NEW ENTRY ?:	No
OWNER TYPE:	Private	CONTACT:	Ben Robinson 01604 735460
SITE NAME:	Silkby Chapel remains, Butt Lees, Silk Willoughb	у	
DESIGNATION:	Scheduled Monument	LIST ENTRY NUMBER:	1018901
CONDITION:	Generally unsatisfactory with major localised problems	TREND:	Declining
PRINCIPAL VULNERABILITY:	Arable ploughing	NEW ENTRY?:	No
OWNER TYPE:	Private	CONTACT:	Ben Robinson 01604 735460
SITE NAME:	Rauceby Hospital, Sleaford		
DESIGNATION:	Conservation Area, part in RPG grade II	NEW ENTRY?:	No
CONDITION:	Very bad	TREND:	Deteriorating significantly
VULNERABILITY:	Medium	CONTACT:	Marianna Porter (LPA) 01529 414155
SITE NAME:	Sleaford No. I, Sleaford No. 2 and Sleaford Exte	ension, Sleaford	
DESIGNATION:	Conservation Area, 141 LBs, SM	NEW ENTRY?:	No
CONDITION:	Very bad	TREND:	Deteriorating
VULNERABILITY:	Medium	CONTACT:	Marianna Porter (LPA) 01529 414155

SOUTH HOLLAND

	SITE NAME:	Crowland Manor, 5, East Street, Crowland	Former Manor, 1690, with mid-C18 additions possibly William Sands the younger of Spalding. Limestone ashl
	DESIGNATION:	Listed Building grade II*, CA	north front and red brick south front with ashlar dressings. Some works undertaken internally but external repair word
	CONDITION:	Poor	appears incomplete. Missing stone slates from part of roof has led to water ingress. Brickwork bulging, but structural condition uncertain.
	OCCUPANCY:	Occupied/in use	
	PRIORITY CATEGORY:	A (A)	
	OWNER TYPE:	Private	
: England	LIST ENTRY NUMBER:	1359273	Contact: Ben Robinson 01604 735460

© Historic E



	SITE NAME:	Ruined nave and west front of Crowland Abbey, Crowland	Crowland Abbey was founded in the early C8, commemorating the site of St Guthlac's hermitage. It was
	DESIGNATION:	Listed Place of Worship grade I, SM, CA	re-founded as a Benedictine Abbey in the mid-C10. The north aisle is used as the parish church, and repairs to the church roof have recently been completed. However, the
	CONDITION:	Poor	ruined nave, with its important west front, is deteriorating. Falling masonry has caused safety concerns. Conservation
	OCCUPANCY:	N/A	work funded by a grant from Historic England started on
	PRIORITY CATEGORY:	F (A)	site in 2015.
	OWNER TYPE:	Religious organisation	
	LIST ENTRY NUMBER:	1064550	Contact: Ben Robinson 01604 735460

PRIORITY CATEGORIES

© Historic England

- Immediate risk of further rapid deterioration or loss of fabric; no А
- Immediate risk of further rapid deterioration or loss of fabric; solution agreed but not yet В implemented.
- C Slow decay; no solution agreed.
- D Slow decay; solution agreed but F not yet implemented.
 E Under repair or in fair to good repair, but no user identified; or under threat of vacancy with no obvious new user (applicable only to buildings capable of beneficial use) use).
 - Repair scheme in progress and (where applicable) end use or user identified; or functionally redundant buildings with new use agreed but not yet implemented.
- NOTE Last year's priority category is shown in brackets (otherwise, New Entry is noted).

- CA LB LPA NP RPG SM
- Conservation Area Listed Building Local Planning Authority National Park Registered Park and Garden Scheduled Monument
- UA Unitary Authority WHS World Heritage Site

HERITAGE AT RISK 2015 / EAST MIDLANDS / SOUTH HOLLAND

SITE NAME:	Sneaths Mill, Lutton Gowts, Lutton	Octagonal brick tower windmill, 1779. Unique in Lincolnshire and the oldest surviving tower mill in the
DESIGNATION:	Listed Building grade I	county. Ceased to work in the 1930s and emergency repairs carried out in 1992. Urgent repairs to make the
CONDITION:	Fair	building weathertight and secure were completed in 201 with Historic England grant aid and support from other
OCCUPANCY:	Vacant/not in use	sources. Sneaths Mill Trust are seeking funding for furthe
PRIORITY CATEGORY:	E (E)	work and are considering options for a viable use for the site.
OWNER TYPE:	Charity (heritage)	
LIST ENTRY NUMBER:	1064530	Contact: Jon Breckon 01604 735449
	DESIGNATION: CONDITION: OCCUPANCY: PRIORITY CATEGORY: OWNER TYPE:	LuttonDESIGNATION:Listed Building grade ICONDITION:FairOCCUPANCY:Vacant/not in usePRIORITY CATEGORY:E (E)OWNER TYPE:Charity (heritage)



© Historic Engla

© Historic England

House, C17 refronted in the C18 and incorporating SITE NAME: Old office block of Land Settlement Association, Mallard medieval monastic ruins. Stands within an area of intensive market gardens with no curtilage. Suffering serious Road, Low Fulney, Spalding structural damage. Urgent works were carried out in 2004, DESIGNATION: Listed Building grade II* underwritten by Historic England grant aid. In 2008 permission was granted to build glasshouses near to the CONDITION: Very bad building, further restricting the curtilage. OCCUPANCY: Vacant/not in use PRIORITY CATEGORY: A (A) OWNER TYPE: Private LIST ENTRY NUMBER: 1359567 Contact: Ben Robinson 01604 735460

	SITE NAME:	Church of Holy Trinity, Hillgate, Gedney Hill	Parish church dating from the late C14 and mid C15, restored by James Fowler of Louth in the 1870s. The
	DESIGNATION:	Listed Place of Worship grade II*	church is unusual for Lincolnshire for its internal timber frame and fine timber nave arcades. There are deeply
	CONDITION:	Poor	eroded sections of pointing to the tower, decay to structural timbers to the tower roof and water ingress via
	PRIORITY CATEGORY:	C (C)	the tower roof covering.
	OWNER TYPE:	Religious organisation	
	LIST ENTRY NUMBER:	4677	Contact: Jon Breckon 01604 735449

© Historic England

	SITE NAME:	Chapel of St James, Roman Road, Moulton	This tiny and unusual church designed by William Sands of Spalding in 1722 was originally an octagonal single cell
	DESIGNATION:	Listed Place of Worship grade II*	building. Red brick with a moulded cornice and giant order brick pilasters of very high quality, with limestone ashlar
	CONDITION:	Very bad	capitals and bases, an octagonal slate covered roof and an open bell turret or cupola. The condition of the roofs is
	PRIORITY CATEGORY:	B (A)	poor, causing damage to the interior plasterwork. External
	OWNER TYPE:	Religious organisation	brickwork also needs careful conservation. A Heritage Lottery Fund Repair Grant for Places of Worship was
	LIST ENTRY NUMBER:	1359293	offered in 2014.
			Contact: Penny Evans 01604 735415

© Historic England



Methodist church, built by F Boreham in 1887. The SITE NAME: Broad Street Methodist Church and attached Sunday School, attached Sunday School serves as a church hall and provides services to the wider community. Red brick Broad Street, Spalding construction with ashlar dressings and decorative banding. Listed Place of Worship grade II, The extensive slate roofs had been considerably tingled DESIGNATION: CA indicating widespread nail fatigue. Re-roofing of the church was completed in 2014 following a Repair Grant for Places CONDITION: Poor of Worship and plans for re-roofing the Sunday School are PRIORITY CATEGORY: F (F) well advanced. OWNER TYPE: Religious organisation LIST ENTRY NUMBER: 1067614 Contact: Ben Robinson 01604 735460

© Historic England

PRIORITY	CAI	EGO	RIES

- Immediate risk of further rapid deterioration or loss of fabric; no
- solution agreed. Immediate risk of further rapid В deterioration or loss of fabric; solution agreed but not yet implemented.
- C Slow decay; no solution agreed.
- Slow decay; solution agreed but $\ \ F$ not yet implemented.

D

Е

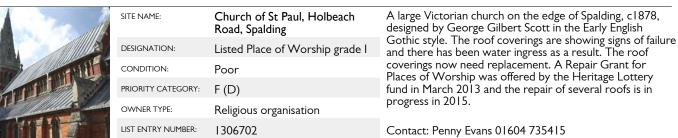
Under repair or in fair to good repair, but no user identified; or under threat of vacancy with no obvious new user (applicable only to buildings capable of beneficial use)

Repair scheme in progress and (where applicable) end use or user identified; or functionally redundant buildings with new use agreed but not yet implemented.

NOTE Last year's priority category is shown in brackets (otherwise, New Entry is noted).

- Conservation Area Listed Building CA
- LB I PA
- Local Planning Authority National Park NP
- RPG Registered Park and Garden Scheduled Monument
- SM
- ŬA
- Unitary Authority World Heritage Site WHS

HERITAGE AT RISK 2015 / EAST MIDLANDS / SOUTH HOLLAND



© Historic England

BisticationScheduled NorumentINTENTIAL NUMBER1004978CONDITIONExtensive significant problemsTREND:DecliningPRINCIPAL VUNERABUTY:Arable ploughingNEW ENTRY:NoOWNER TYPE:PrivateCONTACT:Ben Robinson 01604 735460STEINAME:Settlement north of The Parks, Deeping St. Nicholas:UST ENTRY NUMBER:1004980STEINAME:Settlement north of The Parks, Deeping St. Nicholas:UST ENTRY NUMBER:1004980STEINAME:Scheduled MonumentUST ENTRY NUMBER:1004980CONDITION:Extensive significant problemsINEND:DecliningRINCRAR, VUNERABUTY:Arable ploughingNEW ENTRY:NoOWNER TYPE:PrivateCONTACT:Ben Robinson 01604 735460STEINAME:Settlement south west of The Parks, Deeping St. Nicho:Settlement south west of The Parks, Deeping St. Nicho:STEINAME:Settlement south west of The Parks, Deeping St. Nicho:Settlement south west of The Parks, Deeping St. Nicho:STEINAME:Scheduled MonumentUST ENTRY NUMBER:1004981CONDITION:Extensive significant problemsTREND:DecliningSTEINAME:Settlement south east of Lower Delgate Farm, Wester:NoSTEINAME:Settlement south east of Lower Delgate Farm, Wester:NoSTEINAME:Settlement south east of Lower Delgate Farm, Wester:NoSTEINAME:Settlement south east of Lower Delgate Farm, Wester:NoSteinamentarie:Arable ploughingNEW ENTRY:NoSteinamentari				
Constrained Extensive significant problems TREND: Declining MRINCIPAL VULNERABULTY: Arable ploughing NEW ENTRY: No OWNER TYPE Private CONTACT: Ben Robinson 01604 735460 STE NAME: Settlement north of The Parks, Deeping St. Nicholas: USTENTARY NUMBER 1004980 STE NAME: Settlement north of The Parks, Deeping St. Nicholas: Declining DESIGNATION Scheduled Monument LIST ENTRY NUMBER 1004980 CONDITION: Extensive significant problems TREND: Declining OWNER TYPE: Private CONTACT: Ben Robinson 01604 735460 STE NAME: Settlement south west of The Parks, Deeping St. Nichors: UST ENTRY NUMBER DESIGNATION: Scheduled Monument LIST ENTRY NUMBER 1004981 CONDITION: Extensive significant problems TREND: Declining OWNER TYPE: Private CONTACT: Ben Robinson 01604 735460 STE NAME: Settlement south east of Lower Delgate Farm, Weiter: No CONDITION: Scheduled Monument LIST ENTRY NUMBER IO02945 <td>SITE NAME:</td> <td>Settlement north east of Whitebread Farm</td> <td>n, Crowland</td> <td></td>	SITE NAME:	Settlement north east of Whitebread Farm	n, Crowland	
PRINCIPAL VOLNERABILITY: Arable ploughing New ENTRY: No OWNER TYPE: Private CONTACT: Ben Robinson 01604 735460 STEE NAME: Settlement north of The Parks, Deeping St. Nicholas: INFERTIVE NUMBER: 1004980 DERSONATION: Scheduled Monument INFERTIVE NUMBER: 1004980 CONDITION: Extensive significant problems TREND: Declining OWNER TYPE: Private CONTACT: Ben Robinson 01604 735460 OWNER TYPE: Private CONTACT: Ben Robinson 01604 735460 STEE NAME: Settlement south west of The Parks, Deeping St. Nicholas: ISTENT NUMBER: 1004981 DERSONATION: Scheduled Monument USE ENTRY NUMBER: 1004981 CONDITION: Extensive significant problems TREND: Declining OWNER TYPE: Arable ploughing No ISTENT NUMBER: 1004981 CONDITION: Extensive significant problems TREND: Declining Settlement south east of Lower Delgate Farm, West: No ISTENTRY NUMBER: 1002455 CONDITION: Extensive signifi	DESIGNATION:	Scheduled Monument	LIST ENTRY NUMBER:	1004978
PrivatePrivateCONTACT:RetOWNER TYPE:PrivateCONTACT:Ben Robinson 01 604 735460STE NAMI:Settelment north of The Parks, Deeping St. NicholasDEIGONATION:Scheduled MonumentUST ENTRY NUMBRE1004980CONTACT:Scheduled MonumentUST ENTRY NUMBRE1004980CONTACT:Scheduled MonumentNEW ENTRY:NoOWNER TYPE:PrivateCONTACT:Ben Robinson 01 604 735460OWNER TYPE:PrivateCONTACT:Ben Robinson 01 604 735460STE NAMI:Settelment south west of The Parks, Deeping St. Ni-VasSettelment South West of The Parks, Deeping St. Ni-VasSTE NAMI:Settelment south west of The Parks, Deeping St. Ni-VasSettelment South West of The Parks, Deeping St. Ni-VasSTE NAMI:Settelment south west of The Parks, Deeping St. Ni-VasSettelment South WestSTE NAMI:Settelment south west of The Parks, Deeping St. Ni-VasSouthard St. Ni-VasSettelment south east of Lower Delgate Farm, WestNoSTE NAMI:Settelment south east of Lower Delgate Farm, WestSouthard St. Ni-VasSTE NAMI:Settelment south east of Lower Delgate Farm, WestNoCONDITION:Scheduled MonumentMEND:NoDEISGNATION:Settelmite significant problemsTREND:Southard St. Ni-VasSettelment south east of Lower Delgate Farm, WestSouthard St. Ni-VasNoCONDITION:Scheduled MonumentMEND:NoSettelment South east of Lower Delgate Farm, WestNoSouthard St. Ni-Vas <td>CONDITION:</td> <td>Extensive significant problems</td> <td>TREND:</td> <td>Declining</td>	CONDITION:	Extensive significant problems	TREND:	Declining
STRE MMR:Settlement north of The Parks, Deeping St. NicholsDESIGNATION:Scheduled MonumentLIST ENTRY NUMBER1004980CONDITON:Extensive significant problemsTRIND:DecliningPRINCIPAL VULNERABILITY:Anable ploughingNEW ENTRY:NoOWNER TYPE:PrivateCONTACT:Ben Robinson 01604 735460STRE MMR:Settlement south west of The Parks, Deeping St. JuliantBen Robinson 01604 735460STRE MMR:Scheduled MonumentUIT ENTRY NUMBER1004981CONDITON:Extensive significant problemsTRIND:DecliningOWNER TYPE:PrivateContact:Ben Robinson 01604 735460OWNER TYPE:Scheduled MonumentUIT ENTRY NUMBER1004981OWNER TYPE:PrivateContact:Ben Robinson 01604 735460OWNER TYPE:PrivateContact:Ben Robinson 01604 735460STE NAME:Scheduled MonumentUIT ENTRY NUMBER1002945CONDITION:Extensive significant problemsTRIND:DecliningSTE NAME:Scheduled MonumentUIT ENTRY NUMBER1002945CONDITION:Extensive significant problemsNEW ENTRY:NoOWNER TYPE:PrivateContact:Ben Robinson 01604 735460STE NAME:Scheduled MonumentUIT ENTRY NUMBER1002945CONDITION:Scheduled MonumentUIT ENTRY NUMBER1002945CONDITION:PrivateContact:Ben Robinson 01604 735460STE NAME:Desenvation Area, 3 LBSNEW ENTRY:No <td>PRINCIPAL VULNERABILITY:</td> <td>Arable ploughing</td> <td>NEW ENTRY ?:</td> <td>No</td>	PRINCIPAL VULNERABILITY:	Arable ploughing	NEW ENTRY ?:	No
DESIGNATION: Scheduled Monument UST ENTRY NUMBER: 1004980 CONDITION: Extensive significant problems TREND: Declining PRINCIPAL VULNERABILITY: Arable ploughing NEW ENTRY: No OWNER TYPE: Private CONTACT: Ben Robinson 01604 735460 STE NAME: Settlement south west of The Parks, Deeping St. NI-VIEW Io04981 CONDITION: Scheduled Monument List ENTRY NUMBER: 1004981 CONDITION: Settlement south east of Lower Delgate Farm, WEWE MRY: No OWNER TYPE: Scheduled Monument List ENTRY NUMBER: 1002945 CONDITION: Scheduled Monument NEW ENTRY: No OWNER TYPE: Private OONTACT: Ben Robinson 01604 735460 OWNER TYPE: Private CONTACT: Ben Robinson 01604 735460 STE NAME: D	OWNER TYPE:	Private	CONTACT:	Ben Robinson 01604 735460
CONDITION:Extensive significant problemsTREND:DecliningRRINCIPAL VULNERABILITY:Arable ploughingNEW ENTRY:NoOWNER TYPE:PrivateCONTACT:Ben Robinson 01604 735460STET NAME:Settlement south west of The Parks, Deeping St. NU-SU-SU-SU-SU-SU-SU-SU-SU-SU-SU-SU-SU-SU	site name:	Settlement north of The Parks, Deeping St	. Nicholas	
RRINCIPAL VULNERABILITY: Arable ploughing New ENTRY: No OWNER TYPE: Private CONTACT: Ben Robinson 01604 735460 SHE NAME: Settlement south west of The Parks, Deeping St. Ni-blas International Control of Control	DESIGNATION:	Scheduled Monument	LIST ENTRY NUMBER:	1004980
OWNER TYPE:PrivatePrivateCONTACT:Ben Robinson 01604 735460STE NAME:Settlement south west of The Parks, Deeping SL	CONDITION:	Extensive significant problems	TREND:	Declining
SITE NAME: Settlement south west of The Parks, Deeping St. Nicholas DESIGNATION: Scheduled Monument LIST ENTRY NUMBER: 1004981 CONDITION: Extensive significant problems TREND: Declining PRINCIPAL VULNERABILITY: Arable ploughing NEW ENTRY: No OWNER TYPE: Private CONTACT: Ben Robinson 01604 735460 SITE NAME: Settlement south east of Lower Delgate Farm, West 1002945 CONDITION: Scheduled Monument LIST ENTRY NUMBER: 1002945 CONTACT: Ben Robinson 01604 735460 Settemst south east of Lower Delgate Farm, West 1002945 CONDITION: Scheduled Monument LIST ENTRY NUMBER: 1002945 CONDITION: Scheduled Monument LIST ENTRY NUMBER: 1002945 CONDITION: Scheduled Monument LIST ENTRY NUMBER: 1002945 CONDITION: Arable ploughing New ENTRY: No OWNER TYPE: Designation: CONTACT: Ben Robinson 01604 735460 STEE NAME: Deservation Area, 3 LBS NEW ENTRY: No CONDITION: Very bad REND: Deteriorating significantly	PRINCIPAL VULNERABILITY:	Arable ploughing	NEW ENTRY?:	No
DESIGNATION:Scheduled MonumentLIST ENTRY NUMBER:1004981CONDITION:Extensive significant problemsTREND:DecliningPRINCIPAL VULNERABILITY:Arable ploughingNEW ENTRY:NoOWNER TYPE:PrivateCONTACT:Ben Robinson 01604 735460STE NAME:Settlement south east of Lower Delgate Farm, WE:Io02945DESIGNATION:Scheduled MonumentLIST ENTRY NUMBER:1002945CONDITION:Extensive significant problemsTREND:DecliningCONDITION:Arable ploughingNEW ENTRY:NoOWNER TYPE:PrivateConservation Area, 3 LBSNEW ENTRY:NoCONDITION:Ling SuttonTREND:Declining significantlyVULNERABILITY:HighConservation Area, 29 LBSNEW ENTRY:NoSTE NAME:Conservation Area, 29 LBSNEW ENTRY:NoDESIGNATION:Conservation Area, 29 LBSNEW ENTRY:NoDESIGNATION:Yery badNEW ENTRY:NoOUTROT:Yery badNEW ENTRY:NoDESIGNATION:Conservation Area, 29 LBSNEW ENTRY:NoDESIGNATION:Yery badNEW ENTRY: <td>OWNER TYPE:</td> <td>Private</td> <td>CONTACT:</td> <td>Ben Robinson 01604 735460</td>	OWNER TYPE:	Private	CONTACT:	Ben Robinson 01604 735460
CONDITION:Extensive significant problemsTREND:DecliningPRINCIPAL VULNERABILITY:Arable ploughingNEW ENTRY?:NoOWNER TYPE:PrivateCONTACT:Ben Robinson 01604 735460STE NAME:Settlement south east of Lower Delgate Farm, WestBen Robinson 01604 735460STE NAME:Settlement south east of Lower Delgate Farm, West1002945DESIGNATION:Scheduled MonumentUST ENTRY NUMBER:1002945CONDITION:Extensive significant problemsTREND:DecliningRNICIPAL VULNERABILITY:Arable ploughingNEW ENTRY?:NoOWNER TYPE:PrivateCONTACT:Ben Robinson 01604 735460STE NAME:Dawsmere, GedneyCONTACT:Ben Robinson 01604 735460STE NAME:Dawsmere, GedneyNoSettensive significant problemsNoCONDITION:Very badNEW ENTRY?:NoNoCONDITION:Very badTREND:Deteriorating significantlyVULNERABILITY:HighCONTACT:Paul Jackson (LPA) 01775 761161STE NAME:Long SuttonSettensive 29 LBSNew ENTRY?:STE NAME:Conservation Area, 29 LBSNEW ENTRY?:NoDESIGNATION:Very badTREND:NoDESIGNATION:Very badNEW ENTRY?:NoDESIGNATION:Very badNew ENTRY?:NoDESIGNATION:Very badNEW ENTRY?:NoDESIGNATION:Very badNEW ENTRY?:No	SITE NAME:	Settlement south west of The Parks, Deep	ing St. Nicholas	
PRINCIPAL VULNERABILITY: Arable ploughing NEW ENTRY: No OWNER TYPE: Private CONTACT: Ben Robinson 01604 735460 SITE NAME: Settlement south east of Lower Delgate Farm, West 1002945 DESIGNATION: Scheduled Monument UST ENTRY NUMBER 1002945 CONDITION: Extensive significant problems TREND: Declining PRINCIPAL VULNERABILITY: Arable ploughing NEW ENTRY: No OWNER TYPE: Private CONTACT: Ben Robinson 01604 735460 OWNER TYPE: Arable ploughing NEW ENTRY: No OWNER TYPE: Private Conservation Area, 3 LBs NEW ENTRY: No CONDITION: Very bad TREND: Deteriorating significantly VULNERABILITY: Konservation Area, 3 LBs NEW ENTRY: No STEE NAME: Long Sutton TREND: Paul Jackson (LPA) 01775 761161 STEE NAME: Long Sutton Stervation Area, 29 LBs NEW ENTRY: No STEE NAME: Very bad Stervation Area, 29 LBs NEW ENTRY: No signific	DESIGNATION:	Scheduled Monument	LIST ENTRY NUMBER:	1004981
OWNER TYPE:PrivatePrivateCONTACT:Ben Robinson 01604 735460SITE NAME:Settlement south east of Lower Delgate Farm, Weither1002945DESIGNATION:Scheduled MonumentLIST ENTRY NUMBER:1002945CONDITION:Extensive significant problemsTREND:DecliningPRINCIPAL VULNERABILITY:Arable ploughingNEW ENTRY?:NoOWNER TYPE:PrivateCONTACT:Ben Robinson 01604 735460SITE NAME:Deswmere, GedneyCONTACT:Ben Robinson 01604 735460SITE NAME:Deswmere, GedneyCONTACT:Ben Robinson 01604 735460ONDITION:Conservation Area, 3 LBsNEW ENTRY?:NoCONDITION:Very badTREND:Deteriorating significantlyVULNERABILITY:IngContact:Paul Jackson (LPA) 01775 761161SITE NAME:Conservation Area, 29 LBsNEW ENTRY?:NoDESIGNATION:Very badNEW ENTRY?:NoDESIGNATION:Very badVery ENTRY?:NoSITE NAME:Conservation Area, 29 LBsNEW ENTRY?:NoDESIGNATION:Very badTREND:No significant change	CONDITION:	Extensive significant problems	TREND:	Declining
Site NAME: Settlement south east of Lower Delgate Farm, Weither Idst ENTRY NUMBER: Id02945 DESIGNATION: Scheduled Monument Ilst ENTRY NUMBER: Id02945 CONDITION: Extensive significant problems REND: Declining PRINCIPAL VULNERABILITY: Arable ploughing NeW ENTRY: No OWNER TYPE: Private CONTACT: Ben Robinson 01604 735460 SITE NAME: Dawsmere, Gedney Very Dad No CONDITION: Very bad REND: Deteriorating significantly VULNERABILITY: High CONTACT: Paul Jackson (LPA) 01775 761161 SITE NAME: Long Sutton NEW ENTRY: No VULNERABILITY: Conservation Area, 29 LBS NEW ENTRY: No SITE NAME: Conservation Area, 29 LBS NEW ENTRY: No SITE NAME: Conservation Area, 29 LBS NEW ENTRY: No SITE NAME: Conservation Area, 29 LBS NEW ENTRY: No ONDITION: Very bad TEND: No significant change	PRINCIPAL VULNERABILITY:	Arable ploughing	NEW ENTRY?:	No
DESIGNATION:Scheduled MonumentLIST ENTRY NUMBER:1002945CONDITION:Extensive significant problemsTREND:DecliningPRINCIPAL VULNERABILITY:Arable ploughingNEW ENTRY?:NoOWNER TYPE:PrivateCONTACT:Ben Robinson 01604 735460OWNER TYPE:Dawsmere, GedneyVILNERABILITY:NoDESIGNATION:Conservation Area, 3 LBsNEW ENTRY?:NoCONDITION:Very badTREND:Deteriorating significantlyVULNERABILITY:HighCONTACT:Paul Jackson (LPA) 01775 761161STE NAME:Conservation Area, 29 LBsNEW ENTRY?:NoDESIGNATION:Very badNEW ENTRY?:NoDESIGNATION:Very badNEW ENTRY?:NoDESIGNATION:Conservation Area, 29 LBsNEW ENTRY?:NoCONDITION:Very badTREND:No significant change	OWNER TYPE:	Private	CONTACT:	Ben Robinson 01604 735460
CONDITION:Extensive significant problemsTREND:DecliningPRINCIPAL VULNERABILITY:Arable ploughingNEW ENTRY?:NoOWNER TYPE:PrivateCONTACT:Ben Robinson 01604 735460SITE NAME:Dawsmere, GedneyVVDESIGNATION:Conservation Area, 3 LBsNEW ENTRY?:NoCONDITION:Very badTREND:Deteriorating significantlyVULNERABILITY:HighCONTACT:Paul Jackson (LPA) 01775 761161SITE NAME:Conservation Area, 29 LBsNEW ENTRY?:NoCONDITION:Very badNEW ENTRY?:NoDESIGNATION:Conservation Area, 29 LBsNEW ENTRY?:NoCONDITION:Very badTREND:NoCONDITION:Very badTREND:NoCONDITION:Very badTREND:NoCONDITION:Very badTREND:NoCONDITION:Very badTREND:No	SITE NAME:	Settlement south east of Lower Delgate Fa	arm, Weston	
PRINCIPAL VULNERABILITY: Arable ploughing NEW ENTRY: No OWNER TYPE: Private CONTACT: Ben Robinson 01604 735460 SITE NAME: Dawsmere, Gedney VILVERABILITY: No DESIGNATION: Conservation Area, 3 LBs NEW ENTRY: No CONDITION: Very bad TREND: Deteriorating significantly VULNERABILITY: High CONTACT: Paul Jackson (LPA) 01775 761161 SITE NAME: Long Sutton Sutton NEW ENTRY: No DESIGNATION: Conservation Area, 29 LBs NEW ENTRY: No OUDITION: Very bad TREND: No significant change	DESIGNATION:	Scheduled Monument	LIST ENTRY NUMBER:	1002945
OWNER TYPE:PrivatePrivateCONTACT:Ben Robinson 01604 735460SITE NAME:Dawsmere, Gedney	CONDITION:	Extensive significant problems	TREND:	Declining
Invate Demonstration Definition of contrasts too SITE NAME: Dawsmere, Gedney No DESIGNATION: Conservation Area, 3 LBs NEW ENTRY?: No CONDITION: Very bad TREND: Deteriorating significantly VULNERABILITY: High CONTACT: Paul Jackson (LPA) 01775 761161 SITE NAME: Long Sutton NEW ENTRY?: No DESIGNATION: Conservation Area, 29 LBs NEW ENTRY?: No CONDITION: Very bad TREND: No significant change	PRINCIPAL VULNERABILITY:	Arable ploughing	NEW ENTRY ?:	No
DESIGNATION: Conservation Area, 3 LBs NEW ENTRY?: No CONDITION: Very bad TREND: Deteriorating significantly VULNERABILITY: High CONTACT: Paul Jackson (LPA) 01775 761161 SITE NAME: Long Sutton NEW ENTRY?: No DESIGNATION: Conservation Area, 29 LBs NEW ENTRY?: No CONDITION: Very bad TREND: No significant change	OWNER TYPE:	Private	CONTACT:	Ben Robinson 01604 735460
CONDITION: Very bad TREND: Deteriorating significantly VULNERABILITY: High CONTACT: Paul Jackson (LPA) 01775 761161 SITE NAME: Long Sutton Very bad New ENTRY: No DESIGNATION: Conservation Area, 29 LBs New ENTRY: No significant change	SITE NAME:	Dawsmere, Gedney		
VULNERABILITY: High CONTACT: Paul Jackson (LPA) 01775 761161 SITE NAME: Long Sutton Esignation: Conservation Area, 29 LBs New ENTRY?: No CONDITION: Very bad TREND: No significant change	DESIGNATION:	Conservation Area, 3 LBs	NEW ENTRY?:	No
SITE NAME: Long Sutton DESIGNATION: Conservation Area, 29 LBs CONDITION: Very bad	CONDITION:	Very bad	TREND:	Deteriorating significantly
DESIGNATION: Conservation Area, 29 LBs NEW ENTRY?: No CONDITION: Very bad TREND: No significant change	VULNERABILITY:	High	CONTACT:	Paul Jackson (LPA) 01775 761161
CONDITION: Very bad TREND: No significant change	site name:	Long Sutton		
	DESIGNATION:	Conservation Area, 29 LBs	NEW ENTRY?:	No
VULNERABILITY: Medium CONTACT: Paul Jackson (LPA) 01775 761161	CONDITION:	Very bad	TREND:	No significant change
	VULNERABILITY:	Medium	CONTACT:	Paul Jackson (LPA) 01775 761161

PRIORITY CATEGORIES

Immediate risk of further rapid deterioration or loss of fabric; no А

D

Е

- solution agreed. Immediate risk of further rapid deterioration or loss of fabric; В solution agreed but not yet implemented.
- C Slow decay; no solution agreed.
- Slow decay; solution agreed but F not yet implemented.

Under repair or in fair to good repair, but no user identified; or under threat of vacancy with no obvious new user (applicable only to buildings capable of beneficial use).

Repair scheme in progress and (where applicable) end use or user identified; or functionally redundant buildings with new use agreed but not yet implemented.

NOTE Last year's priority category is shown in brackets (otherwise, New Entry is noted).

- CA LB
- LPA
- Conservation Area Listed Building Local Planning Authority National Park NP RPG
 - Registered Park and Garden Scheduled Monument
- SM
- UA WHS
 - Unitary Authority World Heritage Site

SOUTH KESTEVEN

	SITE NAME:	Angel and Royal Hotel, High Street, Grantham	Medieval inn dating from C15 with substantial C18 additions at the rear. Currently in use as a hotel, much of
	DESIGNATION:	Listed Building grade I, CA	the ornately decorated stone frontage has suffered severe erosion, and many of the corniced figures are now
	CONDITION:	Fair	unrecognisable or missing. The building is otherwise in good condition.
	OCCUPANCY:	Occupied/in use	Poor condition.
	PRIORITY CATEGORY:	C (C)	
	OWNER TYPE:	Commercial company	
© Historic England	LIST ENTRY NUMBER:	1062486	Contact: Ben Robinson 01604 735460



© Historic England

© Historic England

© Historic England

	SITE NAME:	Bridge over lake, Grantham Road, Harlaxton	Circa 1822-1838. Impressive stone bridge over lake: important part of the historic landscape. Several balusters
ALC: N	DESIGNATION:	Listed Building grade II*, RPG grade II*	missing and vegetation growing out of parapets. Evidence of severe frost shattering and crumbling stonework.
A COM	CONDITION:	Poor	
	OCCUPANCY:	N/A	
	PRIORITY CATEGORY:	A (A)	
	OWNER TYPE:	Religious organisation	
	LIST ENTRY NUMBER:	187968	Contact: Penny Evans 01604 735415



	SITE NAME:	Ornamental garden steps 50 metres south west of Harlaxton Manor, Grantham Road, Harlaxton	Ornamental garden steps, 1838-1844, situated in the early C19 formal gardens to the south west of the house. Retaining wall in poor condition. Steps are sound although some rebedding needed. Repointing needed for open
	DESIGNATION:	Listed Building grade II*, RPG grade II*	joints. Significant erosion of detail. Condition survey undertaken with Historic England grant aid.
	CONDITION:	Poor	
	OCCUPANCY:	N/A	
1.1	PRIORITY CATEGORY:	C (C)	
	OWNER TYPE:	Educational (independent)	
	LIST ENTRY NUMBER:	1236717	Contact: Penny Evans 01604 735415



	LIST ENTRY NUMBER:	1236/17	Contact: Penny Evans 01604 /35415
	SITE NAME:	Railway tunnel attached to Harlaxton Manor, Grantham Road, Harlaxton	Curved brick viaduct containing a narrow gauge railway for supplying the service courtyard, 1838-1844. Part repaired; screen wall and platform remain in derelict state. Condition
	DESIGNATION:	Listed Building grade I, RPG grade II*	survey undertaken. Further brickwork and masonry repair and repointing is needed.
	CONDITION:	Poor	
	OCCUPANCY:	N/A	
	PRIORITY CATEGORY:	C (C)	
	OWNER TYPE:	Educational (independent)	
	LIST ENTRY NUMBER:	1298440	Contact: Penny Evans 01604 735415

PRIORITY CATEGORIES

Immediate risk of further rapid deterioration or loss of fabric; no А

- Immediate risk of further rapid deterioration or loss of fabric; solution agreed but not yet В implemented.
- C Slow decay; no solution agreed.

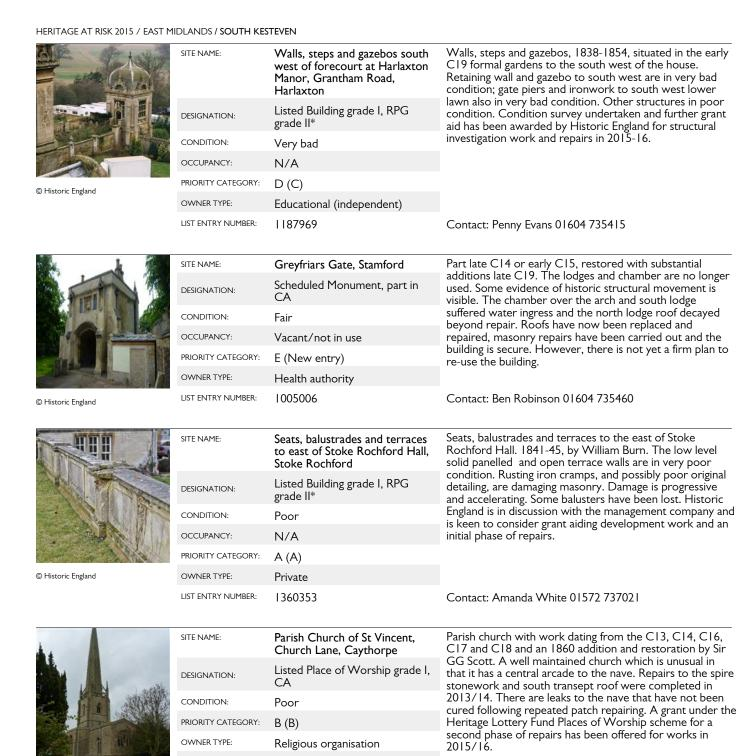
 D Slow decay; solution agreed but F not yet implemented.
 E Under repair or in fair to good repair, but no user identified; or under threat of vacancy with no obvious new user (applicable only to buildings capable of beneficial use) use).

Repair scheme in progress and (where applicable) end use or user identified; or functionally redundant buildings with new use agreed but not yet implemented.

NOTE Last year's priority category is shown in brackets (otherwise, New Entry is noted).

ABBREVIATIONS

- CA Conservation Area LB Listed Building LPA Local Planning Authon NP National Park RPG Registered Park and 0 SM Scheduled Monumen UA Unitary Authority WHS World Heritage Site Conservation Area Listed Building Local Planning Authority National Park Registered Park and Garden Scheduled Monument



© Historic England



SITE NAME:	Church of St Michael and All Angels, Main Street, Edenham	Parish church with C8, C12, C13, C15 and early C16 fabric, plus C19 work. The chancel and south aisle roof
 DESIGNATION:	Listed Place of Worship grade I	coverings have been renewed and parapet stone work secured in 2014-15, funded by a Heritage Lottery Fund
CONDITION:	Poor	Repair Grant for Places of Worship. The nave roof is leaking and the significant monuments in the chancel
PRIORITY CATEGORY:	B (B)	require conservation having been damaged by damp
OWNER TYPE:	Religious organisation	conditions over many years. The porch barrel-vaulted plaster ceiling is damaged from water ingress although the
LIST ENTRY NUMBER:	46587	porch roof slating has now been renewed. The below ground drainage is defective and has yet to be renewed
		8 · · · · · · · · · · · · · · · · · · ·

© Historic England

PRIORITY CATEGORIES

- Immediate risk of further rapid deterioration or loss of fabric; no
- solution agreed. Immediate risk of further rapid deterioration or loss of fabric: solution agreed but not yet implemented.
- Slow decay; no solution agreed. С
- Slow decay; solution agreed but F not yet implemented.

D

Е

use)

LIST ENTRY NUMBER:

1317320

- Under repair or in fair to good repair, but no user identified; or under threat of vacancy with no obvious new user (applicable only to buildings capable of beneficial
- Repair scheme in progress and (where applicable) end use or user identified; or functionally redundant buildings with new use agreed but not yet implemented.

NOTE Last year's priority category is shown in brackets (otherwise, New Entry is noted).

Contact: Penny Evans 01604 735415

Contact: Penny Evans 01604 735415

ABBREVIATIONS

- Conservation Area Listed Building LB
- I PA
- Local Planning Authority National Park NP
- RPG
- Registered Park and Garden Scheduled Monument SM ΪA
- Unitary Authority World Heritage Site WHS

40

HERITAGE AT RISK 2015 / EAST MIDLANDS / SOUTH KESTEVEN

Du -	SITE NAME:	Church of St Bartholomew, Main Street, Ingoldsby	Dating from the C14-C15, the church is of local stone with a crenelated tower apparently refaced in the C18. The
	DESIGNATION:	Listed Place of Worship grade I	timber roof to the nave is C16. The chancel was largely rebuilt in C19. The roof covering to the south aisle is in
	CONDITION:	Poor	very bad condition and admitting rainwater into the church. Below-ground drainage is contributing to dampness within
	PRIORITY CATEGORY:	D (C)	the church and the tower stonework also gives cause for
	OWNER TYPE:	Religious organisation	concern. A Repair Grant for Places of Worship has bee offered by the Heritage Lottery fund. Work is due to
	LIST ENTRY NUMBER:	1146549	commence on site in 2016.
			Contact: Penny Evans 01604 735415

© Historic England

12	SITE NAME:	Church of St James, Church Street, Skillington	A church dating from the CII (with later alterations). There are problems with rising damp and the below-
	DESIGNATION:	Listed Place of Worship grade I, CA	ground drainage system and water dispersal from the building needs to be addressed. It is possible that part of the nave requires re-roofing, and the north aisle and south
	CONDITION:	Poor	transept/chapel and porch roof coverings require repair. There is water ingress to several roofs. Ivy growth has
	PRIORITY CATEGORY:	A (A)	taken hold externally to the tower and vestry.
	OWNER TYPE:	Religious organisation	
	LIST ENTRY NUMBER:	1168300	Contact: Jon Breckon 01604 735449

© Historic England



	SITE NAME:	Church of St James, Main Street, Westborough and Dry Doddington	Rural parish church pleasantly situated on broad village green. C12 with C14 tower now demonstrating a pronounced but apparently stable lean toward the west.
	DESIGNATION:	Listed Place of Worship grade II*	The lias rubble walling suffers from continued erosion. The condition of the tower in particular is poor with numerous
1	CONDITION:	Poor	decayed stones and at high level some instability of upper spire and lucarne masonry. A Heritage Lottery Fund grant
Sur.	PRIORITY CATEGORY:	B (New entry)	has been offered and repair work is expected to be on site
TRE	OWNER TYPE:	Religious organisation	in 2015.
	LIST ENTRY NUMBER:	1253449	Contact: Ben Robinson 01604 735460

© Historic England

t tulut	SITE NAME:	Church of St James, Village Street, Woolsthorpe By Belvoir	Church, 1847 by GG Place of Nottingham. Built in the early C14 style on the site of the former St Mary's Chapel of
	DESIGNATION:	Listed Place of Worship grade II, CA	Ease. The church has suffered problems associated with structural movement and roofing defects. A Heritage Lottery Fund Repair Grant for Places of Worship has
	CONDITION:	Very bad	recently funded the renewal of nave and south aisle roofing and extensive roof timber repairs and structural works.
	PRIORITY CATEGORY:	F (D)	The condition of the stonework to the tower and the main
	OWNER TYPE:	Religious organisation	body of the church is of concern and the interior needs repair following many years of damage from water ingress.
aland	LIST ENTRY NUMBER:	1168645	Contact: Penny Evans 01604 735415

© Historic England

SITE NAME:	Roman marching camp, Ancaster		
DESIGNATION:	Scheduled Monument	LIST ENTRY NUMBER:	1004958
CONDITION:	Extensive significant problems	TREND:	Declining
PRINCIPAL VULNERABILITY:	Arable ploughing	NEW ENTRY?:	No
OWNER TYPE:	Private	CONTACT:	Ben Robinson 01604 735460
SITE NAME:	Dovecote at Barholm Old Hall, Barholm and Stowe		
SITE NAME: DESIGNATION:	Dovecote at Barholm Old Hall, Barholm and Stowe Scheduled Monument, LB grade II*, CA	LIST ENTRY NUMBER:	1018683
			1018683 Declining
DESIGNATION:	Scheduled Monument, LB grade II*, CA Generally unsatisfactory with major localised	LIST ENTRY NUMBER:	

PRIORITY CATEGORIES

Immediate risk of further rapid deterioration or loss of fabric; no А

solution agreed. Immediate risk of further rapid deterioration or loss of fabric; solution agreed but not yet В

implemented. C Slow decay; no solution agreed.

 D Slow decay; solution agreed but F not yet implemented.
 E Under repair or in fair to good repair, but no user lidentified; or under threat of vacancy with no obvious new user (applicable only to buildings capable of beneficial use) use).

Repair scheme in progress and (where applicable) end use or user identified; or functionally redundant buildings with new use agreed but not yet implemented.

NOTE Last year's priority category is shown in brackets (otherwise, New Entry is noted).

- CA Conservation Area LB Listed Building LPA Local Planning Authon NP National Park RPG Registered Park and 0 SM Scheduled Monumen UA Unitary Authority WHS World Heritage Site

 - Conservation Area Listed Building Local Planning Authority National Park Registered Park and Garden Scheduled Monument

HERITAGE AT RISK 2015 / EAST MIDLANDS / SOUTH KESTEVEN

SITE NAME:	Bronze Age saltern, Billingborough		
DESIGNATION:	Scheduled Monument	LIST ENTRY NUMBER:	1004961
CONDITION:	Generally unsatisfactory with major localised problems	TREND:	Declining
PRINCIPAL VULNERABILITY:	Animal burrowing - moderate	NEW ENTRY?:	No
OWNER TYPE:	Private	CONTACT:	Ben Robinson 01604 735460
SITE NAME:	Roman site, Priors Meadow, Deeping St. James		
DESIGNATION:	Scheduled Monument	LIST ENTRY NUMBER:	1004985
CONDITION:	Extensive significant problems	TREND:	Declining
PRINCIPAL VULNERABILITY:	Arable ploughing	NEW ENTRY?:	No
OWNER TYPE:	Private	CONTACT:	Ben Robinson 01604 735460
SITE NAME:	Five barrows north west of Heath Farm, Great F	onton	
DESIGNATION:	Scheduled Monument	LIST ENTRY NUMBER:	1004998
CONDITION:	Extensive significant problems	TREND:	Declining
PRINCIPAL VULNERABILITY:	Arable ploughing	NEW ENTRY?:	No
OWNER TYPE:	Private	CONTACT:	Ben Robinson 01604 735460
SITE NAME:	Settlement site at Greatford, Greatford / Barhol	m and Stowe	
DESIGNATION:	Scheduled Monument	LIST ENTRY NUMBER:	1004957
CONDITION:	Extensive significant problems	TREND:	Declining
PRINCIPAL VULNERABILITY:	Arable ploughing	NEW ENTRY?:	No
OWNER TYPE:	Private	CONTACT:	Ben Robinson 01604 735460
SITE NAME:	Settlement site east of Greatford village, Greatford	ord / Barholm and Sto	we
DESIGNATION:	Scheduled Monument	LIST ENTRY NUMBER:	1004934
CONDITION:	Extensive significant problems	TREND:	Declining
PRINCIPAL VULNERABILITY:	Arable ploughing	NEW ENTRY ?:	No
OWNER TYPE:	Private	CONTACT:	Ben Robinson 01604 735460
SITE NAME:	Settlement between Long Drove and Dowsby D	rain, Rippingale	
DESIGNATION:	Scheduled Monument	LIST ENTRY NUMBER:	1004977
CONDITION:	Extensive significant problems	TREND:	Declining
PRINCIPAL VULNERABILITY:	Arable ploughing	NEW ENTRY?:	No
OWNER TYPE:	Private	CONTACT:	Ben Robinson 01604 735460
SITE NAME:	Settlement between Rippingale Running Dike and	d Long Drove, Ripping	gale
DESIGNATION:	Scheduled Monument	LIST ENTRY NUMBER:	1004976
CONDITION:	Extensive significant problems	TREND:	Declining
PRINCIPAL VULNERABILITY:	Arable ploughing	NEW ENTRY?:	No
	Private	CONTACT:	Ben Robinson 01604 735460
OWNER TYPE:			
	Causewayed camp, Uffington		
OWNER TYPE: SITE NAME: DESIGNATION:		LIST ENTRY NUMBER:	1004938
SITE NAME:	Causewayed camp, Uffington	LIST ENTRY NUMBER: TREND:	1004938 Declining
SITE NAME: DESIGNATION:	Causewayed camp, Uffington Scheduled Monument		
SITE NAME: DESIGNATION: CONDITION:	Causewayed camp, Uffington Scheduled Monument Extensive significant problems	TREND:	Declining

PRIORITY CATEGORIES

Immediate risk of further rapid deterioration or loss of fabric; no А

B Immediate risk of further rapid deterioration or loss of fabric; solution agreed.
 C Slow decay; no solution agreed.

 D Slow decay; solution agreed but F not yet implemented.
 E Under repair or in fair to good repair, but no user identified; or under threat of vacancy with no obvious new user (applicable only to buildings capable of beneficial use) use).

Repair scheme in progress and (where applicable) end use or user identified; or functionally redundant buildings with new use agreed but not yet implemented.

NOTE Last year's priority category is shown in brackets (otherwise, New Entry is noted).

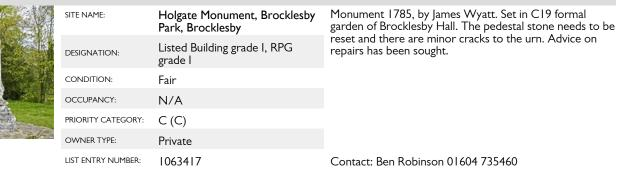
- CA Conservation Area LB Listed Building LPA Local Planning Authon NP National Park RPG Registered Park and 0 SM Scheduled Monumen UA Unitary Authority WHS World Heritage Site Conservation Area Listed Building Local Planning Authority National Park Registered Park and Garden Scheduled Monument

HERITAGE AT RISK 2015 / EAST MIDLANDS / SOUTH KESTEVEN / WEST LINDSEY

SITE NAME: Harlaxton Manor, Harlaxton A mid C19 prospective park and gardens w DESIGNATION: Registered Park and Garden A mid C19 prospective park and gardens w CONDITION: Generally satisfactory but with Generally satisfactory but with condition: Generally satisfactory but with of wider parkland due to arable agriculture.					
CONDITION: Generally unsatisfactory with major localised problems TREND: Declining PRINCIPAL VULNERABILITY: Arable ploughing NEW ENTRY?: No OWNER TYPE: Private CONTACT: Ben Robinson 01604 735 SITE NAME: Harlaxton Manor, Harlaxton A mid C19 prospective park and gardens w contemporary Jacobean/Baroque garden be kitchen garden and house. Split managemen and conversion of house and gardens to inst deterioration of built features (buildings at r of wider parkland due to arable agriculture. England grants have been awarded to repain buildings and structures. VULNERABILITY: High NEW ENTRY?: No	ITE NAME:	Barrow south we	est of Stroxton, on parish boundary	, Wyville cum Hu	ngerton / Little Ponton and Stroxton
CONDITION: problems Private New ENTRY: No PRINCIPAL VULNERABILITY: Arable ploughing New ENTRY: No OWNER TYPE: Private CONTACT: Ben Robinson 01604 735 SITE NAME: Harlaxton Manor, Harlaxton A mid C19 prospective park and gardens w contemporary Jacobean/Baroque garden bit kitchen garden and house. Split managemen and conversion of house and gardens to insi deterioration of built features (buildings at r of wider parkland due to arable agriculture. VULNERABILITY: High TREND: Declining NEW ENTRY?: No	DESIGNATION:	Scheduled Monur	nent	LIST ENTRY NUMBER:	1004999
OWNER TYPE: Private CONTACT: Ben Robinson 01604 735 SITE NAME: Harlaxton Manor, Harlaxton A mid C19 prospective park and gardens w contemporary Jacobean/Baroque garden bu kitchen garden and house. Split managemen and conversion of house and gardens to insi deterioration of built features (buildings at r of wider parkland due to arable agriculture. England grants have been awarded to repair buildings and structures. VULNERABILITY: High NEW ENTRY: No	CONDITION:		factory with major localised	TREND:	Declining
SITE NAME: Harlaxton Manor, Harlaxton A mid C19 prospective park and gardens w DESIGNATION: Registered Park and Garden and conversion of house and gardens to insider the	'RINCIPAL VULNERABILITY:	Arable ploughing		NEW ENTRY?:	No
DESIGNATION: Registered Park and Garden grade II*, 17 LBs contemporary Jacobean/Baroque garden buktchen garden and house. Split managemen and conversion of house and gardens to insideterioration of built features (buildings at rof wider parkland due to arable agriculture. England grants have been awarded to repair buildings and structures. VULNERABILITY: High TREND: Declining NEW ENTRY?: No	OWNER TYPE:	Private		CONTACT:	Ben Robinson 01604 735460
DESIGNATION: Registered Park and Garden grade II*, 17 LBs kitchen garden and house. Split managemen and conversion of house and gardens to insideterioration of built features (buildings at n of wider parkland due to arable agriculture. England grants have been awarded to repair buildings and structures. VULNERABILITY: High TREND: Declining NEW ENTRY?: No	AND	SITE NAME:	Harlaxton Manor, Harlaxton		
CONDITION: Generally satisfactory but with significant localised problems deterioration of built features (buildings at r of wider parkland due to arable agriculture. Ingland grants have been awarded to repair buildings and structures. VULNERABILITY: High High TREND: Declining High NEW ENTRY: No		DESIGNATION:		contemporary Jacobean/Baroque garden buildings, w kitchen garden and house. Split management of lands and conversion of house and gardens to institutional	
VULNERABILITY: High buildings and structures. TREND: Declining NEW ENTRY?: No		CONDITION:		deterioration of built features (buildings at risk) and of wider parkland due to arable agriculture. Histor England grants have been awarded to repair garder	built features (buildings at risk) and declin d due to arable agriculture. Historic
NEW ENTRY?: No	1 million	VULNERABILITY:	High		
		TREND:	Declining		
© Historic England		NEW ENTRY?:	No		
OWNER TYPE: Local authority, multiple owners	Historic England	OWNER TYPE:	Local authority, multiple owners		
LIST ENTRY NUMBER: 1000982 Contact: Ben Robinson 01604 735460		LIST ENTRY NUMBER:	1000982	Contact: Ben Ro	binson 01604 735460

SITE NAME:	Grantham		
DESIGNATION:	Conservation Area, 156 LBs, 2 SMs	NEW ENTRY ?:	No
CONDITION:	Very bad	TREND:	Improving
VULNERABILITY:	Low	CONTACT:	Kerry Walmsley (LPA) 01476 406080 ext 6472

WEST LINDSEY





© Historic England

© Historic England

	SITE NAME:	Newsham Bridge, Brocklesby Park, Brocklesby	Late C18 gothic bridge, circa 1772, probably designed by Lancelot 'Capability' Brown. Brown's work at Brocklesby
	DESIGNATION:	Listed Building grade I, RPG grade I	Park included the extension of Newsham Lake, in the C17 and C18 parkland to the east of the Hall. Stonework chipped, details broken away. Prone to vandalism. Cap
	CONDITION:	Poor	removed from one end of the piers. A condition survey has been carried out. Saplings and weed growth removed.
	OCCUPANCY:	N/A	Management proposals for parkland structures are being
	PRIORITY CATEGORY:	C (C)	considered as part of a Higher Level Stewardship scheme, which commenced in 2014.
	OWNER TYPE:	Private	
	LIST ENTRY NUMBER:	1063419	Contact: Ben Robinson 01604 735460

PRIORITY CATEGORIES

- Immediate risk of further rapid deterioration or loss of fabric; no А
- Immediate risk of further rapid deterioration or loss of fabric; solution agreed but not yet В implemented.
- C Slow decay; no solution agreed.
- Slow decay; solution agreed but F not yet implemented.

D

Е

Under repair or in fair to good repair, but no user identified; or under threat of vacancy with no obvious new user (applicable only to buildings capable of beneficial use).

Repair scheme in progress and (where applicable) end use or user identified; or functionally redundant buildings with new use agreed but not yet implemented.

NOTE Last year's priority category is shown in brackets (otherwise, New Entry is noted).

- CA
- LB LPA
- Conservation Area Listed Building Local Planning Authority National Park NP RPG
- Registered Park and Garden Scheduled Monument SM
- UA Unitary Authority WHS World Heritage Site



© Historic England

	SITE NAME:	Newsham Lodge, Brocklesby Park, Brocklesby	Gate lodge to Brocklesby Park, early C19. Decay of stonework and details. Roof repairs and associated works
	DESIGNATION:	Listed Building grade II*, RPG grade I	to make the building wind and water tight have been carried out. Some structural work is still needed to the tower masonry and repair/reinstatement of windows. A
	CONDITION:	Fair	simple lime render has been applied internally, though other works are not due until 2016. Permissions have been
	OCCUPANCY:	Vacant/not in use	obtained to restore the building to residential use.
	PRIORITY CATEGORY:	E (D)	
2	OWNER TYPE:	Private	
	LIST ENTRY NUMBER:	1166070	Contact: Ben Robinson 01604 735460

M -	SITE NAME:	Gateway, lodge and wall, Fillingham Castle, Ermine Street, Fillingham	Main gateway and entrance lodges to country house park. Known as Ermine Lodge, circa 1775. Battlemented Gothick style. The turret to the right hand lodge has missing stonework at the top and is in danger of further collapse. The screen wall at the far right is leaning inwards. The main lodge rooms in the turrets flanking the entrance arch are roofless with saplings growing inside. A condition survey in 2015 is being funded by a grant from Historic England.
	DESIGNATION:	Listed Building grade II*, RPG grade II	
	CONDITION:	Very bad	
	OCCUPANCY:	Vacant/not in use	
And a state of the	PRIORITY CATEGORY:	A (A)	
© Historic England	OWNER TYPE:	Private	
	LIST ENTRY NUMBER:	1309134	Contact: Penny Evans 01604 735415

	SITE NAME:	Bridge over lakes at Norton Place, Norton Place, Glentham	Bridge, 1776 by John Carr. Parapet has collapsed and damage is occurring from tree roots; the sluice gate and
	DESIGNATION:	Listed Building grade II*	weirs are blocked. Some trees have been removed but bridge continues to deteriorate. TCV (The Conservation
	CONDITION:	Very bad	Volunteers) have retrieved pieces of the balustrade from the water.
	OCCUPANCY:	N/A	
S C CARDONE	PRIORITY CATEGORY:	A (A)	
	OWNER TYPE:	Private	
© Historic England	LIST ENTRY NUMBER:	1165038	Contact: Ben Robinson 01604 735460

-	SITE NAME:	Church of St George, Goltho Road, Goltho	This enigmatic small brick church is in the care of the Churches Conservation Trust. It has a C16 nave and late
	DESIGNATION:	Listed Building grade II*	C17 or early C18 chancel and is surrounded by the buried remains of the settlement it once served. Its simply
	CONDITION:	Very bad	furnished interior and roof were destroyed by fire on 21 October 2013. The shell of the building has been secured
	OCCUPANCY:	Vacant/not in use	and stabilised pending a decision on repair options.
	PRIORITY CATEGORY:	C (C)	
	OWNER TYPE:	Charity (heritage)	
© Historic England	LIST ENTRY NUMBER:	1308371	Contact: Ben Robinson 01604 735460



	SITE NAME:	Mausoleum, Brocklesby Park, Great Limber	The Pelham Mausoleum, 1787-1792, by Wyatt; based on the Temple of Sibyl at Tivoli. Deteriorating stonework and
	DESIGNATION:	Listed Building grade I, RPG grade I	evidence of water ingress. Loss of detail at high level. Rainwater goods were repaired. Stonework still needs to be repaired, though Historic England grant-aided a trial
1	CONDITION:	Poor	area of repair. Management proposals for parkland structures are being considered as part of a Higher Level
	OCCUPANCY:	N/A	Stewardship scheme, which commenced in 2014.
18	PRIORITY CATEGORY:	C (C)	Condition survey obtained, weed growth controlled.
Her all	OWNER TYPE:	Private	
	LIST ENTRY NUMBER:	1063361	Contact: Ben Robinson 01604 735460

PRIORITY CATEGORIES

© Historic England

Immediate risk of further rapid deterioration or loss of fabric; no А

- Immediate risk of further rapid deterioration or loss of fabric; solution agreed but not yet В implemented.
- C Slow decay; no solution agreed.

 D Slow decay; solution agreed but F not yet implemented.
 E Under repair or in fair to good repair, but no user lacentified; or under threat of vacancy with no obvious new user (applicable only to buildings capable of beneficial use) use).

Repair scheme in progress and (where applicable) end use or user identified; or functionally redundant buildings with new use agreed but not yet implemented.

NOTE Last year's priority category is shown in brackets (otherwise, New Entry is noted).

- CA Conservation Area LB Listed Building LPA Local Planning Authon NP National Park RPG Registered Park and 0 SM Scheduled Monumen UA Unitary Authority WHS World Heritage Site Conservation Area Listed Building Local Planning Authority National Park Registered Park and Garden Scheduled Monument

LIST ENTRY NUMBER:

1147172



Gateway, CI4 with CI8 alterations. Eroded brickwork, SITE NAME: Gate, mounting block and wall, repointing and repair required. Kettlethorpe Hall, Hall Lane, Kettlethorpe DESIGNATION: Listed Building grade II* CONDITION: Fair OCCUPANCY: N/A PRIORITY CATEGORY: C (C) OWNER TYPE: Private

Contact: Jon Breckon 01604 735449

© Historic England Archive



	SITE NAME:	Gates and piers to Nettleham Hall, Hall Lane, Nettleham	Gate and gate piers, circa 1720. Attributed to Francis or William Smith of Warwick. Relocated from the demolished
	DESIGNATION:	Listed Building grade I	St Peter at Arches Church in Lincoln and once led to Nettleham Hall. Badly corroded ironwork, displaced stonework. Some Victorian railings have been stolen fron the side walls. Damaged stonework.
	CONDITION:	Very bad	
	OCCUPANCY:	N/A	
	PRIORITY CATEGORY:	A (A)	
	OWNER TYPE:	Private	
	LIST ENTRY NUMBER:	1165868	Contact: Ben Robinson 01604 735460

© Historic England



© Historic England



SITE NAME:	Torksey Castle, Trent Side, Torksey	Remains of country house of 1560 slighted in the Civil War (west wall and part of south wall remain). Major structural
DESIGNATION:	Scheduled Monument and Listed Building grade I	repairs were carried out in 1991 and a watching brief was maintained. The main structure appears stable but repairs to exposed brickwork required. Fabric and buried remains
CONDITION:	Poor	under threat from vegetation growth. A condition survey has been carried out and options for repairs, access and
OCCUPANCY:	N/A	interpretation have been investigated.
PRIORITY CATEGORY:	C (C)	
OWNER TYPE:	Other not for profit group	
LIST ENTRY NUMBER:	1005056 and 1064079	Contact: Ben Robinson 01604 735460

H	SITE NAME:	Torksey Viaduct over River Trent, Trent Side, Torksey	Tubular iron girder railway bridge and viaduct, 1849. Designed by John Fowler. The main span was strengthened
	DESIGNATION:	Listed Building grade II*	in 1897. Disused since the closure of the line in 1959. The timber fenders remain in poor condition and there are
1	CONDITION:	Fair	signs of corrosion and staining. Phase I of a scheme of repair and repainting has been completed and Phase 2 is
	OCCUPANCY:	N/A	due to start in summer 2015. The viaduct will then suppo
and state	PRIORITY CATEGORY:	D (C)	a timber walkway for public use.
	OWNER TYPE:	Private	
	LIST ENTRY NUMBER:	1359456	Contact: Rosemary Thompson 01604 735460

© Historic England



N.	SITE NAME:	Church of All Saints, Lincoln Road, Holton cum Beckering	Rural parish church. C13 origin and contributions of C14 and C15. Later C19 restorations by GG Scott. Rainwater
	DESIGNATION:	Listed Place of Worship grade I	goods in poor state, they are rusty, broken and have missing components. South slope of nave roof is tingled,
	CONDITION:	Poor	with some slipped slates. Some urgent repairs have be undertaken.
EX-M	PRIORITY CATEGORY:	A (A)	
SIL	OWNER TYPE:	Religious organisation	
and the second	LIST ENTRY NUMBER:	1064035	Contact: Rosemary Thompson 01604 735460

© Historic England

PRIORITY CATEGORIES

- Immediate risk of further rapid deterioration or loss of fabric; no А
- solution agreed. Immediate risk of further rapid deterioration or loss of fabric; В solution agreed but not yet implemented.
- C Slow decay; no solution agreed.
- Slow decay; solution agreed but F not yet implemented. Under repair or in fair to good repair, but no user identified; or under threat of vacancy with no obvious powy user (coplicable only

D

Е

use).

obvious new user (applicable only to buildings capable of beneficial

Repair scheme in progress and (where applicable) end use or user identified; or functionally redundant buildings with new use agreed but not yet implemented.

NOTE Last year's priority category is shown in brackets (otherwise, New Entry is noted).

- CA
- LB LPA
- Conservation Area Listed Building Local Planning Authority National Park NP RPG
- Registered Park and Garden Scheduled Monument SM
- UA Unitary Authority WHS World Heritage Site

	SITE NAME:	Church of St Michael, East Torrington, Legsby	Victorian church of 1848-50 by SS Teulon. Widespread roof defects to all slated roofs, with nave requiring re-
	DESIGNATION:	Listed Place of Worship grade II	roofing. The west elevation has widespread open joints. Some missing eaves stones to north of nave. Evidence of
	CONDITION:	Very bad	water ingress internally. Some gutters to the nave sour slope have become detached. An application to the
1 10.0	PRIORITY CATEGORY:	A (A)	Heritage Lottery Fund for grant assistance is being
I to bank	OWNER TYPE:	Religious organisation	considered.
-	LIST ENTRY NUMBER:	1359514	Contact: Jon Breckon 01604 735449

© Historic England

SITE NAME:	Church of St Margaret, Usselby, Osgodby	Two cell CI4 church, restored CI8 and CI9. Nave, chancel and west bellcote. Random rubble ironstone with
DESIGNATION:	Listed Place of Worship grade II	gauged brick window arches, roofs are diminished random slate. Timber window frames, cast iron casements and
CONDITION:	Poor	plain leaded glazing. Numerous issues including ivy growth, blocked and slipped downpipes, localised defects and
PRIORITY CATEGORY:	A (A)	cracks and broken glass. Roofs appear to be in good ord
OWNER TYPE:	Religious organisation	but bellcote at risk of immediate loss.
LIST ENTRY NUMBER:	1166119	Contact: Rosemary Thompson 01604 735460
	DESIGNATION: CONDITION: PRIORITY CATEGORY: OWNER TYPE:	Osgodby DESIGNATION: Listed Place of Worship grade II CONDITION: Poor PRIORITY CATEGORY: A (A) OWNER TYPE: Religious organisation

© Historic England

	SITE NAME:	Church of St John the Baptist, High Street, Scampton	Dating from the C14, the church had a major restoration by Bodley & Garner 1876-7. This would appear to be the
1	DESIGNATION:	Listed Place of Worship grade II*	date of the nave and chancel roof structures. The church lies on the edge of the village and is surrounded by a
	CONDITION:	Poor	churchyard, part of which contains 64 airmen's graves maintained by the Commonwealth War Graves
	PRIORITY CATEGORY:	C (New entry)	Commission. All roofs are nearing the end of their life at the aisle roofs are leaking at the abutments.
	OWNER TYPE:	Religious organisation	
	LIST ENTRY NUMBER:	1359492	Contact: Penny Evans 01604 735415

© Historic England

	SITE NAME:	Church of St Lawrence and St George, School Lane, Springthorpe	A parish church dating to CII. Inadequate rusty rainwater goods and a poor drainage system have led to decay of historic fabric, evident in open joints, and frost-damaged
	DESIGNATION:	Listed Place of Worship grade I, CA	stonework at hopper locations. Evidence of rising damp through loss of detail to C12 inner south porch doorway. The slate roofs are being maintained but some slopes are
	CONDITION:	Poor	heavily 'tingled' indicating that extensive nail fatigue may present and that roofs may require re-roofing.
	PRIORITY CATEGORY:	C (C)	present and that roots may require re-rooming.
	OWNER TYPE:	Religious organisation	
© Historic England	LIST ENTRY NUMBER:	1146616	Contact: Jon Breckon 01604 735449



Control of the local division of the local d	SITE NAME:	Church of St Mary, Church Lane, Stow	A parish church of lofty proportions which includes the transepts and crossing of an early collegiate church, dating
	DESIGNATION:	Listed Place of Worship grade I, SM	from the C11. The nave and chancel are C12. There was a major restoration by JL Pearson in 1850-67 when the chancel vaulting was reconstructed. Several grant-aided
2	CONDITION:	Poor	roofing projects have recently been completed but the nave roof is yet to be re-covered. The church is damp
	PRIORITY CATEGORY:	B (B)	having suffered water ingress through defective roof
1	OWNER TYPE:	Religious organisation	coverings and underground drainage for many years.
	LIST ENTRY NUMBER:	1146624	Contact: Penny Evans 01604 735415

© Historic England

PRIORITY CATEGORIES

- Immediate risk of further rapid deterioration or loss of fabric; no А
- Immediate risk of further rapid deterioration or loss of fabric; solution agreed but not yet В implemented.
- C Slow decay; no solution agreed.

 D Slow decay; solution agreed but F not yet implemented.
 E Under repair or in fair to good repair, but no user identified; or under threat of vacancy with no obvious new user (applicable only to buildings capable of beneficial use) use).

Repair scheme in progress and (where applicable) end use or user identified; or functionally redundant buildings with new use agreed but not yet implemented.

NOTE Last year's priority category is shown in brackets (otherwise, New Entry is noted).

- CA Conservation Area LB Listed Building LPA Local Planning Authon NP National Park RPG Registered Park and 0 SM Scheduled Monumen UA Unitary Authority WHS World Heritage Site Conservation Area Listed Building Local Planning Authority National Park Registered Park and Garden Scheduled Monument

SITE NAME:	D-shaped barrow and enclosure 250m east of N	ew Close Plantation,	Glentham
DESIGNATION:	Scheduled Monument	LIST ENTRY NUMBER:	1017333
CONDITION:	Extensive significant problems	TREND:	Declining
PRINCIPAL VULNERABILITY:	Arable ploughing	NEW ENTRY?:	No
OWNER TYPE:	Private	CONTACT:	Ben Robinson 01604 735460
SITE NAME:	Roman fort, Marton		
DESIGNATION:	Scheduled Monument	LIST ENTRY NUMBER:	1004935
CONDITION:	Extensive significant problems	TREND:	Declining
PRINCIPAL VULNERABILITY:	Arable ploughing	NEW ENTRY?:	No
OWNER TYPE:	Private	CONTACT:	Ben Robinson 01604 735460
SITE NAME:	Roman fort and camp, Newton on Trent		
DESIGNATION:	Scheduled Monument	LIST ENTRY NUMBER:	1003608
CONDITION:	Extensive significant problems	TREND:	Declining
PRINCIPAL VULNERABILITY:	Arable ploughing	NEW ENTRY?:	No
OWNER TYPE:	Private	CONTACT:	Ben Robinson 01604 735460
SITE NAME:	Hengiform monument 260m north west of Hone	eypot Cottage, Owmb	у
DESIGNATION:	Scheduled Monument	LIST ENTRY NUMBER:	1017020
CONDITION:	Extensive significant problems	TREND:	Declining
PRINCIPAL VULNERABILITY:	Arable ploughing	NEW ENTRY?:	No
OWNER TYPE:	Private	CONTACT:	Ben Robinson 01604 735460
SITE NAME:	Owmby Roman settlement, Owmby / Fillingham		
DESIGNATION:	Scheduled Monument, part in RPG grade II	LIST ENTRY NUMBER:	1004922
CONDITION:	Extensive significant problems	TREND:	Declining
PRINCIPAL VULNERABILITY:	Arable ploughing	NEW ENTRY?:	No
OWNER TYPE:	Private	CONTACT:	Ben Robinson 01604 735460
SITE NAME:	Ash Hill long barrow in Swinhope Park, Swinhop	e	
DESIGNATION:	Scheduled Monument	LIST ENTRY NUMBER:	1013886
CONDITION:	Generally unsatisfactory with major localised problems	TREND:	Declining
PRINCIPAL VULNERABILITY:	' Animal burrowing - moderate	NEW ENTRY ?:	No
	-	CONTACT:	Ben Robinson 01604 735460
OWNER TYPE:	Private	CONTACT.	
	Private Cromwell's Grave, a Neolithic long barrow 300r		
SITE NAME:			
SITE NAME: DESIGNATION:	Cromwell's Grave, a Neolithic long barrow 300r	n west of Hoe Hill Fa	rm, Swinhope
SITE NAME: DESIGNATION: CONDITION:	Cromwell's Grave, a Neolithic long barrow 300r Scheduled Monument	n west of Hoe Hill Fa LIST ENTRY NUMBER:	rm, Swinhope 1013885
SITE NAME: DESIGNATION: CONDITION: PRINCIPAL VULNERABILITY:	Cromwell's Grave, a Neolithic long barrow 300r Scheduled Monument Extensive significant problems	n west of Hoe Hill Fa list entry number: trend:	rm, Swinhope 1013885 Declining
OWNER TYPE: SITE NAME: DESIGNATION: CONDITION: PRINCIPAL VULNERABILITY: OWNER TYPE: SITE NAME:	Cromwell's Grave, a Neolithic long barrow 300r Scheduled Monument Extensive significant problems Animal burrowing - moderate	n west of Hoe Hill Fai LIST ENTRY NUMBER: TREND: NEW ENTRY?: CONTACT:	rm, Swinhope 1013885 Declining No
SITE NAME: DESIGNATION: CONDITION: PRINCIPAL VULNERABILITY: OWNER TYPE: SITE NAME:	Cromwell's Grave, a Neolithic long barrow 300r Scheduled Monument Extensive significant problems Animal burrowing - moderate Private	n west of Hoe Hill Fai LIST ENTRY NUMBER: TREND: NEW ENTRY?: CONTACT:	r m, Swinhope 1013885 Declining No
SITE NAME: DESIGNATION: CONDITION: PRINCIPAL VULNERABILITY: OWNER TYPE:	Cromwell's Grave, a Neolithic long barrow 300r Scheduled Monument Extensive significant problems Animal burrowing - moderate Private Neolithic long barrow 450m west of Hoe Hill Fa	n west of Hoe Hill Fai LIST ENTRY NUMBER: TREND: NEW ENTRY?: CONTACT: rm, Swinhope	rm, Swinhope 1013885 Declining No Ben Robinson 01604 735460
SITE NAME: DESIGNATION: CONDITION: PRINCIPAL VULNERABILITY: OWNER TYPE: SITE NAME: DESIGNATION:	 Cromwell's Grave, a Neolithic long barrow 300r Scheduled Monument Extensive significant problems Animal burrowing - moderate Private Neolithic long barrow 450m west of Hoe Hill Fa Scheduled Monument 	n west of Hoe Hill Fai LIST ENTRY NUMBER: TREND: NEW ENTRY?: CONTACT: rm, Swinhope LIST ENTRY NUMBER:	rm, Swinhope 1013885 Declining No Ben Robinson 01604 735460
SITE NAME: DESIGNATION: CONDITION: PRINCIPAL VULNERABILITY: OWNER TYPE: SITE NAME: DESIGNATION: CONDITION:	 Cromwell's Grave, a Neolithic long barrow 300r Scheduled Monument Extensive significant problems Animal burrowing - moderate Private Neolithic long barrow 450m west of Hoe Hill Fa Scheduled Monument Extensive significant problems 	n west of Hoe Hill Fai LIST ENTRY NUMBER: TREND: NEW ENTRY?: CONTACT: CONTACT: rm, Swinhope LIST ENTRY NUMBER: TREND:	rm, Swinhope 1013885 Declining No Ben Robinson 01604 735460 1013901 Declining

PRIORITY CATEGORIES

Immediate risk of further rapid deterioration or loss of fabric; no А

B Immediate risk of further rapid deterioration or loss of fabric; solution agreed.
 C Slow decay; no solution agreed.

 D Slow decay; solution agreed but F not yet implemented.
 E Under repair or in fair to good repair, but no user identified; or under threat of vacancy with no obvious new user (applicable only to buildings capable of beneficial use) use).

Repair scheme in progress and (where applicable) end use or user identified; or functionally redundant buildings with new use agreed but not yet implemented.

NOTE Last year's priority category is shown in brackets (otherwise, New Entry is noted).

- CA Conservation Area LB Listed Building LPA Local Planning Authon NP National Park RPG Registered Park and 0 SM Scheduled Monumen UA Unitary Authority WHS World Heritage Site
 - Conservation Area Listed Building Local Planning Authority National Park Registered Park and Garden Scheduled Monument

SITE NAME:	Neolithic long ba	rrow 380m south west of Thorgan	by House, Thorga	nby
DESIGNATION:	Scheduled Monur	ment	LIST ENTRY NUMBER:	1020359
CONDITION:	Extensive significant problems		TREND:	Declining
PRINCIPAL VULNERABILITY:	Arable ploughing		NEW ENTRY?:	No
OWNER TYPE:	Private		CONTACT:	Ben Robinson 01604 735460
SITE NAME:	Site of medieval t	town, Torksey		
DESIGNATION:	Scheduled Monur	ment	LIST ENTRY NUMBER:	1004991
CONDITION:	Extensive significa	ant problems	TREND:	Declining
PRINCIPAL VULNERABILITY:	Arable ploughing		NEW ENTRY?:	No
OWNER TYPE:	Private		CONTACT:	Ben Robinson 01604 735460
SITE NAME:	Neolithic long ba	nrrow 300m ESE of Walesby Top F	arm, Walesby	
DESIGNATION:	Scheduled Monur	ment	LIST ENTRY NUMBER:	1013914
CONDITION:	Extensive significa	ant problems	TREND:	Declining
PRINCIPAL VULNERABILITY:	Arable ploughing		NEW ENTRY?:	No
OWNER TYPE:	Private		CONTACT:	Ben Robinson 01604 735460
SITE NAME:	Neolithic long m Walesby	ortuary enclosure and two Bronze	Age bowl barrows	s immediately north of Otby Top Farm
DESIGNATION:	Scheduled Monur	ment	LIST ENTRY NUMBER:	1018862
CONDITION:	Extensive significant problems		TREND:	Declining
PRINCIPAL VULNERABILITY:	Arable ploughing		NEW ENTRY ?:	No
OWNER TYPE:	Private		CONTACT:	Ben Robinson 01604 735460
	SITE NAME:	Brocklesby Park, Brocklesby / Cabourne / Caistor / Great Limber / Kirmington / Swallow / Ulceby	Extensive late C18 landscape park by Lancelot Brow Humphry Repton and Thomas White. Numerous C buildings in park and pleasure grounds. Remnant ear formal gardens around house. Edwardian formal gar removed and replacement scheme remains incomple Some listed structures within landscape remain at ris others repaired. Land and woodland management	
a proved to	DESIGNATION:	Registered Park and Garden grade I, 39 LBs		
A NO	CONDITION:	Generally satisfactory but with significant localised problems	improving but hig arable.	gh percentage of park remains under
	VULNERABILITY:	Medium		
) Historic England	TREND:	Stable		
	NEW ENTRY?:	No		
	OWNER TYPE:	Private		
	LIST ENTRY NUMBER:	1000971	Contact: Ben Ro	binson 01604 735460
SITE NAME:	Bridge Street Sa	xilby, Saxilby with Ingleby		
DESIGNATION:	Conservation Are		NEW ENTRY?:	No
DESIGNATION:	Conservation Are	ea	INEVV EINTRIG	INO

DESIGNATION:	Conservation Area	NEW ENTRY?:	No
CONDITION:	Very bad	TREND:	Deteriorating
VULNERABILITY:	High	CONTACT:	John Leney (LPA) 01427 676653
SITE NAME:	Gainsborough Town, Gainsborough		
SITE NAME: DESIGNATION:	Gainsborough Town, Gainsborough Conservation Area, 38 LBs	NEW ENTRY?:	No
	0 • 0	NEW ENTRY?: TREND:	No Improving
DESIGNATION:	Conservation Area, 38 LBs		

PRIORITY CATEGORIES

Immediate risk of further rapid deterioration or loss of fabric; no А

B Immediate risk of further rapid deterioration or loss of fabric; solution agreed.
 C Slow decay; no solution agreed.

 D Slow decay; solution agreed but F not yet implemented.
 E Under repair or in fair to good repair, but no user identified; or under threat of vacancy with no obvious new user (applicable only to buildings capable of beneficial use) use).

Repair scheme in progress and (where applicable) end use or user identified; or functionally redundant buildings with new use agreed but not yet implemented.

NOTE Last year's priority category is shown in brackets (otherwise, New Entry is noted).

- CA Conservation Area LB Listed Building LPA Local Planning Authon NP National Park RPG Registered Park and 0 SM Scheduled Monumen UA Unitary Authority WHS World Heritage Site Conservation Area Listed Building Local Planning Authority National Park Registered Park and Garden Scheduled Monument

SI

D

С

0

PF 0

LIS

NORTHAMPTONSHIRE

DAVENTRY



SITE NAME:	Dower House, Fawsley Park, Fawsley	Former hunting lodge with watchtower of early C16, and extended soon afterwards to form a small H-plan Dower
DESIGNATION:	Scheduled Monument, LB grade II*, RPG grade II*	House. Of ironstone ashlar and brick, and identified by Pevsner as the earliest brick-built structure in Northamptonshire. There has been localised collapse of
CONDITION:	Poor	stonework to the north elevation and there are ongoing structural concerns elsewhere. The Fawsley Estate has
OCCUPANCY:	N/A	been working with Historic England and Natural England to
PRIORITY CATEGORY:	C (C)	prepare a comprehensive scheme of historic landscape restoration. Some stabilisation of the ruins is being
OWNER TYPE:	Private	undertaken.
LIST ENTRY NUMBER:	1003890	Contact: Ben Robinson 01604 735460

© Historic England



SITE NAME:	Canal enclosure walls to north, Bridge Street, Lower Weedon, Weedon Bec	Canal walls, early C19. Site underused for many years and in poor condition. Outline scheme for reuse of site agreed at Public Inquiry in 2000 but has never been implemented.
DESIGNATION:	Listed Building grade II*	The Weedon Depot complex was sold in early 2013 and the site is being used for temporary storage while a long-
CONDITION:	Poor	term solution is being sought. It is anticipated that a fabric condition survey will be prepared to inform priorities for
DCCUPANCY:	N/A	action and establish costs for repair.
PRIORITY CATEGORY:	B (B)	
OWNER TYPE:	Private	
IST ENTRY NUMBER:	1076513	Contact: Ben Robinson 01604 735460

© Historic England



Canal walls, early C19. Site underused for many years and SITE NAME: Canal enclosure walls to south, Weedon Bec in poor condition. Outline scheme for reuse of site agreed at Public Inquiry in 2000 but has never been implemented. DESIGNATION: Listed Building grade II* The Weedon Depot complex was sold in early 2013 and the site is being used for temporary storage while a long-CONDITION: Poor term solution is being sought. It is anticipated that a fabric condition survey will be prepared to inform priorities for OCCUPANCY: N/A action and establish costs for repair. PRIORITY CATEGORY B (B) OWNER TYPE: Private LIST ENTRY NUMBER: 1281680 Contact: Ben Robinson 01604 735460

© Historic England



© Historic England



	SITE NAME:	Outer wall and north west bastion, Weedon Bec	Defensive walls and bastions, early C19. Site underused for many years and in poor condition. Ongoing deterioration
	DESIGNATION:	Listed Building grade II*	of outer walls and failure of localised joints. The Weedon Depot complex was sold in early 2013 and the site is being
	CONDITION:	Poor	used for temporary storage while a long-term solution is being sought. It is anticipated that a fabric condition survey
	OCCUPANCY:	N/A	will be prepared to inform priorities for action and
	PRIORITY CATEGORY:	A (A)	establish costs for repair.
	OWNER TYPE:	Private	
	LIST ENTRY NUMBER:	1076512	Contact: Ben Robinson 01604 735460

	SITE NAME:	Outer wall and south east bastion, Bridge Street, Lower Weedon, Weedon Bec	Defensive walls and bastions, early C19. Site underused for many years and in poor condition. Ongoing deterioration of outer walls and failure of localised joints. The Weedon
	DESIGNATION:	Listed Building grade II*	Depot complex was sold in early 2013 and the site is being used for temporary storage while a long-term solution is
	CONDITION:	Poor	being sought. It is anticipated that a fabric condition survey will be prepared to inform priorities for action and
	OCCUPANCY:	N/A	establish costs for repair. Image shows north west bastion.
Sector Sector	PRIORITY CATEGORY:	A (A)	
	OWNER TYPE:	Private	
	LIST ENTRY NUMBER:	1342980	Contact: Ben Robinson 01604 735460

PRIORITY CATEGORIES

© Historic England

- Immediate risk of further rapid deterioration or loss of fabric; no
- solution agreed. Immediate risk of further rapid В deterioration or loss of fabric; solution agreed but not yet implemented.
- С Slow decay; no solution agreed.
- Slow decay; solution agreed but $\ \ F$ not yet implemented. D Under repair or in fair to good repair, but no user identified; or under threat of vacancy with no

Е

obvious new user (applicable only to buildings capable of beneficial use)

Repair scheme in progress and (where applicable) end use or user identified; or functionally redundant buildings with new use agreed but not yet implemented.

NOTE Last year's priority category is shown in brackets (otherwise, New Entry is noted).

- Conservation Area Listed Building CA
- LB LPA

 - Local Planning Authority National Park NP
 - Registered Park and Garden Scheduled Monument RPG SM
 - ÍΙΑ
 - Unitary Authority World Heritage Site WHS

HERITAGE AT RISK 2015 / EAST MIDLANDS / DAVENTRY



© Historic England

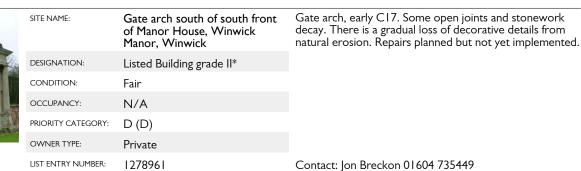
© Historic E

© Historic England

SITE NAME:	Outer walls and north east bastion, Bridge Street, Lower Weedon, Weedon Bec	Defensive walls and bastions, early C19. Site underused for many years and in poor condition. Ongoing deterioration of outer walls and failure of localised joints. The Weedon
DESIGNATION:	Listed Building grade II*	Depot complex was sold in early 2013 and the site is being used for temporary storage while a long-term solution is
CONDITION:	Poor	being sought. It is anticipated that a fabric condition survey will be prepared to inform priorities for action and
OCCUPANCY:	N/A	establish costs for repair. Image shows north west bastion.
PRIORITY CATEGORY:	A (A)	
OWNER TYPE:	Private	
LIST ENTRY NUMBER:	1281700	Contact: Ben Robinson 01604 735460

	SITE NAME:	West lodge, Weedon Depot, Bridge Street, Lower Weedon, Weedon Bec	Lodge/gatehouse, early C19. Site underused for many years and was in poor condition. All structural repairs now complete and external steps reinstated. Building fully
	DESIGNATION:	Listed Building grade II*	weathertight. The Weedon Depot complex was sold in early 2013 and the building is in temporary use as office and
	CONDITION:	Good	showroom while a long term solution is being sought.
	OCCUPANCY:	Part occupied/part in use	
	PRIORITY CATEGORY:	E (E)	
	OWNER TYPE:	Private	
England	LIST ENTRY NUMBER:	1203443	Contact: Ben Robinson 01604 735460





All Saints Church is of medieval origin, rebuilt in 1849 by Church of All Saints, High SITE NAME: Hussey and restored 1874 by Butterfield. The slate roofs Street, Braunston are in poor condition and require repair, valley gutters are Listed Place of Worship grade II, defective and have reached the end of their lives. DESIGNATION: CA Rainwater goods are also in poor condition and require overhaul and repair. The Heritage Lottery Fund awarded a CONDITION: Poor development grant toward this work in spring 2014 and a repair grant was confirmed in late May 2015. PRIORITY CATEGORY: D (C) OWNER TYPE: Religious organisation LIST ENTRY NUMBER: Contact: Amanda White 01572 737021 1342987 © Historic England



Bee .	SITE NAME:	Church of All Saints, Church Lane, Clipston	Early C13 church in ironstone and limestone with broach stone spire; contains monuments to the Buswells. The
	DESIGNATION:	Listed Place of Worship grade I	tower was rebuilt in the restoration of 1884-85. Aisled nave, the south aisle and vestry have tall 3-light windows
	CONDITION:	Poor	and plain glass. A C20 extension provides chapel, kitchen and WCs. The south aisle roof is leaking and external
	PRIORITY CATEGORY:	C (C)	drainage is defective. The church is damp internally.
	OWNER TYPE:	Religious organisation	
	LIST ENTRY NUMBER:	1067033	Contact: Penny Evans 01604 735415

© Historic England

PRIORITY CATEGORIES

- Immediate risk of further rapid deterioration or loss of fabric; no А
- solution agreed. Immediate risk of further rapid В deterioration or loss of fabric; solution agreed but not yet implemented.
- C Slow decay; no solution agreed.
- Slow decay; solution agreed but $\ \ F$ not yet implemented.

D

Е

Under repair or in fair to good repair, but no user identified; or under threat of vacancy with no obvious new user (applicable only to buildings capable of beneficial use).

Repair scheme in progress and (where applicable) end use or user identified; or functionally redundant buildings with new use agreed but not yet implemented.

NOTE Last year's priority category is shown in brackets (otherwise, New Entry is noted).

- CA
- LB I PA
- Conservation Area Listed Building Local Planning Authority National Park NP
- RPG
- Registered Park and Garden Scheduled Monument SM
- UA WHS Unitary Authority World Heritage Site

HERITAGE AT RISK 2015 / EAST MIDLANDS / DAVENTRY

	SITE NAME:	Church of All Saints, Daventry Road, Norton	A large ironstone church whose tower dates from the CI3; its CI6 and CI7 history is connected with Norton Hall
and the second second	DESIGNATION:	Listed Place of Worship grade I	which was demolished 1945. Internally a fine C18 3-storey west screen, as high as the nave, and many monuments.
TAA	CONDITION:	Poor	South aisle stained glass by Willement c 1850. The condition of high level stonework is very bad; and below
	PRIORITY CATEGORY:	C (New entry)	ground rainwater disposal is not functional and urgently needs repair. The condition of the windows is poor with
	OWNER TYPE:	Religious organisation	needs repair. The condition of the windows is poor with broken glass and deteriorating stonework. The interior is
	LIST ENTRY NUMBER:	1076507	rather damp.
- Factor d			Contact: Penny Evans 01604 735415

© Historic England

1 A	SITE NAME:	Church of St Peter and St Paul, Church Lane, Watford	Church, probably of very early C14 origin with C15 and C18 work. Restored C19. Masonry is a combination of
- All	DESIGNATION:	Listed Place of Worship grade I	ironstone and sandstone and there is significant weatherin of masonry and mortars. A Heritage Lottery Fund grant was awarded in December 2011 for urgent tower and some drainage repairs. This work was completed by late
	CONDITION:	Poor	
-	PRIORITY CATEGORY:	C (C)	2013 but further drainage and low level masonry repairs
	OWNER TYPE:	Religious organisation	are required. There is some damp internally and some areas of flooring may require specialist cleaning to remo
First Income	LIST ENTRY NUMBER:	1077018	algae.
			Contact: Jon Breckon 01604 735449

© Historic England

SITE NAME: Church of St Mary, Woodford Halse, Woodford cum Membris Church, C13 origins, with some C15 work. Restored 1878 DESIGNATION: Listed Place of Worship grade II* Site north aisle flashings. These have become detached and there is evidence of water ingress.				
DESIGNATION: Listed Place of Worship grade II*		Membris There is a temporary roof covering to the vestry, wi	SITE NAME:	ng to the vestry, with
1 6 Decome detached and there is evidence of water highess	E S	grade II* similar repairs to the north aisle flashings. I hese hav become detached and there is evidence of water ing	DESIGNATION:	ashings. These have dence of water ingress
CONDITION: Poor internally. The south porch roof has numerous slipped slates. There are localised stonework defects. Drainage at		internally. The south porch roof has numerous slipp slates. There are localised stonework defects. Drain	CONDITION:	as numerous slipped
PRIORITY CATEGORY: C (New entry) ground level appears defective in places. The church is	A BATT	ground level appears defective in places. The church	PRIORITY CATEGORY:	places. The church is
OWNER TYPE: Religious organisation considering an approach to the Heritage Lottery Fund for grant assistance.			OWNER TYPE:	eritage Lottery Fund for
LIST ENTRY NUMBER: 1203286 Contact: Jon Breckon 01604 735449	a the second second	Contact: Jon Breckon 01604 735449	LIST ENTRY NUMBER:	149

© Historic England

SITE NAME:	Univallate hillfort 250m south and a bowl barrow 30	00m south east of	Castle Dykes Farm, Farthingstone
DESIGNATION:	Scheduled Monument	LIST ENTRY NUMBER:	1018857
CONDITION:	Extensive significant problems	TREND:	Declining
PRINCIPAL VULNERABILITY:	Arable ploughing	NEW ENTRY?:	No
OWNER TYPE:	Private	CONTACT:	Ben Robinson 01604 735460
SITE NAME:	Two bowl barrows and a henge 600m east of Mill H	lill Farm, Naseby	
DESIGNATION:	Scheduled Monument	LIST ENTRY NUMBER:	1012148
CONDITION: Extensive significant problems PRINCIPAL VULNERABILITY: Arable ploughing		TREND:	Declining
		NEW ENTRY?:	No
OWNER TYPE:	Private	CONTACT:	Ben Robinson 01604 735460
SITE NAME:	Site of Bannaventa, Norton / Whilton		
DESIGNATION:	Scheduled Monument	LIST ENTRY NUMBER:	1003879
CONDITION: Extensive significant problems		TREND:	Declining
PRINCIPAL VULNERABILITY:	Arable ploughing	NEW ENTRY?:	No
OWNER TYPE:	Private	CONTACT:	Ben Robinson 01604 735460

PRIORITY CATEGORIES

Immediate risk of further rapid deterioration or loss of fabric; no А

Immediate risk of further rapid deterioration or loss of fabric; solution agreed but not yet В

implemented. C Slow decay; no solution agreed.

 D Slow decay; solution agreed but F not yet implemented.
 E Under repair or in fair to good repair, but no user identified; or under threat of vacancy with no obvious new user (applicable only to buildings capable of beneficial use) use).

Repair scheme in progress and (where applicable) end use or user identified; or functionally redundant buildings with new use agreed but not yet implemented.

NOTE Last year's priority category is shown in brackets (otherwise, New Entry is noted).

- CA Conservation Area LB Listed Building LPA Local Planning Authon NP National Park RPG Registered Park and 0 SM Scheduled Monumen UA Unitary Authority WHS World Heritage Site Conservation Area Listed Building Local Planning Authority National Park Registered Park and Garden Scheduled Monument

HERITAGE AT RISK 2015 / EAST MIDLANDS / EAST NORTHAMPTONSHIRE

SITE NAME:

DESIGNATION:

CONDITION:

OCCUPANCY:

PRIORITY CATEGORY:

EAST NORTHAMPTONSHIRE



SITE NAME:	Apethorpe Palace, Apethorpe	Country house, late C15/early C17. Following Public
DESIGNATION:	Listed Building grade I, RPG grade II	Inquiry in 2004 the Secretary of State confirmed the Compulsory Purchase Order. Historic England took possession of the site in September 2004. The first phase
CONDITION:	Poor	of repair works, to the State Apartment ranges, was completed in 2004-8. A second phase of repairs
OCCUPANCY:	Vacant/not in use	commenced in 2010 and is now completed. The building
PRIORITY CATEGORY:	E (E)	was bought by a private buyer in 2015. Public access for 50 days a year is managed by English Heritage. Further repairs
OWNER TYPE:	Private	and renovations are planned.
LIST ENTRY NUMBER:	1040083	Contact: Ben Robinson 01604 735460

© Historic England



	SITE NAME:	Ashton Mill, Oundle Road, Ashton	Former water-powered corn mill, adapted circa 1900 to form electricity-generating and water-pumping station for
	DESIGNATION:	Listed Building grade II*, CA	the Ashton Estate. Housed the Dragonfly Museum until 2001, since unoccupied. Historic England grant aided a
	CONDITION:	Poor	survey and urgent repairs in advance of part conversion. Grant-aided investigations and building repairs suffered
	OCCUPANCY:	Vacant/not in use	significant delay, in part, due to flooding. Éssential
	PRIORITY CATEGORY:	C (C)	machinery repairs to slow the rate of deterioration should be completed by late 2015.
ASAM	OWNER TYPE:	Commercial company	
	LIST ENTRY NUMBER:	1040278	Contact: Amanda White 01572 737021

has been agreed.

Lilford Hall, Lilford-cum-

Part occupied/part in use

Listed Building grade I

Wigsthorpe

Poor

C (C)

Country house, 1635 and 1656, extended and altered in

covering is in poor condition leading to water ingress and distress to the upper storeys. The front bays require

structural attention. A schedule of urgent repairs has been

identified but not implemented, and no long-term solution

C18 by Henry Flitcroft and in C19 and early C20. The roof

© Historic England



© Historic England



© Historic England



	OWNER TYPE:	Private	
	LIST ENTRY NUMBER:	1189554	Contact: Ben Robinson 01604 735460
がなってい	SITE NAME:	Gates, gatepiers and attached screens approx 600m SE of south front of Drayton House, Drayton Road, Lowick	Early C18 gates, gate piers and screens for the Duchess of Norfolk. The screen had steadily deteriorated since circa 1900. The Estate took preventative action in circa 1970 by removing and storing the ironwork panels. The stone piers
	DESIGNATION:	Listed Building grade I, RPG grade I	show clear evidence of splitting and delamination caused l expansion of internal ironwork. Historic England grant aided a small development project in 2013-14. Natural England are funding repairs and these are anticipated to start during summer 2015.
F	CONDITION:	Very bad	
3-4	OCCUPANCY:	N/A	
	PRIORITY CATEGORY:	B (B)	
	OWNER TYPE:	Private	
	LIST ENTRY NUMBER:	1040294	Contact: Amanda White 01572 737021

An	SITE NAME:	Dovecote on site of manor house and gardens, Wakerley	Roofless ruin of rectangular stone dovecote, C16-C18. Stone nesting boxes with alighting steps inside. Partial
C. M. M.	DESIGNATION:	Scheduled Monument, part in LB grade II, CA	collapse of the internal east wall nesting boxes has occurred and the wall to the north has collapsed to a few courses above ground level. There is evidence of structur instability to the south and east elevations. It is likely that livestock is contributing to the displacement of stonework
	CONDITION:	Poor	
	OCCUPANCY:	N/A	Discussions have been held with the agent about the need
	PRIORITY CATEGORY:	A (A)	for repair and management.
	OWNER TYPE:	Other not for profit group	
d	LIST ENTRY NUMBER:	1003626	Contact: Jon Breckon 01604 735449

PRIORITY CATEGORIES

© Historic England

- Immediate risk of further rapid deterioration or loss of fabric; no А
- solution agreed. Immediate risk of further rapid deterioration or loss of fabric; В solution agreed but not yet implemented.
- C Slow decay; no solution agreed.
- Slow decay; solution agreed but F not yet implemented. Under repair or in fair to good repair, but no user identified; or under threat of vacancy with no

D

Е

- obvious new user (applicable only to buildings capable of beneficial use).
- Repair scheme in progress and (where applicable) end use or user identified; or functionally redundant buildings with new use agreed but not yet implemented.
- NOTE Last year's priority category is shown in brackets (otherwise, New Entry is noted).

ABBREVIATIONS

- CA
- LB LPA
- Conservation Area Listed Building Local Planning Authority National Park NP RPG
- Registered Park and Garden Scheduled Monument
- SM UA WHS
 - Unitary Authority World Heritage Site

HERITAGE AT RISK 2015 / EAST MIDLANDS / EAST NORTHAMPTONSHIRE



SITE	e name:	Church of St Nicholas, Main Street, Bulwick	Mainly C13 and C14 church, restored 1870 by Slater & Carpenter. Rainwater goods are in poor condition and
DES	signation:	Listed Place of Worship grade I, CA	many leak badly, with some sections broken. Maintenance or repair is urgently needed. Some gutters are blocked with grass and vegetation. External drainage and water dispersal
со	NDITION:	Poor	in general is poor, with ineffective drainage channels
PRI	IORITY CATEGORY:	C (C)	contributing to dampness internally. Some evidence of leaks to the nave and south aisle roofs, and the chancel
OV	WNER TYPE:	Religious organisation	ridge is also letting in water. Grant funding streams are being explored.
LIST	T ENTRY NUMBER:	1191576	Contact: Jon Breckon 01604 735449

© Historic England

© Historic England



	SITE NAME:	Church of St Mary and All Saints, Main Street, Fotheringhay	The church is a fine example of Perpendicular architecture with a long historical association with Fotheringhay Castle and the House of York. The present church, started in the
	DESIGNATION:	Listed Place of Worship grade I, CA	early C15, formed the western part of a much larger church and grouping of collegiate buildings which extended to the east and south of the site. The church is at risk from
	CONDITION:	Poor	dampness and suffers from poor external ground drainage, deteriorating ageing coverings to all roofs and some
	PRIORITY CATEGORY:	C (New entry)	disrepair to stonework.
	OWNER TYPE:	Religious organisation	
	LIST ENTRY NUMBER:	1371944	Contact: Penny Evans 01604 735415

	SITE NAME:	Church of St Margaret, Luddington	C13 to C16 church in limestone. C13 west tower has broach spire, rebuilt in C19. C19 chancel has a slated n
1 n	DESIGNATION:	Listed Place of Worship grade II*	Some structural settlement has occurred to the chancel south side. Nave and south aisle roof coverings have
	CONDITION:	Very bad	reached the end of life and are leaking extensively. There are isolated slate failures. Rainwater goods and external
	PRIORITY CATEGORY:	C (C)	drainage are also in poor condition. The interior is dam
	OWNER TYPE:	Religious organisation	and rot is starting to appear in pews. A repair project is being developed with a Heritage Lottery Fund grant.
	LIST ENTRY NUMBER:	1040228	Contact: Amanda White 01572 737021

© Historic England

3 K	SITE NAME:	Church of St Peter, Berrister Place, Raunds	Large urban church of C12-C13 and C14 with important wall paintings. Restored C19. History of movement at the
	DESIGNATION:	Listed Place of Worship grade I	west end. Localised defects including poor rainwater disposal and flashings may have contributed. Some glass has been removed and openings boarded. The north-west corner of the north aisle has settled; local underpinning is required. Monitoring suggests no significant on-going
	CONDITION:	Very bad	
	PRIORITY CATEGORY:	A (A)	
	OWNER TYPE:	Religious organisation	movement. A Heritage Lottery Fund grant has been awarded to develop a repair project.
	LIST ENTRY NUMBER:	1192206	Contact: Amanda White 01572 737021

© Historic England

SITE NAME:	Crow Hill Iron Age hillfort with associated Iron Ag	e, Roman and Med	ieval settlements, Irthlingborough
DESIGNATION:	Scheduled Monument	LIST ENTRY NUMBER:	1013267
CONDITION:	Extensive significant problems	TREND:	Declining
PRINCIPAL VULNERABILITY:	Arable ploughing	NEW ENTRY?:	No
OWNER TYPE:	Private	CONTACT:	Ben Robinson 01604 735460
SITE NAME:	Roman villa, Little Addington		
SITE NAME: DESIGNATION:	Roman villa, Little Addington Scheduled Monument	LIST ENTRY NUMBER:	1003630
	, and the second s	LIST ENTRY NUMBER: TREND:	1003630 Declining
DESIGNATION:	Scheduled Monument		

PRIORITY CATEGORIES

Immediate risk of further rapid deterioration or loss of fabric; no А

Immediate risk of further rapid deterioration or loss of fabric; solution agreed but not yet В

implemented. C Slow decay; no solution agreed.

 D Slow decay; solution agreed but F not yet implemented.
 E Under repair or in fair to good repair, but no user lidentified; or under threat of vacancy with no obvious new user (applicable only to buildings capable of beneficial use) use).

Repair scheme in progress and (where applicable) end use or user identified; or functionally redundant buildings with new use agreed but not yet implemented.

NOTE Last year's priority category is shown in brackets (otherwise, New Entry is noted).

- CA Conservation Area LB Listed Building LPA Local Planning Authon NP National Park RPG Registered Park and 0 SM Scheduled Monumen UA Unitary Authority WHS World Heritage Site

 - Conservation Area Listed Building Local Planning Authority National Park Registered Park and Garden Scheduled Monument

KETTERING

	SITE NAME:	Dovecote, circa 160 metres north east of Newton Field Centre, Newton and Little Oakley	An exceptionally large late C16/early C17 dovecote of squared coursed limestone, closely laid in tight courses, with stone slate roof and hipped lanterns. Central coping ornamented with Tresham trefoils. Two low round-headed
	DESIGNATION:	Listed Building grade I, SM	and chamfered doors; one retains its heavy double-rebated door. Interior has around 2000 nesting boxes in two
	CONDITION:	Poor	separate lofty chambers. Masonry is generally in fair/good order albeit there are a few isolated missing stones. Roof
	OCCUPANCY:	Vacant/not in use	slates and lanterns are in poor condition. Some patch roof
	PRIORITY CATEGORY:	C (C)	repairs undertaken in 2015 but re-roofing is required.
© Historic England	OWNER TYPE:	Private	
	LIST ENTRY NUMBER:	1192042	Contact: Ben Robinson 01604 735460

NORTHAMPTON

	SITE NAME:	8, 8a, 9 and 9a, George Row	The Northampton & County Club occupies one of the
	DESIGNATION:	Listed Building grade II*, CA	town's most important buildings; its medieval vaulted stone cellars a survivor of the Great Fire of Northampton of
	CONDITION:	Poor	1765. Extended in C18 to form Northampton's first Infirmary. There is a fine C17 staircase and ceiling in the
	OCCUPANCY:	Occupied/in use	George Row building and almost intact C19 billiards room
	PRIORITY CATEGORY:	C (C)	complete with furnishings at the rear. The Club building suffers from cumulative alterations, under-use and lack of
	OWNER TYPE:	Private	repair especially to its rear C18 stone elevations. Condition survey and options appraisal completed with Historic
	LIST ENTRY NUMBER:	1039667	England funding in 2014.
			Contact: Ben Robinson 01604 735460

© Historic England

	SITE NAME:	Delapre Abbey, Northampton	House incorporating remains of medieval abbey, C16 and C17, within registered battlefield and public park. Areas of
	DESIGNATION:	Listed Building grade II*, RB, CA	c17, within registered battlefield and public park. Areas of stone erosion to ashlar dressings, poor pointing, most
	CONDITION:	Poor	window frames in need of repair and rusty rainwater goods. Several roofs were in very poor condition. Historic
	OCCUPANCY:	Part occupied/part in use	England grant-aided works for urgently necessary repairs to
	PRIORITY CATEGORY:	E (B)	the roofs have been completed. The Heritage Lottery Fund Stage 2 works are underway to convert Delapre into a
	OWNER TYPE:	Local authority	heritage attraction. This should secure repair and enhancement work to the south range as the first phase.
	LIST ENTRY NUMBER:	1039791	Contact: Dale Dishon 01604 735400
and the Foundation of the second se			

© Historic England

SITE NAME:	Multivallate hillfort at Hunsbury Hill		
DESIGNATION:	Scheduled Monument	LIST ENTRY NUMBER:	1012150
CONDITION:	Extensive significant problems	TREND:	Declining
PRINCIPAL VULNERABILITY:	Scrub/tree growth	NEW ENTRY?:	No
OWNER TYPE:	Local authority	CONTACT:	Ben Robinson 01604 735460
SITE NAME:	St Crispin Hospital, Upton		
DESIGNATION:	Conservation Area, 2 LBs	NEW ENTRY?:	No
CONDITION:	Very bad	TREND:	Deteriorating significantly
VULNERABILITY:	Medium	CONTACT:	Anne Ross (LPA) 01604 837787
	ricalam		

PRIORITY CATEGORIES

А

- В
- C Slow decay; no solution agreed.

Immediate risk of further rapid deterioration or loss of fabric; no solution agreed. Immediate risk of further rapid deterioration or loss of fabric; solution agreed but not yet implemented. Slow decay; solution agreed but F Under repair or in fair to good repair, but no user identified; or under threat of vacancy with no obvious new user (applicable only to buildings capable of beneficial user. use).

Repair scheme in progress and (where applicable) end use or user identified; or functionally redundant buildings with new use agreed but not yet implemented.

NOTE Last year's priority category is shown in brackets (otherwise, New Entry is noted).

- CA LB
- LB LPA NP RPG SM
- Conservation Area Listed Building Local Planning Authority National Park Registered Park and Garden Scheduled Monument
- UA Unitary Authority WHS World Heritage Site

HERITAGE AT RISK 2015 / EAST MIDLANDS / SOUTH NORTHAMPTONSHIRE

SOUTH NORTHAMPTONSHIRE Terraced gardens, 1864, to north and east of Castle Ashby House. Designed by WB Thomas with decorated Blashfield SITE NAME: Terrace gardens, Castle Ashby Park, Castle Ashby terracotta balustrading and other features. Balustrade in Listed Building grade II*, RPG very poor state and large sections have been dismantled. DESIGNATION: grade I, CA Part replacement with artificial replica. CONDITION: Very bad OCCUPANCY: N/A PRIORITY CATEGORY: A (A) OWNER TYPE: Private © Historic England Archive LIST ENTRY NUMBER: 1189676 Contact: Ben Robinson 01604 735460



	SITE NAME:	Church of St Mary, Horton	Former church, CI3 and CI4 fabric, repaired and altered
	DESIGNATION:	Listed Building grade II*	c I 720 at the expense of the Earl of Halifax. There is a known history of seasonal structural movement, and
	CONDITION:	Poor	internal plasterwork has fallen as a result. Rainwater goods are in very bad condition. There are areas of poor
	OCCUPANCY:	Vacant/not in use	stonework, such as to the tower and areas affected by
	PRIORITY CATEGORY:	C (C)	leaking gutters. The chancel roof covering is in poor condition, with slipped and missing slates. The building is
	OWNER TYPE:	Religious organisation	being marketed as a residential property by the Church Commissioners.
	LIST ENTRY NUMBER:	1190174	Contact: Jon Breckon 01604 735449

© Historic England



	SITE NAME:	Church of St John the Baptist, Church Road, Boddington	CI3, CI4 and CI7 church, comprising aisled nave, chancel, south transept and CI4 three-stage west tower, all of
	DESIGNATION:	Listed Place of Worship grade I	squared coursed ironstone. Square-headed windows to north and south and clerestories with reticulated, cusping
	CONDITION:	Poor	and quatrefoil tracery. The four bay nave arcade has alternate round and octagonal piers. The nave roof of C19
	PRIORITY CATEGORY:	C (D)	has CI4 corbels. Ground drainage is poor, church is damp
	OWNER TYPE:	Religious organisation	internally. Hood moulds and other protective stonework are in poor condition; window tracery is spalling and needs
	LIST ENTRY NUMBER:	1041214	conservation.
			Contact: Penny Evans 01604 735415

© Historic England



SITE NAME:	Church of All Saints, Church Lane, Middleton Cheney	A large parish church, C14 with a Perpendicular tower, restored in 1865 by GG Scott. There are signs internally
DESIGNATION:	Listed Place of Worship grade I, CA	that the nave and chancel roofs are leaking; water staining is evident and is damaging the painted scheme, designed by William Morris. Rainwater goods are in poor condition
CONDITION:	Poor	generally. Some downpipes are heavily rusted, and stonework behind leaking hoppers and pipes has markedly
PRIORITY CATEGORY:	C (C)	deteriorated.
OWNER TYPE:	Religious organisation	
LIST ENTRY NUMBER:	1371514	Contact: Jon Breckon 01604 735449

© Historic England

PRIORITY CATEGORIES

- Immediate risk of further rapid deterioration or loss of fabric; no А
- solution agreed. Immediate risk of further rapid В deterioration or loss of fabric; solution agreed but not yet implemented.
- C Slow decay; no solution agreed.
- Slow decay; solution agreed but $\ \ F$ not yet implemented.

D

Е

Under repair or in fair to good repair, but no user identified; or under threat of vacancy with no obvious new user (applicable only to buildings capable of beneficial use)

Repair scheme in progress and (where applicable) end use or user identified; or functionally redundant buildings with new use agreed but not yet implemented.

NOTE Last year's priority category is shown in brackets (otherwise, New Entry is noted).

ABBREVIATIONS

- Conservation Area Listed Building CA
- LB LPA
- Local Planning Authority National Park NP
- RPG Registered Park and Garden Scheduled Monument
- SM ŬA

WHS

Unitary Authority World Heritage Site

HERITAGE AT RISK 2015 / EAST MIDLANDS / SOUTH NORTHAMPTONSHIRE / WELLINGBOROUGH

SITE NAME:	Roman villa, Chipping Warden and Edgcote		
DESIGNATION:	Scheduled Monument	LIST ENTRY NUMBER:	1006616
CONDITION:	Generally satisfactory but with significant localised problems	TREND:	Improving
PRINCIPAL VULNERABILITY:	' Development requiring planning permission	NEW ENTRY?:	No
OWNER TYPE:	Private	CONTACT:	Ben Robinson 01604 735460
SITE NAME:	Roman villa south east of Cosgrove Hall, Cosgrove	9	
DESIGNATION:	Scheduled Monument, part in CA	LIST ENTRY NUMBER:	1003874
CONDITION:	Extensive significant problems	TREND:	Declining
PRINCIPAL VULNERABILITY:	Arable ploughing	NEW ENTRY?:	No
OWNER TYPE:	Private	CONTACT:	Ben Robinson 01604 735460
SITE NAME:	Roman villa north of Road Hill Farm, Harpole		
DESIGNATION:	Scheduled Monument	LIST ENTRY NUMBER:	1003901
CONDITION:	Extensive significant problems	TREND:	Declining
PRINCIPAL VULNERABILITY:	Arable ploughing	NEW ENTRY?:	No
OWNER TYPE:	Private	CONTACT:	Ben Robinson 01604 735460
SITE NAME:	Roman villa south east of Stokegap Lodge, Stoke B	ruerne	
DESIGNATION:	Scheduled Monument	LIST ENTRY NUMBER:	1003878
CONDITION:	Extensive significant problems	TREND:	Declining
PRINCIPAL VULNERABILITY:	Arable ploughing	NEW ENTRY?:	No
OWNER TYPE:	Private	CONTACT:	Ben Robinson 01604 735460
SITE NAME:	Sulgrave bowl barrow, Sulgrave		
DESIGNATION:	Scheduled Monument	LIST ENTRY NUMBER:	1010248
CONDITION:	Generally unsatisfactory with major localised problems	TREND:	Declining
PRINCIPAL VULNERABILITY:	Animal burrowing - moderate	NEW ENTRY?:	No
OWNER TYPE:	Private	CONTACT:	Ben Robinson 01604 735460
SITE NAME:	Former World War I National Filling Factory, Bank	oury, Warkworth	
DESIGNATION:	Scheduled Monument	LIST ENTRY NUMBER:	4098
CONDITION:	Extensive significant problems	TREND:	Declining
PRINCIPAL VULNERABILITY:	Scrub/tree growth	NEW ENTRY?:	Yes
OWNER TYPE:	Private	CONTACT:	Ben Robinson 01604 735460

WELLINGBOROUGH

		1: 7	-	
Г	F			
		1		

SITE NAME:	Chester House, Higham Road, Irchester	Fa se
DESIGNATION:	Listed Building grade II*	rc ez
CONDITION:	Fair	H
OCCUPANCY:	Vacant/not in use	c
PRIORITY CATEGORY:	F (F)	St a
OWNER TYPE:	Local authority	
LIST ENTRY NUMBER:	1371729	С

Farmhouse, late C17 and C18. The farmhouse suffered a serious fire in May 2010, leading to complete loss of the roof and gutting of the interior. Repair of the roof and external envelope was completed in early 2013. A £4m Heritage Lottery Fund grant was awarded in July 2013 to levelop the Chester Farm site for heritage, education and commercial uses. Plans are being drawn up as part of a HLF Stage 2 grant to restore the interior of the house for use as cafe and visitor centre.

Contact: Ben Robinson 01604 735460

PRIORITY CATEGORIES

© Historic England

- Immediate risk of further rapid deterioration or loss of fabric; no А
- solution agreed. Immediate risk of further rapid deterioration or loss of fabric; В solution agreed but not yet implemented.
- C Slow decay; no solution agreed.
- D Slow decay; solution agreed but F not yet implemented.

Е

Under repair or in fair to good repair, but no user identified; or under threat of vacancy with no obvious new user (applicable only to buildings capable of beneficial use).

Repair scheme in progress and (where applicable) end use or user identified; or functionally redundant buildings with new use agreed but not yet implemented.

NOTE Last year's priority category is shown in brackets (otherwise, New Entry is noted).

- CA
- LB LPA
- Conservation Area Listed Building Local Planning Authority National Park NP RPG
 - Registered Park and Garden Scheduled Monument
- SM
- UA Unitary Authority WHS World Heritage Site

HERITAGE AT RISK 2015 / EAST MIDLANDS / WELLINGBOROUGH / NOTTINGHAM, CITY OF (UA)

SITE NAME:	Site revealed by aerial photography north of Easton Lodge, Easton Maudit			
DESIGNATION:	Scheduled Monument	LIST ENTRY NUMBER:	1003876	
CONDITION:	Extensive significant problems	TREND:	Declining	
PRINCIPAL VULNERABILITY:	Arable ploughing	NEW ENTRY ?:	No	
OWNER TYPE: Private CONTACT: Ben R		Ben Robinson 01604 735460		
SITE NAME:	Romano-British settlement and pottery kilns	west of Ecton North Loc	dge, Ecton / Sywell	
DESIGNATION:	Scheduled Monument	LIST ENTRY NUMBER:	1006636	
CONDITION:	Extensive significant problems	TREND:	Declining	
PRINCIPAL VULNERABILITY:	Arable ploughing	NEW ENTRY?:	No	
OWNER TYPE:	Private	CONTACT:	Ben Robinson 01604 735460	
SITE NAME:	Wellingborough Town Centre			
DESIGNATION:	Conservation Area	NEW ENTRY?:	No	
CONDITION:	Poor	TREND:	Deteriorating	
VULNERABILITY:	Low	CONTACT:	Alex Stevenson (LPA) 01933 231925	

NOTTINGHAM, CITY OF (UA)

	SITE NAME:	Church of Holy Trinity, Church Street, Nottingham	Church, built in 1841-2 in the Early English style, which lies at the heart of the New Lenton conservation area west of
	DESIGNATION:	Listed Place of Worship grade II*, CA	Nottingham City Centre. Nave and aisle slating is in poor condition with many past repairs. Visible water damage to high level plaster and discolouration of roof trusses appears
	CONDITION:	Very bad	consistent with significant timber decay. The height and inaccessibility of the roof slopes is making routine
	PRIORITY CATEGORY:	B (New entry)	maintenance very difficult allowing minor defects to remain
	OWNER TYPE:	Religious organisation	unrepaired until specialist equipment is arranged. A Heritage Lottery Fund grant has been offered. Repairs
	LIST ENTRY NUMBER:	1247151	should commence in 2015.
			Contact: Ben Robinson 01604 735460

© Historic England

SITE NAME:	Church of St Mary, High Pavement, Nottingham	Urban parish church, built to a grand scale. Mostly C15 with a later phase of Victorian restoration by George
DESIGNATION:	Listed Place of Worship grade I, CA	Gilbert Scott. There are now several areas where routine masonry repair work is becoming urgent. In addition, the large steeply pitched nave roof covering has significant
CONDITION:	Poor	defects. This, with associated rainwater disposal system repairs, urgently requires attention to prevent water
PRIORITY CATEGORY:	B (New entry)	ingress and decay. A Grant for Places of Worship has been
OWNER TYPE:	Religious organisation	offered by the Heritage Lottery Fund.
LIST ENTRY NUMBER:	1342118	Contact: Ben Robinson 01604 735460

© Historic England

SITE NAME:	Alfreton Road/Gamble Street, Nottingham		
DESIGNATION:	Conservation Area, 2 LBs	NEW ENTRY?:	No
CONDITION:	Very bad	TREND:	Deteriorating
VULNERABILITY:	High	CONTACT:	Thomas Street (LPA) 0115 8764080
SITE NAME:	Basford Hall, Nottingham		
SITE NAME: DESIGNATION:	Basford Hall, Nottingham Conservation Area, LB grade II	NEW ENTRY?:	No
		NEW ENTRY?: TREND:	No No significant change

PRIORITY CATEGORIES

Immediate risk of further rapid deterioration or loss of fabric; no А

- Immediate risk of further rapid deterioration or loss of fabric; solution agreed but not yet В implemented.
- C Slow decay; no solution agreed.

 D Slow decay; solution agreed but F not yet implemented.
 E Under repair or in fair to good repair, but no user identified; or under threat of vacancy with no obvious new user (applicable only to buildings capable of beneficial use) use).

Repair scheme in progress and (where applicable) end use or user identified; or functionally redundant buildings with new use agreed but not yet implemented.

NOTE Last year's priority category is shown in brackets (otherwise, New Entry is noted).

ABBREVIATIONS

CA LB

- LPA NP RPG SM
- Conservation Area Listed Building Local Planning Authority National Park Registered Park and Garden Scheduled Monument

UA Unitary Authority WHS World Heritage Site

HERITAGE AT RISK 2015 / EAST MIDLANDS / NOTTINGHAM, CITY OF (UA)

SITE NAME:	Canning Circus, Nottingham		
DESIGNATION:	Conservation Area, 25 LBs, RPG grade II	NEW ENTRY?:	No
CONDITION:	Very bad	TREND:	Deteriorating
VULNERABILITY:	Medium	CONTACT:	Thomas Street (LPA) 0115 876408
SITE NAME:	Hine Hall, Nottingham		
DESIGNATION:	Conservation Area	NEW ENTRY ?:	No
CONDITION:	Poor	TREND:	Deteriorating
VULNERABILITY:	Medium	CONTACT:	Thomas Street (LPA) 0115 876408
SITE NAME:	Mapperley Hospital, Nottingham		
DESIGNATION:	Conservation Area, LB grade II	NEW ENTRY ?:	No
CONDITION:	Fair	TREND:	Deteriorating
/ULNERABILITY:	Medium	CONTACT:	Thomas Street (LPA) 0115 876408
SITE NAME:	New Lenton, Nottingham		
DESIGNATION:	Conservation Area, 8 LBs	NEW ENTRY?:	No
CONDITION:	Poor	TREND:	Deteriorating
VULNERABILITY:	Low	CONTACT:	Thomas Street (LPA) 0115 876408
SITE NAME:	Nottingham Canal, Nottingham		
DESIGNATION:	Conservation Area, 8 LBs	NEW ENTRY ?:	No
CONDITION:	Very bad	TREND:	Improving significantly
VULNERABILITY:	ITY: Low		Thomas Street (LPA) 0115 8764080
SITE NAME:	Old Sneinton, Nottingham		
DESIGNATION:	Conservation Area, 7 LBs	NEW ENTRY ?:	No
CONDITION:	Very bad	TREND:	Deteriorating
VULNERABILITY:	Medium	CONTACT:	Thomas Street (LPA) 0115 8764080
GITE NAME:	Sneinton Market, Nottingham		
DESIGNATION:	Conservation Area, 9 LBs	NEW ENTRY ?:	No
CONDITION:	Very bad	TREND:	Deteriorating
/ULNERABILITY:	High	CONTACT:	Thomas Street (LPA) 0115 876408
GITE NAME:	Star Buildings, Nottingham		
DESIGNATION:	Conservation Area	NEW ENTRY ?:	No
CONDITION:	Fair	TREND:	Deteriorating
/ULNERABILITY:	Medium	CONTACT:	Thomas Street (LPA) 0115 876408
SITE NAME:	The Arboretum, Nottingham		
DESIGNATION:	Conservation Area, 39 LBs, RPG grade II	NEW ENTRY?:	No
CONDITION:	Very bad	TREND:	No significant change
ULNERABILITY:	Low	CONTACT:	Thomas Street (LPA) 0115 876408
SITE NAME:	The Station, Nottingham		
designation:	Conservation Area, 5 LBs	NEW ENTRY?:	No
CONDITION:	Very bad	TREND:	Deteriorating
VULNERABILITY:	Medium	CONTACT:	Thomas Street (LPA) 0115 876408

PRIORITY CATEGORIES

Immediate risk of further rapid deterioration or loss of fabric; no А

Immediate risk of further rapid deterioration or loss of fabric; solution agreed but not yet В

implemented. C Slow decay; no solution agreed.

use).

D Slow decay; solution agreed but F not yet implemented.
 E Under repair or in fair to good repair, but no user identified; or under threat of vacancy with no obvious new user (applicable only to buildings capable of beneficial use)

Repair scheme in progress and (where applicable) end use or user identified; or functionally redundant buildings with new use agreed but not yet implemented.

NOTE Last year's priority category is shown in brackets (otherwise, New Entry is noted).

- CA Conservation Area LB Listed Building LPA Local Planning Authon NP National Park RPG Registered Park and 0 SM Scheduled Monumen UA Unitary Authority WHS World Heritage Site
 - Conservation Area Listed Building Local Planning Authority National Park Registered Park and Garden Scheduled Monument

HERITAGE AT RISK 2015 / EAST MIDLANDS / NOTTINGHAM, CITY OF (UA) / ASHFIELD

SITE NAME:	Waterloo Promenade, Nottingham		
DESIGNATION:	Conservation Area, 5 LBs	NEW ENTRY ?:	No
CONDITION:	Poor	TREND:	Deteriorating
VULNERABILITY:	Medium	CONTACT:	Thomas Street (LPA) 0115 8764080
SITE NAME:	Wilford House, Nottingham		
DESIGNATION:	Conservation Area, 2 LBs	NEW ENTRY ?:	No
CONDITION:	Poor	TREND:	No significant change
CONDITION: VULNERABILITY:	Poor High	TREND: CONTACT:	No significant change Thomas Street (LPA) 0115 8764080

NOTTINGHAMSHIRE

ASH	FI	EL	D
			_

	SITE NAME:	Church of St Mary Magdalene, Market Place, Hucknall	i
	DESIGNATION:	Listed Place of Worship grade II*	1
	CONDITION:	Poor	
ILINE .	PRIORITY CATEGORY:	B (New entry)	i
	OWNER TYPE:	Religious organisation	:
	LIST ENTRY NUMBER:	1217611	

St Mary Magdalene, Hucknall, a fine town centre church including a good collection of Kempe windows and noted as the burial place of the poet Lord Byron. The church tower erected C12 and C14. Much of the remaining building is a product of an extensive restoration project circa 1872. The tower has significant general erosion of masonry with localised areas becoming unstable. Potential structural fault with localised reconstruction anticipated necessary to north east corner / pinnacle. A Heritage Lottery Fund grant has been offered and work is expected to be completed in 2015.

Contact: Ben Robinson 01604 735460

© Historic England

SITE NAME:	Wansley Hall ma	norial site, Selston		
DESIGNATION:	Scheduled Monument, LB grade II, part in CA		LIST ENTRY NUMBER:	1019869
CONDITION:	Generally satisfactory but with significant localised problems		TREND:	Declining
PRINCIPAL VULNERABILITY:	Collapse		NEW ENTRY ?:	No
OWNER TYPE:	Private		CONTACT:	Ben Robinson 01604 735460
and the second se	SITE NAME:	Annesley Hall, Annesley	C13 park with remains of C13 motte and bailey castle terraces abut the Hall with late C19 garden, pleasure grounds and walled garden. Site at risk due to lack of cohesive management and internal and external development pressures. The Hall (grade II) suffered a serious fire in May 2015.	
-	DESIGNATION:	Registered Park and Garden grade II*, 5 LBs, 2 SMs		
R	CONDITION:	Generally satisfactory but with significant localised problems		
	VULNERABILITY:	High		
A second s	TREND:	Stable		
	NEW ENTRY?:	No		
© Historic England	OWNER TYPE:	Mixed, multiple owners		
	LIST ENTRY NUMBER:	1001077	Contact: Ben Ro	binson 01604 735460

SITE NAME:	Annesley, Annesley / Newstead		
DESIGNATION:	Conservation Area	NEW ENTRY?:	No
CONDITION:	Very bad	TREND:	Improving
VULNERABILITY:	High	CONTACT:	Simon Britt (LPA) 01909 533427

PRIORITY CATEGORIES

Immediate risk of further rapid deterioration or loss of fabric; no А

D

Е

- solution agreed. Immediate risk of further rapid deterioration or loss of fabric; в solution agreed but not yet implemented.
- C Slow decay; no solution agreed.

Slow decay; solution agreed but F not yet implemented.

Under repair or in fair to good repair, but no user identified; or under threat of vacancy with no obvious new user (applicable only to buildings capable of beneficial use).

Repair scheme in progress and (where applicable) end use or user identified; or functionally redundant buildings with new use agreed but not yet implemented.

NOTE Last year's priority category is shown in brackets (otherwise, New Entry is noted).

- CA
- LB LPA
- Conservation Area Listed Building Local Planning Authority National Park NP RPG
- Registered Park and Garden Scheduled Monument SM
- UA Unitary Authority WHS World Heritage Site

HERITAGE AT RISK 2015 / EAST MIDLANDS / BASSETLAW

BASSETLAW

© Historic England	SITE NAME: DESIGNATION: CONDITION: OCCUPANCY: PRIORITY CATEGORY: OWNER TYPE: LIST ENTRY NUMBER:	Worksop Priory gatehouse, Cheapside, Worksop Listed Building grade I, CA Poor Part occupied/part in use D (D) Religious organisation 1045028	Gatehouse, early C14, with a slightly later south porch. The porch contains what is believed to be the only surviving English medieval 'walk through' shrine. Poor condition, with laminated stonework and advanced decay to the sculptural figures. The main first floor hall is in partial use as a dance studio. The gatehouse requires comprehensive repair, as demonstrated by a condition survey funded by grant aid from Historic England. Repairs to the shrine are to be carried out with a Repair Grant for Places of Worship, and work should commence during the summer of 2015. Contact: Jon Breckon 01604 735449
	SITE NAME:	Remains of cloister wall adjoining Church of St Cuthbert and St Mary, Worksop Priory, Priorswell Road, Worksop	Remains of cloister wall to Augustinian monastery, founded in C12. The surviving elements are exposed to the weather and are in poor condition. There is extensive loose and friable material, and vegetation has taken hold in exposed
	DESIGNATION:	Listed Building grade I. CA	areas. The modern hard surface to the north is

Church of St James, Haughton

Building grade II*

Religious organisation

1006396 and 1267085

Poor

N/A

D (C)

Scheduled Monument and Listed

A DEC
Carper and

「二十二」	SHE HV THE.	adjoining Church of St Cuthber and St Mary, Worksop Priory, Priorswell Road, Worksop	and are in poor condition. There is extensive loose and friable material, and vegetation has taken hold in expose	
	DESIGNATION: Listed Building grade I, CA	areas. The modern hard surface to the north is impermeable, and is accelerating the rate of decay. The		
	CONDITION:	Poor	structure is vulnerable to vandalism. Historic England has offered a repair grant to address fabric issues. Funding has	
1	OCCUPANCY: N/A	N/A	also been secured from the Local Authority. It is hoped	
11	PRIORITY CATEGORY:	D (C)	that repairs will commence on site during the summer of 2015.	
	OWNER TYPE:	Religious organisation		
	LIST ENTRY NUMBER: 1156758		Contact: Jon Breckon 01604 735449	

Ruined church dating to early C12, of ashlar, dressed rubble and coursed rubble. Remains include nave, chancel,

collapsing. Vegetation growth over early herringbone

Contact: Jon Breckon 01604 735449

fabric. A condition survey completed 2013, and Historic

England grant for development investigations and repairs was offered in December 2014. It is anticipated that repair

and consolidation work will commence towards the end of

and north chantry. Trees growing close to the base of the main upstanding remains. The corner of the west wall is

© Historic England



CONDITION:

PRIORITY CATEGORY:

© Historic England



SITE NAME: Hodsock Priory Gatehouse, Early C16 gatehouse and bridge. Imposing entrance to later house with gardens. Whilst the house is occupied and used Hodsock as a wedding venue, the gatehouse is unused and requires DESIGNATION: Listed Building grade I comprehensive maintenance. Historic England has encouraged the development of options for reuse of the CONDITION: Fair gatehouse combined with full repair of the structure. Following the commissioning of a condition survey, OCCUPANCY: Vacant/not in use essential repairs have now been carried out. It is PRIORITY CATEGORY: C (C) understood that a bid to the Heritage Lottery Fund is being considered. OWNER TYPE: Private LIST ENTRY NUMBER: 1187689 Contact: Eilis Scott 01629 653848

2015.

© Historic England



SITE NAME:	Gateway and walls from Manor Farm to churchyard, Torksey Street, Rampton	Limestone gateway and brick walls, mid C16. Stonework on the south face is very eroded, particularly on decorative plaques and lintel above the gateway; repair is needed. The
DESIGNATION:	Listed Building grade I	north face (including plaques) is less eroded, but repointing also needed. The mortar joints to the brick wall are now
CONDITION:	Poor	deeply recessed and in need of repointing. Ivy growth is extensive to walls in particular, and is displacing stone
OCCUPANCY:	N/A	copings.
PRIORITY CATEGORY:	C (C)	
OWNER TYPE:	Private	
LIST ENTRY NUMBER:	1276407	Contact: Jon Breckon 01604 735449

© Historic England

PRIORITY CATEGORIES

- Immediate risk of further rapid deterioration or loss of fabric; no
- solution agreed. Immediate risk of further rapid В deterioration or loss of fabric; solution agreed but not yet implemented.
- С Slow decay; no solution agreed.
- Slow decay; solution agreed but F not yet implemented. Under repair or in fair to good

D

Е

repair, but no user identified; or under threat of vacancy with no obvious new user (applicable only to buildings capable of beneficial use)

Repair scheme in progress and (where applicable) end use or user identified; or functionally redundant buildings with new use agreed but not yet implemented.

NOTE Last year's priority category is shown in brackets (otherwise, New Entry is noted).

- Conservation Area Listed Building LB
- I PA
- Local Planning Authority National Park NP
- RPG Registered Park and Garden Scheduled Monument
- SM ÍΙΑ
- Unitary Authority World Heritage Site WHS

-	SITE NAME:	East stable and outbuildings at Shireoaks Hall, Thorpe Lane, Shireoaks	Early C18 stable and outbuildings, possibly by Sir Thomas Hewitt, located to north west of the Hall, and set in C17 and early C18 formal landscape. A pair to the West Stable
	DESIGNATION:	Listed Building grade II*, RPG grade II*, SM, CA	Partially renovated but in need of further repair principally to the roof, rainwater goods and joinery; upper floor of outbuilding in very poor condition.
	CONDITION:	Poor	6 / 1
	OCCUPANCY:	Vacant/not in use	
	PRIORITY CATEGORY:	C (C)	
Historic England	OWNER TYPE:	Private	
	LIST ENTRY NUMBER:	1045054	Contact: Rosemary Thompson 01604 735460
	SITE NAME:	Shireoaks Hall, Thorpe Lane, Shireoaks	Country house, circa 1600 with later alterations, set in remains of C17 and early C18 gardens. Rubble eroded. In
	DESIGNATION:	Listed Building grade II*, RPG grade II*, SM, CA	need of repointing. Structural cracks, sections of ashlar dressings missing. Some parts unroofed, some windows unglazed/unboarded. North east elevation is partially
	CONDITION:	Very bad	collapsed and overgrown. Large cracks visible on upper
	OCCUPANCY:	Vacant/not in use	storey raising risk of further significant deterioration and possible collapse.
	PRIORITY CATEGORY:	A (A)	
	OWNER TYPE:	Private	
listoric England	LIST ENTRY NUMBER:	1370408	Contact: Rosemary Thompson 01604 735460
	SITE NAME:	West stable at Shireoaks Hall, Thorpe Lane, Shireoaks	Early C18 stable and outbuildings, possibly by Sir Thomas Hewitt, located to north west of the Hall, and set in C17
	DESIGNATION:	Listed Building grade II*, RPG grade II*, SM, CA	and early C18 formal landscape. A pair to the East Stable. Partially renovated but in need of further repairs especially to roof and also stonework of the outbuilding.
and the second second	CONDITION:	Poor	
	OCCUPANCY:	Vacant/not in use	
	PRIORITY CATEGORY:	C (C)	
	OWNER TYPE:	Private	
listoric England	LIST ENTRY NUMBER:	1045055	Contact: Rosemary Thompson 01604 735460
	SITE NAME:	Arch at Serlby Park, Serlby Road, Serlby, Styrrup with Oldcotes	Early C18 archway which lies on an axis of Serlby Hall. Dressed coursed rubble stone and brick. The stonework i heavily eroded in places, particularly to the southern
W- HELT	DESIGNATION:	Listed Building grade II*	elevation and the voussoirs. There is extensive open mortar jointing across most elevations. Self-seeded trees
	CONDITION:	Poor	require removal, however extensive ivy growth has been removed and cleared from the vicinity of the structure.
A. 国人口(7)	OCCUPANCY:	N/A	
	PRIORITY CATEGORY:	C (C)	
	OWNER TYPE:	Private	
listoric England	LIST ENTRY NUMBER:	1224495	Contact: Jon Breckon 01604 735449
A.	SITE NAME:	Parish Church of St Michael the Archangel, Bridgegate, West Retford	Large urban church with tall decorative tower and spire. Earliest sections date to C14 but church extensively restored C19 and extended C20. Masonry is generally in
	DESIGNATION:	Listed Place of Worship grade II*, CA	fair condition but poor parapet abutment details persist and various localised repairs are needed. There is significant erosion of jamb stones and jointing to south
(**	CONDITION:	Poor	porch arch and gable. Roof coverings leak at abutments and there is water ingress damage internally. A Listed
A CONTRACTOR OF THE		C(C)	Places of Worship Roof Repair grant has been secured,
1. Ante	PRIORITY CATEGORY:	C (C)	
Lippare	PRIORITY CATEGORY:	Religious organisation	with work expected to commence during 2015.

PRIORITY CATEGORIES

- Immediate risk of further rapid deterioration or loss of fabric; no А
- B Immediate risk of further rapid deterioration or loss of fabric; solution agreed.
 C Slow decay; no solution agreed.
- D Slow decay; solution agreed but F not yet implemented.
 E Under repair or in fair to good repair, but no user identified; or under threat of vacancy with no obvious new user (applicable only to buildings capable of beneficial use)
 - use).
- Repair scheme in progress and (where applicable) end use or user identified; or functionally redundant buildings with new use agreed but not yet implemented.
- NOTE Last year's priority category is shown in brackets (otherwise, New Entry is noted).

- CA Conservation Area LB Listed Building LPA Local Planning Authon NP National Park RPG Registered Park and 0 SM Scheduled Monumen UA Unitary Authority WHS World Heritage Site Conservation Area Listed Building Local Planning Authority National Park Registered Park and Garden Scheduled Monument

HERITAGE AT RISK 2015 / EAST MIDLANDS / BASSETLAW

	SITE NAME:	Church of St Peter and St Paul, North Green, East Drayton	A parish church of late C12 origins with C13 and C15 work. Restored in 1857 by the Ecclesiastical
	DESIGNATION:	Listed Place of Worship grade I, CA	Commissioners. Heavily embattled and described by Pevsner as a 'very complete' late medieval church externally. Extensive works recently completed to nave
	CONDITION:	Poor	roof and medieval timber structure under a Heritage Lottery Fund grant. South aisle requires repair but a Li
	PRIORITY CATEGORY:	C (C)	Places of Worship Roof Fund grant recently awarded
	OWNER TYPE:	Religious organisation	should complete this work.
	LIST ENTRY NUMBER:	1212946	Contact: Ben Robinson 01604 735460
ric England			

© Historic England

2 A.



	SITE NAME:	Church of St Swithun, Churchgate, East Retford	A grand church in the centre of East Retford. C13 origins, with major rebuilding work in the 1650s following the
	DESIGNATION:	Listed Place of Worship grade II*, CA	collapse of the central tower. The church has been suffering from many leaks. Nave and aisle roof coverings repaired with a Heritage Lottery Fund grant in 2010 and a
1	CONDITION:	Poor	second phase of repairs to transept roofs and tower recently completed. Further roofing and masonry repairs
	PRIORITY CATEGORY:	B (B)	still urgently required to other areas although date for this
	OWNER TYPE:	Religious organisation	to be agreed as funding allows.
-	LIST ENTRY NUMBER:	1370346	Contact: Jon Breckon 01604 735449

© Historic England

	SITE NAME:	Church of St Giles, Piper Lane, Clumber and Hardwick	Simple parish church of C12/C13 origins now consisting principally of a combined nave/chancel with bellcote to the
	DESIGNATION:	Listed Place of Worship grade II*	west and mono-pitch vestry to the north side of the chancel. To the south side a series of infilled arcade arches
	CONDITION:	Poor	indicate presence of a previous south aisle structure now lost. Externally the church has a cementitious render coat
	PRIORITY CATEGORY:	C (C)	and there is evidence of structural movement to the eas
	OWNER TYPE:	Religious organisation	end gable. Nave roof covering appears functional but slated vestry roof is in need of repair.
	LIST ENTRY NUMBER:	1370105	Contact: Jon Breckon 01604 735449

© Historic England

	SITE NAME:	Church of St Oswald, Main Street, Dunham-on-Trent	Parish church, C15 in origin, and with the exception of the tower all rebuilt in 1862 by TC Hine. There are serious
100	DESIGNATION:	Listed Place of Worship grade I	concerns about the tracery work to the very large belfry openings, and the structural integrity is severely
	CONDITION:	Very bad	compromised in several places. There are localised stonework defects elsewhere. The slated roofs, gutters and
A Patro	PRIORITY CATEGORY:	A (A)	downpipes are all in very poor condition. Water ingress is
	OWNER TYPE:	Religious organisation	evident in numerous places. Anticipated closure - date to be confirmed.
TTP-	LIST ENTRY NUMBER:	1370101	Contact: Jon Breckon 01604 735449

© Historic England



SITE NAME:	Church of St Peter, Rectory Lane, Gamston	C13 parish church with C14 and C15 work. Restored 1855 by Gilbert Scott. The nave roof south gutter has failed and
DESIGNATION:	Listed Place of Worship grade I, CA	water ingress over several years has penetrated the wall head. Internally, the south aisle and tower plaster work has been removed to facilitate drying of the fabric and the
CONDITION:	Poor	interior is in poor condition. There is a pervasive damp problem at low level. Some structural issues exist at the
PRIORITY CATEGORY:	C (C)	stair turret.
OWNER TYPE:	Religious organisation	
LIST ENTRY NUMBER:	1224125	Contact: Jon Breckon 01604 735449

© Historic England

DDIODITY	CATECODIEC
	CATEGORIES

- Immediate risk of further rapid deterioration or loss of fabric; no А
- Immediate risk of further rapid deterioration or loss of fabric; solution agreed but not yet В implemented.
- C Slow decay; no solution agreed.

D

Е

Slow decay; solution agreed but F not yet implemented. Under repair or in fair to good repair, but no user identified; or under threat of vacancy with no obvious new user (applicable only to buildings capable of beneficial use) use).

Repair scheme in progress and (where applicable) end use or user identified; or functionally redundant buildings with new use agreed but not yet implemented.

NOTE Last year's priority category is shown in brackets (otherwise, New Entry is noted).

- CA Conservation Area LB Listed Building LPA Local Planning Authon NP National Park RPG Registered Park and 0 SM Scheduled Monumen UA Unitary Authority WHS World Heritage Site

 - Conservation Area Listed Building Local Planning Authority National Park Registered Park and Garden Scheduled Monument

SITE NAME:	Roman fort and	a section of Roman road 350m nor	th west of Holly	House Farm Scaftworth
			LIST ENTRY NUMBER:	
DESIGNATION:	Scheduled Monur			1010027
CONDITION:	Extensive significa		TREND:	Declining
PRINCIPAL VULNERABILITY:	Drainage/dewate	ering	NEW ENTRY?:	No
OWNER TYPE:	Private		CONTACT:	Ben Robinson 01604 735460
Harris Harrison	SITE NAME:	Shireoaks Hall, Shireoaks		extensive late C17 and early C18 landscap
	DESIGNATION:	Registered Park and Garden grade II*, 4 LBs, part in SM, part in CA	park with early C17 gardens and a grand late C17 wate feature. The site is deteriorating, in multiple ownership with buildings at risk and a lack of strategic managemer External development has had an impact upon its settir	e is deteriorating, in multiple ownership t risk and a lack of strategic management.
N THIN AND THE	CONDITION:	Extensive significant problems	and appreciatio	
SPECIAL EN	VULNERABILITY:	High		
	TREND:	Declining		
	NEW ENTRY?:	No		
© Historic England	OWNER TYPE:	Private, multiple owners		
	LIST ENTRY NUMBER:	1000367	Contact: Ben B	obinson 01604 735460
	EIST EINTRI NOTIBER.	1000507	Contact. Den N	
SITE NAME:	Nether Langwith	, Langwith		
DESIGNATION:	Conservation Are	ea	NEW ENTRY?:	No
CONDITION:	Very bad		TREND:	No significant change
VULNERABILITY:	Low		CONTACT:	Simon Britt (LPA) 01909 533427
SITE NAME:	Worksop			
DESIGNATION:	Conservation Are	ea. 60 LBs. SM	NEW ENTRY?:	No
CONDITION:	Very bad		TREND:	No significant change
VULNERABILITY:	Low		CONTACT:	Simon Britt (LPA) 01909 533427
	2011			
BROXTOWE				
	SITE NAME:	Bennerley Viaduct, Awsworth Road (part located in Erewash Borough), Awsworth	Railway viaduct, 1878-9. Lattice ironwork structure. Disused but partly repaired. The risk arises from the r for continuing maintenance. Projects for further repair enhancement to public awareness and access are curr	
	DESIGNATION:	Listed Building grade II*		with possible future grant applications to
	CONDITION:	Fair	the Heritage Lo	ttery Fund.
	OCCUPANCY:	N/A		
	PRIORITY CATEGORY:	C (C)		
	OWNER TYPE:	Charity (non-heritage)		
© Historic England	LIST ENTRY NUMBER:	1140437	Contact: Ben Ro	obinson 01604 735460
	SITE NAME:	Remains of Beauvale Priory, New Road, Greasley	Founded in 1343 by Sir Nicholas de Cantilupe, Bea Priory was one of only nine Carthusian Houses to in England. The site now includes earthworks, buri standing remains of buildings including the former F lodgings and gatehouse range. Extensive repairs ha already been carried out with grant aid, and Histor	
1 D	DESIGNATION:	Scheduled Monument and Listed Buildings - I grade II*; I grade II, 2 LBs		
	CONDITION:	Poor	England has offe	ered a Repair Grant for further urgent wor se. It is hoped that work will commence or
The second second	OCCUPANCY:	N/A	site early in 201	
	PRIORITY CATEGORY:	D (C)	-	
© Historic England	OWNER TYPE:	Private		
-	LIST ENTRY NUMBER:	1002920 and 1278052; 1248104	Contact: Ion Pr	eckon 01604 735449
	LOT ENTRY MORIBER.	1002720 and 1270032, 1270104	Contact. Jon Dr	

PRIORITY CATEGORIES

Immediate risk of further rapid deterioration or loss of fabric; no А

- B Immediate risk of further rapid deterioration or loss of fabric; solution agreed.
 C Slow decay; no solution agreed.
- D Slow decay; solution agreed but F not yet implemented.
 E Under repair or in fair to good repair, but no user identified; or under threat of vacancy with no obvious new user (applicable only to buildings capable of beneficial use)

use).

Repair scheme in progress and (where applicable) end use or user identified; or functionally redundant buildings with new use agreed but not yet implemented.

NOTE Last year's priority category is shown in brackets (otherwise, New Entry is noted).

- CA Conservation Area LB Listed Building LPA Local Planning Authon NP National Park RPG Registered Park and 0 SM Scheduled Monumen UA Unitary Authority WHS World Heritage Site Conservation Area Listed Building Local Planning Authority National Park Registered Park and Garden Scheduled Monument

HERITAGE AT RISK 2015 / EAST MIDLANDS / BROXTOWE / GEDLING

	SITE NAME:	Summerhouse at the Yews, Kimberly Road, Nuthall	A Gothic summerhouse dating to 1759, probably by Thomas Wright, formerly in the garden of Nuthall Temple.
	DESIGNATION:	Listed Building grade II*, CA	Coursed and square rubble and brick with ashlar dressings and pantile roof. Significant vegetation growth around and
	CONDITION:	Poor	over roofs into upper gutters. Loss of roof covering allowing structural timber decay and localised instability in
	OCCUPANCY:	Vacant/not in use	decayed masonry, particularly the rear gable masonry which is at risk of collapse if continued water ingress is not
	PRIORITY CATEGORY:	C (C)	which is at risk of collapse if continued water ingress is not prevented.
	OWNER TYPE:	Private	
© Historic England	LIST ENTRY NUMBER:	1248177	Contact: Jon Breckon 01604 735449

SITE NAME:	Greasley Castle, Greasley		
DESIGNATION:	Scheduled Monument, 3 LBs	LIST ENTRY NUMBER:	1020943
CONDITION:	Generally unsatisfactory with major localised problems	TREND:	Declining
PRINCIPAL VULNERABILITY:	Deterioration - in need of management	NEW ENTRY ?:	No
OWNER TYPE:	Private	CONTACT:	Jon Breckon 01604 735449
SITE NAME:	Eastwood		
DESIGNATION:	Conservation Area, 4 LBs	NEW ENTRY ?:	No
CONDITION:	Very bad	TREND:	No significant change
VULNERABILITY:	High	CONTACT:	Dave Lawson (LPA) 0115 917 3452
SITE NAME:	Kimberley		
DESIGNATION:	Conservation Area, LB grade II	NEW ENTRY ?:	No
CONDITION:	Very bad	TREND:	Unknown
VULNERABILITY:	Medium	CONTACT:	Dave Lawson (LPA) 0115 917 3452
SITE NAME:	Nuthall		
DESIGNATION:	Conservation Area, 12 LBs	NEW ENTRY ?:	No
CONDITION:	Very bad	TREND:	No significant change
VULNERABILITY:	High	CONTACT:	Dave Lawson (LPA) 0115 917 3452

GEDLING

SITE NAME:	Newstead Abbey and adjoining boundary wall, Newstead Park, Newstead	F
DESIGNATION:	Listed Building grade I, RPG grade II*	C
CONDITION:	Poor	
OCCUPANCY:	Part occupied/part in use	
PRIORITY CATEGORY:	D (C)	
OWNER TYPE:	Local authority	
LIST ENTRY NUMBER:	1265325	(

Priory circa 1165, country house, now museum. Home of Lord Byron, poet. Set in formal gardens with medieval origins. Repairs to the ruined west front are planned for completion in 2015.

© Historic England

Contact: Ben Robinson 01604 735460

PRIORITY CATEGORIES

- Immediate risk of further rapid deterioration or loss of fabric; no А
- Immediate risk of further rapid deterioration or loss of fabric; solution agreed but not yet В implemented.
- C Slow decay; no solution agreed.

 D Slow decay: solution agreed but F not yet implemented.
 E Under repair or in fair to good repair, but no user identified; or under threat of vacancy with no obvious new user (applicable only to buildings capable of beneficial use) use).

Repair scheme in progress and (where applicable) end use or user identified; or functionally redundant buildings with new use agreed but not yet implemented.

NOTE Last year's priority category is shown in brackets (otherwise, New Entry is noted).

- CA LB LPA NP RPG SM
- Conservation Area Listed Building Local Planning Authority National Park Registered Park and Garden Scheduled Monument
- UA Unitary Authority WHS World Heritage Site

HERITAGE AT RISK 2015 / EAST MIDLANDS / GEDLING / MANSFIELD

	DLANDS/GEDLING/		
	SITE NAME:	The Cannon Fort and adjoining dock, Newstead Park, Newstead	Mock fort, circa 1750 built as an eye-catcher to be seen across the lake and as a mooring for the ship which the fifth Lord Byron kept for entertaining his friends with mock
TAIL TAIL	DESIGNATION:	Listed Building grade II*, RPG grade II*	naval battles. Upper lake of medieval origin, extended in the 1740s, is located in the grounds to the west of the abbey. Structurally sound but needs maintenance to
	CONDITION:	Fair	masonry and clearance of adjacent dock area.
	OCCUPANCY:	N/A	
	PRIORITY CATEGORY:	C (D)	
© Historic England	OWNER TYPE:	Local authority	
	LIST ENTRY NUMBER:	1264406	Contact: Ben Robinson 01604 735460
	SITE NAME:	Church of the Good Shepherd, Thackery's Lane, Woodthorpe	A significant modern concrete church designed on Liturgical Movement principles with stained glass windows
1 1	DESIGNATION:	Listed Place of Worship grade II*	by Patrick Reyntiens. The church is suffering severe concrete decay problems requiring urgent specialist
	CONDITION:	Poor	concrete decay problems requiring urgent specialist attention to avoid loss of historic fabric. Recent extensive
	PRIORITY CATEGORY:	C (C)	programme of grant-assisted repairs has successfully renewed complex roofing and ensured concrete facing
	OWNER TYPE:	Religious organisation	panels are safe and weather tight. Further repairs needed to mullions and glazing.
	LIST ENTRY NUMBER:	1376603	Contact: Ben Robinson 01604 735460
© Historic England			
SITE NAME:	Round Hill, Lamb	ley	

DESIGNATION:	Scheduled Monument	LIST ENTRY NUMBER:	1006379
CONDITION:	Generally satisfactory but with significant localised problems	TREND:	Declining
PRINCIPAL VULNERABILITY:	Arable clipping	NEW ENTRY?:	No
OWNER TYPE:	Private	CONTACT:	Ben Robinson 01604 735460

MANSFIELD

1. 4	SITE NAME:	Church of St John the Evangelist, St John Street, Mansfield	Large urban church in central Mansfield. Most of the church was built as a single design 1855-56 although the north porch is a later addition circa 1906. Many slates retained on
	DESIGNATION:	Listed Place of Worship grade II, CA	tingles to all roofs and others slates still missing or slipped into gutters. The roof is suffering from extensive nail fatigu hence regular attention is needed and the very high roofs
	CONDITION:	Poor	make this difficult. Awarded a Heritage Lottery Fund grant in October 2014 for development activities.
	PRIORITY CATEGORY:	B (New entry)	in October 2011 for development activities.
	OWNER TYPE:	Religious organisation	
oric England	LIST ENTRY NUMBER:	1215129	Contact: Ben Robinson 01604 735460

© Histor

SITE NAME:	Roman villa ESE of Northfield House		
DESIGNATION: Scheduled Monument		LIST ENTRY NUMBER:	1006387
CONDITION:	Extensive significant problems	TREND:	Declining
PRINCIPAL VULNERABILITY:	Arable ploughing	NEW ENTRY?:	No
OWNER TYPE:	Private	CONTACT:	Ben Robinson 01604 735460
SITE NAME:	Bridge Street, Mansfield		
DESIGNATION:	Conservation Area, 27 LBs	NEW ENTRY?:	No
CONDITION:	Very bad	TREND:	Deteriorating
VULNERABILITY:	Medium	CONTACT:	Mark Wilkinson (LPA) 01623 463700

PRIORITY CATEGORIES

Immediate risk of further rapid deterioration or loss of fabric; no А

Immediate risk of further rapid deterioration or loss of fabric; solution agreed but not yet В

implemented. C Slow decay; no solution agreed.

 D Slow decay; solution agreed but F not yet implemented.
 E Under repair or in fair to good repair, but no user identified; or under threat of vacancy with no obvious new user (applicable only to buildings capable of beneficial use) use).

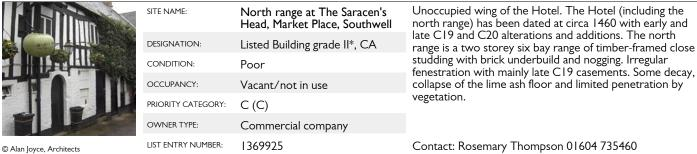
Repair scheme in progress and (where applicable) end use or user identified; or functionally redundant buildings with new use agreed but not yet implemented.

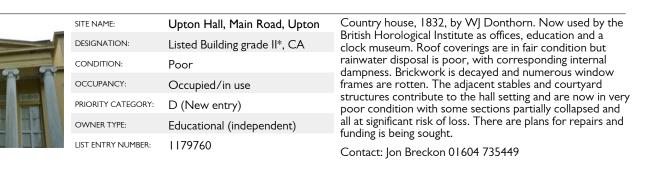
NOTE Last year's priority category is shown in brackets (otherwise, New Entry is noted).

ABBREVIATIONS

CA Conservation Area LB Listed Building LPA Local Planning Authon NP National Park RPG Registered Park and 0 SM Scheduled Monumen UA Unitary Authority WHS World Heritage Site Conservation Area Listed Building Local Planning Authority National Park Registered Park and Garden Scheduled Monument

NEWARK AND SHERWOOD			
	SITE NAME:	Ollerton Hall, Main Street, Ollerton	Country house, circa 1700. Sold by Local Authority to Pullen Homes in 2007. The new owner subsequently
	DESIGNATION:	Listed Building grade II*, CA	started to execute the 1990 permission for care home use and undertake limited repairs to the hall. Elements of the
	CONDITION:	Poor	scheme were unauthorised and enforcement was carried out. All development work on site has halted. The owner
	OCCUPANCY:	Vacant/not in use	has appealed against refusal of permission for residential
	PRIORITY CATEGORY:	C (C)	conversion; this has subsequently been dismissed by the Inspectorate. The Local Planning Authority is in the process
the server and	OWNER TYPE:	Commercial company	of taking back ownership of the building.
© Historic England Archive	LIST ENTRY NUMBER:	1045598	Contact: Louise Brennan 01604 735460





	SITE NAME:	Church of St Margaret, Church Hill, Bilsthorpe	Small parish church centrally located in an elevated churchyard. Tower, nave, chancel, south porch and chapel,
	DESIGNATION:	Listed Place of Worship grade I, CA	north vestry. There is general masonry decay in several areas and deep open jointing to walling which is becomi unstable. Improvements are required to high level rainwater goods, provision for managing rainwater drain away from the building and on-going maintenance.
	CONDITION:	Very bad	
like and le	PRIORITY CATEGORY:	A (A)	
	OWNER TYPE:	Religious organisation	
	LIST ENTRY NUMBER:	1045616	Contact: Jon Breckon 01604 735449
nd			

© Historic England

© Historic England



SITE NAME:	Church of All Saints, Chapel Lane, Coddington	Large church, possibly of C13 or C14 origin, with plain clay tile roof. Significant restoration in 1864-5 by GF Bodley.
DESIGNATION:	Listed Place of Worship grade	Extensive nail fatigue to fixing battens and slipped, broken tiles. Potential for fall of isolated tiles or the sudden failure of larger areas of tiling. Various items of maintenance work
CONDITION:	Poor	required including some high level masonry to flue stack. A Heritage Lottery Fund grant was offered in December
PRIORITY CATEGORY:	F (B)	2012. Repairs to the roof and upper masonry completed
OWNER TYPE:	Religious organisation 2015.	2015.
LIST ENTRY NUMBER:	1157230	Contact: Ben Robinson 01604 735460

© Historic England

PRIORITY CATEGORIES

- Immediate risk of further rapid deterioration or loss of fabric; no
- solution agreed. Immediate risk of further rapid В deterioration or loss of fabric; solution agreed but not yet implemented.
- C Slow decay; no solution agreed.
- Slow decay; solution agreed but F not yet implemented.

D

Е

Under repair or in fair to good repair, but no user identified; or under threat of vacancy with no obvious new user (applicable only to buildings capable of beneficial use)

Repair scheme in progress and (where applicable) end use or user identified; or functionally redundant buildings with new use agreed but not yet implemented.

NOTE Last year's priority category is shown in brackets (otherwise. New Entry is noted).

ABBREVIATIONS

- Conservation Area Listed Building CA
- LB I PA
- Local Planning Authority National Park NP
- Registered Park and Garden Scheduled Monument RPG
- SM ÍΙΑ

Unitary Authority World Heritage Site WHS

HERITAGE AT RISK 2015 / EAST MIDLANDS / NEWARK AND SHERWOOD

	SITE NAME:	Church of St Lawrence, Thurgarton Road, Gonalston	Built in the C14 and rebuilt in 1843 by Hine, the church and churchyard are generally well maintained despite the
	DESIGNATION:	Listed Place of Worship grade II	limited access. However, the building now has urgent need for roof repair and renewals of rainwater goods and
0	CONDITION:	Poor	drainage, particularly to nave and south porch roofs. Localised repair/renewals are required to high level
	PRIORITY CATEGORY:	C (C)	stonework and parapets. A Listed Places of Worship Roof Fund grant was awarded in March 2015 and will address
	OWNER TYPE:	Religious organisation	some of these problems.
	LIST ENTRY NUMBER:	1302344	Contact: Jon Breckon 01604 735449

© Historic England

SITE NAME:	Church of St Nicholas, Church Lane, Hockerton	Parish church, CI2 to CI4 work, with a restoration by Hodgson Fowler in 1876. The church is in very bad
DESIGNATION:	Listed Place of Worship grade II*	condition. Previous historic movement is evident to the stonework, and it is possible this is still ongoing. Rainwater
 CONDITION:	Very bad	goods are defective and choked with vegetation and detritus. There are numerous slipped and missing slates to
PRIORITY CATEGORY:	A (A)	pitched roofs and some ridge tiles are loose. Mature trees
OWNER TYPE:	Religious organisation	in close proximity to the north elevations have branches brushing against roof coverings.
LIST ENTRY NUMBER:	1045486	Contact: Jon Breckon 01604 735449

© Historic England

	SITE NAME:	Church of St Giles, Langford Lane, Holme	Substantial rural church with west tower and spire, double plan nave and chancel, south porch and turret stair. Steeply
	DESIGNATION:	Listed Place of Worship grade I	pitched clay pan tiled roofs. Internally in good order and generally well maintained. Some recent repair work has
	CONDITION:	Poor	been completed to the tower masonry, valley gutters and external rendering. Repairs still needed to rainwater goods
- TIT ALA	PRIORITY CATEGORY:	C (C)	and areas of poor stonework, particularly to the tower,
	OWNER TYPE:	Religious organisation	south porch and turret.
	LIST ENTRY NUMBER:	1302380	Contact: Jon Breckon 01604 735449

© Historic England

A CONTRACT	SITE NAME:	Church of St Mary, Church Lane, Kilvington	Small church. Rebuilt in 1852 on the site of the earlier church. Built in lias walling, there is a consequent
	DESIGNATION:	Listed Place of Worship grade II	widespread stone erosion issue and the south porch has a significant structural fault resulting in a displaced gable and
	CONDITION:	Poor	arch masonry. Associated accumulation of general maintenance needs and low level damp-related decay.
	PRIORITY CATEGORY:	A (A)	mancenarie needs and low level damp related decay.
	OWNER TYPE:	Religious organisation	
LT	LIST ENTRY NUMBER:	78578	Contact: Ben Robinson 01604 735460

© Historic England



	SITE NAME:	Barnby Gate Methodist Church and attached railings, Barnby Gate, Newark	Methodist church dating from 1845 built in the classical style. The church is built of brick with ashlar dressings and has a plinth and coped parapet. The front has quoins and
	DESIGNATION:	Listed Place of Worship grade II, CA	entablature with two higher sections in the parapet. The high level stonework is in poor condition with a number of open joints and erosion on the underside of the cornice.
	CONDITION:	Poor	There are significant problems with the rainwater disposal, causing efflorescence of the brickwork.
	PRIORITY CATEGORY:	A (A)	causing entorescence of the precision.
	OWNER TYPE:	Religious organisation	
	LIST ENTRY NUMBER:	1196075	Contact: Ben Robinson 01604 735460

© Historic England

PRIORITY CATEGORIES

Immediate risk of further rapid deterioration or loss of fabric; no А

- Immediate risk of further rapid deterioration or loss of fabric; solution agreed but not yet В implemented.
- C Slow decay; no solution agreed.

 D Slow decay; solution agreed but F not yet implemented.
 E Under repair or in fair to good repair, but no user lacentified; or under threat of vacancy with no obvious new user (applicable only to buildings capable of beneficial use) use).

Repair scheme in progress and (where applicable) end use or user identified; or functionally redundant buildings with new use agreed but not yet implemented.

NOTE Last year's priority category is shown in brackets (otherwise, New Entry is noted).

- CA Conservation Area LB Listed Building LPA Local Planning Authon NP National Park RPG Registered Park and 0 SM Scheduled Monumen UA Unitary Authority WHS World Heritage Site
 - Conservation Area Listed Building Local Planning Authority National Park Registered Park and Garden Scheduled Monument

HERITAGE AT RISK 2015 / EAST MIDLANDS / NEWARK AND SHERWOOD



SITE NAME:	Church of St Wilfrid, Main Street, North Muskham
DESIGNATION:	Listed Place of Worship grade I
CONDITION:	Very bad
PRIORITY CATEGORY:	A (A)
OWNER TYPE:	Religious organisation
LIST ENTRY NUMBER:	78997

Grade I listed C12 church, well-proportioned and situated on high ground adjacent the river Trent. Consisting of nave, chancel and tower with north and south aisles. Recent work to add WC and servery but considerable masonry repair still needed in many areas and some stonework is becoming unstable. Guttering and downpipes are in need of refurbishment and a longstanding parapet gutter leak was noted to the tower north side. Without urgent repair there is potential for loss of historic fabric and the church is therefore at risk. Grant sources are being explored.

Contact: Ben Robinson 01604 735460

© Historic England

SITE NAME:	Site discovered by aerial photography NNE of villa	ge, Cromwell	
DESIGNATION:	Scheduled Monument	LIST ENTRY NUMBER:	1003487
CONDITION:	Extensive significant problems	TREND:	Declining
PRINCIPAL VULNERABILITY:	Arable ploughing	NEW ENTRY ?:	No
OWNER TYPE:	Private	CONTACT:	Ben Robinson 01604 735460
SITE NAME:	Roman camp 470m south of Carr Banks Farm, Far	nsfield	
DESIGNATION:	Scheduled Monument	LIST ENTRY NUMBER:	1018121
CONDITION:	Extensive significant problems	TREND:	Declining
PRINCIPAL VULNERABILITY:	Arable ploughing	NEW ENTRY?:	No
OWNER TYPE:	Private	CONTACT:	Ben Robinson 01604 735460
SITE NAME:	Iron Age settlement, South Muskham		
DESIGNATION:	Scheduled Monument	LIST ENTRY NUMBER:	1003494
CONDITION:	Extensive significant problems	TREND:	Declining
PRINCIPAL VULNERABILITY:	Arable ploughing	NEW ENTRY?:	No
OWNER TYPE:	Private	CONTACT:	Ben Robinson 01604 735460
SITE NAME:	Site of pit alignments, South Muskham		
DESIGNATION:	Scheduled Monument	LIST ENTRY NUMBER:	1003493
CONDITION:	Extensive significant problems	TREND:	Declining
PRINCIPAL VULNERABILITY:	Arable ploughing	NEW ENTRY?:	No
OWNER TYPE:	Private	CONTACT:	Ben Robinson 01604 735460
SITE NAME:	Bowl barrow 160m south east of Wharf Farm, Th	orpe	
DESIGNATION:	Scheduled Monument	LIST ENTRY NUMBER:	1017563
CONDITION:	Extensive significant problems	TREND:	Declining
PRINCIPAL VULNERABILITY:	Arable ploughing	NEW ENTRY?:	No
OWNER TYPE:	Private	CONTACT:	Ben Robinson 01604 735460
SITE NAME:	Newark		
DESIGNATION:	Conservation Area, 351 LBs, RPG grade I, 5 SMs	NEW ENTRY?:	No
CONDITION:	Very bad	TREND:	Unknown
VULNERABILITY:	Medium	CONTACT:	Amy Schofield (LPA) 01636 655857
SITE NAME:	Ollerton, Ollerton and Boughton		
DESIGNATION:	Conservation Area, 10 LBs	NEW ENTRY?:	No
CONDITION:	Very bad	TREND:	Unknown
VULNERABILITY:	High	CONTACT:	Amy Schofield (LPA) 01636 655857

PRIORITY CATEGORIES

Immediate risk of further rapid deterioration or loss of fabric; no А

D

Е

solution agreed. Immediate risk of further rapid deterioration or loss of fabric; В solution agreed but not yet implemented.

C Slow decay; no solution agreed.

Slow decay; solution agreed but F not yet implemented.

Under repair or in fair to good repair, but no user identified; or under threat of vacancy with no obvious new user (applicable only to buildings capable of beneficial use).

Repair scheme in progress and (where applicable) end use or user identified; or functionally redundant buildings with new use agreed but not yet implemented.

NOTE Last year's priority category is shown in brackets (otherwise, New Entry is noted).

ABBREVIATIONS

CA

- LB LPA
- Conservation Area Listed Building Local Planning Authority National Park
- NP RPG
- Registered Park and Garden Scheduled Monument SM
- UA WHS

Unitary Authority World Heritage Site

HERITAGE AT RISK 2015 / EAST MIDLANDS / NEWARK AND SHERWOOD / RUSHCLIFFE

SITE NAME:	Upton		
DESIGNATION:	Conservation Area, 22 LBs	NEW ENTRY ?:	No
CONDITION:	Very bad	TREND:	Unknown
VULNERABILITY:	Low	CONTACT:	Amy Schofield (LPA) 01636 655857

RUSHCLIFFE

T ©

Historic England	SITE NAME:	Conservatory at Flintham Hall, Flintham	Conservatory, 1853-59, integral to house. Cast iron superstructure with high percentage of original glass,
	DESIGNATION:	Listed Building grade I, RPG grade II, CA	deteriorating and failing due in part to ventilation problems and water ingress leading to loss of historic fabric. Water damage to interior stonework. Repair works to the
	CONDITION:	Poor	conservatory have now commenced.
	OCCUPANCY:	Occupied/in use	
	PRIORITY CATEGORY:	C (C)	
	OWNER TYPE:	Private	
	LIST ENTRY NUMBER:	1272727	Contact: Ben Robinson 01604 735460



	SITE NAME:	Church of St Giles, Fern Road, Cropwell Bishop	Grade I parish church dating back to the C13, with numerous problems. There are signs that extensive
	DESIGNATION:	Listed Place of Worship grade I	structural movement is causing damage to the historic fabric. It is not clear if this movement is ongoing. Repairs
	CONDITION:	Poor	required to the rainwater goods, drainage and roofs have been completed in 2015. A period of monitoring should
	PRIORITY CATEGORY:	F (F)	follow to establish effect on ground movement and any
	OWNER TYPE:	Religious organisation	corresponding movement cracks in masonry.
	LIST ENTRY NUMBER:	1045650	Contact: Ben Robinson 01604 735460

© Historic England

	SITE NAME:	Parish Church of St Andrew, Church Lane, Langar, Langar cum Barnstone	A large village church built to a grand scale. Heavily restored in the 1860s. Prominent crossing tower with crenellated parapets. Structural repairs to the north
	DESIGNATION:	Listed Place of Worship grade I, CA	transept were completed in 2013 via a Repair Grant for Places of Worship scheme, funded by the Heritage Lottery Fund. There remain a number of rainwater management
	CONDITION:	Poor	issues and dampness in low level masonry still threatens several important monuments within the church.
	PRIORITY CATEGORY:	C (C)	several important monuments within the church.
	OWNER TYPE:	Religious organisation	
c England	LIST ENTRY NUMBER:	1264793	Contact: Ben Robinson 01604 735460



© Historic England

© Historic



SITE NAME:	Church of St Helen, Church Lane, Thoroton	Large parish church with west tower, spire and pierced parapets. Steeply pitched clay tiled roof to nave, chancel
DESIGNATION:	Listed Place of Worship grade I, CA	and north and south aisles, vestry and south porch. General erosion to lias walling and localised cementitious render. Urgent stonework repair needed to include
CONDITION:	Very bad	chancel east gable and areas at low level which exhibit unresolved structural faults. Historic leaded light glazing at
PRIORITY CATEGORY:	ORY: A (A) risk	risk of failure in several locations and corroded protect
OWNER TYPE:	Religious organisation	to stained glass units. Rainwater provision in need of improvement. Heritage Lottery Fund grant for urgent
LIST ENTRY NUMBER:	1272720	masonry repairs awarded June 2015.
		Contact: Ben Robinson 01604 735460

SITE NAME:	Margidunum Roman Station, East Bridgford / Shelford and Newton / Bingham / Car Colston		
DESIGNATION:	Scheduled Monument	LIST ENTRY NUMBER:	1006395
CONDITION:	Extensive significant problems	TREND:	Declining
PRINCIPAL VULNERABILITY:	Arable ploughing	NEW ENTRY?:	No
OWNER TYPE:	Private	CONTACT:	Ben Robinson 01604 735460

PRIORITY CATEGORIES

- Immediate risk of further rapid deterioration or loss of fabric; no А
- Immediate risk of further rapid deterioration or loss of fabric; solution agreed but not yet В implemented.
- C Slow decay; no solution agreed.
- D Slow decay; solution agreed but F not yet implemented.
 E Under repair or in fair to good repair, but no user identified; or under threat of vacancy with no obvious new user (applicable only to buildings capable of beneficial use)

use).

Repair scheme in progress and (where applicable) end use or user identified; or functionally redundant buildings with new use agreed but not yet implemented.

NOTE Last year's priority category is shown in brackets (otherwise, New Entry is noted).

- CA Conservation Area LB Listed Building LPA Local Planning Authon NP National Park RPG Registered Park and 0 SM Scheduled Monumen UA Unitary Authority WHS World Heritage Site
 - Conservation Area Listed Building Local Planning Authority National Park Registered Park and Garden Scheduled Monument

HERITAGE AT RISK 2015 / EAST MIDLANDS / RUSHCLIFFE / RUTLAND (UA)

SITE NAME:	Succession of rectilinear enclosures south west of Shelford Manor, Shelford and Newton		
DESIGNATION:	Scheduled Monument	LIST ENTRY NUMBER:	1006372
CONDITION:	Extensive significant problems	TREND:	Declining
PRINCIPAL VULNERABILITY:	Arable ploughing	NEW ENTRY?:	No
OWNER TYPE:	Private	CONTACT:	Ben Robinson 01604 735460

RUTLAND (UA)

© Historic England

© Historic England



	SITE NAME:	Old Hall ruins, Exton Park, Exton	Remains of a Hall house, late C16/early C17, located in C19 pleasure grounds, c150 metres south of house, with
	DESIGNATION:	Scheduled Monument and Listed Building grade II, RPG grade II	remains of C17 terraces to south east. Vegetation growth is being managed, but the ruins are decaying steadily. Parts are well preserved, particularly the south elevation and
	CONDITION:	Fair	chimneys. The west gable is vulnerable with cracks, open joints and unsupported masonry.
	OCCUPANCY:	N/A	joints and disupported masonry.
-	PRIORITY CATEGORY:	C (C)	
	OWNER TYPE:	Private	
	LIST ENTRY NUMBER:	1005477 and 1073771	Contact: Ben Robinson 01604 735460

	SITE NAME:	Oakham Castle walls, Market Place, Oakham	Remains of the curtain walls of Oakham castle, set within earthen ramparts, and thought to date to the C12 and
	DESIGNATION:	Scheduled Monument, 2 LBs, CA	C13. The exposed stonework, visible in various areas, is subject to decay and displacement by vegetation. In August 2014, a second phase Heritage Lottery Fund grant
	CONDITION:	Poor	application was successful. The consolidation of the curtain walls and removal of vegetation will form part of the larger
	OCCUPANCY:	N/A	scheme of works to the Castle which comprise a major
	PRIORITY CATEGORY:	B (B)	programme of essential restoration and development of the site as a cultural centre for Rutland, with improved
	OWNER TYPE:	Local authority	visitor and community facilities.
	LIST ENTRY NUMBER:	1010702	Contact: Helen Woodhouse 01780 752282

PRIORITY CATEGORIES

Immediate risk of further rapid deterioration or loss of fabric; no А

- solution agreed. Immediate risk of further rapid deterioration or loss of fabric; solution agreed but not yet В implemented.
- C Slow decay; no solution agreed.

 D Slow decay; solution agreed but F not yet implemented.
 E Under repair or in fair to good repair, but no user identified; or under threat of vacancy with no obvious new user (applicable only to buildings capable of beneficial use) use).

Repair scheme in progress and (where applicable) end use or user identified; or functionally redundant buildings with new use agreed but not yet implemented.

NOTE Last year's priority category is shown in brackets (otherwise, New Entry is noted).

- CA Conservation Area LB Listed Building LPA Local Planning Authon NP National Park RPG Registered Park and 0 SM Scheduled Monumen UA Unitary Authority WHS World Heritage Site

 - Conservation Area Listed Building Local Planning Authority National Park Registered Park and Garden Scheduled Monument

This document is one in a series of publications produced as part of Historic England's national **Heritage at Risk** programme. More information about **Heritage at Risk** and other titles in the series can be found at **HistoricEngland.org.uk/har**

Heritage at Risk Published October 2015 1 Waterhouse Square 138–142 Holborn London EC1N 2ST © Copyright Historic England 2015 Product code: 51990



East Midlands Register 2015