



YORKSHIRE

Contents

HERITAGE AT RISK	III
THE REGISTER	VII
Content and criteria	VII
Criteria for inclusion on the Register	VIII
Reducing the risks	Х
Publications and guidance	XIII
Key to the entries	XV
Entries on the Register by local planning authority	XVIII
Cumbria Yorkshire Dales (NP)	
East Riding of Yorkshire (UA)	I
Kingston upon Hull, City of (UA)	26
North East Lincolnshire (UA)	27
North Lincolnshire (UA)	28
North Yorkshire Craven Hambleton Harrogate North York Moors (NP) Richmondshire Ryedale Scarborough Selby Yorkshire Dales (NP)	31 32 35 40 55 58 77 80 85
South Yorkshire	87
Barnsley Doncaster Peak District (NP) Rotherham Sheffield	87 90 94 94 98
West Yorkshire Bradford Calderdale Kirklees Leeds Wakefield York (UA)	101 101 106 110 115 121 124



HERITAGE AT

YORKSHIRE



Heritage at Risk is our campaign to save listed buildings and important historic sites, places and landmarks from neglect or decay. At its heart is the Heritage at Risk Register, an online database containing details of each site known to be at risk. It is analysed and updated annually and this leaflet summarises the results. Each of our nine local offices now hosts a dedicated Heritage at Risk team, delivering national expertise locally.

The good news is that we are on target to save 25% (1,137) of the sites that were on the Register in 2010 by 2015. From the historic battlefield at

Towton to ancient barrows on the Wolds, this success is down to good partnerships with owners, developers, the Heritage Lottery Fund, Natural England, councils and local groups. It will be increasingly important to build on these partnerships to achieve the overall aim of reducing the number of sites on the Register. **Trevor Mitchell**, Planning and Conservation Director, Yorkshire

This year we have made great progress, removing over 120 assets from the Heritage at Risk Register, including 96 scheduled monuments, many of which have received funding through Natural England Stewardship Schemes. We have also removed two of our top ten priority sites. Our approach continues to focus on Yorkshire's most distinctive heritage.

The Ancient Landscapes of the Wolds and Moors

These landscapes contain some of England's most important but least appreciated prehistoric sites. Working with the North York Moors National Park, the Coast Wolds and Wetlands Leadership Partnerships and Natural England, we are addressing the threat of arable cultivation to the area's many barrows, dykes and boundary features.

The Industrial Remains of the Dales

Lead mining has shaped the landscape of the Dales since Roman times and our successful partnership with the National Park has secured characteristic remains as evidence for future generations. Successes include the removal of Sargill Lead Mine, now monitored by a team of volunteers and the repair of the chimney and flues associated with lead smelting on Grassington Moor.

South Yorkshire Metal Trades

Real progress has been made securing this important industrial legacy. In Sheffield, grants of over $\pounds 260k$ for Green Lane Works and Eagle Works will aid the repair and reuse of these important landmarks in the Kelham Island Conservation Area, as part of a $\pounds 13m$ mixed-use scheme, supported by the Homes and Communities Agency. Next year we will focus our attention on Leah's Yard, a key courtyard site in the heart of Sheffield, while our work with the East Peak Innovation Partnership should see improvements to Rockley Blast Furnace and Engine House near Barnsley.

The Textile Industry of the West Riding

It continues to be difficult to secure regeneration of large mill complexes in the current economic climate. However, there is some progress with smaller sites and associated townscapes. We have offered a grant of \pounds 92k to the social housing provider Accent Foundation to support the residential conversion of the former St Catherine's Nurses Home in Manningham. We have also helped to scope the outstanding repair needs at nearby Lister Mills. In Haworth, a combination of initiatives has improved the conservation area sufficiently for us to remove it from the Register, although there is more to be done to ensure that the village is a truly world-class visitor destination.

South Yorkshire Designed Landscapes

Dedication and perseverance pays off. For some years we have been investing alongside the Heritage Lottery Fund and others in the amazing grade I landscape at Wentworth Castle, securing many of its fine follies. And finally, 10 years after it featured on the BBC Restoration programme, the \pounds 3.7m repair of the beautiful Victorian Conservatory is now complete.

Tammy Whitaker, Principal Adviser, Heritage at Risk

GREEN LANE WORKS, SHEFFIELD, SOUTH YORKSHIRE

The imposing entrance to Green Lane Works, described as "the most spectacular survival of factory architecture in Sheffield." The site was home to successive metal manufacturing firms making everything from razor blades to agricultural machinery and motor parts. But once production ceased the condition of the building deteriorated and the grade II* gateway was added to the Register this year. But the future looks promising. The site is set to be restored as part of a £13m eco-friendly mixed-use development, incorporating housing, commercial and leisure space by award winning Leeds based developer Citu.

BUILDINGS AND STRUCTURES

- Nationally, 4.1% of grade I and II* listed buildings (excluding places of worship) are on the Register. In Yorkshire the percentage is 6.0% (96 buildings).
- 8 building or structure entries have been removed from the 2012 Yorkshire Register because their futures have been secured, but 11 have been added.

PLACES OF WORSHIP

- Of the 519 listed places of worship assessed in Yorkshire, 71 are on the Register.
- 14 places of worship have been removed from the 2012 Register following repair work.

ARCHAEOLOGY

- 3,265 (16.5%) of England's 19,792 scheduled monuments are on the Register, of which 597 are in Yorkshire.
- 96 archaeology entries have been removed from the 2012 Register for positive reasons and 4 have been added.
- 25.6% of archaeology entries (185) on Yorkshire's baseline 2009 Register have been removed for positive reasons, compared to the national figure of 21.1%.
- Nationally, damage from arable cultivation is the greatest risk factor, accounting for 43% of those on the Register. In Yorkshire the proportion is 57%.

PARKS AND GARDENS

• 100 (6.2%) of England's 1,624 registered parks and gardens are on the Register. In Yorkshire, 14 are on the Register, an increase of I on last year.

BATTLEFIELDS

• Of the 43 registered battlefields in England, 6 are on the Register. Of the 7 registered battlefields in Yorkshire, 3 are on the Register. I entry has been removed from the 2012 Register.

WRECK SITES

• Of the 46 protected wreck sites around England's coast, 4 are on the Register. Yorkshire's single protected wreck site is not on the Register.

CONSERVATION AREAS

- 8,179 of England's 9,839 conservation areas have been surveyed by local authorities. 510 (6.2%) are on the Register. Of the 853 conservation areas surveyed in Yorkshire, 55 (6.4%) are on the Register.
- 3 conservation areas have been removed from the 2012 Yorkshire Register for positive reasons, but 5 have been added.



LEAD CUPOLA, FLUE AND CHIMNEY, GRASSINGTON MOOR, NORTH YORKSHIRE

The surviving remains of a lead processing plant stand high on Grassington Moor. On the Register since 1999, the ruins of this extraordinary system of flues, semi-sunken arched tunnels, condensing chambers, and chimney have now been repaired and removed from the Register with grant aid from English Heritage.



Heritage assets are assessed based on the nature of the site. Buildings and structures include listed buildings (excluding listed places of worship) and structural scheduled monuments; archaeology assessments cover earthworks and buried archaeology.

PRIORITY HAR SITES

- Barden Church, Barden, Yorkshire Dales National Park
- Birdsall Estate (incl.16 scheduled monuments at risk), Birdsall Wold, Ryedale, North Yorkshire
- First Leeds White Cloth Hall, 98-101 (consec) Kirkgate, Leeds, West Yorkshire
- Grassington Moor (multi-period lead mines and processing works and 20th century barytes mill), Grassington, Yorkshire Dales National Park
- Keld Heads lead smeltmill and mine complex, Wensley, Richmondshire, North Yorkshire
- Kirklees Park Farm buildings (incl. Double aisled barn to north west of Kirklees Priory Gatehouse, Home Farm (Building No. 6), Kirklees Priory Gatehouse, L-shaped Aisled Barn, and the Malthouse) Brighouse, Calderdale, West Yorkshire
- Leah's Yard, 20-22 Cambridge Street, Sheffield, South Yorkshire
- Rockley Blast Furnace and Engine House, Barnsley, South Yorkshire
- Whortlon Castle (gatehouse and ruins of undercroft), Castle Bank, Whorlton, North York Moors National Park
- Wressle Castle, Breighton Road, Wressle, East Riding of Yorkshire

FOR MORE INFORMATION CONTACT:

Principal Heritage at Risk Adviser English Heritage Yorkshire 37 Tanner Row York YOI 6WP

Telephone: 01904 601 901

Email: yorkshire@ english-heritage.org.uk



HAWORTH CONSERVATION AREA, WEST YORKSHIRE

BACKGROUND AND HISTORY:

At one time entire families in the Pennine village of Haworth were employed as weavers and wool combers, producing fine quality worsted yarn and cloth. Today, it is best known for its famous association with the Bronte family. It is a remote and picturesque village, based on the side of a steep hill, with the lonely and desolate moors, made famous by Emily Bronte's Wuthering Heights, rising behind. The historic village is a product of the 19th century when its location on the trans-Pennine turnpike road meant that it served a large area,



hosting a range of shops and services including booksellers, grocers, tailors, drapers, surgeons an apothecary and wine merchant. The Brontes added their mark founding the National School in 1832.

IS IT AT RISK?

This thriving tourism destination was added to the Heritage at Risk Register in 2010, when fears that poor maintenance and piecemeal changes were eroding the character of the village. Local residents and businesses have been working with English Heritage and Bradford Council to reverse the decline and ensure Haworth retains its reputation as an international tourism destination. Small improvements like the reinstatement of original features including windows in the old school room (left, before and after) and shop fronts on Main Street, repair of the cobbled streets and repairs to the roof of St Michael and All Angels Church where Patrick Bronte was curate have all helped to restore the character of the village.

WHAT'S THE CURRENT SITUATION?

The work by residents, businesses, the local authority and English Heritage has helped HawOrth to turn a corner, but there is still much to do.We've identified a series of further actions such as tackling the plethora of signage blighting Main Street and encouraging owners to follow our lead on building repairs so that Haworth continues to strengthen its identity as an iconic Yorkshire village showcasing Yorkshire's heritage to visitors from all over the world.

Find out what's at risk by searching or downloading the online Heritage at Risk Register at **www.english-heritage.org.uk/har** If you would like this document in a different format, please contact our customer services department on telephone: 0870 333 1181 fax: 01793 414926 textphone: 01793 414878 email: customers@english-heritage.org.uk

THE REGISTER Content and criteria

DESIGNATION

Definition

All the historic environment matters but there are some elements which warrant extra protection through the planning system. These are included in the National Heritage List for England (http://list.englishheritage.org.uk). Since 1882, when the first Act protecting ancient monuments and archaeological remains was passed, government has been developing the designation system. Listing emerged from the post-blitz 1940s Planning Acts, and is now applied to about half a million buildings ranging from palaces to street lamps. Almost 20,000 archaeological sites are scheduled, which introduces management controls. Some 1,624 designed landscapes are registered, as are 43 battlefields, and 46 wreck sites are protected.

English Heritage, as the government's expert adviser, is responsible for making recommendations – but it is still the Secretary of State at the Department for Culture Media and Sport who makes the decisions on whether an asset is designated. Understanding and appreciation develop constantly, which makes keeping the designation base up-to-date a never-ending challenge.

While responding to threat-driven cases, we increasingly seek to work strategically through the National Heritage Protection Plan. Recent developments have seen a greater striving for openness and transparency in the process of designating a site, and better communication of what makes something special. A change in legislation, part of the Enterprise and Regulatory Reform Act, makes this possible.

Alongside the nationally designated assets found on the National Heritage List for England are locally designated assets. Best know are conservation areas, but local authorities can also create lists of locally valued assets. Most archaeological sites of significance are not scheduled, but rely on local identification and management for their protection.

LISTED BUILDINGS

A listed building is a building (or structure) that has been designated as being of 'special architectural or historic interest'. The older and rarer a building is, the more likely it is to be listed. Buildings less than 30 years old are listed only if they are of outstanding quality and under threat. There are over 376,000 listing entries on the National Heritage List for England. Listed buildings are graded I, II* and II. Grade I and II* are particularly important buildings of outstanding interest; together they amount to 8% of all listed buildings. The remaining 92% are of special interest and are listed grade II.

Entries on the statutory list of buildings of special architectural or historic interest may comprise a number of separate buildings. Formal residential terraces are the most obvious example. Entries on this Register reflect how buildings are grouped and recorded on the statutory list.

Structures can occasionally be dual designated (both listed as buildings and scheduled as monuments). In such cases, scheduling controls take precedence.

SCHEDULED MONUMENTS

Scheduled monuments include single archaeological sites and complex archaeological landscapes. 19,792 examples have been designated because of their national importance. (Scheduled monuments are not graded). They cover human activity from the prehistoric era, such as burial mounds, to 20th century military and industrial remains. For the millennia before written history, archaeology is the only testament to innumerable generations of people of whom there is no other record.

The later 20th century saw unprecedented changes to the landscape. As a result, types of historic site that once were commonplace began to become rare. Those that survive often represent just small islands of what once characterised broad sweeps of our towns and countryside. Although protected by law, scheduled monuments are still at risk from a wide range of processes and intense pressures outside of the planning system. These include damage from cultivation, forestry and – often most seriously of all – wholly natural processes such as scrub growth, animal burrowing and erosion.

REGISTERED PARKS AND GARDENS

There are 1,624 designed landscapes on the current English Heritage *Register of Historic Parks and Gardens of Special Historic Interest.* These registered landscapes are graded I, II* or II, and include private gardens, public parks and other green spaces, country estates and cemeteries. They are valued for their design, diversity and historical importance and in contrast to the number of listed buildings and scheduled monuments, registered parks and gardens is a very small group of assets.

Inclusion on the English Heritage Register of Historic Parks and Gardens brings no additional statutory controls, but there is a presumption in favour of conservation of the designated site. Local authorities are required to consult English Heritage on applications affecting sites registered as grade I or II* and the Garden History Society on sites of all grades. The setting of designated heritage assets can also protect registered landscapes.

REGISTERED BATTLEFIELDS

English Heritage's *Register of Historic Battlefields* was set up in 1995, and is our youngest category of designation. Its aim is to protect and promote those sites where history was made through conflict. They range from the Battle of Maldon (991) to Sedgemoor (1185): almost half date from the period of the the civil wars in the mid-17th century. These are cherished for their memory, and for the respect owing to those who were killed, and whose remains still lie in the field.

Protection is needed to prevent encroachment through inappropriate development, or insensitive (and damaging) metal detecting, which can permanently alter the archaeological records. As with registered parks and gardens, there is a clear presumption in favour of protecting registered battlefields in Government planning policy. Battlefields are not graded.

PROTECTED WRECK SITES

England's 46 protected wreck sites represent a tiny proportion of the 33,000 odd pre-1945 wrecks and recorded casualties that are known to lie in the territorial sea. Wreck sites can be of importance for different reasons: the distinctive design or construction of a ship, the story it can tell about its past, its association with notable people or events and its cargo. The Protection of Wrecks Act 1973 empowers the appropriate Secretary of State to designate a restricted area around a vessel to protect it or its contents from unauthorised interference, and English Heritage administers the attendant licensing scheme for divers seeking access.

CONSERVATION AREAS

Conservation areas are designated by local authorities and are areas of special architectural or historic interest the character or appearance of which it is desirable to preserve or enhance. For more than 40 years conservation areas have proved a highly effective mechanism for managing change on an area-wide basis. There are currently over 9,800 conservation areas in England including town and city centres, suburbs, industrial areas, rural landscapes, cemeteries and residential areas. They form the historic backcloth to national and local life and are a crucial component of local identity and community cohesion.

Criteria for inclusion on the Register

RISK ASSESSMENTS

A risk assessment of a heritage asset is based on the nature of the site. Building or structure assessments, for instance, include listed buildings (but not listed places of worship) and structural scheduled monuments; archaeology assessments cover earthworks and buried archaeology.

BUILDINGS AND STRUCTURES

Buildings or structures (not in use as a public place of worship) considered for inclusion on this Register must be listed grade I or II*, (or grade II in London) or be a structural scheduled monument with upstanding masonry remains. Buildings or structures are assessed for inclusion on the basis of condition and, where applicable, occupancy (or use) reflecting the fact that a building which is occupied is generally less vulnerable than one that is not.

Occupancy (or use) is noted as 'vacant', 'part occupied', 'occupied', 'not applicable', or occasionally, 'unknown'. Many structures fall into the 'not applicable' category as they can be ruins, walls, gates, headstones or boundary stones.

Condition is noted as 'very bad', 'poor', 'fair' or 'good'. The condition of buildings or structures on the Register typically ranges from 'very bad' to 'poor', 'fair' and (occasionally) 'good' reflecting the fact that some buildings or structures capable of use are vulnerable to becoming at risk because they are empty, under-used or face redundancy without a new use to secure their future. Assessing vulnerability in the case of buildings in fair condition necessarily involves judgement and discretion. A few buildings on the Register are in good condition, having been repaired or mothballed, but a new use or owner is still to be secured.

Buildings or structures are removed from the Register when they are fully repaired/consolidated, and their future secured through either occupation and use, or through the adoption of appropriate management.

PLACES OF WORSHIP

Places of worship considered for inclusion on this Register must be listed grade I, II* or II and be used as a public place of worship at least six times a year.

Places of worship are assessed on the basis of condition only. If the place of worship is in 'very bad' or 'poor' condition it is added to the Register. Once on the Register, places of worship can move through the condition categories (e.g. from very bad to poor, to fair, even good) as repairs are implemented and the condition improves, until they are fully repaired and can be removed from the Register.

English Heritage has assessed a proportion of the 14,800 listed places of worship. We are working with the respective denominations to assess the remaining places of worship. Those that are identified as at risk will be included on the Register.

ARCHAEOLOGY

Archaeology assessments cover earthworks and buried archaeology. The archaeological sites on this Register have been identified as being at risk because of their condition and vulnerability, the trend in their condition, and their likely future vulnerability. A site's condition is expressed in terms of the scale and severity of adverse effects on it, ranging from those with 'extensive significant problems' to others that have only 'minor localised problems'.

Archaeological entries are removed from the Register once sufficient progress has been made to address identified issues, demonstrating a significant reduction in the level of risk.

PARKS AND GARDENS

The assessment of parks and gardens starts with an appraisal of the condition and vulnerability of each registered landscape. Steps being taken by owners to address problems are also taken into consideration.

Parks and gardens assessed as being at risk are typically affected by development and neglect. They have frequently been altered by development or are faced with major change. The original function of these landscapes has often changed; and divided ownership often results in the loss of the cohesive conservation of the historic designs.

Park and garden entries are removed from the Register once plans are put in place to address issues and positive progress is being made.

BATTLEFIELDS

Battlefields deemed to be at risk of loss of historic significance are included on this Register.

The identified risks and threats come from development pressure – for example, because they lie on urban fringes or are subject to development pressures within the site; arable cultivation, and unregulated metal-detecting. One major impact or a combination of several factors can be enough to raise the risk at a particular site.

Battlefields are removed from the Register when either actual damaging activities are reversed or managed, or threats recede due to effective management planning.

WRECK SITES

English Heritage has audited all designated wreck sites to identify those most at risk based on their current condition, vulnerability and the way they are being managed. Wrecks are vulnerable to both environmental and human impacts. Risks that contribute to the inclusion on the Register range from unauthorised access to erosion and fishing damage.

The monitoring process ensures that the significance of the site is identified and maintained.

In spite of the inherent difficulties in caring for this type of site, careful management must be maintained.

Wrecks are removed from the Register once an appropriate management and monitoring regime is operational.

CONSERVATION AREAS

English Heritage has asked every local authority in England to complete (and update as appropriate) a survey of its conservation areas, highlighting current condition, threats and trends, identifying those that are deteriorating, or are in very bad or poor condition and are not expected to change significantly in the next three years, as being defined as at risk.

The methodology for assessing conservation areas at risk has been refined since the first survey in 2008/2009. The information collated provides a detailed assessment of each conservation area and an overall category for condition, vulnerability and trend is included for each conservation area on this Register. Conservation areas identified as at risk in 2009, but not reassessed since using the revised methodology, are included on the Register but with limited information.

Conservation areas are removed from the Register once plans have been put in place to address the issues that led to the conservation area being at risk, and once positive progress is being made.

Reducing the risks

English Heritage is committed to securing a year-on-year reduction in the number of heritage sites at risk as part of our National Heritage Protection Plan (2011-2015). We have set ourselves a target to remove 25% of entries (1,137) published on the 2010 Register by 2015. Whilst this is a challenge given the number of entries on the Register and the different kinds of risk they face, good progress is being made.

To help address this challenge we have created dedicated Heritage at Risk teams in each local office. We have published our National Heritage at Risk Strategy which is supported by nine local strategies. Key objectives of the strategy are to understand what factors lead to heritage sites becoming at risk, what most influences their removal from the Register, and to achieve this through partnership, stimulating economic regeneration and growth, and maximising the benefit of our expertise and resources.

Whilst each type of heritage asset and individual site will require its own approach and solution, there are some general approaches that are relevant to all at risk assets. Resolving cases requires working in close partnership with owners, local planning authorities and other relevant organisations and partners. The provision of clear advice and understanding are essential.

Maintenance and where appropriate, occupation are key to preventing heritage assets becoming at risk, whilst maintenance of those already at risk will prevent them from decaying further. Without maintenance, the cost of repair and consolidation escalates, the challenge for owners and occupiers increases, and the scope for affordable solutions declines.

English Heritage provides a wide range of published guidance on reducing the risks, including on new uses for heritage assets, finding partners and funding, and on enforcing urgent works and repairs, on our website: **www.english-heritage.org.uk** or the Historic Environment Local Management (HELM) website: **www.helm.org.uk**

Historic Environment Records, and local heritage at risk registers maintained by local authorities, are repositories of information on local historic assets. They underpin the work of local authority historic environment services, the inclusion of information about condition can help improve the protection, conservation and management of heritage assets.

BUILDINGS AND STRUCTURES

English Heritage's role in securing the future of buildings and structures that are on the Register is primarily to provide practical advice, guidance and resources to local authorities, owners and developers.

Our local Heritage at Risk teams can help with analysis of the issues, investigating the feasibility of options and brokering solutions. We can advise on sources of grant aid and, where possible and appropriate, the provision of English Heritage's own grants. Our national advisers and specialists in structural engineering, quantity surveying, development economics and law provide support for local teams on particularly difficult cases. We work closely with grant providers, notably the Heritage Lottery Fund and Natural England as these are essential in helping secure the future of buildings or structures on the Register. In very exceptional cases, English Heritage may acquire and repair a particularly important building or structure, where it is clear that this is the only way of securing its long-term future. More information on funding can be found on the HELM website and at www.english-heritage.org.uk/professional/funding

Local authorities have a primary role in protecting the historic environment. The creation of a local heritage at risk register is the first step in tackling neglected buildings. A local register, often compiled with the help of voluntary groups can identify the scale of the problem, promote monitoring and help prioritise resources and action. A range of enforcement powers are available for local authorities to tackle listed buildings at risk but declining resources in local authorities means that these powers are often under-used. In a bid to help, English Heritage now has a legal adviser dedicated to heritage at risk. We can also provide grant aid to underwrite some of the costs involved in serving Urgent Works Notices and Repairs Notices on historic buildings and we hope that this, together with our published guidance (Stopping the Rot) will encourage local authorities to take action to save historic buildings.

Building preservation trusts (BPTs) offer a tried and tested way of saving many buildings at risk. In 2012 English Heritage joined forces with the Architectural Heritage Fund to employ four Heritage at Risk Officers to help not-for-profit organisations take forward building at risk projects. We also provide support for an Industrial Heritage Support Officer based at Ironbridge to work with similar groups running industrial sites. These officers aim to provide a supportive network offering guidance on the establishment of new BPTs, access to funding, training, information and links to associated groups. Case studies and our guidance on the transfer of heritage assets to community and voluntary organisations can be found at www.helm.org.uk/guidance-library/pillarsof-the-community-the-transfer-of-local-authorityheritage-assets

PLACES OF WORSHIP

Regular maintenance helps to keep all buildings in good condition but those suffering major problems need repairs to minimise the risks to both the structure and the contents. Keeping drains and gutters clear so that water is taken away from the building efficiently is the most important thing congregations can do as it stops small problems developing into unnecessary crises. The overflowing gutter soon soaks the wall beneath, rots the roof timbers behind it and makes the whole building vulnerable.

In some areas congregations group together to engage reputable contractors at competitive rates to clear gutters and rainwater goods. Such co-operation enables them to get good quality work carried out at reasonable prices by firms that understand historic buildings. The Maintenance Co-operatives project run by the Society for the Protection of Ancient Buildings will further help to connect, inform and empower those people who look after places of worship.

This year the Heritage Lottery Fund has started funding the new Grants for Places of Worship scheme, the main focus of which is fabric repairs but now also includes small changes to enhance community use of the building. English Heritage's architects and surveyors, based in our local Heritage at Risk teams, provide technical advice to the Heritage Lottery Fund on fabric repairs to ensure appropriate conservation standards are met.

The Government's Listed Places of Worship scheme, enabling the reclaiming of VAT on eligible repairs, maintenance and authorised alterations, is available to all listed places of worship, whether they have obtained grants or are funding work themselves. Local and national charities also offer grants.

English Heritage supports congregations wanting to keep their places of worship in use and recognises the need for appropriate new facilities such as kitchens and toilets that are sensitive to the building's special character. *New Work in Historic Places of Worship* (published 2012) helps congregations understand how changes can be achieved.

A network of support officers, employed locally but partfunded by English Heritage, offer advice and encouragement to congregations. Projects to effect repairs, develop necessary new facilities, provide community facilities, and welcome visitors are all transforming buildings that were once thought to be unfit for purpose.

ARCHAEOLOGY

The continuing success in reducing the number of archaeological sites on the Register, even in difficult economic times, demonstrates the value which owners and land managers place upon the monuments in their care, and more and more are addressing their long-term management on a regular basis. Many scheduled monuments are now on land subject to an agreement under Natural England's Environmental Stewardship schemes, administered on behalf of Defra. Continuing partnership with Defra and Natural England has resulted in much more effective information sharing which we use in analysing, updating and publishing so that resources – whether Environmental Stewardship or English Heritage can be more closely targeted where they will have the greatest impact. We have agreed a joint target with Natural England to specifically reduce the number of scheduled monuments on the 2010 Register by 25% by 2015. We also continue to work closely with the Heritage Lottery Fund to help identify those important monuments deserving of grant aid for major stabilisation or repair work.

Nationally, damage from arable cultivation is still the greatest risk factor to archaeological entries on the Register. To help address this, the Conservation of Scheduled Monuments in Cultivation (COSMIC) project, a national survey which looks at ways in which further damage can be avoided whilst enabling cultivation to continue wherever possible will begin reporting in the autumn. Some causes of risk are neither so obvious nor dramatic in their effects however. Analysis of entries on the Register shows that unmanaged woodland, tree, scrub and bracken growth is one of the most widespread causes of long-term damage to both urban and rural archaeological sites, even if the effects are not as visible or as immediately destructive as other processes. In most cases simple, low cost but regular maintenance is the key, the delivery of which will always be reliant upon the help and goodwill of landowners.

PARKS AND GARDENS

Although a statutory list, the Register of Historic Parks and Gardens of Special Historic Interest in itself brings no additional statutory powers, it instead works through the development control system to provide a valuable tool for the protection of the sites it includes. The Government's National Planning Policy Framework (NPPF) stresses the desirability of sustaining and enhancing the significance of all heritage assets and finding viable uses consistent with their conservation. The NPPF states that great weight must be given to the conservation of sites included on the Register of Historic Parks and Gardens of Special Historic Interest and that substantial harm or loss of such features can only be justified in exceptional cases.

Most historic parks and gardens are either privately owned or in trust. In addition, local authorities are responsible for nearly all the public parks and cemeteries in our towns and cities. Registered parks and gardens are typically large, complex heritage assets, many in multiple ownership, and it can take many years to identify and implement solutions to reduce the risks to parks and gardens. To help reduce the risks, English Heritage encourages and works with owners to develop conservation management strategies. Our landscape architects can help tailor conservation management plans and funding packages for individual landscape features or whole sites. We work with partners, such as Natural England and the Heritage Lottery Fund, to help source funding to secure sustainable futures for parks and gardens at risk.

Further information and conservation guidance for parks, gardens and designed landscapes is available at: www.english-heritage.org.uk/professional/advice/ advice-by-topic/parks-and-gardens

BATTLEFIELDS

As with registered parks and gardens, the *Register of Historic Battlefields* brings no additional statutory controls to registered battlefields, but the *National Planning Policy Framework* makes it clear that registered battlefields are of equal significance to scheduled monuments, buildings listed grade I and II*, grade I and II* registered parks and gardens and protected wreck sites. Therefore, the positive conservation and management of registered battlefields is a core element of current heritage legislation.

English Heritage continues to work with owners to develop management plans for registered battlefields and, in appropriate cases, contribute towards the cost of management plans. We work to develop positive landscape strategies with owners and partners such as Defra. In some circumstances, we may encourage the conversion from arable to pasture of especially sensitive locations to protect battlefield archaeology from the effects of ploughing and as part of a wider drive to prevent unauthorised or damaging metal-detecting.

English Heritage also continues to encourage greater access to battlefields and improve their amenity value and visitors' appreciation of the impact these historic events had on our development as a nation.

Local authorities can also invite comments from the Battlefields Trust on planning applications affecting the setting of registered sites.

WRECK SITES

At the strategic level, the major sources of risk to designated wreck sites have been identified. In terms of high-priority sites, practical requirements have also been implemented through conservation management plans.

Risks to protected wreck sites can often be reduced through education, provision of marker buoys, or planning policies that take full account of their national importance. However, some sites require significant resources to stabilise their condition or to carry out detailed archaeological assessments of their conservation requirements. Although English Heritage has statutory power to allocate funds to promote the preservation and maintenance of protected wreck sites, its financial resources can solve only a small proportion of the problems.

In spite of the inherent difficulties with caring for this type of site, careful management must be maintained if we are to avoid the loss of wreck sites. It is therefore close co-operation between the owners of protected wreck sites (where known), authorised divers and all organisations charged with care for the marine and coastal environment, that will make the real difference to their long-term survival.

Practical advice on the management of historic wreck sites, whether at the coast-edge or under water, is available from English Heritage (maritime@englishheritage.org.uk) and from **www.helm.org.uk**

CONSERVATION AREAS

The risks to conservation areas are difficult to address as they cover large areas of land: they include the spaces between buildings and trees as well as buildings and structures and therefore involve many different owners and methods of management. Looking after conservation areas is a responsibility shared by those of us who own homes and businesses within them as well as those of us whose job it is to manage the spaces between the buildings or make decisions about their future.

The Conservation Areas Survey, completed by local authorities, provides us with an understanding of what is particularly affecting the character and appearance of conservation areas: what is working well or what is putting them at risk. Strong planning policies, guidance and a clear management strategy for individual conservation areas, backed up by effective enforcement, are all critical in managing change in these areas. This is, however, extremely difficult at a time when local authorities across the country are reducing their staff numbers. Armed with the information provided by conservation area surveys, we, local authorities and other partners will have the evidence to direct resources much more accurately towards those conservation areas at greatest risk.

There are opportunities for members of the local community to get involved as well, either individually or through groups. Some local groups have helped to prepare character Appraisals and Management Plans for conservation areas whilst others have carried out their own assessments to identify management issues. Further information on how you can get involved is available at: www.english-heritage.org.uk/caring/ get-involved/improving-your-neighbourhood/

Publications and guidance

English Heritage has produced the following publications relating to heritage at risk, including:

Buildings at Risk: a New Strategy (1998)

Caring for Places of Worship 2010 (2010) - a report on the condition of England's listed places of worship and the needs of the congregations

Heritage at Risk 2010 - report (2010)

Heritage at Risk: Conservation Areas (2009)

Heritage at Risk 2013 – national summary leaflet and regional summary leaflets for: East Midlands, East of England, London, North East, North West, South East, South West, West Midlands, and Yorkshire

Heritage at Risk Register 2013 – detailed listings for: East Midlands, East of England, London, North East, North West, South East, South West, West Midlands, and Yorkshire can be downloaded from our website or viewed on an interactive database: www.english-heritage.org.uk/risk

Monuments at Risk (2008) – summary of scheduled monuments at risk for: East Midlands, East of England, London, North East, North West, South East, South West, West Midlands, and Yorkshire

The Monuments at Risk initiative 2003-08 (2010)

Protected Wreck Sites at Risk: A Risk Management Handbook (2007)

Saving London: 20 Years of Heritage at Risk in the Capital (2010)

Stopping the Rot: A Guide to Enforcement Action to Save Historic Buildings (2011)

Vacant Historic Buildings: An Owner's Guide to Temporary Uses, Maintenance and Mothballing (2011)

HERITAGE AT RISK ON THE WEB

To find out more about the Heritage at Risk programme visit **www.english-heritage.org.uk/risk** where you will find an interactive database providing detailed information on all heritage sites at risk nationally.

Details of all nationally designated historic places in England are available in one place on the National Heritage List for England online database: http://list.english-heritage.org.uk For further information about the different classes of designated heritage assets, including listed buildings, scheduled monuments, registered parks and gardens, registered battlefields and protected wreck sites visit the Heritage Protection section of our website www.english-heritage.org.uk/heritageprotection

CONSERVATION POLICIES AND GUIDANCE

The following publications are among the numerous guidance documents available on our website: www.english-heritage.org.uk/publications or www.english-heritage.org.uk/helm

Caring for Historic Graveyard and Cemetery Monuments (2011)

Caring for Our Shipwreck Heritage: Guidelines on the First Aid Treatment and Conservation Management of Finds Recovered from Designated Wreck Sites Resulting from Licensed Investigations (2012)

Caring for Places of Worship (2010) – a practical booklet for everyone involved in caring for England's listed places of worship

Constructive Conservation in Practice (2008)

Constructive Conservation: Sustainable Growth for History Places (2013)

Conservation Principles, Policies and Guidance for the Sustainable Management of the Historic Environment (2008)

Creativity and Care: New Works in English Cathedrals (2009)

The Disposal of Historic Buildings: Guidance Note for Government Departments and Non-Departmental Public Bodies (2010)

Enabling Development and the Conservation of Significant Places (2008)

Farming the Historic Landscape: Caring for Archaeological sites on Arable Land (2004)

Farming the Historic Landscape: Caring for Archaeological Sites in Grassland (2004)

Guidance Notes and Application Forms for Grants to Local Authorities:

- Grants to Local Authorities to Underwrite Urgent Works Notices (1998)
- Acquisition Grants to Local Authorities to Underwrite Repairs Notices (1998)
- Grants for Historic Buildings, Monuments and Designed Landscapes (2004)

Heritage at Risk: Conservation Areas (2009) – guidance for local authorities on conservation area management

Heritage Crime Prevention: A guide for Owners, Tenants and managers of Heritage Assets (2013)

Heritage Crime Risk: Quick Assessment Tool (2013)

Heritage Works: the use of Historic Buildings in Regeneration (2013)

Managing Local Authority Heritage Assets: Some Guiding Principles for Decision Makers (2003)

New Uses for Former Places of Worship (2010)

New Work in Historic Places of Worship (2012)

Options for the Disposal of Redundant Churches and Other Places of Worship (2010)

Paradise Preserved: An Introduction to the Assessment, Evaluation, Conservation and Management of Historic Cemeteries (2002)

Pillars of the Community: the Transfer of Local Heritage Assets (2011)

Scheduled Monument Consent: a Guide for Owners and Occupiers (2009)

Shared Interest: Celebrating Investment in the Historic Environment (2006)

Theft of Metal from Church Buildings (2011)

Understanding Place: Conservation Area Designation, Appraisal and Management (2011)

Valuing Places: Good Practice in Conservation Areas (2011)

If you would like further information about any of these publications, please contact:

English Heritage Customer Services Department PO Box 569, Swindon SN2 2YP Telephone: 0870 333 1181 Fax: 01793 414926 Email: customers@english-heritage.org.uk

Key to the entries

This Register includes the following risk assessment types:

- Buildings and structures
 - grade I and II* listed buildings and structural scheduled monuments
- Places of worship
- grade I, II* and II listed buildings
- Archaeology
 - scheduled monuments earthworks and buried archaeology
- Parks and gardens
- Battlefields
- Conservation areas

ORDER

Entries are grouped and ordered alphabetically, first by County[†] (dark grey bands) or Unitary Authority (light grey bands), and then by Local Planning Authority (National Park/Unitary Authority/District or Borough). A blank band denotes the end of a county and the beginning of a unitary authority.

Sites that straddle more than one local planning authority are included under the lead authority.

[†]The metropolitan counties of South Yorkshire and West Yorkshire are used to group the entries. North Yorkshire is the only two tier planning authority in the region.

Note: since January 2013 the East Midlands team has absorbed responsibility for heritage at risk in North Lincolnshire (UA) and North East Lincolnshire (UA) alongside other planning advisory work. Entries are included on the Yorkshire Register in order to maintain consistency of statistical trends.

Within each planning authority, entries are grouped by risk assessment type in the following order:

- Buildings and structures
- Places of worship
- Archaeology
- Parks and gardens
- Battlefields
- Conservation areas

Within each risk assessment type, entries are ordered alphabetically by parish, locality and street/site name (except for conservation areas which are ordered by site name only).

DESIGNATION

The principal designation is noted for each entry and includes:

- Listed Building (LB) grade I or II*
- Listed Place of Worship grade I, II* or II
- Scheduled Monument (SM)
- Registered Park and Garden (RPG) grade I, II* or II
- Registered Battlefield
- Conservation Area (CA)

Other designations that apply to the designated site, including location within a World Heritage Site (WHS), are also noted.

If an entry is dual designated (both listed and scheduled), 'and' rather than a comma is used (eg 'Scheduled Monument and Listed Building grade I'). If a scheduled monument entry is dual designated with a number of listed buildings, each is separated by a semicolon.

The National Heritage List Entry Number is included for all entries (except conservation areas). If a site is dual designated, all relevant List Entry Numbers are included.

CONDITION

For buildings (including places of worship) at risk, condition is graded as: 'very bad', 'poor', 'fair' and 'good'.

For sites that cover areas (scheduled monuments (archaeology assessments), parks and gardens and battlefields) one overall condition category is recorded. The category may relate only to the part of the site or monument that is at risk and not the whole site:

- extensive significant problems
- generally unsatisfactory with major localised problems
- generally satisfactory but with significant localised problems
- generally satisfactory but with minor localised problems
- optimal
- unknown (is noted for a number of scheduled monuments that are below-ground and where their condition cannot be established).

For conservation areas, condition is categorised as: 'very bad', 'poor', 'fair' and 'optimal'.

If a site has suffered from heritage crime it is noted in the summary. Heritage crime is defined as any offence which harms the heritage asset or its setting and includes arson, graffiti, lead theft and vandalism.

OCCUPANCY / USE

For buildings (excluding places of worship) that can be occupied or have a use, the main vulnerability is vacancy, or under-use. Occupancy (or use) is noted as follows:

- vacant
- part occupied
- occupied
- unknown
- not applicable

VULNERABILITY

Principal vulnerability is noted for archaeology assessments and may relate only to the part of the site that is at risk, and include:

- animal burrowing
- arable ploughing
- coastal erosion
- collapse
- deterioration in need of management
- scrub/tree growth
- visitor erosion.

For parks and gardens, battlefields and conservation areas, vulnerability is noted as high, medium or low.

PRIORITY CATEGORY

Priority for action is assessed on a scale of A to F, where 'A' is the highest priority for a site which is deteriorating rapidly with no solution to secure its future, and 'F' is the lowest priority.

For **buildings and structures and places of worship** the following priority categories are used as an indication of trend and as a means of prioritising action:

- A Immediate risk of further rapid deterioration or loss of fabric; no solution agreed.
- **B** Immediate risk of further rapid deterioration or loss of fabric; solution agreed but not yet implemented.
- C Slow decay; no solution agreed.
- D Slow decay; solution agreed but not yet implemented.
- **E** Under repair or in fair to good repair, but no user identified; or under threat of vacancy with no obvious new user (applicable only to buildings capable of beneficial use).
- F Repair scheme in progress and (where applicable) end use or user identified; functionally redundant buildings with new use agreed but not yet implemented.

2012 priority categories are given in brackets, otherwise 'New entry' is noted.

For **battlefields** the following priority categories are used as a means of prioritising action:

- A No action/strategy identified or agreed (where trend is declining or unknown)
- **B** Action/strategy agreed but not yet implemented (where trend is declining or unknown)
- C No action/strategy identified or agreed (where trend is stable or improving)
- D Action/strategy agreed but not yet implemented (where trend is stable or improving)
- **E** Monitoring as appropriate (any trend)
- F Action implemented/strategy underway/ scheme in progress (any trend)

TREND

Trend for archaeology entries, parks and gardens and battlefields may relate only to the part of the site that is at risk and is categorised as:

- declining
- stable
- improving
- unknown

For conservation areas trend is categorised as:

- deteriorating
- deteriorating significantly
- no significant change
- improving
- improving significantly
- unknown

OWNERSHIP

A principal ownership category is given for each entry, and if sites are in divided ownership, a 'multiple' ownership category is noted.

CONTACT

This is the local Heritage at Risk Principal who acts as a first point of contact for the case, and to whom enquiries should be addressed.

For conservation areas, the contact is the conservation/planning officer at the relevant local planning authority (indicated by 'LPA').

We are not in any sense agents for the owners of the sites included, but we will endeavour to put people in touch with them where appropriate.

- CA Conservation Area
- EH English Heritage
- HLF Heritage Lottery Fund
- LB Listed Building
- LPA Local Planning Authority
- NP National Park
- RPG Registered Park and Garden
- SM Scheduled Monument
- UA Unitary Authority

Entries on the Register by local planning authority

Local Planning Authority	Building and structure entries	Place of worship entries	Archaeology entries	Park and garden entries	Battlefield entries	Wreck site entries	Conservation area entries
CUMBRIA							
Yorkshire Dales (NP)	I	0	0	0	0	0	
EAST RIDING OF YORKS	SHIRE (UA)						
East Riding of Yorkshire (UA)	8	6	166	2	I	0	2
KINGSTON UPON HUL	L, CITY OF (UA	A)					
Kingston upon Hull, City of (UA)	0	2	0	0	0	0	2
NORTH EAST LINCOLN	ISHIRE (UA)	<u> </u>			<u></u>		
North East Lincolnshire (UA)	2	0	2	0	0	0	7
NORTH LINCOLNSHIRE	(UA)						
North Lincolnshire (UA)	2	2	3	0	0	0	2
NORTH YORKSHIRE							
Craven	1	2	0	0	0	0	0
Hambleton	5	0	18	0	0	0	0
Harrogate	9	0	4	3	I	0	0
North York Moors (NP)	5	0	93	0	0	0	0
Richmondshire	6	0	13	0	0	0	0
Ryedale	11		120	2	0	0	0
Scarborough	0	2	22	I	0	0	I
Selby	4	2	22	0	0	0	0
Yorkshire Dales (NP)	4	I	9	0	0	0	I
SOUTH YORKSHIRE							
Barnsley	4	3	8	0	0	0	
Doncaster	2	5	15	0	0	0	6
Peak District (NP)	0	0	3	0	0	0	0
Rotherham	5	3	12	0	0	0	4
Sheffield	5	3	6	2	0	0	3
WEST YORKSHIRE							
Bradford	5	7	10	I	0	0	11
Bradford / Kirklees / Leeds†	0	0	0	0	I	0	0
Calderdale	9	4	5	0	0	0	3
Kirklees	7	14	4	0	0	0	4
Leeds	11	6	8	2	0	0	5
Peak District (NP)	0	0	0	0	0	0	0
Wakefield	5	7	6	0	0	0	0
Wakefield / Barnsley / Kirklees [†]	0	0	0		0	0	0
YORK (UA)				·			
York (UA)	0		0	0	0	0	2
TOTAL	111	71	569	14	3	0	55

⁺Sites that cross local planning authority boundaries

HERITAGE AT RISK 2013 / YORKSHIRE / YORKSHIRE DALES (NP) / EAST RIDING OF YORKSHIRE (UA)

CUMBRIA

YORKSHIRE DALES (NP)

EL.	SITE NAME:	High Hall Farmhouse including cartshed, Dent, South Lakeland	C17 farmhouse once owned by Richard Trotter who led the Dent "statesmen" to purchase the manor of Dent from
	DESIGNATION:	Listed Building grade II*	the crown in 1670. Partially derelict and collapsing.
	CONDITION:	Very bad	
A U	OCCUPANCY:	Part occupied/part in use	
	PRIORITY CATEGORY:	A (A)	
	OWNER TYPE:	Private	
English Heritage	LIST ENTRY NUMBER:	1383893	Contact: Tammy Whitaker 01904 601880

SITE NAME:	Farfield Mill (Sedbergh), Sedbergh, South Lakeland		
DESIGNATION:	Conservation Area, 2 LBs	NEW ENTRY?:	No
CONDITION:	Very bad	TREND:	Deteriorating
VULNERABILITY:	Low	CONTACT:	Robert White (LPA) 01969 652360

EAST RIDING OF YORKSHIRE (UA)

	SITE NAME:	Flamborough Castle, Tower Street, Flamborough	Mid C14 castle comprised of earthworks and upstanding remains within a pasture field in the centre of the village.
	DESIGNATION:	Scheduled Monument and Listed Building grade II, LB grade II, CA	The upstanding elements consist of an unconsolidated former undercroft which is made of decaying chalk blocks.
	CONDITION:	Poor	
	OCCUPANCY:	N/A	
	PRIORITY CATEGORY:	C (C)	
	OWNER TYPE:	Private	
© English Heritage Archive	LIST ENTRY NUMBER:	1014896 and 1083401	Contact: Tammy Whitaker 01904 601880

	SITE NAME:	Elmswell Old Hall, Elmswell Lane, Garton	House, 1634 with later alterations. Once the home of Henry Best, important C17 agricultural diarist. Isolated and
	DESIGNATION:	Listed Building grade II*	abandoned. Urgent works have been carried out but these have not arrested decay. The whole building is roofless. An
	CONDITION:	Very bad	application to restore the house to a dwelling was made by the Spitalfield Trust.
	OCCUPANCY:	Vacant/not in use	
	PRIORITY CATEGORY:	A (A)	
	OWNER TYPE:	Private	
nglish Heritage	LIST ENTRY NUMBER:	1083792	Contact: Tammy Whitaker 01904 601880

© Eng

© English Heritage



	SITE NAME:	Gates, gate piers, flanking walls and abutments, Londesborough	Gateway, 1660-70, probably by Robert Hooke, forming the principal entrance to Londesborough Park. The caps c			
	DESIGNATION:	Listed Building grade I, RPG grade II*, CA	the gate piers are deteriorating and trees are growing from the joints. The ball finials have fallen.			
	CONDITION:	Poor				
	OCCUPANCY:	N/A				
	PRIORITY CATEGORY:	C (C)				
	OWNER TYPE:	Private				
	LIST ENTRY NUMBER:	1310607	Contact: Tammy Whitaker 01904 601880			

PRIORITY CATEGORIES

- Immediate risk of further rapid deterioration or loss of fabric; no А
- Immediate risk of further rapid deterioration or loss of fabric; solution agreed but not yet В implemented.
- C Slow decay; no solution agreed.

 D Slow decay; solution agreed but F not yet implemented.
 E Under repair or in fair to good repair, but no user identified; or under threat of vacancy with no obvious new user (applicable only to buildings capable of beneficial use) use).

Repair scheme in progress and (where applicable) end use or user identified; functionally redundant buildings with new use agreed but not yet implemented.

NOTE Last year's priority category is shown in brackets, otherwise 'New entry' is noted.

ABBREVIATIONS

- CA LB LPA NP RPG SM
- Conservation Area Listed Building Local Planning Authority National Park Registered Park and Garden Scheduled Monument
- UA Unitary Authority WHS World Heritage Site



© English Heritage

-	SITE NAME:	Paull Holme Tower, Thorngumbald Road, Paull	Mid C15 three storey brick tower house in a scheduled moated site, originally part of a larger manorial complex. A		
DESIGNATION:		Scheduled Monument and Listed Building grade I	unique survival for this region. Restored and re-roofed in 1871; roofless since the early C20 and suffering from long term neglect. An options appraisal has been carried out.		
	CONDITION:	Very bad			
	OCCUPANCY:	Vacant/not in use			
PRIORITY CATEGORY:		B (A)			
1	OWNER TYPE:	Private			
	LIST ENTRY NUMBER:	1007875 and 1366242	Contact: Tammy Whitaker 01904 601880		

© English Heritage Archive	SITE NAME:	Adlingfleet Medieval Rectory, Church Lane, Adlingfleet, Twin Rivers	Part of a CI3 dwelling of the wealthy rector and King's councillor, John le Franceys. Re-used as farm buildings in the CI8. A unique survival of a stone-built medieval
	DESIGNATION:	Scheduled Monument and Listed Building grade II*, CA	dwelling in this area. English Heritage and Leader Grant offered.
	CONDITION:	Very bad	
	OCCUPANCY:	Vacant/not in use	
	PRIORITY CATEGORY:	B (A)	
	OWNER TYPE:	Private	
	LIST ENTRY NUMBER:	1016933 and 1346748	Contact: Tammy Whitaker 01904 601880

Anna	SITE NAME:	Outbuildings to Watton Abbey, Church Lane, Watton	Gilbertine priory buildings, now outbuildings. C16 with later additions and alterations. The structure is derelict and
A B.WITT	DESIGNATION:	Scheduled Monument and Listed Building grade II*, LB grade I	ruinous. A feasibility study has been carried out and funding identified for repair, including possible re-roofing.
N. L. C. K.	CONDITION:	Very bad	
and the second	OCCUPANCY:	Vacant/not in use	
and the second second	PRIORITY CATEGORY:	D (C)	
	OWNER TYPE:	Private	
© English Heritage Archive	LIST ENTRY NUMBER:	1007751 and 1083773	Contact: Tammy Whitaker 01904 601880

© English Heritage	SITE NAME:	Haltemprice Priory Farmhouse, Abbey Lane, Willerby	Fragmentary remains of a farmhouse dating largely from the C17-C19, incorporating sections of re-used medieval and
	DESIGNATION:	Scheduled Monument and Listed Building grade II*	C16 fabric. In a very advanced state of decay. Proposals for repair and residential re-use are in preparation.
	CONDITION:	Very bad	
	OCCUPANCY:	Vacant/not in use	
	PRIORITY CATEGORY:	B (A)	
	OWNER TYPE:	Private	
	LIST ENTRY NUMBER:	1019825 and 1103364	Contact: Tammy Whitaker 01904 601880

h Heritage	SITE NAME:	Wressle Castle, Breighton Road, Wressle	Very impressive and important surviving range of a major late C14 castle built for the Percy family and occupied by
	DESIGNATION:	Scheduled Monument and Listed Building grade I, 2 LBs	them during the period when they were at the height of their power as the leading family in northern England. Repaired and consolidated as a roofless ruin in the C19;
	CONDITION:	Poor	some repairs in 1970-80s. Grant offered and accepted for repair and survey work has commenced.
	OCCUPANCY:	Vacant/not in use	repair and survey work has commenced.
	PRIORITY CATEGORY:	F (A)	
	OWNER TYPE:	Other not for profit group	
	LIST ENTRY NUMBER:	1005210 and 1083170	Contact: Tammy Whitaker 01904 601880

PRIORITY CATEGORIES

© English

- Immediate risk of further rapid deterioration or loss of fabric; no А
- Immediate risk of further rapid deterioration or loss of fabric; solution agreed but not yet В implemented.
- C Slow decay; no solution agreed.
- D Slow decay; solution agreed but F not yet implemented.
 E Under repair or in fair to good repair, but no user lidentified; or under threat of vacancy with no obvious new user (applicable only to buildings capable of beneficial use) use).
 - Repair scheme in progress and (where applicable) end use or user identified; functionally redundant buildings with new use agreed but not yet implemented.
- NOTE Last year's priority category is shown in brackets, otherwise 'New entry' is noted.

- CA Conservation Area LB Listed Building LPA Local Planning Authon NP National Park RPG Registered Park and 0 SM Scheduled Monumen UA Unitary Authority WHS World Heritage Site
 - Conservation Area Listed Building Local Planning Authority National Park Registered Park and Garden Scheduled Monument

A LA LA	SITE NAME:	Church of St Andrew, Main Street, Bainton	Fine medieval church, C12-C14, restored by Fowler of Louth. Roof and stonework in poor repair, structural
	DESIGNATION:	Listed Place of Worship grade I, CA	movement in east wall. Grant offered in December 2011 under Repair Grants for Places of Worship for repair and work is underway.
	CONDITION:	Poor	
	PRIORITY CATEGORY:	F (D)	
	OWNER TYPE:	Religious organisation	
	LIST ENTRY NUMBER:	1083830	Contact: Tammy Whitaker 01904 601880
sh Heritage			

	SITE NAME:	Church of St Mary, Driffield	Cl2 church with Cl5 west tower, restored by Temple	
	DESIGNATION:	Listed Place of Worship grade II*	Moore in 1889. Tower roof and stonework in poor condition, some structural movement, glazing and drainage	
	CONDITION:	Poor	issues. Grant offered in December 2012 under Repair Grants for Places of Worship.	
	PRIORITY CATEGORY:	D (New entry)		
	OWNER TYPE:	Religious organisation		
	LIST ENTRY NUMBER:	1083376	Contact: Tammy Whitaker 01904 601880	

© English Heritage

© English

5

	SITE NAME:	Church of St Martin, Fangfoss	Church with C12 origins, partially rebuilt in 1849-50 by Chantrell. Masonry and drainage in poor condition,
	DESIGNATION:	Listed Place of Worship grade II*	localised issues with roofs, glazing and internal finishes.
	CONDITION:	Poor	Grant offered in December 2012 under Repair Grants for Places of Worship.
	PRIORITY CATEGORY:	D (New entry)	
	OWNER TYPE:	Religious organisation	
	LIST ENTRY NUMBER:	1083833	Contact: Tammy Whitaker 01904 601880
A STATE OF A			

© English Heritage

	SITE NAME:	Church of St Augustine, Church Lane, Hedon	Magnificent medieval church, C13-C15. The noble central tower dominates the town. A programme of repairs over			
	DESIGNATION:	Listed Place of Worship grade I, CA	the years has addressed many issues, but parts of the building are still in poor repair, including the north transe and nave aisles.			
	CONDITION:	Poor				
	PRIORITY CATEGORY:	C (New entry)				
	OWNER TYPE:	Religious organisation				
	LIST ENTRY NUMBER:	1346568	Contact: Tammy Whitaker 01904 601880			

© English Heritage



100	SITE NAME:	Church of St Mary, Church Lane, Watton	C16 church, largely brick. The roofs have recently bee recovered and the parapets repaired. Grant offered in
No.	DESIGNATION:	Listed Place of Worship grade I	December 2011 under Repair Grants for Places of Worship and repairs underway to the windows and
	CONDITION:	Poor	brickwork.
11.12	PRIORITY CATEGORY:	F (F)	
	OWNER TYPE:	Religious organisation	
	LIST ENTRY NUMBER:	1083772	Contact: Tammy Whitaker 01904 601880

© English Heritage

PRIORITY CATEGORIES

Immediate risk of further rapid deterioration or loss of fabric; no А

- Immediate risk of further rapid deterioration or loss of fabric; solution agreed but not yet В implemented.
- C Slow decay; no solution agreed.
- D Slow decay; solution agreed but F not yet implemented.
 E Under repair or in fair to good repair, but no user lacentified; or under threat of vacancy with no obvious new user (applicable only to buildings capable of beneficial use) use).

Repair scheme in progress and (where applicable) end use or user identified; functionally redundant buildings with new use agreed but not yet implemented.

NOTE Last year's priority category is shown in brackets, otherwise 'New entry' is noted.

- CA Conservation Area LB Listed Building LPA Local Planning Authon NP National Park RPG Registered Park and 0 SM Scheduled Monumen UA Unitary Authority WHS World Heritage Site

 - Conservation Area Listed Building Local Planning Authority National Park Registered Park and Garden Scheduled Monument



© English Heritage

SITE NAME:	Bewick Hall moated site, Aldbrough			
DESIGNATION:	Scheduled Monument	LIST ENTRY NUMBER:	1007848	
CONDITION:	Generally satisfactory but with significant localised problems	TREND:	Declining	
PRINCIPAL VULNERABILITY:	Scrub/tree growth	NEW ENTRY?:	No	
OWNER TYPE:	Private	CONTACT:	Tammy Whitaker 01904 601880	
site name:	Rectilinear enclosures, Barmby Moor			
DESIGNATION:	Scheduled Monument	LIST ENTRY NUMBER:	1005209	
CONDITION:	Extensive significant problems	TREND:	Declining	
PRINCIPAL VULNERABILITY:	Arable ploughing	NEW ENTRY?:	No	
OWNER TYPE:	Private	CONTACT:	Tammy Whitaker 01904 601880	
SITE NAME:	Four round barrows 780m north east of Littlewood Lodge, Bishop Burton			
DESIGNATION:	Scheduled Monument	LIST ENTRY NUMBER:	1007563	
CONDITION:	Extensive significant problems	TREND:	Declining	
PRINCIPAL VULNERABILITY:	Arable ploughing	NEW ENTRY?:	No	
OWNER TYPE:	Private	CONTACT:	Tammy Whitaker 01904 601880	
SITE NAME:	Round barrow 900m north east of Littlewood Lodge, Bishop Burton			
DESIGNATION:	Scheduled Monument	LIST ENTRY NUMBER:	1007440	
CONDITION:	Extensive significant problems	TREND:	Declining	
PRINCIPAL VULNERABILITY:	Arable ploughing	NEW ENTRY?:	No	
OWNER TYPE:	Private	CONTACT:	Tammy Whitaker 01904 601880	
SITE NAME:	Round barrow 1000m north east of Littlewood Lo	odge, Bishop Burton		
DESIGNATION:	Scheduled Monument	LIST ENTRY NUMBER:	1007572	
CONDITION:	Extensive significant problems	TREND:	Declining	
PRINCIPAL VULNERABILITY:	Arable ploughing	NEW ENTRY?:	No	
OWNER TYPE:	Private	CONTACT:	Tammy Whitaker 01904 601880	
SITE NAME:	Three round barrows 800m north east of Littlewo	ood Lodge, Bishop B	Burton	
DESIGNATION:	Scheduled Monument	LIST ENTRY NUMBER:	1007573	
CONDITION:	Extensive significant problems	TREND:	Declining	
PRINCIPAL VULNERABILITY:	Arable ploughing	NEW ENTRY?:	No	
OWNER TYPE:	Private	CONTACT:	Tammy Whitaker 01904 601880	

PRIORITY CATEGORIES

Immediate risk of further rapid deterioration or loss of fabric; no А

D

Е

- solution agreed. Immediate risk of further rapid deterioration or loss of fabric; В solution agreed but not yet implemented.
- C Slow decay; no solution agreed.

Slow decay: solution agreed but F not yet implemented. Under repair or in fair to good repair, but no user identified; or under threat of vacancy with no obvious new user (applicable only to buildings capable of beneficial use) use).

Repair scheme in progress and (where applicable) end use or user identified; functionally redundant buildings with new use agreed but not yet implemented.

NOTE Last year's priority category is shown in brackets, otherwise 'New entry' is noted.

- CA
- LB LPA
- Conservation Area Listed Building Local Planning Authority National Park
- NP RPG
- Registered Park and Garden Scheduled Monument SM
- UA Unitary Authority WHS World Heritage Site
- 4

SITE NAME:	Five round barrows 700m north east of Littlewood	l Lodge, Bishop Bur	ton / Newbald			
DESIGNATION:	Scheduled Monument	LIST ENTRY NUMBER:	1007401			
CONDITION:	Extensive significant problems	TREND:	Declining			
PRINCIPAL VULNERABILITY:	Arable ploughing	NEW ENTRY?:	No			
OWNER TYPE:	Private	CONTACT:	Tammy Whitaker 01904 601880			
SITE NAME:	Round barrow 250m south of Callis Wold Farm, Bishop Wilton					
DESIGNATION:	Scheduled Monument	LIST ENTRY NUMBER:	1008366			
CONDITION:	Extensive significant problems	TREND:	Declining			
PRINCIPAL VULNERABILITY:	Arable ploughing	NEW ENTRY?:	No			
OWNER TYPE:	Private	CONTACT:	Tammy Whitaker 01904 601880			
SITE NAME:	Round barrow 300m south west of Callis Wold Fa	rm, Bishop Wilton				
DESIGNATION:	Scheduled Monument	LIST ENTRY NUMBER:	1008368			
CONDITION:	Extensive significant problems	TREND:	Declining			
PRINCIPAL VULNERABILITY:	Arable ploughing	NEW ENTRY?:	No			
OWNER TYPE:	Private	CONTACT:	Tammy Whitaker 01904 601880			
SITE NAME:	Round barrow 400m north east of Wold Farm, Bis	hop Wilton Wold,	Bishop Wilton			
DESIGNATION:	Scheduled Monument	LIST ENTRY NUMBER:	1008344			
CONDITION:	Extensive significant problems	TREND:	Declining			
PRINCIPAL VULNERABILITY:	Arable ploughing	NEW ENTRY?:	No			
OWNER TYPE:	Private	CONTACT:	Tammy Whitaker 01904 601880			
SITE NAME:	Round barrow south east of Cot Nab Farm, Bishop	o Wilton				
DESIGNATION:	Scheduled Monument	LIST ENTRY NUMBER:	1009386			
CONDITION:	Extensive significant problems	TREND:	Declining			
PRINCIPAL VULNERABILITY:	Arable ploughing	NEW ENTRY?:	No			
OWNER TYPE:	Private	CONTACT:	Tammy Whitaker 01904 601880			
SITE NAME:	Site of Archbishop's moated palace and fishponds, I	Hall Garth, Bishop \	Wilton			
DESIGNATION:	Scheduled Monument, part in CA	LIST ENTRY NUMBER:	1009383			
CONDITION:	Generally satisfactory but with significant localised problems	TREND:	Declining			
PRINCIPAL VULNERABILITY:	Drainage/dewatering	NEW ENTRY ?:	No			
		CONTACT:	Tammy Whitaker 01904 601880			
OWNER TYPE:	Private		Romano-British villa at Cockle Pits, near Brantingham, Brantingham			
	Romano-British villa at Cockle Pits, near Brantingha	am, Brantingham				
SITE NAME:		am, Brantingham LIST ENTRY NUMBER:	1014736			
SITE NAME: DESIGNATION:	Romano-British villa at Cockle Pits, near Brantingha	_	1014736 Declining			
SITE NAME: DESIGNATION: CONDITION:	Romano-British villa at Cockle Pits, near Brantingha Scheduled Monument	LIST ENTRY NUMBER:				
SITE NAME: DESIGNATION: CONDITION: PRINCIPAL VULNERABILITY:	Romano-British villa at Cockle Pits, near Brantingha Scheduled Monument Extensive significant problems	LIST ENTRY NUMBER:	Declining			
SITE NAME: DESIGNATION: CONDITION: PRINCIPAL VULNERABILITY: OWNER TYPE:	Romano-British villa at Cockle Pits, near Brantingha Scheduled Monument Extensive significant problems Dumping	LIST ENTRY NUMBER: TREND: NEW ENTRY?: CONTACT:	Declining No			
SITE NAME: DESIGNATION: CONDITION: PRINCIPAL VULNERABILITY: OWNER TYPE: SITE NAME:	Romano-British villa at Cockle Pits, near Brantingha Scheduled Monument Extensive significant problems Dumping Private	LIST ENTRY NUMBER: TREND: NEW ENTRY?: CONTACT:	Declining No			
SITE NAME: DESIGNATION: CONDITION: PRINCIPAL VULNERABILITY: OWNER TYPE: SITE NAME: DESIGNATION:	Romano-British villa at Cockle Pits, near Brantingha Scheduled Monument Extensive significant problems Dumping Private Bowl barrow, 500m south of Buckton Barn, Bridling	LIST ENTRY NUMBER: TREND: NEW ENTRY?: CONTACT:	Declining No Tammy Whitaker 01904 601880			
OWNER TYPE: SITE NAME: DESIGNATION: CONDITION: PRINCIPAL VULNERABILITY: OWNER TYPE: SITE NAME: DESIGNATION: CONDITION: PRINCIPAL VULNERABILITY:	Romano-British villa at Cockle Pits, near Brantingha Scheduled Monument Extensive significant problems Dumping Private Bowl barrow, 500m south of Buckton Barn, Bridlin Scheduled Monument	LIST ENTRY NUMBER: TREND: NEW ENTRY?: CONTACT: gton LIST ENTRY NUMBER:	Declining No Tammy Whitaker 01904 601880			
SITE NAME: DESIGNATION: CONDITION: PRINCIPAL VULNERABILITY: OWNER TYPE: SITE NAME: DESIGNATION: CONDITION:	Romano-British villa at Cockle Pits, near Brantingha Scheduled Monument Extensive significant problems Dumping Private Bowl barrow, 500m south of Buckton Barn, Bridling Scheduled Monument Extensive significant problems	LIST ENTRY NUMBER: TREND: NEW ENTRY?: CONTACT: CONTACT: UIST ENTRY NUMBER: TREND:	Declining No Tammy Whitaker 01904 601880 1013624 Declining			

PRIORITY CATEGORIES

Immediate risk of further rapid deterioration or loss of fabric; no А

B Immediate risk of further rapid deterioration or loss of fabric; solution agreed.
 C Slow decay; no solution agreed.

 D Slow decay; solution agreed but F not yet implemented.
 E Under repair or in fair to good repair, but no user identified; or under threat of vacancy with no obvious new user (applicable only to buildings capable of beneficial use) use).

Repair scheme in progress and (where applicable) end use or user identified; functionally redundant buildings with new use agreed but not yet implemented.

NOTE Last year's priority category is shown in brackets, otherwise 'New entry' is noted.

- CA Conservation Area LB Listed Building LPA Local Planning Authon NP National Park RPG Registered Park and 0 SM Scheduled Monumen UA Unitary Authority WHS World Heritage Site
 - Conservation Area Listed Building Local Planning Authority National Park Registered Park and Garden Scheduled Monument

SITE NAME:	Bowl barrow, 500m SSW of Buckton Barn, Bridling	gton		
DESIGNATION:	Scheduled Monument	LIST ENTRY NUMBER:	1013623	
CONDITION:	Extensive significant problems	TREND:	Declining	
PRINCIPAL VULNERABILITY:	Arable ploughing	NEW ENTRY?:	No	
OWNER TYPE:	Private	CONTACT:	Tammy Whitaker 01904 601880	
SITE NAME:	Moated site at North Park Farm, Burstwick			
DESIGNATION:	Scheduled Monument	LIST ENTRY NUMBER:	1008047	
CONDITION:	Generally satisfactory but with significant localised problems	TREND:	Declining	
PRINCIPAL VULNERABILITY:	Scrub/tree growth	NEW ENTRY?:	No	
OWNER TYPE:	Private	CONTACT:	Tammy Whitaker 01904 601880	
SITE NAME:	Wharram Hill embankment cross, Burton Agnes			
DESIGNATION:	Scheduled Monument	LIST ENTRY NUMBER:	1005199	
CONDITION:	Extensive significant problems	TREND:	Declining	
PRINCIPAL VULNERABILITY:	Arable ploughing	NEW ENTRY?:	No	
OWNER TYPE:	Private	CONTACT:	Tammy Whitaker 01904 601880	
SITE NAME:	Site revealed by aerial photography north west of A	Argam Cottages, Bu	irton Fleming	
DESIGNATION:	Scheduled Monument	LIST ENTRY NUMBER:	1005211	
CONDITION:	Extensive significant problems	TREND:	Declining	
PRINCIPAL VULNERABILITY:	Arable ploughing	NEW ENTRY?:	No	
OWNER TYPE:	Private	CONTACT:	Tammy Whitaker 01904 601880	
SITE NAME:	Bowl barrow 200m west of Crest Cottages, Carna	by		
DESIGNATION:	Scheduled Monument	LIST ENTRY NUMBER:	1007733	
CONDITION:	Extensive significant problems	TREND:	Declining	
PRINCIPAL VULNERABILITY:	Arable ploughing	NEW ENTRY?:	No	
OWNER TYPE:	Private	CONTACT:	Tammy Whitaker 01904 601880	
SITE NAME:	Iron Age square barrow cemetery on Haisthorpe Moor, 750m WNW of Demming Farm, Carnaby / Burto Agnes			
DESIGNATION:	Scheduled Monument	LIST ENTRY NUMBER:	1013706	
CONDITION:	Extensive significant problems	TREND:	Declining	
PRINCIPAL VULNERABILITY:	Metal detecting - unlicensed	NEW ENTRY?:	No	
OWNER TYPE:	Private	CONTACT:	Tammy Whitaker 01904 601880	
SITE NAME:	Moated site and two fishponds 80m south west of	Parkhouse Farm, C	herry Burton	
DESIGNATION:	Scheduled Monument	LIST ENTRY NUMBER:	1007842	
CONDITION:	Generally satisfactory but with significant localised problems	TREND:	Declining	
PRINCIPAL VULNERABILITY:	Scrub/tree growth	NEW ENTRY?:	No	
OWNER TYPE:	Private	CONTACT:	Tammy Whitaker 01904 601880	
SITE NAME:	Round barrow 300m south west of High Gardham	Farm, Cherry Burt	on	
DESIGNATION:	Scheduled Monument	LIST ENTRY NUMBER:	1007726	
CONDITION:	Extensive significant problems	TREND:	Declining	
PRINCIPAL VULNERABILITY:	Arable ploughing	NEW ENTRY?:	No	
OWNER TYPE:	Other	CONTACT:	Tammy Whitaker 01904 601880	

A Immediate risk of further rapid deterioration or loss of fabric; no solution agreed.
 B Immediate risk of further rapid deterioration or loss of fabric; solution agreed but not yet implemented.
 C Slow decay; no solution agreed.

D Slow decay; solution agreed but F not yet implemented.
 E Under repair or in fair to good repair, but no user identified; or under threat of vacancy with no obvious new user (applicable only to buildings capable of beneficial use)

use).

Repair scheme in progress and (where applicable) end use or user identified; functionally redundant buildings with new use agreed but not yet implemented.

NOTE Last year's priority category is shown in brackets, otherwise 'New entry' is noted.

CA Conservation Area LB Listed Building LPA Local Planning Authon NP National Park RPG Registered Park and 0 SM Scheduled Monumen UA Unitary Authority WHS World Heritage Site

- Conservation Area Listed Building Local Planning Authority National Park Registered Park and Garden Scheduled Monument Listary Authority

TERITAGE AT RISK 2013 / TOR	KSHIRE / EAST RIDING OF FORKSHIRE (UA)		
SITE NAME:	Round barrow 430m north west of High Gardham	Farm, Cherry Burt	on
DESIGNATION:	Scheduled Monument	LIST ENTRY NUMBER:	1012121
CONDITION:	Extensive significant problems	TREND:	Declining
PRINCIPAL VULNERABILITY:	Arable ploughing	NEW ENTRY?:	No
OWNER TYPE:	Other	CONTACT:	Tammy Whitaker 01904 601880
SITE NAME:	Round barrow 430m north west of High Gardham	Farm, Cherry Burt	on
DESIGNATION:	Scheduled Monument	LIST ENTRY NUMBER:	1007727
CONDITION:	Extensive significant problems	TREND:	Declining
PRINCIPAL VULNERABILITY:	Arable ploughing	NEW ENTRY?:	No
OWNER TYPE:	Other	CONTACT:	Tammy Whitaker 01904 601880
SITE NAME:	Round barrow 700m west of High Gardham Farm,	Cherry Burton	
DESIGNATION:	Scheduled Monument	LIST ENTRY NUMBER:	1007728
CONDITION:	Extensive significant problems	TREND:	Declining
PRINCIPAL VULNERABILITY:	Arable ploughing	NEW ENTRY?:	No
OWNER TYPE:	Other	CONTACT:	Tammy Whitaker 01904 601880
SITE NAME:	Seven round barrows 530m west of High Gardham	n Farm, Cherry Burn	ton
DESIGNATION:	Scheduled Monument	LIST ENTRY NUMBER:	1012187
CONDITION:	Extensive significant problems	TREND:	Declining
PRINCIPAL VULNERABILITY:	Arable ploughing	NEW ENTRY?:	No
OWNER TYPE:	Other	CONTACT:	Tammy Whitaker 01904 601880
SITE NAME:	Two round barrows 600m north west of High Gar	dham Farm, Cherry	y Burton
DESIGNATION:	Scheduled Monument	LIST ENTRY NUMBER:	1008785
CONDITION:	Extensive significant problems	TREND:	Declining
PRINCIPAL VULNERABILITY:	Arable ploughing	NEW ENTRY?:	No
OWNER TYPE:	Other	CONTACT:	Tammy Whitaker 01904 601880
SITE NAME:	Round barrow 700m north east of Collingwood Fa	ırm, Cottam	
DESIGNATION:	Scheduled Monument	LIST ENTRY NUMBER:	1007861
CONDITION:	Extensive significant problems	TREND:	Declining
PRINCIPAL VULNERABILITY:	Arable ploughing	NEW ENTRY?:	No
OWNER TYPE:	Private	CONTACT:	Tammy Whitaker 01904 601880
SITE NAME:	Linear earthwork north east of Collingwood Farm,	Cottam / Sledmere	2
DESIGNATION:	Scheduled Monument	LIST ENTRY NUMBER:	1007862
CONDITION:	Extensive significant problems	TREND:	Declining
PRINCIPAL VULNERABILITY:	Arable ploughing	NEW ENTRY?:	No
OWNER TYPE:	Private	CONTACT:	Tammy Whitaker 01904 601880
SITE NAME:	Baynard Castle, Cottingham		
DESIGNATION:	Scheduled Monument, LB grade II, CA	LIST ENTRY NUMBER:	1019823
CONDITION:	Generally satisfactory but with significant localised problems	TREND:	Declining
		NEW ENTRY?:	NI-
PRINCIPAL VULNERABILITY:	Drainage/dewatering	INEVV EINTRIS	No

PRIORITY CATEGORIES

Immediate risk of further rapid deterioration or loss of fabric; no А

B Immediate risk of further rapid deterioration or loss of fabric; solution agreed.
 C Slow decay; no solution agreed.

 D Slow decay; solution agreed but F not yet implemented.
 E Under repair or in fair to good repair, but no user identified; or under threat of vacancy with no obvious new user (applicable only to buildings capable of beneficial use) use).

Repair scheme in progress and (where applicable) end use or user identified; functionally redundant buildings with new use agreed but not yet implemented.

NOTE Last year's priority category is shown in brackets, otherwise 'New entry' is noted.

ABBREVIATIONS

- Conservation Area Listed Building Local Planning Authority National Park Registered Park and Garden Scheduled Monument

CA Conservation Area LB Listed Building LPA Local Planning Authon NP National Park RPG Registered Park and 0 SM Scheduled Monumen UA Unitary Authority WHS World Heritage Site

SITE NAME:	Money Hill round barrow, Dalton Holme		
DESIGNATION:	Scheduled Monument	LIST ENTRY NUMBER:	1007923
CONDITION:	Generally satisfactory but with significant localised problems	TREND:	Declining
PRINCIPAL VULNERABILITY:	Arable clipping	NEW ENTRY?:	No
OWNER TYPE:	Private	CONTACT:	Tammy Whitaker 01904 601880
SITE NAME:	Site of deserted village of Grimston, East Garton		
DESIGNATION:	Scheduled Monument	LIST ENTRY NUMBER:	1021241
CONDITION:	Generally unsatisfactory with major localised problems	TREND:	Declining
PRINCIPAL VULNERABILITY:	Coastal erosion	NEW ENTRY?:	No
OWNER TYPE:	Utility	CONTACT:	Tammy Whitaker 01904 601880
SITE NAME:	Motte and bailey castle, fishpond and moated site r	orth and east of A	ughton church, Ellerton
DESIGNATION:	Scheduled Monument	LIST ENTRY NUMBER:	1007973
CONDITION:	Generally satisfactory but with significant localised problems	TREND:	Declining
PRINCIPAL VULNERABILITY:	Scrub/tree growth	NEW ENTRY?:	No
OWNER TYPE:	Private	CONTACT:	Tammy Whitaker 01904 601880
SITE NAME:	Bolton Old Hall moated site, Fangfoss		
DESIGNATION:	Scheduled Monument	LIST ENTRY NUMBER:	1008045
CONDITION:	Generally satisfactory but with significant localised problems	TREND:	Declining
PRINCIPAL VULNERABILITY:	Drainage/dewatering	NEW ENTRY?:	No
OWNER TYPE:	Private	CONTACT:	Tammy Whitaker 01904 601880
SITE NAME:	Bowl barrow 150m NNE of Towthorpe High Barn	, Fimber	
DESIGNATION:	Scheduled Monument	LIST ENTRY NUMBER:	1013702
CONDITION:	Extensive significant problems	TREND:	Declining
PRINCIPAL VULNERABILITY:	Arable ploughing	NEW ENTRY?:	No
OWNER TYPE:	Private	CONTACT:	Tammy Whitaker 01904 601880
SITE NAME:	Bowl barrow, 150m south east of Towthorpe Rese	ervoir, Fimber	
DESIGNATION:	Scheduled Monument	LIST ENTRY NUMBER:	1013703
CONDITION:	Extensive significant problems	TREND:	Declining
PRINCIPAL VULNERABILITY:	Arable ploughing	NEW ENTRY?:	No
OWNER TYPE:	Private	CONTACT:	Tammy Whitaker 01904 601880
SITE NAME:	Settlement at Blealands Nook, Fimber / Sledmere /	Wetwang	
DESIGNATION:	Scheduled Monument	LIST ENTRY NUMBER:	1005205
CONDITION:	Extensive significant problems	TREND:	Declining
PRINCIPAL VULNERABILITY:	Arable ploughing	NEW ENTRY?:	No
OWNER TYPE:	Private	CONTACT:	Tammy Whitaker 01904 601880

PRIORITY CATEGORIES

Immediate risk of further rapid deterioration or loss of fabric; no А

- B Immediate risk of further rapid deterioration or loss of fabric; solution agreed.
 C Slow decay; no solution agreed.

 D Slow decay; solution agreed but F not yet implemented.
 E Under repair or in fair to good repair, but no user identified; or under threat of vacancy with no obvious new user (applicable only to buildings capable of beneficial use) use).

Repair scheme in progress and (where applicable) end use or user identified; functionally redundant buildings with new use agreed but not yet implemented.

NOTE Last year's priority category is shown in brackets, otherwise 'New entry' is noted.

- CA Conservation Area LB Listed Building LPA Local Planning Authon NP National Park RPG Registered Park and 0 SM Scheduled Monumen UA Unitary Authority WHS World Heritage Site
 - Conservation Area Listed Building Local Planning Authority National Park Registered Park and Garden Scheduled Monument

SITE NAME:	Round barrow 350m south east of Low Farm, Gar	ton	
DESIGNATION:	Scheduled Monument	LIST ENTRY NUMBER:	1007852
CONDITION:	Extensive significant problems	TREND:	Declining
PRINCIPAL VULNERABILITY:	Arable ploughing	NEW ENTRY?:	No
OWNER TYPE:	Private	CONTACT:	Tammy Whitaker 01904 601880
SITE NAME:	Round barrow 400m south west of Low Farm, Ga	rton	
DESIGNATION:	Scheduled Monument	LIST ENTRY NUMBER:	1007856
CONDITION:	Extensive significant problems	TREND:	Declining
PRINCIPAL VULNERABILITY:	Arable ploughing	NEW ENTRY?:	No
OWNER TYPE:	Private	CONTACT:	Tammy Whitaker 01904 601880
SITE NAME:	Round barrow 420m south west of Low Farm, Ga	rton	
DESIGNATION:	Scheduled Monument	LIST ENTRY NUMBER:	1007857
CONDITION:	Extensive significant problems	TREND:	Declining
PRINCIPAL VULNERABILITY:	Arable ploughing	NEW ENTRY?:	No
OWNER TYPE:	Private	CONTACT:	Tammy Whitaker 01904 601880
SITE NAME:	Round barrow 440m south west of Low Farm, Ga	rton	
DESIGNATION:	Scheduled Monument	LIST ENTRY NUMBER:	1007854
CONDITION:	Extensive significant problems	TREND:	Declining
PRINCIPAL VULNERABILITY:	Arable ploughing	NEW ENTRY?:	No
OWNER TYPE:	Private	CONTACT:	Tammy Whitaker 01904 601880
SITE NAME:	Round barrow 450m south west of Low Farm, Ga	rton	
DESIGNATION:	Scheduled Monument	LIST ENTRY NUMBER:	1007853
CONDITION:	Extensive significant problems	TREND:	Declining
PRINCIPAL VULNERABILITY:	Arable ploughing	NEW ENTRY?:	No
OWNER TYPE:	Private	CONTACT:	Tammy Whitaker 01904 601880
SITE NAME:	Round barrow 500m south east of Low Farm, Gar	ton	
DESIGNATION:	Scheduled Monument	LIST ENTRY NUMBER:	1008810
CONDITION:	Extensive significant problems	TREND:	Declining
PRINCIPAL VULNERABILITY:	Arable ploughing	NEW ENTRY?:	No
OVVINER ITPE:	Private	CONTACT:	Tammy Whitaker 01904 601880
	Private Round barrow 500m south of Low Farm, Garton	CONTACT:	Tammy Whitaker 01904 601880
SITE NAME:		LIST ENTRY NUMBER:	Tammy Whitaker 01904 601880
SITE NAME: DESIGNATION:	Round barrow 500m south of Low Farm, Garton		
SITE NAME: DESIGNATION: CONDITION:	Round barrow 500m south of Low Farm, Garton Scheduled Monument	LIST ENTRY NUMBER:	1009394
SITE NAME: DESIGNATION: CONDITION: PRINCIPAL VULNERABILITY:	Round barrow 500m south of Low Farm, Garton Scheduled Monument Extensive significant problems	LIST ENTRY NUMBER: TREND:	1009394 Declining
SITE NAME: DESIGNATION: CONDITION: PRINCIPAL VULNERABILITY: OWNER TYPE:	Round barrow 500m south of Low Farm, GartonScheduled MonumentExtensive significant problemsArable ploughing	LIST ENTRY NUMBER: TREND: NEW ENTRY?:	1009394 Declining No
SITE NAME: DESIGNATION: CONDITION: PRINCIPAL VULNERABILITY: OWNER TYPE: SITE NAME:	 Round barrow 500m south of Low Farm, Garton Scheduled Monument Extensive significant problems Arable ploughing Private 	LIST ENTRY NUMBER: TREND: NEW ENTRY?:	1009394 Declining No
SITE NAME: DESIGNATION: CONDITION: PRINCIPAL VULNERABILITY: OWNER TYPE: SITE NAME: DESIGNATION:	Round barrow 500m south of Low Farm, Garton Scheduled Monument Extensive significant problems Arable ploughing Private Round barrow 700m south of Low Farm, Garton Scheduled Monument Scheduled Monument	LIST ENTRY NUMBER: TREND: NEW ENTRY?: CONTACT:	1009394 Declining No Tammy Whitaker 01904 601880
OWNER TYPE: SITE NAME: DESIGNATION: CONDITION: PRINCIPAL VULNERABILITY: OWNER TYPE: SITE NAME: DESIGNATION: CONDITION: PRINCIPAL VULNERABILITY:	Round barrow 500m south of Low Farm, Garton Scheduled Monument Extensive significant problems Arable ploughing Private Round barrow 700m south of Low Farm, Garton	LIST ENTRY NUMBER: TREND: NEW ENTRY: CONTACT: LIST ENTRY NUMBER:	1009394 Declining No Tammy Whitaker 01904 601880

PRIORITY CATEGORIES

Immediate risk of further rapid deterioration or loss of fabric; no А

B Immediate risk of further rapid deterioration or loss of fabric; solution agreed.
 C Slow decay; no solution agreed.

 D Slow decay; solution agreed but F not yet implemented.
 E Under repair or in fair to good repair, but no user identified; or under threat of vacancy with no obvious new user (applicable only to buildings capable of beneficial use) use).

Repair scheme in progress and (where applicable) end use or user identified; functionally redundant buildings with new use agreed but not yet implemented.

NOTE Last year's priority category is shown in brackets, otherwise 'New entry' is noted.

- CA Conservation Area LB Listed Building LPA Local Planning Authon NP National Park RPG Registered Park and 0 SM Scheduled Monumen UA Unitary Authority WHS World Heritage Site Conservation Area Listed Building Local Planning Authority National Park Registered Park and Garden Scheduled Monument

TENTAGE AT NISK 20137 TOR					
SITE NAME:	Round barrow 700m south of Low Farm, G	arton			
DESIGNATION:	Scheduled Monument	LIST ENTRY NUMBER:	1007855		
CONDITION:	Extensive significant problems	TREND:	Declining		
PRINCIPAL VULNERABILITY:	Arable ploughing	NEW ENTRY?:	No		
OWNER TYPE:	Private	CONTACT:	Tammy Whitaker 01904 601880		
SITE NAME:	Round barrow 750m south of Low Farm, G	arton			
DESIGNATION:	Scheduled Monument	LIST ENTRY NUMBER:	1007851		
CONDITION:	Extensive significant problems	TREND:	Declining		
PRINCIPAL VULNERABILITY:	Arable ploughing	NEW ENTRY?:	No		
OWNER TYPE:	Private	CONTACT:	Tammy Whitaker 01904 601880		
SITE NAME:	Linear earthwork running from the head of Warren Dale towards Sledmere Field Farm and associated settlement site, Garton / Sledmere / Wetwang				
DESIGNATION:	Scheduled Monument	LIST ENTRY NUMBER:	1007736		
CONDITION:	Extensive significant problems	TREND:	Declining		
PRINCIPAL VULNERABILITY:	Arable ploughing	NEW ENTRY?:	No		
OWNER TYPE:	Other	CONTACT:	Tammy Whitaker 01904 601880		
SITE NAME:	Bowl barrow 230m south west of Enthorpe	House, Goodmanham			
DESIGNATION:	Scheduled Monument	LIST ENTRY NUMBER:	1012835		
CONDITION:	Extensive significant problems	TREND:	Declining		
PRINCIPAL VULNERABILITY:	Arable ploughing	NEW ENTRY?:	No		
OWNER TYPE:	Private	CONTACT:	Tammy Whitaker 01904 601880		
SITE NAME:	Bowl barrow 550m north east of Goodman	Bowl barrow 550m north east of Goodmanham Wold Farm, Goodmanham			
DESIGNATION:	Scheduled Monument	LIST ENTRY NUMBER:	1008933		
CONDITION:	Extensive significant problems	TREND:	Declining		
PRINCIPAL VULNERABILITY:	Arable ploughing	NEW ENTRY?:	No		
OWNER TYPE:	Private	CONTACT:	Tammy Whitaker 01904 601880		
SITE NAME:	Bowl barrow 550m south west of Enthorpe	House, Goodmanham			
DESIGNATION:	Scheduled Monument	LIST ENTRY NUMBER:	1008923		
CONDITION:	Extensive significant problems	TREND:	Declining		
PRINCIPAL VULNERABILITY:	Arable ploughing	NEW ENTRY?:	No		
OWNER TYPE:	Private	CONTACT:	Tammy Whitaker 01904 601880		
SITE NAME:	Bowl barrow 700m south west of Enthorpe	House, Goodmanham			
DESIGNATION:	Scheduled Monument	LIST ENTRY NUMBER:	1008922		
CONDITION:	Extensive significant problems	TREND:	Declining		
PRINCIPAL VULNERABILITY:	Arable ploughing	NEW ENTRY?:	No		
OWNER TYPE:	Private	CONTACT:	Tammy Whitaker 01904 601880		
SITE NAME:	Bowl barrow 1000m north east of Goodma	nham Wold Farm, Goodm	anham		
DESIGNATION:	Scheduled Monument	LIST ENTRY NUMBER:	1008934		
CONDITION:	Extensive significant problems	TREND:	Declining		
PRINCIPAL VULNERABILITY:	Arable ploughing	NEW ENTRY?:	No		
OWNER TYPE:	Private	CONTACT:	Tammy Whitaker 01904 601880		

PRIORITY CATEGORIES

Immediate risk of further rapid deterioration or loss of fabric; no А

B Immediate risk of further rapid deterioration or loss of fabric; solution agreed.
 C Slow decay; no solution agreed.

 D Slow decay; solution agreed but F not yet implemented.
 E Under repair or in fair to good repair, but no user lidentified; or under threat of vacancy with no obvious new user (applicable only to buildings capable of beneficial use) use).

Repair scheme in progress and (where applicable) end use or user identified; functionally redundant buildings with new use agreed but not yet implemented.

NOTE Last year's priority category is shown in brackets, otherwise 'New entry' is noted.

- CA Conservation Area LB Listed Building LPA Local Planning Authon NP National Park RPG Registered Park and 0 SM Scheduled Monumen UA Unitary Authority WHS World Heritage Site
 - Conservation Area Listed Building Local Planning Authority National Park Registered Park and Garden Scheduled Monument

SITE NAME:	Round barrow 730m NNW of Goodmanha	m Wold Farm, Goodmanh	am
DESIGNATION:	Scheduled Monument	LIST ENTRY NUMBER:	1007328
CONDITION:	Extensive significant problems	TREND:	Declining
PRINCIPAL VULNERABILITY:	Arable ploughing	NEW ENTRY?:	No
OWNER TYPE:	Private	CONTACT:	Tammy Whitaker 01904 601880
site name:	Twelve bowl barrows 800m north of Good	manham Wold Farm, Goo	dmanham
DESIGNATION:	Scheduled Monument	LIST ENTRY NUMBER:	1007642
CONDITION:	Extensive significant problems	TREND:	Declining
PRINCIPAL VULNERABILITY:	Arable ploughing	NEW ENTRY?:	No
OWNER TYPE:	Private	CONTACT:	Tammy Whitaker 01904 601880
SITE NAME:	Romano-British villa east of Sandy Lane, 800	Om north west of Harpham	n Grange, Harpham
DESIGNATION:	Scheduled Monument	LIST ENTRY NUMBER:	1013628
CONDITION:	Extensive significant problems	TREND:	Declining
PRINCIPAL VULNERABILITY:	Arable ploughing	NEW ENTRY?:	No
OWNER TYPE:	Private	CONTACT:	Tammy Whitaker 01904 601880
SITE NAME:	Park Closes moated lodge, 130m south wes	st of Park Farm, Holme upo	on Spalding Moor
DESIGNATION:	Scheduled Monument	LIST ENTRY NUMBER:	1015311
CONDITION:	Extensive significant problems	TREND:	Declining
PRINCIPAL VULNERABILITY:	Arable ploughing	NEW ENTRY?:	No
OWNER TYPE:	Private	CONTACT:	Tammy Whitaker 01904 601880
SITE NAME:	Bowl barrow 230m south west of High Barr	n Farm, Huggate	
DESIGNATION:	Scheduled Monument	LIST ENTRY NUMBER:	1013464
CONDITION:	Extensive significant problems	TREND:	Declining
PRINCIPAL VULNERABILITY:	Arable ploughing	NEW ENTRY?:	No
OWNER TYPE:	Private	CONTACT:	Tammy Whitaker 01904 601880
ITE NAME:	Bowl barrow 400m NNW of East Greenwid	ck Farm, Huggate	
DESIGNATION:	Scheduled Monument	LIST ENTRY NUMBER:	1014727
	Scheduled Monument Extensive significant problems	LIST ENTRY NUMBER: TREND:	1014727 Declining
CONDITION:			
CONDITION: PRINCIPAL VULNERABILITY:	Extensive significant problems	TREND:	Declining
CONDITION: PRINCIPAL VULNERABILITY: OWNER TYPE:	Extensive significant problems Arable ploughing	TREND: NEW ENTRY?: CONTACT:	Declining No
CONDITION: PRINCIPAL VULNERABILITY: OWNER TYPE: SITE NAME:	Extensive significant problems Arable ploughing Private	TREND: NEW ENTRY?: CONTACT:	Declining No
CONDITION: PRINCIPAL VULNERABILITY: OWNER TYPE: SITE NAME: DESIGNATION:	Extensive significant problems Arable ploughing Private Bowl barrow 780m north east of Waterman	TREND: NEW ENTRY?: CONTACT:	Declining No Tammy Whitaker 01904 601880
CONDITION: PRINCIPAL VULNERABILITY: OWNER TYPE: SITE NAME: DESIGNATION: CONDITION:	Extensive significant problems Arable ploughing Private Bowl barrow 780m north east of Waterman Scheduled Monument	TREND: NEW ENTRY?: CONTACT: nhole Reservoir, Huggate LIST ENTRY NUMBER:	Declining No Tammy Whitaker 01904 601880
CONDITION: PRINCIPAL VULNERABILITY: OWNER TYPE: SITE NAME: DESIGNATION: CONDITION: PRINCIPAL VULNERABILITY:	 Extensive significant problems Arable ploughing Private Bowl barrow 780m north east of Waterman Scheduled Monument Extensive significant problems 	TREND: NEW ENTRY?: CONTACT: nhole Reservoir, Huggate LIST ENTRY NUMBER: TREND:	Declining No Tammy Whitaker 01904 601880 1013864 Declining
CONDITION: PRINCIPAL VULNERABILITY: OWNER TYPE: SITE NAME: DESIGNATION: CONDITION: PRINCIPAL VULNERABILITY: OWNER TYPE:	 Extensive significant problems Arable ploughing Private Bowl barrow 780m north east of Waterman Scheduled Monument Extensive significant problems Arable ploughing 	TREND: NEW ENTRY?: CONTACT: Inhole Reservoir, Huggate Ist ENTRY NUMBER: TREND: NEW ENTRY?: CONTACT:	Declining No Tammy Whitaker 01904 601880 1013864 Declining No Tammy Whitaker 01904 601880
CONDITION: PRINCIPAL VULNERABILITY: OWNER TYPE: SITE NAME: DESIGNATION: CONDITION: PRINCIPAL VULNERABILITY: OWNER TYPE: SITE NAME:	 Extensive significant problems Arable ploughing Private Bowl barrow 780m north east of Waterman Scheduled Monument Extensive significant problems Arable ploughing Private 	TREND: NEW ENTRY?: CONTACT: Inhole Reservoir, Huggate Ist ENTRY NUMBER: TREND: NEW ENTRY?: CONTACT:	Declining No Tammy Whitaker 01904 601880 1013864 Declining No Tammy Whitaker 01904 601880
CONDITION: PRINCIPAL VULNERABILITY: OWNER TYPE: SITE NAME: DESIGNATION: CONDITION: PRINCIPAL VULNERABILITY: OWNER TYPE: SITE NAME: DESIGNATION:	 Extensive significant problems Arable ploughing Private Bowl barrow 780m north east of Waterman Scheduled Monument Extensive significant problems Arable ploughing Private Bowl barrow on Huggate Pasture, 350m no 	TREND: NEW ENTRY?: CONTACT: CONTACT: ILIST ENTRY NUMBER: TREND: NEW ENTRY?: CONTACT:	Declining No Tammy Whitaker 01904 601880 1013864 Declining No Tammy Whitaker 01904 601880
DESIGNATION: CONDITION: PRINCIPAL VULNERABILITY: OWNER TYPE: SITE NAME: DESIGNATION: CONDITION: PRINCIPAL VULNERABILITY: OWNER TYPE: DESIGNATION: CONDITION: PRINCIPAL VULNERABILITY:	 Extensive significant problems Arable ploughing Private Bowl barrow 780m north east of Waterman Scheduled Monument Extensive significant problems Arable ploughing Private Bowl barrow on Huggate Pasture, 350m no Scheduled Monument 	TREND: NEW ENTRY?: CONTACT: CONTACT: LIST ENTRY NUMBER: TREND: NEW ENTRY?: CONTACT: CONTACT:	Declining No Tammy Whitaker 01904 601880 1013864 Declining No Tammy Whitaker 01904 601880 antation, Huggate 1013868
CONDITION: PRINCIPAL VULNERABILITY: DWNER TYPE: DESIGNATION: CONDITION: PRINCIPAL VULNERABILITY: DWNER TYPE: DESIGNATION:	 Extensive significant problems Arable ploughing Private Bowl barrow 780m north east of Waterman Scheduled Monument Extensive significant problems Arable ploughing Private Bowl barrow on Huggate Pasture, 350m no Scheduled Monument Extensive significant problems 	TREND: NEW ENTRY?: CONTACT: CONTACT: CONTACT: ILIST ENTRY NUMBER: TREND: CONTACT: CONTACT: TREND: LIST ENTRY NUMBER: LIST ENTRY NUMBER: TREND:	Declining No Tammy Whitaker 01904 601880 1013864 Declining No Tammy Whitaker 01904 601880 antation, Huggate 1013868 Declining

PRIORITY CATEGORIES

Immediate risk of further rapid deterioration or loss of fabric; no А

B Immediate risk of further rapid deterioration or loss of fabric; solution agreed.
 C Slow decay; no solution agreed.

 D Slow decay; solution agreed but F not yet implemented.
 E Under repair or in fair to good repair, but no user identified; or under threat of vacancy with no obvious new user (applicable only to buildings capable of beneficial use) use).

Repair scheme in progress and (where applicable) end use or user identified; functionally redundant buildings with new use agreed but not yet implemented.

NOTE Last year's priority category is shown in brackets, otherwise 'New entry' is noted.

- CA Conservation Area LB Listed Building LPA Local Planning Authon NP National Park RPG Registered Park and 0 SM Scheduled Monumen UA Unitary Authority WHS World Heritage Site

 - Conservation Area Listed Building Local Planning Authority National Park Registered Park and Garden Scheduled Monument

SITE NAME:	Bowl barrow on Huggate Pasture, 450m N	NE of Pasture Dale Plantat	ion, Huggate
DESIGNATION:	Scheduled Monument	LIST ENTRY NUMBER:	1013867
CONDITION:	Extensive significant problems	TREND:	Declining
PRINCIPAL VULNERABILITY:	Arable ploughing	NEW ENTRY ?:	No
OWNER TYPE:	Private	CONTACT:	Tammy Whitaker 01904 601880
site name:	Bowl barrow on Huggate Pasture, 500m no	orth of Pasture Dale Plantat	ion, Huggate
DESIGNATION:	Scheduled Monument	LIST ENTRY NUMBER:	1013866
CONDITION:	Extensive significant problems	TREND:	Declining
PRINCIPAL VULNERABILITY:	Arable ploughing	NEW ENTRY ?:	No
OWNER TYPE:	Private	CONTACT:	Tammy Whitaker 01904 601880
SITE NAME:	Bowl barrow on Huggate Wold, 400m NN	IW of Watermanhole Rese	rvoir, Huggate
DESIGNATION:	Scheduled Monument	LIST ENTRY NUMBER:	1013861
CONDITION:	Extensive significant problems	TREND:	Declining
PRINCIPAL VULNERABILITY:	Arable ploughing	NEW ENTRY ?:	No
OWNER TYPE:	Private	CONTACT:	Tammy Whitaker 01904 601880
SITE NAME:	Bowl barrow on Huggate Wold, 460m WN	NW of western corner of H	Iorsedale Plantation, Huggate
DESIGNATION:	Scheduled Monument	LIST ENTRY NUMBER:	1013858
CONDITION:	Extensive significant problems	TREND:	Declining
PRINCIPAL VULNERABILITY:	Arable ploughing	NEW ENTRY?:	No
OWNER TYPE:	Private	CONTACT:	Tammy Whitaker 01904 601880
SITE NAME:	Bowl barrow on Huggate Wold, 480m nor	th of Watermanhole Reser	voir, Huggate
DESIGNATION:	Scheduled Monument	LIST ENTRY NUMBER:	1013862
CONDITION:	Extensive significant problems	TREND:	Declining
PRINCIPAL VULNERABILITY:	Arable ploughing	NEW ENTRY ?:	No
OWNER TYPE:	Private	CONTACT:	Tammy Whitaker 01904 601880
SITE NAME:	Bowl barrow on Huggate Wold, 500m NN	IW of Horsedale Plantation	, Huggate
DESIGNATION:	Scheduled Monument	LIST ENTRY NUMBER:	1013854
CONDITION:	Extensive significant problems	TREND:	Declining
PRINCIPAL VULNERABILITY:	Arable ploughing	NEW ENTRY ?:	No
OWNER TYPE:	Private	CONTACT:	Tammy Whitaker 01904 601880
SITE NAME:	Bowl barrow on Huggate Wold, 580m nor	th west of Horsedale Planta	ation, Huggate
DESIGNATION:	Scheduled Monument	LIST ENTRY NUMBER:	1013857
CONDITION:	Extensive significant problems	TREND:	Declining
PRINCIPAL VULNERABILITY:	Arable ploughing	NEW ENTRY ?:	No
OWNER TYPE:	Private	CONTACT:	Tammy Whitaker 01904 601880
SITE NAME:	Bowl barrow on Huggate Wold, 600m NN	IW of Horsedale Plantation	, Huggate
DESIGNATION:	Scheduled Monument	LIST ENTRY NUMBER:	1013853
CONDITION:	Extensive significant problems	TREND:	Declining
PRINCIPAL VULNERABILITY:	Arable ploughing	NEW ENTRY ?:	No

PRIORITY CATEGORIES

Immediate risk of further rapid deterioration or loss of fabric; no А

B Immediate risk of further rapid deterioration or loss of fabric; solution agreed.
 C Slow decay; no solution agreed.

 D Slow decay; solution agreed but F not yet implemented.
 E Under repair or in fair to good repair, but no user identified; or under threat of vacancy with no obvious new user (applicable only to buildings capable of beneficial use) use).

Repair scheme in progress and (where applicable) end use or user identified; functionally redundant buildings with new use agreed but not yet implemented.

NOTE Last year's priority category is shown in brackets, otherwise 'New entry' is noted.

- CA Conservation Area LB Listed Building LPA Local Planning Authon NP National Park RPG Registered Park and 0 SM Scheduled Monumen UA Unitary Authority WHS World Heritage Site Conservation Area Listed Building Local Planning Authority National Park Registered Park and Garden Scheduled Monument

HERITAGE AT RISK 2013 / YOR	KSHIRE / EAST RIDING OF YORKSHIRE (UA)		
SITE NAME:	Bowl barrow on Huggate Wold, 600m wes	st of Horsedale Plantation, H	Huggate
DESIGNATION:	Scheduled Monument	LIST ENTRY NUMBER:	1013859
CONDITION:	Extensive significant problems	TREND:	Declining
PRINCIPAL VULNERABILITY:	Arable ploughing	NEW ENTRY?:	No
OWNER TYPE:	Private	CONTACT:	Tammy Whitaker 01904 601880
SITE NAME:	Bowl barrow on Huggate Wold, 700m NN	IW of Watermanhole Rese	voir, Huggate
DESIGNATION:	Scheduled Monument	LIST ENTRY NUMBER:	1013863
CONDITION:	Extensive significant problems	TREND:	Declining
PRINCIPAL VULNERABILITY:	Arable ploughing	NEW ENTRY ?:	No
OWNER TYPE:	Private	CONTACT:	Tammy Whitaker 01904 601880
SITE NAME:	Bowl barrow on Huggate Wold, 700m nor	th west of Horsedale Planta	ation, Huggate
DESIGNATION:	Scheduled Monument	LIST ENTRY NUMBER:	1013856
CONDITION:	Extensive significant problems	TREND:	Declining
PRINCIPAL VULNERABILITY:	Arable ploughing	NEW ENTRY?:	No
OWNER TYPE:	Private	CONTACT:	Tammy Whitaker 01904 601880
SITE NAME:	Bowl barrow on Huggate Wold, 840m EN	E of Watermanhole Reserve	oir, Huggate
DESIGNATION:	Scheduled Monument	LIST ENTRY NUMBER:	1013860
CONDITION:	Extensive significant problems	TREND:	Declining
PRINCIPAL VULNERABILITY:	Arable ploughing	NEW ENTRY ?:	No
OWNER TYPE:	Private	CONTACT:	Tammy Whitaker 01904 601880
SITE NAME:	Round barrow 240m south west of High B	arn Farm, Huggate	
DESIGNATION:	Scheduled Monument	LIST ENTRY NUMBER:	1012491
CONDITION:	Extensive significant problems	TREND:	Declining
PRINCIPAL VULNERABILITY:	Arable ploughing	NEW ENTRY?:	No
OWNER TYPE:	Private	CONTACT:	Tammy Whitaker 01904 601880
SITE NAME:	Round barrow 320m south west of High B	arn Farm, Huggate	
DESIGNATION:	Scheduled Monument	LIST ENTRY NUMBER:	1012479
CONDITION:	Extensive significant problems	TREND:	Declining
PRINCIPAL VULNERABILITY:	Arable ploughing	NEW ENTRY?:	No
OWNER TYPE:	Private	CONTACT:	Tammy Whitaker 01904 601880
SITE NAME:	Round barrow 360m south west of High B	arn Farm, Huggate	
DESIGNATION:	Scheduled Monument	LIST ENTRY NUMBER:	1012493
CONDITION:	Extensive significant problems	TREND:	Declining
PRINCIPAL VULNERABILITY:	Arable ploughing	NEW ENTRY?:	No
OWNER TYPE:	Private	CONTACT:	Tammy Whitaker 01904 601880
SITE NAME:	Round barrow 380m south west of High B	arn Farm, Huggate	
DESIGNATION:	Scheduled Monument	LIST ENTRY NUMBER:	1012505
CONDITION:	Extensive significant problems	TREND:	Declining
PRINCIPAL VULNERABILITY:	Arable ploughing	NEW ENTRY ?:	No
OWNER TYPE:	Private	CONTACT:	Tammy Whitaker 01904 601880

PRIORITY CATEGORIES

Immediate risk of further rapid deterioration or loss of fabric; no А

B Immediate risk of further rapid deterioration or loss of fabric; solution agreed.
 C Slow decay; no solution agreed.

 D Slow decay; solution agreed but F not yet implemented.
 E Under repair or in fair to good repair, but no user identified; or under threat of vacancy with no obvious new user (applicable only to buildings capable of beneficial use) use).

Repair scheme in progress and (where applicable) end use or user identified; functionally redundant buildings with new use agreed but not yet implemented.

NOTE Last year's priority category is shown in brackets, otherwise 'New entry' is noted.

- CA Conservation Area LB Listed Building LPA Local Planning Authon NP National Park RPG Registered Park and 0 SM Scheduled Monumen UA Unitary Authority WHS World Heritage Site
 - Conservation Area Listed Building Local Planning Authority National Park Registered Park and Garden Scheduled Monument

SITE NAME:	Round barrow 390m south west of High Barn Farm	n, Huggate	
DESIGNATION:	Scheduled Monument	LIST ENTRY NUMBER:	1012489
CONDITION:	Extensive significant problems	TREND:	Declining
PRINCIPAL VULNERABILITY:	Arable ploughing	NEW ENTRY?:	No
OWNER TYPE:	Private	CONTACT:	Tammy Whitaker 01904 601880
SITE NAME:	Section of a single and double linear boundary dyke Harper Dale, north west of Northfield Farm, Hugg		d the junctions of Holm Dale and
DESIGNATION:	Scheduled Monument	LIST ENTRY NUMBER:	1015566
CONDITION:	Generally satisfactory but with significant localised problems	TREND:	Stable
PRINCIPAL VULNERABILITY:	Arable clipping	NEW ENTRY?:	No
OWNER TYPE:	Private	CONTACT:	Tammy Whitaker 01904 601880
SITE NAME:	Section of linear boundary dyke south of Middlehar	n Plantation and Ha	arper Dale Plantation, Huggate
DESIGNATION:	Scheduled Monument	LIST ENTRY NUMBER:	1015569
CONDITION:	Extensive significant problems	TREND:	Declining
PRINCIPAL VULNERABILITY:	Arable ploughing	NEW ENTRY?:	No
OWNER TYPE:	Private	CONTACT:	Tammy Whitaker 01904 601880
SITE NAME:	Sections of linear boundary dyke in Cow Dale Plan	tation, Rabbit Dale	and Oxland Plantation, Huggate
DESIGNATION:	Scheduled Monument	LIST ENTRY NUMBER:	1015570
CONDITION:	Extensive significant problems	TREND:	Declining
PRINCIPAL VULNERABILITY:	Arable ploughing	NEW ENTRY?:	No
OWNER TYPE:	Private	CONTACT:	Tammy Whitaker 01904 601880
SITE NAME:	Two bowl barrows on Huggate Wold, 600m north	west of Horsedale	Plantation, Huggate
DESIGNATION:	Scheduled Monument	LIST ENTRY NUMBER:	1013855
CONDITION:	Extensive significant problems	TREND:	Declining
PRINCIPAL VULNERABILITY:	Arable ploughing	NEW ENTRY?:	No
OWNER TYPE:	Private	CONTACT:	Tammy Whitaker 01904 601880
SITE NAME:	Shaw Fosse moated site, Humbleton		
DESIGNATION:	Scheduled Monument	LIST ENTRY NUMBER:	1007847
CONDITION:	Generally satisfactory but with significant localised problems	TREND:	Stable
PRINCIPAL VULNERABILITY:	Scrub/tree growth	NEW ENTRY?:	No
OWNER TYPE:	Private	CONTACT:	Tammy Whitaker 01904 601880
SITE NAME:	Nunnery Hill and adjacent earthworks, Little Kelk,	Kelk	
DESIGNATION:	Scheduled Monument	LIST ENTRY NUMBER:	1005202
CONDITION:	Extensive significant problems	TREND:	Declining
PRINCIPAL VULNERABILITY:	Arable ploughing	NEW ENTRY?:	No
OWNER TYPE:	Private	CONTACT:	Tammy Whitaker 01904 601880
SITE NAME:	Gallows Hill round barrow, Kilham		
DESIGNATION:	Scheduled Monument	LIST ENTRY NUMBER:	1016737
CONDITION:	Extensive significant problems	TREND:	Declining
PRINCIPAL VULNERABILITY:	Arable ploughing	NEW ENTRY?:	No
OWNER TYPE:	Private	CONTACT:	Tammy Whitaker 01904 601880

A Immediate risk of further rapid deterioration or loss of fabric; no solution agreed.
 B Immediate risk of further rapid deterioration or loss of fabric; solution agreed but not yet implemented.
 C Slow decay; no solution agreed.

D Slow decay; solution agreed but F not yet implemented.
 E Under repair or in fair to good repair, but no user identified; or under threat of vacancy with no obvious new user (applicable only to buildings capable of beneficial use)

use).

Repair scheme in progress and (where applicable) end use or user identified; functionally redundant buildings with new use agreed but not yet implemented.

NOTE Last year's priority category is shown in brackets, otherwise 'New entry' is noted.

- CA Conservation Area LB Listed Building LPA Local Planning Authon NP National Park RPG Registered Park and 0 SM Scheduled Monumen UA Unitary Authority WHS World Heritage Site

- Conservation Area Listed Building Local Planning Authority National Park Registered Park and Garden Scheduled Monument

OWNER TYPE:	Private	CONTACT:	Tammy Whitaker 01904 601880
	Arable clipping	NEW ENTRY?:	
CONDITION:	problems	TREND:	Declining
	Scheduled Monument Generally satisfactory but with significant localised		
ITE NAME: DESIGNATION:	Round barrow south east of South Wold Farm, Kir Scheduled Monument	LIST ENTRY NUMBER:	1009384
	Development of the later of		
OWNER TYPE:	Private	CONTACT:	Tammy Whitaker 01904 601880
RINCIPAL VULNERABILITY:	Arable ploughing	NEW ENTRY?:	No
CONDITION:	Extensive significant problems	TREND:	Declining
DESIGNATION:	Scheduled Monument	LIST ENTRY NUMBER:	1008362
ITE NAME:	Round barrow 900m north east of Wayrham Farm	Kirby Underdale	
OWNER TYPE:	Private	CONTACT:	Tammy Whitaker 01904 601880
RINCIPAL VULNERABILITY:	Arable ploughing	NEW ENTRY?:	No
CONDITION:	Extensive significant problems	TREND:	Declining
DESIGNATION:	Scheduled Monument	LIST ENTRY NUMBER:	1008351
ITE NAME:	Round barrow 850m north east of Wayrham Farm	Kirby Underdale	
OWNER TYPE:	Private	CONTACT:	Tammy Whitaker 01904 601880
RINCIPAL VULNERABILITY:	Arable ploughing	NEW ENTRY?:	No
ONDITION:	Extensive significant problems	TREND:	Declining
esignation:	Scheduled Monument	LIST ENTRY NUMBER:	1008408
TE NAME:	Round barrow 600m north east of Painsthorpe Wo	old Cottages, Kirby	^y Underdale
DWNER TYPE:	Private	CONTACT:	Tammy Whitaker 01904 601880
RINCIPAL VULNERABILITY:	Arable clipping	NEW ENTRY?:	
ONDITION:	problems		
ESIGNATION:	Scheduled Monument Generally unsatisfactory with major localised	LIST ENTRY NUMBER:	1008347
	Round barrow 500m south east of Painsthorpe Wo		
ΙΤΕ ΝΙΔΜΕ-	Pound harrow E00m couth cost of Pointham 200	d Cottogos Kirker	Inderdale
OWNER TYPE:	Private	CONTACT:	Tammy Whitaker 01904 601880
RINCIPAL VULNERABILITY:	Arable ploughing	NEW ENTRY ?:	No
ONDITION:	Extensive significant problems	TREND:	Declining
esignation:	Scheduled Monument	LIST ENTRY NUMBER:	1013165
ITE NAME:	Round barrow 350m south east of Fordham Farm,	Kirby Underdale	
DWNER TYPE:	Private	CONTACT:	Tammy Whitaker 01904 601880
RINCIPAL VULNERABILITY:	Arable ploughing	NEW ENTRY?:	No
CONDITION:	Extensive significant problems	TREND:	Declining
esignation:	Scheduled Monument	LIST ENTRY NUMBER:	1008417
TE NAME:	Round barrow 250m north east of Painsthorpe Wo	old Cottages, Kirby	Underdale
OWNER TYPE:	Private	CONTACT:	Tammy Whitaker 01904 601880
RINCIPAL VULNERABILITY:	Metal detecting - unlicensed	NEW ENTRY?:	No
ONDITION:	Extensive significant problems	TREND:	Declining
esignation:	Scheduled Monument	LIST ENTRY NUMBER:	1005208

PRIORITY CATEGORIES

Immediate risk of further rapid deterioration or loss of fabric; no А

B Immediate risk of further rapid deterioration or loss of fabric; solution agreed.
 C Slow decay; no solution agreed.

D Slow decay; solution agreed but F not yet implemented.
 E Under repair or in fair to good repair, but no user identified; or under threat of vacancy with no obvious new user (applicable only to buildings capable of beneficial use)

use).

Repair scheme in progress and (where applicable) end use or user identified; functionally redundant buildings with new use agreed but not yet implemented.

NOTE Last year's priority category is shown in brackets, otherwise 'New entry' is noted.

- CA Conservation Area LB Listed Building LPA Local Planning Authon NP National Park RPG Registered Park and 0 SM Scheduled Monumen UA Unitary Authority WHS World Heritage Site
 - Conservation Area Listed Building Local Planning Authority National Park Registered Park and Garden Scheduled Monument

SITE NAME:	Moated site at Metham Hall Farm, Laxton		
DESIGNATION:	Scheduled Monument	LIST ENTRY NUMBER:	1007972
CONDITION:	Generally unsatisfactory with major localised problems	TREND:	Declining
PRINCIPAL VULNERABILITY:	Scrub/tree growth	NEW ENTRY?:	No
OWNER TYPE:	Private	CONTACT:	Tammy Whitaker 01904 601880
SITE NAME:	Moated site 100m north of Parkhouse Farm, Lecor	nfield	
DESIGNATION:	Scheduled Monument	LIST ENTRY NUMBER:	1008292
CONDITION:	Generally satisfactory but with significant localised problems	TREND:	Declining
PRINCIPAL VULNERABILITY:	Scrub/tree growth	NEW ENTRY?:	No
OWNER TYPE:	Private	CONTACT:	Tammy Whitaker 01904 601880
site name:	Moated site 310m north east of Scorborough chur	ch, Leconfield	
DESIGNATION:	Scheduled Monument	LIST ENTRY NUMBER:	1015818
CONDITION:	Generally unsatisfactory with major localised problems	TREND:	Declining
PRINCIPAL VULNERABILITY:	Scrub/tree growth	NEW ENTRY?:	No
OWNER TYPE:	Private	CONTACT:	Tammy Whitaker 01904 601880
SITE NAME:	Moated site 550m south east of Scorborough Hall,	Leconfield	
DESIGNATION:	Scheduled Monument	LIST ENTRY NUMBER:	1016250
CONDITION:	Generally unsatisfactory with major localised problems	TREND:	Declining
PRINCIPAL VULNERABILITY:	Drainage/dewatering	NEW ENTRY?:	No
OWNER TYPE:	Private	CONTACT:	Tammy Whitaker 01904 601880
site name:	Moated site of Leconfield Castle, Leconfield		
DESIGNATION:	Scheduled Monument	LIST ENTRY NUMBER:	1007949
CONDITION:	Generally satisfactory but with significant localised problems	TREND:	Declining
PRINCIPAL VULNERABILITY:	Drainage/dewatering	NEW ENTRY?:	No
OWNER TYPE:	Private	CONTACT:	Tammy Whitaker 01904 601880
SITE NAME:	Hayholme moated site, Leven		
DESIGNATION:	Scheduled Monument	LIST ENTRY NUMBER:	1008043
CONDITION:	Generally unsatisfactory with major localised problems	TREND:	Declining
PRINCIPAL VULNERABILITY:	Scrub/tree growth	NEW ENTRY?:	No
OWNER TYPE:	Private	CONTACT:	Tammy Whitaker 01904 601880
SITE NAME:	Hall Garth motte and bailey, Lockington		
DESIGNATION:	Scheduled Monument, CA	LIST ENTRY NUMBER:	1021289
CONDITION:	Generally satisfactory but with significant localised problems	TREND:	Declining
PRINCIPAL VULNERABILITY:	Scrub/tree growth	NEW ENTRY?:	No
OWNER TYPE:	Private	CONTACT:	Tammy Whitaker 01904 601880

PRIORITY CATEGORIES

Immediate risk of further rapid deterioration or loss of fabric; no А

- B Immediate risk of further rapid deterioration or loss of fabric; solution agreed.
 C Slow decay; no solution agreed.

 D Slow decay; solution agreed but F not yet implemented.
 E Under repair or in fair to good repair, but no user identified; or under threat of vacancy with no obvious new user (applicable only to buildings capable of beneficial use) use).

Repair scheme in progress and (where applicable) end use or user identified; functionally redundant buildings with new use agreed but not yet implemented.

NOTE Last year's priority category is shown in brackets, otherwise 'New entry' is noted.

- CA Conservation Area LB Listed Building LPA Local Planning Authon NP National Park RPG Registered Park and 0 SM Scheduled Monumen UA Unitary Authority WHS World Heritage Site Conservation Area Listed Building Local Planning Authority National Park Registered Park and Garden Scheduled Monument

SITE NAME:	Barf Hill moated site, Lockington / Beswick		
DESIGNATION:	Scheduled Monument	LIST ENTRY NUMBER:	1007717
CONDITION:	Generally satisfactory but with significant localised problems	TREND:	Declining
PRINCIPAL VULNERABILITY:	Drainage/dewatering	NEW ENTRY?:	No
OWNER TYPE:	Private	CONTACT:	Tammy Whitaker 01904 601880
SITE NAME:	Cleaving Hall moated site, Londesborough		
DESIGNATION:	Scheduled Monument	LIST ENTRY NUMBER:	1007817
CONDITION:	Extensive significant problems	TREND:	Declining
PRINCIPAL VULNERABILITY:	Arable ploughing	NEW ENTRY?:	No
OWNER TYPE:	Private	CONTACT:	Tammy Whitaker 01904 601880
SITE NAME:	Bowl barrow 100m north east of High Wold Farm	, Market Weighton	
DESIGNATION:	Scheduled Monument	LIST ENTRY NUMBER:	1013672
CONDITION:	Extensive significant problems	TREND:	Declining
PRINCIPAL VULNERABILITY:	Arable ploughing	NEW ENTRY?:	No
OWNER TYPE:	Private	CONTACT:	Tammy Whitaker 01904 601880
SITE NAME:	Bowl barrow 110m east of High Wold Farm, Mark	et Weighton	
DESIGNATION:	Scheduled Monument	LIST ENTRY NUMBER:	1012091
CONDITION:	Extensive significant problems	TREND:	Declining
PRINCIPAL VULNERABILITY:	Arable ploughing	NEW ENTRY?:	No
OWNER TYPE:	Private	CONTACT:	Tammy Whitaker 01904 601880
SITE NAME:	Bowl barrow 200m south east of High Wold Farm	, Market Weighton	
DESIGNATION:	Scheduled Monument	LIST ENTRY NUMBER:	1012092
CONDITION:	Extensive significant problems	TREND:	Declining
PRINCIPAL VULNERABILITY:	Arable ploughing	NEW ENTRY?:	No
OWNER TYPE:	Private	CONTACT:	Tammy Whitaker 01904 601880
SITE NAME:	Bowl barrow 320m north east of High Wold Farm	, Market Weighton	
DESIGNATION:	Scheduled Monument	LIST ENTRY NUMBER:	1012090
CONDITION:	Extensive significant problems	TREND:	Declining
PRINCIPAL VULNERABILITY:	Arable ploughing	NEW ENTRY?:	No
OWNER TYPE:	Private	CONTACT:	Tammy Whitaker 01904 601880
SITE NAME:	Bowl barrow 400m south of High Wold Farm, Mar	ket Weighton	
DESIGNATION:	Scheduled Monument	LIST ENTRY NUMBER:	1012100
CONDITION:	Extensive significant problems	TREND:	Declining
PRINCIPAL VULNERABILITY:	Arable ploughing	NEW ENTRY?:	No
OWNER TYPE:	Private	CONTACT:	Tammy Whitaker 01904 601880
SITE NAME:	Bowl barrow 450m north east of High Wold Farm	, Market Weighton	
DESIGNATION:	Scheduled Monument	LIST ENTRY NUMBER:	1014256
CONDITION:	Extensive significant problems	TREND:	Declining
PRINCIPAL VULNERABILITY:	Arable ploughing	NEW ENTRY ?:	No
PRINCIPAL VULNERABILITY: OWNER TYPE:	Arable ploughing Private	NEW ENTRY?: CONTACT:	No Tammy Whitaker 01904 601880

PRIORITY CATEGORIES

Immediate risk of further rapid deterioration or loss of fabric; no А

B Immediate risk of further rapid deterioration or loss of fabric; solution agreed.
 C Slow decay; no solution agreed.

 D Slow decay; solution agreed but F not yet implemented.
 E Under repair or in fair to good repair, but no user identified; or under threat of vacancy with no obvious new user (applicable only to buildings capable of beneficial use) use).

Repair scheme in progress and (where applicable) end use or user identified; functionally redundant buildings with new use agreed but not yet implemented.

NOTE Last year's priority category is shown in brackets, otherwise 'New entry' is noted.

- CA Conservation Area LB Listed Building LPA Local Planning Authon NP National Park RPG Registered Park and 0 SM Scheduled Monumen UA Unitary Authority WHS World Heritage Site Conservation Area Listed Building Local Planning Authority National Park Registered Park and Garden Scheduled Monument

		1	
SITE NAME:	Bowl barrow 450m north of High Wold Farm, Mar	-	1012000
DESIGNATION:	Scheduled Monument	LIST ENTRY NUMBER:	1012089
	Extensive significant problems	TREND:	Declining
PRINCIPAL VULNERABILITY:	Arable ploughing	NEW ENTRY?:	
OWNER TYPE:	Private	CONTACT:	Tammy Whitaker 01904 601880
SITE NAME:	Bowl barrow 550m north of High Wold Farm, Mar	ket Weighton	
DESIGNATION:	Scheduled Monument	LIST ENTRY NUMBER:	1012088
CONDITION:	Extensive significant problems	TREND:	Declining
PRINCIPAL VULNERABILITY:	Arable ploughing	NEW ENTRY?:	No
OWNER TYPE:	Private	CONTACT:	Tammy Whitaker 01904 601880
SITE NAME:	Nine round barrows south east of Arras Cottages,	Market Weighton	
DESIGNATION:	Scheduled Monument	LIST ENTRY NUMBER:	1005228
CONDITION:	Extensive significant problems	TREND:	Declining
PRINCIPAL VULNERABILITY:	Metal detecting - unlicensed	NEW ENTRY ?:	No
OWNER TYPE:	Private	CONTACT:	Tammy Whitaker 01904 601880
SITE NAME:	Six bowl barrows 300m north east of High Wold F	arm, Market Weigh	Iton
DESIGNATION:	Scheduled Monument	LIST ENTRY NUMBER:	1007501
CONDITION:	Extensive significant problems	TREND:	Declining
PRINCIPAL VULNERABILITY:	Arable ploughing	NEW ENTRY?:	No
OWNER TYPE:	Private	CONTACT:	Tammy Whitaker 01904 601880
SITE NAME:	Four bowl barrows 450m south east of High Wold	Farm, Market Wei	ghton / Sancton
DESIGNATION:	Scheduled Monument	LIST ENTRY NUMBER:	1012103
CONDITION:	Extensive significant problems	TREND:	Declining
PRINCIPAL VULNERABILITY:	Arable ploughing	NEW ENTRY ?:	No
OWNER TYPE:	Private	CONTACT:	Tammy Whitaker 01904 601880
SITE NAME:	Iron Age barrow group north east of Middleton on	the Wolds, Middle	eton
DESIGNATION:	Scheduled Monument	LIST ENTRY NUMBER:	1003597
CONDITION:	Extensive significant problems	TREND:	Declining
PRINCIPAL VULNERABILITY:	Arable ploughing	NEW ENTRY ?:	No
OWNER TYPE:	Private	CONTACT:	Tammy Whitaker 01904 601880
SITE NAME:	Bowl barrow 340m south east of Watermanhole R	eservoir, Millington	1
DESIGNATION:	Scheduled Monument	LIST ENTRY NUMBER:	1013865
CONDITION:	Extensive significant problems	TREND:	Declining
PRINCIPAL VULNERABILITY:	Arable ploughing	NEW ENTRY?:	No
OWNER TYPE:	Private	CONTACT:	Tammy Whitaker 01904 601880
SITE NAME:	Dane's Graves, Nafferton / Kilham		
DESIGNATION:	Scheduled Monument	LIST ENTRY NUMBER:	1005230
CONDITION:	Generally satisfactory but with significant localised problems	TREND:	Declining
		NEW ENTRY?:	No
PRINCIPAL VULNERABILITY:	Dumping		INO

PRIORITY CATEGORIES

Immediate risk of further rapid deterioration or loss of fabric; no А

B Immediate risk of further rapid deterioration or loss of fabric; solution agreed.
 C Slow decay; no solution agreed.

 D Slow decay; solution agreed but F not yet implemented.
 E Under repair or in fair to good repair, but no user identified; or under threat of vacancy with no obvious new user (applicable only to buildings capable of beneficial use) use).

Repair scheme in progress and (where applicable) end use or user identified; functionally redundant buildings with new use agreed but not yet implemented.

NOTE Last year's priority category is shown in brackets, otherwise 'New entry' is noted.

ABBREVIATIONS

CA Conservation Area LB Listed Building LPA Local Planning Authon NP National Park RPG Registered Park and 0 SM Scheduled Monumen UA Unitary Authority WHS World Heritage Site

- Conservation Area Listed Building Local Planning Authority National Park Registered Park and Garden Scheduled Monument

COMUNITY: Extensive significant problems TRND: Deckning REALIGNAL VULKARABULTY: Arable ploughing Nov DITATS: No OWNER TYPE: Private CONTACT: Tammy Whitaker 01904 601880 NILE MARP: Round barrow 400m south west of Newbald Lodge, Newbald TERMS: Declining NILE MARP: Scheduled Monument TERMS: Declining CONTRO: Extensive significant problems TERMS: Declining REALINE VULKERABULTY: Arable ploughing Nov< DITACT: Tammy Whitaker 01904 601880 Stree MarR: Round barrow 550m south east of Newbald Lodge, Newbald TERMS: Torange Whitaker 01904 601880 Stree MarR: Scheduled Monument TERMS: No Tammy Whitaker 01904 601880 Stree MarR: Scheduled Monument TERMS: No Tammy Whitaker 01904 601880 Stree MarR: Frivate Contro: Tammy Whitaker 01904 601880 Terms: Stree MarR: Scheduled Monument TERMS: No Tammy Whitaker 01904 601880 Stree MarR: Scheduled Monument Terms: No	SITE NAME:	Five round barrows 750m south east of No	ewbald Lodge, Newbald	
PRINCIPL. VULNERABLITY: Arable ploughing New DITR:: No CONNERT TYPE: Private CONTRCT: Tammy Whitaker 01904 601880 VETEXMEM Round barrow 400m south west of Newbald Lodge, Newbald UITEXTEXTEXTEXTEXTEXTEXTEXTEXTEXTEXTEXTEXT	DESIGNATION:	Scheduled Monument	LIST ENTRY NUMBER:	1007325
DWNER TIPEPrivateCONTRACT:Tammy Whitaker 01904 601880DENEMATOR:Scheduled MonumentUIT ENTRY NURSON1011654DESIGNATION:Scheduled MonumentUIT ENTRY NURSON1011654DESIGNATION:Extensive significant problemsTRNDDecliningBRISCIONAUXUUKUMUTY:Arabie ploughingNEW DITRY:NoDESIGNATION:Extensive significant problemsUIT ENTRY NURSON1007320STET NUMERound barrow S50m south east of Newbald Lodge, Newbald1007320STET NUMEScheduled MonumentUIT ENTRY NURSON1007320DESIGNATION:Scheduled MonumentUIT ENTRY NURSON1007320SCHERNINGScheduled MonumentUIT ENTRY NURSONNoDESIGNATION:Scheduled MonumentUIT ENTRY NURSON1007321DESIGNATION:Scheduled MonumentUIT ENTRY NURSON1007321DESIGNATION:Scheduled MonumentUIT ENTRY NURSON1007321DESIGNATION:Extensive significant problemsTINNO:DecliningRENCOLUZIONALITY:Arabie ploughingNew DITRY:NoDESIGNATION:Extensive significant problemsTINNO:DecliningRENCOLUZIONALITY:Arabie ploughingNew DITRY:NoDESIGNATION:Extensive significant problemsTINNO:DecliningRENCOLUZIONALITY:Arabie ploughingNEW DITRY:NoDESIGNATION:Extensive significant problemsTINNO:DecliningRENCOLUZIONALITY:Arabie ploughingNEW DITRY:No </td <td>CONDITION:</td> <td>Extensive significant problems</td> <td>TREND:</td> <td>Declining</td>	CONDITION:	Extensive significant problems	TREND:	Declining
Name Round barrow 400m south west of Newbald Lodgs, Newbald DEDEMONITION Scheduled Monument Luit ONTRY MURIER 1011654 CONTROL Extensive significant problems TRADE Declining CONTROL Extensive significant problems TRADE Declining CONTROL Private CONTROL Tammy Whitaker 01904 601880 STREEMAND Scheduled Monument LUIT STREEMAND Declining DEDEMANTOR Extensive significant problems LINE STREEMAND Declining RENAME Scheduled Monument LINE STREEMAND No CONTRAE TYPE Private CONTRAE Tammy Whitaker 01904 601880 STREEMAND Scheduled Monument LINE STREEMAND No STREEMAND Scheduled Monument LINE STREEMAND Declining STREEMAND Scheduled Monument LINE STREEMAND No STREEMAND Scheduled Monument LINE STREEMAND No Scheduled Monument LINE STREEMAND No No Scheduled Monument LINE STREEMAND No	PRINCIPAL VULNERABILITY:	Arable ploughing	NEW ENTRY?:	No
DesiGNATION:Scheduled MonumentLIST DHIRY NUMBER:IO11654CONDITION:Extensive significant problemsTRADDDecliningPRIACEDAL VULKERABLITY:Arable ploughingNEW RUTY:NoROW DATION:Scheduled MonumentLIST DHIRY NUMBER1007320CONTROM:Scheduled MonumentLIST DHIRY NUMBER1007320CONTROM:Scheduled MonumentLIST DHIRY NUMBER1007321CONTROM:Scheduled MonumentLIST DHIRY NUMBER1007323CONTROM:Scheduled MonumentLIST DHIRY NUMBER100733CONTROM:Scheduled MonumentLIST DHIRY NUMBER100731CONTROM:Scheduled MonumentLIST DHIRY NUMBER1007461CONTROM:Scheduled Mo	OWNER TYPE:	Private	CONTACT:	Tammy Whitaker 01904 601880
CONCIDION*Extensive significant problemsTREND:DecliningRENDERAL VULNERABLITY:Arable ploughingNEW ENTRY:NoDWINELTITY:PrivateCONTACT:Tammy Whitaker 01904 601880DWINELTITY:Round barrow S50m south east of Newbald Lodge, VerwaldDecliningDEGINATION:Scheduled MonumentUT UTTY NUTRIENoDEGINATION:Extensive significant problemsTREND:NoDOWINETTY:Round barrow 600m south east of Newbald Lodge, VerwaldNoDEGINATION:Extensive significant problemsUST DITY NUMACE1007321DEGINATION:Extensive significant problemsIREND:NoDEGINATION:Extensive significant problemsIREND:NoDEGINATION:Extensive significant problemsIREND:NoDEGINATION:Extensive significant problemsIREND:NoDEGINATION:Scheduled MonumentIREND:NoDEGINATION:Scheduled MonumentIREND:NoDEGINATION:Scheduled MonumentIREND:NoDEGINATION:Arable ploughingNEW ENTRY:NoDEGINATION:Scheduled MonumentIREND:DecliningDEGINATION:Extensive significant problemsIREND:DecliningDEGINATION:Extensive significant problemsIREND:DecliningDEGINATION:Extensive significant problemsIREND:DecliningDEGINATION:Extensive significant problemsIREND:DecliningDEGINATION:Extensive sign	SITE NAME:	Round barrow 400m south west of Newba	ıld Lodge, Newbald	
PreskEINAL VULKERABUTY: Arable ploughing NEW ENTRY: No DOWNER TYPE: Private CONTACT: Tammy Whitaker 01904 601880 DESIGNATION: Round barrow 550m south east of Newbald Lodge, Newbald D07320 DESIGNATION: Scheduled Monument UTENTRY NUTRER: 1007320 DESIGNATION: Extensive significant problems TREND: No DEVINTER Arable ploughing New ENTRY: No DEVINTER Arable ploughing New ENTRY: No DEVINTER Arable ploughing New ENTRY: No DEVINTER Round barrow 600m south east of Newbald Lodge, Newbald 1007321 DEVINTER Arable ploughing NEW ENTRY: No DEVINTER Arable ploughing NEW ENTRY: No DEVINTER Private CONTACT: Tammy Whitaker 01904 601880 DEVINTER Arable ploughing NEW ENTRY: No DEVINTER Arable ploughing No DeVINTER: DEVINTER Scheduled Monument USTENTY: NUMER: No DE	DESIGNATION:	Scheduled Monument	LIST ENTRY NUMBER:	1011654
DWMERTMER Private CONTACT: Tammy Whitaker 01904 601880 MARKE Round barrow 550m south east of Newbald Lodge, Newbald 1007320 DEBIGNATION: Scheduled Monument LIST INTERNET No CONTRACT: Scheduled Monument LIST INTERNET No CONTRACT: Arable ploughing NOW MERTMER: No CONTRACT: REMORAL VULNERABILITY: Arable ploughing No CONTRACT: REMORAL VULNERABILITY: Arable ploughing No DESIGNATION: Scheduled Monument LIST ENTRY NUMBER: 1007321 CONTRON: Extensive significant problems TREND: Declining CONTRON: Extensive significant problems TREND: Declining CONTRON: Extensive significant problems TREND: Declining DESIGNATION: Scheduled Monument LIST ENTRY NUMBER: 1007323 CONTRON: Extensive significant problems TREND: Declining EXTEND: Scheduled Monument LIST ENTRY NUMBER: 1007353 CONTRON: Extensive significant proble	CONDITION:	Extensive significant problems	TREND:	Declining
Round barrow 550m south east of Newbald Lodge, Newbald No DEBIGNATION: Scheduled Monument INTENTITY NUMBER: 1007320 CONDITION: Extensive significant problems TREND: Deckining REINCREL VULBERABILTY: Arable ploughing No No DEMINITY: Arable ploughing New ENTER: No DEMINITY: Arable ploughing New ENTER: No DEMINITY: Arable ploughing New ENTER: Declining DEMINITY: Arable ploughing NEW ENTER: No OWNER TYPE: Private CONTACT: Tammy Whitaker 01904 601880 CONTON Extensive significant problems TBEND: Declining CONTON Extensive significant problems TBEND: Declining CONTON Extensive significant problems TBEND: Declining <td>PRINCIPAL VULNERABILITY:</td> <td>Arable ploughing</td> <td>NEW ENTRY?:</td> <td>No</td>	PRINCIPAL VULNERABILITY:	Arable ploughing	NEW ENTRY?:	No
DesiGNATION:Scheduled MonumentUST ENTRY NUMBER:1007320CONDITION:Extensive significant problemsTRIND:DecliningRRINCPAL VULNERABUTY:Arable ploughingNEW ENTRY:NoOWNER TYPE:PrivateCONTACT:Tammy Whitaker 01904 601880Scheduled MonumentLIST ENTRY NUMBER:1007321DESIGNATION:Scheduled MonumentLIST ENTRY NUMBER:1007321DESIGNATION:Extensive significant problemsTRIND:DecliningRRINCPAL VULNERABUTY:Arable ploughingNEW ENTRY:NoOWNER TYPE:PrivateCONTACT:Tammy Whitaker 01904 601880RRINCPAL VULNERABUTY:Arable ploughingNEW ENTRY:NoOWNER TYPE:PrivateCONTACT:Tammy Whitaker 01904 601880RRINCPAL VULNERABUTY:Arable ploughingNEW ENTRY:NoDESIGNATION:Extensive significant problemsTRIND:DecliningRRINCPAL VULNERABUTY:Arable ploughingNEW ENTRY:NoOWNER TYPE:PrivateCONTACT:Tammy Whitaker 01904 601880RRINCPAL V	OWNER TYPE:	Private	CONTACT:	Tammy Whitaker 01904 601880
CONDITION-Extensive significant problemsTREND:DecliningRINGERAL VULNERABULTY:Arable ploughingNEW UNTRY:NoOWNER TYPE:PrivateCONTACT:Tammy Whitaker 01904 601880ATT. MARE:Round barrow 600m south east of Newbald Lodge, Newbald1007321DESIGNATION:Scheduled MonumentUST ENTRY NUMBER1007321DESIGNATION:Extensive significant problemsRINCIDADecliningSHICHER, VULNERABULTY:Arable ploughingNEW ENTRY:NoOWNER TYPE:PrivateCONTACT:Tammy Whitaker 01904 601880DESIGNATION:Scheduled MonumentUST ENTRY NUMBER1007323DESIGNATION:Scheduled MonumentUST ENTRY NUMBER1007323DESIGNATION:Arable ploughingNEW ENTRY:NoDESIGNATION:Arable ploughingNEW ENTRY:NoDESIGNATION:Scheduled MonumentUST ENTRY NUMBER100733DENDRO<	SITE NAME:	Round barrow 550m south east of Newba	d Lodge, Newbald	
PRINCIPAL VULNERABILITY: Arable ploughing NEW ENTRY: No CONTRACT: Tammy Whitaker 01904 601880 Tammy Whitaker 01904 601880 STEENAME: Round barrow 600m south east of Newbald Lodge, Newbald DocIning DEBRONATION Scheduled Monument UST ENTRY NUMBER 1007321 CONTRACT: Arable ploughing NEW ENTRY: No CONTRACT: Tammy Whitaker 01904 601880 NEW ENTRY: No CONTRACT: Tammy Whitaker 01904 601880 NEW ENTRY: No CONTRACT: Tammy Whitaker 01904 601880 Steps entry: No CONTRACT: Tammy Whitaker 01904 601880 Step entry: No Step entry: Private CONTRACT: Tammy Whitaker 01904 601880 STEENAME: Round barrow 620m south east of Newbald Lodge, Newbald DocIning CONTRACT: Arable ploughing NEW ENTRY: No CONTRACT: Tammy Whitaker 01904 601880 Step entry: No STEENAME: Round barrow 700m north east of Littlewood Lodge, Newbald Contract: Tammy Whitaker 01904 601880 STEENAME:	DESIGNATION:	Scheduled Monument	LIST ENTRY NUMBER:	1007320
DWMERTIPE:PrivateCONTACT:Tammy Whitaker 01904 601880STEEMARDRound barrow 600m south east of Newbald LockVewbaldCONDITIONScheduled MonumentLIST ENTRY NUMBER1007321CONDITIONArable ploughingNEW ENTRY:NoOWNER TYPE:PrivateCONTACT:Tammy Whitaker 01904 601880CONDITIONScheduled MonumentLIST ENTRY NUMBER1007323CONDITIONScheduled MonumentLIST ENTRY NUMBER1007323CONDITIONExtensive significant problemsTEND:DecliningCONDITIONExtensive significant problemsTEND:DecliningCONDITIONExtensive significant problemsCONTACT:Tammy Whitaker 01904 601880OWNER TYPE:PrivateCONTACT:Tammy Whitaker 01904 601880CONDITIONExtensive significant problemsCONTACT:Tammy Whitaker 01904 601880CONDITIONScheduled MonumentLIST ENTRY NUMBER1007353CONDITIONScheduled MonumentUST ENTRY NUMBER1007353CONDITIONExtensive significant problemsTEND:DecliningCONTACT:PrivateCONTACT:Tammy Whitaker 01904 601880CONTACT:PrivateCONTACT:Tammy Whitaker 01904 601880CONTACT:PrivateCONTACT:Tammy Whitaker 01904 601880CONTACT:PrivateCONTACT:Tammy Whitaker 01904 601880CONTACT:PrivateCONTACT:Tammy Whitaker 01904 601880CONTACT:Scheduled MonumentLIST ENTRY NUMBER1036	CONDITION:	Extensive significant problems	TREND:	Declining
STE NAME: ROUND SOLVE ASSOCIATION: SCHEduled Monument LIST ENTRY NUMBER: 1007321 DESIGNATION: Scheduled Monument LIST ENTRY NUMBER: 1007321 Arable ploughing NIM INTRY: NO Arable ploughing CONTACT: Tammy Whitaker 01904 601880 STE NAME: ROUND BATROW 620m south east of Newbald Lodge, Newbald DesignNATION: Scheduled Monument LIST ENTRY NUMBER: 1007323 CONTACT: DesignNATION: Scheduled Monument LIST ENTRY NUMBER: 1007323 CONTACT: Tammy Whitaker 01904 601880 STE NAME: ROUND BATROW 620m south east of Newbald Lodge, Newbald Declining RRINCIPAL VULNERABILITY: Arable ploughing NEW ENTRY: NUMBER: 1007353 STE NAME: ROUND BATROW 700m north east of Littlewood Lodge, Newbald CONTACT: Tammy Whitaker 01904 601880 STE NAME: ROUND BATROW 700m north east of Littlewood Lodge, Newbald CONTACT: Tammy Whitaker 01904 601880 STE NAME: ROUND BATROW 700m north east of Littlewood Lodge, Newbald CONTACT: Tammy Whitaker 01904 601880 STE NAME: ROUND BATROW 700m north east of Littlewood Lodge, Newbald CONTACT: Tammy Whitaker 01904 601880 STE NAME: ROUND BATROW 700m north east of Littlewood Lodge, Newbald CONTACT: Tammy Whitaker 01904 601880 STE NAME: ROUND BATROW 610m east of Blanch Farm, North DATE: No Scheduled Monument LIST ENTRY NUMBER: 1013460 SCHEDUREN VULNERABILITY: Arable ploughing NEW ENTRY: No SCHEDUREN (Scheduled Monument LIST ENTRY NUMBER: 1013460 CONTACT: Tammy Whitaker 01904 601880 STE NAME: BOW batrow 610m east of Blanch Farm, North DATE: NO SCHEDUREN VULNERABILITY: Arable ploughing NEW ENTRY: NUMBER: 1013460 SCHEDUREN VULNERABILITY: Arable ploughing NEW ENTRY: NUMBER: 1013461 SCHEDUREN VU	PRINCIPAL VULNERABILITY:	Arable ploughing	NEW ENTRY?:	No
DEDERNATION: Scheduled Monument LIST ENTRY NUMBER 1007321 CONDITION: Extensive significant problems TREND: Declining REINCIPAL VULNERABILITY: Arable ploughing NEW ENTRY: No OWNER TYPE: Private CONTACT: Tammy Whitaker 01904 601880 STEE NAME: Round barrow 620m south east of Newbald Lodge, Newbald 1007323 CONDITION: Extensive significant problems TREND: Declining CONTACT: Arable ploughing NEW ENTRY: No CONDITION: Extensive significant problems TREND: Declining CONTACT: Arable ploughing NEW ENTRY: No OWNER TYPE: Private CONTACT: Tammy Whitaker 01904 601880 OWNER TYPE: Private CONTACT: Tammy Whitaker 01904 601880 Stre NAME: Round barrow 700m north east of Littlewood Lodge, Newbald LOST ENTRY NUMBER: 1007353 CONTACT: Arable ploughing NEW ENTRY: No Scheduled Monument LIST ENTRY NUMBER: 1013460 CONTACT: Private GONTACT:<	OWNER TYPE:	Private	CONTACT:	Tammy Whitaker 01904 601880
CONDITION: Extensive significant problems TREND: Declining RRINCIPAL VULNERABILITY: Arable ploughing New ENTRY: No STEE NAME: Private CONTACT: Tammy Whitaker 01904 601880 STEE NAME: Round barrow 620m south east of Newbald Lodge, Newbald 1007323 DESIGNATION: Scheduled Monument UIST ENTRY: No CONDITION: Extensive significant problems TREND: Declining CONDITION: Extensive significant problems TREND: Declining CONDITION: Extensive significant problems TREND: No SCHEDUIDHERABILITY: Arable ploughing NEW ENTRY: No DEVENTRY: Private CONTACT: Tammy Whitaker 01904 601880 STEE NAME: Scheduled Monument UST ENTRY NUMBER: 1007353 CONDITION: Extensive significant problems TREND: Declining SCHEDUIDH: Arable ploughing NEW ENTRY: No SCHEDUIDH: Arable ploughing NEW ENTRY: No SCHEDUIDH: Frentry NUMBER:	SITE NAME:	Round barrow 600m south east of Newba	d Lodge, Newbald	
Continue Determine Determine Determine Arable ploughing NEW ENTRY: No DOWNER TYPE: Private CONTACT: Tammy Whitaker 01904 601880 STE NAME Round barrow 620m south east of Newbald Lodge, Newbald UST ENTRY NUMBER: 1007323 DESIGNATION: Scheduled Monument UST ENTRY NUMBER: 1007323 CONTACT: Tammy Whitaker 01904 601880 PRINCIPAL VULNERABILITY: Arable ploughing NEW ENTRY: No OWNER TYPE: Private CONTACT: Tammy Whitaker 01904 601880 STE NAME Round barrow 700m north east of Littlewood Lodge, Newbald UST ENTRY NUMBER: 1007353 DESIGNATION: Scheduled Monument UST ENTRY NUMBER: 1007353 CONTACT: Tammy Whitaker 01904 601880 Stre NAME: Declining CONTACT: Arable ploughing NEW ENTRY: No CONTACT: Tammy Whitaker 01904 601880 Stre NAME: 1007353 CONTACT: Tammy Whitaker 01904 601880 Stre NAME: No CONTACT: Tammy Whitaker 01904 601880 Str	DESIGNATION:	Scheduled Monument	LIST ENTRY NUMBER:	1007321
DWNER TYPE Private CONTACT: Tammy Whitaker 01904 601880 DERIGNATION: Round barrow 620m south east of Newbald Lodge, Newbald 1007323 DERIGNATION: Scheduled Monument UST ENTRY NUMBER 1007323 CONDITION: Extensive significant problems New ENTRY: No RRINCPAL VOLNERABULTY: Arable ploughing New ENTRY: No STE NAME: Round barrow 700m north east of Littlewood Lodge, Newbald ISTE ENTRY NUMBER: 1007353 STE NAME: Scheduled Monument UST ENTRY NUMBER: 1007353 CONDITION: Extensive significant problems TREND: Declining CONTACT: Private 1007353 1007353 CONDITION: Extensive significant problems TREND: Declining CONTACT: Private CONTACT: Tammy Whitaker 01904 601880 CONTACT: Scheduled Monument ISTE ENTRY NUMBER: 1013460 CONTACT: Private CONTACT: Tammy Whitaker 01904 601880 CONTACT: Scheduled Monument ISTE ENTRY NUMBER: 1013460 CONT	CONDITION:	Extensive significant problems	TREND:	Declining
STE NAME Round barrow 620m south east of Newbald Lodge, Newbald DESIGNATION: Scheduled Monument LIST ENTRY NUMBER: 1007323 CONDITION: Extensive significant problems TREND: Declining RRINCIPAL VULNERABILITY: Arable ploughing NEW ENTRY: No OWNER TYPE: Private CONTACT: Tammy Whitaker 01904 601880 DESIGNATION: Scheduled Monument LIST ENTRY NUMBER: 1007353 CONDITION: Scheduled Monument LIST ENTRY NUMBER: 1007353 CONDITION: Scheduled Monument LIST ENTRY NUMBER: 1007353 CONDITION: Extensive significant problems TREND: Declining OWNER TYPE: Private CONTACT: Tammy Whitaker 01904 601880 OWNER TYPE: Bowl barrow 610m east of Blanch Farm, North Dat: Tammy Whitaker 01904 601880 CONDITION: Scheduled Monument LIST ENTRY NUMBER: 1013460 CONDITION: Scheduled Monument LIST ENTRY NUMBER: 1013460 CONDITION: Scheduled Monument LIST ENTRY NUMBER: No CONDITION:	PRINCIPAL VULNERABILITY:	Arable ploughing	NEW ENTRY ?:	No
Designation:Scheduled MonumentList ENTRY NUMBER:1007323CONDITION:Extensive significant problemsTREND:DecliningRRINCIPAL VULNERABILITY:Arable ploughingNEW ENTRY:NoOWNER TYPE:PrivateCONTACT:Tammy Whitaker 01904 601880STE NAME:Round barrow 700m north east of Littlewood Lodge.International Scheduled MonumentInternational Scheduled MonumentDESIGNATION:Scheduled MonumentInternational Scheduled MonumentInternational Scheduled MonumentInternational Scheduled MonumentCONDITION:Extensive significant problemsTREND:DecliningCONTACT:PrivatePrivateOntract:Tammy Whitaker 01904 601880OWNER TYPE:Bowl barrow 610m east of Blanch Farm, North DaltorInternational Scheduled MonumentInternational Scheduled MonumentDESIGNATION:Scheduled MonumentInternational Scheduled MonumentInternational Scheduled MonumentInternational Scheduled MonumentDESIGNATION:Scheduled MonumentInternational Scheduled MonumentInternational Scheduled MonumentInternational Scheduled MonumentOWNER TYPE:PrivateBowl barrow 620m ESE of Blanch Farm, North DaltorScheduled MonumentInternational Scheduled MonumentDESIGNATION:Scheduled MonumentInternational Scheduled MonumentInternational Scheduled MonumentInternational Scheduled MonumentDESIGNATION:Scheduled MonumentInternational Scheduled MonumentInternational Scheduled MonumentInternational Scheduled MonumentDESIGNATION: <td>OWNER TYPE:</td> <td>Private</td> <td>CONTACT:</td> <td>Tammy Whitaker 01904 601880</td>	OWNER TYPE:	Private	CONTACT:	Tammy Whitaker 01904 601880
CONDITION:Extensive significant problemsTREND:DecliningRRINCIPAL VULNERABILITY:Arable ploughingNEW ENTRY:NoOWNER TYPE:PrivateCONTACT:Tammy Whitaker 01904 601880SITE NAME:Round barrow 700m north east of Littlewood Lodge.NewbaldDESIGNATION:Scheduled MonumentLIST ENTRY NUMBER1007353CONDITION:Extensive significant problemsTREND:DecliningCONTACT:Arable ploughingNEW ENTRY:NoOWNER TYPE:PrivateCONTACT:Tammy Whitaker 01904 601880OWNER TYPE:Bool barrow 610m east of Blanch Farm, North DatterScheduled MonumentLIST ENTRY NUMBER:DESIGNATION:Scheduled MonumentLIST ENTRY NUMBER:1013460CONDITION:Extensive significant problemsTREND:DecliningCONDITION:Scheduled MonumentLIST ENTRY NUMBER:1013460CONDITION:Extensive significant problemsCONTACT:Tammy Whitaker 01904 601880OWNER TYPE:PrivateCONTACT:Tammy Whitaker 01904 601880OWNER TYPE:PrivateCONTACT:Tammy Whitaker 01904 601880OWNER TYPE:Bool barrow 620m ESE of Blanch Farm, North DatterScheduled MonumentLIST ENTRY NUMBER:DESIGNATION:Scheduled MonumentLIST ENTRY NUMBER:101361CONTACT:Scheduled MonumentLIST ENTRY NUMBER:101361CONTACT:Scheduled MonumentLIST ENTRY NUMBER:101361CONDITION:Scheduled MonumentLIST ENTRY NUMBER:	SITE NAME:	Round barrow 620m south east of Newba	d Lodge, Newbald	
PRINCIPAL VULNERABILITY: Arable ploughing NEW ENTRY: No OWNER TYPE: Private CONTACT: Tammy Whitaker 01904 601880 SITE NAME: Round barrow 700m north east of Littlewood Lodge, Newbald IO07353 DESIGNATION: Scheduled Monument UST ENTRY NUMBER: 1007353 CONDITION: Extensive significant problems TREND: Declining PRINCIPAL VULNERABILITY: Arable ploughing NEW ENTRY: No OWNER TYPE: Private CONTACT: Tammy Whitaker 01904 601880 SITE NAME: Bowl barrow 610m east of Blanch Farm, North Daltor Tammy Whitaker 01904 601880 SITE NAME: Bowl barrow 610m east of Blanch Farm, North Daltor Io13460 CONDITION: Extensive significant problems TREND: Declining PRINCIPAL VULNERABILITY: Arable ploughing NEW ENTRY: No DESIGNATION: Scheduled Monument LIST ENTRY NUMBER: 1013460 CONDITION: Extensive significant problems TREND: Declining OWNER TYPE: Private CONTACT: Tammy Whitaker 01904 601880 OWNER TYPE: Private CONTACT: Tammy Whitaker 01904 601880 STE NAME: Bowl barrow 620m ESE of Blanch Farm, North Daltor Tammy Whitaker 01904 601880	DESIGNATION:	Scheduled Monument	LIST ENTRY NUMBER:	1007323
OWNER TYPE:PrivatePrivateCONTACT:Tammy Whitaker 01904 601880SITE NAME:Round barrow 700m north east of Littlewood LodgetINSTENTRY NUMBER1007353DESIGNATION:Scheduled MonumentINSTENTRY NUMBER1007353CONDITION:Extensive significant problemsTREND:DecliningCONTACT:Arable ploughingNEW ENTRY:NoOWNER TYPE:PrivateONTACT:Tammy Whitaker 01904 601880SITE NAME:Bowl barrow 610m east of Blanch Farm, North DattINTRY NUMBER:1013460SITE NAME:Scheduled MonumentINSTENTRY NUMBER:1013460CONDITION:Extensive significant problemsNEW ENTRY:NoOWNER TYPE:PrivateOntact:Intry NUMBER:1013460CONDITION:Extensive significant problemsNEW ENTRY:NoOWNER TYPE:Bowl barrow 620m ESE of Blanch Farm, North DattIntry NUMBER:1013461STE NAME:Bowl barrow 620m ESE of Blanch Farm, North DattIntry NUMBER:1013461STE NAME:Bowl barrow 620m ESE of Blanch Farm, North DattIntry NUMBER:1013461STE NAME:Scheduled MonumentIntry NUMBER:1013461STE NAME:Scheduled MonumentIntry NUMBER:1013461STE NAME:Scheduled MonumentIntry NUMBER:Intry NUMBER:STE NAME:Scheduled MonumentIntry NUMBER:Intry NUMBER:STE NAME:Scheduled MonumentIntry NUMBER:Intry NUMBER:STE NAME:Scheduled MonumentIntry NUMBER	CONDITION:	Extensive significant problems	TREND:	Declining
SITE NAME: Round barrow 700m north east of Littlewood Lodge. Newbald DESIGNATION: Scheduled Monument LIST ENTRY NUMBER: 1007353 CONDITION: Extensive significant problems TREND: Declining RRINCIPAL VULNERABILITY: Arable ploughing NEW ENTRY: NO OWNER TYPE: Bowl barrow 610m east of Blanch Farm, North Dature SITE NAME: Bowl barrow 610m east of Blanch Farm, North Dature DESIGNATION: Scheduled Monument LIST ENTRY NUMBER: 1013460 CONDITION: Extensive significant problems TREND: Declining RRINCIPAL VULNERABILITY: Arable ploughing NEW ENTRY: NO OWNER TYPE: Private Control LIST ENTRY NUMBER: 1013460 CONDITION: Arable ploughing NEW ENTRY: NO Scheduled Monument LIST ENTRY NUMBER: 1013460 Declining RRINCIPAL VULNERABILITY: Arable ploughing NEW ENTRY: NO Scheduled Monument LIST ENTRY NUMBER: 1013461 Scheduled Monument LIST ENTRY NUMBER: 1013461 CONDITION: Scheduled Monument LIST ENTRY NUMBER: 1013461 CONDITION: Scheduled Monument LIST ENTRY NUMBER: 1013461 CONTACT: TREND: Declining STET NAME: Bowl barrow 620m ESE of Blanch Farm, North Dature STET NAME: Scheduled Monument LIST ENTRY NUMBER: 1013461 CONDITION: Scheduled Monument LIST ENTRY NUMBER: 1013461 CONDITION: Scheduled Monument North Dature STET NAME: Arable ploughing NEW ENTRY: NUMBER: 1013461 CONDITION: Scheduled Monument North Dature STET NAME: Arable ploughing NEW ENTRY NUMBER: 1013461 CONDITION: Scheduled Monument North Dature STET NAME: North Scheduled Monument North Dature STET NAME: Scheduled Monument North Dature STET NAME: North Scheduled Monument North Dature STET NAME: North Scheduled Monument North Dature STET NAME: North Scheduled Monument North Dature SCHED NORTH Schedule Scheduled Monument North Dature SCHED NORTH Schedule Scheduled Monument North Schedule Sch	PRINCIPAL VULNERABILITY:	Arable ploughing	NEW ENTRY ?:	No
DESIGNATION:Scheduled MonumentLIST ENTRY NUMBER:1007353CONDITION:Extensive significant problemsTREND:DecliningPRINCIPAL VULNERABILITY:Arable ploughingNEW ENTRY:NoOWNER TYPE:PrivateCONTACT:Tammy Whitaker 01904 601880SITE NAME:Bowl barrow 610m east of Blanch Farm, North Dal-ISTE ENTRY NUMBER:1013460DESIGNATION:Scheduled MonumentUST ENTRY NUMBER:1013460CONDITION:Extensive significant problemsTREND:DecliningPRINCIPAL VULNERABILITY:Arable ploughingNEW ENTRY:NoOWNER TYPE:PrivateBowl barrow 620m ESE of Blanch Farm, North Dal-Tammy Whitaker 01904 601880SITE NAME:Bowl barrow 620m ESE of Blanch Farm, North Dal-Scheduled MonumentLIST ENTRY NUMBER:1013461SITE NAME:Bowl barrow 620m ESE of Blanch Farm, North Dal-Scheduled MonumentLIST ENTRY NUMBER:1013461DESIGNATION:Scheduled MonumentLIST ENTRY NUMBER:1013461Integritte Integritte Inte	OWNER TYPE:	Private	CONTACT:	Tammy Whitaker 01904 601880
CONDITION:Extensive significant problemsTREND:DecliningRRINCIPAL VULNERABILITY:Arable ploughingNEW ENTRY?:NoDWWER TYPE:PrivateCONTACT:Tammy Whitaker 01904 601880DWER TYPE:Bowl barrow 610m east of Blanch Farm, North Dal-Ist ENTRY NUMBER:1013460DESIGNATION:Scheduled MonumentIst ENTRY NUMBER:1013460CONDITION:Extensive significant problemsREND:DecliningCONDITION:Arable ploughingNEW ENTRY?:NoDWWER TYPE:PrivateCONTACT:Tammy Whitaker 01904 601880DWWER TYPE:PrivateScheduled MonumentIst ENTRY NUMBER:1013461DWWER TYPE:Scheduled MonumentIst ENTRY NUMBER:1013461DWWER TYPE:Scheduled MonumentIst ENTRY NUMBER:1013461DESIGNATION:Scheduled MonumentIst ENTRY NUMBER:1013461DESIGNATION:Extensive significant problemsIst ENTRY NUMBER:1013461CONDITION:Arable ploughingNEW ENTRY:NoDESIGNATION:Kensive significant problemsIst ENTRY NUMBER:1013461CONDITION:Arable ploughingNEW ENTRY:No	ITE NAME:	Round barrow 700m north east of Littlewe	ood Lodge, Newbald	
PRINCIPAL VULNERABILITY:Arable ploughingNEW ENTRY?:NoOWNER TYPE:PrivateCONTACT:Tammy Whitaker 01904 601880STIE NAME:Bowl barrow 610m east of Blanch Farm, North Dal-DESIGNATION:Scheduled MonumentUST ENTRY NUMBER:1013460CONDITION:Extensive significant problemsTREND:DecliningPRINCIPAL VULNERABILITY:Arable ploughingNEW ENTRY?:NoOWNER TYPE:Bowl barrow 620m ESE of Blanch Farm, North Dal-Tammy Whitaker 01904 601880STIE NAME:Bowl barrow 620m ESE of Blanch Farm, North Dal-Tammy Whitaker 01904 601880STIE NAME:Scheduled MonumentLIST ENTRY NUMBER:1013461DESIGNATION:Scheduled MonumentIST ENTRY NUMBER:1013461CONDITION:Scheduled MonumentIST ENTRY NUMBER:1013461CONDITION:Scheduled MonumentIST ENTRY NUMBER:1013461CONDITION:Extensive significant problemsTREND:DecliningCONDITION:Extensive significant problemsNEW ENTRY?:No	DESIGNATION:	Scheduled Monument	LIST ENTRY NUMBER:	1007353
OWNER TYPE:PrivatePrivateCONTACT:Tammy Whitaker 01904 601880SITE NAME:Bowl barrow 610m east of Blanch Farm, North DatIIST ENTRY NUMBER:1013460DESIGNATION:Scheduled MonumentIIST ENTRY NUMBER:1013460CONDITION:Extensive significant problemsTREND:DecliningPRINCIPAL VULNERABILITY:Arable ploughingNEW ENTRY:NoOWNER TYPE:PrivateBowl barrow 620m ESE of Blanch Farm, North DatTammy Whitaker 01904 601880SITE NAME:Bowl barrow 620m ESE of Blanch Farm, North DatIIST ENTRY NUMBER:1013461ONDITION:Scheduled MonumentIIST ENTRY NUMBER:1013461CONDITION:Extensive significant problemsTREND:DecliningCONDITION:Kensive significant problemsNEW ENTRY:No	CONDITION:	Extensive significant problems	TREND:	Declining
Bowl barrow 610m east of Blanch Farm, North Dalt Design ATION: Scheduled Monument LIST ENTRY NUMBER: 1013460 CONDITION: Extensive significant problems TREND: Declining PRINCIPAL VULNERABILITY: Arable ploughing New ENTRY: No OWNER TYPE: Bowl barrow 620m ESE of Blanch Farm, North Dalt Tentry NUMBER: 1013461 Stre NAME: Bowl barrow 620m ESE of Blanch Farm, North Dalt Tentry NUMBER: 1013461 Design ATION: Scheduled Monument LIST ENTRY NUMBER: I013461 OCONDITION: Extensive significant problems LIST ENTRY NUMBER: I013461 OPENDITION: Extensive significant problems LIST ENTRY NUMBER: I013461 OPENDITION: Extensive significant problems REND: Declining REND: Declining No Declining REND: Declining No Declining	PRINCIPAL VULNERABILITY:	Arable ploughing	NEW ENTRY?:	No
DESIGNATION:Scheduled MonumentLIST ENTRY NUMBER:1013460CONDITION:Extensive significant problemsTREND:DecliningPRINCIPAL VULNERABILITY:Arable ploughingNEW ENTRY?:NoOWNER TYPE:PrivateCONTACT:Tammy Whitaker 01904 601880SITE NAME:Bowl barrow 620m ESE of Blanch Farm, North DatumentIJST ENTRY NUMBER:1013461DESIGNATION:Scheduled MonumentIJST ENTRY NUMBER:1013461CONDITION:Extensive significant problemsTREND:DecliningPRINCIPAL VULNERABILITY:Arable ploughingNEW ENTRY?:No	OWNER TYPE:	Private	CONTACT:	Tammy Whitaker 01904 601880
CONDITION:Extensive significant problemsTREND:DecliningPRINCIPAL VULNERABILITY:Arable ploughingNEW ENTRY?:NoDYNER TYPE:PrivateCONTACT:Tammy Whitaker 01904 601880STIE NAME:Bowl barrow 620m ESE of Blanch Farm, North Dal-VDESIGNATION:Scheduled MonumentLIST ENTRY NUMBER:1013461CONDITION:Extensive significant problemsTREND:DecliningCONDITION:Arable ploughingNEW ENTRY?:No	SITE NAME:	Bowl barrow 610m east of Blanch Farm, N	orth Dalton	
PRINCIPAL VULNERABILITY: Arable ploughing NEW ENTRY?: No OWNER TYPE: Private CONTACT: Tammy Whitaker 01904 601880 SITE NAME: Bowl barrow 620m ESE of Blanch Farm, North Daltor Ist ENTRY NUMBER: 1013461 DESIGNATION: Scheduled Monument Ist ENTRY NUMBER: 1013461 CONDITION: Extensive significant problems TREND: Declining PRINCIPAL VULNERABILITY: Arable ploughing NEW ENTRY?: No	DESIGNATION:	Scheduled Monument	LIST ENTRY NUMBER:	1013460
OWNER TYPE:PrivateCONTACT:Tammy Whitaker 01904 601880SITE NAME:Bowl barrow 620m ESE of Blanch Farm, North DaltonIST ENTRY NUMBER:1013461DESIGNATION:Scheduled MonumentIST ENTRY NUMBER:1013461CONDITION:Extensive significant problemsTREND:DecliningPRINCIPAL VULNERABILITY:Arable ploughingNEW ENTRY:No			TREND:	Declining
Bowl barrow 620m ESE of Blanch Farm, North Dalter DESIGNATION: Scheduled Monument CONDITION: Extensive significant problems PRINCIPAL VULNERABILITY: Arable ploughing	CONDITION:	Extensive significant problems		
DESIGNATION: Scheduled Monument LIST ENTRY NUMBER: 1013461 CONDITION: Extensive significant problems TREND: Declining PRINCIPAL VULNERABILITY: Arable ploughing NEW ENTRY: No			NEW ENTRY ?:	No
CONDITION: Extensive significant problems TREND: Declining PRINCIPAL VULNERABILITY: Arable ploughing NEW ENTRY: No	PRINCIPAL VULNERABILITY:	Arable ploughing		
PRINCIPAL VULNERABILITY: Arable ploughing NEW ENTRY?: No	PRINCIPAL VULNERABILITY: OWNER TYPE:	Arable ploughing Private	CONTACT:	
1 0 0	PRINCIPAL VULNERABILITY: OWNER TYPE: SITE NAME:	Arable ploughing Private Bowl barrow 620m ESE of Blanch Farm, N	CONTACT:	Tammy Whitaker 01904 601880
OWNER TYPE: Private CONTACT: Tammy Whitaker 01904 601880	PRINCIPAL VULNERABILITY: OWNER TYPE: SITE NAME: DESIGNATION:	Arable ploughing Private Bowl barrow 620m ESE of Blanch Farm, N Scheduled Monument	CONTACT: Orth Dalton LIST ENTRY NUMBER:	Tammy Whitaker 01904 601880
	CONDITION: PRINCIPAL VULNERABILITY: OWNER TYPE: SITE NAME: DESIGNATION: CONDITION: PRINCIPAL VULNERABILITY:	Arable ploughing Private Bowl barrow 620m ESE of Blanch Farm, N Scheduled Monument Extensive significant problems	CONTACT: Orth Dalton LIST ENTRY NUMBER: TREND:	Tammy Whitaker 01904 601880

PRIORITY CATEGORIES

Immediate risk of further rapid deterioration or loss of fabric; no А

B Immediate risk of further rapid deterioration or loss of fabric; solution agreed.
 C Slow decay; no solution agreed.

 D Slow decay; solution agreed but F not yet implemented.
 E Under repair or in fair to good repair, but no user identified; or under threat of vacancy with no obvious new user (applicable only to buildings capable of beneficial use) use).

Repair scheme in progress and (where applicable) end use or user identified; functionally redundant buildings with new use agreed but not yet implemented.

NOTE Last year's priority category is shown in brackets, otherwise 'New entry' is noted.

- CA Conservation Area LB Listed Building LPA Local Planning Authon NP National Park RPG Registered Park and 0 SM Scheduled Monumen UA Unitary Authority WHS World Heritage Site Conservation Area Listed Building Local Planning Authority National Park Registered Park and Garden Scheduled Monument

ILMTAGE AT MISK 20137 TOK			
SITE NAME:	Bowl barrow 600m ESE of Blanch Farm, North Dal	ton / Warter	
DESIGNATION:	Scheduled Monument	LIST ENTRY NUMBER:	1013463
CONDITION:	Extensive significant problems	Declining	
PRINCIPAL VULNERABILITY:	Arable ploughing	No	
OWNER TYPE:	Private	CONTACT:	Tammy Whitaker 01904 601880
SITE NAME:	Paull Point Battery, coastal artillery battery and Sub	omarine Mining Esta	blishment, Paull
DESIGNATION:	Scheduled Monument, LB grade II, part in CA	LIST ENTRY NUMBER:	1020425
CONDITION:	Generally unsatisfactory with major localised problems	TREND:	Declining
PRINCIPAL VULNERABILITY:	Coastal erosion	NEW ENTRY?:	No
OWNER TYPE:	Private	CONTACT:	Tammy Whitaker 01904 601880
SITE NAME:	Paull Holme moated site and tower, Paull		
DESIGNATION:	Scheduled Monument and Listed Building grade I	LIST ENTRY NUMBER:	1007875 and 1366242
CONDITION:	Generally satisfactory but with significant localised problems	TREND:	Declining
PRINCIPAL VULNERABILITY:	Drainage/dewatering	NEW ENTRY?:	No
OWNER TYPE:	Private	CONTACT:	Tammy Whitaker 01904 601880
SITE NAME:	Earthwork on the Sheepwalk stretching north from	n Wold Gate for 53	0yds (480m), Rudston
DESIGNATION:	Scheduled Monument	LIST ENTRY NUMBER:	1005223
CONDITION:	Extensive significant problems	TREND:	Declining
PRINCIPAL VULNERABILITY:	Arable ploughing	NEW ENTRY ?:	No
OWNER TYPE:	Private	CONTACT:	Tammy Whitaker 01904 601880
SITE NAME:	Roman villa site, Rudston		
DESIGNATION:	Scheduled Monument	LIST ENTRY NUMBER:	1005222
CONDITION:	Extensive significant problems	TREND:	Declining
PRINCIPAL VULNERABILITY:	Arable ploughing	NEW ENTRY?:	No
OWNER TYPE:	Private	CONTACT:	Tammy Whitaker 01904 601880
SITE NAME:	Rudston Beacon and round barrows to east, Rudst	on	
DESIGNATION:	Scheduled Monument	LIST ENTRY NUMBER:	1005231
CONDITION:	Extensive significant problems	TREND:	Declining
PRINCIPAL VULNERABILITY:	Arable ploughing	NEW ENTRY?:	No
OWNER TYPE:	Private	CONTACT:	Tammy Whitaker 01904 601880
SITE NAME:	Bowl barrow 550m south of High Wold Farm, Sand	cton	
DESIGNATION:	Scheduled Monument	LIST ENTRY NUMBER:	1012102
CONDITION:	Extensive significant problems	TREND:	Declining
PRINCIPAL VULNERABILITY:	Arable ploughing	NEW ENTRY?:	No
OWNER TYPE:	Private	CONTACT:	Tammy Whitaker 01904 601880
SITE NAME:	Moated monastic grange 300m south west of Wins	etts Farm, Skeffling	
DESIGNATION:	Scheduled Monument	LIST ENTRY NUMBER:	1015309
CONDITION:	Extensive significant problems	TREND:	Declining
PRINCIPAL VULNERABILITY:	Arable ploughing	NEW ENTRY?:	No

PRIORITY CATEGORIES

Immediate risk of further rapid deterioration or loss of fabric; no А

Immediate risk of further rapid deterioration or loss of fabric; solution agreed but not yet В

implemented. C Slow decay; no solution agreed.

 D Slow decay; solution agreed but F not yet implemented.
 E Under repair or in fair to good repair, but no user identified; or under threat of vacancy with no obvious new user (applicable only to buildings capable of beneficial use) use).

Repair scheme in progress and (where applicable) end use or user identified; functionally redundant buildings with new use agreed but not yet implemented.

NOTE Last year's priority category is shown in brackets, otherwise 'New entry' is noted.

- CA Conservation Area LB Listed Building LPA Local Planning Authon NP National Park RPG Registered Park and 0 SM Scheduled Monumen UA Unitary Authority WHS World Heritage Site
 - Conservation Area Listed Building Local Planning Authority National Park Registered Park and Garden Scheduled Monument

SITE NAME:	Hallgarth medieval hall and moat, Skipsea		
DESIGNATION:	Scheduled Monument	LIST ENTRY NUMBER:	1013705
CONDITION:	Generally unsatisfactory with major localised problems	TREND:	Declining
PRINCIPAL VULNERABILITY:	Drainage/dewatering	NEW ENTRY?:	No
OWNER TYPE:	Private	CONTACT:	Tammy Whitaker 01904 601880
SITE NAME:	Royal Observer Corps underground monitoring po Southfield House, Skipsea	ost and World War	ll visual spotting post, 200m north c
DESIGNATION:	Scheduled Monument	LIST ENTRY NUMBER:	1021192
CONDITION:	Generally unsatisfactory with major localised problems	TREND:	Declining
PRINCIPAL VULNERABILITY:	Animal burrowing - extensive	NEW ENTRY?:	No
OWNER TYPE:	Private	CONTACT:	Tammy Whitaker 01904 601880
SITE NAME:	Skipsea Castle: 11th century motte and bailey castl	e and inland harbou	ur, Skipsea
DESIGNATION:	Scheduled Monument	LIST ENTRY NUMBER:	1011212
CONDITION:	Generally satisfactory but with significant localised problems	TREND:	Declining
PRINCIPAL VULNERABILITY:	Drainage/dewatering	NEW ENTRY?:	No
OWNER TYPE:	Private	CONTACT:	Tammy Whitaker 01904 601880
SITE NAME:	Moated site, fishponds and associated earthworks a	at Manor House, Sk	kirpenbeck
DESIGNATION:	Scheduled Monument	LIST ENTRY NUMBER:	1015614
CONDITION:	Generally satisfactory but with significant localised problems	TREND:	Declining
PRINCIPAL VULNERABILITY:	Drainage/dewatering	NEW ENTRY?:	No
OWNER TYPE:	Private	CONTACT:	Tammy Whitaker 01904 601880
SITE NAME:	Round barrow 1300m east of Life Hill, Sledmere		
DESIGNATION:	Scheduled Monument	LIST ENTRY NUMBER:	1007858
CONDITION:	Extensive significant problems	TREND:	Declining
PRINCIPAL VULNERABILITY:	Arable ploughing	NEW ENTRY?:	No
OWNER TYPE:	Private	CONTACT:	Tammy Whitaker 01904 601880
SITE NAME:	Round barrow 1400m east of Life Hill, Sledmere		
DESIGNATION:	Scheduled Monument	LIST ENTRY NUMBER:	1007859
CONDITION:	Extensive significant problems	TREND:	Declining
PRINCIPAL VULNERABILITY:	Arable ploughing	NEW ENTRY?:	No
OWNER TYPE:	Private	CONTACT:	Tammy Whitaker 01904 601880
SITE NAME:	Round barrow 1650m east of Life Hill, Sledmere		
DESIGNATION:	Scheduled Monument	LIST ENTRY NUMBER:	1007860
CONDITION:	Extensive significant problems	TREND:	Declining
PRINCIPAL VULNERABILITY:	Arable ploughing	NEW ENTRY?:	No
OWNER TYPE:	Private	CONTACT:	Tammy Whitaker 01904 601880

PRIORITY CATEGORIES

Immediate risk of further rapid deterioration or loss of fabric; no А

- B Immediate risk of further rapid deterioration or loss of fabric; solution agreed.
 C Slow decay; no solution agreed.

 D Slow decay; solution agreed but F not yet implemented.
 E Under repair or in fair to good repair, but no user identified; or under threat of vacancy with no obvious new user (applicable only to buildings capable of beneficial use) use).

Repair scheme in progress and (where applicable) end use or user identified; functionally redundant buildings with new use agreed but not yet implemented.

NOTE Last year's priority category is shown in brackets, otherwise 'New entry' is noted.

- CA Conservation Area LB Listed Building LPA Local Planning Authon NP National Park RPG Registered Park and 0 SM Scheduled Monumen UA Unitary Authority WHS World Heritage Site Conservation Area Listed Building Local Planning Authority National Park Registered Park and Garden Scheduled Monument

SITE NAME:	Kings Manor moated site, 450m south of Little Lon	don, Snaith and Co	wick	
DESIGNATION:	Scheduled Monument	LIST ENTRY NUMBER:	1015307	
CONDITION:	Generally unsatisfactory with major localised problems	TREND:	Declining	
PRINCIPAL VULNERABILITY:	Scrub/tree growth	NEW ENTRY?:	No	
OWNER TYPE:	Private	CONTACT:	Tammy Whitaker 01904 601880	
SITE NAME:	Stone Creek Heavy Anti-aircraft gunsite, at Sunk Is	land Clough, Sunk I	sland	
DESIGNATION:	Scheduled Monument, CA	LIST ENTRY NUMBER:	1020187	
CONDITION:	Generally satisfactory but with significant localised problems	TREND:	Declining	
PRINCIPAL VULNERABILITY:	Collapse	NEW ENTRY?:	No	
OWNER TYPE:	Other	CONTACT:	Tammy Whitaker 01904 601880	
SITE NAME:	Moated site at St Lois Farm, Sutton upon Derwent			
DESIGNATION:	Scheduled Monument	LIST ENTRY NUMBER:	1007818	
CONDITION:	Generally satisfactory but with significant localised problems	TREND:	Declining	
PRINCIPAL VULNERABILITY:	Scrub/tree growth	NEW ENTRY?:	No	
OWNER TYPE:	Private	CONTACT:	Tammy Whitaker 01904 601880	
SITE NAME:	Willy Howe round barrow, Thwing / Burton Fleming			
DESIGNATION:	Scheduled Monument	LIST ENTRY NUMBER:	1008040	
CONDITION:	Generally satisfactory but with significant localised problems	TREND:	Declining	
PRINCIPAL VULNERABILITY:	Arable clipping	NEW ENTRY?:	No	
OWNER TYPE:	Private	CONTACT:	Tammy Whitaker 01904 601880	
SITE NAME:	Hall Garth moated site, associated drainage channe	ls and fishpond, Tw	vin Rivers	
DESIGNATION:	Scheduled Monument	LIST ENTRY NUMBER:	1013190	
CONDITION:	Generally satisfactory but with significant localised problems	TREND:	Declining	
PRINCIPAL VULNERABILITY:	Drainage/dewatering	NEW ENTRY?:	No	
OWNER TYPE:	Private	CONTACT:	Tammy Whitaker 01904 601880	
SITE NAME:	Bowl barrow 170m north west of Farberry Garth F	arm, Warter		
DESIGNATION:	Scheduled Monument	LIST ENTRY NUMBER:	1013471	
CONDITION:	Extensive significant problems	TREND:	Declining	
PRINCIPAL VULNERABILITY:	Arable ploughing	NEW ENTRY?:	No	
OWNER TYPE:	Private	CONTACT:	Tammy Whitaker 01904 601880	
SITE NAME:	Bowl barrow 210m south east of Blanch Farm, Wa	rter		
DESIGNATION:	Scheduled Monument	LIST ENTRY NUMBER:	1013456	
CONDITION:	Extensive significant problems	TREND:	Declining	
PRINCIPAL VULNERABILITY:	Arable ploughing	NEW ENTRY?:	No	
OWNER TYPE:	Private	CONTACT:	Tammy Whitaker 01904 601880	

PRIORITY CATEGORIES

Immediate risk of further rapid deterioration or loss of fabric; no А

- B Immediate risk of further rapid deterioration or loss of fabric; solution agreed.
 C Slow decay; no solution agreed.

 D Slow decay; solution agreed but F not yet implemented.
 E Under repair or in fair to good repair, but no user identified; or under threat of vacancy with no obvious new user (applicable only to buildings capable of beneficial use) use).

Repair scheme in progress and (where applicable) end use or user identified; functionally redundant buildings with new use agreed but not yet implemented.

NOTE Last year's priority category is shown in brackets, otherwise 'New entry' is noted.

- CA Conservation Area LB Listed Building LPA Local Planning Authon NP National Park RPG Registered Park and 0 SM Scheduled Monumen UA Unitary Authority WHS World Heritage Site Conservation Area Listed Building Local Planning Authority National Park Registered Park and Garden Scheduled Monument

SITE NAME:	Bowl barrow 290m south east of Blanch F	arm, Warter	
DESIGNATION:	Scheduled Monument	LIST ENTRY NUMBER:	1013457
CONDITION:	Extensive significant problems	TREND:	Declining
PRINCIPAL VULNERABILITY:	Arable ploughing	NEW ENTRY?:	No
OWNER TYPE:	Private CONTACT: Tammy Whitaker 01904 6		Tammy Whitaker 01904 601880
SITE NAME:	Bowl barrow 500m east of Blanch Farm, V	Varter	
DESIGNATION:	Scheduled Monument	LIST ENTRY NUMBER:	1013459
CONDITION:	Extensive significant problems	TREND:	Declining
PRINCIPAL VULNERABILITY:	Arable ploughing	NEW ENTRY?:	No
OWNER TYPE:	Private	CONTACT:	Tammy Whitaker 01904 601880
SITE NAME:	Bowl barrow 560m NNW of Farberry Ga	rth Farm, Warter	
DESIGNATION:	Scheduled Monument	LIST ENTRY NUMBER:	1013467
CONDITION:	Extensive significant problems	TREND:	Declining
PRINCIPAL VULNERABILITY:	Arable ploughing	NEW ENTRY?:	No
OWNER TYPE:	Private	CONTACT:	Tammy Whitaker 01904 601880
SITE NAME:	Bowl barrow 720m NNW of Farberry Ga	rth Farm, Warter	
DESIGNATION:	Scheduled Monument	LIST ENTRY NUMBER:	1013466
CONDITION:	Extensive significant problems	TREND:	Declining
PRINCIPAL VULNERABILITY:	Arable ploughing	NEW ENTRY ?:	No
OWNER TYPE:	Private	CONTACT:	Tammy Whitaker 01904 601880
SITE NAME:	Bowl barrow 760m NNE of Farberry Gart	th Farm, Warter	
DESIGNATION:	Scheduled Monument	LIST ENTRY NUMBER:	1013465
CONDITION:	Extensive significant problems	TREND:	Declining
PRINCIPAL VULNERABILITY:	Arable ploughing	NEW ENTRY?:	No
OWNER TYPE:	Private	CONTACT:	Tammy Whitaker 01904 601880
SITE NAME:	Round barrow 100m south west of Cobda	ale Farm, Warter	
DESIGNATION:	Scheduled Monument	LIST ENTRY NUMBER:	1011895
CONDITION:	Extensive significant problems	TREND:	Declining
PRINCIPAL VULNERABILITY:	Arable ploughing	NEW ENTRY?:	No
OWNER TYPE:	Private	CONTACT:	Tammy Whitaker 01904 601880
SITE NAME:	Round barrow 400m north west of Cobda	ale Farm, Warter	
DESIGNATION:	Scheduled Monument	LIST ENTRY NUMBER:	1012508
CONDITION:	Extensive significant problems	TREND:	Declining
PRINCIPAL VULNERABILITY:	Arable ploughing	NEW ENTRY?:	No
OWNER TYPE:	Private	CONTACT:	Tammy Whitaker 01904 601880
SITE NAME:	Round barrow 450m north east of Blanch	Farm, Warter	
DESIGNATION:	Scheduled Monument	LIST ENTRY NUMBER:	1011906
CONDITION:	Extensive significant problems	TREND:	Declining
PRINCIPAL VULNERABILITY:	Arable ploughing	NEW ENTRY?:	No

PRIORITY CATEGORIES

Immediate risk of further rapid deterioration or loss of fabric; no А

B Immediate risk of further rapid deterioration or loss of fabric; solution agreed.
 C Slow decay; no solution agreed.

 D Slow decay; solution agreed but F not yet implemented.
 E Under repair or in fair to good repair, but no user identified; or under threat of vacancy with no obvious new user (applicable only to buildings capable of beneficial use) use).

Repair scheme in progress and (where applicable) end use or user identified; functionally redundant buildings with new use agreed but not yet implemented.

NOTE Last year's priority category is shown in brackets, otherwise 'New entry' is noted.

- CA Conservation Area LB Listed Building LPA Local Planning Authon NP National Park RPG Registered Park and 0 SM Scheduled Monumen UA Unitary Authority WHS World Heritage Site Conservation Area Listed Building Local Planning Authority National Park Registered Park and Garden Scheduled Monument

SITE NAME:	Round barrow 520m south of Warren Farm, Wart	ter	
DESIGNATION:	Scheduled Monument	LIST ENTRY NUMBER:	1011890
CONDITION:	Extensive significant problems	TREND:	Declining
PRINCIPAL VULNERABILITY:	Arable ploughing	NEW ENTRY?:	No
OWNER TYPE:	Private	CONTACT:	Tammy Whitaker 01904 601880
SITE NAME:	Round barrow 915m north east of Dalton Gates F	arm, Warter	
DESIGNATION:	Scheduled Monument	LIST ENTRY NUMBER:	1011911
CONDITION:	Extensive significant problems	TREND:	Declining
PRINCIPAL VULNERABILITY:	Arable ploughing	NEW ENTRY?:	No
OWNER TYPE:	Private	CONTACT:	Tammy Whitaker 01904 601880
SITE NAME:	Round barrow 930m north east of Dalton Gates F	arm, Warter	
designation:	Scheduled Monument	LIST ENTRY NUMBER:	1011910
CONDITION:	Extensive significant problems	TREND:	Declining
PRINCIPAL VULNERABILITY:	Arable ploughing	NEW ENTRY?:	No
OWNER TYPE:	Private	CONTACT:	Tammy Whitaker 01904 601880
SITE NAME:	Round barrow on Thirty Acres, Warter		
DESIGNATION:	Scheduled Monument	LIST ENTRY NUMBER:	1011908
CONDITION:	Extensive significant problems	TREND:	Declining
PRINCIPAL VULNERABILITY:	Arable ploughing	NEW ENTRY ?:	No
OWNER TYPE:	Private	CONTACT:	Tammy Whitaker 01904 601880
SITE NAME:	Section of linear boundary dyke between Sylvan Da Warter	ale and Warren Far	m, north west of Coldwold Farm,
DESIGNATION:	Scheduled Monument	LIST ENTRY NUMBER:	1016191
CONDITION:	Generally satisfactory but with significant localised problems	TREND:	Declining
PRINCIPAL VULNERABILITY:	Arable clipping	NEW ENTRY ?:	No
OWNER TYPE:	Private	CONTACT:	Tammy Whitaker 01904 601880
SITE NAME:	Two bowl barrows 300m south east of Blanch Farr	m, Warter	
DESIGNATION:	Scheduled Monument	LIST ENTRY NUMBER:	1013458
CONDITION:	Extensive significant problems	TREND:	Declining
PRINCIPAL VULNERABILITY:	Arable ploughing	NEW ENTRY?:	No
OWNER TYPE:	Private	CONTACT:	Tammy Whitaker 01904 601880
SITE NAME:	Two bowl barrows 500m north west of Farberry G	Garth Farm, Warter	r
DESIGNATION:	Scheduled Monument	LIST ENTRY NUMBER:	1013470
CONDITION:	Extensive significant problems	TREND:	Declining
PRINCIPAL VULNERABILITY:	Arable ploughing	NEW ENTRY?:	No
OWNER TYPE:	Private	CONTACT:	Tammy Whitaker 01904 601880
SITE NAME:	Two round barrows 820m north east of Dalton Ga	ates Farm, Warter	
DESIGNATION:	Scheduled Monument	LIST ENTRY NUMBER:	1011912
CONDITION:	Extensive significant problems	TREND:	Declining
		NEW ENTRY?:	No
PRINCIPAL VULNERABILITY:	Arable ploughing		110

PRIORITY CATEGORIES

Immediate risk of further rapid deterioration or loss of fabric; no А

B Immediate risk of further rapid deterioration or loss of fabric; solution agreed.
 C Slow decay; no solution agreed.

 D Slow decay; solution agreed but F not yet implemented.
 E Under repair or in fair to good repair, but no user identified; or under threat of vacancy with no obvious new user (applicable only to buildings capable of beneficial use) use).

Repair scheme in progress and (where applicable) end use or user identified; functionally redundant buildings with new use agreed but not yet implemented.

NOTE Last year's priority category is shown in brackets, otherwise 'New entry' is noted.

- CA Conservation Area LB Listed Building LPA Local Planning Authon NP National Park RPG Registered Park and 0 SM Scheduled Monumen UA Unitary Authority WHS World Heritage Site
 - Conservation Area Listed Building Local Planning Authority National Park Registered Park and Garden Scheduled Monument

SITE NAME:	Haltemprice Aug	ustinian priory, Willerby		
DESIGNATION:	Scheduled Monur	ment and Listed Building grade II*	LIST ENTRY NUMBER:	1019825 and 1103364
CONDITION:	Extensive significa	ant problems	TREND:	Declining
PRINCIPAL VULNERABILITY:	Arable ploughing		NEW ENTRY?:	No
OWNER TYPE:	Private		CONTACT:	Tammy Whitaker 01904 601880
SITE NAME:	Bowl barrow 580	Om west of High Fordon Farm, Wo	old Newton	
DESIGNATION:	Scheduled Monur	ment	LIST ENTRY NUMBER:	1007743
CONDITION:	Extensive significa	ant problems	TREND:	Declining
PRINCIPAL VULNERABILITY:	Arable ploughing		NEW ENTRY?:	No
OWNER TYPE:	Private		CONTACT:	Tammy Whitaker 01904 601880
SITE NAME:	Bowl barrow 600	Om west of High Fordon Farm, Wo	old Newton	
DESIGNATION:	Scheduled Monur	ment	LIST ENTRY NUMBER:	1007742
CONDITION:	Extensive significa	ant problems	TREND:	Declining
PRINCIPAL VULNERABILITY:	Arable ploughing		NEW ENTRY?:	No
OWNER TYPE:	Private		CONTACT:	Tammy Whitaker 01904 601880
site name:	Hall Garth moate	ed site south of Beverley Minster,	Woodmansey / Bev	verley
DESIGNATION:	Scheduled Monur	ment, CA	LIST ENTRY NUMBER:	1008122
CONDITION:	Generally satisfac problems	tory but with significant localised	TREND:	Declining
PRINCIPAL VULNERABILITY:	Drainage/dewate	ering	NEW ENTRY?:	No
OWNER TYPE:	Private		CONTACT:	Tammy Whitaker 01904 601880
	SITE NAME:	Thwaite Hall, Cottingham		a developed mainly in the 1870s/80s, bu
	designation:	Registered Park and Garden grade II, CA	the University Co	nid C20 to provide accommodation for ollege of Hull. Grounds partly developed rden. Problems with flood damage in 200
	CONDITION:	Generally satisfactory but with significant localised problems	and drainage problems are affecting mature plan lawns around the lake.	
L Start	VULNERABILITY:	High		
Low All	TREND:	Declining		
	NEW ENTRY?:	No		
) English Heritage	OWNER TYPE:	Private		
	LIST ENTRY NUMBER:	1000137	Contact: Tammy	Whitaker 01904 601880
	SITE NAME:	Londesborough Park,	Gardens laid out	in the late C17 wholly or partly by Robe



© English Heritage

SITE NAME:	Londesborough Park, Londesborough	Gardens laid out in the late C17 wholly or partly by Robert Hooke for the first Lord Burlington, with alterations and	
	DESIGNATION:	Registered Park and Garden grade II*, 4 LBs, part in CA	additions by the third Lord Burlington in the early to mid C18. Park with avenues of early C18 date with earlier origins. Kitchen garden of 1730-5 with cascades and
	CONDITION:	Generally satisfactory but with significant localised problems	entrances aligned with parkland avenues. Extensive parkland requiring more detailed study of historic development of the planting design, key avenues and vistas.
	VULNERABILITY:	High	Structures in walled garden in state of deterioration.
444	TREND:	Declining	
	NEW ENTRY?:	No	
	OWNER TYPE:	Private, multiple owners	
	LIST ENTRY NUMBER:	1000924	Contact: Tammy Whitaker 01904 601880

PRIORITY CATEGORIES

- Immediate risk of further rapid deterioration or loss of fabric; no А
- Immediate risk of further rapid deterioration or loss of fabric; solution agreed but not yet В
- implemented. C Slow decay; no solution agreed.

use).

D Slow decay; solution agreed but F not yet implemented.
 E Under repair or in fair to good repair, but no user lidentified; or under threat of vacancy with no obvious new user (applicable only to buildings capable of beneficial use)

Repair scheme in progress and (where applicable) end use or user identified; functionally redundant buildings with new use agreed but not yet implemented.

NOTE Last year's priority category is shown in brackets, otherwise 'New entry' is noted.

- CA Conservation Area LB Listed Building LPA Local Planning Authon NP National Park RPG Registered Park and 0 SM Scheduled Monumen UA Unitary Authority WHS World Heritage Site Conservation Area Listed Building Local Planning Authority National Park Registered Park and Garden Scheduled Monument

HERITAGE AT RISK 2013 / YORKSHIRE / EAST RIDING OF YORKSHIRE (UA) / KINGSTON UPON HULL, CITY OF (UA)

1000035

i.			
1			
12.2			
	ANG IN	-	an El
ter N		a statement	- Street of Street
÷.	小市市		- N
100 C 10			The second
1	1 m 1	312	A COL COL
1			
		STATISTICS AND	-
		50 10	STR.

LIST ENTRY NUMBER:

SITE NAME:	Battle of Stamford Bridge, Stamford Bridge	Three week Harold defe
DESIGNATION:	Registered Battlefield	on the River Bridge grew
CONDITION:	Generally satisfactory but with minor localised problems	battlefield re
VULNERABILITY:	High	
TREND:	Declining	
PRIORITY CATEGORY:	A	
OWNER TYPE:	Private	

ks before the Battle of Hastings (1066) King eated a Norwegian army at this crossing point er Derwent. The modern settlement of Stamford v markedly in the later C20 and little of the remains undeveloped.

Contact: Tammy Whitaker 01904 601880

© Battlefields Trust

SITE NAME:	Bridlington Quay, Bridlington		
DESIGNATION:	Conservation Area, 19 LBs	NEW ENTRY?:	No
CONDITION:	Very bad	TREND:	Improving
VULNERABILITY:	Low	CONTACT:	Malte Klockner (LPA) 01482 393725
SITE NAME:	Goole, East Riding of Yorkshire		
DESIGNATION:	Conservation Area	NEW ENTRY ?:	No
CONDITION:	Very bad	TREND:	Deteriorating significantly
VULNERABILITY:	Low	CONTACT:	Malte Klockner (LPA) 01482 393725

KINGSTON UPON HULL, CITY OF (UA)

di lin	SITE NAME:	St Albans Church, Hall Road	Parish church dating to 1938, completed 1954.
	DESIGNATION:	Listed Place of Worship grade II	Constructed from orange brick under a pantile roof. Interior has flat concrete arches. Tower repaired with grant
1.	CONDITION:	Poor	offered in March 2007 under Repair Grants for Places of Worship. Aisle roofs are in need of recovering. Grant
1	PRIORITY CATEGORY:	F (D)	offered in March 2012 for first phase of roof repair under
A BARN	OWNER TYPE:	Religious organisation	Repair Grants for Places of Worship and repairs underway. Grant offered in March 2013 for second phase of roof
	LIST ENTRY NUMBER: 1382106 repair under Repair		repair under Repair Grants for Places of Worship.
			Contact: Tammy Whitaker 01904 601880

© PCC

	SITE NAME:	Church of St Charles Borromeo, Jarratt Street, Kingston Upon Hull	Built to the designs of John Earle in 1829, altered and enlarged by JJ Scholes in 1835 and further enlarged between 1894 and 1900 by Smith, Brodrick and Lowther.
	DESIGNATION:	Listed Place of Worship grade II*, CA	Roofs and rainwater goods are in poor condition which has led to water ingress that has damaged internal plasterwork and decorations. Some windows and stucco also in poor
	CONDITION:	Poor	condition.
	PRIORITY CATEGORY:	C (New entry)	
	OWNER TYPE:	Religious organisation	
© English Heritage	LIST ENTRY NUMBER:	1197723	Contact: Tammy Whitaker 01904 601880

SITE NAME:	Beverley Road, Hull		
DESIGNATION:	Conservation Area, 12 LBs	NEW ENTRY?:	No
CONDITION:	Poor	TREND:	Deteriorating
VULNERABILITY:	Medium	CONTACT:	Philip Hampel (LPA) 01482 612343

PRIORITY CATEGORIES

Immediate risk of further rapid deterioration or loss of fabric; no А

- solution agreed. Immediate risk of further rapid deterioration or loss of fabric; В solution agreed but not yet implemented.
- C Slow decay; no solution agreed.

 D Slow decay; solution agreed but F not yet implemented.
 E Under repair or in fair to good repair, but no user identified; or under threat of vacancy with no obvious pow urge (applicable oply) obvious new user (applicable only to buildings capable of beneficial use).

Repair scheme in progress and (where applicable) end use or user identified; functionally redundant buildings with new use agreed but not yet implemented.

NOTE Last year's priority category is shown in brackets, otherwise 'New entry' is noted.

- CA
- LB LPA
- Conservation Area Listed Building Local Planning Authority National Park
- NP RPG Registered Park and Garden Scheduled Monument
- SM
- UA Unitary Authority WHS World Heritage Site

HERITAGE AT RISK 2013 / YORKSHIRE / KINGSTON UPON HULL, CITY OF (UA) / NORTH EAST LINCOLNSHIRE (UA)

SITE NAME:	St Andrew's Dock, Hull		
DESIGNATION:	Conservation Area, LB grade II	NEW ENTRY?:	No
CONDITION:	Very bad	TREND:	Deteriorating significantly
VULNERABILITY:	Medium	CONTACT:	Philip Hampel (LPA) 01482 612343

NORTH EAST LINCOLNSHIRE (UA)

	SITE NAME:	The Grimsby Ice Factory, Gorton Street, Grimsby	1900 ice works with extension factory of 1907-8 and later alterations. Closed in 1990. It is thought that this is the
	DESIGNATION:	Listed Building grade II*	earliest surviving ice factory in Britain, and the sole survivor from this period to retain its machinery. Window damage.
	CONDITION:	Very bad	Roof is now deteriorating rapidly.
	OCCUPANCY:	Vacant/not in use	
	PRIORITY CATEGORY:	A (A)	
	OWNER TYPE:	Commercial company	
© English Heritage	LIST ENTRY NUMBER:	1379842	Contact: Ben Robinson 01480 412107

© English Heritage

©

Conce i	SITE NAME:	Church of Saint Margaret, Barton Street, Hawerby cum Beesby	Former parish church. C12, C13 and C17 with mid C19 restorations. Empty and disused since closed in 1978. Longstanding proposals for conversion to studio/gallery have not been implemented. Suffering from neglect, with
	DESIGNATION:	Listed Building grade II*	localised collapses of walling. Grant offered and project
	CONDITION:	Very bad	ry bad development phase underway.
OCCUPANCY:	OCCUPANCY:	Vacant/not in use	
	PRIORITY CATEGORY:	F (A)	
	OWNER TYPE:	Private	
English Heritage Archive	LIST ENTRY NUMBER:	1310283	Contact: Tammy Whitaker 01904 601880

SITE NAME:	Civil War earthwork fort 350m north east of Wall	< Farm, Irby	
DESIGNATION:	Scheduled Monument	LIST ENTRY NUMBER:	1007735
CONDITION:	Generally satisfactory but with significant localised problems	TREND:	Declining
PRINCIPAL VULNERABILITY:	Scrub/tree growth	NEW ENTRY?:	No
OWNER TYPE:	Private	CONTACT:	Ben Robinson 01480 412107
SITE NAME:	Premonstratensian priory chapel 170m south west	of Priory Farm, W	est Ravendale
DESIGNATION:	Scheduled Monument, LB grade II	LIST ENTRY NUMBER:	1019867
CONDITION:	Generally unsatisfactory with major localised problems	TREND:	Declining
PRINCIPAL VULNERABILITY:	Arable clipping	NEW ENTRY?:	No
OWNER TYPE:	Private	CONTACT:	Ben Robinson 01480 412107
SITE NAME:	Central Area, Grimsby		
DESIGNATION:	Conservation Area, 23 LBs	NEW ENTRY?:	No
CONDITION:	Very bad	TREND:	Improving
VULNERABILITY:	Medium	CONTACT:	Elizabeth Mayle (LPA) 01472 324252
SITE NAME:	Central Sea Front, Cleethorpes		
DESIGNATION:	Conservation Area, 11 LBs	NEW ENTRY?:	No
CONDITION:	Very bad	TREND:	Improving
VULNERABILITY:	Medium	CONTACT:	Elizabeth Mayle (LPA) 01472 324252

PRIORITY CATEGORIES

А

В

C Slow decay; no solution agreed.

Immediate risk of further rapid deterioration or loss of fabric; no solution agreed. Immediate risk of further rapid deterioration or loss of fabric; solution agreed but not yet implemented. Slow decay; solution agreed but F Under repair or in fair to good repair, but no user identified; or under threat of vacancy with no obvious new user (applicable only to buildings capable of beneficial user. use).

Repair scheme in progress and (where applicable) end use or user identified; functionally redundant buildings with new use agreed but not yet implemented.

NOTE Last year's priority category is shown in brackets, otherwise 'New entry' is noted.

- CA Conservation Area LB Listed Building LPA Local Planning Authon NP National Park RPG Registered Park and 0 SM Scheduled Monumen UA Unitary Authority WHS World Heritage Site

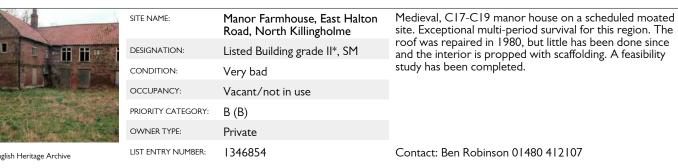
 - Conservation Area Listed Building Local Planning Authority National Park Registered Park and Garden Scheduled Monument

HERITAGE AT RISK 2013 / YORKSHIRE / NORTH EAST LINCOLNSHIRE (UA) / NORTH LINCOLNSHIRE (UA)

'E NAME:	Great Coates, Grimsby, Great Coates		
SIGNATION:	Conservation Area, 9 LBs	NEW ENTRY?:	No
ONDITION:	Very bad	TREND:	No significant change
ILNERABILITY:	Medium	CONTACT:	Elizabeth Mayle (LPA) 01472 324252
'E NAME:	Holme Hill, Grimsby		
SIGNATION:	Conservation Area, 8 LBs	NEW ENTRY?:	No
ONDITION:	Very bad	TREND:	Deteriorating significantly
ILNERABILITY:	Medium	CONTACT:	Elizabeth Mayle (LPA) 01472 324252
'E NAME:	Laceby		
SIGNATION:	Conservation Area, 3 LBs	NEW ENTRY?:	No
ONDITION:	Very bad	TREND:	No significant change
ILNERABILITY:	Medium	CONTACT:	Elizabeth Mayle (LPA) 01472 324252
'E NAME:	Waltham		
SIGNATION:	Conservation Area, 2 LBs	NEW ENTRY?:	No
ONDITION:	Very bad	TREND:	Deteriorating
ILNERABILITY:	Medium	CONTACT:	Elizabeth Mayle (LPA) 01472 324252
'E NAME:	Wellow, Grimsby		
SIGNATION:	Conservation Area, 26 LBs, RPG grade II	NEW ENTRY?:	Yes
	5	TREND:	Detection
ONDITION:	Poor	TREIND.	Deteriorating

NORTH LINCOLNSHIRE (UA)

	SITE NAME:	Hibaldstow Mill and walls to mill pond and wheel race, Ings Lane, Hibaldstow	Combined wind and watermill, 1802, by James Middleton of Hibaldstow. Some repairs undertaken, but further work required to both exterior and interior.
	DESIGNATION:	Scheduled Monument and Listed Buildings - I grade II*; I grade II	
	CONDITION:	Fair	
	OCCUPANCY:	Part occupied/part in use	
	PRIORITY CATEGORY:	C (C)	
nglish Heritage Archive	OWNER TYPE:	Private	
	LIST ENTRY NUMBER:	1008528 and 1083709: 1162093	Contact: Ben Robinson 01480 412107



© English Heritage Archive

© Eng

D

Е

PRIORITY CATEGORIES

- Immediate risk of further rapid deterioration or loss of fabric; no А
- solution agreed. Immediate risk of further rapid deterioration or loss of fabric; В solution agreed but not yet implemented.
- C Slow decay; no solution agreed.
- Slow decay; solution agreed but F not yet implemented.

Under repair or in fair to good repair, but no user identified; or under threat of vacancy with no obvious new user (applicable only to buildings capable of beneficial use).

Repair scheme in progress and (where applicable) end use or user identified; functionally redundant buildings with new use agreed but not yet implemented.

NOTE Last year's priority category is shown in brackets, otherwise 'New entry' is noted.

- CA
- LB LPA
- Conservation Area Listed Building Local Planning Authority National Park NP RPG
- Registered Park and Garden Scheduled Monument SM
- UA Unitary Authority WHS World Heritage Site

HERITAGE AT RISK 2013 / YORKSHIRE / NORTH LINCOLNSHIRE (UA)

-	SITE NAME:	Church of St Martin, Church Street, Owston Ferry	Medieval church with early C19 north aisle. Roofs and drainage in poor condition. Grant offered in December
1	DESIGNATION:	Listed Place of Worship grade I	2010 under Repair Grants for Places of Worship and repairs underway.
100	CONDITION:	Poor	
	PRIORITY CATEGORY:	F (D)	
	OWNER TYPE:	Religious organisation	
T	LIST ENTRY NUMBER:	1083261	Contact: Ben Robinson 01480 412107

© English Heritage

1th	Lane, Saxby All Saints in the early Decorated style with tower rebuilt 1873. Roofs, rainwater goods and high-level ma	Late CI3 church rebuilt in 1845-9 by George Gilbert Scott in the early Decorated style with tower rebuilt by Neville in	
0		poor condition. Grant offered in March 2013 under Repair	
	CONDITION:		
111	PRIORITY CATEGORY:	D (New entry)	
	OWNER TYPE:	Religious organisation	
	LIST ENTRY NUMBER:	1103702	Contact: Ben Robinson 01480 412107

© English Heritage

SITE NAME:	Heavy Anti-aircraft gunsite 220m east of West M	arsh Cottage, Barrov	v upon Humber
DESIGNATION:	Scheduled Monument	LIST ENTRY NUMBER:	1020024
CONDITION:	Generally satisfactory but with minor localised problems	TREND:	Declining
PRINCIPAL VULNERABILITY:	Deterioration - in need of management	NEW ENTRY?:	No
OWNER TYPE:	Private	CONTACT:	Ben Robinson 01480 412107
site name:	Moated site 285m east of Castlethorpe House, B	roughton	
designation:	Scheduled Monument	LIST ENTRY NUMBER:	1016429
CONDITION:	Generally unsatisfactory with major localised problems	TREND:	Declining
PRINCIPAL VULNERABILITY:	Drainage/dewatering	NEW ENTRY?:	No
OWNER TYPE:	Private	CONTACT:	Ben Robinson 01480 412107
SITE NAME:	Yarborough Camp large univallate hillfort, Croxto	on	
DESIGNATION:	Scheduled Monument	LIST ENTRY NUMBER:	1016427
CONDITION:	Generally unsatisfactory with major localised problems	TREND:	Declining
PRINCIPAL VULNERABILITY:	Scrub/tree growth	NEW ENTRY?:	No
OWNER TYPE:	Private	CONTACT:	Ben Robinson 01480 412107
SITE NAME:	Money Field Roman site, Dragonby		
designation:	Scheduled Monument	LIST ENTRY NUMBER:	1005224
CONDITION:	Extensive significant problems	TREND:	Declining
PRINCIPAL VULNERABILITY:	Arable ploughing	NEW ENTRY?:	No
OWNER TYPE:	Private	CONTACT:	Ben Robinson 01480 412107
SITE NAME:	Romano-British settlement near Staniwells Farm,	Hibaldstow	
DESIGNATION:	Scheduled Monument	LIST ENTRY NUMBER:	1005221
CONDITION:	Extensive significant problems	TREND:	Declining
PRINCIPAL VULNERABILITY:	Arable ploughing	NEW ENTRY?:	No
OWNER TYPE:	Private	CONTACT:	Ben Robinson 01480 412107

A Immediate risk of further rapid deterioration or loss of fabric; no

Immediate risk of further rapid deterioration or loss of fabric; solution agreed but not yet В

implemented. C Slow decay; no solution agreed.

 D Slow decay; solution agreed but F not yet implemented.
 E Under repair or in fair to good repair, but no user identified; or under threat of vacancy with no obvious new user (applicable only to buildings capable of beneficial use) use).

Repair scheme in progress and (where applicable) end use or user identified; functionally redundant buildings with new use agreed but not yet implemented.

NOTE Last year's priority category is shown in brackets, otherwise 'New entry' is noted.

ABBREVIATIONS

CA Conservation Area LB Listed Building LPA Local Planning Authon NP National Park RPG Registered Park and 0 SM Scheduled Monumen UA Unitary Authority WHS World Heritage Site

- Conservation Area Listed Building Local Planning Authority National Park Registered Park and Garden Scheduled Monument

HERITAGE AT RISK 2013 / YORKSHIRE / NORTH LINCOLNSHIRE (UA)

SITE NAME:	Roman settlement, Kirmington		
DESIGNATION:	Scheduled Monument	LIST ENTRY NUMBER:	1005206
CONDITION:	Extensive significant problems	TREND:	Declining
PRINCIPAL VULNERABILITY:	Metal detecting - unlicensed	NEW ENTRY?:	No
OWNER TYPE:	Private	CONTACT:	Ben Robinson 01480 412107
SITE NAME:	Romano-British villa at Mount Pleasant Farm, Kirto	n in Lindsey	
DESIGNATION:	Scheduled Monument	LIST ENTRY NUMBER:	1013627
CONDITION:	Extensive significant problems	TREND:	Declining
PRINCIPAL VULNERABILITY:	Arable ploughing	NEW ENTRY?:	No
OWNER TYPE:	Private	CONTACT:	Ben Robinson 01480 412107
SITE NAME:	Moated site and fishpond 200m south east of Melto	on Hall, Melton Ros	s
DESIGNATION:	Scheduled Monument	LIST ENTRY NUMBER:	1007747
CONDITION:	Generally satisfactory but with significant localised problems	TREND:	Stable
PRINCIPAL VULNERABILITY:	Drainage/dewatering	NEW ENTRY ?:	No
OWNER TYPE:	Private	CONTACT:	Ben Robinson 01480 412107
site name:	North Garth moated site and associated enclosure	s, North Killingholr	ne
DESIGNATION:	Scheduled Monument	LIST ENTRY NUMBER:	1007815
CONDITION:	Generally satisfactory but with significant localised problems	TREND:	Declining
PRINCIPAL VULNERABILITY:	Drainage/dewatering	NEW ENTRY?:	No
OWNER TYPE:	Private	CONTACT:	Ben Robinson 01480 412107
SITE NAME:	Kinaird motte and bailey castle, Owston Ferry		
DESIGNATION:	Scheduled Monument	LIST ENTRY NUMBER:	1017556
CONDITION:	Generally satisfactory but with significant localised problems	TREND:	Declining
PRINCIPAL VULNERABILITY:	Scrub/tree growth	NEW ENTRY?:	No
OWNER TYPE:	Private	CONTACT:	Ben Robinson 01480 412107
SITE NAME:	Old Winteringham Roman settlement, Winteringh	am	
DESIGNATION:	Scheduled Monument	LIST ENTRY NUMBER:	1005243
CONDITION:	Extensive significant problems	TREND:	Declining
PRINCIPAL VULNERABILITY:	Arable ploughing	NEW ENTRY?:	No
OWNER TYPE:	Private	CONTACT:	Ben Robinson 01480 412107
site name:	Howe Hill bowl barrow, Wootton		
DESIGNATION:	Scheduled Monument	LIST ENTRY NUMBER:	1009346
CONDITION:	Generally unsatisfactory with major localised problems	TREND:	Declining
PRINCIPAL VULNERABILITY:	Arable clipping	NEW ENTRY?:	No
OWNER TYPE:	Private	CONTACT:	Ben Robinson 01480 412107

PRIORITY CATEGORIES

Immediate risk of further rapid deterioration or loss of fabric; no А

- B Immediate risk of further rapid deterioration or loss of fabric; solution agreed.
 C Slow decay; no solution agreed.

 D Slow decay; solution agreed but F not yet implemented.
 E Under repair or in fair to good repair, but no user lidentified; or under threat of vacancy with no obvious new user (applicable only to buildings capable of beneficial use) use).

Repair scheme in progress and (where applicable) end use or user identified; functionally redundant buildings with new use agreed but not yet implemented.

NOTE Last year's priority category is shown in brackets, otherwise 'New entry' is noted.

- CA Conservation Area LB Listed Building LPA Local Planning Authon NP National Park RPG Registered Park and 0 SM Scheduled Monumen UA Unitary Authority WHS World Heritage Site
- Conservation Area Listed Building Local Planning Authority National Park Registered Park and Garden Scheduled Monument

HERITAGE AT RISK 2013 / YORKSHIRE / NORTH LINCOLNSHIRE (UA) / CRAVEN

SITE NAME:	Roman site 400yds (370m) north east of Worlaby 0	Church, Worlaby	
DESIGNATION:	Scheduled Monument	LIST ENTRY NUMBER:	1005233
CONDITION:	Extensive significant problems	TREND:	Declining
PRINCIPAL VULNERABILITY:	Arable ploughing	NEW ENTRY?:	No
OWNER TYPE:	Private	CONTACT:	Ben Robinson 01480 412107
SITE NAME:	Crowle		
DESIGNATION:	Conservation Area, 14 LBs	NEW ENTRY?:	No
CONDITION:	Very bad	TREND:	Improving
VULNERABILITY:	Low	CONTACT:	lan Goldthorpe (LPA) 01724 297396
SITE NAME:	Winterton		
DESIGNATION:	Conservation Area, 25 LBs	NEW ENTRY?:	No
CONDITION:	Poor	TREND:	Deteriorating
VULNERABILITY:	Medium	CONTACT:	lan Goldthorpe (LPA) 01724 297396

NORTH YORKSHIRE

CRAVEN

© English Heritage Archive	SITE NAME:	Dale End Mills, Dale End, Lothersdale	C19 mill, including disused waterwheel (1861), pit and enclosing building. The mill-wheel is the largest in England
	DESIGNATION:	Scheduled Monument, 2 LBs, CA	and is in poor condition. The mill roofs are deteriorating. The base of the stack is also in need of remedial work. Discussions are underway with the owner to find a solution
	CONDITION:	Poor	for the complex. The condition of the chimney, wheel and building have been assessed.
	OCCUPANCY:	Part occupied/part in use	
	PRIORITY CATEGORY:	C (C)	
	OWNER TYPE:	Private	
	LIST ENTRY NUMBER:	1004071	Contact: Tammy Whitaker 01904 601880

- CAR	SITE NAME:	Church of St James, Church Avenue, Clapham cum Newby	Parish church dating to 1814 with C15 tower and c1900 alterations. Parapets are in poor condition and water
	DESIGNATION:	Listed Place of Worship grade II, CA	ingress has damaged internal finishes. Grant offered in March 2013 under Repair Grants for Places of Worship.
	CONDITION:	Poor	
	PRIORITY CATEGORY:	D (New entry)	
	OWNER TYPE:	Religious organisation	
	LIST ENTRY NUMBER:	1132398	Contact: Tammy Whitaker 01904 601880

© English Heritage

	SITE NAME:	Church of St Mary the Virgin, Church Street, Long Preston	Late CI4/early CI5 parish church with CI9 and C20 alterations. Chancel restored 1867-68 by Healey of
	DESIGNATION:	Listed Place of Worship grade I, CA	Bradford. Windows by Capronnier of Brussels. Glazing in poor condition and localised roof and masonry issues. Grant offered in December 2012 under Repair Grants for
	CONDITION:	Poor	Places of Worship.
	PRIORITY CATEGORY:	D (New entry)	
	OWNER TYPE:	Religious organisation	
	LIST ENTRY NUMBER:	1157818	Contact: Tammy Whitaker 01904 601880

© English Heritage

PRIORITY CATEGORIES

- Immediate risk of further rapid deterioration or loss of fabric; no А
- Immediate risk of further rapid deterioration or loss of fabric; solution agreed but not yet В implemented.
- C Slow decay; no solution agreed.

 D Slow decay; solution agreed but F not yet implemented.
 E Under repair or in fair to good repair, but no user identified; or under threat of vacancy with no obvious new user (applicable only to buildings capable of beneficial use) use).

Repair scheme in progress and (where applicable) end use or user identified; functionally redundant buildings with new use agreed but not yet implemented.

NOTE Last year's priority category is shown in brackets, otherwise 'New entry' is noted.

- CA LB LPA NP RPG SM
- Conservation Area Listed Building Local Planning Authority National Park Registered Park and Garden Scheduled Monument
- UA Unitary Authority WHS World Heritage Site

HAMBLETON

-			
	SITE NAME:	The Coach House, Rounton Grange, East Rounton	Coach house, built in 1875. Now used as a combined home and workshop. One range is in fair condition, the
	DESIGNATION:	Listed Building grade II*	rest is in a state of collapse. Permission has been granted, subject to a Planning Agreement, to convert the premises
	CONDITION:	Very bad	into four dwellings and it is proposed that work will start in 2013.
	OCCUPANCY:	Part occupied/part in use	
	PRIORITY CATEGORY:	F (A)	
	OWNER TYPE:	Other not for profit group	
© English Heritage	LIST ENTRY NUMBER:	1150672	Contact: Tammy Whitaker 01904 601880



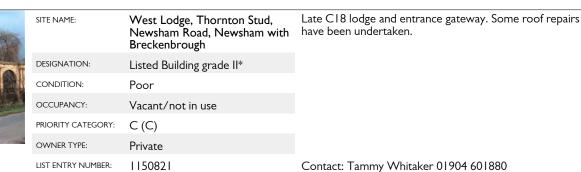
	SITE NAME:	Landmoth Hall, Landmoth-cum- Catto	Part of the east wing of a medieval manor house. Now in an unstable condition. 20/06/2013 has now been accepted
	DESIGNATION:	Scheduled Monument	for a 'midi bar project' and the owners will be invited to apply for a grant to consolidate the ruins.
	CONDITION:	Very bad	
	OCCUPANCY:	N/A	
	PRIORITY CATEGORY:	B (B)	
218 - 76-28	OWNER TYPE:	Other not for profit group	
	LIST ENTRY NUMBER:	1013350	Contact: Tammy Whitaker 01904 601880

© English Heritage

© English Heritage

C





	SITE NAME:	Snape Castle, Snape with Thorp	Castle dated to circa 1430, with additions and alterations in
	DESIGNATION:	Scheduled Monument and Listed Building grade I, RPG grade II, part in CA	the C16 and C18. It is comprised of extensive ruins, including some vaulted rooms and two towers. The rear ranges are in a poor condition. The upper parts of the towers are particularly unstable. Much repointing is
	CONDITION:	Very bad	required elsewhere. The front ranges are divided into two dwellings.
	OCCUPANCY:	Part occupied/part in use	uwenings.
	PRIORITY CATEGORY:	B (B)	
	OWNER TYPE:	Private	
© English Heritage	LIST ENTRY NUMBER:	1004908 and 1190147	Contact: Tammy Whitaker 01904 601880



	SITE NAME:	Stables at Harlsey Castle Farmhouse, West Harlsey	Remains of medieval castle keep; in use as farm buildings.
	DESIGNATION:	Scheduled Monument and Listed Building grade II*	
	CONDITION:	Poor	
	OCCUPANCY:	Occupied/in use	
2.46	PRIORITY CATEGORY:	D (D)	
1993	OWNER TYPE:	Private	
	LIST ENTRY NUMBER:	1004183 and 1188946	Contact: Tammy Whitaker 01904 601880

© Hambleton District Council

PRIORITY CATEGORIES

- Immediate risk of further rapid deterioration or loss of fabric; no А
- Immediate risk of further rapid deterioration or loss of fabric; solution agreed but not yet В implemented.
- C Slow decay; no solution agreed.

D

Е

- Slow decay; solution agreed but F not yet implemented. Under repair or in fair to good repair, but no user identified; or under threat of vacancy with no obvious new user (applicable only to buildings capable of beneficial use) use).
 - Repair scheme in progress and (where applicable) end use or user identified; functionally redundant buildings with new use agreed but not yet implemented.
- NOTE Last year's priority category is shown in brackets, otherwise 'New entry' is noted.

- CA LB
- LPA
- Conservation Area Listed Building Local Planning Authority National Park NP RPG
 - Registered Park and Garden Scheduled Monument
- SM
- UA Unitary Authority WHS World Heritage Site

HERITAGE AT RISK 2013 / YORKSHIRE / HAMBLETON

HERITAGE AT RISK 2013 / YOR			
SITE NAME:	Medieval moated grange 160m south east of The C	Grange, Balk	
DESIGNATION:	Scheduled Monument	LIST ENTRY NUMBER:	1015920
CONDITION:	Generally satisfactory but with significant localised problems	TREND:	Declining
PRINCIPAL VULNERABILITY:	Drainage/dewatering	NEW ENTRY?:	No
OWNER TYPE:	Private	CONTACT:	Tammy Whitaker 01904 601880
site name:	Round barrow 150m south of Warren House, Bra	ndsby-cum-Stearsby	/
DESIGNATION:	Scheduled Monument	LIST ENTRY NUMBER:	1013601
CONDITION:	Generally satisfactory but with significant localised problems	TREND:	Declining
PRINCIPAL VULNERABILITY:	Plant growth	NEW ENTRY?:	No
OWNER TYPE:	Private	CONTACT:	Tammy Whitaker 01904 601880
SITE NAME:	Round barrow 300m east of Warren House, Brand	lsby-cum-Stearsby	
DESIGNATION:	Scheduled Monument	LIST ENTRY NUMBER:	1013600
CONDITION:	Generally satisfactory but with significant localised problems	TREND:	Declining
PRINCIPAL VULNERABILITY:	Plant growth	NEW ENTRY?:	No
OWNER TYPE:	Private	CONTACT:	Tammy Whitaker 01904 601880
SITE NAME:	Round barrow 300m west of Quarry House, Brand	dsby-cum-Stearsby	
DESIGNATION:	Scheduled Monument	LIST ENTRY NUMBER:	1013602
CONDITION:	Generally satisfactory but with significant localised problems	TREND:	Declining
PRINCIPAL VULNERABILITY:	Plant growth	NEW ENTRY?:	No
OWNER TYPE:	Private	CONTACT:	Tammy Whitaker 01904 601880
SITE NAME:	Round barrow 450m north east of Hagg Farm, Bra	ndsby-cum-Stearsb	y / Dalby-cum-Skewsby
DESIGNATION:	Scheduled Monument	LIST ENTRY NUMBER:	1013592
CONDITION:	Generally satisfactory but with significant localised problems	TREND:	Declining
PRINCIPAL VULNERABILITY:	Plant growth	NEW ENTRY?:	No
OWNER TYPE:	Private	CONTACT:	Tammy Whitaker 01904 601880
site name:	Moated site immediately south of Danby Wiske ch	urch, Danby Wiske	with Lazenby
DESIGNATION:	Scheduled Monument	LIST ENTRY NUMBER:	1020346
CONDITION:	Generally satisfactory but with minor localised problems	TREND:	Stable
PRINCIPAL VULNERABILITY:	Gardening	NEW ENTRY?:	No
OWNER TYPE:	Private	CONTACT:	Tammy Whitaker 01904 601880
SITE NAME:	Deighton moated site, Deighton		
DESIGNATION:	Scheduled Monument	LIST ENTRY NUMBER:	1004099
CONDITION:	Generally satisfactory but with minor localised problems	TREND:	Unknown
PRINCIPAL VULNERABILITY:	Drainage/dewatering	NEW ENTRY?:	No
OWNER TYPE:	Private	CONTACT:	Tammy Whitaker 01904 601880

PRIORITY CATEGORIES

Immediate risk of further rapid deterioration or loss of fabric; no А

- B Immediate risk of further rapid deterioration or loss of fabric; solution agreed.
 C Slow decay; no solution agreed.

 D Slow decay; solution agreed but F not yet implemented.
 E Under repair or in fair to good repair, but no user lidentified; or under threat of vacancy with no obvious new user (applicable only to buildings capable of beneficial use) use).

Repair scheme in progress and (where applicable) end use or user identified; functionally redundant buildings with new use agreed but not yet implemented.

NOTE Last year's priority category is shown in brackets, otherwise 'New entry' is noted.

- CA Conservation Area LB Listed Building LPA Local Planning Authon NP National Park RPG Registered Park and 0 SM Scheduled Monumen UA Unitary Authority WHS World Heritage Site Conservation Area Listed Building Local Planning Authority National Park Registered Park and Garden Scheduled Monument

HERITAGE AT RISK 2013 / YORKSHIRE / HAMBLETON

Construction Unknown TREND: Unknown RRINDIPAL VULNERABILITY: Deterioration - in need of management New ENTRY: No OWNER TYPE: Private CONTACT: Tammy Whitaker 01904 601880 OWNER TYPE: Section of cross ridge dyke and earthworks in Roman Plantation, Oulston Soort Outston Section of cross ridge dyke and earthworks in Roman Plantation, Oulston Outston Outston Deskination: Scheduled Monument, part in RPG grade II LIST ENTRY NUMBER: 1013438 CONDITION: Generally satisfactory but with significant localised problems TREND: Declining CONTACT: Plant growth NEW ENTRY: No SWIRE TYPE: Plant growth NEW ENTRY: No OWNER TYPE: Private CONTACT: Tammy Whitaker 01904 601880 STE NAME A moated site 100m east of St Mary Magdalene's C-t-t-thirsk Scheduled Monument, CA UST ENTRY NUMBER: CONDITION: Generally unsatifactory with major localised problems TREND: Declining CONTACT: Drainage/dewatering New ENTRY: No STE NAME: Sche	SITE NAME:	Lime kilns 400m south west of Furlands, Kepwick /	Borrowby	
NRINDALVULUKUNUTIT: Deterioration - in need of management NOV DUTTY: No DOMMENTING: Private CONVACU. Tammy Whitaker 01904 601880 STELIANCE Section of cross ridge dyke and earthworks in Roman Plantation, Oulston ID13338 SEGENATION Scheduled Monument, part in RPG grade II ID141918 ID13338 SCARETION Scheduled Monument, part in RPG grade II ID141918 No SCARETION Scheduled Monument, CA CONTACT. Tammy Whitaker 01904 601880 SCARETION Scheduled Monument, CA USTENTENTERER IO00179 SCARETION Scheduled Monument, CA USTENTENTERER No SCARETION Scheduled Monument, CA USTENTENTERER No SCARETION Scheduled Monument CA No SCARETION Datage/dewatering No ID13922 SCARETION Enterionation as Gospel Hill, 80m south west of Pasture House, Toronton Watass ID19922 Scheduled Monument USTENTENTERER No ID13922 Scheduled Monument Scheduled Monument ID161701111111111111111111111111111111111	DESIGNATION:	Scheduled Monument	LIST ENTRY NUMBER:	1021190
DWNER TYPE: Private OWNERT TYPE: Tammy Whitaker 01904 601880 MITE WATE: Section of cross ridge dyke and earthworks in Roman Plantation, Oulston Moor, Oulston MARKER TYPE: Scheduled Monument, part in RPG grade II 151 HURY NUMBER 1013438 Statistations Generally satisfactory but with significant localised problems rewo Declining Statistations Private CONTACT: Tammy Whitaker 01904 601880 WHERER TYPE: Private CONTACT: Tammy Whitaker 01904 601880 WHERER TYPE: Private CONTACT: Tammy Whitaker 01904 601880 WHERE TYPE: A moated site 100m east of St Mary Magdalene's Church, Thirsk Jone Statistations Scheduled Monument, CA 151 FWRW NUMBER 1008179 Statistations Scheduled Monument, CA 151 FWRW NUMBER 1008179 WHERE TYPE: Private CONTACT: Tammy Whitaker 01904 601880 Statistations Scheduled Monument 151 FWRW NUMBER 1018922 Statistations Scheduled Monument 151 FWRW NUMBER 1018922 Statistatistatististations but with significant localised problems </td <td>CONDITION:</td> <td>Unknown</td> <td>TREND:</td> <td>Unknown</td>	CONDITION:	Unknown	TREND:	Unknown
Note of cross ridge dyke and earthworks in Roman Plantation, Oulston Description Scheduled Monument, part in RPG grade II Ist ENTERTINGE Dealining Description Generally satisfactory but with significant localised problems TREND: Dealining Description Generally satisfactory but with significant localised problems TREND: No Description Private CONTACT: Tammy Whitaker 01904 601880 DESCRIPTION: A moated site 100m east of St Mary Magdalené's Church, Thirsk Desclining DESCRIPTION: Scheduled Monument, CA LIST ENTRY Numbers Desclining State INF: Draitage/dewatering No Desclining DERRICHA VULKEMABUTY: Draitage/dewatering No No DERRICHA VULKEMABUTY: Private CONTACT: Tammy Whitaker 01904 601880	PRINCIPAL VULNERABILITY:	Deterioration - in need of management	NEW ENTRY?:	No
Scheduled Monument, part in RPG grade II LST ENTRY NAMESE I013438 Condernon- Generally satisfactory but with significant localised proves metric Deckning Read/RM VLA REAGETTY Plant growth New KNTAY2 No SYNARE TYPE Private CONTACT: Tammy Whitaker 01904 601880 GENERATION Scheduled Monument, CA IST ENTRY NAMESE 1008179 SCHEDINGN Scheduled Monument, CA IST ENTRY NAMESE Deckning SCHEDINGN Scheduled Monument, CA IST ENTRY NAMESE Deckning SCHEDINGNE Generally satisfactory with major localised problems Mew KNIRY No SCHEDINGNE Private CONTACT: Tammy Whitaker 01904 601880 TIT NAME Round barrow known as Cospel Hill, S0m south with with significant localised problems INENDEX Unknown SCHEDINGN Scheduled Monument IST ENTRY NAMESE Unknown SCHEDINGN Generally satisfactory but with significant localised problems INENDEX Unknown SCHEDINGN Frivate CONTACT: Tammy Whitaker 01904 601880 SCHEDINGN Sche	OWNER TYPE:	Private	CONTACT:	Tammy Whitaker 01904 601880
CONDITION:Generally satisfactory but with significant localised problemsTHEND:DecliningRENCERAL VULNERABILITI:Mane growthNEW ENTRY:NoDIMENT TOPICS:FrivateCONTACT:Tammy Whitaker 01904 601880DIMENT TOPICS:Scheduled Monument, CAUITE PUTRY NUMBERS1008179DESCRATION:Scheduled Monument, CAUITE PUTRY NUMBERS1008179DESCRATION:Generally unsatisfactory with major localised problemsIREND:NoDOMINGDrainage/dewateringNew ENTRY:NoDOMINGPrivateOronage/dewateringNoDOMINGScheduled MonumentUITE DITRY NUMBERS1018922DESCRATION:Scheduled MonumentUITE DITRY NUMBERS1018922DESCRATION:Scheduled MonumentUITE DITRY NUMBERS1018922DESCRATION:Anabe clippingNoDIMEND:PrivateOronage/dewateringNoDIMEND:Scheduled MonumentUITE DITRY NUMBERS1018922DIMEND:Scheduled MonumentUITE DITRY NUMBERS101892DIMEND:CONTACT:Tammy Whitaker 01904 601880DIMEND:Scheduled MonumentUITE DITRY NUMBERS101612DIMEND:CONTACT:Tammy Whitaker 01904 601880ITEND:DIMEND:Scheduled MonumentUITE DITRY NUMBERS101612DIMEND:Scheduled MonumentUITE DITRY NUMBERS101612DIMEND:Scheduled MonumentUITE DITRY NUMBERS101612DIMEND:Scheduled Monume	SITE NAME:	Section of cross ridge dyke and earthworks in Rom	nan Plantation, Ouls	ston Moor, Oulston
Decklining Decklining WARCHAL VULNERABULTY: Plant growth New MARK No WARCHAL VULNERABULTY: Private CONTACT: Tammy Whitaker 01904 601880 THE TAMPE: A moated site 100m east of 5t Mary Magdalene's Church. Thirsk Jammy Whitaker 01904 601880 THE TAMPE: A moated site 100m east of 5t Mary Magdalene's Church. Thirsk Jammy Whitaker 01904 601880 Controch: Generally unstifactory with major localised problems TERNE: Declining SMACKAL VULNERABUTY: Drainage/dewatering New DMRM: No SMACKAL VULNERABUTY: Drainage/dewatering New CONTACT: Thorny Whitaker 01904 601880 Amet: Round barrow known as Gospel Hill, 80m south west of Pasture House; Thornorn Watass 1018922 CONTACT: Round barrow known as Gospel Hill, 80m south west of Pasture House; 1018922 Unknown Stable problems Round Barrow known as Gospel Hill, 80m south west of Pasture House; 1018922 Stable Private Contract: Tammy Whitaker 01904 601880 Stable Contract: Tammy Whitaker 01904 601880 Marie Bower and Cock Lodge: a motte and b	DESIGNATION:	Scheduled Monument, part in RPG grade II	LIST ENTRY NUMBER:	1013438
Device Protection CONTACT: Tammy Whitaker 01904 601880 Selective Scheduled Monument, CA UST ENTRY NUMBER 1008179 CONDITION: Scheduled Monument, CA UST ENTRY NUMBER Declining CONDITION: Generally unsatisfactory with major localised problems TEND: Declining SRINGENL VULNERABILITY: Dranage/dewatering NEW ENTRY: No CONTACT: Tammy Whitaker 01904 601880 Immy Whitaker 01904 601880 CONTACT: Stammy Whitaker 01904 601880 Immy Whitaker 01904 601880 CONTACT: Stammy Whitaker 01904 601880 Immy Whitaker 01904 601880 CONTACT: Stammy Whitaker 01904 601880 Immy Whitaker 01904 601880 CONTACT: Stammy Whitaker 01904 601880 Immy Whitaker 01904 601880 CONTACT: Tammy Whitaker 01904 601880 Immy Whitaker 01904 601880 CONTACT: Tammy Whitaker 01904 601880 Immy Whitaker 01904 601880 CONTACT: Tammy Whitaker 01904 601880 Immy Whitaker 01904 601880 CONTACT: Stable Immy Whitaker 01904 601880 CONTACT: Stable Immy Whitaker 01904 601880	CONDITION:		TREND:	Declining
ITTE NAME: A moated site 100m east of St Mary Madalen's CH, Thirsk 108179 BERGINATION: Scheduled Monument, CA Let ENTRY NUMBER 1008179 CONDITION: Generally unsatisfactory with major localised TREND: Declining RINKLINK ULURRRAUTTY: Drainage/dewatering NEW ENTRY: No OWNER TYPE: Private CONTACT: Tammy Whitaker 01904 601880 SERIENATION: Scheduled Monument List ENTRY NUMBER 1018922 CONDITION: Generally satisfactory but with significant localised problems TREND: Unknown Statisfactory but with significant localised problems TREND: No CONDITION: Generally satisfactory but with significant localised problems No STRINGRAU VULURERAUTY: Arable clipping NEW ENTRY: No OWNER TYPE: Private CONTACT: Tammy Whitaker 01904 601880 CONDITION: Generally satisfactory but with minor localised problems TREND: No CONTACT: Tammy Whitaker 01904 601880 TREND: No CONDITION: Generally satisfactory but with minor localised problems TREND: No CONTACT: Tammy W	PRINCIPAL VULNERABILITY:	Plant growth	NEW ENTRY?:	No
Designation Scheduled Monument, CA LIST ENTRY NUMBER: 1008179 CONDITION: Generally unsatisfactory with major localised problems TREND: Declining SRINCIPAL VULNERABILITY: Drainage/dewatering NEW ENTRY: No SCHEDRAL VULNERABILITY: Drainage/dewatering NEW ENTRY: No SCHEDRAL VULNERABILITY: Drainage/dewatering NEW ENTRY: No SCHEDRAL VULNERABILITY: Analde Annow known as Gospel Hill, 80m south west of Pasture Houss: Thornton Watlass SEGNATION: Scheduled Monument LIST ENTRY NUMBER: 1018922 CONDITION: Generally satisfactory but with significant localised problems TREND: Unknown SCHEDRAL VULNERABILITY: Arable clipping NW ENTRY: No DEVENTER TYPE: Private CONTACT: Tammy Whitaker 01904 601880 CONDITION: Generally satisfactory but with minor localised problems TREND: Stable CONDITION: Generally satisfactory but with minor localised problems TREND: No CONDITION: Generally satisfactory but with minor localised problems TREND: No	OWNER TYPE:	Private	CONTACT:	Tammy Whitaker 01904 601880
Condition Generally unsatisfactory with major localised problems TREND: Declining RINCIPAL VULNERABUTY: Drainage/dewatering New ENTRY: No DWINER TYPE: Private CONTACT: Tammy Whitaker 01904 601880 THE NAME: Round barrow known as Gospel Hill, 80m south west of Pasture House. Thornton Watlass Distance 01992 DUSIGNATION: Scheduled Monument List ENTRY NUMBER: 1018922 CONDITION: Generally satisfactory but with significant localised problems TREND: Unknown SINCERAL VULNERABUTY: Arable clipping No No MARE TYPE: Private CONTACT: Tammy Whitaker 01904 601880 THE NAME: Maiden Bower and Cock Lodge: a motte and bailey casts. windwill mound and associated line outwork, Topcliffe CONDITION: Generally satisfactory but with minor localised problems TREND: Stable CONDITION: Generally satisfactory but with minor localised problems No RENDITION: Vehicle damage/erosion - moderate NEW ENTRY: No CONTACT: Tammy Whitaker 01904 601880 No CONTRET TYPE: Priv	ITE NAME:	A moated site 100m east of St Mary Magdalene's C	hurch, Thirsk	
Conditional problems Final of the final	DESIGNATION:	Scheduled Monument, CA	LIST ENTRY NUMBER:	1008179
DWNER TYPE Private CONTACT: Tammy Whitaker 01904 601880 ATE NAME: Round barrow known as Gospel Hill, 80m south west of Pasture House, Thornton Watlass I018922 DESIGNATION Scheduled Monument UST ENTRY NUMBER: I018922 CONDITION: Generally satisfactory but with significant localised problems TREND: Unknown RINGRAL VULNERABILITY: Arable clipping NEW ENTRY: No DWNER TYPE: Private CONTACT: Tammy Whitaker 01904 601880 STEE NAME: Maiden Bower and Cock Lodge: a motte and baily castle, moated site, windmill mound and associated line outwork, Topcliffe UST ENTRY NUMBER: 1011612 SCONDITION: Generally satisfactory but with minor localised problems TREND: Stable CONDITION: Generally satisfactory but with minor localised problems TREND: No SCHEQUED damage/erosion - moderate NEW ENTRY: No No DWNER TYPE: Private CONTACT: Tammy Whitaker 01904 601880 SCHEQUED damage/erosion - moderate NEW ENTRY: No No DWNER TYPE: Private CONTACT: Tammy Whitaker 01904	CONDITION:		TREND:	Declining
ARIE NAME Round barrow known as Gospel Hill, 80m south west of Pasture House, Thornton Watlass DERIGNATION: Scheduled Monument UST ENTRY NUMBER: 1018922 CONDITION: Generally satisfactory but with significant localised problems TREND: Unknown RINCIPAL VULNERABULTY: Arable clipping NEW ENTRY: No OWNER TYPE: Private CONTACT: Tammy Whitaker 01904 601880 Arate Andre: Maiden Bower and Cock Lodge: a motte and baile: state, moated size: windmill mound and associated line outwork, Topcliffe DERIGNATION: Scheduled Monument UST ENTRY NUMBER: 1011612 CONTION: Generally satisfactory but with minor localised problems TREND: Stable CONTION: Generally satisfactory but with minor localised problems TREND: Stable CONTION: Generally satisfactory but with minor localised problems TREND: No State ONTACT: Tammy Whitaker 01904 601880 MIRE TYPE: Private CONTACT: Tammy Whitaker 01904 601880 MIRE TYPE: Private CONTACT: Tammy Whitaker 01904 601880 MIRE TYPE: Private CONTACT: Taming Whitaker 01904 601	PRINCIPAL VULNERABILITY:	Drainage/dewatering	NEW ENTRY?:	No
Designation:Scheduled MonumentLIST ENTRY NUMBER1018922CONDITION:Generally satisfactory but with significant localised problemsTREND:UnknownPRINCIPAL VULNERABILITY:Arable clippingNew ENTRY:NoDOWNER TYPE:PrivateCONTACT:Tammy Whitaker 01904 601880DESIGNATION:Scheduled MonumentLIST ENTRY NUMBER:1011612DESIGNATION:Scheduled MonumentLIST ENTRY NUMBER:1011612CONDITION:Generally satisfactory but with minor localised problemsTREND:StableCONDITION:PrivateCONTACT:Tammy Whitaker 01904 601880DESIGNATION:Vehicle damage/erosion - moderateNEW ENTRY:NoDOWNER TYPE:PrivateCONTACT:Tammy Whitaker 01904 601880DESIGNATION:Scheduled MonumentLIST ENTRY NUMBER:1015764DESIGNATION:Scheduled MonumentLIST ENTRY NUMBER:1015764DESIGNATION:Scheduled MonumentLIST ENTRY NUMBER:1015764DESIGNATION:Arable ploughingNEW ENTRY:NoDOWNER TYPE:PrivateCONTACT:Tammy Whitaker 01904 601880DISTE NAME:Scheduled MonumentLIST ENTRY NUMBER:1015764DISTE NAME:PrivateCONTACT:Tammy Whitaker 01904 601880DISTE NAME:PrivateCONTACT:Tammy Whitaker 01904 601880DISTE NAME:Scheduled MonumentLIST ENTRY NUMBER:1004912DISTE NAME:PrivateCONTACT:Tammy Whitaker 01904 601880D	OWNER TYPE:	Private	CONTACT:	Tammy Whitaker 01904 601880
CONDITION:Generally satisfactory but with significant localised problemsTREND:UnknownRINCIPAL VULNERABILITY:Arable clippingNEW ENTRY:NoArable clippingPrivateCONTACT:Tammy Whitaker 01904 601880WILRER TYPE:Maiden Bower and Cock Lodge: a motte and bailey outwork, TopcliffeCONTACT:Tammy Whitaker 01904 601880THE NAME:Maiden Bower and Cock Lodge: a motte and bailey outwork, TopcliffeLIST ENTRY NUMBER:1011612CONDITION:Scheduled MonumentLIST ENTRY NUMBER:1011612CONDITION:Generally satisfactory but with minor localised problemsTREND:StableCONDITION:Generally satisfactory but with minor localised problemsNEW ENTRY:NoCONDITION:Scheduled MonumentLIST ENTRY NUMBER:1015764CONDITION:Scheduled MonumentLIST ENTRY NUMBER:1015764CONDITION:Scheduled MonumentLIST ENTRY NUMBER:1015764CONDITION:Scheduled MonumentLIST ENTRY NUMBER:1015764CONDITION:Scheduled MonumentLIST ENTRY NUMBER:NoCONDITION:Scheduled MonumentLIST ENTRY NUMBER:NoCONDITION:FrivateCONTACT:Tammy Whitaker 01904 601880CONDITION:Scheduled MonumentLIST ENTRY NUMBER:NoCONTACT:Tammy Whitaker 01904 601880NEW ENTRY:NoCONTACT:Tammy Whitaker 01904 601880NEW ENTRY:NoCONTACT:Tammy Whitaker 01904 601880NEW ENTRY:No	SITE NAME:	Round barrow known as Gospel Hill, 80m south w	est of Pasture Hou	se, Thornton Watlass
Condition problems NetWein On Notes RINCEPAL VOLINERABILITY: Arable clipping New ENTRY :: No WINER TYPE: Private CONTACT: Tammy Whitaker 01904 601880 Inter NAME: Maiden Bower and Cock Lodge: a motte and bailey castle, moated site, windmill mound and associated line outwork, Topcliffe Inter NAME: I011612 CONDITION: Scheduled Monument List ENTRY NUMBER: I011612 CONDITION: Generally satisfactory but with minor localised problems TREND: Stable CONTACT: Vehicle damage/erosion - moderate NEW ENTRY: No XMMER TYPE: Private CONTACT: Tammy Whitaker 01904 601880 XMRE TYPE: Private CONTACT: Tammy Whitaker 01904 601880 XMRE TYPE: Private CONTACT: Tammy Whitaker 01904 601880 XMRE TYPE: Scheduled Monument List ENTRY NUMBER: 1015764 XMRER TYPE: Scheduled Monument List ENTRY NUMBER: No XMMER TYPE: Private CONTACT: Tammy Whitaker 01904 601880 XMRER TYPE: Private CONTACT: Tammy Whitaker 01904 601880 XMRER TYPE: <td>DESIGNATION:</td> <td>Scheduled Monument</td> <td>LIST ENTRY NUMBER:</td> <td>1018922</td>	DESIGNATION:	Scheduled Monument	LIST ENTRY NUMBER:	1018922
DWNRET TYPE: Private CONTACT: Tammy Whitaker 01904 601880 arre NAME: Maiden Bower and Cock Lodge: a motte and bailey castle, moated site, windmill mound and associated line outwork, Topcliffe sessignation: Scheduled Monument UST ENTRY NUMBER: 1011612 contortion: Generally satisfactory but with minor localised problems TREND: Stable RINCIPAL VULNERABILITY: Vehicle damage/erosion - moderate NEW ENTRY: No DWNRET TYPE: Private CONTACT: Tammy Whitaker 01904 601880 WITE NAME: Three round barrows at Three Hills 500m north east of Camp House, West Tanfield Dist ENTRY NUMBER: DESIGNATION: Scheduled Monument UST ENTRY NUMBER: 1015764 CONTION: Scheduled Monument UST ENTRY NUMBER: 1015764 DESIGNATION: Scheduled Monument UST ENTRY NUMBER: 1015764 DONDITION: Extensive significant problems TREND: Unknown WIRE TYPE: Private CONTACT: Tammy Whitaker 01904 601880 DWNRE TYPE: Private CONTACT: Tammy Whitaker 01904 601880 WIRE TYPE: Private CONTACT: Tammy Whitaker 01904 601880 <	CONDITION:		TREND:	Unknown
THE NAME Maiden Bower and Cock Lodge: a motte and bailey castle, moated site, windmill mound and associated line outwork, Topcliffe DESIGNATION: Scheduled Monument LIST ENTRY NUMBER: 1011612 CONDITION: Generally satisfactory but with minor localised problems TREND: Stable RINCIPAL VULNERABILITY: Vehicle damage/erosion - moderate NEW ENTRY?: No DWINER TYPE: Private CONTACT: Tammy Whitaker 01904 601880 THE NAME Three round barrows at Three Hills 500m north east of Camp House; West Tanfield DESIGNATION: Scheduled Monument LIST ENTRY NUMBER: 1015764 CONTACT: Tanmy Whitaker 01904 601880 TREND: 1015764 DESIGNATION: Scheduled Monument LIST ENTRY NUMBER: 1015764 CONTACT: Tanmy Whitaker 01904 601880 Distrentry NUMBER: 1015764 CONDITION: Extensive significant problems NEW ENTRY?: No DWINER TYPE: Private CONTACT: Tammy Whitaker 01904 601880 CONDITION: Extensive significant problems NEW ENTRY?: No DWINER TYPE: Private CONTACT: Tammy Whitaker 01904 601880 DWINER TYPE:	RINCIPAL VULNERABILITY:	Arable clipping	NEW ENTRY?:	No
outwork, Topcliffe outwork, Topcliffe IST ENTRY NUMBER 1011612 DESIGNATION: Scheduled Monument IST ENTRY NUMBER 1011612 CONDITION: Generally satisfactory but with minor localised problems REND: Stable RINCIPAL VULNERABILITY: Vehicle damage/erosion - moderate New ENTRY? No OWNER TYPE: Private CONTACT: Tammy Whitaker 01904 601880 OWNER TYPE: Scheduled Monument IST ENTRY NUMBER: 1015764 DESIGNATION: Scheduled Monument IST ENTRY NUMBER: 1015764 CONTITION: Extensive significant problems TREND: Unknown RINCIPAL VULNERABILITY: Arable ploughing NEW ENTRY? No VINNER TYPE: Private CONTACT: Tammy Whitaker 01904 601880 VINNER TYPE: Private CONTACT: No VINNER TYPE: Arable ploughing NEW ENTRY? No VINNER TYPE: Private CONTACT: Tammy Whitaker 01904 601880 VINNER TYPE: Scheduled Monument UST ENTRY NUMBER: No VINNER TYPE: Scheduled Monument UST ENTRY NUMBER: 1004912 <td>DWNER TYPE:</td> <td>Private</td> <td>CONTACT:</td> <td>Tammy Whitaker 01904 601880</td>	DWNER TYPE:	Private	CONTACT:	Tammy Whitaker 01904 601880
CONDITION:Generally satisfactory but with minor localised problemsTREND:StableRINCIPAL VULNERABILITY:Vehicle damage/erosion - moderateNEW ENTRY:NoDWINER TYPE:PrivateCONTACT:Tammy Whitaker 01904 601880STEE NAME:Three round barrows at Three Hills 500m nort - set Camp Hous: Scheduled MonumentUST ENTRY NUMBER:1015764CONTITION:Scheduled MonumentUST ENTRY NUMBER:1015764CONTITION:Extensive significant problemsTREND:UnknownRINCIPAL VULNERABILITY:Arable ploughingNEW ENTRY:NoDWINER TYPE:PrivateCONTACT:Tammy Whitaker 01904 601880DWINER TYPE:FrivateScheduled Monuments and burial sites: - sumy Whitaker 01904 601880DWINER TYPE:FrivateCONTACT:Tammy Whitaker 01904 601880DWINER TYPE:Scheduled MonumentLIST ENTRY NUMBER:1004912DWINER TYPE:Scheduled MonumentLIST ENTRY NUMBER:1004912DESIGNATION:Scheduled MonumentLIST ENTRY NUMBER:1004912DESIGNATION:Scheduled MonumentLIST ENTRY NUMBER:1004912CONDITION:Scheduled MonumentLIST ENTRY NUMBER:1004912CONDITION:Sched	DITE NAME:	Maiden Bower and Cock Lodge: a motte and bailey castle, moated site, windmill mound and associated linea outwork, Topcliffe		
problemsproblemsNetwentry?:NoPRINCIPAL VULNERABILITY:Vehicle damage/erosion - moderateNEW ENTRY?:NoDWNER TYPE:PrivateCONTACT:Tammy Whitaker 01904 601880DESIGNATION:Three round barrows at Three Hills 500m north east of Camp House, West Tanfield1015764DESIGNATION:Scheduled MonumentLIST ENTRY NUMBER:1015764DESIGNATION:Extensive significant problemsTREND:UnknownRINCIPAL VULNERABILITY:Arable ploughingNEW ENTRY?:NoDWNER TYPE:PrivateCONTACT:Tammy Whitaker 01904 601880DWNER TYPE:PrivateCONTACT:Tammy Whitaker 01904 601880DWNER TYPE:Scheduled MonumentLIST ENTRY NUMBER:1004912DWNER TYPE:Scheduled MonumentLIST ENTRY NUMBER:1004912DESIGNATION:Scheduled MonumentLIST ENTRY NUMBER:1004912DESIGNATION:Scheduled MonumentLIST ENTRY NUMBER:1004912DESIGNATION:Scheduled MonumentIST ENTRY NUMBER:1004912DESIGNATION:Scheduled MonumentIST ENTRY NUMBER:1004912DESIGNATION:Scheduled MonumentIST ENTRY NUMBER:1004912DESIGNATION:Arable ploughingITREND:DecliningDEVIENTRY:Arable ploughingNEW ENTRY?:No	DESIGNATION:	Scheduled Monument	LIST ENTRY NUMBER:	1011612
DWNER TYPE:PrivateCONTACT:Tammy Whitaker 01904 601880GTE NAME:Three round barrows at Three Hills 500m north extor Camp HouseVest TanfieldDESIGNATION:Scheduled MonumentLIST ENTRY NUMBER:1015764CONDITION:Extensive significant problemsTREND:UnknownRINCIPAL VULNERABILITY:Arable ploughingNew ENTRY:NoDWNER TYPE:PrivateCONTACT:Tammy Whitaker 01904 601880DWNER TYPE:FrivateCONTACT:Tammy Whitaker 01904 601880DESIGNATION:Scheduled MonumentLIST ENTRY NUMBER:1004912DESIGNATION:Scheduled MonumentLIST ENTRY NUMBER:1004912DESIGNATION:Scheduled MonumentLIST ENTRY NUMBER:1004912DESIGNATION:Scheduled MonumentMEN ENTRY:DecliningCONDITION:Arable ploughingNEW ENTRY:No	CONDITION:		TREND:	Stable
Initial Constraints Three round barrows at Three Hills 500m north east of Camp House, West Tanfield DESIGNATION: Scheduled Monument LIST ENTRY NUMBER: 1015764 CONDITION: Extensive significant problems TREND: Unknown RINCIPAL VULNERABILITY: Arable ploughing NEW ENTRY: No DWNER TYPE: Private CONTACT: Tammy Whitaker 01904 601880 State NAME: Earth circles, cursus, pit alignments and burial sites near Nosterfield and Thornborough, including Centre House, West Tanfield / East Tanfield / East Tanfield 1004912 CONDITION: Scheduled Monument LIST ENTRY NUMBER: 1004912 CONDITION: Generally satisfactory but with significant localised problems TREND: Declining CONDITION: Arable ploughing NEW ENTRY: No	PRINCIPAL VULNERABILITY:	Vehicle damage/erosion - moderate	NEW ENTRY?:	No
Designation:Scheduled MonumentLIST ENTRY NUMBER:1015764CONDITION:Extensive significant problemsTREND:UnknownRINCIPAL VULNERABILITY:Arable ploughingNEW ENTRY::NoDWWRET TYPE:PrivateCONTACT:Tammy Whitaker 01904 601880Stre NAME:Earth circles, cursus, pit alignments and burial sitesScheduled MonumentIST ENTRY NUMBER:DESIGNATION:Scheduled MonumentIST ENTRY NUMBER:1004912CONDITION:Generally satisfactory but with significant localised problemsTREND:DecliningRINCIPAL VULNERABILITY:Arable ploughingNEW ENTRY?:No	DWNER TYPE:	Private	CONTACT:	Tammy Whitaker 01904 601880
CONDITION:Extensive significant problemsTREND:UnknownRINCIPAL VULNERABILITY:Arable ploughingNEW ENTRY?:NoDWNER TYPE:PrivateCONTACT:Tammy Whitaker 01904 601880ITE NAME:Earth circles, cursus, pit alignments and burial sites round barrow, West Tanfield / East TanfieldLIST ENTRY NUMBER:1004912DESIGNATION:Scheduled MonumentLIST ENTRY NUMBER:1004912CONDITION:Generally satisfactory but with significant localised problemsTREND:DecliningRINCIPAL VULNERABILITY:Arable ploughingNEW ENTRY?:No	ITE NAME:	Three round barrows at Three Hills 500m north e	ast of Camp House	, West Tanfield
RINCIPAL VULNERABILITY: Arable ploughing NEW ENTRY?: No RINCIPAL VULNERABILITY: Arable ploughing CONTACT: Tammy Whitaker 01904 601880 DWW NER TYPE: Private CONTACT: Tammy Whitaker 01904 601880 ITE NAME: Earth circles, cursus, pit alignments and burial sites rear Nosterfield and Thornborough, including Centre H round barrow, West Tanfield / East Tanfield UST ENTRY NUMBER: 1004912 SEGIGNATION: Scheduled Monument UST ENTRY NUMBER: 1004912 CONDITION: Generally satisfactory but with significant localised problems TREND: Declining RINCIPAL VULNERABILITY: Arable ploughing NEW ENTRY?: No	DESIGNATION:	Scheduled Monument	LIST ENTRY NUMBER:	1015764
DWINER TYPE:PrivateCONTACT:Tammy Whitaker 01904 601880WITE NAME:Earth circles, cursus, pit alignments and burial sites near Nosterfield and Thornborough, including Centre H round barrow, West Tanfield / East TanfieldLIST ENTRY NUMBER:1004912DESIGNATION:Scheduled MonumentLIST ENTRY NUMBER:1004912CONDITION:Generally satisfactory but with significant localised problemsTREND:DecliningRINCIPAL VULNERABILITY:Arable ploughingNEW ENTRY?:No	CONDITION:	Extensive significant problems	TREND:	Unknown
ATTE NAME: Earth circles, cursus, pit alignments and burial sites new Nosterfield and Thornborough, including Centre Round barrow, West Tanfield / East Tanfield DESIGNATION: Scheduled Monument LIST ENTRY NUMBER: 1004912 CONDITION: Generally satisfactory but with significant localised problems TREND: Declining RINCIPAL VULNERABILITY: Arable ploughing NEW ENTRY?: No	PRINCIPAL VULNERABILITY:	Arable ploughing	NEW ENTRY?:	No
Instruction round barrow, West Tanfield / East Tanfield pesignation: Scheduled Monument LIST ENTRY NUMBER: 1004912 condition: Generally satisfactory but with significant localised problems TREND: Declining rund barrow, West Tanfield / East Tanfield NEW ENTRY? No	OWNER TYPE:	Private	CONTACT:	Tammy Whitaker 01904 601880
CONDITION:Generally satisfactory but with significant localised problemsTREND:DecliningRINCIPAL VULNERABILITY:Arable ploughingNEW ENTRY?:No	ITE NAME:		near Nosterfield ai	nd Thornborough, including Centre H
problems new entry? RINCIPAL VULNERABILITY: Arable ploughing	DESIGNATION:	Scheduled Monument	LIST ENTRY NUMBER:	1004912
	CONDITION:		TREND:	Declining
OWNER TYPE: Private CONTACT: Tammy Whitaker 01904 601880	PRINCIPAL VULNERABILITY:	Arable ploughing	NEW ENTRY?:	No
	OWNER TYPE:	Private	CONTACT:	Tammy Whitaker 01904 601880

PRIORITY CATEGORIES

Immediate risk of further rapid deterioration or loss of fabric; no А

- B Immediate risk of further rapid deterioration or loss of fabric; solution agreed.
 C Slow decay; no solution agreed.

 D Slow decay; solution agreed but F not yet implemented.
 E Under repair or in fair to good repair, but no user lidentified; or under threat of vacancy with no obvious new user (applicable only to buildings capable of beneficial use) use).

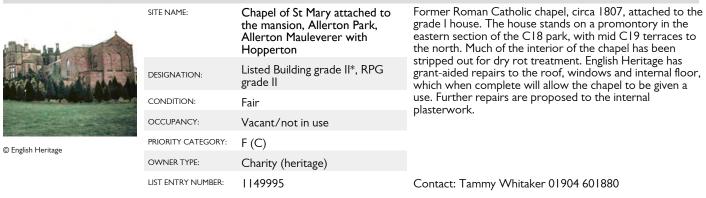
Repair scheme in progress and (where applicable) end use or user identified; functionally redundant buildings with new use agreed but not yet implemented.

NOTE Last year's priority category is shown in brackets, otherwise 'New entry' is noted.

- CA Conservation Area LB Listed Building LPA Local Planning Authon NP National Park RPG Registered Park and 0 SM Scheduled Monumen UA Unitary Authority WHS World Heritage Site
 - Conservation Area Listed Building Local Planning Authority National Park Registered Park and Garden Scheduled Monument

HERITAGE AT RISK 2013 / YORKSHIRE / HAMBLETON / HARROGATE

SITE NAME:	Four round barrows on Yearsley Moor 200m sout	h west of High Lion	s' Lodge, Yearsley	
DESIGNATION:	Scheduled Monument, RPG grade II	LIST ENTRY NUMBER:	1013446	
CONDITION:	Generally satisfactory but with significant localised problems	TREND:	Declining	
PRINCIPAL VULNERABILITY:	Plant growth	NEW ENTRY?:	No	
OWNER TYPE:	Private	CONTACT:	Tammy Whitaker 01904 601880	
SITE NAME:	Round barrow on Yearsley Moor 330m SSW of Hi	gh Lions' Lodge, Ye	arsley	
DESIGNATION:	Scheduled Monument, RPG grade II	LIST ENTRY NUMBER:	1013448	
CONDITION:	Generally satisfactory but with significant localised problems	TREND:	Declining	
PRINCIPAL VULNERABILITY:	Scrub/tree growth	NEW ENTRY?:	No	
OWNER TYPE:	Private	CONTACT:	Tammy Whitaker 01904 601880	
SITE NAME:	Round barrow on Yearsley Moor 400m south west of High Lions' Lodge, Yearsley			
DESIGNATION:	Scheduled Monument, RPG grade II	LIST ENTRY NUMBER:	1013447	
CONDITION:	Generally satisfactory but with significant localised problems	TREND:	Declining	
PRINCIPAL VULNERABILITY:	Plant growth	NEW ENTRY?:	No	
OWNER TYPE:	Private	CONTACT:	Tammy Whitaker 01904 601880	
SITE NAME:	Two round barrows on Yearsley Moor 550m south	h west of High Lion	s' Lodge, Yearsley	
	Two round barrows on Yearsley Moor 550m sout Scheduled Monument, RPG grade II	h west of High Lion LIST ENTRY NUMBER:	s' Lodge, Yearsley 1013449	
DESIGNATION:		-		
SITE NAME: DESIGNATION: CONDITION: PRINCIPAL VULNERABILITY:	Scheduled Monument, RPG grade II	LIST ENTRY NUMBER:	1013449	





	SITE NAME:	Church of St Mary, Harlow Terrace, Harrogate	Former church built circa 1916 by Sir Walter Tapper. Deterioration of the stone has occurred from an early
	DESIGNATION:	Listed Building grade II*, CA	date. There is evidence that the mineral felt to the aisle roofs is leaking. It is now proposed to convert the church
	CONDITION:	Poor	into a luxury day spa, with minimal internal subdivision. English Heritage have offered grant towards project
	OCCUPANCY:	Vacant/not in use	development.
	PRIORITY CATEGORY:	F (F)	
	OWNER TYPE:	Commercial company	
	LIST ENTRY NUMBER:	1149482	Contact: Tammy Whitaker 01904 601880

© English Heritage Archive

PRIORITY CATEGORIES

- Immediate risk of further rapid deterioration or loss of fabric; no А
- solution agreed. Immediate risk of further rapid deterioration or loss of fabric; В solution agreed but not yet implemented.
- C Slow decay; no solution agreed.
- Slow decay; solution agreed but F not yet implemented.

D

Е

Under repair or in fair to good repair, but no user identified; or under threat of vacancy with no obvious new user (applicable only to buildings capable of beneficial use).

Repair scheme in progress and (where applicable) end use or user identified; functionally redundant buildings with new use agreed but not yet implemented.

NOTE Last year's priority category is shown in brackets, otherwise 'New entry' is noted.

- CA
- LB I PA
- Conservation Area Listed Building Local Planning Authority National Park NP
- RPG Registered Park and Garden Scheduled Monument
- SM
- UA WHS Unitary Authority World Heritage Site

HERITAGE AT RISK 2013 / TORKSF			
	SITE NAME:	Coach house and bee hives approx 10 metres to north of Nutwith Cote, Grewelthorpe Road, Burton-on-Yore	Coach house with bee hives. Mid C18 and C16. The rear hall of the coach house is settling and the end return of the bee hives is failing. There are structural cracks to the right hand return and rear, and some of the copings are missing
16	DESIGNATION:	Listed Building grade II*	from the rear gable. Pointing is failing to cut stone on facades leaving some stone loose.
	CONDITION:	Poor	
	OCCUPANCY:	Part occupied/part in use	
	PRIORITY CATEGORY:	A (A)	
© Harrogate Borough Council	OWNER TYPE:	Private	
	LIST ENTRY NUMBER:	1132066	Contact: Tammy Whitaker 01904 601880
	SITE NAME:	Outbuilding approx 20m to north of Nutwith Cote, Grewelthorpe Road, Burton- on-Yore	Early C18 outbuilding/store. The building has been vacant for some time. Emergency re-roofing in corrugated asbestos was carried out many years ago. Building is slowly decaying, with open joints and defective rainwater goods.
	DESIGNATION:	Listed Building grade II*	The corrugated asbestos roof appears to be failing at the ridge and at one of the gables.
	CONDITION:	Fair	
	OCCUPANCY:	Vacant/not in use	
	PRIORITY CATEGORY:	C (C)	

Private

1316886

grade II

Vacant/not in use

Charity (heritage)

Fair

C (C)

1315590

Temple of Victory with railed

Listed Building grade II*, RPG

enclosure, Allerton Park, Flaxby

© Harrogate Borough Council

OWNER TYPE:

SITE NAME:

DESIGNATION:

CONDITION:

OCCUPANCY:

OWNER TYPE:

PRIORITY CATEGORY:

LIST ENTRY NUMBER:

LIST ENTRY NUMBER:



© Harrogate Borough Council



SITE NAME:	The Old Hall, Middleton Quernhow	Gable wall and part of the south wall of an early C17 house. Many open joints are visible and part of chimney
DESIGNATION:	Scheduled Monument and Listed Building grade II	stack appears to be unstable.
CONDITION:	Poor	
OCCUPANCY:	N/A	
PRIORITY CATEGORY:	D (C)	
OWNER TYPE:	Private	
LIST ENTRY NUMBER:	1005473 and 1150058	Contact: Tammy Whitaker 01904 601880

© English Heritage

PRIORITY CATEGORIES

Immediate risk of further rapid deterioration or loss of fabric; no А

D

Е

- solution agreed. Immediate risk of further rapid deterioration or loss of fabric; В solution agreed but not yet implemented.
- С Slow decay; no solution agreed.

Slow decay; solution agreed but $\ \ F$ not yet implemented.

Under repair or in fair to good repair, but no user identified; or under threat of vacancy with no obvious new user (applicable only to buildings capable of beneficial use).

Repair scheme in progress and (where applicable) end use or user identified; functionally redundant buildings with new use agreed but not yet implemented.

NOTE Last year's priority category is shown in brackets, otherwise 'New entry' is noted.

Contact: Tammy Whitaker 01904 601880

Contact: Tammy Whitaker 01904 601880

surrounding landscape.

Summerhouse or view point, 1790, situated on a knoll in

the park, to north west of the house. Re-roofed, cornice

grant aid from English Heritage and Harrogate Borough

Extensive views from the Temple over the park and

repaired and building made secure over 15 years ago with

Council. Repairs needed to stonework below cornice level and to steps and railings, and interior needs re-instating.

ABBREVIATIONS

- CA LB
- LPA
- Conservation Area Listed Building Local Planning Authority National Park NP
- RPG Registered Park and Garden Scheduled Monument SM
- UA WHS
 - Unitary Authority World Heritage Site

	SITE NAME:	Orangery with flanking walls, botheys and pavilion (Ripley Castle), Ripley	Classical Orangery in walled garden with flanking pavilions, circa 1785 by William Belwood. One surviving glasshouse circa 1840, now repaired. Botheys, in poor condition, to
	DESIGNATION:	Listed Building grade II*, RPG grade II, CA	rear. East Pavilion recently repaired and some emergency repairs to Orangery. The balustrade has been dismantled and the cornice has been temporarily supported to prevent
	CONDITION:	Poor	collapse.
	OCCUPANCY:	Part occupied/part in use	
	PRIORITY CATEGORY:	C (C)	
© Harrogate Borough Council	OWNER TYPE:	Private	
	LIST ENTRY NUMBER:	1315394	Contact: Tammy Whitaker 01904 601880

	SITE NAME:	Butterton Bridge, Sawley	Medieval bridge, now crossed by a public footpath. The
	DESIGNATION:	Scheduled Monument	structure is overgrown and decaying and there is danger of structural collapse. The bridge is now under new
	CONDITION:	Poor	ownership.
	OCCUPANCY:	N/A	
	PRIORITY CATEGORY:	C (C)	
Sale Ch	OWNER TYPE:	Commercial company	
Carl Carl	LIST ENTRY NUMBER:	1004202	Contact: Tammy Whitaker 01904 601880

© Harrogate Borough Council

ര

Lane, Weston storeys high. Scheduled DESIGNATION: Scheduled Monument English Heritage has gra	SITE NAME:		Ruins of a C17 park lodge, now roofless structure three storeys high. Scheduled as an Ancient Monument in 1997.
	DESIGNATION:	Scheduled Monument	English Heritage has grant-aided emergency works. An archaeological assessment and feasibility study have been
	CONDITION:	Poor	produced in an effort to find a sustainable use for the
	OCCUPANCY:	Vacant/not in use	bunding.
1	OWNER TYPE:	Commercial company	
© English Heritage	LIST ENTRY NUMBER:	1015630	Contact: Tammy Whitaker 01904 601880

STE NAMECarinfield, enclosures, boulder walling, hollow Just ENTRY NUMBER(104304DEGRAATION:Scheduled MonumentUST ENTRY NUMBER(014304conDITION:Generally satisfactory but with significant localised problemsTREND:DecliningRINCIPAL VULNERABILITY:Plant growthNEW ENTRY:NoOWERTTPE:FrinterONTACT:Tammy Writaker 01904 601800STE NAMEScheduled MonumentUST ENTRY NUMBER104969DESIGNATION:Scheduled MonumentUST ENTRY NUMBER104969CONDITION:Scheduled MonumentNEW ENTRY:NoONDITION:Generally satisfactory but with significant localised problemsTREND:DecliningONDITION:Plant growthNEW ENTRY:NoONDITION:Plant growthNEW ENTRY:NoOWINER TYPE:Plant growthNEW ENTRY:NoSTE NAME:Scheduled MonumentNEW ENTRY:NoOWINER TYPE:Plant growthNEW ENTRY:NoSTE NAME:Scheduled MonumentNEW ENTRY:NoSTE NAME:<				
CONDITION:Generally satisfactory but with significant localised problemsTREND:DecliningPRINCIPAL VULNERABILITY:Plant growthNEW ENTRY:NoOWNER TYPE:PrivateCONTACT:Tammy Whitaker 01904 601880SITE NAME:Rock with complex carving south west of a wall juttor, 265m SSW of Far High Westcliff, BewerleyDESIGNATION:Scheduled MonumentUST ENTRY NUMBER:1014969CONDITION:Generally satisfactory but with significant localised problemsTREND:DecliningPRINCIPAL VULNERABILITY:Plant growthNEW ENTRY:NoOWNER TYPE:PrivateCONTACT:Tammy Whitaker 01904 601880STEE NAME:Stone alignment west of Boroughbridge known as the Devil's Arrows.Tammy Whitaker 01904 601880STEE NAME:Stone alignment west of Boroughbridge known as the Devil's Arrows.Indiry Stones and generally satisfactory but with significant localised problemsINFERTY:1014705Stone alignment west of Boroughbridge known as the Devil's Arrows.Indiry Stones and generally satisfactory but with significant localised problemsINFERTY:1014705DESIGNATION:Scheduled MonumentLIST ENTRY NUMBER:1014705CONDITION:Generally satisfactory but with significant localised problemsTREND:InprovingCONDITION:Generally satisfactory but with significant localised problemsTREND:NoStene Align Active A	SITE NAME:	Cairnfield, enclosures, boulder walling, hollow way at 370m south east of Crag House, Askwith	and carved rocks t	owards edge of Snowden Carr centre
CONDITION:problemsproblemsDeciningPRINCIPAL VULNERABILITY:Plant growthNEW ENTRY PRINCIPAL VULNERABILITY:Plant growthNEW ENTRY PRINCIPAL VULNERABILITY:Tammy Whitaker 01904 601880SITE NAME:Rock with complex carving south west of a wall junction, 265m SSW of Far High Westcliff, BewerleyIst ENTRY NUMBER:1014969DESIGNATION:Scheduled MonumentIst ENTRY NUMBER:1014969CONDITION:Generally satisfactory but with significant localised problemsREND:DecliningPRINCIPAL VULNERABILITY:Plant growthNEW ENTRY?:NoOWNER TYPE:PrivateCONTACT:Tammy Whitaker 01904 601880StrE NAME:Stone alignment west of Boroughbridge known as the Entry?:NoSTE NAME:Scheduled MonumentIst ENTRY NUMBER:1014705DESIGNATION:Scheduled MonumentIst ENTRY NUMBER:1014705CONDITION:Generally satisfactory but with significant localised problemsItter ENTRY NUMBER:1014705DESIGNATION:Scheduled MonumentIst ENTRY NUMBER:1014705CONDITION:Generally satisfactory but with significant localised problemsTREND:ImprovingCONDITION:Generally satisfactory but with significant localised problemsREND:NoPRINCIPAL VULNERABILITY:Arable clippingNEW ENTRY?No	DESIGNATION:	Scheduled Monument	LIST ENTRY NUMBER:	1014304
OWNER TYPE:PrivateCONTACT:Tammy Whitaker 01904 601880SITE NAME:Rock with complex carving south west of a wall junction, 265m SSW of Far High Westcliff, BewerleyDESIGNATION:Scheduled MonumentLIST ENTRY NUMBER:1014969Generally satisfactory but with significant localised problemsTREND:DecliningPRINCIPAL VULNERABILITY:Plant growthNEW ENTRY?:NoOWNER TYPE:PrivateCONTACT:Tammy Whitaker 01904 601880SITE NAME:Stone alignment west of Boroughbridge known as the Devil's Arrows, including three standing stones and the setting for a fourth, BoroughbridgeLIST ENTRY NUMBER:1014705DESIGNATION:Scheduled MonumentLIST ENTRY NUMBER:1014705ImprovingONDITION:Generally satisfactory but with significant localised problemsTREND:ImprovingSITE NAME:Stone alignment west of BoroughbridgeLIST ENTRY NUMBER:1014705ORDITION:Scheduled MonumentLIST ENTRY NUMBER:1014705CONDITION:Generally satisfactory but with significant localised problemsTREND:ImprovingPRINCIPAL VULNERABILITY:Arable clippingNEW ENTRY?:No	CONDITION:		TREND:	Declining
SITE NAME: Rock with complex carving south west of a wall junction, 265m SSW of Far High Westcliff, Bewerley DESIGNATION: Scheduled Monument LIST ENTRY NUMBER: 1014969 CONDITION: Generally satisfactory but with significant localised problems TREND: Declining PRINCIPAL VULNERABILITY: Plant growth NEW ENTRY: No OWNER TYPE: Private CONTACT: Tammy Whitaker 01904 601880 SITE NAME: Scheduled Monument LIST ENTRY NUMBER: 1014705 SITE NAME: Scheduled Monument LIST ENTRY NUMBER: 1014705 OWNER TYPE: Private CONTACT: Tammy Whitaker 01904 601880 SITE NAME: Scheduled Monument LIST ENTRY NUMBER: 1014705 DESIGNATION: Scheduled Monument LIST ENTRY NUMBER: 1014705 CONDITION: Generally satisfactory but with significant localised problems TREND: Improving PRINCIPAL VULNERABILITY: Arable clipping NEW ENTRY: No	PRINCIPAL VULNERABILITY:	Plant growth	NEW ENTRY ?:	No
DESIGNATION:Scheduled MonumentLIST ENTRY NUMBER:1014969CONDITION:Generally satisfactory but with significant localised problemsTREND:DecliningPRINCIPAL VULNERABILITY:Plant growthNEW ENTRY:NoOWNER TYPE:PrivateCONTACT:Tammy Whitaker 01904 601880SITE NAME:Stone alignment west of Boroughbridge known as the Devil's Arrows, including three standing stones and the setting for a fourth, BoroughbridgeLIST ENTRY NUMBER:1014705DESIGNATION:Scheduled MonumentLIST ENTRY NUMBER:1014705CONDITION:Generally satisfactory but with significant localised problemsTREND:1014705PRINCIPAL VULNERABILITY:Arable clippingNEW ENTRY:No	OWNER TYPE:	Private	CONTACT:	Tammy Whitaker 01904 601880
CONDITION:Generally satisfactory but with significant localised problemsTREND:DecliningPRINCIPAL VULNERABILITY:Plant growthNEW ENTRY:NoOWNER TYPE:PrivateCONTACT:Tammy Whitaker 01904 601880STE NAME:Stone alignment west of Boroughbridge known as the Devil's Arrows, brutuing three standing stones and the setting for a fourth, BoroughbridgeISTE NAME:IO14705DESIGNATION:Scheduled MonumentISTE ENTRY NUMBER:1014705CONDITION:Generally satisfactory but with significant localised problemsTREND:ImprovingPRINCIPAL VULNERABILITY:Arabe clippingNEW ENTRY:No	SITE NAME:	Rock with complex carving south west of a wall ju	nction, 265m SSW	of Far High Westcliff, Bewerley
CONDITION: problems problems problems problems problems problems problems PRINCIPAL VULNERABILITY: Plant growth New ENTRY?: No OWNER TYPE: Private CONTACT: Tammy Whitaker 01904 601880 SITE NAME: Stone alignment west of Boroughbridge known as the Devil's Arrows, including three standing stones and the setting for a fourth, Boroughbridge LIST ENTRY NUMBER: 1014705 DESIGNATION: Scheduled Monument LIST ENTRY NUMBER: 1014705 CONDITION: Generally satisfactory but with significant localised problems TREND: Improving	DESIGNATION:	Scheduled Monument	LIST ENTRY NUMBER:	1014969
OWNER TYPE:PrivateCONTACT:Tammy Whitaker 01904 601880Stone alignment west of Boroughbridge known as the Devil's Arrows, including three standing stones and in setting for a fourth, BoroughbridgeLIST ENTRY NUMBER:1014705DESIGNATION:Scheduled MonumentLIST ENTRY NUMBER:1014705CONDITION:Generally satisfactory but with significant localised problemsTREND:ImprovingPRINCIPAL VULNERABILITY:Arable clippingNEW ENTRY:No	CONDITION:		TREND:	Declining
Stree NAME: Stone alignment west of Boroughbridge known as the Devil's Arrows, including three standing stones and the setting for a fourth, Boroughbridge DESIGNATION: Scheduled Monument LIST ENTRY NUMBER: 1014705 CONDITION: Generally satisfactory but with significant localised problems TREND: Improving PRINCIPAL VULNERABILITY: Arable clipping NEW ENTRY?: No	PRINCIPAL VULNERABILITY:	Plant growth	NEW ENTRY?:	No
Setting for a fourth, Boroughbridge DESIGNATION: Scheduled Monument CONDITION: Generally satisfactory but with significant localised problems TREND: Improving PRINCIPAL VULNERABILITY: Arable clipping NEW ENTRY?:	OWNER TYPE:	Private	CONTACT:	Tammy Whitaker 01904 601880
CONDITION:Generally satisfactory but with significant localised problemsTREND:ImprovingPRINCIPAL VULNERABILITY:Arable clippingNEW ENTRY?:No	SITE NAME:		the Devil's Arrows,	including three standing stones and th
problems result improving PRINCIPAL VULNERABILITY: Arable clipping NEW ENTRY?: No	DESIGNATION:	Scheduled Monument	LIST ENTRY NUMBER:	1014705
	CONDITION:		TREND:	Improving
OWNER TYPE: Private CONTACT: Tammy Whitaker 01904 601880	PRINCIPAL VULNERABILITY:	Arable clipping	NEW ENTRY ?:	No
	OWNER TYPE:	Private	CONTACT:	Tammy Whitaker 01904 601880

A immediate risk of further rapid deterioration or loss of fabric; no solution agreed.
 B Immediate risk of further rapid deterioration or loss of fabric; solution agreed but not yet implemented.
 C Slow decay; no solution agreed.

use).

b) solv decay, solution agreed but not yet implemented.
 E Under repair or in fair to good repair, but no user identified; or under threat of vacancy with no obvious new user (applicable only to buildings capable of beneficial use)

(where applicable) end use or user identified; functionally redundant buildings with new use agreed but not yet implemented.

Last year's priority category is shown in brackets, otherwise 'New entry' is noted.

- LB Listed Building LPA Local Planning Authol NP National Park RPG Registered Park and 0 SM Scheduled Monumen UA Unitary Authority WHS World Heritage Site
 - Listed Building Local Planning Authority National Park Registered Park and Garden Scheduled Monument

37

SITE NAME:	Henge monument 300m north of Nunwick, Hutte	on Conyers		
DESIGNATION:	Scheduled Monument	LIST ENTRY NUMBER:	1012724	
CONDITION:	Extensive significant problems	TREND:	Declining	
PRINCIPAL VULNERABILITY:	Arable ploughing	NEW ENTRY?:	No	
OWNER TYPE:	Private	CONTACT:	Tammy Whitaker 01904 601880	
SITE NAME:	Hutton Hall (site of), Hutton Conyers			
DESIGNATION:	Scheduled Monument	LIST ENTRY NUMBER:	1004074	
CONDITION:	Generally satisfactory but with minor localised problems	TREND:	Stable	
PRINCIPAL VULNERABILITY:	Stock erosion - localised/limited	NEW ENTRY?:	No	
OWNER TYPE:	Private	Private CONTACT:		
SITE NAME:	Round barrow 150m east of Burtree Hill, Hutton	Conyers		
DESIGNATION:	Scheduled Monument	LIST ENTRY NUMBER:	1013396	
CONDITION:	Extensive significant problems	TREND:	Declining	
PRINCIPAL VULNERABILITY:	Arable ploughing	NEW ENTRY?:	No	
OWNER TYPE:	Private	CONTACT:	Tammy Whitaker 01904 601880	
SITE NAME:	Round barrow 300m WNW of Low Barn, Hutton Conyers			
DESIGNATION:	Scheduled Monument	LIST ENTRY NUMBER:	1013395	
CONDITION:	Extensive significant problems	TREND:	Declining	
PRINCIPAL VULNERABILITY:	Arable ploughing	NEW ENTRY?:	No	
OWNER TYPE:	Private	CONTACT:	Tammy Whitaker 01904 601880	
SITE NAME:	Round barrow at Moor House, Hutton Conyers			
DESIGNATION:	Scheduled Monument	LIST ENTRY NUMBER:	1009784	
CONDITION:	Extensive significant problems	TREND:	Declining	
PRINCIPAL VULNERABILITY:	Arable ploughing	NEW ENTRY?:	No	
OWNER TYPE:	Private	CONTACT:	Tammy Whitaker 01904 601880	
ITE NAME:	Round barrow in Harland's Plantation, Hutton Co	onyers		
DESIGNATION:	Scheduled Monument	LIST ENTRY NUMBER:	1009785	
CONDITION:	Generally unsatisfactory with major localised problems	TREND:	Declining	
PRINCIPAL VULNERABILITY:	Plant growth	NEW ENTRY?:	No	
OWNER TYPE:	Private	CONTACT:	Tammy Whitaker 01904 601880	
SITE NAME:	Motte and bailey castle, known as Mowbray Cast	e, east of Kirkby Mal	zeard, Kirkby Malzeard	
DESIGNATION:	Scheduled Monument	LIST ENTRY NUMBER:	1012994	
CONDITION:	Generally satisfactory but with significant localised problems	TREND:	Declining	
PRINCIPAL VULNERABILITY:	Scrub/tree growth	NEW ENTRY?:	No	
OWNER TYPE:	Private	CONTACT:	Tammy Whitaker 01904 601880	

PRIORITY CATEGORIES

Immediate risk of further rapid deterioration or loss of fabric; no А

- B Immediate risk of further rapid deterioration or loss of fabric; solution agreed.
 C Slow decay; no solution agreed.

 D Slow decay; solution agreed but F not yet implemented.
 E Under repair or in fair to good repair, but no user lidentified; or under threat of vacancy with no obvious new user (applicable only to buildings capable of beneficial use) use).

Repair scheme in progress and (where applicable) end use or user identified; functionally redundant buildings with new use agreed but not yet implemented.

NOTE Last year's priority category is shown in brackets, otherwise 'New entry' is noted.

- CA Conservation Area LB Listed Building LPA Local Planning Authon NP National Park RPG Registered Park and 0 SM Scheduled Monumen UA Unitary Authority WHS World Heritage Site Conservation Area Listed Building Local Planning Authority National Park Registered Park and Garden Scheduled Monument

HERITAGE AT RISK 2013 / YORKSH	IIRE / HARROGATE			
SITE NAME:	Rougemont Cast	le ringwork and bailey and associa	ted fishponds and c	outwork, Kirkby Overblow / Weeton
DESIGNATION:	Scheduled Monur	nent	LIST ENTRY NUMBER:	1010026
CONDITION:	Generally unsatisfactory with major localised problems		TREND:	Declining
PRINCIPAL VULNERABILITY:	Animal burrowing	g - moderate	NEW ENTRY?:	No
OWNER TYPE:	Private		CONTACT:	Tammy Whitaker 01904 601880
SITE NAME:	Medieval monast	ic fishponds immediately east of Pa	ark House, Marking	ton with Wallerthwaite
DESIGNATION:	Scheduled Monument		LIST ENTRY NUMBER:	1018691
CONDITION:	Generally unsatisfactory with major localised problems		TREND:	Declining
PRINCIPAL VULNERABILITY:	Vehicle damage/	erosion - extensive	NEW ENTRY?:	No
OWNER TYPE:	Private		CONTACT:	Tammy Whitaker 01904 601880
SITE NAME:	Moated site 50m	north west of Red House, Moor	Monkton	
DESIGNATION:	Scheduled Monur	ment	LIST ENTRY NUMBER:	1020887
CONDITION:	Generally unsatis problems	factory with major localised	TREND:	Declining
PRINCIPAL VULNERABILITY:	Drainage/dewatering		NEW ENTRY?:	No
OWNER TYPE:	Private		CONTACT:	Tammy Whitaker 01904 601880
SITE NAME:	Moated site 50m	north east of North Rigton Schoo	ol, North Rigton	
DESIGNATION:	Scheduled Monur	ment	LIST ENTRY NUMBER:	1017716
CONDITION:	Generally satisfactory but with significant localised problems		TREND:	Declining
PRINCIPAL VULNERABILITY:	Stock erosion - moderate		NEW ENTRY?:	No
OWNER TYPE:	Private	vate CONTACT: Tammy Whitaker		Tammy Whitaker 01904 601880
13.00	SITE NAME:	Allerton Park, Allerton Mauleverer with Hopperton / Flaxby	Mid C19 terraced gardens which provide the set country house, surrounded by parkland which w enlarged in the 1720s and reworked in the 1770	
1	DESIGNATION:	Registered Park and Garden grade II, 19 LBs		ng has significantly changed the character cape and a number of listed structures a n.
	CONDITION:	Generally unsatisfactory with major localised problems		
	VULNERABILITY:	Medium		
English Heritage	TREND:	Declining		
	NEW ENTRY?:	No		
	OWNER TYPE:	Private, multiple owners		
	LIST ENTRY NUMBER:	1000402	Contact: Tammy	Whitaker 01904 601880
and and the	SITE NAME:	Plumpton Rocks, Plompton	Mid C18 pleasure	e grounds laid out with advice from Johr
- All mat	DESIGNATION:	Registered Park and Garden grade II*, 12 LBs, CA	Carr as the grounds for a country house built within existing park of C16 origin. Painted by JMW Turner 1798. Landscape designed around an artificial lake contained by dam, probably designed by John Carr. surrounded by picturesque sandstone outcrops free surmounted by trees. Progressive silting of lake and regeneration of trees and shrubs is severely compro-	
Carlor Party	CONDITION:	Generally satisfactory but with significant localised problems		
	VULNERABILITY:	Medium		
CD Astronom			s within the site and the relationships of nd lake. Natural England Higher Level	
	NEW ENTRY?:	No	Stewardship agreement in place.	
© English Heritage				

© English Heritage

Stewardship agreement in place. No Private 1000535

Contact: Tammy Whitaker 01904 601880

PRIORITY CATEGORIES

- Immediate risk of further rapid deterioration or loss of fabric; no А
- Immediate risk of further rapid deterioration or loss of fabric; solution agreed but not yet В implemented.
- C Slow decay; no solution agreed.

OWNER TYPE:

LIST ENTRY NUMBER:

- D Slow decay: solution agreed but F not yet implemented.
 E Under repair or in fair to good repair, but no user identified; or under threat of vacancy with no obvious new user (applicable only to buildings capable of beneficial use) use).
 - Repair scheme in progress and (where applicable) end use or user identified; functionally redundant buildings with new use agreed but not yet implemented.
- NOTE Last year's priority category is shown in brackets, otherwise 'New entry' is noted.

- CA LB LPA NP RPG SM
- Conservation Area Listed Building Local Planning Authority National Park Registered Park and Garden Scheduled Monument
- UA Unitary Authority WHS World Heritage Site

2012 (VORKELINE / LARROCATE / NORTH VORK MOORS (NR)

HERITAGE AT RISK 2013 / YORKSH	IIRE / HARROGATE / N	ORTH YORK MOORS (NP)	
	SITE NAME:	Swinton Castle, Swinton with Warthermarske	Gardens and extensive pleasure grounds with grottos, rustic bridges and rockwork laid out from 1796 to c1820
	DESIGNATION:	Registered Park and Garden grade II*, 6 LBs	under the direction of Adam Mickle the second and others for Sir William Danby, incorporating lakes and landscaping of c1760. The park probably has C17 or earlier origins.
	CONDITION:	Generally satisfactory but with significant localised problems	Significant proportion of the tree cover has reached maturity and beyond, some structures in poor condition and water bodies in Quarry Gill woods heavily silted.
AGS THE	VULNERABILITY:	Medium	and water bodies in Quarry Clin woods neavily sheed.
© English Heritage	TREND:	Declining	
	NEW ENTRY ?:	No	
	OWNER TYPE:	Private	
	LIST ENTRY NUMBER:	1001074	Contact: Tammy Whitaker 01904 601880
	SITE NAME:	Battle of Boroughbridge, Boroughbridge / Langthorpe / Milby	Thomas Earl of Lancaster's 1322 revolt against Edward II ended with defeat as his army attempted to retreat north and cross the River Ure. Much of the battlefield lies under
	DESIGNATION:	Registered Battlefield, 2 LBs, part in CA	modern Boroughbridge; further expansion is possible north of the river.
	CONDITION:	Generally satisfactory but with significant localised problems	
	VULNERABILITY:	Medium	

© Battlefields Trust

C

-	DESIGNATION:	Registered Battlefield, 2 LBs, part in CA	modern Boroughbridge; further expansion is p of the river.
	CONDITION:	Generally satisfactory but with significant localised problems	
	VULNERABILITY:	Medium	
	TREND:	Stable	
	PRIORITY CATEGORY:	С	
	OWNER TYPE:	Private	
	LIST ENTRY NUMBER:	1000003	Contact: Tammy Whitaker 01904 601880

NORTH YORK MOORS (NP)

	SITE NAME:	Ruins of Whorlton Castle Undercroft, Castle Bank, Whorlton, Hambleton	C14 castle. Parts of two vaulted chambers remain. English Heritage grant has been offered towards project development for a scheme to convert the adjacent
	DESIGNATION:	Scheduled Monument and Listed Buildings - 2 grade I; I grade II*, part in CA	gatehouse into holiday accommodation. If this goes ahead the undercroft will be repaired as part of the scheme.
	CONDITION:	Poor	
© English Heritage Archive	OCCUPANCY:	N/A	
	PRIORITY CATEGORY:	D (D)	
	OWNER TYPE:	Private	
	LIST ENTRY NUMBER:	1007641 and 1151332; 1294328; 1189310	Contact: Tammy Whitaker 01904 601880



© English Heritage Archive

SITE NAME:	Whorlton Castle Gatehouse, Castle Bank, Whorlton, Hambleton	Shell remains of a late C14 gatehouse, which was altered in the C16. Conservation plan complete. Possible conversion to holiday accommodation being considered and English
DESIGNATION:	Scheduled Monument and Listed Buildings - 2 grade I; I grade II*, part in CA	Heritage grant has been offered towards project development.
 CONDITION:	Fair	
OCCUPANCY:	Vacant/not in use	
PRIORITY CATEGORY:	D (D)	
OWNER TYPE:	Private	
LIST ENTRY NUMBER:	1007641 and 1151332; 1294328; 1189310	Contact: Tammy Whitaker 01904 601880

PRIORITY CATEGORIES

- Immediate risk of further rapid deterioration or loss of fabric; no А
- Immediate risk of further rapid deterioration or loss of fabric; solution agreed but not yet В implemented.
- C Slow decay; no solution agreed.
- D Slow decay; solution agreed but F not yet implemented.
 E Under repair or in fair to good repair, but no user identified; or under threat of vacancy with no obvious new user (applicable only to buildings capable of beneficial use)

use).

Repair scheme in progress and (where applicable) end use or user identified; functionally redundant buildings with new use agreed but not yet implemented.

NOTE Last year's priority category is shown in brackets, otherwise 'New entry' is noted.

- CA Conservation Area LB Listed Building LPA Local Planning Authon NP National Park RPG Registered Park and 0 SM Scheduled Monumen UA Unitary Authority WHS World Heritage Site Conservation Area Listed Building Local Planning Authority National Park Registered Park and Garden Scheduled Monument

	SITE NAME:	lonic Temple, Duncombe Park Estate, Helmsley, Ryedale	Decorative temple, circa 1730, attributed to Vanbrugh, situated at the north end of the approximately 800 metres
	DESIGNATION:	Listed Building grade I, RPG grade I	long, grass East Terrace, approximately 120 metres east of the house. The column shafts are badly decayed. Grant has been offered for repair and a scheme is in preparation.
	CONDITION:	Poor	
	OCCUPANCY:	N/A	
	PRIORITY CATEGORY:	F (D)	
© English Heritage	OWNER TYPE:	Private	
	LIST ENTRY NUMBER:	493	Contact: Tammy Whitaker 01904 601880

	SITE NAME:	Tuscan Temple, Duncombe Park Estate, Helmsley, Ryedale	Decorative temple circa 1730 in the Palladian style situated at the south end of the East Terrace. The column shafts are
	DESIGNATION:	Listed Building grade I, RPG grade I	badly decayed and internal plasterwork in poor repair. A repair scheme is in preparation and funding has been identified.
	CONDITION:	Poor	
	OCCUPANCY:	N/A	
	PRIORITY CATEGORY:	D (D)	
	OWNER TYPE:	Private	
© English Heritage	LIST ENTRY NUMBER:	1295364	Contact: Tammy Whitaker 01904 601880

	SITE NAME:	Ayton Castle, Castle Rise, West Ayton, Scarborough	Pele tower, late C14. The upper storeys are ruinous, but the undercroft still has a vaulted roof. Subject to
	DESIGNATION:	Scheduled Monument and Listed Building grade I, part in CA	weathering. Grant has been offered for a second phase of work which will complete the repair of the castle.
	CONDITION:	Poor	
	OCCUPANCY:	N/A	
	PRIORITY CATEGORY:	F (C)	
	OWNER TYPE:	Local authority	
© English Heritage Archive	LIST ENTRY NUMBER:	1015410 and 1148147	Contact: Tammy Whitaker 01904 601880

SITE NAME:	Group of round barrows on Bilsdale Moor 1/2 mi Hambleton	le (800m) north wes	t of Fangdale Beck, Bilsdale Midcable,
DESIGNATION:	Scheduled Monument	LIST ENTRY NUMBER:	1004148
CONDITION:	Generally unsatisfactory with major localised problems	TREND:	Declining
PRINCIPAL VULNERABILITY:	Other	NEW ENTRY ?:	No
OWNER TYPE:	Private	CONTACT:	Tammy Whitaker 01904 601880
SITE NAME:	Round barrow 550m east of Cam House, Bilsdale	Midcable, Hambleto	n
SITE NAME: DESIGNATION:	Round barrow 550m east of Cam House, Bilsdale Scheduled Monument	Midcable, Hambleto	n 1012488
		,	
DESIGNATION:	Scheduled Monument Generally unsatisfactory with major localised	LIST ENTRY NUMBER:	1012488

PRIORITY CATEGORIES

Immediate risk of further rapid deterioration or loss of fabric; no А

- Immediate risk of further rapid deterioration or loss of fabric; solution agreed but not yet В
- implemented. C Slow decay; no solution agreed.

 D Slow decay; solution agreed but F not yet implemented.
 E Under repair or in fair to good repair, but no user identified; or under threat of vacancy with no obvious new user (applicable only to buildings capable of beneficial use) use).

Repair scheme in progress and (where applicable) end use or user identified; functionally redundant buildings with new use agreed but not yet implemented.

NOTE Last year's priority category is shown in brackets, otherwise 'New entry' is noted.

- CA Conservation Area LB Listed Building LPA Local Planning Authon NP National Park RPG Registered Park and 0 SM Scheduled Monumen UA Unitary Authority WHS World Heritage Site

 - Conservation Area Listed Building Local Planning Authority National Park Registered Park and Garden Scheduled Monument

site name:	Pit alignment forming part of the Cleave Dyke syst Hambleton	em 1000m north w	est of Dialstone Farm, Boltby,	
DESIGNATION:	Scheduled Monument	LIST ENTRY NUMBER:	1010345	
CONDITION:	Extensive significant problems	TREND:	Declining	
PRINCIPAL VULNERABILITY:	Arable ploughing	NEW ENTRY ?:	No	
OWNER TYPE:	Private	CONTACT:	Tammy Whitaker 01904 601880	
SITE NAME:	Pit alignment, part of the Cleave Dyke prehistoric High Paradise, Boltby, Hambleton	boundary system ar	nd round barrow 450m south east c	
DESIGNATION:	Scheduled Monument	LIST ENTRY NUMBER:	1015576	
CONDITION:	Extensive significant problems	TREND:	Declining	
PRINCIPAL VULNERABILITY:	Arable ploughing	NEW ENTRY?:	No	
OWNER TYPE:	Private	CONTACT:	Tammy Whitaker 01904 601880	
SITE NAME:	Ravensthorpe manor house (site of), Boltby, Hamb	leton		
DESIGNATION:	Scheduled Monument	LIST ENTRY NUMBER:	1004083	
CONDITION:	Generally satisfactory but with minor localised problems	TREND:	Stable	
PRINCIPAL VULNERABILITY:	Animal burrowing - localised/limited	NEW ENTRY?:	No	
OWNER TYPE:	Private	CONTACT:	Tammy Whitaker 01904 601880	
SITE NAME:	Round barrow 400m south east of Hill Fort Windypit, Boltby, Hambleton			
DESIGNATION:	Scheduled Monument	LIST ENTRY NUMBER:	1010341	
CONDITION:	Extensive significant problems	TREND:	Declining	
PRINCIPAL VULNERABILITY:	Arable ploughing	NEW ENTRY?:	No	
OWNER TYPE:	Private	CONTACT:	Tammy Whitaker 01904 601880	
SITE NAME:	Round barrow 500m south east of Hill Fort Windypit, Boltby, Hambleton			
DESIGNATION:	Scheduled Monument	LIST ENTRY NUMBER:	1010342	
CONDITION:	Generally satisfactory but with significant localised problems	TREND:	Declining	
PRINCIPAL VULNERABILITY:	Arable clipping	NEW ENTRY?:	No	
OWNER TYPE:	Private	CONTACT:	Tammy Whitaker 01904 601880	
SITE NAME:	Round barrow 600m north east of South Woods,	Boltby, Hambleton		
DESIGNATION:	Scheduled Monument	LIST ENTRY NUMBER:	1013085	
CONDITION:	Generally satisfactory but with significant localised problems	TREND:	Declining	
PRINCIPAL VULNERABILITY:	Arable clipping	NEW ENTRY?:	No	
OWNER TYPE:	Private	CONTACT:	Tammy Whitaker 01904 601880	
SITE NAME:	Round barrow 650m east of South Woods, Boltby	, Hambleton		
DESIGNATION:	Scheduled Monument	LIST ENTRY NUMBER:	1010343	
CONDITION:	Extensive significant problems	TREND:	Declining	
PRINCIPAL VULNERABILITY:	Arable ploughing	NEW ENTRY?:	No	
OWNER TYPE:	Private	CONTACT:	Tammy Whitaker 01904 601880	

PRIORITY CATEGORIES

Immediate risk of further rapid deterioration or loss of fabric; no А

- B Immediate risk of further rapid deterioration or loss of fabric; solution agreed.
 C Slow decay; no solution agreed.

 D Slow decay; solution agreed but F not yet implemented.
 E Under repair or in fair to good repair, but no user identified; or under threat of vacancy with no obvious new user (applicable only to buildings capable of beneficial use) use).

Repair scheme in progress and (where applicable) end use or user identified; functionally redundant buildings with new use agreed but not yet implemented.

NOTE Last year's priority category is shown in brackets, otherwise 'New entry' is noted.

- CA Conservation Area LB Listed Building LPA Local Planning Authon NP National Park RPG Registered Park and 0 SM Scheduled Monumen UA Unitary Authority WHS World Heritage Site
 - Conservation Area Listed Building Local Planning Authority National Park Registered Park and Garden Scheduled Monument

SITE NAME:	Round barrow 350m west of Green Bank, Carlton	, Hambleton	
DESIGNATION:	Scheduled Monument	LIST ENTRY NUMBER:	1008856
CONDITION:	Generally satisfactory but with significant localised problems	TREND:	Declining
PRINCIPAL VULNERABILITY:	Plant growth	NEW ENTRY?:	No
OWNER TYPE:	Private	CONTACT:	Tammy Whitaker 01904 601880
SITE NAME:	Round barrow 300m south east of Faceby Plantation	on, Faceby, Hamble	ton
DESIGNATION:	Scheduled Monument	LIST ENTRY NUMBER:	1012731
CONDITION:	Generally satisfactory but with significant localised problems	TREND:	Declining
PRINCIPAL VULNERABILITY:	Vandalism	NEW ENTRY?:	No
OWNER TYPE:	Private	CONTACT:	Tammy Whitaker 01904 601880
SITE NAME:	Ayton Banks alum works, Great Ayton, Hambletor	1	
DESIGNATION:	Scheduled Monument	LIST ENTRY NUMBER:	1020347
CONDITION:	Generally unsatisfactory with major localised problems	TREND:	Declining
PRINCIPAL VULNERABILITY:	Plant growth	NEW ENTRY?:	No
OWNER TYPE:	Private	CONTACT:	Tammy Whitaker 01904 601880
GITE NAME:	Round barrow 200m south of Green Bank, Great I	Busby, Hambleton	
DESIGNATION:	Scheduled Monument	LIST ENTRY NUMBER:	1008854
CONDITION:	Generally satisfactory but with significant localised problems	TREND:	Declining
PRINCIPAL VULNERABILITY:	Plant growth	NEW ENTRY?:	No
OWNER TYPE:	Private	CONTACT:	Tammy Whitaker 01904 601880
SITE NAME:	Section of the Cleave Dyke system known as Hesk Byland and Scawton / Boltby, Hambleton	eth Dike and Silver	Hill round barrow, Hawnby / Old
DESIGNATION:	Scheduled Monument	LIST ENTRY NUMBER:	1015575
CONDITION:	Generally satisfactory but with significant localised problems	TREND:	Declining
PRINCIPAL VULNERABILITY:	Arable clipping	NEW ENTRY?:	No
OWNER TYPE:	Private	CONTACT:	Tammy Whitaker 01904 601880
SITE NAME:	Round barrow 480m east of Yorkshire Gliding Clu	b, Kilburn High and	Low, Hambleton
DESIGNATION:	Scheduled Monument	LIST ENTRY NUMBER:	1014564
CONDITION:	Extensive significant problems	TREND:	Declining
PRINCIPAL VULNERABILITY:	Arable ploughing	NEW ENTRY?:	No
OWNER TYPE:	Private	CONTACT:	Tammy Whitaker 01904 601880
SITE NAME:	Round barrow 600m north west of Garbutt Farm,	Sutton-under-Whit	estonecliffe, Hambleton
DESIGNATION:	Scheduled Monument	LIST ENTRY NUMBER:	1018550
CONDITION:	Extensive significant problems	TREND:	Declining
PRINCIPAL VULNERABILITY:	Arable ploughing	NEW ENTRY?:	No
OWNER TYPE:	Private	CONTACT:	Tammy Whitaker 01904 601880

PRIORITY CATEGORIES

Immediate risk of further rapid deterioration or loss of fabric; no А

- B Immediate risk of further rapid deterioration or loss of fabric; solution agreed.
 C Slow decay; no solution agreed.

 D Slow decay; solution agreed but F not yet implemented.
 E Under repair or in fair to good repair, but no user lidentified; or under threat of vacancy with no obvious new user (applicable only to buildings capable of beneficial use) use).

Repair scheme in progress and (where applicable) end use or user identified; functionally redundant buildings with new use agreed but not yet implemented.

NOTE Last year's priority category is shown in brackets, otherwise 'New entry' is noted.

- CA Conservation Area LB Listed Building LPA Local Planning Authon NP National Park RPG Registered Park and 0 SM Scheduled Monumen UA Unitary Authority WHS World Heritage Site Conservation Area Listed Building Local Planning Authority National Park Registered Park and Garden Scheduled Monument

SITE NAME:	Round barrow 200m north west of Scarth Nick, W	/horlton, Hambleto	n	
DESIGNATION:	Scheduled Monument	LIST ENTRY NUMBER:	1008862	
CONDITION:	Generally satisfactory but with significant localised problems	TREND:	Declining	
PRINCIPAL VULNERABILITY:	Plant growth	NEW ENTRY?:	No	
OWNER TYPE:	Private	CONTACT:	Tammy Whitaker 01904 601880	
SITE NAME:	Round barrow 500m west of Red Way Head, Who	orlton, Hambleton		
DESIGNATION:	Scheduled Monument	LIST ENTRY NUMBER:	1012728	
CONDITION:	Generally satisfactory but with significant localised problems	TREND:	Declining	
PRINCIPAL VULNERABILITY:	Plant growth	NEW ENTRY?:	No	
OWNER TYPE:	Private	CONTACT:	Tammy Whitaker 01904 601880	
SITE NAME:	Round barrow at northern edge of Snotterdale Pla	ntation, Whorlton,	Hambleton	
DESIGNATION:	Scheduled Monument	LIST ENTRY NUMBER:	1012736	
CONDITION:	Generally satisfactory but with significant localised problems	TREND:	Stable	
PRINCIPAL VULNERABILITY:	Plant growth	NEW ENTRY?:	No	
OWNER TYPE:	Private	CONTACT:	Tammy Whitaker 01904 601880	
SITE NAME:	Two round barrows 275m south of Scarth Wood, Whorlton, Hambleton			
DESIGNATION:	Scheduled Monument	LIST ENTRY NUMBER:	1011917	
CONDITION:	Generally satisfactory but with significant localised problems	TREND:	Declining	
PRINCIPAL VULNERABILITY:	Plant growth	NEW ENTRY?:	No	
OWNER TYPE:	Private	CONTACT:	Tammy Whitaker 01904 601880	
SITE NAME:	Oxmoor and Givendale Dikes: prehistoric linear bo and Yedingham, Ryedale	oundaries and assoc	ciated features, Allerston / Ebberstor	
DESIGNATION:	Scheduled Monument	LIST ENTRY NUMBER:	1020834	
CONDITION:	Generally satisfactory but with significant localised problems	TREND:	Declining	
PRINCIPAL VULNERABILITY:	Arable clipping	NEW ENTRY?:	No	
OWNER TYPE:	Private	CONTACT:	Tammy Whitaker 01904 601880	
SITE NAME:	Round barrow on Beadlam Rigg, 490m west of Sto	ne Ruckles round b	parrow, Beadlam, Ryedale	
DESIGNATION:	Scheduled Monument	LIST ENTRY NUMBER:	1019516	
CONDITION:	Generally satisfactory but with significant localised problems	TREND:	Declining	
PRINCIPAL VULNERABILITY:	Arable clipping	NEW ENTRY?:	No	
OWNER TYPE:	Private	CONTACT:	Tammy Whitaker 01904 601880	
SITE NAME:	Round barrow at Crook Staff Hill, Bransdale, Ryed	ale		
DESIGNATION:	Scheduled Monument	LIST ENTRY NUMBER:	1009360	
CONDITION:	Generally satisfactory but with significant localised problems	TREND:	Declining	
			NI	
PRINCIPAL VULNERABILITY:	Other	NEW ENTRY ?:	No	
PRINCIPAL VULNERABILITY:	Other Private	CONTACT:	No Tammy Whitaker 01904 601880	

PRIORITY CATEGORIES

Immediate risk of further rapid deterioration or loss of fabric; no А

- B Immediate risk of further rapid deterioration or loss of fabric; solution agreed.
 C Slow decay; no solution agreed.

 D Slow decay; solution agreed but F not yet implemented.
 E Under repair or in fair to good repair, but no user lidentified; or under threat of vacancy with no obvious new user (applicable only to buildings capable of beneficial use) use).

Repair scheme in progress and (where applicable) end use or user identified; functionally redundant buildings with new use agreed but not yet implemented.

NOTE Last year's priority category is shown in brackets, otherwise 'New entry' is noted.

- CA Conservation Area LB Listed Building LPA Local Planning Authon NP National Park RPG Registered Park and 0 SM Scheduled Monumen UA Unitary Authority WHS World Heritage Site Conservation Area Listed Building Local Planning Authority National Park Registered Park and Garden Scheduled Monument

SITE NAME:	Round barrow at Blanket Head, 350m north west	of Broad Head Farn	n, Ebberston and Yedingham, Ryedal
DESIGNATION:	Scheduled Monument	LIST ENTRY NUMBER:	1020698
CONDITION:	Generally unsatisfactory with major localised problems	TREND:	Declining
PRINCIPAL VULNERABILITY:	Plant growth	NEW ENTRY?:	No
OWNER TYPE:	Government or agency	CONTACT:	Tammy Whitaker 01904 601880
SITE NAME:	Blakey Howe round barrow, Farndale East / Rosed	ale West Side, Ryed	dale
DESIGNATION:	Scheduled Monument	LIST ENTRY NUMBER:	1018983
CONDITION:	Generally unsatisfactory with major localised problems	TREND:	Declining
PRINCIPAL VULNERABILITY:	Visitor erosion - extensive	NEW ENTRY?:	No
OWNER TYPE:	Private	CONTACT:	Tammy Whitaker 01904 601880
SITE NAME:	Pike Howe round cairn, Farndale East / Rosedale V	Vest Side, Ryedale	
DESIGNATION:	Scheduled Monument	LIST ENTRY NUMBER:	1018986
CONDITION:	Generally satisfactory but with significant localised problems	TREND:	Declining
PRINCIPAL VULNERABILITY:	Vandalism	NEW ENTRY?:	No
OWNER TYPE:	Private	CONTACT:	Tammy Whitaker 01904 601880
SITE NAME:	Cairnfield 200m east of Hazelshaw House, Hawnby	y, Ryedale	
DESIGNATION:	Scheduled Monument	LIST ENTRY NUMBER:	1008860
CONDITION:	Generally unsatisfactory with major localised problems	TREND:	Declining
PRINCIPAL VULNERABILITY:	Plant growth	NEW ENTRY?:	No
OWNER TYPE:	Private	CONTACT:	Tammy Whitaker 01904 601880
SITE NAME:	Cairnfield 500m north east of Bumper Castle, Haw	vnby, Ryedale	
DESIGNATION:	Scheduled Monument	LIST ENTRY NUMBER:	1009358
CONDITION:	Generally unsatisfactory with major localised problems	TREND:	Declining
PRINCIPAL VULNERABILITY:	Other	NEW ENTRY?:	No
OWNER TYPE:	Private	CONTACT:	Tammy Whitaker 01904 601880
SITE NAME:	Round barrow I Im east of Hazel Head Wood, Ha	wnby, Ryedale	
DESIGNATION:	Scheduled Monument	LIST ENTRY NUMBER:	1008585
CONDITION:	Generally unsatisfactory with major localised problems	TREND:	Declining
PRINCIPAL VULNERABILITY:	Plant growth	NEW ENTRY?:	No
OWNER TYPE:	Private	CONTACT:	Tammy Whitaker 01904 601880
SITE NAME:	Round barrow 150m north east of Silver Hill Farm	, Hawnby, Ryedale	
DESIGNATION:	Scheduled Monument	LIST ENTRY NUMBER:	1016052
CONDITION:	Generally unsatisfactory with major localised problems	TREND:	Stable
PRINCIPAL VULNERABILITY:	Arable clipping	NEW ENTRY?:	No
OWNER TYPE:	Private	CONTACT:	Tammy Whitaker 01904 601880

PRIORITY CATEGORIES

Immediate risk of further rapid deterioration or loss of fabric; no А

- B Immediate risk of further rapid deterioration or loss of fabric; solution agreed.
 C Slow decay; no solution agreed.

 D Slow decay; solution agreed but F not yet implemented.
 E Under repair or in fair to good repair, but no user lidentified; or under threat of vacancy with no obvious new user (applicable only to buildings capable of beneficial use) use).

Repair scheme in progress and (where applicable) end use or user identified; functionally redundant buildings with new use agreed but not yet implemented.

NOTE Last year's priority category is shown in brackets, otherwise 'New entry' is noted.

- CA Conservation Area LB Listed Building LPA Local Planning Authon NP National Park RPG Registered Park and 0 SM Scheduled Monumen UA Unitary Authority WHS World Heritage Site Conservation Area Listed Building Local Planning Authority National Park Registered Park and Garden Scheduled Monument

SITE NAME:	Round barrow 500m east of Silver Hill Farm, Hawr	nby. Rvedale	
DESIGNATION:	Scheduled Monument	LIST ENTRY NUMBER:	1016066
CONDITION:	Generally satisfactory but with significant localised problems	TREND:	Declining
PRINCIPAL VULNERABILITY:	Arable clipping	NEW ENTRY?:	No
OWNER TYPE:	Private	CONTACT:	Tammy Whitaker 01904 601880
SITE NAME:	Round barrow 500m north west of Lower Locker	Farm, Hawnby, Rye	dale
DESIGNATION:	Scheduled Monument	LIST ENTRY NUMBER:	1009371
CONDITION:	Generally satisfactory but with significant localised problems	TREND:	Declining
PRINCIPAL VULNERABILITY:	Plant growth	NEW ENTRY?:	No
OWNER TYPE:	Private	CONTACT:	Tammy Whitaker 01904 601880
SITE NAME:	Round barrow 550m south east of High Cote Farm	n, Hawnby, Ryedale	
DESIGNATION:	Scheduled Monument	LIST ENTRY NUMBER:	1013223
CONDITION:	Generally satisfactory but with significant localised problems	TREND:	Declining
PRINCIPAL VULNERABILITY:	Plant growth	NEW ENTRY?:	No
OWNER TYPE:	Private	CONTACT:	Tammy Whitaker 01904 601880
SITE NAME:	Two round barrows at Sour Milk Hills, Hawnby, Ry	yedale	
DESIGNATION:	Scheduled Monument	LIST ENTRY NUMBER:	1008442
CONDITION:	Generally satisfactory but with minor localised problems	TREND:	Declining
PRINCIPAL VULNERABILITY:	Other	NEW ENTRY ?:	No
OWNER TYPE:	Private	CONTACT:	Tammy Whitaker 01904 601880
SITE NAME:	Douthwaite pillow mounds, Hutton-le-Hole, Ryeda	le	
DESIGNATION:	Scheduled Monument	LIST ENTRY NUMBER:	1016024
CONDITION:	Generally unsatisfactory with major localised problems	TREND:	Declining
PRINCIPAL VULNERABILITY:	Plant growth	NEW ENTRY?:	No
OWNER TYPE:	Private	CONTACT:	Tammy Whitaker 01904 601880
SITE NAME:	Four round barrows one 400m and three 540m ea	st of Grouse Hall, H	Hutton-le-Hole, Ryedale
DESIGNATION:	Scheduled Monument	LIST ENTRY NUMBER:	1016023
CONDITION:	Generally unsatisfactory with major localised problems	TREND:	Declining
PRINCIPAL VULNERABILITY:	Plant growth	NEW ENTRY?:	No
OWNER TYPE:	Private	CONTACT:	Tammy Whitaker 01904 601880
site name:	Two round barrows, 245m and 340m north west o	of Barmoor Lodge,	Hutton-le-Hole, Ryedale
DESIGNATION:	Scheduled Monument	LIST ENTRY NUMBER:	1016022
CONDITION:	Unknown	TREND:	Declining
PRINCIPAL VULNERABILITY:	Plant growth	NEW ENTRY?:	No
OWNER TYPE:	Private	CONTACT:	Tammy Whitaker 01904 601880

PRIORITY CATEGORIES

Immediate risk of further rapid deterioration or loss of fabric; no А

- B Immediate risk of further rapid deterioration or loss of fabric; solution agreed.
 C Slow decay; no solution agreed.

 D Slow decay; solution agreed but F not yet implemented.
 E Under repair or in fair to good repair, but no user lidentified; or under threat of vacancy with no obvious new user (applicable only to buildings capable of beneficial use) use).

Repair scheme in progress and (where applicable) end use or user identified; functionally redundant buildings with new use agreed but not yet implemented.

NOTE Last year's priority category is shown in brackets, otherwise 'New entry' is noted.

- Conservation Area Listed Building Local Planning Authority National Park Registered Park and Garden Scheduled Monument
- CA Conservation Area LB Listed Building LPA Local Planning Authon NP National Park RPG Registered Park and 0 SM Scheduled Monumen UA Unitary Authority WHS World Heritage Site

SITE NAME:	Round barrow 400m north east of Low Pasture Fa	rm, Lockton, Ryeda	ale	
DESIGNATION:	Scheduled Monument	LIST ENTRY NUMBER:	1021097	
CONDITION:	Extensive significant problems	TREND:	Declining	
PRINCIPAL VULNERABILITY:	Arable ploughing	NEW ENTRY?:	No	
OWNER TYPE:	Private	CONTACT:	Tammy Whitaker 01904 601880	
SITE NAME:	Round barrow 430m north west of Crossdale Hea	d, Lockton, Ryedale	2	
DESIGNATION:	Scheduled Monument	LIST ENTRY NUMBER:	1021098	
CONDITION:	Generally unsatisfactory with major localised problems	TREND:	Declining	
PRINCIPAL VULNERABILITY:	Arable ploughing	NEW ENTRY?:	No	
OWNER TYPE:	Private	CONTACT:	Tammy Whitaker 01904 601880	
SITE NAME:	Cross dyke centred 480m south of Fox and Rabbit	Farm, Lockton / TI	hornton-le-Dale, Ryedale	
DESIGNATION:	Scheduled Monument	LIST ENTRY NUMBER:	1021170	
CONDITION:	Generally satisfactory but with significant localised problems	TREND:	Stable	
PRINCIPAL VULNERABILITY:	Arable clipping	NEW ENTRY?:	No	
OWNER TYPE:	Private	CONTACT:	Tammy Whitaker 01904 601880	
SITE NAME:	Potato Nab round barrow 1020m south west of Penny Holme, Nawton, Ryedale			
DESIGNATION:	Scheduled Monument	LIST ENTRY NUMBER:	1019592	
CONDITION:	Generally satisfactory but with significant localised problems	TREND:	Declining	
PRINCIPAL VULNERABILITY:	Plant growth	NEW ENTRY?:	No	
OWNER TYPE:	Private	CONTACT:	Tammy Whitaker 01904 601880	
SITE NAME:	Round barrow 350m south of Long Plain Farm, Old	d Byland and Scawto	on, Ryedale	
DESIGNATION:	Scheduled Monument	LIST ENTRY NUMBER:	1009793	
CONDITION:	Extensive significant problems	TREND:	Declining	
PRINCIPAL VULNERABILITY:	Arable ploughing	NEW ENTRY?:	No	
OWNER TYPE:	Private	CONTACT:	Tammy Whitaker 01904 601880	
SITE NAME:	Round barrow on Scawton Moor, 620m north wes	st of High Lodge, O	ld Byland and Scawton, Ryedale	
DESIGNATION:	Scheduled Monument	LIST ENTRY NUMBER:	1019824	
CONDITION:	Extensive significant problems	TREND:	Declining	
PRINCIPAL VULNERABILITY:	Arable ploughing	NEW ENTRY?:	No	
OWNER TYPE:	Private	CONTACT:	Tammy Whitaker 01904 601880	
SITE NAME:	Four round barrows 875m north west of High Blar	nsby, Pickering, Rye	dale	
DESIGNATION:	Scheduled Monument	LIST ENTRY NUMBER:	1020818	
CONDITION:	Generally satisfactory but with significant localised problems	TREND:	Declining	
PRINCIPAL VULNERABILITY:	Arable clipping	NEW ENTRY?:	No	
OWNER TYPE:	Other	CONTACT:	Tammy Whitaker 01904 601880	

PRIORITY CATEGORIES

Immediate risk of further rapid deterioration or loss of fabric; no А

- B Immediate risk of further rapid deterioration or loss of fabric; solution agreed.
 C Slow decay; no solution agreed.

 D Slow decay; solution agreed but F not yet implemented.
 E Under repair or in fair to good repair, but no user lidentified; or under threat of vacancy with no obvious new user (applicable only to buildings capable of beneficial use) use).

Repair scheme in progress and (where applicable) end use or user identified; functionally redundant buildings with new use agreed but not yet implemented.

NOTE Last year's priority category is shown in brackets, otherwise 'New entry' is noted.

- CA Conservation Area LB Listed Building LPA Local Planning Authon NP National Park RPG Registered Park and 0 SM Scheduled Monumen UA Unitary Authority WHS World Heritage Site Conservation Area Listed Building Local Planning Authority National Park Registered Park and Garden Scheduled Monument

SITE NAME:	Round barrow 440m north of Blansby Park Farm, F	ickering, Ryedale	
DESIGNATION:	Scheduled Monument	LIST ENTRY NUMBER:	1020817
CONDITION:	Generally satisfactory but with significant localised problems	TREND:	Declining
PRINCIPAL VULNERABILITY:	Arable clipping	NEW ENTRY?:	No
OWNER TYPE:	Other	CONTACT:	Tammy Whitaker 01904 601880
SITE NAME:	Cairn cemetery north east of Birk Nab Farm, Pock	ley, Ryedale	
DESIGNATION:	Scheduled Monument	LIST ENTRY NUMBER:	1004088
CONDITION:	Generally satisfactory but with significant localised problems	TREND:	Declining
PRINCIPAL VULNERABILITY:	Plant growth	NEW ENTRY?:	No
OWNER TYPE:	Private	CONTACT:	Tammy Whitaker 01904 601880
SITE NAME:	Linear boundary earthwork 370m east of Oscar Pa	rk Farm, Rievaulx,	Ryedale
DESIGNATION:	Scheduled Monument	LIST ENTRY NUMBER:	1019340
CONDITION:	Generally satisfactory but with significant localised problems	TREND:	Declining
PRINCIPAL VULNERABILITY:	Plant growth	NEW ENTRY?:	No
OWNER TYPE:	Private	CONTACT:	Tammy Whitaker 01904 601880
SITE NAME:	Shunner Howe round barrow, Rosedale East Side /	Egton / Glaisdale /	Hartoft, Ryedale
DESIGNATION:	Scheduled Monument	LIST ENTRY NUMBER:	1018763
CONDITION:	Generally satisfactory but with significant localised problems	TREND:	Declining
PRINCIPAL VULNERABILITY:	Vandalism	NEW ENTRY?:	No
OWNER TYPE:	Private	CONTACT:	Tammy Whitaker 01904 601880
SITE NAME:	Pry Rigg round barrows, Sproxton, Ryedale		
DESIGNATION:	Scheduled Monument	LIST ENTRY NUMBER:	1004086
CONDITION:	Extensive significant problems	TREND:	Declining
PRINCIPAL VULNERABILITY:	Arable ploughing	NEW ENTRY?:	No
OWNER TYPE:	Private	CONTACT:	Tammy Whitaker 01904 601880
ITE NAME:	Two sections of Roman road on Flamborough Rigg	, Stape, Ryedale	
DESIGNATION:	Scheduled Monument	LIST ENTRY NUMBER:	1004104
CONDITION:	Unknown	TREND:	Unknown
PRINCIPAL VULNERABILITY:	Forestry	NEW ENTRY?:	No
OWNER TYPE:	Private	CONTACT:	Tammy Whitaker 01904 601880
SITE NAME:	Rabbit type 570m south east of Pexton Moor Farm	, Thornton-le-Dale	, Ryedale
DESIGNATION:	Scheduled Monument	LIST ENTRY NUMBER:	1020675
CONDITION:	Generally satisfactory but with significant localised problems	TREND:	Stable
PRINCIPAL VULNERABILITY:	Plant growth	NEW ENTRY?:	No
OWNER TYPE:	Government or agency	CONTACT:	Tammy Whitaker 01904 601880

PRIORITY CATEGORIES

Immediate risk of further rapid deterioration or loss of fabric; no А

- B Immediate risk of further rapid deterioration or loss of fabric; solution agreed.
 C Slow decay; no solution agreed.

 D Slow decay; solution agreed but F not yet implemented.
 E Under repair or in fair to good repair, but no user lidentified; or under threat of vacancy with no obvious new user (applicable only to buildings capable of beneficial use) use).

Repair scheme in progress and (where applicable) end use or user identified; functionally redundant buildings with new use agreed but not yet implemented.

NOTE Last year's priority category is shown in brackets, otherwise 'New entry' is noted.

- CA Conservation Area LB Listed Building LPA Local Planning Authon NP National Park RPG Registered Park and 0 SM Scheduled Monumen UA Unitary Authority WHS World Heritage Site Conservation Area Listed Building Local Planning Authority National Park Registered Park and Garden Scheduled Monument

PERDONNTONScheduled MonumentURT UNTY YAUMEN1020693CONDITION:Extensive significant problemsTRUS C.DecliningRescaw Values/KentryAnable ploughingKAVE NO.No.OWING TYPEPrivateCONTACT:Tammy Whitaker 01904 601880STE MARCRound barrow 650m north west of St Hild's CLU-TK. Ellerburn, THOTTON HUMEN1020694STE MARCScheduled MonumentISE MARCS WORTRN:1020694DecliningKAVE OTTON:No.CONTACT:Tammy Whitaker 01904 601880CONTACT:PrivateCONTACT:Tammy Whitaker 01904 601880CONTACT:Yarening enclosure 975m north east of High Paper Mill Farm, Thorton-Le-Dale, RyedaleDecliningCONTACT:Tammy Whitaker 01904 601880Steadow CULLEAWAUTS:Contaction:Resco.DecliningRENCEW VULLEAWAUTS:Contaction:Contaction:Tammy Whitaker 01904 601880Steadow CULLEAWAUTS:Contaction:Contaction:Tammy Whitaker 01904 601880Steadow CULLEAWAUTS:Contaction:Contaction:Tammy Whitaker 01904 601880Steadow CULLEAWAUTS:Contaction:Contaction:Tammy Whitaker 01904 601880Steadow CULLEAWAUTS:Contaction:Contaction:NoSteadow CULLEAWAUTS:Contaction:Scheduled MonumentISTENSING:NoSteadow CULLEAWAUTS:Contaction:Contaction:NoSteadow CULLEAWAUTS:Private:Contaction:NoSteadow CULLEAWAUTS:Private:Contaction:No <td< th=""><th>SITE NAME:</th><th>Round barrow 520m north west of St Hilda's Chu</th><th>rch, Ellerburn, Thor</th><th>nton-le-Dale, Ryedale</th></td<>	SITE NAME:	Round barrow 520m north west of St Hilda's Chu	rch, Ellerburn, Thor	nton-le-Dale, Ryedale
Nakkakakalantitis Arable ploughing New DRTA:: No XMMER TYPE: Private CONTACT: Tammy Whitaker 01904 601880 XMMER TYPE: Round barrow 650m north west of St Hild's Church, Ellerburn, Thorrton-le-Dale, Ryedale 020694 XMMER TYPE: Scheduled Monument UST ENTRY NUMBER 1020694 XMMER TYPE: Scheduled Monument UST ENTRY NUMBER No XMMER TYPE: Private CONTACT: Tammy Whitaker 01904 601880 XMMER TYPE: Private CONTACT: Tammy Whitaker 01904 601880 XMMER TYPE: Generally satisfactory but with significant localised problems ISSNE: Declining XMMER TYPE: Government or agency CONTACT: Tammy Whitaker 01904 601880 XMMER TYPE: Government or agency CONTACT: Tammy Whitaker 01904 601880 XMMER TYPE: Government or agency CONTACT: Tammy Whitaker 01904 601880 XMMER TYPE: Government or agency CONTACT: Tammy Whitaker 01904 601880 XMMER TYPE: Government or agency CONTACT: Tammy Whitaker 01904 601880 XMMER TYPE: Gover	DESIGNATION:	Scheduled Monument	LIST ENTRY NUMBER:	1020693
Dawnes Private CONTACT: Tammy Whitaker 01904 601880 NUMPARTYNE Round barrow 650m north west of 5t Hildá's Church, Ellerburn, Thornton-le-Dale, Ryedale 1020694 Scheduled Monument UT DUTTYN NURDS: 1020694 Scheduled Monument UT DUTTYN NURDS: 1020694 Scheduled Monument UT DUTTYN NURDS: 1020694 Scheduled Monument Tammy Whitaker 01904 601880 No Scheduled Monument US HUKTANLERSE: 1020680 Scheduled Monument US HUKTANLERSE: 1020680 Scheduled Monument US HUKTANLERSE: 1020680 Scheduled Monument US HUKTANLERSE: No Scheduled Monument US HUKTANLERSE: 1016957 Scheduled Monument US HUKTANLERSE: 1016957 Scheduled Monument US HUKTANLERSE: 1018366 Scheduled Monument US HUKTANLERSE: 1019356 Scheduled Monument <td>CONDITION:</td> <td>Extensive significant problems</td> <td>TREND:</td> <td>Declining</td>	CONDITION:	Extensive significant problems	TREND:	Declining
Provide Round barrow 650m north west of St Hilda's Church, Ellerburn, Thormton-le-Dale, Ryedale Descharitory Scheduled Monument Est Evitivi Namesci 1020694 Descharitory Extensive significant problems TREND: Declining Descharitory Arable ploughing New Extensive No Descharitory Private Contract: Tammy Whitaker 01904 601880 Stream Warrening enclosure 975m north east of High Paper Mill Farm, Thormton-le-Dale, Ryedale Declining Descharitory Scheduled Monument UST STREAM Streams 1020680 Contract: Generally satisfactory but with significant localised problems Tream Declining Rescharitory Plant growth New Entritor No Scheduled Monument IST PRIXE No No Scheduled Monument IST PRIXE N	PRINCIPAL VULNERABILITY:	Arable ploughing	NEW ENTRY?:	No
DesiGNATION Scheduled Monument IST STRYNAMEMENT Docklining CONDITION Extensive significant problems TRNC Declining PRINCIPAL VARIANT Arable ploughing New NEW No String Private CONTACT: Tammy Whitaker 01904 601880 String Warrening enclosure 975m north east of High Paper Hill Farm, Thort-U-le-Dale, Reedle Declining CONTACT: Farmany Whitaker 01904 601880 Tammy Whitaker 01904 601880 CONTACT: Farmany Whitaker 01904 601880 Declining CONTACT: Farmany Whitaker 01904 601880 Tammy Whitaker 01904 601880 CONTACT: Farmany Whitaker 01904 601880 Tammy Whitaker 01904 601880 String NAME: Government or agency CONTACT: Tammy Whitaker 01904 601880 String NAME: Government or agency CONTACT: Tammy Whitaker 01904 601880 String NAME: Government or agency CONTACT: Tammy Whitaker 01904 601880 String NAME: Round barrow in Wykeham Forest, 440m east of Jervine No Declining String NAME: Scheduled Monument Istring NAME: No Dec	OWNER TYPE:	Private	CONTACT:	Tammy Whitaker 01904 601880
CONDITION Extensive significant problems INEND: Declining RENCEAL VULNERABILITY: Arable ploughing NEW PATAYE: No SENCEAL VULNERABILITY: Arable ploughing NEW PATAYE: No SENCEAL VULNERABILITY: Arable ploughing NEW PATAYE: No SENCEAL VULNERABILITY: Arable ploughing USE VITAYE: No SENCEAL VULNERABILITY: Scheduled Monument USE VITAYE: Mo DECONDITION Generally satisfactory but with significant localised problems Inexo: Declining SCHEAL VULNERABULITY: Plant growth NeW VITAYE: No DAMEE Last profesorogh CoNTACT: Tammy Whitaker 01904 601880 SCHEAL VULNERABULITY: Plant growth No Intervieweitse Scheduled Monument UST ENTRY NUMBER Information (1994 601880) SCHEALINER Round barrow in Wykeham Forest, 440m east of Firster NUMBER: Information (1994 601880) SCHEALINER Round barrow kindeart (1000000000000000000000000000000000000	SITE NAME:	Round barrow 650m north west of St Hilda's Chu	rch, Ellerburn, Thor	nton-le-Dale, Ryedale
New ENTRY: Arable ploughing No OWNERTYPE. Private CONTACT: Tammy Whitaker 01904 601880 THE NAME. Warrening enclosure 975m north east of High Paper Mill Farm, Thornton-le-Dale, Ryedale Declining DESIGNATION: Scheduled Monument URT ENTRY NUMBER 1020680 CONNERTYPE. Plant growth No Declining RENAME. East prehistoric enclosed settlement and field system OBTOWNDY Whitaker 01904 601880 DESIGNATION: Scheduled Monument URT ENTRY NUMBER 1016957 DESIGNATION: Gevernment or agency CONTACT: Tammy Whitaker 01904 601880 DESIGNATION: Scheduled Monument URT ENTRY NUMBER 1016957 DESIGNATION: Scheduled Monument URT ENTRY NUMBER 1016957 DESIGNATION: Scheduled Monument URT ENTRY NUMBER 1016957 EDEGIGNATION: Scheduled Monument URT ENTRY NUMBER 1019356 EDEGIGNATION: Scheduled Monument URT ENTRY NUMBER 101970 EDEGIGNATION: <td< td=""><td>DESIGNATION:</td><td>Scheduled Monument</td><td>LIST ENTRY NUMBER:</td><td>1020694</td></td<>	DESIGNATION:	Scheduled Monument	LIST ENTRY NUMBER:	1020694
DWNER TIPE Private CONTACT: Tammy Whitaker 01904 601880 MIE NAME Warrening enclosure 975m north east of High Paper Mill Farm, Thorrow-Ie-Dale, Ryedale DESIGNATION Scheduled Monument Lat ENTRY NUMBER 1020680 CONDITION Generally satisfactory but with significant localised problems TREND Declining RINCERN WILLERRABUTY: Plant growth No Tammy Whitaker 01904 601880 OWNER TIPE: Government or agency CONTACT: Tammy Whitaker 01904 601880 THE NAME Late prehistoric enclosed settlement and field system TREND: Unknown Bestionality satisfactory but with significant localised problems TREND: Unknown Scheduled Monument Late NUTRY NUMER: No CONTACT: Tammy Whitaker 01904 601880 TREND: CONTACT: Scheduled Monument Late DITRY NUMER: No CONTACT: Scheduled Monument Late NUTRY NUMER:	CONDITION:	Extensive significant problems	TREND:	Declining
Marrening enclosure 975m north east of High Paper Mill Farm, Thome Dale, Ryedale accesses and the second of the second	PRINCIPAL VULNERABILITY:	Arable ploughing	NEW ENTRY?:	No
DesiGNATION: Scheduled Monument LIST ENTRY NUMBER: 1020680 CONDITION: Generally satisfactory but with significant localised problems TREND: Declining STRINCPAL VULNERABILITY: Plant growth NEW ENTRY: No DWINER TYPE: Government or agency CONTACT: Tammy Whitaker 01904 601880 STRINCPAL VULNERABILITY: Late prehistoric enclosed settlement and field system In ENTRY NUMBER: Iol (6957 CONTACT: Tammy Whitaker 01904 601880 TREND: Unknown StestGNATION: Scheduled Monument List ENTRY NUMBER: Iol (6957 CONTACT: Plant growth No No StestGNATION: Scheduled Monument List ENTRY NUMBER: Iol (6957 CONTRENT: Plant growth Netw ENTRY: No STRINCIPAL VULNERABILITY: Plant growth Netw ENTRY: No StrictPlant VULNERABILITY: Plant growth List ENTRY NUMBER: Iol (9356 CONDITION: Generally unsatisfactory with major localised problems TREND: Declining Stenduled Monument List ENTRY NUMBER:	OWNER TYPE:	Private	CONTACT:	Tammy Whitaker 01904 601880
Concernal Concernal Concernal Concernal Concernal Concernal Generally satisfactory but with significant localised problems TREND: Declining RINCIPAL VULNER/ABLITY: Plant growth New ENTRY: No OWNER TYPE: Government or agency CONTACT: Tammy Whitaker 01904 601880 are NAME: Late prehistoric enclosed settlement and field system Borrowby, Scarborough Information DESIGNATION: Scheduled Monument USE ENTRY NUMBER: 1016957 CONDITION: Generally satisfactory but with significant localised problems TREND: Onknown RINCIPAL VULNER/ABLITY: Plant growth NEW ENTRY: No CONDITION: Generally unsatisfactory with major localised problems TREND: Declining CONDITION: Generally unsatisfactory with major localised problems No Internov CONDITION: Generally unsatisfactory with major localised problems No Internov RINCIPAL VULNER/ABLITY: Animal burrowing - extensive problems No Internov CONDITION: Generally unsatisfactory with major localised problems	SITE NAME:	Warrening enclosure 975m north east of High Pap	er Mill Farm, Thorr	nton-le-Dale, Ryedale
Conclusion problems Interce Declining RINCIPAL VULNERABULTY: Plant growth New PRTRY: No OWNER TYPE: Government or agency CONTACT: Tammy Whitaker 01904 601880 art: NAMEL: Late prehistoric enclosed settlement and field system DECIMING 1016957 SERGENATION: Scheduled Monument LIST ENTRY NUMBER 1016957 CONDITION: Generally satisfactory but with significant localised problems TREND: Unknown RINCIPAL VULNERABULTY: Plant growth New ENTRY: No SCHOLTON: Generally satisfactory with migor localised problems TREND: Unknown RINCIPAL VULNERABULTY: Plant growth New ENTRY: No SCHOLTON: Generally unsatisfactory with major localised problems TREND: Declining CONDITION: Generally unsatisfactory with major localised problems No Interce SCHOLTON: Generally unsatisfactory with major localised problems No Interce SCHOLTON: Generally unsatisfactory with major localised problems No Interce SCHOLTON:	DESIGNATION:	Scheduled Monument	LIST ENTRY NUMBER:	1020680
CONNERTIFE: Government or agency CONTACT: Tammy Whitaker 01904 601880 STEE NAME: Late prehistoric enclosed settlement and field systements with significant localised problems ID16957 SERIGNATION: Scheduled Monument UST ENTRY NUMBER 1016957 CONDITION: Generally satisfactory but with significant localised problems TREND: Unknown CONDRT TYPE: Plant growth New ENTRY: No CONDRT TYPE: Round barrow in Wykeham Forest, 440m east of JETENTRY NUMBER 1019356 CONDRT TYPE: Round barrow in Wykeham Forest, 440m east of JETENTRY NUMBER 1019356 CONDRT TYPE: Round barrow in Wykeham Forest, 440m east of JETENTRY NUMBER 1019356 CONDRT TYPE: Round barrow in Wykeham Forest, 440m east of JETENTRY NUMBER 1019356 CONDRT TYPE: Round barrow in Wykeham Forest, 440m east of JETENTRY NUMBER 1019356 CONDRT TYPE: Animal burrowing - extensive No CONDRT TYPE: Animal burrowing - extensive No CONDRT TYPE: Private CONTACT: Tammy Whitaker 01904 601880 CONDRT TYPE: Frivate No Declining CONDRT TYPE: Private Scheduled Monument UST ENTRY NUMBER 101970 CONDRT TYPE: Scheduled Monument UST ENTRY NUMBER 10	CONDITION:		TREND:	Declining
STRE NAME Late prehistoric enclosed settlement and field system on Borrowby Moor, 360m south of Moor House Fail Borrowby, Scarborough DESIGNATION: Scheduled Monument UST ENTRY NUMBER: 1016957 CONDITION: Generally satisfactory but with significant localised problems TREND: Unknown RRINCIPAL VULNERABILITY: Plant growth NEW ENTRY: No OWNRE TYPE: Private CONTACT: Tammy Whitaker 01904 601880 STRE NAME: Round barrow in Wykeham Forest, 440m east of Jenny Thrush Spring, Brompton, Scarborough Designation: DESIGNATION: Scheduled Monument UST ENTRY NUMBER: 1019356 CONTOR: Generally unsatisfactory with major localised problems TREND: Declining RRINCIPAL VULNERABILITY: Animal burrowing - extensive NEW ENTRY: No OWNER TYPE: Private CONTACT: Tammy Whitaker 01904 601880 OWNER TYPE: Private CONTACT: Tammy Whitaker 01904 601880 OWNER TYPE: Private CONTACT: Tammy Whitaker 01904 601880 CONTACT: Tammy Whitaker 01904 601880 TREND: Declining CONTACT: </td <td>PRINCIPAL VULNERABILITY:</td> <td>Plant growth</td> <td>NEW ENTRY ?:</td> <td>No</td>	PRINCIPAL VULNERABILITY:	Plant growth	NEW ENTRY ?:	No
Name Borrowby, Scarborough DesiGNATION: Scheduled Monument LIST ENTRY NUMBER 1016957 DesiGNATION: Generally satisfactory but with significant localised problems TREND: Unknown DRINCIPAL VULNERABILITY: Plant growth NEW ENTRY: No DWNER TYPE: Private CONTACT: Tammy Whitaker 01904 601880 DESIGNATION: Scheduled Monument LIST ENTRY NUMBER 1019356 CONDITION: Generally unsatisfactory with major localised problems INEW ENTRY: No CONDITION: Generally unsatisfactory with major localised problems NEW ENTRY: No CONDITION: Generally unsatisfactory with major localised problems NEW ENTRY: No CONDITION: Generally unsatisfactory with major localised problems NEW ENTRY: No CONDITION: Generally unsatisfactory with major localised problems INEW ENTRY: No CONDITION: Generally unsatisfactory with major localised problems INEW ENTRY: No CONDITION: Generally unsatisfactory with major localised problems INEW ENTRY: No CONDITION:	OWNER TYPE:	Government or agency	CONTACT:	Tammy Whitaker 01904 601880
CONDITION:Generally satisfactory but with significant localised problemsTREND:UnknownRINCIPAL VOLUMERABILITY:Plant growthNEW ENTRY:NoOWNER TYPE:PrivateCONTACT:Tammy Whitaker 01904 601880JEERGANATION:Scheduled MonumentUST ENTRY NUMBER:1019356CONDITION:Generally unsatisfactory with major localised problemsTREND:DecliningRINCIPAL VOLUMERABILITY:Animal burrowing - extensiveNEW ENTRY:NoOWNER TYPE:PrivateCONTACT:Tammy Whitaker 01904 601880OWNER TYPE:PrivateCONTACT:Tammy Whitaker 01904 601880OWNER TYPE:PrivateCONTACT:Tammy Whitaker 01904 601880OWNER TYPE:Scheduled MonumentUST ENTRY NUMBER:1019770CONDITION:Generally unsatisfactory with major localised problemsINFE NUMER:1019770CONDITION:Scheduled MonumentUST ENTRY NUMBER:101970CONDITION:Generally unsatisfactory with major localised problemsTREND:NoCONDITION:Plant growthNEW ENTRY:NoOWNER TYPE:OtherCONTACT:Tammy Whitaker 01904 601880OWNER TYPE:Plant growthNEW ENTRY:NoOWNER TYPE:OtherCONTACT:Tammy Whitaker 01904 601880OWNER TYPE:Plant growthNEW ENTRY:NoOWNER TYPE:OtherCONTACT:Tammy Whitaker 01904 601880OWNER TYPE:Condo arrow on Maw Rigg, Lifkm South west Pitters Put Begit Bactory Dut with sign	SITE NAME:	Late prehistoric enclosed settlement and field syste Borrowby, Scarborough	em on Borrowby M	oor, 360m south of Moor House Fai
Condition:problemsFind of a field of a fiel	DESIGNATION:	Scheduled Monument	LIST ENTRY NUMBER:	1016957
WINDER TYPE:PrivateCONTACT:Tammy Whitaker 01904 601880INTE NAME:Round barrow in Wykeham Forest, 440m east of J=>>> Thrush Spring, Brompton, ScarboroughDESIGNATION:Scheduled MonumentUST ENTRY NUMBER:1019356CONDITION:Generally unsatisfactory with major localised problemsNEW ENTRY:NoCONDITION:Animal burrowing - extensiveNEW ENTRY:NoDWINER TYPE:PrivateCONTACT:Tammy Whitaker 01904 601880DWINER TYPE:PrivateCONTACT:Tammy Whitaker 01904 601880DWINER TYPE:PrivateCONTACT:Tammy Whitaker 01904 601880DESIGNATION:Scheduled MonumentUST ENTRY NUMBER:1019770DESIGNATION:Scheduled MonumentUST ENTRY NUMBER:1019770CONDITION:Generally unsatisfactory with major localised problemsREND:DecliningCONDITION:Generally unsatisfactory with major localised problemsREND:DecliningCONDITION:Plant growthNEW ENTRY:NoDWINGRAL VULNERABILITY:Plant growthNEW ENTRY:NoDESIGNATION:Scheduled MonumentUST ENTRY NUMBER:101970DESIGNATION:Scheduled MonumentUST ENTRY NUMBER:101970DESIGNATION:Scheduled MonumentUST ENTRY NUMBER:1019970DESIGNATION:Scheduled MonumentUST ENTRY NUMBER:1019970DESIGNATION:Scheduled MonumentUST ENTRY NUMBER:1019970DESIGNATION:Scheduled MonumentUST ENTRY NUMBER:1	CONDITION:		TREND:	Unknown
STEE NAME Round barrow in Wykeham Forest, 440m east of Jerry Hrush Spring, Brompton, Scarborough DESIGNATION: Scheduled Monument LIST ENTRY NUMBER; 1019356 CONDITION: Generally unsatisfactory with major localised problems TREND: Declining RRINCIPAL VULNERABILITY: Animal burrowing - extensive NEW ENTRY: No OWNER TYPE: Private CONTACT: Tammy Whitaker 01904 601880 OBEGINATION: Scheduled Monument LIST ENTRY NUMBER; 1019770 CONDITION: Generally unsatisfactory with major localised problems TREND: 019770 CONDITION: Generally unsatisfactory with major localised problems TREND: Declining CONDITION: Generally unsatisfactory with major localised problems TREND: Declining CONDITION: Plant growth NEW ENTRY: No State NAME: Scheduled Monument UST ENTRY NUMBER: No STEE NAME: Scheduled Monument UST ENTRY NUMBER: Immy Whitaker 01904 601880 State NAME: Scheduled Monument UST ENTRY NUMBER: Immy Whitaker 01904 601880 State NAME: Scheduled Monument UST ENTRY NUMBER: 1019970	PRINCIPAL VULNERABILITY:	Plant growth	NEW ENTRY ?:	No
Design ATION:Scheduled MonumentLIST ENTRY NUMBER:1019356CONDITION:Generally unsatisfactory with major localised problemsTREND:DecliningRRINCIPAL VULNERABILITY:Animal burrowing - extensiveNEW ENTRY NUMBER:NoOWNER TYPE:PrivateCONTACT:Tammy Whitaker 01904 601880STEE NAME:Round barrow known as Hunter Howe, Cloughton, Scarborough1019770Selecida ATION:Scheduled MonumentLIST ENTRY NUMBER:1019770CONDITION:Generally unsatisfactory with major localised problemsTREND:DecliningCONDITION:Plant growthNEW ENTRY:NoOwner TYPE:OtherCONTACT:Tammy Whitaker 01904 601880STEE NAME:Scheduled MonumentLIST ENTRY NUMBER:1019770CONDITION:Scheduled MonumentNEW ENTRY:NoCONDITION:Scheduled MonumentLIST ENTRY NUMBER:1019070STEE NAME:Scheduled MonumentLIST ENTRY NUMBER:1019970DESIGNATION:Scheduled MonumentLIST ENTRY NUMBER:1019970DESIGNATION:Scheduled MonumentLIST ENTRY NUMBER:1019970DESIGNATION:Scheduled MonumentLIST ENTRY NUMBER:1019970CONDITION:Generally satisfactory but with significant localised problemsTREND:DecliningCONDITION:Generally satisfactory but with significant localised problemsNew ENTRY:NoCONDITION:Plant growthNEW ENTRY:No	OWNER TYPE:	Private	CONTACT:	Tammy Whitaker 01904 601880
CONDITION:Generally unsatisfactory with major localised problemsTREND:DecliningRINCIPAL VULNERABILITY:Animal burrowing - extensiveNew ENTRY?:NoDOWNER TYPE:PrivateCONTACT:Tammy Whitaker 01904 601880DESIGNATION:Scheduled MonumentLIST ENTRY NUMBER1019770CONDITION:Generally unsatisfactory with major localised problemsTREND:DecliningCONDITION:Generally unsatisfactory with major localised problemsNew ENTRY?:NoCONDITION:OtherOtherConTACT:DecliningCONTACT:Plant growthNew ENTRY?:NoDAMER TYPE:OtherConTACT:Tammy Whitaker 01904 601880CHEND:OtherConTACT:101970CHEND:Scheduled MonumentLIST ENTRY NUMBER101970CONTACT:Scheduled MonumentLIST ENTRY NUMBER101970CONTACT:Scheduled MonumentLIST ENTRY NUMBER101970CHEND:Scheduled MonumentLIST ENTRY NUMBER101970CONDITION:Scheduled MonumentLIST ENTRY NUMBER101970CONDITION:Scheduled MonumentLIST ENTRY NUMBER101970CONDITION:Scheduled MonumentLIST ENTRY NUMBERDecliningCONDITION:Scheduled MonumentLIST ENTRY NUMBER101970CONDITION:Scheduled MonumentLIST ENTRY NUMBERNoCONDITION:Scheduled MonumentLIST ENTRY NUMBERNoCONDITION:Scheduled MonumentLIST ENTRY NUMBER	SITE NAME:	Round barrow in Wykeham Forest, 440m east of J	enny Thrush Spring	, Brompton, Scarborough
CONCINITION:problemsPrivateDecliningPRINCIPAL VULNERABILITY:Animal burrowing - extensiveNEW ENTRY:NoDOWNER TYPE:PrivateCONTACT:Tammy Whitaker 01904 601880DESIGNATION:Round barrow known as Hunter Howe, Cloughton, ScarboroughIntend:1019770DESIGNATION:Scheduled MonumentLIST ENTRY NUMBER:1019770DESIGNATION:Generally unsatisfactory with major localised problemsTREND:DecliningCONDITION:Plant growthNEW ENTRY:NoDWNER TYPE:OtherCONTACT:Tammy Whitaker 01904 601880DWNER TYPE:Scheduled MonumentNEW ENTRY:NoDWNER TYPE:OtherCONTACT:Tammy Whitaker 01904 601880DWNER TYPE:Scheduled MonumentLIST ENTRY NUMBER:101970DWNER TYPE:OtherCONTACT:Tammy Whitaker 01904 601880DWNER TYPE:Scheduled MonumentLIST ENTRY NUMBER:1019970DESIGNATION:Scheduled MonumentLIST ENTRY NUMBER:1019970DESIGNATION:Scheduled MonumentLIST ENTRY NUMBER:1019970CONDITION:Generally satisfactory but with significant localised problemsTREND:DecliningCONDITION:Plant growthNEW ENTRY:No	DESIGNATION:	Scheduled Monument	LIST ENTRY NUMBER:	1019356
DWNER TYPE:PrivateCONTACT:Tammy Whitaker 01904 601880DESIGNATION:Scheduled MonumentLIST ENTRY NUMBER:1019770DOWNER TYPE:Generally unsatisfactory with major localised problemsTREND:DecliningPRINCIPAL VULNERABILITY:Plant growthNEW ENTRY:NoDOWNER TYPE:OtherCONTACT:Tammy Whitaker 01904 601880STE NAME:Round barrow on Maw Rigg, 1.6km south west of High Langdale End, ScarboroughTammy Whitaker 01904 601880STE NAME:Scheduled MonumentLIST ENTRY NUMBER:1019970STE NAME:Scheduled MonumentLIST ENTRY NUMBER:1019970Scheduled MonumentLIST ENTRY NUMBER:1019970CONDITION:Scheduled MonumentLIST ENTRY NUMBER:1019970CONDITION:Plant growthNew ENTRY:No	CONDITION:		TREND:	Declining
STEE NAME: Round barrow known as Hunter Howe, Cloughton, Scarborough DESIGNATION: Scheduled Monument IJST ENTRY NUMBER: 1019770 CONDITION: Generally unsatisfactory with major localised problems IREND: Declining CRINCIPAL VULNERABILITY: Plant growth NEW ENTRY ?: No DWNER TYPE: Other CONTACT: Tammy Whitaker 01904 601880 STEE NAME: Scheduled Monument LIST ENTRY NUMBER: 1019970 STEE NAME: Scheduled Monument IST ENTRY NUMBER: 1019970 ONDITION: Scheduled Monument IST ENTRY NUMBER: 1019970 CONDITION: Plant growth IST ENTRY NUMBER: No	PRINCIPAL VULNERABILITY:	Animal burrowing - extensive	NEW ENTRY ?:	No
DESIGNATION:Scheduled MonumentLIST ENTRY NUMBER:1019770CONDITION:Generally unsatisfactory with major localised problemsTREND:DecliningPRINCIPAL VULNERABILITY:Plant growthNEW ENTRY NUMBER:NoOwner TYPE:OtherCONTACT:Tammy Whitaker 01904 601880SITE NAME:Scheduled MonumentLIST ENTRY NUMBER:1019970DESIGNATION:Scheduled MonumentLIST ENTRY NUMBER:1019970CONDITION:Generally satisfactory but with significant localised problemsTREND:DecliningPRINCIPAL VULNERABILITY:Plant growthNEW ENTRY?:No	OWNER TYPE:	Private	CONTACT:	Tammy Whitaker 01904 601880
CONDITION:Generally unsatisfactory with major localised problemsTREND:DecliningPRINCIPAL VULNERABILITY:Plant growthNEW ENTRY?:NoDYNER TYPE:OtherCONTACT:Tammy Whitaker 01904 601880STE NAME:Schud barrow on Maw Rigg, Lókm south west of Harry NumbersTrembe-cum-Langdale End,STE NAME:Scheduled MonumentIst ENTRY Numbers1019970CONDITION:Generally satisfactory but with significant localised problemsTREND:DecliningRINCIPAL VULNERABILITY:Plant growthNEW ENTRY?:No	SITE NAME:	Round barrow known as Hunter Howe, Cloughton	n, Scarborough	
problemsproblem	DESIGNATION:	Scheduled Monument	LIST ENTRY NUMBER:	1019770
OWNER TYPE:OtherCONTACT:Tammy Whitaker 01904 601880STE NAME:Round barrow on Maw Rigg, 1.6km south west of High Langdale End, Darncombe-cum-Langdale End, ScarboroughJarncombe-cum-Langdale End, 019970DESIGNATION:Scheduled MonumentLIST ENTRY NUMBER:1019970CONDITION:Generally satisfactory but with significant localised problemsTREND:DecliningPRINCIPAL VULNERABILITY:Plant growthNEW ENTRY?:No	CONDITION:		TREND:	Declining
SITE NAME: Round barrow on Maw Rigg, I.6km south west of Hist Langdale End, Scarborough International End, Scarborough DESIGNATION: Scheduled Monument LIST ENTRY NUMBER: 1019970 CONDITION: Generally satisfactory but with significant localised problems TREND: Declining RINCIPAL VULNERABILITY: Plant growth NEW ENTRY: No	PRINCIPAL VULNERABILITY:	Plant growth	NEW ENTRY ?:	No
NET OF LE Scarborough DESIGNATION: Scheduled Monument CONDITION: Generally satisfactory but with significant localised problems TREND: Declining RINCIPAL VULNERABILITY: Plant growth NEW ENTRY?: No	OWNER TYPE:	Other	CONTACT:	Tammy Whitaker 01904 601880
CONDITION:Generally satisfactory but with significant localised problemsTREND:DecliningPRINCIPAL VULNERABILITY:Plant growthNEW ENTRY?:No	ITE NAME:		High Langdale End,	Darncombe-cum-Langdale End,
problems new Entry: Plant growth New Entry: No	DESIGNATION:	Scheduled Monument	LIST ENTRY NUMBER:	1019970
	CONDITION:		TREND:	Declining
	PRINCIPAL VULNERABILITY:	Plant growth	NEW ENTRY?:	No
	OWNER TYPE:		CONTACT:	Tammy Whitaker 01904 601880

А

- B Immediate risk of further rapid deterioration or loss of fabric; solution agreed.
 C Slow decay; no solution agreed.

Immediate risk of further rapid deterioration or loss of fabric; no solution agreed. Immediate risk of further rapid deterioration or loss of fabric; solution agreed but not yet implemented. Slow decay; solution agreed but Under repair or in fair to good repair, but no user identified; or obvious new user (applicable only to buildings capable of beneficial user. use).

Repair scheme in progress and (where applicable) end use or user identified; functionally redundant buildings with new use agreed but not yet implemented.

NOTE Last year's priority category is shown in brackets, otherwise 'New entry' is noted.

- CA Conservation Area LB Listed Building LPA Local Planning Authon NP National Park RPG Registered Park and 0 SM Scheduled Monumen UA Unitary Authority WHS World Heritage Site Conservation Area Listed Building Local Planning Authority National Park Registered Park and Garden Scheduled Monument

Constraint Constraint Constraint Problems Interact Unknown PRINCERAL VULKERABUTY Arabe clipping No CONTRACT Tammy Whitaker 01904 601880 Tammy Whitaker 01904 601880 CONTRACT Tammy Whitaker 01904 601880 Tammy Whitaker 01904 601880 CONTRACT Read CONTRACT Tammy Whitaker 01904 601880 CONTRACT Problems No Declining CONTRACT Plant growth No Declining RENERATIONAL VULKERABUTY Plant growth No Declining CONTRACT Plant growth No Declining CONTRACT Read authority CONTRACT Tammy Whitaker 01904 601880 TETE NAME Round barrow in Newton Mulgrave Woods, 740m No CONTRACT Read authority CONTRACT Tammy Whitaker 01904 601880 TETE NAME Round barrow in Newton Mulgrave Woods, 740m No CONTRACT Forestry No Declining CONTRACT Read authority No No CONTRACT	SITE NAME:	Round barrow 520m north west of Keepers Cotta	ge, East Ayton, Sca	rborough
Control problems Find of the field Index Outcome PRINCIPAL VULUERABUTT: Arable clipping Not CONTACT: Tammy Whitaker 01904 601800 Strie MARE Round barrow in Raincliffe Woods, 420m north of D-store Lodge, East Ayton, Scarborough Declining Strie MARE Round barrow in Raincliffe Woods, 420m north of D-store Lodge, East Ayton, Scarborough Declining Strie MARE Generally satisfactory but with significant localised problems Tamay Mol Strie MARE Round barrow in Newton Mulgrave Woods, 740m Strie MARE No Strie MARE Round barrow in Newton Mulgrave Woods, 740m Tamay File Strie Str	DESIGNATION:	Scheduled Monument	LIST ENTRY NUMBER:	1008482
Description Local authority CONTACT: Tammy Whitaker 01904 601880 SERVINC Round barrow in Rainelife Woods, 420m north ICSI BATTARABORY IO21235 SERVINCE Scheduled Monument ID31 FAITABARGERY IO21235 SCHEDIERS Generally satisfactory but with significant localised INEXD Declining SCHEDIERS Plant growth NEW DATRY: No SCHEDIERS Local authority CONTACT: Tammy Whitaker 01904 601880 SCHEDIERS Round barrow in Newton Mulgrave Woods, 740m Scheduled Monument ID16571 SCHEDIERS Scheduled Monument ID16571 Scheduled Monument ID20100000000000000000000000000000000000	CONDITION:		TREND:	Unknown
Round barrow in Raincliffe Woods, 420m north of Osborne Lodge, Est Ayton, Scarborough Designation Scheduled Monument USE MERCHAUMERS 1021235 Consumose Generally satisfactory but with significant localised problems TREAD: Declining RERIGNAL YOURERABUTY: Plant growth No No CONTACT: Tammy Whitaker 01904 601880 Tammy Whitaker 01904 601880 STET MAYE Round barrow in Newton Mulgrave Woods, 740 mouth of Newton Brow, Ellerby, Scarborough Declining DESIGNATION: Scheduled Monument LIST DATATY: NUMBER 1016571 CONTACT: Forestry No Declining Strate Marke Forestry No No CONTACT: Forestry No No Strate Marke Private CONTACT: Tammy Whitaker 01904 601880 Strate Marke Private CONTACT:	PRINCIPAL VULNERABILITY:	Arable clipping	NEW ENTRY?:	No
DesiGNATION:Scheduled Monument.UST ENTRY NURSER1021235CONDITIONGenerally statisfactory but with significant localised problemsmen.b.DecliningREINCIPAL VULNERABUTY:Plant growthNoOWNER TYPE.Local authorityCONTACT:Tammy Whitaker 01904 601880STE MATE:Round barrow in Newton Mulgrave Woods, 740mSUTTATY:NoSTE MATE:Scheduled MonumentLIST ENTRY NURSER:1016571CONTONGenerally statisfactory but with significant localised problemsREND:DecliningSTE MATE:ForestryNoStephaneStephaneCONTONGenerally statisfactory but with significant localised problemsNoStephaneSTE MATE:Frister NURSER:NoStephaneCONTONExtensive significant problemsHEND:DecliningSTE MATE:Scheduled MonumentLIST ENTRY NURSER:1004892CONTONExtensive significant problemsHEND:NoCONTONExtensive significant problemsHEND:DecliningSTE MATE:Fyling medieval deer park wall section, Fylingdales, ScarboroughDecliningSTE MATE:Scheduled MonumentLIST ENTRY NURSER:1015542CONDITIONGenerally statisfactory with major localised problemsNoSTE MATE:Scheduled MonumentLIST ENTRY NURSER:1015542CONDITIONScheduled MonumentLIST ENTRY NURSER:1015542CONDITIONScheduled MonumentLIST ENTRY NURSER:1016980	OWNER TYPE:	Local authority	CONTACT:	Tammy Whitaker 01904 601880
Conversion Conversion Conversion Generally satisfactory but with significant localised problems TREND: Declining PRENCIPAL VULNERABLITY: Plant growth Now WERTRY: No OWNER ITY: Local authority CONIC: Tammy Whitaker 01904 601880 STREMATE: Scheduled Monument LIST INTRY NUMBER: 1016571 CONNERT ITY: Scheduled Monument LIST INTRY NUMBER: 1016571 CONNERT ITY: Forestry NoW WERTRY: No STREMARD: Generally satisfactory but with significant localised problems INTRY NUMBER: 1016571 CONNERT ITY: Forestry NO CONTACT: Tammy Whitaker 01904 601880 STREMARD: Extensive significant problems TREND: Docklining Scheduled Monument LIST INTRY NUMBER: 1004892 CONTIGN: Scheduled Monument LIST INTRY NUMBER: 1015542 CONTIGN: Scheduled Monument LIST INTRY NUMBER: 1015542 CONTIGN: Scheduled Monument LIST INTRY NUMBER: 1015542 CONTIGN: Schedul	SITE NAME:	Round barrow in Raincliffe Woods, 420m north of	Osborne Lodge, E	ast Ayton, Scarborough
problems problems Problems Problems Declining PRINCIPAL VULNEWAULTY: Plant growth New PRITER: No CONTRACT: Control Control Tammy Whitaker 01904 601880 STRE NAME: Round barrow in Newton Mulgrave Woods, 740m south of Newton Brow, Ellerby, Scarborough Declining DESIGNATION: Scheduled Monument UIT ENTRY NAMESE 1016571 CONDITION: Generally satisfactory but with significant localised problems TREND, Declining PRINCIPAL VULNEWARUTY: Forestry New ENTRY: No OWNERTTY: Forestry New ENTRY: No OWNERTTY: Private CONTACT: Tammy Whitaker 01904 601880 STRE NAME: High Bride Stones, Eskdaleside cum Ugglebarrby, Scarborough Declining OWNERTTY: Vehicle damage/erosion - extensive No Declining OWNERTTY: Vehicle damage/erosion - extensive No Declining OWNERTTY: Private CONTACT: Tammy Whitaker 01904 601880 STRE NAME: Fyling medieval deer park wall section, Fylingdales, Scarborough Declin	DESIGNATION:	Scheduled Monument	LIST ENTRY NUMBER:	1021235
CONNERT TIPE:Local authonityCONTACT:Tammy Whitaker 01904 601880DENERATION:Scheduled MonumentISTENTIFY MURIER1016571DENERATION:Scheduled MonumentISTENTIFY MURIER1016571CONDITION:Generally satisfactory but with significant localised problemsISENTIFY MURIERNoCONNERT TIPE:PrivateNew BITRY:NoDESIGNATION:Scheduled MonumentISTENTIFY MURIER1004892STEE MARE:High Bride Stones, Eskdaleside cum Ugglebarnby, SurveyNoNoSTEE MARE:Scheduled MonumentISTE MTRY MURIER1004892RIRICERAL VULNERABULTY:Vehicle damage/erosion - extensiveNoNoVehicle damage/erosion - extensiveNoNoNoOWNERT TIPE:Vehicle damage/erosion - extensiveNoNoOWNERT TIPE:Scheduled MonumentISTENTAT MURIER1015542CONDITION:Scheduled MonumentISTENTAT MURIERNoCONDITION:Generally unsatisfactory with major localised problemsISEND:NoCONDITION:Generally satisfactory but with significant localised problemsISEND:NoSTEEMARE:Scheduled MonumentISEND:NoCONDITION:Generally satisfactory but with significant localised problemsISEND:NoSTEEMARE:Scheduled MonumentISEND:NoSTEEMARE:Scheduled MonumentISEND:NoSTEEMARE:Scheduled MonumentISEND:NoSTEEMARE:Scheduled Monume	CONDITION:		TREND:	Declining
All IS NAME: Round barrow in Newton Mulgrave Woods, 740m south of Newton Brwk, Ellerby, Scarborough DESIGNATION: Scheduled Monument UST ENTRY NUMBER: 1016571 CONDITION: Generally satisfactory but with significant localised problems TREND: Declining PRINCIPAL VULNERABULTY: Forestry NEW ENTRY: No OWNER TYPE: Private CONTACT: Tammy Whitaker 01904 601880 STE NAME: High Bride Scones, Eskdaleside cum Ugglebarnby, Scarborough Declining DESIGNATION: Scheduled Monument UST ENTRY NUMBER: 1004892 CONTACT: Tammy Whitaker 01904 601880 STE NAME: High Bride Scones, Eskdaleside cum Ugglebarnby, Scarborough Declining DESIGNATION: Scheduled Monument UST ENTRY NUMBER: 1004892 CONTACT: Tammy Whitaker 01904 601880 Sterenality unsatisfactory with major localised TREND: No CONTACT: Scheduled Monument UST ENTRY: No Declining CONTACT: Contact: Tammy Whitaker 01904 601880 Sterenality unsatisfactory with major localised TREND: Declining CO	PRINCIPAL VULNERABILITY:	Plant growth	NEW ENTRY?:	No
DEBRINATION: Scheduled Monument LIST BYTRY NUMBER 1016571 CONDITION Generally satisfactory but with significant localised problems TREND: Declining RRINCERAL VULNERABULTY: Forestry New ENTRY: No OWNER TYPE: Private CONTACT: Tammy Whitaker 01904 601880 STEE NAME: High Bride Stones, Eskdaleside cum Ugglebarnby, Scatters Declining CONTACT: Tammy Whitaker 01904 601880 Steeduled Monument UST ENTRY NUMBER 1004892 CONTACT: Vehicle damage/erosion - extensive NEW ENTRY: No No CONTACT: Tammy Whitaker 01904 601880 Steeduled Monument UST ENTRY NUMBER 1015542 CONDITION Scheduled Monument UST ENTRY NUMBER 1015542 Steeduled Monument 1015542 CONDITION Generally unsatisfactory with major localised problems NEW ENTRY: No Steeduled Monument UST ENTRY NUMBER 1015642 CONDITION Generally astisfactory but with significant localised problems NEW ENTRY: No Steeduled Monument UST ENTRY NUMBER 1019698 Steedule	OWNER TYPE:	Local authority	CONTACT:	Tammy Whitaker 01904 601880
CONDITION:Generally satisfactory but with significant localised problemsTREND:DecliningRRINCHAL, VULNERABULTY:ForestryNoOWNER TYPE:PrivateCONTACT:Tammy Whitaker 01904 601880STE NAME:High Bride Stones, Eskdaleside cum Ugglebarny. Survey1004892DERIGNANTON:Scheduled MonumentUST ENTRY NUMBER:1004892DERIGNANTON:Extensive significant problemsMEND:DecliningOWNER TYPE:Vehicle damage/erosion - extensiveNoNoOWNER TYPE:PrivateCONTACT:Tammy Whitaker 01904 601880OWNER TYPE:Fyling medieval deer park wall section, Fylingdales, SurboroughISTENAME:1015542DESIGNATION:Scheduled MonumentUST ENTRY NUMBER1015542DESIGNATION:Scheduled MonumentUST ENTRY NUMBERNoCONDITION:Generally unsatisfactory with major localised problemsNEW ENTRY:NoOWNER TYPE:CollapseNEW ENTRY:NoOWNER TYPE:CollapseNEW ENTRY:NoOWNER TYPE:Scheduled MonumentUST ENTRY NUMBER1019698OWNER TYPE:CollapseNEW ENTRY:NoTENDATE:Scheduled MonumentUST ENTRY NUMBER1019698OWNER TYPE:CollapseNEW ENTRY:NoTENDATE:Scheduled MonumentUST ENTRY NUMBER1019698ONDERSTYPE:Scheduled MonumentUST ENTRY NUMBERNoONNER TYPE:Arable ploughingNEW ENTRY:NoONNER TYPE: <td>SITE NAME:</td> <td>Round barrow in Newton Mulgrave Woods, 740m</td> <td>south of Newton I</td> <td>Brow, Ellerby, Scarborough</td>	SITE NAME:	Round barrow in Newton Mulgrave Woods, 740m	south of Newton I	Brow, Ellerby, Scarborough
problems problems problems problems problems RRINCIPAL VULNERABILITY: Forestry No OWNER TYPE: Private CONTACT: Tammy Whitaker 01904 601880 STEE NAME: High Bride Stones, Eskdaleside cum Ugglebarnby, Scatter 1004892 DEBIGNATION: Scheduled Monument List ENTRY NUMBER: 1004892 CONDITION: Extensive significant problems TREND. Declining RRINCIPAL VULNERABILITY: Vehicle damage/erosion - extensive No OWNER TYPE: Private CONTACT: Tammy Whitaker 01904 601880 STEE NAME: Fyling medieval deer park wall section, Fylingdales, Scatborough TeshD. Declining Stee NAME: Scheduled Monument List ENTRY NUMBER: 1015542 CONDITION: Generally unsatisfactory with major localised problems TEShD. Declining CONDITION: Generally unsatisfactory with major localised problems No Stend Stone S10m north east of Cook House, Fylingdales, Scarborough STEE NAME: Round barrow S10m north east of Cook House, Fylingdales, Scarborough No Stend Stone Stone Stone Stone Cook House, Fylingdales, Sc	DESIGNATION:	Scheduled Monument	LIST ENTRY NUMBER:	1016571
WINER TYPE:PrivateCONTACT:Tammy Whitaker 01904 601880STE NAME:High Bride Stones, Eskdaleside cum Ugglebarnby, ScarboroughDESIGNATION:Scheduled MonumentLIST ENTRY NUMBER:1004892CONTIACT:Extensive significant problemsTREND:DecliningRRINCIPAL WULNERABILIT:Vehicle damage/erosion - extensiveNEW ENTRY:NoOWNER TYPE:PrivateCONTACT:Tammy Whitaker 01904 601880STE NAME:Fyling medieval deer park wall section, Fylingdales, ScarboroughID15542DESIGNATION:Scheduled MonumentLIST ENTRY NUMBER:1015542CONDITION:Generally unsatisfactory with major localised problemsTREND:DecliningRRINCIPAL WULNERABILITY:CollapseNEW ENTRY:NoOWNER TYPE:CollapseNEW ENTRY:NoOWNER TYPE:Round barrow 510m north east of Cook House, Fylingdales, Scarborough1016989STE NAME:Scheduled MonumentLIST ENTRY NUMBER:1019698CONTIACT:Renorally satisfactory but with significant localised problemsTREND:NoCONTIACT:PrivateContract:NoCONTIACT:Scheduled MonumentLIST ENTRY NUMBER:NoCONTIACT:Ste of Stoupe Brow alum works, 210m south east Scoupe Bank FarmyNoSte of Stoupe Brow alum works, 210m south east ENTRY NUMBER:1018145Contiact:Scheduled MonumentLIST ENTRY NUMBER:1018145Contiact:Ste of Stoupe Brow alum works, 210m south east Scoupe Bank FarmyNo<	CONDITION:		TREND:	Declining
STRE NAME High Bride Stones, Eskdaleside cum Ugglebarnby, Scarborndh STRE NAME Scheduled Monument LIST ENTRY NUMBER 1004892 CONDITION: Extensive significant problems TREND: Declining RRINCIPAL VULNERABILITY: Vehicle damage/erosion - extensive New ENTRY: No OWNER TYPE: Private CONTACT: Tammy Whitaker 01904 601880 STRE NAME: Fyling medieval deer park wall section, Fylingdales, Scarborough 1015542 DEGIGNATION: Scheduled Monument LIST ENTRY NUMBER: 1015542 CONDITION: Generally unsatisfactory with major localised problems NEW ENTRY: No OWNER TYPE: Collapse NEW ENTRY: No OWNER TYPE: Collapse CONTACT: Tammy Whitaker 01904 601880 STRE NAME: Round barrow 510m north east of Cook House, Fylingdales, Scarbornowth 1019698 STRE NAME: Scheduled Monument LIST ENTRY NUMBER: 1019698 CONTACT: Tammy Whitaker 01904 601880 STREND: Unknown OWNER TYPE: Scheduled Monument LIST ENTRY NUMBER: 1019698 CONTACT: Tammy Whitaker 01904 601880 STREND:	PRINCIPAL VULNERABILITY:	Forestry	NEW ENTRY?:	No
DESIGNATION: Scheduled Monument UST ENTRY NUMBER: 1004892 CONDITION: Extensive significant problems TREND: Declining RRINCIPAL VULNERABILITY: Vehicle damage/erosion - extensive No No OWNER TYPE: Private CONTACT: Tammy Whitaker 01904 601880 STE NAME: Fyling medieval deer park wall section, Fylingdales, Scarborough I015542 DESIGNATION: Scheduled Monument UST ENTRY NUMBER: 1015542 CONDITION: Generally unsatisfactory with major localised problems TREND: Declining RRINCIPAL VULNERABILITY: Collapse No No OWNER TYPE: Private CONTACT: Tammy Whitaker 01904 601880 STE NAME: Round barrow 510m north east of Cook House, Fylingdales, Scarborugh Internor DESIGNATION: Scheduled Monument UST ENTRY NUMBER: 1019698 CONDITION: Generally satisfactory but with significant localised problems TREND: Unknown DESIGNATION: Scheduled Monument UST ENTRY NUMBER: No CONDITION: Generally satisfactory but with significant locali	OWNER TYPE:	Private	CONTACT:	Tammy Whitaker 01904 601880
CONDITION:Extensive significant problemsTREND:DecliningRINCIPAL VULNERABILITY:Vehicle damage/erosion - extensiveNEV ENTRY:NoOWNER TYPE:PrivateCONTACT:Tammy Whitaker 01904 601880STE NAMEFyling medieval deer park wall section, Fylingdales, Scarborough1015542DEDIGIONI:Scheduled MonumentUST ENTRY NUMBER1015542CONDITION:Generally unsatisfactory with major localised problemsREND:DecliningCONDITION:CollapseNEW ENTRY:NoOWNER TYPE:CollapseNEW ENTRY:NoSTE NAMERound barrow 510m north east of Cook House, Fylingdales, Scarborough101598DESIGNATION:Scheduled MonumentUST ENTRY NUMBER1019698CONDITION:Generally satisfactory but with significant localised problemsTREND:1019698RINCIPAL VULNERABILITY:Arable ploughingNEW ENTRY:NoCONDITION:Generally satisfactory but with significant localised problemsTREND:NoRINCIPAL VULNERABILITY:Arable ploughingNEW ENTRY:NoOWNER TYPE:Ste of Stoupe Brow alum works, 210m south east Stoupe Bark Farry NUMBER1018145DESIGNATION:Scheduled MonumentUIST ENTRY NUMBER1018145DESIGNATION:Scheduled MonumentUIST ENTRY NUMBER1018145DESIGNATION:Scheduled MonumentUIST ENTRY NUMBER1018145DESIGNATION:Scheduled MonumentUIST ENTRY NUMBER1018145DESIGNATION:Scheduled Monume	SITE NAME:	High Bride Stones, Eskdaleside cum Ugglebarnby, S	carborough	
Concision Description New ENTRY: No OWNER TYPE: Private CONTACT: Tammy Whitaker 01904 601880 SITE NAME Fyling medieval deer park wall section, Fylingdales, Scarborough 1015542 DESIGNATION: Scheduled Monument UIST ENTRY NUMBER: 1015542 CONDITION: Generally unsatisfactory with major localised problems NEW ENTRY: No RRINCIPAL VULNERABILITY: Collapse NEW ENTRY: No OWNER TYPE: Private CONTACT: Tammy Whitaker 01904 601880 STE NAME Round barrow 510m north east of Cook House, Fylingdales, Scarborough Unknown DESIGNATION: Scheduled Monument UIST ENTRY NUMBER: 1019698 CONDITION: Generally satisfactory but with significant localised problems TREND: Unknown RRINCIPAL VULNERABILITY: Arable ploughing NEW ENTRY: No OWNER TYPE: Private Contractr: Tammy Whitaker 01904 601880 CONDITION: Generally satisfactory but with significant localised problems TREND: No Site Of Stoupe Brow alum works, 210m south east - Stoupe Bank Far:	DESIGNATION:	Scheduled Monument	LIST ENTRY NUMBER:	1004892
OWNER TYPE:PrivateCONTACT:Tammy Whitaker 01904 601880SRTE NAMEFyling medieval deer park wall section, Fylingdales, S-rborough015542DESIGNATION:Scheduled MonumentLIST ENTRY NUMBER:1015542CONDITION:Generally unsatisfactory with major localised problemsrREND:DecliningRRINCIPAL VULNERABILITY:CollapseNEW ENTRY:NoOWNER TYPE:PrivateControlCONTACT:Tammy Whitaker 01904 601880DESIGNATION:Scheduled MonumentUST ENTRY NUMBER:1019698DESIGNATION:Scheduled MonumentUST ENTRY NUMBER:1019698CONDITION:Generally satisfactory but with significant localised problemsrREND:UnknownCONTACT:PrivateControlControlNoCONTACT:PrivateSte of Stoupe Brow alum works, 210m south east of Stoupe Bank Far:NoSITE NAMESte of Stoupe Brow alum works, 210m south east of Stoupe Bank Far:Fylingdales, ScarboroughDESIGNATION:Scheduled MonumentUST ENTRY NUMBER:1018145SITE NAMESte of Stoupe Brow alum works, 210m south east of Stoupe Bank Far:Fylingdales, ScarboroughDESIGNATION:Scheduled MonumentUST ENTRY NUMBER:1018145DESIGNATION:Scheduled MonumentUST ENTRY NUMBER:1018145DESIGNATION:Scheduled MonumentUST ENTRY NUMBER:1018145DESIGNATION:Scheduled MonumentUST ENTRY NUMBER:1018145DESIGNATION:Scheduled MonumentUST ENTRY NUMBER:101	CONDITION:	Extensive significant problems	TREND:	Declining
STEE NAME Fyling medieval deer park wall section, Fylingdales, Suborough DESIGNATION: Scheduled Monument UST ENTRY NUMBER: 1015542 CONDITION: Generally unsatisfactory with major localised TREND: Declining PRINCIPAL VULNERABILITY: Collapse New ENTRY: No OWNER TYPE: Private CONTACT: Tammy Whitaker 01904 601880 STE NAME Round barrow 510m north east of Cook House, Fylingdales, Scarborough 1019698 CONDITION: Scheduled Monument UST ENTRY NUMBER: 1019698 CONDITION: Generally satisfactory but with significant localised problems TREND: Unknown RRINCIPAL VULNERABILITY: Arable ploughing New ENTRY: No OWNER TYPE: Private CONTACT: Tammy Whitaker 01904 601880 STE NAME Ste of Stoupe Brow alum works, 210m south east ENTRY: No STE NAME Site of Stoupe Brow alum works, 210m south east ENTRY: Io18145 DESIGNATION: Scheduled Monument UST ENTRY NUMBER: 1018145 STE NAME Site of Stoupe Brow alum works, 210m south east ENTRY: No DESIGNATION: Scheduled Monument UST ENTRY NUMBER: <td>PRINCIPAL VULNERABILITY:</td> <td>Vehicle damage/erosion - extensive</td> <td>NEW ENTRY?:</td> <td>No</td>	PRINCIPAL VULNERABILITY:	Vehicle damage/erosion - extensive	NEW ENTRY?:	No
DESIGNATION:Scheduled MonumentLIST ENTRY NUMBER:1015542CONDITION:Generally unsatisfactory with major localised problemsTREND:DecliningPRINCIPAL VULNERABILITY:CollapseNEW ENTRY?:NoOWNER TYPE:PrivateCONTACT:Tammy Whitaker 01904 601880STE NAME:Round barrow 510m north east of Cook House, Fylingdales, Scarborous1019698DESIGNATION:Scheduled MonumentLIST ENTRY NUMBER:1019698CONDITION:Generally satisfactory but with significant localised problemsTREND:UnknownCONDITION:PrivateContact:NoCONDITION:Site of Stoupe Brow alum works, 210m south eastStoupe Bank Far:NoStite NAME:Scheduled MonumentLIST ENTRY NUMBER:1018145CONDITION:Site of Stoupe Brow alum works, 210m south eastStoupe Bank Far:Fylingdales, ScarboroughDESIGNATION:Generally satisfactory but with significant localised problemsLIST ENTRY NUMBER:1018145STE NAME:Site of Stoupe Brow alum works, 210m south eastFunder:1018145CONDITION:Generally satisfactory but with significant localised problemsTREND:DecliningCONDITION:Generally satisfactory but with significant localised problemsTREND:DecliningCONDITION:Generally satisfactory but with significant localised problemsReND:DecliningCONDITION:Generally satisfactory but with significant localised problemsREND:Declining	OWNER TYPE:	Private	CONTACT:	Tammy Whitaker 01904 601880
CONDITION:Generally unsatisfactory with major localised problemsTREND:DecliningPRINCIPAL VULNERABILITY:CollapseNEW ENTRY?:NoOWNER TYPE:PrivateCONTACT:Tammy Whitaker 01904 601880STE NAME:Round barrow S10m north east of Cook House, Fyladles, ScarborIDESIGNATION:Scheduled MonumentLIST ENTRY NUMBER:1019698CONDITION:Generally satisfactory but with significant localised problemsrenD:UnknownPRINCIPAL VULNERABILITY:Arable ploughingNEW ENTRY:NoOWNER TYPE:Site of Stoupe Brow alum works, 210m south east FUTY NUMBER:1018145STE NAME:Scheduled MonumentLIST ENTRY NUMBER:1018145OWNER TYPE:Site of Stoupe Brow alum works, 210m south east FUTY NUMBER:1018145DESIGNATION:Scheduled MonumentLIST ENTRY NUMBER:1018145CONDITION:Generally satisfactory but with significant localised problemsrenD:1018145CONDITION:Generally satisfactory but with significant localised problemsrenD:1018145CONDITION:Generally satisfactory but with significant localised problemsrenD:DecliningCONDITION:Generally satisfactory but with significant localised problemsrenD:Declining	SITE NAME:	Fyling medieval deer park wall section, Fylingdales,	Scarborough	
problemsreactionreactionDecliningPRINCIPAL VULNERABILITY:CollapseNEW ENTRY?:NoOWNER TYPE:PrivateCONTACT:Tammy Whitaker 01904 601880STTE NAME:Round barrow 510m north east of Cook House, Fylicalaes, Scarborous1019698DESIGNATION:Scheduled MonumentUST ENTRY NUMBER:1019698CONDITION:Generally satisfactory but with significant localised problemsTREND:NoPRINCIPAL VULNERABILITY:Arable ploughingNEW ENTRY?:NoOWNER TYPE:Site of Stoupe Brow alum works, 210m south east 5toupe Bank Fartty Fylingdales, Scarborough1018145DESIGNATION:Scheduled MonumentLIST ENTRY NUMBER:1018145DESIGNATION:Scheduled MonumentLIST ENTRY NUMBER:1018145CONDITION:Generally satisfactory but with significant localised problemsTREND:1018145DESIGNATION:Scheduled MonumentLIST ENTRY NUMBER:1018145CONDITION:Generally satisfactory but with significant localised problemsTREND:DecliningDESIGNATION:Coastal erosionNEW ENTRY?No	DESIGNATION:	Scheduled Monument	LIST ENTRY NUMBER:	1015542
OWNER TYPE:PrivatePrivateCONTACT:Tammy Whitaker 01904 601880SITE NAMERound barrow 510m north east of Cook House, FJusters1019698DESIGNATION:Scheduled MonumentLIST ENTRY NUMBER1019698CONDITION:Generally satisfactory but with significant localised problemsrenD:UnknownPRINCIPAL VULNERABILITY:Arable ploughingNEW ENTRY:NoOWNER TYPE:FrivateScheduled MonumentCONTACT:Tammy Whitaker 01904 601880STIE NAME:Ste of Stoupe Brow alum works, 210m south east - Stoupe BrakerFylingdaker 01904 601880DESIGNATION:Scheduled MonumentLIST ENTRY NUMBER1018145CONDITION:Scheduled MonumentLIST ENTRY NUMBER1018145CONDITION:Generally satisfactory but with significant localised problemsrenD:DecliningCONDITION:Coastal erosionNEW ENTRY:No	CONDITION:		TREND:	Declining
STIE NAME: Round barrow 510m north east of Cook House, FJUEdales, Scarborzbue DESIGNATION: Scheduled Monument IJST ENTRY NUMBER: 1019698 CONDITION: Generally satisfactory but with significant localised problems TREND: Unknown PRINCIPAL VULNERABILITY: Arable ploughing NEW ENTRY NUMBER: No OWNER TYPE: Private CONTACT: Tammy Whitaker 01904 601880 SITE NAME: Site of Stoupe Brow alum works, 210m south east - Stoupe Bank Farthers, Scarborough 1018145 DESIGNATION: Scheduled Monument IJST ENTRY NUMBER: 1018145 CONDITION: Generally satisfactory but with significant localised problems IJST ENTRY NUMBER: 1018145 DESIGNATION: Scheduled Monument IJST ENTRY NUMBER: 1018145 CONDITION: Generally satisfactory but with significant localised problems INE ENTRY NUMBER: 1018145	PRINCIPAL VULNERABILITY:	Collapse	NEW ENTRY ?:	No
DESIGNATION:Scheduled MonumentLIST ENTRY NUMBER:1019698CONDITION:Generally satisfactory but with significant localised problemsTREND:UnknownPRINCIPAL VULNERABILITY:Arable ploughingNEW ENTRY?:NoOWNER TYPE:PrivateCONTACT:Tammy Whitaker 01904 601880SITE NAME:Site of Stoupe Brow alum works, 210m south east - Stoupe Bank Far	OWNER TYPE:	Private	CONTACT:	Tammy Whitaker 01904 601880
CONDITION:Generally satisfactory but with significant localised principal vullnerability:New ENTRY?:NoPRINCIPAL VULNERABILITY:Arable ploughingNEW ENTRY?:NoOWNER TYPE:PrivateCONTACT:Tammy Whitaker 01904 601880SITE NAME:Site of Stoupe Brow alum works, 210m south easts / Stoupe Bank Far-Fylingdales, ScarboroughDESIGNATION:Scheduled MonumentIJST ENTRY NUMBER018145CONDITION:Generally satisfactory but with significant localised problemsTREND:DecliningRINCIPAL VULNERABILITY:Coastal erosionNEW ENTRY?:No	SITE NAME:	Round barrow 510m north east of Cook House, F	ylingdales, Scarborc	bugh
problemsproblemsNoPRINCIPAL VULNERABILITY:Arable ploughingNEW ENTRY?:NoOWNER TYPE:PrivateCONTACT:Tammy Whitaker 01904 601880SITE NAME:Site of Stoupe Brow alum works, 210m south east of Stoupe Bank FarmFylingdales, ScarboroughDESIGNATION:Scheduled MonumentLIST ENTRY NUMBER:1018145CONDITION:Generally satisfactory but with significant localised problemsTREND:DecliningPRINCIPAL VULNERABILITY:Coastal erosionNEW ENTRY?:No	DESIGNATION:	Scheduled Monument	LIST ENTRY NUMBER:	1019698
OWNER TYPE:PrivateCONTACT:Tammy Whitaker 01904 601880SITE NAME:Site of Stoupe Brow alum works, 210m south east of Stoupe Bank FarmFylingdales, ScarboroughDESIGNATION:Scheduled MonumentLIST ENTRY NUMBER:1018145CONDITION:Generally satisfactory but with significant localised problemsTREND:DecliningPRINCIPAL VULNERABILITY:Coastal erosionNEW ENTRY?:No	CONDITION:		TREND:	Unknown
SITE NAME: Site of Stoupe Brow alum works, 210m south east of Stoupe Bank Fark Fylingdales, Scarborough DESIGNATION: Scheduled Monument LIST ENTRY NUMBER: 1018145 CONDITION: Generally satisfactory but with significant localised problems TREND: Declining PRINCIPAL VULNERABILITY: Coastal erosion NEW ENTRY?: No	PRINCIPAL VULNERABILITY:	Arable ploughing	NEW ENTRY?:	No
DESIGNATION: Scheduled Monument LIST ENTRY NUMBER: 1018145 CONDITION: Generally satisfactory but with significant localised problems TREND: Declining PRINCIPAL VULNERABILITY: Coastal erosion NEW ENTRY?: No	OWNER TYPE:	Private	CONTACT:	Tammy Whitaker 01904 601880
CONDITION:Generally satisfactory but with significant localised problemsTREND:DecliningPRINCIPAL VULNERABILITY:Coastal erosionNEW ENTRY?:No	SITE NAME:	Site of Stoupe Brow alum works, 210m south east	of Stoupe Bank Far	m, Fylingdales, Scarborough
problems New ENTRY? No	DESIGNATION:	Scheduled Monument	LIST ENTRY NUMBER:	1018145
	CONDITION:		TREND:	Declining
OWNER TYPE: Private CONTACT: Tammy Whitaker 01904 601880	PRINCIPAL VULNERABILITY:	Coastal erosion	NEW ENTRY?:	No
	OWNER TYPE:	Private	CONTACT:	Tammy Whitaker 01904 601880

PRIORITY CATEGORIES

Immediate risk of further rapid deterioration or loss of fabric; no А

- B Immediate risk of further rapid deterioration or loss of fabric; solution agreed.
 C Slow decay; no solution agreed.

 D Slow decay; solution agreed but F not yet implemented.
 E Under repair or in fair to good repair, but no user lidentified; or under threat of vacancy with no obvious new user (applicable only to buildings capable of beneficial use) use).

Repair scheme in progress and (where applicable) end use or user identified; functionally redundant buildings with new use agreed but not yet implemented.

NOTE Last year's priority category is shown in brackets, otherwise 'New entry' is noted.

- CA Conservation Area LB Listed Building LPA Local Planning Authon NP National Park RPG Registered Park and 0 SM Scheduled Monumen UA Unitary Authority WHS World Heritage Site Conservation Area Listed Building Local Planning Authority National Park Registered Park and Garden Scheduled Monument

ME:	Allan Tofts cairnfield, field system, burial cairns and Goathland, Scarborough	prehistoric rock a	rt, immediately south of Morton Clo
ATION:	Scheduled Monument	LIST ENTRY NUMBER:	1021301
	Generally satisfactory but with significant localised problems	TREND:	Declining
AL VULNERABILITY:	Plant growth	NEW ENTRY?:	No
R TYPE:	Other	CONTACT:	Tammy Whitaker 01904 601880
	Round barrow in Springwood Heights Plantation, 2 Scarborough	20m north west of	Springwood Cottage, Hackness,
ATION:	Scheduled Monument	LIST ENTRY NUMBER:	1019620
	Generally satisfactory but with significant localised problems	TREND:	Declining
AL VULNERABILITY:	Animal burrowing - moderate	NEW ENTRY?:	No
R TYPE:	Private	CONTACT:	Tammy Whitaker 01904 601880
ME:	Round barrow on Reasty Hill Top, 550m WSW of	Breckenhurst, Hac	kness, Scarborough
ATION:	Scheduled Monument	LIST ENTRY NUMBER:	1019561
	Generally unsatisfactory with major localised problems	TREND:	Declining
AL VULNERABILITY:	Scrub/tree growth	NEW ENTRY?:	Yes
R TYPE:	Government or agency	CONTACT:	Tammy Whitaker 01904 601880
ME:	Round barrow 150m south of Thirley Beck Farm, Harwood Dale, Scarborough		
ATION:	Scheduled Monument	LIST ENTRY NUMBER:	1019774
FION:	Extensive significant problems	TREND:	Declining
AL VULNERABILITY:	Arable ploughing	NEW ENTRY?:	No
R TYPE:	Private	CONTACT:	Tammy Whitaker 01904 601880
ME:	Round barrow in Harwood Dale Forest known as I	Penny Howe, Harw	vood Dale, Scarborough
ATION:	Scheduled Monument	LIST ENTRY NUMBER:	1019678
	Generally unsatisfactory with major localised problems	TREND:	Declining
AL VULNERABILITY:	Animal burrowing - extensive	NEW ENTRY?:	No
R TYPE:	Government or agency	CONTACT:	Tammy Whitaker 01904 601880
ME:	Round cairn on Cowgate Rigg, 790m south west of Teydale Farm, Harwood Dale, Scarborough		
ATION:	Scheduled Monument	LIST ENTRY NUMBER:	1020226
FION:	Generally satisfactory but with significant localised problems	TREND:	Declining
AL VULNERABILITY:	Plant growth	NEW ENTRY?:	No
R TYPE:	Government or agency	CONTACT:	Tammy Whitaker 01904 601880
ME:	Round cairn on Cowgate Rigg, 870m north of Brooklands Farm, Harwood Dale, Scarborough		
ATION:	Scheduled Monument	LIST ENTRY NUMBER:	1019769
	Generally unsatisfactory with major localised problems	TREND:	Declining
AL VULNERABILITY:	Plant growth	NEW ENTRY?:	No
R TYPE:	Government or agency	CONTACT:	Tammy Whitaker 01904 601880
AL VULNERABILITY:	problems Plant growth	NEW ENTRY?:	No

PRIORITY CATEGORIES

Immediate risk of further rapid deterioration or loss of fabric; no А

- B Immediate risk of further rapid deterioration or loss of fabric; solution agreed.
 C Slow decay; no solution agreed.

 D Slow decay; solution agreed but F not yet implemented.
 E Under repair or in fair to good repair, but no user lidentified; or under threat of vacancy with no obvious new user (applicable only to buildings capable of beneficial use) use).

Repair scheme in progress and (where applicable) end use or user identified; functionally redundant buildings with new use agreed but not yet implemented.

NOTE Last year's priority category is shown in brackets, otherwise 'New entry' is noted.

- CA Conservation Area LB Listed Building LPA Local Planning Authon NP National Park RPG Registered Park and 0 SM Scheduled Monumen UA Unitary Authority WHS World Heritage Site Conservation Area Listed Building Local Planning Authority National Park Registered Park and Garden Scheduled Monument

SITE NAME:	Moated site at Low Laithes Farm, Whitby Laithes,	Hawsker-cum-Stain	sacre, Scarborough
DESIGNATION:	Scheduled Monument	LIST ENTRY NUMBER:	1020402
CONDITION:	Generally satisfactory but with minor localised problems	TREND:	Unknown
PRINCIPAL VULNERABILITY:	Stock erosion - localised/limited	NEW ENTRY?:	No
OWNER TYPE:	Private	CONTACT:	Tammy Whitaker 01904 601880
SITE NAME:	Saltwick Nab alum quarries, Hawsker-cum-Stainsac	cre, Scarborough	
DESIGNATION:	Scheduled Monument	LIST ENTRY NUMBER:	1017779
CONDITION:	Generally satisfactory but with significant localised problems	TREND:	Declining
PRINCIPAL VULNERABILITY:	Coastal erosion	NEW ENTRY?:	No
OWNER TYPE:	Private	CONTACT:	Tammy Whitaker 01904 601880
SITE NAME:	Round barrow and 20th century Royal Observer Corps post on Beacon Hill, known as the site of Hinder Beacon, Hinderwell, Scarborough		
DESIGNATION:	Scheduled Monument	LIST ENTRY NUMBER:	1016956
CONDITION:	Generally satisfactory but with significant localised problems	TREND:	Declining
PRINCIPAL VULNERABILITY:	Arable clipping	NEW ENTRY?:	No
OWNER TYPE:	Private	CONTACT:	Tammy Whitaker 01904 601880
ITE NAME:	Round barrow in School Belt, 1050m north west of Jenny Spring, Hutton Buscel, Scarborough		
DESIGNATION:	Scheduled Monument	LIST ENTRY NUMBER:	1017167
CONDITION:	Extensive significant problems	TREND:	Declining
PRINCIPAL VULNERABILITY:	Arable ploughing	NEW ENTRY?:	No
OWNER TYPE:	Private	CONTACT:	Tammy Whitaker 01904 601880
SITE NAME:	The Moor Dikes and Craddlegrip Dike prehistoric Wykeham Forest, Hutton Buscel / West Ayton, Sc	linear boundaries a arborough	nd other prehistoric remains in
DESIGNATION:	Scheduled Monument	LIST ENTRY NUMBER:	1017164
CONDITION:	Generally unsatisfactory with major localised problems	TREND:	Stable
PRINCIPAL VULNERABILITY:	Plant growth	NEW ENTRY?:	No
OWNER TYPE:	Private	CONTACT:	Tammy Whitaker 01904 601880
SITE NAME:	Linear earthwork to the north west of the junction Fylingdales and Hawsker-cum-Stainsacre, Scarboro	n of the A171 and t ugh	he road leading to Fylingthorpe, LCP
DESIGNATION:	Scheduled Monument	LIST ENTRY NUMBER:	1011961
CONDITION:	Generally satisfactory but with significant localised problems	TREND:	Declining
PRINCIPAL VULNERABILITY:	Plant growth	NEW ENTRY?:	No
OWNER TYPE:	Private	CONTACT:	Tammy Whitaker 01904 601880
DITE NAME:	Round barrow 580m north east of Howdale Farm, LCPs of Fylingdales and Hawsker-cum-Stainsacre, Scarborough		
DESIGNATION:	Scheduled Monument	LIST ENTRY NUMBER:	1019705
CONDITION:	Generally satisfactory but with significant localised problems	TREND:	Declining
PRINCIPAL VULNERABILITY:	Plant growth	NEW ENTRY?:	No
OWNER TYPE:	Private	CONTACT:	Tammy Whitaker 01904 601880

PRIORITY CATEGORIES

Immediate risk of further rapid deterioration or loss of fabric; no А

B Immediate risk of further rapid deterioration or loss of fabric; solution agreed.
 C Slow decay; no solution agreed.

 D Slow decay; solution agreed but F not yet implemented.
 E Under repair or in fair to good repair, but no user lidentified; or under threat of vacancy with no obvious new user (applicable only to buildings capable of beneficial use) use).

Repair scheme in progress and (where applicable) end use or user identified; functionally redundant buildings with new use agreed but not yet implemented.

NOTE Last year's priority category is shown in brackets, otherwise 'New entry' is noted.

- CA Conservation Area LB Listed Building LPA Local Planning Authon NP National Park RPG Registered Park and 0 SM Scheduled Monumen UA Unitary Authority WHS World Heritage Site Conservation Area Listed Building Local Planning Authority National Park Registered Park and Garden Scheduled Monument

SITE NAME:	The Latter Gate Hills tumuli; the northern of the t leading to Fylingthorpe, LCPs of Fylingdales and Ha	wo, 200m ESE from wsker-cum-Stainsa	n the junction of the A171 and the ro cre, Scarborough
DESIGNATION:	Scheduled Monument	LIST ENTRY NUMBER:	1011973
CONDITION:	Generally unsatisfactory with major localised problems	TREND:	Declining
PRINCIPAL VULNERABILITY:	Plant growth	NEW ENTRY?:	No
OWNER TYPE:	Private	CONTACT:	Tammy Whitaker 01904 601880
SITE NAME:	Medieval dyke known as Green Dike, LCPs of Fylir Scarborough	ngdales and Hawske	er-cum-Stainsacre / Stainton Dale,
DESIGNATION:	Scheduled Monument	LIST ENTRY NUMBER:	1020116
CONDITION:	Generally satisfactory but with significant localised problems	TREND:	Declining
PRINCIPAL VULNERABILITY:	Plant growth	NEW ENTRY?:	No
OWNER TYPE:	Private	CONTACT:	Tammy Whitaker 01904 601880
SITE NAME:	Alum works at Kettleness, Lythe, Scarborough		
DESIGNATION:	Scheduled Monument	LIST ENTRY NUMBER:	1018144
CONDITION:	Generally satisfactory but with significant localised problems	TREND:	Declining
PRINCIPAL VULNERABILITY:	Coastal erosion	NEW ENTRY ?:	No
OWNER TYPE:	Private	CONTACT:	Tammy Whitaker 01904 601880
SITE NAME:	Round barrow on Brockrigg, 400m east of Brockri	gg Farm, Lythe, Sca	rborough
DESIGNATION:	Scheduled Monument	LIST ENTRY NUMBER:	1016539
CONDITION:	Generally satisfactory but with significant localised problems	TREND:	Declining
PRINCIPAL VULNERABILITY:	Arable ploughing	NEW ENTRY ?:	No
OWNER TYPE:	Private	CONTACT:	Tammy Whitaker 01904 601880
SITE NAME:	Round barrow on Cow Hill, 410m south west of S	cratch Alley, Lythe,	, Scarborough
DESIGNATION:	Scheduled Monument	LIST ENTRY NUMBER:	1016538
CONDITION:	Extensive significant problems	TREND:	Declining
PRINCIPAL VULNERABILITY:	Arable clipping	NEW ENTRY ?:	No
OWNER TYPE:	Private	CONTACT:	Tammy Whitaker 01904 601880
SITE NAME:	Round barrow 330m south west of Newton Brow	, Newton Mulgrave	e, Scarborough
DESIGNATION:	Scheduled Monument	LIST ENTRY NUMBER:	1016961
CONDITION:	Generally unsatisfactory with major localised problems	TREND:	Declining
PRINCIPAL VULNERABILITY:	Arable ploughing	NEW ENTRY ?:	No
OWNER TYPE:	Private	CONTACT:	Tammy Whitaker 01904 601880
SITE NAME:	Round barrow 920m south west of Silpho Brow Fa	arm, Silpho, Scarbo	rough
DESIGNATION:	Scheduled Monument	LIST ENTRY NUMBER:	1019626
CONDITION:	Extensive significant problems	TREND:	Declining
PRINCIPAL VULNERABILITY:	Arable ploughing	NEW ENTRY?:	No
OWNER TYPE:	Private	CONTACT:	Tammy Whitaker 01904 601880

PRIORITY CATEGORIES

Immediate risk of further rapid deterioration or loss of fabric; no А

- B Immediate risk of further rapid deterioration or loss of fabric; solution agreed.
 C Slow decay; no solution agreed.

 D Slow decay; solution agreed but F not yet implemented.
 E Under repair or in fair to good repair, but no user lidentified; or under threat of vacancy with no obvious new user (applicable only to buildings capable of beneficial use) use).

Repair scheme in progress and (where applicable) end use or user identified; functionally redundant buildings with new use agreed but not yet implemented.

NOTE Last year's priority category is shown in brackets, otherwise 'New entry' is noted.

- CA Conservation Area LB Listed Building LPA Local Planning Authon NP National Park RPG Registered Park and 0 SM Scheduled Monumen UA Unitary Authority WHS World Heritage Site
 - Conservation Area Listed Building Local Planning Authority National Park Registered Park and Garden Scheduled Monument

SITE NAME:	Prehistoric linear boundary and associated features south east of Moorsome Farm, Snainton / Brompto	on, Scarborough	ai monastic grange, north, east and
DESIGNATION:	Scheduled Monument	LIST ENTRY NUMBER:	1020836
CONDITION:	Generally satisfactory but with significant localised problems	TREND:	Declining
PRINCIPAL VULNERABILITY:	Arable clipping	NEW ENTRY?:	No
OWNER TYPE:	Private	CONTACT:	Tammy Whitaker 01904 601880
SITE NAME:	Round barrow 370m south east of Rudda Cottages	s, Stainton Dale, Sca	arborough
DESIGNATION:	Scheduled Monument	LIST ENTRY NUMBER:	1020106
CONDITION:	Generally satisfactory but with significant localised problems	TREND:	Declining
PRINCIPAL VULNERABILITY:	Arable ploughing	NEW ENTRY ?:	No
OWNER TYPE:	Private	CONTACT:	Tammy Whitaker 01904 601880
SITE NAME:	Square barrow in Broxa Forest, 285m west of Swa	rth Howe, Suffield-	cum-Everley, Scarborough
DESIGNATION:	Scheduled Monument	LIST ENTRY NUMBER:	1019888
CONDITION:	Generally unsatisfactory with major localised problems	TREND:	Declining
PRINCIPAL VULNERABILITY:	Bracken	NEW ENTRY ?:	Yes
OWNER TYPE:	Government or agency	CONTACT:	Tammy Whitaker 01904 601880
SITE NAME:	Square barrow in Broxa Forest, 580m south east c	of Whisperdales, Su	ffield-cum-Everley, Scarborough
DESIGNATION:	Scheduled Monument	LIST ENTRY NUMBER:	1019560
CONDITION:	Extensive significant problems	TREND:	Declining
PRINCIPAL VULNERABILITY:	Plant growth	NEW ENTRY?:	Yes
OWNER TYPE:	Government or agency	CONTACT:	Tammy Whitaker 01904 601880
SITE NAME:	Square barrow in Broxa Forest, 720m south west	of Surgate Brow Fa	rm, Suffield-cum-Everley, Scarborou
DESIGNATION:	Scheduled Monument	LIST ENTRY NUMBER:	1019562
CONDITION:	Generally unsatisfactory with major localised problems	TREND:	Declining
PRINCIPAL VULNERABILITY:	Plant growth	NEW ENTRY ?:	Yes
OWNER TYPE:	Government or agency	CONTACT:	Tammy Whitaker 01904 601880
SITE NAME:	The Thieves' Dikes: prehistoric linear boundaries a Scarborough	and associated featu	rres, Suffield-cum-Everley / Silpho,
DESIGNATION:	Scheduled Monument	LIST ENTRY NUMBER:	1019627
CONDITION:	Generally satisfactory but with significant localised problems	TREND:	Declining
PRINCIPAL VULNERABILITY:	Arable clipping	NEW ENTRY?:	No
OWNER TYPE:	Government or agency	CONTACT:	Tammy Whitaker 01904 601880
SITE NAME:	Round barrow on Ugthorpe Moor known as Loose Howe, 130m south west of Day Well House, Ugthorpe Scarborough		
DESIGNATION:	Scheduled Monument	LIST ENTRY NUMBER:	1016543
CONDITION:	Generally unsatisfactory with major localised problems	TREND:	Declining
PRINCIPAL VULNERABILITY:	Plant growth	NEW ENTRY ?:	No
OWNER TYPE:	Private	CONTACT:	Tammy Whitaker 01904 601880

PRIORITY CATEGORIES

Immediate risk of further rapid deterioration or loss of fabric; no А

B Immediate risk of further rapid deterioration or loss of fabric; solution agreed.
 C Slow decay; no solution agreed.

 D Slow decay; solution agreed but F not yet implemented.
 E Under repair or in fair to good repair, but no user lidentified; or under threat of vacancy with no obvious new user (applicable only to buildings capable of beneficial use) use).

Repair scheme in progress and (where applicable) end use or user identified; functionally redundant buildings with new use agreed but not yet implemented.

NOTE Last year's priority category is shown in brackets, otherwise 'New entry' is noted.

- CA Conservation Area LB Listed Building LPA Local Planning Authon NP National Park RPG Registered Park and 0 SM Scheduled Monumen UA Unitary Authority WHS World Heritage Site Conservation Area Listed Building Local Planning Authority National Park Registered Park and Garden Scheduled Monument

RICHMONDSHIRE



SITE NAME: The Old Gatehouse (occupied part), Jervaulx Park, East Witton DESIGNATION: Listed Building grade I, SM Gatehouse. CONDITION: Very bad OCCUPANCY: Part occupied/part in use PRIORITY CATEGORY: C (New entry) OWNER TYPE: Private

- - - -

The house, known as the Old Gatehouse, was probably constructed from re-used medieval masonry in the C19, on medieval foundations. Part of the building is occupied and being repaired but the western end is ruinous and in need of repair. This entry relates to the occupied part of the

© English Heritage Archive



	LIST ENTRY NUMBER:	1318555	Contact: Tammy Whitaker 01904 601880
The second se	SITE NAME:	The Old Gatehouse (unoccupied part), Jervaulx Park, East Witton	The house, known as the Old Gatehouse, was probably constructed from re-used medieval masonry in the C19, on medieval foundations. Part of the building is occupied and
	DESIGNATION:	Scheduled Monument and Listed Buildings - I grade I; I grade II, LB grade I	being repaired but the western end is ruinous and in need of repair. This entry relates to the non-occupied ruins of the Gatehouse.
	CONDITION:	Very bad	
	OCCUPANCY:	Part occupied/part in use	
2008	PRIORITY CATEGORY:	C (C)	
	OWNER TYPE:	Private	
	LIST ENTRY NUMBER:	1020493 and 1130961; 1130962	Contact: Tammy Whitaker 01904 601880

© English Heritage Archive



	LIST ENTRY NUMBER:	1020493 and 1130961; 1130962	Contact: Tammy Whitaker 01904 601880
「「「「「「」」」	SITE NAME:	Keld Heads lead smeltmill and mine complex, Preston-under- Scar, Preston-under-Scar / Wensley	The mine complex displays a wide range of features associated with lead exploitation and processing. The site has been mined since the C12 but the present complex dates from C18 and C19. Scrub clearance was undertaken
	DESIGNATION:	Scheduled Monument and Listed Buildings - 2 grade II	by North Yorkshire County Council volunteers in 2005 to assist with the preparation of survey documents. Options appraisal complete.
	CONDITION:	Poor	
	OCCUPANCY:	N/A	
X	PRIORITY CATEGORY:	D (D)	
	OWNER TYPE:	Private	
	LIST ENTRY NUMBER:	1014763 and 1179229; 1130869	Contact: Tammy Whitaker 01904 601880

© English Heritage



© English Heritage Archive

	SITE NAME:	Ravensworth Castle and park wall, The Green, Ravensworth	Late C14, small roofless keep/gate tower and ruins of ancillary buildings together with impressive water defences
	DESIGNATION:	Scheduled Monument and Listed Building grade I, part in LB grade II	later adapted to form water gardens. Much repointing and consolidation needed to all parts of the building. Significant parts of the standing remains, including the gate tower, are now at risk. A detailed record of the standing fabric has
1.44	CONDITION:	Poor	been completed.
	OCCUPANCY:	N/A	
	PRIORITY CATEGORY:	A (A)	
	OWNER TYPE:	Private	
	LIST ENTRY NUMBER:	1013087 and 1166522	Contact: Tammy Whitaker 01904 601880

PRIORITY CATEGORIES

Immediate risk of further rapid deterioration or loss of fabric; no А

- solution agreed. Immediate risk of further rapid deterioration or loss of fabric; В solution agreed but not yet implemented.
- C Slow decay; no solution agreed.

D

Е

Slow decay; solution agreed but F not yet implemented. Under repair or in fair to good repair, but no user identified; or under threat of vacancy with no obvious powy user (coplicable only obvious new user (applicable only to buildings capable of beneficial use).

Repair scheme in progress and (where applicable) end use or user identified; functionally redundant buildings with new use agreed but not yet implemented.

NOTE Last year's priority category is shown in brackets, otherwise 'New entry' is noted.

- LB
- LPA
- Conservation Area Listed Building Local Planning Authority National Park NP RPG
 - Registered Park and Garden Scheduled Monument
- SM
- UA WHS Unitary Authority World Heritage Site

HERITAGE AT RISK 2013 / YORKSHIRE / RICHMONDSHIRE

	SITE NAME:	Old Grandstand, Richmond	A rare example of an C18 racecourse grandstand. The
and the second second	DESIGNATION:	Listed Building grade II*	racecourse was closed in the late C19 and the Grandstand became derelict. It was partially demolished c1960. Ruins
C.F.	CONDITION:	Poor	cleared and stonework sorted c1995. A conservation plan for the building has been completed with the support of
A Stranger of the same	OCCUPANCY:	N/A	English Heritage. The Racecourse is now a conservation
A CONTRACT	PRIORITY CATEGORY:	C (C)	area.
MAN AS	OWNER TYPE:	Commercial company	
	LIST ENTRY NUMBER:	1131277	Contact: Tammy Whitaker 01904 601880

	SITE NAME:	St Martins Priory Ruins, A6136, St. Martin's	The ruins of a small medieval monastic house, of C12 (possibly earlier) and C15. Part of a church, small gate
	DESIGNATION:	Scheduled Monument and Listed Building grade I	tower and the ruined walls of other buildings also remain. Extensive consolidation and repointing work is required.
Part and a set	CONDITION:	Poor	
	OCCUPANCY:	N/A	
	PRIORITY CATEGORY:	A (A)	
	OWNER TYPE:	Private	
h Heritage	LIST ENTRY NUMBER:	1012995 and 1131548	Contact: Tammy Whitaker 01904 601880

SITE NAME:	Section of Scots Dyke linear boundary 600m south east of Park House, Aldbrough		
DESIGNATION:	Scheduled Monument	LIST ENTRY NUMBER:	1013305
CONDITION:	Generally unsatisfactory with major localised problems	TREND:	Declining
PRINCIPAL VULNERABILITY:	Arable clipping	NEW ENTRY?:	No
OWNER TYPE:	Private	CONTACT:	Tammy Whitaker 01904 601880
SITE NAME:	Section of Scots Dyke linear boundary 150m ENE of	of Olliver, Aske	
DESIGNATION:	Scheduled Monument	LIST ENTRY NUMBER:	1013780
CONDITION:	Generally satisfactory but with significant localised problems	TREND:	Declining
PRINCIPAL VULNERABILITY:	Arable clipping	NEW ENTRY?:	No
OWNER TYPE:	Private	CONTACT:	Tammy Whitaker 01904 601880
site name:	St Giles medieval hospital, post-medieval farmstead Giles Farm, Brough with St. Giles	and Iron Age occu	pation site immediately north of St
DESIGNATION:	Scheduled Monument	LIST ENTRY NUMBER:	1021210
DESIGNATION:	, i i i i i i i i i i i i i i i i i i i	LIST ENTRY NUMBER:	1021210 Declining
	Scheduled Monument Generally satisfactory but with significant localised		
CONDITION:	Scheduled Monument Generally satisfactory but with significant localised problems	TREND:	Declining
CONDITION: PRINCIPAL VULNERABILITY:	Scheduled Monument Generally satisfactory but with significant localised problems Natural erosion - extensive	TREND: NEW ENTRY?: CONTACT:	Declining No Tammy Whitaker 01904 601880
CONDITION: PRINCIPAL VULNERABILITY: OWNER TYPE:	Scheduled Monument Generally satisfactory but with significant localised problems Natural erosion - extensive Private	TREND: NEW ENTRY?: CONTACT:	Declining No Tammy Whitaker 01904 601880
CONDITION: PRINCIPAL VULNERABILITY: OWNER TYPE: SITE NAME:	Scheduled Monument Generally satisfactory but with significant localised problems Natural erosion - extensive Private Cataractonium Roman forts and town, Brough with	TREND: NEW ENTRY?: CONTACT: St. Giles / Catterio	Declining No Tammy Whitaker 01904 601880 ck / Brompton-on-Swale
CONDITION: PRINCIPAL VULNERABILITY: OWNER TYPE: SITE NAME: DESIGNATION:	Scheduled Monument Generally satisfactory but with significant localised problems Natural erosion - extensive Private Cataractonium Roman forts and town, Brough with Scheduled Monument, LB grade II Generally satisfactory but with significant localised	TREND: NEW ENTRY?: CONTACT: St. Giles / Catterie LIST ENTRY NUMBER:	Declining No Tammy Whitaker 01904 601880 ck / Brompton-on-Swale 1021181

PRIORITY CATEGORIES

© English

Immediate risk of further rapid deterioration or loss of fabric; no А

- Immediate risk of further rapid deterioration or loss of fabric; solution agreed but not yet В
- implemented. C Slow decay; no solution agreed.

 D Slow decay; solution agreed but F not yet implemented.
 E Under repair or in fair to good repair, but no user lidentified; or under threat of vacancy with no obvious new user (applicable only to buildings capable of beneficial use) use).

Repair scheme in progress and (where applicable) end use or user identified; functionally redundant buildings with new use agreed but not yet implemented.

NOTE Last year's priority category is shown in brackets, otherwise 'New entry' is noted.

- CA Conservation Area LB Listed Building LPA Local Planning Authon NP National Park RPG Registered Park and 0 SM Scheduled Monumen UA Unitary Authority WHS World Heritage Site Conservation Area Listed Building Local Planning Authority National Park Registered Park and Garden Scheduled Monument

HERITAGE AT RISK 2013 / YORKSHIRE / RICHMONDSHIRE

HERITAGE AT RISK 2013 / YOR	KSHIRE / RICHMONDSHIRE			
SITE NAME:	Medieval settlement of Dalton upon Tees and asso	ciated field system,	Dalton-on-Tees	
DESIGNATION:	Scheduled Monument	LIST ENTRY NUMBER:	1019724	
CONDITION:	Generally satisfactory but with significant localised _{TREND:} Stable problems			
PRINCIPAL VULNERABILITY:	Permitted development	NEW ENTRY?:	No	
OWNER TYPE:	Private	CONTACT:	Tammy Whitaker 01904 601880	
SITE NAME:	Two moated sites, the site of a dovecote and furth of The Old Hall, East Layton / Forcett and Carkin	er associated featu	res 120m north west and 180m north	
DESIGNATION:	Scheduled Monument	LIST ENTRY NUMBER:	1021039	
CONDITION:	Generally satisfactory but with significant localised problems	TREND:	Stable	
PRINCIPAL VULNERABILITY:	Drainage/dewatering	NEW ENTRY?:	No	
OWNER TYPE:	Private	CONTACT:	Tammy Whitaker 01904 601880	
SITE NAME:	Medieval village of Hunton and field system, Hunto	n		
DESIGNATION:	Scheduled Monument	LIST ENTRY NUMBER:	1018380	
CONDITION:	Generally satisfactory but with significant localised problems	TREND:	Declining	
PRINCIPAL VULNERABILITY:	Permitted development	NEW ENTRY?:	No	
OWNER TYPE:	Private	CONTACT:	Tammy Whitaker 01904 601880	
SITE NAME:	Section of Scots Dike linear boundary north west o	of High Merrybent,	Melsonby	
DESIGNATION:	Scheduled Monument	LIST ENTRY NUMBER:	1014799	
CONDITION:	Extensive significant problems	TREND:	Declining	
PRINCIPAL VULNERABILITY:	Arable ploughing	NEW ENTRY?:	No	
OWNER TYPE:	Private	CONTACT:	Tammy Whitaker 01904 601880	
SITE NAME:	Section of Scots Dyke linear boundary east of Lang	dale Rush, Melsont	ру	
DESIGNATION:	Scheduled Monument	LIST ENTRY NUMBER:	1014240	
CONDITION:	Generally satisfactory but with significant localised problems	TREND:	Stable	
PRINCIPAL VULNERABILITY:	Scrub/tree growth	NEW ENTRY?:	No	
OWNER TYPE:	Private	CONTACT:	Tammy Whitaker 01904 601880	
SITE NAME:	William's Hill, Middleham			
DESIGNATION:	Scheduled Monument	LIST ENTRY NUMBER:	1004907	
CONDITION:	Generally satisfactory but with significant localised problems	TREND:	Declining	
PRINCIPAL VULNERABILITY:	Stock erosion - extensive	NEW ENTRY?:	No	
OWNER TYPE:	Private	CONTACT:	Tammy Whitaker 01904 601880	
SITE NAME:	Section of Scots Dyke linear boundary and portion / Easby	of field system 100	Im east of Whitefields Farm, Richmon	
DESIGNATION:	Scheduled Monument	LIST ENTRY NUMBER:	1013777	
CONDITION:	Generally satisfactory but with significant localised problems	TREND:	Improving	
PRINCIPAL VULNERABILITY:	Permitted development	NEW ENTRY?:	No	
OWNER TYPE:	Private	CONTACT:	Tammy Whitaker 01904 601880	

PRIORITY CATEGORIES

Immediate risk of further rapid deterioration or loss of fabric; no А

B Immediate risk of further rapid deterioration or loss of fabric; solution agreed.
 C Slow decay; no solution agreed.

 D Slow decay; solution agreed but F not yet implemented.
 E Under repair or in fair to good repair, but no user lidentified; or under threat of vacancy with no obvious new user (applicable only to buildings capable of beneficial use) use).

Repair scheme in progress and (where applicable) end use or user identified; functionally redundant buildings with new use agreed but not yet implemented.

NOTE Last year's priority category is shown in brackets, otherwise 'New entry' is noted.

- CA Conservation Area LB Listed Building LPA Local Planning Authon NP National Park RPG Registered Park and 0 SM Scheduled Monumen UA Unitary Authority WHS World Heritage Site
 - Conservation Area Listed Building Local Planning Authority National Park Registered Park and Garden Scheduled Monument

HERITAGE AT RISK 2013 / YORKSHIRE / RICHMONDSHIRE / RYEDALE

SITE NAME:	Section of the Scots Dyke linear boundary 225m south of St Martin's Priory, St. Martin's		
DESIGNATION:	Scheduled Monument LIST ENTRY NU		1018143
CONDITION:	Generally satisfactory but with significant localised problems	TREND:	Declining
PRINCIPAL VULNERABILITY:	Dumping	NEW ENTRY ?:	No
OWNER TYPE:	Local authority	CONTACT:	Tammy Whitaker 01904 601880
STE NAME: STE NAME: Stanwick Late Iron Age oppidum, Iron Age and medieval settle post-medieval emparkment, Stanwick St. John / Aldbrough / Fo			arly Christian church and sculpture and nd Carkin / Melsonby
DESIGNATION:	Scheduled Monument, 5 LBs, part in RPG grade II	LIST ENTRY NUMBER:	1016199
CONDITION:	Generally satisfactory but with significant localised problems	TREND:	Declining
PRINCIPAL VULNERABILITY:	Arable clipping	NEW ENTRY?:	No
OWNER TYPE: Private		CONTACT:	Tammy Whitaker 01904 601880

RYEDALE

SITE NAME:	Lime Kilns, A170, Allerston	Bank of four lime kilns circa 1800. For Sir George
DESIGNATION:	Scheduled Monument and Listed Building grade II	Osbaldeston. Situated in woodland. These are in a poor state of repair. Some parts are starting to collapse. Section 17 Management Agreement works to remove damaging
CONDITION:	Poor	trees completed.
OCCUPANCY:	N/A	
PRIORITY CATEGORY:	D (D)	
OWNER TYPE:	Private	
LIST ENTRY NUMBER:	1021084 and 1206153	Contact: Tammy Whitaker 01904 601880

Yedingham Priory, Ebberston

Part occupied/part in use

Scheduled Monument and Listed

and Yedingham

Building grade II*

Poor

C (C)

Private

Private

1315781

© English Heritage



SITE NAME:

DESIGNATION:

CONDITION:

OCCUPANCY:

OWNER TYPE:

OWNER TYPE:

D

Е

LIST ENTRY NUMBER:

PRIORITY CATEGORY:

© English Heritage Archive



© English Heritage

	LIST ENTRY NUMBER:	1003684 and 1149556	Contact: Tammy Whitaker 01904 601880
	100 metres north of Ebberston situal Hall, A170, Ebberston and metr		Stepped cascade within a water garden of circa 1718, situated in the narrow valley of Kirk Dale approximately 50 metres to the north of the Hall by Colen Campbell. Forms the lowest cascade of the two in the water garden.
	DESIGNATION:	Listed Building grade II*, RPG grade II*	
A.	CONDITION:	Poor	
	OCCUPANCY:	N/A	
	PRIORITY CATEGORY:	C (C)	

Contact: Tammy Whitaker 01904 601880

Former priory, CI2-CI3. Little standing structure survives

refectory, which has been incorporated into a cottage and

except for part of the precinct wall and part of the

barn. The masonry is cracking and bulging in places.

PRIORITY CATEGORIES

Immediate risk of further rapid deterioration or loss of fabric; no А

- solution agreed. Immediate risk of further rapid deterioration or loss of fabric; В solution agreed but not yet implemented.
- C Slow decay; no solution agreed.
- Slow decay; solution agreed but F not yet implemented.

Under repair or in fair to good repair, but no user identified; or under threat of vacancy with no obvious new user (applicable only to buildings capable of beneficial use).

Repair scheme in progress and (where applicable) end use or user identified; functionally redundant buildings with new use agreed but not yet implemented.

NOTE Last year's priority category is shown in brackets, otherwise 'New entry' is noted.

ABBREVIATIONS

- CA
- LB LPA
- Conservation Area Listed Building Local Planning Authority National Park NP
- RPG Registered Park and Garden Scheduled Monument SM

UA Unitary Authority WHS World Heritage Site

LIST ENTRY NUMBER:

1206196



SITE NAME: Wall of cascade approximately 50 metres north of Ebberston Hall, A170, Ebberston and Yedingham Listed Building grade II*, RPG DESIGNATION: grade II* CONDITION: Poor OCCUPANCY: N/A PRIORITY CATEGORY: C (C) OWNER TYPE: Private

Stepped cascade within a water garden of circa 1718, situated in the narrow valley of Kirk Dale circa 50 metres to the north of the Hall by Colen Campbell. Forms the upper cascade of the two in the water garden. In need of consolidation and restoration.

Contact: Tammy Whitaker 01904 601880

© English Heritage

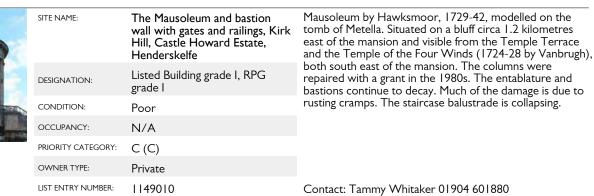


	SITE NAME:	The Stray, Castle Howard, Henderskelfe	Castellated walls, four metres high, with square and round interval towers stretching for one mile to either side of the
	DESIGNATION:	Listed Building grade I, RPG grade I	main drive, immediately south of the pyramid gate. Built to the designs of Sir John Vanbrugh c 1723 as a landscape feature. Eastern half repaired with the support of Natural
1 de	CONDITION:	Poor	England, but repairs are still required to the western half. Grant has been offered for project development.
	OCCUPANCY:	N/A	Grant has been one ed for project development.
	PRIORITY CATEGORY:	D (D)	
	OWNER TYPE:	Private	
	LIST ENTRY NUMBER:	1316058	Contact: Tammy Whitaker 01904 601880

© English Heritage



© English Heritage Archive





SITE NAME: The Pyramid, St Annes Hill, Commemorative monument of 1728 by Hawksmoor, Castle Howard Estate, situated on a knoll and dominating views to the south from the Broad Walk and South Parterre. Decaying stone Henderskelfe pyramid suffering from cramp damage. Five of the eight Listed Building grade I, RPG piers at the corners have been repaired with the support of DESIGNATION: grade l a grant and grant has recently been offered for the repair of the remaining piers and the Pyramid. Set in late C17/early CONDITION: Poor C18 park, one of the most historically significant landscapes OCCUPANCY: N/A in the country. PRIORITY CATEGORY: F (C) OWNER TYPE: Private LIST ENTRY NUMBER: 1148971 Contact: Tammy Whitaker 01904 601880

© English Heritage

PRIORITY CATEGORIES

- Immediate risk of further rapid deterioration or loss of fabric; no
- solution agreed. Immediate risk of further rapid В deterioration or loss of fabric; solution agreed but not yet implemented.
- C Slow decay; no solution agreed.
- Slow decay; solution agreed but $\ \ F$ not yet implemented.

D

Е

Under repair or in fair to good repair, but no user identified; or under threat of vacancy with no obvious new user (applicable only to buildings capable of beneficial use)

Repair scheme in progress and (where applicable) end use or user identified; functionally redundant buildings with new use agreed but not yet implemented.

NOTE Last year's priority category is shown in brackets, otherwise 'New entry' is noted.

ABBREVIATIONS

ΪA

- Conservation Area Listed Building
- LB I PA
- Local Planning Authority National Park NP
- Registered Park and Garden Scheduled Monument RPG
- SM

Unitary Authority World Heritage Site WHS

59

A	SITE NAME:	Walls to walled garden with gates and corner piers, Castle Howard Estate, Henderskelfe	Walls to the walled garden, early C18 by Sir John Vanburgh. The brick walls are in fair condition but the limestone piers are decaying, largely due to corrosion of
	DESIGNATION:	Listed Building grade I, RPG grade I	iron cramps. They are in need of extensive repair.
	CONDITION:	Poor	
	OCCUPANCY:	N/A	
	PRIORITY CATEGORY:	D (C)	
© English Heritage	OWNER TYPE:	Private	
	LIST ENTRY NUMBER:	1296425	Contact: Tammy Whitaker 01904 601880

	SITE NAME:	Screen wall, north west of Malton Lodge, Old Maltongate, Malton	Courtyard wall circa 1604 of 'An extraordinary relic of a great Prodigy house of considerable national importance' (list description). Very heavily decayed and potentially
	DESIGNATION:	Listed Building grade II*, SM, CA	unstable.
	CONDITION:	Very bad	
	OCCUPANCY:	N/A	
and the second	PRIORITY CATEGORY:	A (A)	
	OWNER TYPE:	Private	
© English Heritage Archive	LIST ENTRY NUMBER:	1219922	Contact: Tammy Whitaker 01904 601880

and and	SITE NAME:	Sheriff Hutton Castle, Main Street, Sheriff Hutton	Ruinous castle begun in 1382 by John, Lord Neville, with C15 gatehouse inserted. Vulnerable to weathering. A
	DESIGNATION:	Scheduled Monument and Listed Building grade II*, part in CA	condition survey was funded by English Heritage and Phase I repairs, also funded by English Heritage are complete. Emergency works to south west tower are complete. The
1 and the la	CONDITION:	Poor	castle is in a relatively stable condition.
C. STANK STANK	OCCUPANCY:	N/A	
	PRIORITY CATEGORY:	C (C)	
	OWNER TYPE:	Other not for profit group	
© English Heritage	LIST ENTRY NUMBER:	1019593 and 1149592	Contact: Tammy Whitaker 01904 601880

No.	SITE NAME:	Slingsby Castle, Slingsby	CI6 Great House built on the site of a medieval castle.
	DESIGNATION:	Scheduled Monument and Listed Building grade II, part in LB grade II, part in CA	Ruinous but surviving up to the eaves in height. In need of urgent consolidation; site is deteriorating as a result of natural erosion and some vandalism.
	CONDITION:	Very bad	
2- California	OCCUPANCY:	N/A	
© English Heritage	PRIORITY CATEGORY:	C (C)	
	OWNER TYPE:	Private	
	LIST ENTRY NUMBER:	1004178 and 1149761	Contact: Tammy Whitaker 01904 601880

12	SITE NAME:	Church of St Nicholas, Main Street, Ganton	C14 church incorporating C13 chancel and transept arches. C15 tower and south porch. Chancel partly rebuilt
	DESIGNATION: Listed Place of Worship grade II* CONDITION: Poor	during restoration of 1843. The roofs are in good order, but there is severe decay of some of the stonework,	
		Poor	potentially leading to loss of historic fabric. Grant offered in December 2011 under Repair Grants for Places of
PRIC	PRIORITY CATEGORY:	F (D)	Worship and work is underway.
	OWNER TYPE:	Religious organisation	
	LIST ENTRY NUMBER:	49689	Contact: Tammy Whitaker 01904 601880

© English Heritage

PRIORITY CATEGORIES

- Immediate risk of further rapid deterioration or loss of fabric; no А
- Immediate risk of further rapid deterioration or loss of fabric; solution agreed but not yet В implemented.
- C Slow decay; no solution agreed.
- D Slow decay; solution agreed but F not yet implemented.
 E Under repair or in fair to good repair, but no user identified; or under threat of vacancy with no obvious new user (applicable only to buildings capable of beneficial use) use).

Repair scheme in progress and (where applicable) end use or user identified; functionally redundant buildings with new use agreed but not yet implemented.

NOTE Last year's priority category is shown in brackets, otherwise 'New entry' is noted.

- CA Conservation Area LB Listed Building LPA Local Planning Authon NP National Park RPG Registered Park and 0 SM Scheduled Monumen UA Unitary Authority WHS World Heritage Site
 - Conservation Area Listed Building Local Planning Authority National Park Registered Park and Garden Scheduled Monument

SITE NAME:	Acklam Wold barrow group: a bowl barro	w 300m north west of Ack	am Wold House, Acklam
DESIGNATION:	Scheduled Monument	LIST ENTRY NUMBER:	1011541
CONDITION:	Extensive significant problems	TREND:	Declining
PRINCIPAL VULNERABILITY:	Arable ploughing	NEW ENTRY ?:	No
OWNER TYPE:	Private	CONTACT:	Tammy Whitaker 01904 601880
SITE NAME:	Acklam Wold barrow group: a bowl barro	w 300m south east of Ackla	am Wold House, Acklam
DESIGNATION:	Scheduled Monument	LIST ENTRY NUMBER:	1011570
CONDITION:	Extensive significant problems	TREND:	Declining
PRINCIPAL VULNERABILITY:	Arable ploughing	NEW ENTRY?:	No
OWNER TYPE:	Private	CONTACT:	Tammy Whitaker 01904 601880
SITE NAME:	Acklam Wold barrow group: a bowl barro	w 300m south west of Ack	lam Wold House, Acklam
DESIGNATION:	Scheduled Monument	LIST ENTRY NUMBER:	1009928
CONDITION:	Extensive significant problems	TREND:	Declining
PRINCIPAL VULNERABILITY:	Arable ploughing	NEW ENTRY ?:	No
OWNER TYPE:	Private	CONTACT:	Tammy Whitaker 01904 601880
SITE NAME:	Acklam Wold barrow group: a bowl barro	w 450m south of Acklam V	Vold House, Acklam
DESIGNATION:	Scheduled Monument	LIST ENTRY NUMBER:	1011574
CONDITION:	Extensive significant problems	TREND:	Declining
PRINCIPAL VULNERABILITY:	Arable ploughing	NEW ENTRY ?:	No
OWNER TYPE:	Private	CONTACT:	Tammy Whitaker 01904 601880
SITE NAME:	Acklam Wold barrow group: a bowl barro	w 450m south west of Ack	am Wold House, Acklam
DESIGNATION:	Scheduled Monument	LIST ENTRY NUMBER:	1011573
CONDITION:	Extensive significant problems	TREND:	Declining
PRINCIPAL VULNERABILITY:	Arable ploughing	NEW ENTRY?:	No
OWNER TYPE:	Private	CONTACT:	Tammy Whitaker 01904 601880
ITE NAME:	Acklam Wold barrow group: a bowl barro	w on Wooing Nab, Acklam	
DESIGNATION:	Scheduled Monument	LIST ENTRY NUMBER:	1011539
CONDITION:	Extensive significant problems	TREND:	Declining
PRINCIPAL VULNERABILITY:	Arable ploughing	NEW ENTRY?:	No
OWNER TYPE:	Private	CONTACT:	Tammy Whitaker 01904 601880
SITE NAME:	Acklam Wold barrow group: a pair of bell House, Acklam	barrows and a bowl barrov	v 200m south west of Acklam Wold
DESIGNATION:	Scheduled Monument	LIST ENTRY NUMBER:	1011547
CONDITION:	Extensive significant problems	TREND:	Declining
RINCIPAL VULNERABILITY:	Arable ploughing	NEW ENTRY ?:	No
OWNER TYPE:	Private	CONTACT:	Tammy Whitaker 01904 601880
	Acklam Wold barrow group: two bowl bar	rrows on Wooing Nab, Ack	dam
GITE NAME:			1011507
	Scheduled Monument	LIST ENTRY NUMBER:	1011537
DESIGNATION:	Scheduled Monument Extensive significant problems	LIST ENTRY NUMBER: TREND:	Declining
SITE NAME: DESIGNATION: CONDITION: PRINCIPAL VULNERABILITY:			
DESIGNATION: CONDITION:	Extensive significant problems	TREND:	Declining

PRIORITY CATEGORIES

Immediate risk of further rapid deterioration or loss of fabric; no А

B Immediate risk of further rapid deterioration or loss of fabric; solution agreed.
 C Slow decay; no solution agreed.

 D Slow decay; solution agreed but F not yet implemented.
 E Under repair or in fair to good repair, but no user lidentified; or under threat of vacancy with no obvious new user (applicable only to buildings capable of beneficial use) use).

Repair scheme in progress and (where applicable) end use or user identified; functionally redundant buildings with new use agreed but not yet implemented.

NOTE Last year's priority category is shown in brackets, otherwise 'New entry' is noted.

- CA Conservation Area LB Listed Building LPA Local Planning Authon NP National Park RPG Registered Park and 0 SM Scheduled Monumen UA Unitary Authority WHS World Heritage Site Conservation Area Listed Building Local Planning Authority National Park Registered Park and Garden Scheduled Monument

SITE NAME:	Acklam Wold barrow group: a bowl barro	w 220m north west of Ack	lam Wold House, Acklam / Leavenin
DESIGNATION:	Scheduled Monument	LIST ENTRY NUMBER:	1011543
CONDITION:	Extensive significant problems	TREND:	Declining
PRINCIPAL VULNERABILITY:	Arable ploughing	NEW ENTRY?:	No
OWNER TYPE:	Private	CONTACT:	Tammy Whitaker 01904 601880
SITE NAME:	Round barrow 250m NNE of Easthorpe C	ottages, Amotherby	
DESIGNATION:	Scheduled Monument	LIST ENTRY NUMBER:	1014566
CONDITION:	Extensive significant problems	TREND:	Declining
PRINCIPAL VULNERABILITY:	Arable ploughing	NEW ENTRY?:	No
OWNER TYPE:	Private	CONTACT:	Tammy Whitaker 01904 601880
ITE NAME:	Round barrow 310m NNE of Easthorpe Lo	odge, Amotherby	
DESIGNATION:	Scheduled Monument	LIST ENTRY NUMBER:	1014565
CONDITION:	Extensive significant problems	TREND:	Declining
PRINCIPAL VULNERABILITY:	Arable ploughing	NEW ENTRY?:	No
OWNER TYPE:	Private	CONTACT:	Tammy Whitaker 01904 601880
SITE NAME:	Round barrow 330m north of Easthorpe L	odge, Amotherby	
DESIGNATION:	Scheduled Monument	LIST ENTRY NUMBER:	1014567
CONDITION:	Extensive significant problems	TREND:	Declining
PRINCIPAL VULNERABILITY:	Arable ploughing	NEW ENTRY?:	No
OWNER TYPE:	Private	CONTACT:	Tammy Whitaker 01904 601880
SITE NAME:	Round barrow 360m north of Easthorpe L	odge, Amotherby	
DESIGNATION:	Scheduled Monument	LIST ENTRY NUMBER:	1014568
CONDITION:	Extensive significant problems	TREND:	Declining
PRINCIPAL VULNERABILITY:	Arable ploughing	NEW ENTRY?:	No
OWNER TYPE:	Private	CONTACT:	Tammy Whitaker 01904 601880
ITE NAME:	Round barrow 380m NNW of Easthorpe I	Lodge, Amotherby	
DESIGNATION:	Scheduled Monument	LIST ENTRY NUMBER:	1014569
CONDITION:	Extensive significant problems	TREND:	Declining
PRINCIPAL VULNERABILITY:	Arable ploughing	NEW ENTRY?:	No
OWNER TYPE:	Private	CONTACT:	Tammy Whitaker 01904 601880
ITE NAME:	Iron Age settlement, Barton-le-Street		
DESIGNATION:	Scheduled Monument	LIST ENTRY NUMBER:	1003666
CONDITION:	Extensive significant problems	TREND:	Declining
PRINCIPAL VULNERABILITY:	Arable ploughing	NEW ENTRY?:	No
OWNER TYPE:	Private	CONTACT:	Tammy Whitaker 01904 601880
SITE NAME:	Pockley Gates round barrow 600m west o	of Beadlam Grange, Beadlam	
DESIGNATION:	Scheduled Monument	LIST ENTRY NUMBER:	1019341
CONDITION:	Extensive significant problems	TREND:	Declining
PRINCIPAL VULNERABILITY:	Arable ploughing	NEW ENTRY?:	No

PRIORITY CATEGORIES

Immediate risk of further rapid deterioration or loss of fabric; no А

B Immediate risk of further rapid deterioration or loss of fabric; solution agreed.
 C Slow decay; no solution agreed.

 D Slow decay; solution agreed but F not yet implemented.
 E Under repair or in fair to good repair, but no user lidentified; or under threat of vacancy with no obvious new user (applicable only to buildings capable of beneficial use) use).

Repair scheme in progress and (where applicable) end use or user identified; functionally redundant buildings with new use agreed but not yet implemented.

NOTE Last year's priority category is shown in brackets, otherwise 'New entry' is noted.

- CA Conservation Area LB Listed Building LPA Local Planning Authon NP National Park RPG Registered Park and 0 SM Scheduled Monumen UA Unitary Authority WHS World Heritage Site
 - Conservation Area Listed Building Local Planning Authority National Park Registered Park and Garden Scheduled Monument

SITE NAME:	A hour home or Dindeal M/-1-1 OFO	who was of Varan Date	Forma Dindeal
DESIGNATION:	A bowl barrow on Birdsall Wold, 250m no Scheduled Monument	•	
CONDITION:		LIST ENTRY NUMBER: TREND:	1007571
	Extensive significant problems		Declining
PRINCIPAL VULNERABILITY:	Arable ploughing Private	NEW ENTRY?: CONTACT:	No
	riivate	CONTACT.	Tammy Whitaker 01904 601880
SITE NAME:	A bowl barrow on Birdsall Wold, 250m so	uth east of Vessey Pasture	Farm, Birdsall
DESIGNATION:	Scheduled Monument	LIST ENTRY NUMBER:	1007569
CONDITION:	Extensive significant problems	TREND:	Declining
PRINCIPAL VULNERABILITY:	Arable ploughing	NEW ENTRY?:	No
OWNER TYPE:	Private	CONTACT:	Tammy Whitaker 01904 601880
SITE NAME:	A bowl barrow on Birdsall Wold, 300m no	rth east of Vessey Pasture	Farm, Birdsall
DESIGNATION:	Scheduled Monument	LIST ENTRY NUMBER:	1007570
CONDITION:	Extensive significant problems	TREND:	Declining
PRINCIPAL VULNERABILITY:	Arable ploughing	NEW ENTRY?:	No
OWNER TYPE:	Private	CONTACT:	Tammy Whitaker 01904 601880
SITE NAME:	A bowl barrow on Birdsall Wold, 425m ea	st of Aldro Farm. Birdsall	
DESIGNATION:	Scheduled Monument	LIST ENTRY NUMBER:	1007512
CONDITION:	Extensive significant problems	TREND:	Declining
PRINCIPAL VULNERABILITY:	Arable ploughing	NEW ENTRY?:	No
	· · · · · · · F · · · · · · · · · · · ·		
OWNER TYPE:	Private	CONTACT:	Tammy Whitaker 01904 601880
	Private A bowl barrow on Birdsall Wold, 475m no boundary, Birdsall		·
SITE NAME:	A bowl barrow on Birdsall Wold, 475m no		·
SITE NAME: DESIGNATION:	A bowl barrow on Birdsall Wold, 475m no boundary, Birdsall	rth west of Vessey Pasture	Farm, incorporating part of a linear
SITE NAME: DESIGNATION: CONDITION:	A bowl barrow on Birdsall Wold, 475m no boundary, Birdsall Scheduled Monument	rth west of Vessey Pasture	Farm, incorporating part of a linear
SITE NAME: DESIGNATION: CONDITION: PRINCIPAL VULNERABILITY:	A bowl barrow on Birdsall Wold, 475m no boundary, Birdsall Scheduled Monument Extensive significant problems	IIST ENTRY NUMBER: TREND:	Farm, incorporating part of a linear 1007575 Declining
SITE NAME: DESIGNATION: CONDITION: PRINCIPAL VULNERABILITY: OWNER TYPE:	A bowl barrow on Birdsall Wold, 475m no boundary, Birdsall Scheduled Monument Extensive significant problems Arable ploughing Private	Instruction Issues Issues Issues Issues Trend: New entry?: Contact:	Farm, incorporating part of a linear 1007575 Declining No
SITE NAME: DESIGNATION: CONDITION: PRINCIPAL VULNERABILITY: OWNER TYPE: SITE NAME:	A bowl barrow on Birdsall Wold, 475m no boundary, Birdsall Scheduled Monument Extensive significant problems Arable ploughing	Instruction Issues Issues Issues Issues Trend: New entry?: Contact:	Farm, incorporating part of a linear 1007575 Declining No
SITE NAME: DESIGNATION: CONDITION: PRINCIPAL VULNERABILITY: OWNER TYPE: SITE NAME: DESIGNATION:	A bowl barrow on Birdsall Wold, 475m no boundary, Birdsall Scheduled Monument Extensive significant problems Arable ploughing Private A bowl barrow on Birdsall Wold, 580m ea	rth west of Vessey Pasture LIST ENTRY NUMBER: TREND: NEW ENTRY?: CONTACT: st of Aldro Farm, Birdsall	Farm, incorporating part of a linear 1007575 Declining No Tammy Whitaker 01904 601880
SITE NAME: DESIGNATION: CONDITION: PRINCIPAL VULNERABILITY: OWNER TYPE: SITE NAME: DESIGNATION: CONDITION:	A bowl barrow on Birdsall Wold, 475m no boundary, Birdsall Scheduled Monument Extensive significant problems Arable ploughing Private A bowl barrow on Birdsall Wold, 580m ease Scheduled Monument	TREND: CONTACT: St of Aldro Farm, Birdsall LIST ENTRY NUMBER:	Farm, incorporating part of a linear 1007575 Declining No Tammy Whitaker 01904 601880
SITE NAME: DESIGNATION: CONDITION: PRINCIPAL VULNERABILITY: OWNER TYPE: SITE NAME: DESIGNATION: CONDITION: PRINCIPAL VULNERABILITY:	A bowl barrow on Birdsall Wold, 475m no boundary, Birdsall Scheduled Monument Extensive significant problems Arable ploughing Private A bowl barrow on Birdsall Wold, 580m ease Scheduled Monument Extensive significant problems	rth west of Vessey Pasture UIST ENTRY NUMBER: TREND: NEW ENTRY?: CONTACT: CONTACT: St of Aldro Farm, Birdsall UIST ENTRY NUMBER: TREND:	Farm, incorporating part of a linear 1007575 Declining No Tammy Whitaker 01904 601880 1007514 Declining
SITE NAME: DESIGNATION: CONDITION: PRINCIPAL VULNERABILITY: OWNER TYPE: SITE NAME: DESIGNATION: CONDITION: PRINCIPAL VULNERABILITY: OWNER TYPE:	A bowl barrow on Birdsall Wold, 475m no boundary, Birdsall Scheduled Monument Extensive significant problems Arable ploughing Private A bowl barrow on Birdsall Wold, 580m ease Scheduled Monument Extensive significant problems A bowl barrow on Birdsall Wold, 580m ease Scheduled Monument Extensive significant problems Arable ploughing	Instantial IIST ENTRY NUMBER: IIST ENTRY NUMBER: TREND: IIST ENTRY NUMBER: CONTACT: IIST ENTRY NUMBER: TREND: IIST ENTRY NUMBER: NEW ENTRY?: IIST ENTRY NUMBER: CONTACT:	Farm, incorporating part of a linear 1007575 Declining No Tammy Whitaker 01904 601880 1007514 Declining No
SITE NAME: DESIGNATION: CONDITION: PRINCIPAL VULNERABILITY: OWNER TYPE: SITE NAME: CONDITION: PRINCIPAL VULNERABILITY: OWNER TYPE: SITE NAME:	A bowl barrow on Birdsall Wold, 475m no boundary, Birdsall Scheduled Monument Extensive significant problems Arable ploughing Private A bowl barrow on Birdsall Wold, 580m ease Scheduled Monument Extensive significant problems A bowl barrow on Birdsall Wold, 580m ease Scheduled Monument Extensive significant problems Arable ploughing Private	Instantial IIST ENTRY NUMBER: IIST ENTRY NUMBER: TREND: IIST ENTRY NUMBER: CONTACT: IIST ENTRY NUMBER: TREND: IIST ENTRY NUMBER: NEW ENTRY?: IIST ENTRY NUMBER: CONTACT:	Farm, incorporating part of a linear 1007575 Declining No Tammy Whitaker 01904 601880 1007514 Declining No
SITE NAME: DESIGNATION: CONDITION: PRINCIPAL VULNERABILITY: OWNER TYPE: SITE NAME: DESIGNATION: PRINCIPAL VULNERABILITY: OWNER TYPE: SITE NAME: DESIGNATION: SITE NAME: DESIGNATION:	A bowl barrow on Birdsall Wold, 475m no boundary, Birdsall Scheduled Monument Extensive significant problems Arable ploughing Private A bowl barrow on Birdsall Wold, 580m easy Scheduled Monument Extensive significant problems A bowl barrow on Birdsall Wold, 580m easy Scheduled Monument Extensive significant problems Arable ploughing Private A bowl barrow on Birdsall Wold, 750m easy Scheduled Monument	Instruction Ist ENTRY NUMBER: Ist ENTRY NUMBER: TREND: Ist of Aldro Farm, Birdsall Ist ENTRY NUMBER: Ist of Aldro Farm, Birdsall NEW ENTRY?: Ist of Aldro Farm, Birdsall NEW ENTRY?:	Farm, incorporating part of a linear 1007575 Declining No Tammy Whitaker 01904 601880 1007514 Declining No Tammy Whitaker 01904 601880
SITE NAME: DESIGNATION: CONDITION: PRINCIPAL VULNERABILITY: OWNER TYPE: DESIGNATION: CONDITION: PRINCIPAL VULNERABILITY: OWNER TYPE: SITE NAME: DESIGNATION: CONDITION:	A bowl barrow on Birdsall Wold, 475m no boundary, Birdsall Scheduled Monument Extensive significant problems Arable ploughing Private A bowl barrow on Birdsall Wold, 580m ease Scheduled Monument Extensive significant problems A bowl barrow on Birdsall Wold, 580m ease Scheduled Monument Extensive significant problems Arable ploughing Private A bowl barrow on Birdsall Wold, 750m ease Scheduled Monument Extensive significant problems	Inth west of Vessey Pasture UIST ENTRY NUMBER: TREND: CONTACT: CON	Farm, incorporating part of a linear 1007575 Declining No Tammy Whitaker 01904 601880 1007514 Declining No Tammy Whitaker 01904 601880 1007468 Declining
SITE NAME: DESIGNATION: CONDITION: PRINCIPAL VULNERABILITY: OWNER TYPE: SITE NAME: DESIGNATION: CONDITION: PRINCIPAL VULNERABILITY: DESIGNATION: CONDITION: PRINCIPAL VULNERABILITY: PRINCIPAL VULNERABILITY:	A bowl barrow on Birdsall Wold, 475m no boundary, Birdsall Scheduled Monument Extensive significant problems Arable ploughing Private A bowl barrow on Birdsall Wold, 580m easy Scheduled Monument Extensive significant problems A bowl barrow on Birdsall Wold, 580m easy Scheduled Monument Extensive significant problems Arable ploughing Private A bowl barrow on Birdsall Wold, 750m easy Scheduled Monument	Inth west of Vessey Pasture ILIST ENTRY NUMBER: TREND: CONTACT: CONTACT: ILIST ENTRY NUMBER: TREND: CONTACT: CONTACT: ILIST ENTRY NUMBER: ILIST EN	Farm, incorporating part of a linear 1007575 Declining No Tammy Whitaker 01904 601880 1007514 Declining No Tammy Whitaker 01904 601880
SITE NAME: DESIGNATION: CONDITION: PRINCIPAL VULNERABILITY: OWNER TYPE: SITE NAME: DESIGNATION: CONDITION: PRINCIPAL VULNERABILITY: OWNER TYPE: DESIGNATION: CONDITION: PRINCIPAL VULNERABILITY: DESIGNATION: CONDITION: PRINCIPAL VULNERABILITY: OWNER TYPE:	A bowl barrow on Birdsall Wold, 475m no boundary, Birdsall Scheduled Monument Extensive significant problems Arable ploughing Private A bowl barrow on Birdsall Wold, 580m ear Scheduled Monument Extensive significant problems A bowl barrow on Birdsall Wold, 580m ear Scheduled Monument Extensive significant problems Arable ploughing Private A bowl barrow on Birdsall Wold, 750m ear Scheduled Monument Extensive significant problems A bowl barrow on Birdsall Wold, 750m ear Scheduled Monument Extensive significant problems Arable ploughing Private Private	rth west of Vessey Pasture UIST ENTRY NUMBER: TREND: CONTACT: CONT	Farm, incorporating part of a linear 1007575 Declining No Tammy Whitaker 01904 601880 1007514 Declining No Tammy Whitaker 01904 601880 1007468 Declining No Tammy Whitaker 01904 601880
SITE NAME: DESIGNATION: CONDITION: PRINCIPAL VULNERABILITY: OWNER TYPE: SITE NAME: DESIGNATION: CONDITION: PRINCIPAL VULNERABILITY: DESIGNATION: CONDITION: PRINCIPAL VULNERABILITY: OWNER TYPE: SITE NAME: OWNER TYPE: SITE NAME:	A bowl barrow on Birdsall Wold, 475m no boundary, Birdsall Scheduled Monument Extensive significant problems Arable ploughing Private A bowl barrow on Birdsall Wold, 580m easy Scheduled Monument Extensive significant problems A bowl barrow on Birdsall Wold, 580m easy Scheduled Monument Extensive significant problems Arable ploughing Private A bowl barrow on Birdsall Wold, 750m easy Scheduled Monument Extensive significant problems Arable ploughing Private A bowl barrow on Birdsall Wold, 750m easy Scheduled Monument Extensive significant problems Arable ploughing Private Arable ploughing Private Arable ploughing Private	rth west of Vessey Pasture I UST ENTRY NUMBER: TREND: CONTACT: CO	Farm, incorporating part of a linear 1007575 Declining No Tammy Whitaker 01904 601880 1007514 Declining No Tammy Whitaker 01904 601880 1007468 Declining No Tammy Whitaker 01904 601880 asture Dale, Birdsall
SITE NAME: DESIGNATION: CONDITION: PRINCIPAL VULNERABILITY: OWNER TYPE: DESIGNATION: CONDITION: PRINCIPAL VULNERABILITY: OWNER TYPE: DESIGNATION: CONDITION: PRINCIPAL VULNERABILITY: OWNER TYPE: CONDITION: PRINCIPAL VULNERABILITY: OWNER TYPE: CONDITION: PRINCIPAL VULNERABILITY: CONDITION: PRINCIPAL VULNERABILITY: CONDITION:	A bowl barrow on Birdsall Wold, 475m no boundary, Birdsall Scheduled Monument Extensive significant problems Arable ploughing Private A bowl barrow on Birdsall Wold, 580m ear Scheduled Monument Extensive significant problems A bowl barrow on Birdsall Wold, 580m ear Scheduled Monument Extensive significant problems Arable ploughing Private A bowl barrow on Birdsall Wold, 750m ear Scheduled Monument Extensive significant problems A table ploughing Private A bowl barrow on Birdsall Wold, 750m ear Scheduled Monument Extensive significant problems Arable ploughing Private A bowl barrow on Birdsall Wold, 550m ear Scheduled Monument Extensive significant problems Arable ploughing Private A bowl barrow on Birdsall Wold, between Scheduled Monument	rth west of Vessey Pasture I UST ENTRY NUMBER: TREND: CONTACT: CO	Farm, incorporating part of a linear 1007575 Declining No Tammy Whitaker 01904 601880 1007514 Declining No Tammy Whitaker 01904 601880 1007468 Declining No Tammy Whitaker 01904 601880 asture Dale, Birdsall 1007443
SITE NAME: DESIGNATION: CONDITION: PRINCIPAL VULNERABILITY: OWNER TYPE: SITE NAME: DESIGNATION: CONDITION: PRINCIPAL VULNERABILITY: OWNER TYPE: CONDITION: PRINCIPAL VULNERABILITY: OWNER TYPE: CONDITION: PRINCIPAL VULNERABILITY: OWNER TYPE:	A bowl barrow on Birdsall Wold, 475m no boundary, Birdsall Scheduled Monument Extensive significant problems Arable ploughing Private A bowl barrow on Birdsall Wold, 580m easy Scheduled Monument Extensive significant problems A bowl barrow on Birdsall Wold, 580m easy Scheduled Monument Extensive significant problems Arable ploughing Private A bowl barrow on Birdsall Wold, 750m easy Scheduled Monument Extensive significant problems Arable ploughing Private A bowl barrow on Birdsall Wold, 750m easy Scheduled Monument Extensive significant problems Arable ploughing Private Arable ploughing Private Arable ploughing Private	rth west of Vessey Pasture I UST ENTRY NUMBER: TREND: CONTACT: CO	Farm, incorporating part of a linear 1007575 Declining No Tammy Whitaker 01904 601880 1007514 Declining No Tammy Whitaker 01904 601880 1007468 Declining No Tammy Whitaker 01904 601880 asture Dale, Birdsall

PRIORITY CATEGORIES

Immediate risk of further rapid deterioration or loss of fabric; no А

B Immediate risk of further rapid deterioration or loss of fabric; solution agreed.
 C Slow decay; no solution agreed.

 D Slow decay; solution agreed but F not yet implemented.
 E Under repair or in fair to good repair, but no user lidentified; or under threat of vacancy with no obvious new user (applicable only to buildings capable of beneficial use) use).

Repair scheme in progress and (where applicable) end use or user identified; functionally redundant buildings with new use agreed but not yet implemented.

NOTE Last year's priority category is shown in brackets, otherwise 'New entry' is noted.

- CA Conservation Area LB Listed Building LPA Local Planning Authon NP National Park RPG Registered Park and 0 SM Scheduled Monumen UA Unitary Authority WHS World Heritage Site

 - Conservation Area Listed Building Local Planning Authority National Park Registered Park and Garden Scheduled Monument

SITE NAME:	A bowl barrow on Birdsall Wold, between Birds	all Dale and Vessey Pa	asture Dale, Birdsall		
DESIGNATION:	Scheduled Monument	LIST ENTRY NUMBER:	1007442		
CONDITION:	Generally satisfactory but with minor localised problems	TREND:	Declining		
PRINCIPAL VULNERABILITY:	Arable clipping	NEW ENTRY?:	No		
OWNER TYPE:	Private	CONTACT:	Tammy Whitaker 01904 601880		
SITE NAME:	A bowl barrow on Birdsall Wold, between Birdsall Dale and Vessey Pasture Dale, Birdsall				
DESIGNATION:	Scheduled Monument	LIST ENTRY NUMBER:	1007439		
CONDITION:	Extensive significant problems	TREND:	Declining		
PRINCIPAL VULNERABILITY:	Arable ploughing	NEW ENTRY?:	No		
OWNER TYPE:	Private	CONTACT:	Tammy Whitaker 01904 601880		
ITE NAME:	Three bowl barrows on Birdsall Wold, 400m no	th west of Vessey Pa	sture Farm, Birdsall		
DESIGNATION:	Scheduled Monument	LIST ENTRY NUMBER:	1007574		
CONDITION:	Extensive significant problems	TREND:	Declining		
PRINCIPAL VULNERABILITY:	Arable ploughing	NEW ENTRY?:	No		
OWNER TYPE:	Private	CONTACT:	Tammy Whitaker 01904 601880		
SITE NAME:	Two bowl barrows on Birdsall Wold, 850m east	of Aldro Farm, Birdsa	all		
DESIGNATION:	Scheduled Monument	LIST ENTRY NUMBER:	1007403		
CONDITION:	Extensive significant problems	TREND:	Declining		
PRINCIPAL VULNERABILITY:	Arable ploughing	NEW ENTRY?:	No		
OWNER TYPE:	Private	CONTACT:	Tammy Whitaker 01904 601880		
SITE NAME:	Two bowl barrows on Birdsall Wold, between B	irdsall Dale and Vesse	ey Pasture Dale, Birdsall		
DESIGNATION:	Scheduled Monument	LIST ENTRY NUMBER:	1007441		
CONDITION:	Extensive significant problems	TREND:	Declining		
PRINCIPAL VULNERABILITY:	Arable ploughing	NEW ENTRY?:	No		
OWNER TYPE:	Private	CONTACT:	Tammy Whitaker 01904 601880		
SITE NAME:	Aldro earthworks: a linear boundary, two cross- Leavening / Thixendale / Acklam	dykes and nine round	barrows on Birdsall Wold, Birdsall		
DESIGNATION:	Scheduled Monument	LIST ENTRY NUMBER:	1007500		
CONDITION:	Generally unsatisfactory with major localised problems	TREND:	Declining		
PRINCIPAL VULNERABILITY:	Arable clipping	NEW ENTRY?:	No		
OWNER TYPE:	Private	CONTACT:	Tammy Whitaker 01904 601880		
SITE NAME:	Hedon Howe tumulus, Burythorpe				
DESIGNATION:	Scheduled Monument	LIST ENTRY NUMBER:	1005487		
CONDITION:	Generally unsatisfactory with major localised problems	TREND:	Declining		
PRINCIPAL VULNERABILITY:	Arable ploughing	NEW ENTRY?:	No		
OWNER TYPE:	Private	CONTACT:	Tammy Whitaker 01904 601880		

PRIORITY CATEGORIES

Immediate risk of further rapid deterioration or loss of fabric; no А

- B Immediate risk of further rapid deterioration or loss of fabric; solution agreed.
 C Slow decay; no solution agreed.

 D Slow decay; solution agreed but F not yet implemented.
 E Under repair or in fair to good repair, but no user lidentified; or under threat of vacancy with no obvious new user (applicable only to buildings capable of beneficial use) use).

Repair scheme in progress and (where applicable) end use or user identified; functionally redundant buildings with new use agreed but not yet implemented.

NOTE Last year's priority category is shown in brackets, otherwise 'New entry' is noted.

- CA Conservation Area LB Listed Building LPA Local Planning Authon NP National Park RPG Registered Park and 0 SM Scheduled Monumen UA Unitary Authority WHS World Heritage Site Conservation Area Listed Building Local Planning Authority National Park Registered Park and Garden Scheduled Monument

SITE NAME:	Roman site south west of Kennythorpe, Burythorp	e	
DESIGNATION:	Scheduled Monument	LIST ENTRY NUMBER:	1004070
CONDITION:	Extensive significant problems	TREND:	Declining
PRINCIPAL VULNERABILITY:	Metal detecting - unlicensed	NEW ENTRY?:	No
OWNER TYPE:	Private	CONTACT:	Tammy Whitaker 01904 601880
SITE NAME:	Bossall Hall: a quadrangular castle, Buttercrambe w	vith Bossall	
DESIGNATION:	Scheduled Monument, LB grade II	LIST ENTRY NUMBER:	1008016
CONDITION:	Generally satisfactory but with minor localised problems	TREND:	Declining
PRINCIPAL VULNERABILITY:	Drainage/dewatering	NEW ENTRY?:	No
OWNER TYPE:	Private	CONTACT:	Tammy Whitaker 01904 601880
SITE NAME:	Cawthorne medieval settlement remains 150m nor	rth east of West Ca	wthorne, Cropton
DESIGNATION:	Scheduled Monument	LIST ENTRY NUMBER:	1018951
CONDITION:	Generally satisfactory but with minor localised problems	TREND:	Stable
PRINCIPAL VULNERABILITY:	Stock erosion - localised/limited	NEW ENTRY?:	No
OWNER TYPE:	Private	CONTACT:	Tammy Whitaker 01904 601880
SITE NAME:	Round barrow 350m north west of Hen Flatts, Cro	opton	
DESIGNATION:	Scheduled Monument	LIST ENTRY NUMBER:	1018408
CONDITION:	Extensive significant problems	TREND:	Declining
PRINCIPAL VULNERABILITY:	Arable ploughing	NEW ENTRY?:	No
OWNER TYPE:	Private	CONTACT:	Tammy Whitaker 01904 601880
SITE NAME:	Round barrow 550m north of High Nova Farm, Cr	opton	
DESIGNATION:	Scheduled Monument	LIST ENTRY NUMBER:	1015440
CONDITION:	Extensive significant problems	TREND:	Declining
PRINCIPAL VULNERABILITY:	Arable ploughing	NEW ENTRY?:	No
OWNER TYPE:	Private	CONTACT:	Tammy Whitaker 01904 601880
SITE NAME:	Long barrow 630m north west of Scamridge Farm,	Ebberston and Yeo	lingham / Allerston
DESIGNATION:	Scheduled Monument	LIST ENTRY NUMBER:	1020832
CONDITION:	Generally satisfactory but with significant localised problems	TREND:	Declining
PRINCIPAL VULNERABILITY:	Arable clipping	NEW ENTRY?:	No
OWNER TYPE:	Private	CONTACT:	Tammy Whitaker 01904 601880
SITE NAME:	Foston medieval settlement and moated monastic	grange, Foston	
DESIGNATION:	Scheduled Monument	LIST ENTRY NUMBER:	1019388
CONDITION:	Generally satisfactory but with significant localised problems	TREND:	Declining
PRINCIPAL VULNERABILITY:	Stock erosion - localised/limited	NEW ENTRY?:	No
OWNER TYPE:	Private	CONTACT:	Tammy Whitaker 01904 601880

PRIORITY CATEGORIES

Immediate risk of further rapid deterioration or loss of fabric; no А

- B Immediate risk of further rapid deterioration or loss of fabric; solution agreed.
 C Slow decay; no solution agreed.

 D Slow decay; solution agreed but F not yet implemented.
 E Under repair or in fair to good repair, but no user lidentified; or under threat of vacancy with no obvious new user (applicable only to buildings capable of beneficial use) use).

Repair scheme in progress and (where applicable) end use or user identified; functionally redundant buildings with new use agreed but not yet implemented.

NOTE Last year's priority category is shown in brackets, otherwise 'New entry' is noted.

- CA Conservation Area LB Listed Building LPA Local Planning Authon NP National Park RPG Registered Park and 0 SM Scheduled Monumen UA Unitary Authority WHS World Heritage Site Conservation Area Listed Building Local Planning Authority National Park Registered Park and Garden Scheduled Monument

SITE NAME:	Boythorpe settlement site, Foxholes		
DESIGNATION:	Scheduled Monument	LIST ENTRY NUMBER:	1004059
CONDITION:	Extensive significant problems	TREND:	Declining
PRINCIPAL VULNERABILITY:	Arable ploughing	NEW ENTRY?:	No
OWNER TYPE:	Private	CONTACT:	Tammy Whitaker 01904 601880
SITE NAME:	Romano-British settlement, Foxholes		
DESIGNATION:	Scheduled Monument	LIST ENTRY NUMBER:	1004046
CONDITION:	Extensive significant problems	TREND:	Declining
PRINCIPAL VULNERABILITY:	Arable ploughing	NEW ENTRY?:	No
OWNER TYPE:	Private	CONTACT:	Tammy Whitaker 01904 601880
SITE NAME:	Settlement site at Butterwick, Foxholes		
DESIGNATION:	Scheduled Monument	LIST ENTRY NUMBER:	1004047
CONDITION:	Extensive significant problems	TREND:	Declining
PRINCIPAL VULNERABILITY:	Arable ploughing	NEW ENTRY?:	No
OWNER TYPE:	Private	CONTACT:	Tammy Whitaker 01904 601880
ITE NAME:	Round barrow 250m ENE of High Baxtonhowe, Fr	ryton / Hovingham	
DESIGNATION:	Scheduled Monument	LIST ENTRY NUMBER:	1013682
CONDITION:	Extensive significant problems	TREND:	Declining
PRINCIPAL VULNERABILITY:	Arable ploughing	NEW ENTRY?:	No
OWNER TYPE:	Private	CONTACT:	Tammy Whitaker 01904 601880
SITE NAME:	Round barrow 450m south west of Coney Hill Far	rm, Gilling East	
DESIGNATION:	Scheduled Monument	LIST ENTRY NUMBER:	1014082
CONDITION:	Extensive significant problems	TREND:	Declining
PRINCIPAL VULNERABILITY:	Arable ploughing	NEW ENTRY?:	No
OWNER TYPE:	Private	CONTACT:	Tammy Whitaker 01904 601880
GITE NAME:	Round barrow 500m SSW of Coney Hill Farm, Gil	lling East	
DESIGNATION:	Scheduled Monument	LIST ENTRY NUMBER:	1014083
CONDITION:	Extensive significant problems	TREND:	Declining
PRINCIPAL VULNERABILITY:	Arable ploughing	NEW ENTRY?:	No
OWNER TYPE:	Private	CONTACT:	Tammy Whitaker 01904 601880
SITE NAME:	Round barrow 530m NNW of Maidensworth Farr	n, Grimstone	
DESIGNATION:	Scheduled Monument	LIST ENTRY NUMBER:	1013599
CONDITION:	Generally unsatisfactory with major localised problems	TREND:	Declining
PRINCIPAL VULNERABILITY:	Plant growth	NEW ENTRY ?:	No
OWNER TYPE:	Private	CONTACT:	Tammy Whitaker 01904 601880
SITE NAME:	Round barrow on Grimston Moor 350m north ea	st of Black Gill Plant	cation, Grimstone
DESIGNATION:	Scheduled Monument	LIST ENTRY NUMBER:	1013444
CONDITION:	Generally satisfactory but with significant localised problems	TREND:	Improving
PRINCIPAL VULNERABILITY:	Plant growth	NEW ENTRY ?:	No

PRIORITY CATEGORIES

Immediate risk of further rapid deterioration or loss of fabric; no А

B Immediate risk of further rapid deterioration or loss of fabric; solution agreed.
 C Slow decay; no solution agreed.

D Slow decay; solution agreed but F not yet implemented.
 E Under repair or in fair to good repair, but no user lidentified; or under threat of vacancy with no obvious new user (applicable only to buildings capable of beneficial use)

use).

Repair scheme in progress and (where applicable) end use or user identified; functionally redundant buildings with new use agreed but not yet implemented.

NOTE Last year's priority category is shown in brackets, otherwise 'New entry' is noted.

ABBREVIATIONS

CA Conservation Area LB Listed Building LPA Local Planning Authon NP National Park RPG Registered Park and 0 SM Scheduled Monumen UA Unitary Authority WHS World Heritage Site

- Conservation Area Listed Building Local Planning Authority National Park Registered Park and Garden Scheduled Monument

Concentrol Extensive significant problems Title Declining FIRECASE VALUESAGE Arabie ploughing New YEXTER No OWNER TPC Private CONTACT: Tarring Whitaker 01904 601880 STE MARP: Round barrow 420m north of Rye House Farm, Herr UID 1959 5 CONNERTOR: Extensive significant problems TIRM PC No CONNERTOR: Extensive significant problems TIRM PC No CONNERTOR: Extensive significant problems TIRM PC East Heslerton Brow barrow group: a bow barrow 750m east of Marm, Whitaker 01904 601880 CONNERTOR: Extensive significant problems TIRM PC East Heslerton Brow barrow group: a bow barrow TS0m east of Marm, Whitaker 01904 601880 CONNERTOR: Extensive significant problems TIRM PC Tarmy Whitaker 01904 601880 CONNERTOR: Private CONNERTOR: No TIRM PC CONNERTOR: Private CONNERTOR: No TIRM PC CONNERTOR: Extensive significant problems TIRM PC Declining CONNERTOR: Stadded Monument CONNERTOR No <t< th=""><th></th><th></th><th></th><th></th></t<>				
CONNERTAGEExtensive significant problemsTMMADeckningRENGENAL VULKABULTY:Arable ploughingNOVERTRE:NoRENGENAL VULKABULTY:Arable ploughingCONTACT:Tammy Whitaker 01904 601880Distance:Round barrow 420m north of KPH House Farm, H=ster101959CONDENATIONScheduled MonumentDECITITY NUMENT:101959CONDENATIONScheduled MonumentMEMORY TERMNoCONDENATIONArable ploughingNoNTammy Whitaker 01904 601880MIRITERIA VIA NEREWAITY:Arable ploughingNONTammy Whitaker 01904 601880CONDENATIONScheduled MonumentExtensive significant problemsCONTACT:Tammy Whitaker 01904 601880CONDENTIFY:Extensive significant problemsMONDecliningRENERMAN VIA NEREWAITY:Arable ploughingNONTammy Whitaker 01904 601880CONDENTIFY:PrivateCONTACT:Tammy Whitaker 01904 601880Scheduled MonumentLISH NEREMANNoCONDENTIFY:PrivateCONTACT:Tammy Whitaker 01904 601880Scheduled MonumentLISH NEREMANNoCONDENTIFY:PrivateNoCONDENTIFY:PrivateCONTACT:Tammy Whitaker 01904 601880Scheduled MonumentLISH NEREMANNoCONDENTIFY:PrivateNoCONDENTIFY:NoDecliningRENATION:Scheduled MonumentLISH NEREMANNoCONDENTIFY:Renative significant problemsTENDENoCONDENTIFY: <td< td=""><td>SITE NAME:</td><td>Round barrow 300m north of Rye House Far</td><td>m, Helmsley</td><td></td></td<>	SITE NAME:	Round barrow 300m north of Rye House Far	m, Helmsley	
PRINCIPAL WUNCHWAITTIN: Arable ploughing New DRTTM: No COMMENT THE: Private COMMENT THE: Tammy Whitaker 01904 601880 VERTAME Round barrow 420m north of Rye House Farm, Heimser UD19595 DERIGHATION Scheduled Monument IND: Declining COMMENT Arable ploughing No Declining Private COMMENT Arable ploughing No COMMENT Arable ploughing No Declining VERTAME East Healerton Brow barrow group: a bowl barrow YOM RATE NUMBER Vol Farm, Healerton DEGINIATION Scheduled Monument UDT DRIVE NUMBER No COMMENT Arable ploughing No Declining REACIDAL WUNDRWAITH: Arable ploughing No No COMENT: East Healerton Brow barrow group: a bowl barrow I/OM east OHMORENT No VERTAME East Healerton Brow barrow group: a bowl barrow I/OM east OHMORENT No VERTAMENT: Arable ploughing No No VERTAMENT: Arable ploughing No<	DESIGNATION:	Scheduled Monument	LIST ENTRY NUMBER:	1019596
OWNERTINGPrivateControl of Rye House Farm, HerrTammy Whitaker 01904 601808STR MARKRound barrow 420m north of Rye House Farm, HerrID15955PERICARATIONScheduled MonumentID15955CONDICIONExtensive significant problemsIRMANDecliningCONDICIONExtensive significant problemsIRMANNoOWNERTINGPrivateOONTACT:Tammy Whitaker 01904 601808CONDICIONExtensive significant problemsID150OONTACT:CONDICIONExtensive significant problemsID150OONTACT:CONDICIONExtensive significant problemsID1050OONTACT:CONDICIONExtensive significant problemsID100OONTACT:CONDICIONExtensive significant problemsID100ID150CONDICIONExtensive significant problemsID100ID150CONDICIONExtensive significant problemsID100ID150CONDICIONExtensive significant problemsID100ID150CONDICIONExtensive significant problemsID100ID150CONDICIONExtensive significant problemsID100ID150CONDICIONExtensive significant problemsID100ID1150CONDICIONExtensive significant problemsID100ID1150CONDICIONExtensive significant problemsID100ID1150CONDICIONExtensive significant problemsID1010ID1150CONDICIONExtensive significant problemsID1010ID1150CONDICIONArable	CONDITION:	Extensive significant problems	TREND:	Declining
NUMBER Round barrow 420m north of Rye House Farm, Helmster International Internaternaterena Internaternational <t< td=""><td>PRINCIPAL VULNERABILITY:</td><td>Arable ploughing</td><td>NEW ENTRY?:</td><td>No</td></t<>	PRINCIPAL VULNERABILITY:	Arable ploughing	NEW ENTRY?:	No
DesicuationScheduled MonumentINTENDER 101119710000000000000000000000000000000	OWNER TYPE:	Private	CONTACT:	Tammy Whitaker 01904 601880
CONCITIONExtensive significant problemsTENDDeckningRENORMAL VULNERABUTESArable ploughingNEW DETIRESNoOWNER TYPEExt Hesterton Brow barrow group: a book barrow STOM east of MarryWold Farm, HestertonDeskonationScheduled MonumentInt FATREY MUMBERDeckningDeskonationScheduled MonumentInt FATREY MUMBERNoRENORMAL VULNERABUTESArable ploughingNOK TOTATS:NoOWNER TYPE:PrivateCONTACT:Tammy Whitaker 01904 601880RENORMAL VULNERABUTESArable ploughingNOK TOTATS:NoDEGRANTION:Scheduled MonumentLICE STREY MUMBER[011578CONTACT:FranzePrivateCONTACT:Tammy Whitaker 01904 601880RENORMAL VULNERABUTESScheduled MonumentInt FATREYNoCONTACT:FranzePrivateCONTACT:Tammy Whitaker 01904 601880RENORMAL VULNERABUTESScheduled MonumentInt FATREYNoCONTACT:Franze Significant problemsINFNNoCONTACT:PrivateCONTACT:Tammy Whitaker 01904 601880CONTACT:Franze Significant problemsINFNNoCONTACT:PrivateCONTACT:Tammy Whitaker 01904 601880CONTACT:PrivateCONTACT:Tammy Whitaker 01904 601880CONTACT:PrivateCONTACT:Tammy Whitaker 01904 601880CONTACT:PrivateCONTACT:Tammy Whitaker 01904 601880CONTACT:PrivateCONTACT:Tammy Whitaker 01904	site name:	Round barrow 420m north of Rye House Far	m, Helmsley	
Reakciew VUNKERABUTY: Arable ploughing NPM RTRY: No CONTRETIVE: Private CONTRETIVE: Tammy Whitaker 01904 601880 STREMARE East Hesterton Brow barrow group: a bowl barrow 750m east of Marrow Wold Farm, Hesterton DESIGNATION: Scheduled Monument LISTERTIVE MAREE 1011580 CONTRON: Extensive significant problems IMEND: Declining CONTRON: Extensive significant problems INFO Declining CONTRON: East Hesterton Brow barrow group: a bowl barrow 1,100m east of Marrow Wold Farm, Hesterton Declining DESIGNATION: Scheduled Monument LISTENTIVE: No DESIGNATION: Extensive significant problems TEND: Declining Reactine VUNDERABUTY: Arable ploughing No No Scheduled Monument LISTENTRY MAREE 1011579 Declining CONTRON: Extensive significant problems TEND: Declining CONTRON: Extensive significant problems TEND: Declining CONTRON: Extensive significant problems TEND: Declining	DESIGNATION:	Scheduled Monument	LIST ENTRY NUMBER:	1019595
OWNERTIVEPrivateCONTACT:Tammy Whitaker 01904 601880TREMEEast Hesterton Brow barrow group: a bowl barrow TSOm east of March101580DESIGNATION:Scheduled MonumentLKT FATRY NAMMER1011580CONTORNExtensive significant problemsTREMENoDATE MARKEPrivateControlNoCONTORNExtensive significant problemsLINE MARCE:NoDESIGNATION:Scheduled MonumentLINE MARCE:NoDESIGNATION:Scheduled MonumentLINE MARCE:NoDESIGNATION:Scheduled MonumentLINE MARCE:NoDESIGNATION:Extensive significant problemsCONTACT:Tammy Whitaker 01904 601880STE MARE:PrivateCONTACT:Tammy Whitaker 01904 601880STE MARE:Extensive significant problemsLINE MARCE:NoDESIGNATION:Extensive significant problemsCONTACT:Tammy Whitaker 01904 601880STE MARE:PrivateCONTACT:Tammy Whitaker 01904 601880STE MARE:Extensive significant problemsLINE MARCE:NoDESIGNATION:Extensive significant problemsTREME1011579DESIGNATION:Extensive significant problemsNoNoDESIGNATION:Scheduled MonumentCONTACT:Tammy Whitaker 01904 601880DESIGNATION:Extensive significant problemsNoNoDESIGNATION:Scheduled MonumentCONTACT:Tammy Whitaker 01904 601880DESIGNATION:Scheduled MonumentCONTACT:Tammy Wh	CONDITION:	Extensive significant problems	TREND:	Declining
East Heslerton Brow barrow group: a bow barrow from east of Marrow Brow Barrow Stom east of Marrow Brow Barrow Stom east of Marrow Brow Barrow Stom east of Marrow Brow Barrow Brow Brow Barrow Brow Barrow Brow Barrow Brow Brow Barrow Brow Barrow Brow Barrow Brow Brow Brow Barrow Brow Barrow Brow Brow Brow Brow Brow Brow Barrow Brow Brow Brow Brow Brow Brow Brow	PRINCIPAL VULNERABILITY:	Arable ploughing	NEW ENTRY?:	No
DESIGNATION: Scheduled Monument UST ENTRY NUMBER: 1011580 CONDITION: Extensive significant problems INEND: Declining RENCER: VARIABLE PLOUGHING No No OWNER TYPE: Private CONTACT: Tammy Whitaker 01904 601880 STE NAME: East Heslerton Brow barrow group: a bowl barrow 1.100m east of Maror Wold Farm, Heslerton DESIGNATION: Scheduled Monument UST ENTRY NUMBER: 1011578 CONTACT: Tammy Whitaker 01904 601880 TRENDE: East Heslerton Brow barrow group: a bowl barrow 1.100m east of Maror Wold Farm, Heslerton DESIGNATION: Scheduled Monument UST ENTRY NUMBER: No CONTACT: Tammy Whitaker 01904 601880 TRENDE: East Heslerton Brow barrow group: a bowl barrow 1.300m east of Maror Wold Farm, Heslerton DESIGNATION: Scheduled Monument UST ENTRY NUMBER: 1011579 CONTINCT: Farable ploughing New ENTRY: No CONTINCT: Private CONTINCT: Tammy Whitaker 01904 601880 Strenton: Scheduled Monument UST ENTRY NUMBER: 1011579 CONTINCT: Private Declining Extensive significant problems TRENDE: Declining Strenton: Scheduled Monument UST ENTRY NUMBER: <td< td=""><td>OWNER TYPE:</td><td>Private</td><td>CONTACT:</td><td>Tammy Whitaker 01904 601880</td></td<>	OWNER TYPE:	Private	CONTACT:	Tammy Whitaker 01904 601880
CONDITION Extensive significant problems TREND: Declining RRENCIPAL VULNERABILITY: Arable ploughing No No RRENCIPAL VULNERABILITY: Arable ploughing CONTACT: Tammy Whitaker 01904 601880 STRENAME: East Heslerton Brow barrow group: a bowl barrow 1,100m east of Marrow Wold Farm, Heslerton Declining DESIGNATION: Scheduled Monument LST ENTRY NUMBER: 1011578 CONDITION Extensive significant problems TREND: Declining RRENCHAR VULNERABILITY: Arable ploughing Nov ENTRY: No CONDITION Extensive significant problems TREND: Declining STERMARE: East Heslerton Brow barrow group: a bowl barrow 1,300m east of Marrow Wolf Farm, Heslerton DEGIGNATION: Scheduled Monument LST ENTRY NUMBER: 1011579 CONNERTITYE: Private CONTACT: Tammy Whitaker 01904 601800 STERMARE: Extensive significant problems IMAND: Declining CONNERTYTE: Private CONTACT: Tammy Whitaker 01904 601800 STERMARE: Heslerton Brow barrow group: a bowl barrow 200m Acritice: </td <td>SITE NAME:</td> <td>East Heslerton Brow barrow group: a bowl b</td> <td>arrow 750m east of Man</td> <td>or Wold Farm, Heslerton</td>	SITE NAME:	East Heslerton Brow barrow group: a bowl b	arrow 750m east of Man	or Wold Farm, Heslerton
RRINCIPAL VULNERABILITY: Arable ploughing New ENTRY: No CONTRACT: Tammy Whitaker 01904 601880 CONTRACT: Tammy Whitaker 01904 601880 CONTRACT: Scheduled Monument LST ENTRY NUMBER: 1011578 CONTRACT: Scheduled Monument LST ENTRY NUMBER: 1011578 CONTRACT: Arable ploughing No Declining RRINCIPAL VULNERABILITY: Arable ploughing No Tammy Whitaker 01904 601880 STEE NAME East Heslerton Brow barrow group: a bowl barrow 1,300m east of Manor Wold Farm, Heslerton Declining Scheduled Monument LST ENTRY NUMBER: 1011579 CONDITION: Extensive significant problems TRENC: Declining Scheduled Monument LST ENTRY NUMBER: 1011579 CONDITION: Extensive significant problems TRENC: No STEENAME Heslerton Brow barrow group: a bowl barrow 200 morth east of Warry No CONTRACT: Tramy Whitaker 01904 601880 STEENAME Iol ISS SCHEduled Monument LST ENTRY NUMBER: Iol ISSE Iol ISS	DESIGNATION:	Scheduled Monument	LIST ENTRY NUMBER:	1011580
OWNER TYPEPrivateCONTACT:Tammy Whitaker 01904 601880DENERMATION:East Hesterton Brow barrow group: a bowl barrow IUST ENTRY NUMBER1011578DENERMATION:Extensive significant problemsINEND:DecliningNUMBER TYPEArable ploughingNEW ENTRY:NoOWNER TYPEEast Hesterton Brow barrow group: a bowl barrowIJSTRVold Farm, HestertonDENERMATION:East Hesterton Brow barrow group: a bowl barrowIJSTRVold Farm, HestertonDENERMATION:East Hesterton Brow barrow group: a bowl barrowIJSTRVold Farm, HestertonDENERMATION:Extensive significant problemsIJSTRIDIIS79CONDITION:Extensive significant problemsTREND:DecliningDENERMATION:Arable ploughingNEV ENTRY:NoOWNER TYPE:PrivateCONTACT:Tammy Whitaker 01904 601880DENERMATION:Extensive significant problemsINEN:NoDENERMATION:Scheduled MonumentUST ENTRY NUMBER1011585DENERMATION:Scheduled MonumentUST ENTRY NUMBER1011585DENERMATION:Scheduled MonumentUST ENTRY NUMBER1011585DENERMATION:Scheduled MonumentUST ENTRY NUMBERNoDENERMATION:Scheduled MonumentUST ENTRY NUMBERNoDESIGNATION:Scheduled MonumentUST ENTRY NUMBER101405DESIGNATION:Scheduled MonumentUST ENTRY NUMBERNoDESIGNATION:Scheduled MonumentUST ENTRY NUMBERNoDES	CONDITION:	Extensive significant problems	TREND:	Declining
STRE NAME East Hesterton Brow barrow group: a bowl barrow 1,00m east of MET NUMBER IO11578 DEBIGNATION: Scheduled Monument UST BNTKY NUMBER IO11578 DERIGNATION: Scheduled Monument ISPO: Declining RRINCIPAL VULNERABILITY: Arable ploughing No No OWNER TYPE: Private CONTACT: Tammy Whitaker 01904 601880 STRE NAME: East Hesterton Brow barrow group: a bowl barrow 1J00m east of MET NUMBER 1011579 CONDITION Scheduled Monument UST ENTRY NUMBER 1011579 CONDITION Extensive significant problems TREND: Declining CONDITION Extensive significant problems INEW ENTRY: No OWNER TYPE: Private CONTACT: Tammy Whitaker 01904 601880 STRE NAME: Hesterton Brow barrow group: a bowl barrow 2J0m east of WENTRY: No OWNER TYPE: Private CONTACT: Tammy Whitaker 01904 601880 STRE NAME: Hesterton Brow barrow group: a bowl barrow 2J0m east of WENTRY: No OWNER TYPE: Private CONTACT: Tammy Whitaker 01904 601880 <t< td=""><td>PRINCIPAL VULNERABILITY:</td><td>Arable ploughing</td><td>NEW ENTRY?:</td><td>No</td></t<>	PRINCIPAL VULNERABILITY:	Arable ploughing	NEW ENTRY?:	No
DEBIGNATION:Scheduled MonumentLIST ENTRY NUMBER:1011578CONDITION:Extensive significant problemsTREND:DecliningPRINCIPAL VULNERABULTY:Arable ploughingNUV ENTRY:NoOWNER TYPE:PrivateCONTACT:Tammy Whitaker 01904 601880STE NAME:East Heslerton Brow barrow group: a bowl barrowJ.300m east of MarryDESIGNATION:Scheduled MonumentLIST ENTRY NUMBER:1011579CONDITION:Extensive significant problemsMEN D:DecliningCONDITION:Extensive significant problemsNONoCONDITION:Extensive significant problemsNEW ENTRY:NoCONDITION:Extensive significant problemsUST ENTRY NUMBER:NoCONDITION:Extensive significant problemsUST ENTRY NUMBER:NoOWNER TYPE:PrivatePrivateCONTACT:Tammy Whitaker 01904 601880CONDITION:Extensive significant problemsUST ENTRY NUMBER:1011585CONDITION:Extensive significant problemsMEND:DecliningCONDITION:Extensive significant problemsMEND:NoCONDITION:Extensive significant problemsMEND:NoCONDITION:Extensive significant problemsMEND:NoCONDITION:Extensive significant problemsMEND:NoCONDITION:Extensive significant problemsMEND:NoCONDITION:Extensive significant problemsMEND:NoCONDITION:Extensive significant problems <t< td=""><td>OWNER TYPE:</td><td>Private</td><td>CONTACT:</td><td>Tammy Whitaker 01904 601880</td></t<>	OWNER TYPE:	Private	CONTACT:	Tammy Whitaker 01904 601880
CONDITION:Extensive significant problemsTREND:DeckningRINCURAL VULNERABILITY:Arable ploughingNEW ENTRY:NoOWNER TYPE:PrivateCONTACT:Tammy Whitaker 01904 601880STE NAME:Est Hesterton Brow barrow group: a bow barrowJOUr east of MarcyVold Farm, HestertonDESIGNATION:Scheduled MonumentUST ENTRY NUMBER[011579CONDITION:Extensive significant problemsTREND:DecliningCONDITION:Arable ploughingNEW ENTRY:NoOWNER TYPE:PrivateContractrs:Tammy Whitaker 01904 601880STE NAME:Extensive significant problemsNEW ENTRY:NoOWNER TYPE:PrivateContractrs:Immy Whitaker 01904 601880OWNER TYPE:PrivateScheduled MonumentUST ENTRY NUMBER[011585CONDITION:Extensive significant problemsNENVENTRY:NoOWNER TYPE:PrivateNew ENTRY:NoOWNER TYPE:PrivateOwnIACTSISTENTRY NUMBER[011585CONDITION:Extensive significant problemsNEW ENTRY:NoOWNER TYPE:PrivateOwnIACTSISTENTRY NUMBER[01169CONDITION:Extensive significant problemsNEW ENTRY:NoOWNER TYPE:PrivateOwnIACTSISTENTRY NUMBER[01169CONDITION:Extensive significant problemsNEW ENTRY:NoCONDITION:Extensive significant problemsNENVENTRY:NoCONDITION:Scheduled Monument <td< td=""><td>SITE NAME:</td><td>East Heslerton Brow barrow group: a bowl b</td><td>arrow 1,100m east of M</td><td>anor Wold Farm, Heslerton</td></td<>	SITE NAME:	East Heslerton Brow barrow group: a bowl b	arrow 1,100m east of M	anor Wold Farm, Heslerton
RRINCIPAL VULNERABILITY: Arable ploughing NEW ENTRY: No OWNER TYPE: Private CONTACT: Tammy Whitaker 01904 601880 SITE NAME: East Heslerton Brow barrow group: a bowl barrow J.300m east of Maror Wold Farm, Heslerton Designation: Scheduled Monument UIST ENTRY NUMBER: 1011579 DESIGNATION: Extensive significant problems TREND: Declining RRINCIPAL VULNERABULTY: Arable ploughing NEW ENTRY: No OWNER TYPE: Private CONTACT: Tammy Whitaker 01904 601880 STEE NAME: Heslerton Brow barrow group: a bowl barrow 230m north east of Warr, Heslerton Designation: DESIGNATION: Scheduled Monument LIST ENTRY NUMBER: 1011585 CONDITION: Extensive significant problems TREND: Declining RRINCIPAL VULNERABILITY: Arable ploughing New ENTRY: No OWNER TYPE: Private CONTACT: Tammy Whitaker 01904 601880 OWNER TYPE: Private CONTACT: Tammy Whitaker 01904 601880 STEE NAME: New Bield round barrow and ringwork, Heslerton Declining	DESIGNATION:	Scheduled Monument	LIST ENTRY NUMBER:	1011578
OWNER TYPEPrivateCONTACT:Tammy Whitaker 01904 601880STE NAMEEast Heslerton Brow barrow group: a bowl barrow 1.000 meat of Marrow HeslertonUST ENTRY NUMBER:1011579DESIGNATION:Scheduled MonumentLST ENTRY NUMBER:1011579CONDITION:Extensive significant problemsTREND:DecliningPRINCIPAL VULNERABILITY:Arable ploughingNEW ENTRY:NoOWNER TYPE:PrivateCONTACT:Tammy Whitaker 01904 601880STE NAMEHeslerton Brow barrow group: a bowl barrow 230North east of VEITRY:NoDESIGNATION:Scheduled MonumentLST ENTRY NUMBER:1011585CONDITION:Extensive significant problemsTREND:DecliningCONTACT:Tammy Whitaker 01904 601880ONNER TYPE:NoOWNER TYPE:PrivateCONTACT:Tammy Whitaker 01904 601880CONDITION:Extensive significant problemsTREND:DecliningCONDITION:Scheduled MonumentLST ENTRY NUMBER:1004105CONDITION:Scheduled MonumentLST ENTRY NUMBER:1004105CONDITION:Scheduled MonumentLST ENTRY NUMBER:1004105CONDITION:Scheduled Monument west of Moor House FATTRY:NoCONDITION:Rando LapoughingNEW ENTRY:NoCONDITION:Scheduled MonumentLST ENTRY NUMBER:1014709CONDITION:Scheduled MonumentLST ENTRY NUMBER:1014709CONDITION:Scheduled MonumentLST ENTRY NUMBER:1014709CONDITION: <td>CONDITION:</td> <td>Extensive significant problems</td> <td>TREND:</td> <td>Declining</td>	CONDITION:	Extensive significant problems	TREND:	Declining
STRE NAME East Hesterton Brow barrow group: a bow barrow JJON east of Marrow IVOId Farm, Hesterton DESIGNATION: Scheduled Monument UST ENTRY NUMBER& [011579 CONDITION: Extensive significant problems TREND: Declining RRINGIPAL VULNERABILITY: Arable ploughing No No OWNER TYPE: Private CONTACT: Tammy Whitaker 01904 601880 DESIGNATION: Scheduled Monument UST ENTRY NUMBER [011585 CONDITION: Arable ploughing New ENTRY: No OWNER TYPE Private CONTACT: Tammy Whitaker 01904 601880 OWNER TYPE New Bield round barrow and ringwork, Heslerton No OWNER TYPE New Bield round barrow and ringwork, Heslerton IDEIning CONDITION: Scheduled Monument UST ENTRY NUMBER IO01105 CONDITION: Scheduled Monument <td>PRINCIPAL VULNERABILITY:</td> <td>Arable ploughing</td> <td>NEW ENTRY?:</td> <td>No</td>	PRINCIPAL VULNERABILITY:	Arable ploughing	NEW ENTRY?:	No
DESIGNATION:Scheduled MonumentLIST ENTRY NUMBER:1011579CONDITION:Extensive significant problemsTREND:DecliningRINCIPAL VULNERABILITY:Arable ploughingNEW ENTRY:NoOWNER TYPE:PrivateCONTACT:Tammy Whitaker 01904 601880STE NAMEHeslerton Brow barrow group: a bowl barrow 20	OWNER TYPE:	Private	CONTACT:	Tammy Whitaker 01904 601880
CONDITION:Extensive significant problemsTREND:DecliningPRINCIPAL VULNERABILITY:Arable ploughingNEW ENTRY:NoOWNER TYPE:PrivateCONTACT:Tammy Whitaker 01904 601880SITE NAME:Heslerton Brow barrow group: a bowl barrow 230* north east of VUS*Barn, HeslertonDESIGNATION:Scheduled MonumentUST ENTRY NUMBER:1011585CONDITION:Extensive significant problemsTREND:DecliningCONDITION:Arable ploughingNEW ENTRY:NoSITE NAME:New Bield round barrow and ringwork, HeslertonTammy Whitaker 01904 601880SITE NAME:Scheduled MonumentUST ENTRY NUMBER:1004105CONDITION:Scheduled MonumentUST ENTRY NUMBER:1004105CONDITION:Extensive significant problemsTREND:DecliningCONDITION:Extensive significant problemsTREND:DecliningCONDITION:Extensive significant problemsNEW ENTRY:NoOWNER TYPE:Arable ploughingNEW ENTRY:NoOWNER TYPE:PrivateCONTACT:Tammy Whitaker 01904 601880STE NAME:Reund barrow 100m north west of Moor House F	SITE NAME:	East Heslerton Brow barrow group: a bowl b	arrow 1,300m east of M	anor Wold Farm, Heslerton
RRINCIPAL VULNERABILITY: Arable ploughing New ENTRY: No OWNER TYPE: Private CONTACT: Tammy Whitaker 01904 601880 STE NAME Heslerton Brow barrow group: a bowl barrow 230m north east of W-U Barn, Heslerton DESIGNATION: Scheduled Monument LIST ENTRY NUMBER: 1011585 CONDITION: Extensive significant problems TREND: Declining CONTACT: Arable ploughing New ENTRY: No OWNER TYPE: Arable ploughing NEW ENTRY: No OWNER TYPE: Private CONTACT: Tammy Whitaker 01904 601880 OWNER TYPE: New Bield round barrow and ringwork, Heslerton Tammy Whitaker 01904 601880 STE NAME New Bield round barrow and ringwork, Heslerton Declining DESIGNATION: Scheduled Monument LIST ENTRY NUMBER: 1004105 CONDITION: Extensive significant problems TREND: Declining CONDITION: Scheduled Monument UST ENTRY NUMBER: No OWNER TYPE: Private Round barrow 100m north west of Moor House Farmer Horingham No	DESIGNATION:	Scheduled Monument	LIST ENTRY NUMBER:	1011579
OWNER TYPE:PrivatePrivateCONTACT:Tammy Whitaker 01904 601880SITE NAME:Heslerton Brow barrow group: a bowl barrow 230	CONDITION:	Extensive significant problems	TREND:	Declining
STRE NAME Heslerton Brow barrow group: a bowl barrow 230 morth east of WEIL Heslerton DESIGNATION: Scheduled Monument LIST ENTRY NUMBER [011585 CONDITION: Extensive significant problems TREND: Declining OWNERTIPE: Arable ploughing NEW ENTRY: No STET NAME: New Bield round barrow and ringwork, Heslerton: Tammy Whitaker 01904 601880 DESIGNATION: Scheduled Monument LIST ENTRY NUMBER: 1004105 CONDITION: Extensive significant problems IST ENTRY NUMBER: 1004105 DESIGNATION: Scheduled Monument LIST ENTRY NUMBER: 1004105 CONDITION: Extensive significant problems New ENTRY: No DESIGNATION: Scheduled Monument LIST ENTRY NUMBER: 1004105 CONDITION: France New Significant problems New ENTRY: No OWNER TYPE: Arable ploughing New ENTRY: No OWNER TYPE: Frivate ConTACT: Tammy Whitaker 01904 601880 Stifte NAME: Scheduled Monument LIST ENTRY NUMBER: 1014709 Stifte NAME: Scheduled Monument LIST ENTRY NUMBER:	PRINCIPAL VULNERABILITY:	Arable ploughing	NEW ENTRY?:	No
DESIGNATION:Scheduled MonumentLIST ENTRY NUMBER:1011585CONDITION:Extensive significant problemsTREND:DecliningPRINCIPAL VULNERABILITY:Arable ploughingNEW ENTRY:NoOWNER TYPE:PrivateCONTACT:Tammy Whitaker 01904 601880STRE NAME:New Bield round barrow and ringwork, HeslertonScheduled MonumentLIST ENTRY NUMBER:1004105DESIGNATION:Scheduled MonumentLIST ENTRY NUMBER:1004105DecliningCONDITION:Extensive significant problemsTREND:DecliningOWNER TYPE:Arable ploughingNEW ENTRY:NoOWNERTYPE:PrivateCONTACT:Tammy Whitaker 01904 601880STRE NAME:Round barrow 100m north west of Moor House FarmerTommy Whitaker 01904 601880STRE NAME:Scheduled MonumentLIST ENTRY NUMBER:1014709DESIGNATION:Scheduled MonumentLIST ENTRY NUMBER:1014709STRE NAME:Round barrow 100m north west of Moor House Farmer1014709DESIGNATION:Scheduled MonumentLIST ENTRY NUMBER:1014709CONDITION:Generally unsatisfactory with major localised problemsTREND:DecliningCONDITION:Arable clippingNEW ENTRY:No	OWNER TYPE:	Private	CONTACT:	Tammy Whitaker 01904 601880
CONDITION:Extensive significant problemsTREND:DecliningPRINCIPAL VULNERABILITY:Arable ploughingNeW ENTRY?:NoOWNER TYPE:PrivateCONTACT:Tammy Whitaker 01904 601880STEE NAME:New Bield round barrow and ringwork, HeslertonStee Name:1004105DESIGNATION:Scheduled MonumentIST ENTRY NUMBER:1004105CONDITION:Extensive significant problemsTREND:DecliningPRINCIPAL VULNERABILITY:Arable ploughingNew ENTRY?:NoOWNER TYPE:PrivateCONTACT:Tammy Whitaker 01904 601880STEE NAME:Round barrow 100m north west of Moor House F	SITE NAME:	Heslerton Brow barrow group: a bowl barrow	w 230m north east of W	old Barn, Heslerton
PRINCIPAL VULNERABILITY: Arable ploughing NEW ENTRY?: No OWNER TYPE: Private CONTACT: Tammy Whitaker 01904 601880 SITE NAME: New Bield round barrow and ringwork, Heslerton IUST ENTRY NUMBER: 1004105 DESIGNATION: Scheduled Monument LIST ENTRY NUMBER: 1004105 CONDITION: Extensive significant problems TREND: Declining OWNER TYPE: Private No No OWNER TYPE: Private CONTACT: Trende Output STE NAME: Round barrow 100m north west of Moor House Far-, Hovingham No STE NAME: Scheduled Monument LIST ENTRY NUMBER: 1014709 STE NAME: Round barrow 100m north west of Moor House Far-, Hovingham IO14709 DESIGNATION: Scheduled Monument LIST ENTRY NUMBER: 1014709 CONDITION: Generally unsatisfactory with major localised problems TREND: Declining	DESIGNATION:	Scheduled Monument	LIST ENTRY NUMBER:	1011585
OWNER TYPE:PrivateCONTACT:Tammy Whitaker 01904 601880SITE NAMENew Bield round barrow and ringwork, HeslertonUST ENTRY NUMBER:1004105DESIGNATION:Scheduled MonumentLIST ENTRY NUMBER:1004105CONDITION:Extensive significant problemsTREND:DecliningCONTACT:Arable ploughingNew ENTRY:NoOWNER TYPE:PrivateCONTACT:Tammy Whitaker 01904 601880SITE NAME:Round barrow 100m north west of Moor House Farm, HovinghamScheduled MonumentUST ENTRY NUMBER:DESIGNATION:Scheduled MonumentUST ENTRY NUMBER:1014709CONDITION:Scheduled MonumentUST ENTRY NUMBER:1014709CONDITION:Scheduled MonumentUST ENTRY NUMBER:1014709CONDITION:Arable clippingNEW ENTRY:No	CONDITION:	Extensive significant problems	TREND:	Declining
STRE NAME: New Bield round barrow and ringwork, Heslerton DESIGNATION: Scheduled Monument IJST ENTRY NUMBER: 1004105 CONDITION: Extensive significant problems TREND: Declining OWNER TYPE: Arable ploughing New ENTRY: No OWNER TYPE: Frivate Round barrow 100m north west of Moor House Farmer Tammy Whitaker 01904 601880 DESIGNATION: Scheduled Monument IJST ENTRY NUMBER: 1014709 DESIGNATION: Scheduled Monument IJST ENTRY NUMBER: 1014709 DESIGNATION: Scheduled Monument IJST ENTRY NUMBER: 1014709 CONDITION: Generally unsatisfactory with major localised problems TREND: Declining RINCIPAL VULNERABILITY: Arable clipping New ENTRY: No	PRINCIPAL VULNERABILITY:	Arable ploughing	NEW ENTRY?:	No
DESIGNATION:Scheduled MonumentLIST ENTRY NUMBER:1004105CONDITION:Extensive significant problemsTREND:DecliningPRINCIPAL VULNERABILITY:Arable ploughingNEW ENTRY?:NoOWNER TYPE:PrivateCONTACT:Tammy Whitaker 01904 601880SITE NAME:Round barrow 100m north west of Moor House Farther1014709DESIGNATION:Scheduled MonumentLIST ENTRY NUMBER:1014709CONDITION:Generally unsatisfactory with major localised problemsTREND:DecliningRNICIPAL VULNERABILITY:Arable clippingNEW ENTRY?:No	OWNER TYPE:	Private	CONTACT:	Tammy Whitaker 01904 601880
CONDITION:Extensive significant problemsTREND:DecliningPRINCIPAL VULNERABILITY:Arable ploughingNEW ENTRY?:NoDWNER TYPE:PrivateCONTACT:Tammy Whitaker 01904 601880STEE NAME:Round barrow 100m north west of Moor House FFFForsignation:1014709Designation:Scheduled MonumentIIST ENTRY NUMBER:1014709Condition:Generally unsatisfactory with major localised problemsTREND:DecliningRINCIPAL VULNERABILITY:Arable clippingNEW ENTRY?:No	SITE NAME:	New Bield round barrow and ringwork, Hesle	erton	
PRINCIPAL VULNERABILITY: Arable ploughing NEW ENTRY?: No OWNER TYPE: Private CONTACT: Tammy Whitaker 01904 601880 SITE NAME: Round barrow 100m north west of Moor House Farm, Hovingham Scheduled Monument LIST ENTRY NUMBER: 1014709 CONDITION: Generally unsatisfactory with major localised problems TREND: Declining PRINCIPAL VULNERABILITY: Arable clipping NEW ENTRY?: No	DESIGNATION:	Scheduled Monument	LIST ENTRY NUMBER:	1004105
OWNER TYPE:PrivateCONTACT:Tammy Whitaker 01904 601880SITE NAME:Round barrow 100m north west of Moor House Farm, HovinghamDESIGNATION:Scheduled MonumentLIST ENTRY NUMBER:CONDITION:Generally unsatisfactory with major localised problemsTREND:DecliningPRINCIPAL VULNERABILITY:Arable clippingNEW ENTRY?:No	CONDITION:	Extensive significant problems	TREND:	Declining
STEE NAME: Round barrow 100m north west of Moor House Function DESIGNATION: Scheduled Monument LIST ENTRY NUMBER: 1014709 CONDITION: Generally unsatisfactory with major localised problems TREND: Declining PRINCIPAL VULNERABILITY: Arable clipping NEW ENTRY?: No	PRINCIPAL VULNERABILITY:	Arable ploughing	NEW ENTRY?:	No
DESIGNATION: Scheduled Monument LIST ENTRY NUMBER: 1014709 CONDITION: Generally unsatisfactory with major localised problems TREND: Declining PRINCIPAL VULNERABILITY: Arable clipping NEW ENTRY?: No	OWNER TYPE:	Private	CONTACT:	Tammy Whitaker 01904 601880
CONDITION:Generally unsatisfactory with major localised problemsTREND:DecliningPRINCIPAL VULNERABILITY:Arable clippingNEW ENTRY?:No	SITE NAME:	Round barrow 100m north west of Moor Ho	use Farm, Hovingham	
problems New ENTRY?: No	DESIGNATION:	Scheduled Monument	LIST ENTRY NUMBER:	1014709
PRINCIPAL VULNERABILITY: Arable clipping NEW ENTRY?: No	CONDITION:		TREND:	Declining
OWNER TYPE: Private CONTACT: Tammy Whitaker 01904 601880	PRINCIPAL VULNERABILITY:	Arable clipping	NEW ENTRY?:	No
	OWNER TYPE:	Private	CONTACT:	Tammy Whitaker 01904 601880

PRIORITY CATEGORIES

Immediate risk of further rapid deterioration or loss of fabric; no А

B Immediate risk of further rapid deterioration or loss of fabric; solution agreed.
 C Slow decay; no solution agreed.

 D Slow decay; solution agreed but F not yet implemented.
 E Under repair or in fair to good repair, but no user lidentified; or under threat of vacancy with no obvious new user (applicable only to buildings capable of beneficial use) use).

Repair scheme in progress and (where applicable) end use or user identified; functionally redundant buildings with new use agreed but not yet implemented.

NOTE Last year's priority category is shown in brackets, otherwise 'New entry' is noted.

- CA Conservation Area LB Listed Building LPA Local Planning Authon NP National Park RPG Registered Park and 0 SM Scheduled Monumen UA Unitary Authority WHS World Heritage Site Conservation Area Listed Building Local Planning Authority National Park Registered Park and Garden Scheduled Monument

SITE NAME:	Round barrow 250m west of Calf Close Wood, He	ovingham	
DESIGNATION:	Scheduled Monument	LIST ENTRY NUMBER:	1013552
CONDITION:	Generally satisfactory but with significant localised problems	TREND:	Declining
PRINCIPAL VULNERABILITY:	Forestry	NEW ENTRY?:	No
OWNER TYPE:	Private	CONTACT:	Tammy Whitaker 01904 601880
SITE NAME:	Round barrow 350m south west of Moor House F	arm, Hovingham	
DESIGNATION:	Scheduled Monument	LIST ENTRY NUMBER:	1013545
CONDITION:	Extensive significant problems	TREND:	Declining
PRINCIPAL VULNERABILITY:	Arable ploughing	NEW ENTRY?:	No
OWNER TYPE:	Private	CONTACT:	Tammy Whitaker 01904 601880
SITE NAME:	Round barrow 400m ESE of Theaker Waster's Spr	ing, Hovingham	
DESIGNATION:	Scheduled Monument	LIST ENTRY NUMBER:	1013553
CONDITION:	Generally satisfactory but with significant localised problems	TREND:	Declining
PRINCIPAL VULNERABILITY:	Forestry	NEW ENTRY?:	No
OWNER TYPE:	Private	CONTACT:	Tammy Whitaker 01904 601880
SITE NAME:	Round barrow 500m NNW of Moor House Farm,	Hovingham	
DESIGNATION:	Scheduled Monument	LIST ENTRY NUMBER:	1013547
CONDITION:	Generally satisfactory but with significant localised problems	TREND:	Declining
PRINCIPAL VULNERABILITY:	Forestry	NEW ENTRY ?:	No
OWNER TYPE:	Private	CONTACT:	Tammy Whitaker 01904 601880
SITE NAME:	Round barrow 700m north of Moor House Farm,	Hovingham	
DESIGNATION:	Scheduled Monument	LIST ENTRY NUMBER:	1013546
CONDITION:	Generally satisfactory but with significant localised problems	TREND:	Declining
PRINCIPAL VULNERABILITY:	Forestry	NEW ENTRY?:	No
OWNER TYPE:	Private	CONTACT:	Tammy Whitaker 01904 601880
SITE NAME:	Medieval moated site 150m south east of Low Hut	ton Post Office, Hu	ittons Ambo
DESIGNATION:	Scheduled Monument	LIST ENTRY NUMBER:	1014384
CONDITION:	Generally satisfactory but with minor localised problems	TREND:	Improving
PRINCIPAL VULNERABILITY:	Stock erosion - moderate	NEW ENTRY?:	No
OWNER TYPE:	Private	CONTACT:	Tammy Whitaker 01904 601880
site name:	Two round barrows 1/2 mile (800m) north east of	Duggleby High Bar	n, Kirby Grindalythe
DESIGNATION:	Scheduled Monument	LIST ENTRY NUMBER:	1004165
CONDITION:	Extensive significant problems	TREND:	Declining
PRINCIPAL VULNERABILITY:	Arable ploughing	NEW ENTRY?:	No
OWNER TYPE:	Private	CONTACT:	Tammy Whitaker 01904 601880

PRIORITY CATEGORIES

Immediate risk of further rapid deterioration or loss of fabric; no А

- B Immediate risk of further rapid deterioration or loss of fabric; solution agreed.
 C Slow decay; no solution agreed.

 D Slow decay; solution agreed but F not yet implemented.
 E Under repair or in fair to good repair, but no user lidentified; or under threat of vacancy with no obvious new user (applicable only to buildings capable of beneficial use) use).

Repair scheme in progress and (where applicable) end use or user identified; functionally redundant buildings with new use agreed but not yet implemented.

NOTE Last year's priority category is shown in brackets, otherwise 'New entry' is noted.

- CA Conservation Area LB Listed Building LPA Local Planning Authon NP National Park RPG Registered Park and 0 SM Scheduled Monumen UA Unitary Authority WHS World Heritage Site Conservation Area Listed Building Local Planning Authority National Park Registered Park and Garden Scheduled Monument

SITE NAME:	Moated site known as Vivers Hill Castle, 300m nor	th east of the paris	h church, Kirkbymoorside		
DESIGNATION:	Scheduled Monument	LIST ENTRY NUMBER:	1015811		
CONDITION:	Generally satisfactory but with significant localised problems	TREND:	Declining		
PRINCIPAL VULNERABILITY:	Stock erosion - moderate	NEW ENTRY?:	No		
OWNER TYPE:	Private	CONTACT:	Tammy Whitaker 01904 601880		
SITE NAME:	Starfits round barrow, 450m north east of Starfits House, Kirkbymoorside				
DESIGNATION:	Scheduled Monument	LIST ENTRY NUMBER:	1015810		
CONDITION:	Extensive significant problems	TREND:	Declining		
PRINCIPAL VULNERABILITY:	Arable ploughing	NEW ENTRY?:	No		
OWNER TYPE:	Private	CONTACT:	Tammy Whitaker 01904 601880		
SITE NAME:	Roman villa, Langton				
DESIGNATION:	Scheduled Monument	LIST ENTRY NUMBER:	1004884		
CONDITION:	Extensive significant problems	TREND:	Declining		
PRINCIPAL VULNERABILITY:	Arable ploughing	NEW ENTRY?:	No		
OWNER TYPE:	Private	CONTACT:	Tammy Whitaker 01904 601880		
SITE NAME:	Esh's round barrow: a long barrow and later bowl barrow 400m north of Cross Thorns Barn, Lutto				
DESIGNATION:	Scheduled Monument	LIST ENTRY NUMBER:	1011576		
CONDITION:	Extensive significant problems	TREND:	Declining		
PRINCIPAL VULNERABILITY:	Arable ploughing	NEW ENTRY?:	No		
OWNER TYPE:	Private	CONTACT:	Tammy Whitaker 01904 601880		
SITE NAME:	Long barrow 650m south east of Cross Thorns Bar	n, Luttons			
DESIGNATION:	Scheduled Monument	LIST ENTRY NUMBER:	1011575		
CONDITION:	Extensive significant problems	TREND:	Declining		
PRINCIPAL VULNERABILITY:	Arable ploughing	NEW ENTRY?:	No		
OWNER TYPE:	Private	CONTACT:	Tammy Whitaker 01904 601880		
SITE NAME:	Round barrow 1/4 mile (400m) north west of Broc	m House, Luttons			
DESIGNATION:	Scheduled Monument	LIST ENTRY NUMBER:	1004114		
CONDITION:	Extensive significant problems	TREND:	Declining		
PRINCIPAL VULNERABILITY:	Arable ploughing	NEW ENTRY?:	No		
OWNER TYPE:	Private	CONTACT:	Tammy Whitaker 01904 601880		
SITE NAME:	Three bowl barrows 200m west of Belle Vue Farm	, Luttons			
DESIGNATION:	Scheduled Monument	LIST ENTRY NUMBER:	1011514		
CONDITION:	Extensive significant problems	TREND:	Declining		
PRINCIPAL VULNERABILITY:	Arable ploughing	NEW ENTRY?:	No		
OWNER TYPE:	Private	CONTACT:	Tammy Whitaker 01904 601880		
SITE NAME:	Middleton Heights round barrow, Middleton				
DESIGNATION:	Scheduled Monument	LIST ENTRY NUMBER:	1003258		
CONDITION:	Extensive significant problems	TREND:	Declining		
PRINCIPAL VULNERABILITY:	Arable ploughing	NEW ENTRY?:	No		
OWNER TYPE:	Private	CONTACT:	Tammy Whitaker 01904 601880		
			,		

PRIORITY CATEGORIES

Immediate risk of further rapid deterioration or loss of fabric; no А

B Immediate risk of further rapid deterioration or loss of fabric; solution agreed.
 C Slow decay; no solution agreed.

D Slow decay; solution agreed but F not yet implemented.
 E Under repair or in fair to good repair, but no user lidentified; or under threat of vacancy with no obvious new user (applicable only to buildings capable of beneficial use)

use).

Repair scheme in progress and (where applicable) end use or user identified; functionally redundant buildings with new use agreed but not yet implemented.

NOTE Last year's priority category is shown in brackets, otherwise 'New entry' is noted.

- CA Conservation Area LB Listed Building LPA Local Planning Authon NP National Park RPG Registered Park and 0 SM Scheduled Monumen UA Unitary Authority WHS World Heritage Site
- Conservation Area Listed Building Local Planning Authority National Park Registered Park and Garden Scheduled Monument

SITE NAME:	Black Howe round barrow, Newton				
DESIGNATION:	Scheduled Monument	LIST ENTRY NUMBER:	1019777		
CONDITION:	Generally satisfactory but with significant localised problems	TREND:	Declining		
PRINCIPAL VULNERABILITY:	Plant growth	NEW ENTRY?:	No		
OWNER TYPE:	Private	CONTACT:	Tammy Whitaker 01904 601880		
SITE NAME:	Beacon Hill ringwork siege castle and Royal Observer Corps post, Pickering				
DESIGNATION:	Scheduled Monument, CA	LIST ENTRY NUMBER:	1019091		
CONDITION:	Generally unsatisfactory with major localised problems	TREND:	Declining		
PRINCIPAL VULNERABILITY:	Vandalism	NEW ENTRY?:	No		
OWNER TYPE:	Other	CONTACT:	Tammy Whitaker 01904 601880		
ITE NAME:	Round barrow 140m west of Haugh Rigg, Pickering	5			
DESIGNATION:	Scheduled Monument	LIST ENTRY NUMBER:	1020230		
CONDITION:	Extensive significant problems	TREND:	Declining		
PRINCIPAL VULNERABILITY:	Arable ploughing	NEW ENTRY?:	No		
OWNER TYPE:	Private	CONTACT:	Tammy Whitaker 01904 601880		
SITE NAME:	Round barrow 280m south west of Haugh Rigg, Pic	ckering			
DESIGNATION:	Scheduled Monument	LIST ENTRY NUMBER:	1019781		
CONDITION:	Extensive significant problems	TREND:	Declining		
PRINCIPAL VULNERABILITY:	Arable ploughing	NEW ENTRY?:	No		
OWNER TYPE:	Private	CONTACT:	Tammy Whitaker 01904 601880		
SITE NAME:	Round barrow 400m north east of Haugh Rigg, Pickering				
DESIGNATION:	Scheduled Monument	LIST ENTRY NUMBER:	1019778		
CONDITION:	Extensive significant problems	TREND:	Declining		
PRINCIPAL VULNERABILITY:	Arable ploughing	NEW ENTRY?:	No		
OWNER TYPE:	Private	CONTACT:	Tammy Whitaker 01904 601880		
SITE NAME:	Round barrow 570m south of Saintoft Grange, Picl	kering			
DESIGNATION:	Scheduled Monument	LIST ENTRY NUMBER:	1020115		
CONDITION:	Extensive significant problems	TREND:	Declining		
PRINCIPAL VULNERABILITY:	Arable ploughing	NEW ENTRY?:	No		
OWNER TYPE:	Private	CONTACT:	Tammy Whitaker 01904 601880		
SITE NAME:	Round barrow 600m SSW of Saintoft Grange, Pick	ering			
DESIGNATION:	Scheduled Monument	LIST ENTRY NUMBER:	1020114		
CONDITION:	Extensive significant problems	TREND:	Declining		
PRINCIPAL VULNERABILITY:	Arable ploughing	NEW ENTRY?:	No		
OWNER TYPE:	Private	CONTACT:	Tammy Whitaker 01904 601880		
site name:	Iron Age barrow cemetery, East Field, Rillington				
DESIGNATION:	Scheduled Monument	LIST ENTRY NUMBER:	1004072		
CONDITION:	Extensive significant problems	TREND:	Declining		
PRINCIPAL VULNERABILITY:	Arable ploughing	NEW ENTRY?:	No		
OWNER TYPE:	Private	CONTACT:	Tammy Whitaker 01904 601880		

PRIORITY CATEGORIES

Immediate risk of further rapid deterioration or loss of fabric; no А

B Immediate risk of further rapid deterioration or loss of fabric; solution agreed.
 C Slow decay; no solution agreed.

 D Slow decay; solution agreed but F not yet implemented.
 E Under repair or in fair to good repair, but no user lidentified; or under threat of vacancy with no obvious new user (applicable only to buildings capable of beneficial use) use).

Repair scheme in progress and (where applicable) end use or user identified; functionally redundant buildings with new use agreed but not yet implemented.

NOTE Last year's priority category is shown in brackets, otherwise 'New entry' is noted.

- CA Conservation Area LB Listed Building LPA Local Planning Authon NP National Park RPG Registered Park and 0 SM Scheduled Monumen UA Unitary Authority WHS World Heritage Site Conservation Area Listed Building Local Planning Authority National Park Registered Park and Garden Scheduled Monument

SITE NAME:	Moated site and ridge and furrow cultivation 230m	south east of Man	or Farm, Scackleton	
DESIGNATION:	Scheduled Monument	LIST ENTRY NUMBER:	1015491	
CONDITION:	Generally satisfactory but with significant localised problems	TREND:	Unknown	
PRINCIPAL VULNERABILITY:	Stock erosion - moderate	NEW ENTRY ?:	No	
OWNER TYPE:	Private	CONTACT:	Tammy Whitaker 01904 601880	
SITE NAME:	Round barrow on Knapton Brow, Scampston			
DESIGNATION:	Scheduled Monument	LIST ENTRY NUMBER:	1004109	
CONDITION:	Extensive significant problems	TREND:	Declining	
PRINCIPAL VULNERABILITY:	Arable ploughing	NEW ENTRY?:	No	
OWNER TYPE:	Private	CONTACT:	Tammy Whitaker 01904 601880	
DITE NAME:	Part of Leppington medieval village, a moated site and site of the former parish church of St Helen, Scrayingham			
DESIGNATION:	Scheduled Monument	LIST ENTRY NUMBER:	1011515	
CONDITION:	Generally satisfactory but with significant localised problems	TREND:	Unknown	
PRINCIPAL VULNERABILITY:	Vehicle damage/erosion - moderate NEW ENTRY?:		No	
OWNER TYPE:	Private CONTACT:		Tammy Whitaker 01904 60188	
SITE NAME:	Round barrow 1/2 mile (800m) NNE of Settrington	n House, Settringto	n	
DESIGNATION:	Scheduled Monument	LIST ENTRY NUMBER: 1004159		
CONDITION:	Extensive significant problems	TREND:	Declining	
PRINCIPAL VULNERABILITY:	Arable ploughing	NEW ENTRY?:	No	
OWNER TYPE:	Private	CONTACT:	Tammy Whitaker 01904 601880	
SITE NAME:	Round barrow 1/4 mile (400m) south west of Many Thorns Farm, Settrington			
DESIGNATION:	Scheduled Monument	LIST ENTRY NUMBER:	1004160	
CONDITION:	Extensive significant problems	TREND:	Declining	
PRINCIPAL VULNERABILITY:	Arable ploughing	NEW ENTRY?:	No	
OWNER TYPE:	Private	CONTACT:	Tammy Whitaker 01904 601880	
SITE NAME:	Round barrow north east of Lawson's Wold Barn,	Sherburn		
DESIGNATION:	Scheduled Monument	LIST ENTRY NUMBER:	1003140	
CONDITION:	Extensive significant problems	TREND:	Declining	
PRINCIPAL VULNERABILITY:	Arable ploughing	NEW ENTRY?:	No	
OWNER TYPE:	Private	CONTACT:	Tammy Whitaker 01904 601880	
SITE NAME:	Three round barrows south of Prodham's Wold Fa	arm, Sherburn		
DESIGNATION:	Scheduled Monument	LIST ENTRY NUMBER:	1004089	
CONDITION:	Extensive significant problems	TREND:	Declining	
PRINCIPAL VULNERABILITY:	Arable ploughing	NEW ENTRY?:	No	
OWNER TYPE:	Private	CONTACT:	Tammy Whitaker 01904 601880	

PRIORITY CATEGORIES

Immediate risk of further rapid deterioration or loss of fabric; no А

- B Immediate risk of further rapid deterioration or loss of fabric; solution agreed.
 C Slow decay; no solution agreed.

 D Slow decay; solution agreed but F not yet implemented.
 E Under repair or in fair to good repair, but no user lidentified; or under threat of vacancy with no obvious new user (applicable only to buildings capable of beneficial use) use).

Repair scheme in progress and (where applicable) end use or user identified; functionally redundant buildings with new use agreed but not yet implemented.

NOTE Last year's priority category is shown in brackets, otherwise 'New entry' is noted.

- CA Conservation Area LB Listed Building LPA Local Planning Authon NP National Park RPG Registered Park and 0 SM Scheduled Monumen UA Unitary Authority WHS World Heritage Site

 - Conservation Area Listed Building Local Planning Authority National Park Registered Park and Garden Scheduled Monument

	Moor Farm, Thixendale		
DESIGNATION:	Scheduled Monument	LIST ENTRY NUMBER:	1007483
CONDITION:	Extensive significant problems	TREND:	Declining
PRINCIPAL VULNERABILITY:	Arable ploughing	NEW ENTRY?:	No
OWNER TYPE:	Private	CONTACT:	Tammy Whitaker 01904 601880
ITE NAME:	Aldro earthworks: a bowl barrow on Birdsall W	old, 500m north west	of Brown Moor Farm, Thixendale
DESIGNATION:	Scheduled Monument	LIST ENTRY NUMBER:	1007484
CONDITION:	Extensive significant problems	TREND:	Declining
PRINCIPAL VULNERABILITY:	Arable ploughing	NEW ENTRY?:	No
OWNER TYPE:	Private	CONTACT:	Tammy Whitaker 01904 601880
ITE NAME:	Aldro earthworks: a bowl barrow on Hanging G Thixendale	rimston Wold 400m i	north west of Stone Sleights Farm,
DESIGNATION:	Scheduled Monument	LIST ENTRY NUMBER:	1007496
CONDITION:	Extensive significant problems	TREND:	Declining
PRINCIPAL VULNERABILITY:	Arable ploughing	NEW ENTRY ?:	No
OWNER TYPE:	Private	CONTACT:	Tammy Whitaker 01904 601880
SITE NAME:	Aldro earthworks: a cross-dyke on Birdsall Wol	d, 200m west of Brow	vn Moor Farm, Thixendale
DESIGNATION:	Scheduled Monument	LIST ENTRY NUMBER:	1007485
CONDITION:	Generally unsatisfactory with major localised problems	TREND:	Declining
RINCIPAL VULNERABILITY:	Scrub/tree growth	NEW ENTRY?:	No
OWNER TYPE:	Private	CONTACT:	Tammy Whitaker 01904 601880
ITE NAME:	Barrow near Middle Plantation, Thixendale		
DESIGNATION:	Scheduled Monument	LIST ENTRY NUMBER:	1004171
CONDITION:	Extensive significant problems	TREND:	Declining
PRINCIPAL VULNERABILITY:	Arable ploughing	NEW ENTRY?:	No
OWNER TYPE:	Private	CONTACT:	Tammy Whitaker 01904 601880
ITE NAME:	Barrow west of Bradeham Farm, Thixendale		
DESIGNATION:	Scheduled Monument	LIST ENTRY NUMBER:	1004170
CONDITION:	Extensive significant problems	TREND:	Declining
RINCIPAL VULNERABILITY:	Arable ploughing	NEW ENTRY?:	No
DWNER TYPE:	Private	CONTACT:	Tammy Whitaker 01904 601880
ITE NAME:	Hanging Grimston barrow group: a bowl barrow	v 300m east of Stone S	Sleights Farm, Thixendale
DESIGNATION:	Scheduled Monument	LIST ENTRY NUMBER:	1007906
CONDITION:	Extensive significant problems	TREND:	Declining
PRINCIPAL VULNERABILITY:	Arable ploughing	NEW ENTRY?:	No
OWNER TYPE:	Private	CONTACT:	Tammy Whitaker 01904 601880
ITE NAME:	Hanging Grimston barrow group: a bowl barrow	v 450m north east of V	Wold Farm, Thixendale
DESIGNATION:	Scheduled Monument	LIST ENTRY NUMBER:	1007982
CONDITION:	Extensive significant problems	TREND:	Declining
RINCIPAL VULNERABILITY:	Arable ploughing	NEW ENTRY ?:	No
	Private	CONTACT:	Tammy Whitaker 01904 601880

A Immediate risk of further rapid deterioration or loss of fabric; no solution agreed.
 B Immediate risk of further rapid deterioration or loss of fabric; solution agreed but not yet implemented.
 C Slow decay; no solution agreed.

D Slow decay; solution agreed but not yet implemented.
 E Under repair or in fair to good repair, but no user identified; or under threat of vacancy with no obvious new user (applicable only to buildings capable of beneficial use)

use).

Kepair scheme in progress and (where applicable) end use or user identified; functionally redundant buildings with new use agreed but not yet implemented.

Last year's priority category is shown in brackets, otherwise 'New entry' is noted.

- LB Listed Building LPA Local Planning Authol NP National Park RPG Registered Park and 0 SM Scheduled Monumen UA Unitary Authority WHS World Heritage Site Listed Building Local Planning Authority National Park Registered Park and Garden Scheduled Monument

SITE NAME:	Hanging Grimston barrow group: a bowl b	barrow 650m south west of	Thixendale Grange, Thixendale		
DESIGNATION:	Scheduled Monument	LIST ENTRY NUMBER:	1008481		
CONDITION:	Extensive significant problems	TREND:	Declining		
PRINCIPAL VULNERABILITY:	Arable ploughing	NEW ENTRY?:	No		
OWNER TYPE:	Private	CONTACT:	Tammy Whitaker 01904 601880		
SITE NAME:	Hanging Grimston barrow group: a long barrow 400m east of Wold Farm, incorporating part of a preh linear boundary, Thixendale				
DESIGNATION:	Scheduled Monument	LIST ENTRY NUMBER:	1007922		
CONDITION:	Extensive significant problems	TREND:	Declining		
PRINCIPAL VULNERABILITY:	Arable ploughing	NEW ENTRY?:	No		
OWNER TYPE:	Private	CONTACT:	Tammy Whitaker 01904 601880		
SITE NAME:	Hanging Grimston barrow group: four bowl barrows and part of a cross dyke 600m SSW of Thixendale Grange, Thixendale				
DESIGNATION:	Scheduled Monument	LIST ENTRY NUMBER:	1008484		
CONDITION:	Extensive significant problems	TREND:	Declining		
PRINCIPAL VULNERABILITY:	Arable ploughing	NEW ENTRY?:	No		
OWNER TYPE:	Private	CONTACT:	Tammy Whitaker 01904 601880		
SITE NAME:	Hanging Grimston barrow group: four boy	Hanging Grimston barrow group: four bowl barrows on Uncleby Stoop, Thixendale			
DESIGNATION:	Scheduled Monument	LIST ENTRY NUMBER:	1008474		
CONDITION:	Extensive significant problems	TREND:	Declining		
RINCIPAL VULNERABILITY:	Arable ploughing	NEW ENTRY?:	No		
OWNER TYPE:	Private	CONTACT:	Tammy Whitaker 01904 601880		
SITE NAME:	Hanging Grimston barrow group: three bowl barrows 350m north east of Wold Farm, Thixendale				
DESIGNATION:	Scheduled Monument	LIST ENTRY NUMBER:	1007977		
CONDITION:	Extensive significant problems	TREND:	Declining		
PRINCIPAL VULNERABILITY:	Arable ploughing	NEW ENTRY?:	No		
OWNER TYPE:	Private	CONTACT:	Tammy Whitaker 01904 601880		
DITE NAME:	Hanging Grimston barrow group: three bo	owl barrows 600m south we	st of Thixendale Grange, Thixendale		
	Hanging Grimston barrow group: three bo Scheduled Monument	owl barrows 600m south we	st of Thixendale Grange, Thixendale 1008483		
DESIGNATION:					
designation: Condition:	Scheduled Monument	LIST ENTRY NUMBER:	1008483		
DESIGNATION: CONDITION: PRINCIPAL VULNERABILITY:	Scheduled Monument Extensive significant problems	LIST ENTRY NUMBER: TREND:	1008483 Declining		
DESIGNATION: CONDITION: RINCIPAL VULNERABILITY: DWNER TYPE:	Scheduled Monument Extensive significant problems Arable ploughing	LIST ENTRY NUMBER: TREND: NEW ENTRY?: CONTACT:	1008483 Declining No		
DESIGNATION: CONDITION: PRINCIPAL VULNERABILITY: DWNER TYPE:	Scheduled Monument Extensive significant problems Arable ploughing Private	LIST ENTRY NUMBER: TREND: NEW ENTRY?: CONTACT:	1008483 Declining No		
DESIGNATION: CONDITION: PRINCIPAL VULNERABILITY: DWNER TYPE: SITE NAME: DESIGNATION:	Scheduled Monument Extensive significant problems Arable ploughing Private Round barrow north of manor house, Thi	LIST ENTRY NUMBER: TREND: NEW ENTRY?: CONTACT:	1008483 Declining No Tammy Whitaker 01904 601880		
SITE NAME: DESIGNATION: CONDITION: PRINCIPAL VULNERABILITY: DWNER TYPE: SITE NAME: DESIGNATION: CONDITION: CONDITION:	Scheduled Monument Extensive significant problems Arable ploughing Private Round barrow north of manor house, Thi Scheduled Monument	LIST ENTRY NUMBER: TREND: NEW ENTRY?: CONTACT: ixendale LIST ENTRY NUMBER:	1008483 Declining No Tammy Whitaker 01904 601880 1004128		
DESIGNATION: CONDITION: RINCIPAL VULNERABILITY: DWNER TYPE: DITE NAME: DESIGNATION: CONDITION: RINCIPAL VULNERABILITY:	Scheduled Monument Extensive significant problems Arable ploughing Private Round barrow north of manor house, This Scheduled Monument Extensive significant problems	LIST ENTRY NUMBER: TREND: NEW ENTRY?: CONTACT: ixendale LIST ENTRY NUMBER: TREND:	1008483 Declining No Tammy Whitaker 01904 601880 1004128 Declining		
DESIGNATION: CONDITION: PRINCIPAL VULNERABILITY: DWNER TYPE: SITE NAME: DESIGNATION: CONDITION: PRINCIPAL VULNERABILITY: DWNER TYPE:	Scheduled Monument Extensive significant problems Arable ploughing Private Round barrow north of manor house, Thi Scheduled Monument Extensive significant problems Arable ploughing	IIST ENTRY NUMBER: TREND: NEW ENTRY?: CONTACT: CONTACT: IIST ENTRY NUMBER: TREND: NEW ENTRY?: CONTACT:	1008483 Declining No Tammy Whitaker 01904 601880 1004128 Declining No		
DESIGNATION: CONDITION: PRINCIPAL VULNERABILITY: DWNER TYPE: SITE NAME: DESIGNATION: CONDITION:	Scheduled Monument Extensive significant problems Arable ploughing Private Round barrow north of manor house, This Scheduled Monument Extensive significant problems Arable ploughing Private	IIST ENTRY NUMBER: TREND: NEW ENTRY?: CONTACT: CONTACT: IIST ENTRY NUMBER: TREND: NEW ENTRY?: CONTACT:	1008483 Declining No Tammy Whitaker 01904 601880 1004128 Declining No		
DESIGNATION: CONDITION	Scheduled Monument Extensive significant problems Arable ploughing Private Round barrow north of manor house, This Scheduled Monument Extensive significant problems Arable ploughing Private Round barrow south east of Gill's Farm, T	IIST ENTRY NUMBER: TREND: CONTACT: CONTACT: TREND: IIST ENTRY NUMBER: TREND: CONTACT: CONTACT: CONTACT:	1008483 Declining No Tammy Whitaker 01904 601880 1004128 Declining No Tammy Whitaker 01904 601880		
DESIGNATION: CONDITION: PRINCIPAL VULNERABILITY: DWNER TYPE: SITE NAME: DESIGNATION: CONDITION: PRINCIPAL VULNERABILITY: DWNER TYPE: SITE NAME:	Scheduled Monument Extensive significant problems Arable ploughing Private Round barrow north of manor house, This Scheduled Monument Extensive significant problems Arable ploughing Private Round barrow south east of Gill's Farm, T Scheduled Monument	IIST ENTRY NUMBER: TREND: IREW ENTRY: CONTACT: CONTACT: IST ENTRY NUMBER: IST ENTRY NUMBER: IST ENTRY NUMBER: IST ENTRY NUMBER:	1008483 Declining No Tammy Whitaker 01904 601880 1004128 Declining No Tammy Whitaker 01904 601880		

PRIORITY CATEGORIES

Immediate risk of further rapid deterioration or loss of fabric; no А

B Immediate risk of further rapid deterioration or loss of fabric; solution agreed.
 C Slow decay; no solution agreed.

 D Slow decay; solution agreed but F not yet implemented.
 E Under repair or in fair to good repair, but no user lidentified; or under threat of vacancy with no obvious new user (applicable only to buildings capable of beneficial use) use).

Repair scheme in progress and (where applicable) end use or user identified; functionally redundant buildings with new use agreed but not yet implemented.

NOTE Last year's priority category is shown in brackets, otherwise 'New entry' is noted.

- CA Conservation Area LB Listed Building LPA Local Planning Authon NP National Park RPG Registered Park and 0 SM Scheduled Monumen UA Unitary Authority WHS World Heritage Site
 - Conservation Area Listed Building Local Planning Authority National Park Registered Park and Garden Scheduled Monument

SITE NAME:	Round barrows south of Gill's Farm, Thixendale			
DESIGNATION:	Scheduled Monument	LIST ENTRY NUMBER:	1004149	
CONDITION:	Generally satisfactory but with significant localised problems	TREND:	Declining	
PRINCIPAL VULNERABILITY:	Arable ploughing	NEW ENTRY?:	No	
OWNER TYPE:	Private CONTACT:		Tammy Whitaker 01904 601880	
SITE NAME:	Round barrows south west of Riggs Farm, Thixendale			
DESIGNATION:	Scheduled Monument	LIST ENTRY NUMBER:	1004554	
CONDITION:	Extensive significant problems	TREND:	Declining	
PRINCIPAL VULNERABILITY:	Arable ploughing	NEW ENTRY?:	No	
OWNER TYPE:	Private	CONTACT:	Tammy Whitaker 01904 601880	
SITE NAME:	Round barrow east of Weaverthorpe Ling, Weave	rthorpe		
DESIGNATION:	Scheduled Monument	LIST ENTRY NUMBER:	1004098	
CONDITION:	Extensive significant problems	TREND:	Declining	
PRINCIPAL VULNERABILITY:	Arable ploughing	NEW ENTRY?:	No	
OWNER TYPE:	Private	CONTACT:	Tammy Whitaker 01904 601880	
SITE NAME:	Round barrow north west of Mount Spaniel, Weav	rerthorpe		
DESIGNATION:	Scheduled Monument	LIST ENTRY NUMBER:	1003141	
CONDITION:	Extensive significant problems	TREND:	Declining	
PRINCIPAL VULNERABILITY:	Arable ploughing NEW ENTRY?:		No	
OWNER TYPE:	Private CONTACT:		Tammy Whitaker 01904 601880	
SITE NAME:	Section of linear earthwork in Pasture Plantation, Weaverthorpe			
DESIGNATION:	Scheduled Monument	LIST ENTRY NUMBER:	1007864	
CONDITION:	Generally unsatisfactory with major localised problems	TREND:	Declining	
PRINCIPAL VULNERABILITY:	Arable clipping	NEW ENTRY?:	No	
OWNER TYPE:	Private	CONTACT:	Tammy Whitaker 01904 601880	
SITE NAME:	Two round barrows south east of Pasture Farm, V	Veaverthorpe		
DESIGNATION:	Scheduled Monument	LIST ENTRY NUMBER:	1004166	
CONDITION:	Extensive significant problems	TREND:	Declining	
PRINCIPAL VULNERABILITY:	Arable ploughing	NEW ENTRY?:	No	
OWNER TYPE:	Private	CONTACT:	Tammy Whitaker 01904 601880	
SITE NAME:	Round barrows on Wharram Percy Wold, Wharra	ım		
DESIGNATION:	Scheduled Monument	LIST ENTRY NUMBER:	1004127	
CONDITION:	Extensive significant problems	TREND:	Declining	
PRINCIPAL VULNERABILITY:	Arable ploughing	NEW ENTRY?:	No	
OWNER TYPE:	Private	CONTACT:	Tammy Whitaker 01904 601880	
SITE NAME:	Bowl barrow 700m north west of High Fordon Far	m, Willerby		
DESIGNATION:	Scheduled Monument	LIST ENTRY NUMBER:	1007746	
CONDITION:	Extensive significant problems	TREND:	Declining	
PRINCIPAL VULNERABILITY:	Arable ploughing	NEW ENTRY?:	No	
OWNER TYPE:	Private	CONTACT:	Tammy Whitaker 01904 601880	

PRIORITY CATEGORIES

Immediate risk of further rapid deterioration or loss of fabric; no А

B Immediate risk of further rapid deterioration or loss of fabric; solution agreed.
 C Slow decay; no solution agreed.

 D Slow decay; solution agreed but F not yet implemented.
 E Under repair or in fair to good repair, but no user lidentified; or under threat of vacancy with no obvious new user (applicable only to buildings capable of beneficial use) use).

Repair scheme in progress and (where applicable) end use or user identified; functionally redundant buildings with new use agreed but not yet implemented.

NOTE Last year's priority category is shown in brackets, otherwise 'New entry' is noted.

ABBREVIATIONS

CA Conservation Area LB Listed Building LPA Local Planning Authon NP National Park RPG Registered Park and 0 SM Scheduled Monumen UA Unitary Authority WHS World Heritage Site

- Conservation Area Listed Building Local Planning Authority National Park Registered Park and Garden Scheduled Monument

SITE NAME:	Bowl barrow 800m west of High Fordon Farm, V	Villerby			
DESIGNATION:	Scheduled Monument	LIST ENTRY NUMBER:	1007744		
CONDITION:	Extensive significant problems	TREND:	Declining		
PRINCIPAL VULNERABILITY:	Arable ploughing	NEW ENTRY ?:	No		
OWNER TYPE:	Private	CONTACT:	Tammy Whitaker 01904 601880		
SITE NAME:	Bowl barrow 1100m west of High Fordon Farm,	Willerby			
DESIGNATION:	Scheduled Monument	LIST ENTRY NUMBER:	1007745		
CONDITION:	Extensive significant problems	TREND:	Declining		
PRINCIPAL VULNERABILITY:	Arable ploughing	NEW ENTRY?:	No		
OWNER TYPE:	Private	CONTACT:	Tammy Whitaker 01904 601880		
SITE NAME:	Prior Moor round barrow, Willerby				
DESIGNATION:	Scheduled Monument	LIST ENTRY NUMBER:	1004106		
CONDITION:	Extensive significant problems	TREND:	Declining		
PRINCIPAL VULNERABILITY:	Arable ploughing	NEW ENTRY?:	No		
OWNER TYPE:	Private	CONTACT:	Tammy Whitaker 01904 601880		
SITE NAME:	Round barrow south east of Willerby Wold Hou	ise, Willerby			
DESIGNATION:	, Scheduled Monument	LIST ENTRY NUMBER:	1004112		
CONDITION:	Extensive significant problems	TREND:	Declining		
PRINCIPAL VULNERABILITY:	Arable ploughing NEW ENTRY?:		No		
OWNER TYPE:	Private	CONTACT:	Tammy Whitaker 01904 601880		
SITE NAME:	Round barrow west of Willerby Wold House, W	Round barrow west of Willerby Wold House, Willerby			
DESIGNATION:	Scheduled Monument	LIST ENTRY NUMBER:	1004107		
CONDITION:	Extensive significant problems	TREND:	Declining		
PRINCIPAL VULNERABILITY:	Arable ploughing	NEW ENTRY ?:	No		
OWNER TYPE:	Private	CONTACT:	Tammy Whitaker 01904 601880		
SITE NAME:	Two round barrows, Staxton Brow, Willerby				
DESIGNATION:	Scheduled Monument	LIST ENTRY NUMBER:	1004090		
CONDITION:	Extensive significant problems	TREND:	Declining		
PRINCIPAL VULNERABILITY:	Arable ploughing	NEW ENTRY ?:	No		
OWNER TYPE:	Private	CONTACT:	Tammy Whitaker 01904 601880		
SITE NAME:	Wilton Hall moated site 250m south of Manor Fa	arm, Wilton			
DESIGNATION:	Scheduled Monument	LIST ENTRY NUMBER:	1021269		
CONDITION:	Generally satisfactory but with minor localised problems	TREND:	Stable		
PRINCIPAL VULNERABILITY:	Drainage/dewatering	NEW ENTRY?:	No		
OWNER TYPE:	Private	CONTACT:	Tammy Whitaker 01904 601880		
SITE NAME:	Round barrow 1/4 mile (400m) south east of Ne	wton South Wold Fa	rm, Wintringham		
DESIGNATION:	Scheduled Monument	LIST ENTRY NUMBER:	1003136		
CONDITION:	Extensive significant problems	TREND:	Declining		
PRINCIPAL VULNERABILITY:	Arable ploughing	NEW ENTRY?:	No		
OWNER TYPE:	Private	CONTACT:	Tammy Whitaker 01904 601880		
			,		

PRIORITY CATEGORIES

Immediate risk of further rapid deterioration or loss of fabric; no А

B Immediate risk of further rapid deterioration or loss of fabric; solution agreed.
 C Slow decay; no solution agreed.

 D Slow decay; solution agreed but F not yet implemented.
 E Under repair or in fair to good repair, but no user lidentified; or under threat of vacancy with no obvious new user (applicable only to buildings capable of beneficial use) use).

Repair scheme in progress and (where applicable) end use or user identified; functionally redundant buildings with new use agreed but not yet implemented.

NOTE Last year's priority category is shown in brackets, otherwise 'New entry' is noted.

- CA Conservation Area LB Listed Building LPA Local Planning Authon NP National Park RPG Registered Park and 0 SM Scheduled Monumen UA Unitary Authority WHS World Heritage Site Conservation Area Listed Building Local Planning Authority National Park Registered Park and Garden Scheduled Monument

SITE NAME:	Round barrow 3	30yds (300m) NNW of Ladyhills, V	Vintringham	
DESIGNATION:	Scheduled Monument		LIST ENTRY NUMBER:	1003135
CONDITION:	Extensive significant problems		TREND:	Declining
PRINCIPAL VULNERABILITY:	Arable ploughing		NEW ENTRY?:	No
OWNER TYPE:	Private		CONTACT:	Tammy Whitaker 01904 601880
site name:	Round barrow n	orth east of Wintringham South W	old Farm, Wintrin	gham
DESIGNATION:	Scheduled Monument		LIST ENTRY NUMBER:	1004163
CONDITION:	Extensive significant problems		TREND:	Declining
PRINCIPAL VULNERABILITY:	Arable ploughing		NEW ENTRY?:	No
OWNER TYPE:	Private		CONTACT:	Tammy Whitaker 01904 601880
SITE NAME:	Round barrow w	rest of Newlands Lane, Wintringha	m	
DESIGNATION:	Scheduled Monument		LIST ENTRY NUMBER:	1004538
CONDITION:	Extensive significa	ant problems	TREND:	Declining
PRINCIPAL VULNERABILITY:	Arable ploughing		NEW ENTRY?:	No
OWNER TYPE:	Private		CONTACT:	Tammy Whitaker 01904 601880
SITE NAME:	Three round bar	rows on West Heslerton Wold, W	/intringham	
DESIGNATION:	Scheduled Monument		LIST ENTRY NUMBER:	1004110
CONDITION:	Extensive significa	ant problems	TREND:	Declining
PRINCIPAL VULNERABILITY:	Arable clipping Private		NEW ENTRY?:	No
OWNER TYPE:			CONTACT:	Tammy Whitaker 01904 601880
the se	SITE NAME:	Ebberston Hall, Ebberston and Yedingham	Gardens with water features c1718 integral to the de Ebberston Hall and views of the wider landscape fro	
Martin Brank	DESIGNATION:	Registered Park and Garden grade II*, 5 LBs, 2 SMs	Stepped cascade water features (listed grade II*) consolidation and repair, trees in parkland to soumature.	
Contraction of the second	CONDITION:	Generally satisfactory but with significant localised problems		
and the second	VULNERABILITY:	Low		
	TREND:	Declining		
) English Heritage	NEW ENTRY ?:	No		
	OWNER TYPE:	Private		
	LIST ENTRY NUMBER:	1001062	Contact: Tammy	Whitaker 01904 601880
	SITE NAME:	Castle Howard, Henderskelfe / Huttons Ambo / Slingsby / Welburn / Bulmer / Coneysthorpe	Gardens, pleasure grounds and park with a mixture of geometric and less formal features developed c1698- by Charles Howard, third Earl of Carlisle and Sir John Vanbrugh (1664-1726) possibly with some advice fro Stephen Switzer (1682-1745). Key buildings and struct in the landscape are in need of consolidation and repr sections of the grand approach avenues have over-mi- trees in need of replacement.	
Con Press mences	DESIGNATION:	Registered Park and Garden grade I, 65 LBs, 2 SMs		
	CONDITION:	Generally satisfactory but with significant localised problems		
	VULNERABILITY:	Low		
English Heritage	TREND:	Declining		
	NEW ENTRY?:	No		
	OWNER TYPE:	Private		

PRIORITY CATEGORIES

- Immediate risk of further rapid deterioration or loss of fabric; no А
- B Immediate risk of further rapid deterioration or loss of fabric; solution agreed.
 C Slow decay; no solution agreed.
- D Slow decay; solution agreed but F not yet implemented.
 E Under repair or in fair to good repair, but no user identified; or under threat of vacancy with no obvious new user (applicable only to buildings capable of beneficial use)

use).

Repair scheme in progress and (where applicable) end use or user identified; functionally redundant buildings with new use agreed but not yet implemented.

NOTE Last year's priority category is shown in brackets, otherwise 'New entry' is noted.

- Conservation Area Listed Building Local Planning Authority National Park Registered Park and Garden Scheduled Monument
- CA Conservation Area LB Listed Building LPA Local Planning Authon NP National Park RPG Registered Park and 0 SM Scheduled Monumen UA Unitary Authority WHS World Heritage Site

SCARBOROUGH

	SITE NAME:	Church of St Martin, Main Street, Seamer	Substantial C12 church with later medieval alterations. Nave roof recovered and nave south wall repairs almost
	DESIGNATION:	Listed Place of Worship grade I	completed with grant offered in December 2009 under Repair Grants for Places of Worship. Further stonework
	CONDITION:	Poor	repairs are required, particularly to the chancel.
	PRIORITY CATEGORY:	F (F)	
	OWNER TYPE:	Religious organisation	
	LIST ENTRY NUMBER:	1316472	Contact: Tammy Whitaker 01904 601880

© English Heritage

	SITE NAME:	Church of St John the Evangelist, Baxtergate, Whitby	Early Victorian church with three parallel roofs. Main roofs re-slated with grant offered in March 2010 under Repair Grants for Places of Worship. Further grant offered in March 2013 for urgent repairs to lower roofs and
	DESIGNATION:	Listed Place of Worship grade II	March 2013 for urgent repairs to lower roofs and
	CONDITION:	Poor	stonework under Řepair Grants for Places of Worship.
	PRIORITY CATEGORY:	D (F)	
	OWNER TYPE:	Religious organisation	
	LIST ENTRY NUMBER:	1244949	Contact: Tammy Whitaker 01904 601880
	LIST ENTRY NUMBER:	1244949	Contact: Tammy Whitaker 01904 601880

© English Heritage

SITE NAME:	Round barrow 460m south of Oliver's Mount Fai	.m	
DESIGNATION:	Scheduled Monument	LIST ENTRY NUMBER:	1021233
CONDITION:	Extensive significant problems	TREND:	Declining
PRINCIPAL VULNERABILITY:	Arable ploughing	NEW ENTRY?:	No
OWNER TYPE:	Private	CONTACT:	Tammy Whitaker 01904 601880
SITE NAME:	Three barrows at Seamer Beacon and the ruins of Baron Albert's Tower		
DESIGNATION:	Scheduled Monument	LIST ENTRY NUMBER:	1008486
CONDITION:	Generally satisfactory but with minor localised _{TREND:}		Declining
PRINCIPAL VULNERABILITY:	Plant growth	NEW ENTRY?:	No
OWNER TYPE:	Local authority	CONTACT:	Tammy Whitaker 01904 601880
SITE NAME:	Bowl barrow 700m north of Betton Farm, East A	yton	
DESIGNATION:	Scheduled Monument	LIST ENTRY NUMBER:	1008128
CONDITION:	Extensive significant problems	TREND:	Declining
PRINCIPAL VULNERABILITY:	Arable ploughing	NEW ENTRY?:	No
OWNER TYPE:	Private	CONTACT:	Tammy Whitaker 01904 601880
SITE NAME:	Bowl barrow 920m north of Betton Farm, East A	yton	
DESIGNATION:	Scheduled Monument	LIST ENTRY NUMBER:	1008129
CONDITION:	Extensive significant problems	TREND:	Declining
PRINCIPAL VULNERABILITY:	Arable ploughing	NEW ENTRY?:	No
OWNER TYPE:	Private	CONTACT:	Tammy Whitaker 01904 601880
SITE NAME:	Bowl barrow 950m north of Betton Farm, East A	yton	
DESIGNATION:	Scheduled Monument	LIST ENTRY NUMBER:	1008130
CONDITION:	Extensive significant problems	TREND:	Declining
PRINCIPAL VULNERABILITY:	Arable ploughing	NEW ENTRY?:	No
OWNER TYPE:	Private	CONTACT:	Tammy Whitaker 01904 601880
PRIORITY CATEGORIES			ABBREVIATIONS

PRIORITY CATEGORIES

A Immediate risk of further rapid deterioration or loss of fabric; no

B Immediate risk of further rapid deterioration or loss of fabric; solution agreed.
 C Slow decay; no solution agreed.

use).

D Slow decay; solution agreed but F not yet implemented.
 E Under repair or in fair to good repair, but no user lidentified; or under threat of vacancy with no obvious new user (applicable only to buildings capable of beneficial use)

Repair scheme in progress and (where applicable) end use or user identified; functionally redundant buildings with new use agreed but not yet implemented.

NOTE Last year's priority category is shown in brackets, otherwise 'New entry' is noted.

- CA Conservation Area LB Listed Building LPA Local Planning Authon NP National Park RPG Registered Park and 0 SM Scheduled Monumen UA Unitary Authority WHS World Heritage Site
 - Conservation Area Listed Building Local Planning Authority National Park Registered Park and Garden Scheduled Monument

HERITAGE AT RISK 2013 / YORKSHIRE / SCARBOROUGH

SITE NAME:	Roman signal station, Carr Naze, Filey		
DESIGNATION:	Scheduled Monument	LIST ENTRY NUMBER:	1004187
CONDITION:	Extensive significant problems	TREND:	Declining
PRINCIPAL VULNERABILITY:	Coastal erosion	NEW ENTRY?:	No
OWNER TYPE:	Local authority	CONTACT:	Tammy Whitaker 01904 601880
site name:	Elf Howe round barrow, Folkton		
DESIGNATION:	Scheduled Monument	LIST ENTRY NUMBER:	1004091
CONDITION:	Extensive significant problems	TREND:	Declining
PRINCIPAL VULNERABILITY:	Arable ploughing	NEW ENTRY?:	No
OWNER TYPE:	Private	CONTACT:	Tammy Whitaker 01904 601880
SITE NAME:	Round barrow on Flixton Wold, Folkton		
DESIGNATION:	Scheduled Monument	LIST ENTRY NUMBER:	1004113
CONDITION:	Extensive significant problems	TREND:	Declining
PRINCIPAL VULNERABILITY:	Arable ploughing	NEW ENTRY?:	No
OWNER TYPE:	Private	CONTACT:	Tammy Whitaker 01904 601880
SITE NAME:	Round barrow on Flotmanby Brow, Folkton		
DESIGNATION:	Scheduled Monument	LIST ENTRY NUMBER:	1004096
CONDITION:	Unknown	TREND:	Unknown
PRINCIPAL VULNERABILITY:	Arable ploughing	NEW ENTRY?:	No
OWNER TYPE:	Private	CONTACT:	Tammy Whitaker 01904 601880
SITE NAME:	Round barrow on Flotmanby Wold, Folkton		
DESIGNATION:	Scheduled Monument	LIST ENTRY NUMBER:	1004095
CONDITION:	Extensive significant problems	TREND:	Declining
PRINCIPAL VULNERABILITY:	Arable ploughing	NEW ENTRY?:	No
OWNER TYPE:	Private	CONTACT:	Tammy Whitaker 01904 601880
SITE NAME:	Round barrow south of Long Plantation, Folkton		
DESIGNATION:	Scheduled Monument	LIST ENTRY NUMBER:	1004539
CONDITION:	Extensive significant problems	TREND:	Declining
PRINCIPAL VULNERABILITY:	Arable ploughing	NEW ENTRY?:	No
OWNER TYPE:	Private	CONTACT:	Tammy Whitaker 01904 601880
SITE NAME:	Sharpe Howes, round barrows, Folkton		
DESIGNATION:	Scheduled Monument	LIST ENTRY NUMBER:	1004182
CONDITION:	Generally unsatisfactory with major localised problems	TREND:	Declining
PRINCIPAL VULNERABILITY:	Arable ploughing	NEW ENTRY?:	No
OWNER TYPE:	Private	CONTACT:	Tammy Whitaker 01904 601880
SITE NAME:	Two round barrows north west of Danebury Man	or, Folkton	
DESIGNATION:	Scheduled Monument	LIST ENTRY NUMBER:	1004092
CONDITION:	Extensive significant problems	TREND:	Declining
PRINCIPAL VULNERABILITY:	Arable ploughing	NEW ENTRY?:	No
OWNER TYPE:	Private	CONTACT:	Tammy Whitaker 01904 601880

PRIORITY CATEGORIES

Immediate risk of further rapid deterioration or loss of fabric; no А

B Immediate risk of further rapid deterioration or loss of fabric; solution agreed.
 C Slow decay; no solution agreed.

 D Slow decay; solution agreed but F not yet implemented.
 E Under repair or in fair to good repair, but no user lidentified; or under threat of vacancy with no obvious new user (applicable only to buildings capable of beneficial use) use).

Repair scheme in progress and (where applicable) end use or user identified; functionally redundant buildings with new use agreed but not yet implemented.

NOTE Last year's priority category is shown in brackets, otherwise 'New entry' is noted.

- CA Conservation Area LB Listed Building LPA Local Planning Authon NP National Park RPG Registered Park and 0 SM Scheduled Monumen UA Unitary Authority WHS World Heritage Site
 - Conservation Area Listed Building Local Planning Authority National Park Registered Park and Garden Scheduled Monument

HERITAGE AT RISK 2013 / YORKSHIRE / SCARBOROUGH

SITE NAME:	Round barrow south of Grange Farm, Hunmanby		
DESIGNATION:	Scheduled Monument	LIST ENTRY NUMBER:	1004093
CONDITION:	Extensive significant problems	TREND:	Declining
PRINCIPAL VULNERABILITY:	Arable ploughing	NEW ENTRY?:	No
OWNER TYPE:	Private	CONTACT:	Tammy Whitaker 01904 601880
SITE NAME:	Group of circular and rectangular enclosures, near Fleming	Cansdale Whin, Hu	unmanby / Wold Newton / Burton
DESIGNATION:	Scheduled Monument	LIST ENTRY NUMBER:	1004065
CONDITION:	Extensive significant problems	TREND:	Declining
PRINCIPAL VULNERABILITY:	Arable ploughing	NEW ENTRY?:	No
OWNER TYPE:	Private	CONTACT:	Tammy Whitaker 01904 601880
SITE NAME:	Round barrow 60m west of Beacon Farm, Irton		
DESIGNATION:	Scheduled Monument	LIST ENTRY NUMBER:	1008476
CONDITION:	Generally satisfactory but with significant localised problems	TREND:	Declining
PRINCIPAL VULNERABILITY:	Arable clipping	NEW ENTRY?:	No
OWNER TYPE:	Private	CONTACT:	Tammy Whitaker 01904 601880
SITE NAME:	Bowl barrow 150m north of Moor House Farm, Se	eamer	
DESIGNATION:	Scheduled Monument	LIST ENTRY NUMBER:	1008133
CONDITION:	Extensive significant problems	TREND:	Declining
PRINCIPAL VULNERABILITY:	Arable ploughing	NEW ENTRY?:	No
OWNER TYPE:	Private	CONTACT:	Tammy Whitaker 01904 601880
SITE NAME:	Bowl barrow 450m north west of Moor House Far	rm, Seamer	
DESIGNATION:	Scheduled Monument	LIST ENTRY NUMBER:	1008519
CONDITION:	Extensive significant problems	TREND:	Declining
PRINCIPAL VULNERABILITY:	Arable ploughing	NEW ENTRY?:	No
OWNER TYPE:	Private	CONTACT:	Tammy Whitaker 01904 601880
SITE NAME:	Bowl barrow 550m NNW of Moor House Farm, S	eamer	
DESIGNATION:	Scheduled Monument	LIST ENTRY NUMBER:	1008136
CONDITION:	Extensive significant problems	TREND:	Declining
PRINCIPAL VULNERABILITY:	Arable ploughing	NEW ENTRY?:	No
OWNER TYPE:	Private	CONTACT:	Tammy Whitaker 01904 601880
SITE NAME:	Bowl barrow 800m north west of Moor House Far	rm, Seamer	
DESIGNATION:	Scheduled Monument	LIST ENTRY NUMBER:	1008137
CONDITION:	Extensive significant problems	TREND:	Declining
PRINCIPAL VULNERABILITY:	Arable ploughing	NEW ENTRY?:	No
OWNER TYPE:	Private	CONTACT:	Tammy Whitaker 01904 601880
	Section of linear earthwork on Seamer Moor Hill, S	Seamer	
SITE NAME:		LIST ENTRY NUMBER:	1008135
	Scheduled Monument		
SITE NAME: DESIGNATION: CONDITION:	Scheduled Monument Generally satisfactory but with significant localised problems	TREND:	Declining
designation: condition:	Generally satisfactory but with significant localised		
DESIGNATION:	Generally satisfactory but with significant localised problems	TREND:	Declining

- PRIORITY CATEGORIES
- A Immediate risk of further rapid deterioration or loss of fabric; no

B Immediate risk of further rapid deterioration or loss of fabric; solution agreed.
 C Slow decay; no solution agreed.

D Slow decay; solution agreed but F not yet implemented.
 E Under repair or in fair to good repair, but no user identified; or under threat of vacancy with no obvious new user (applicable only to buildings capable of beneficial use)

use).

Repair scheme in progress and (where applicable) end use or user identified; functionally redundant buildings with new use agreed but not yet implemented.

NOTE Last year's priority category is shown in brackets, otherwise 'New entry' is noted.

- CA Conservation Area LB Listed Building LPA Local Planning Authon NP National Park RPG Registered Park and 0 SM Scheduled Monumen UA Unitary Authority WHS World Heritage Site
 - Conservation Area Listed Building Local Planning Authority National Park Registered Park and Garden Scheduled Monument

HERITAGE AT RISK 2013 / YORKSHIRE / SCARBOROLICH / SEL BY

LIST ENTRY NUMBER:

1001528

HERITAGE AT RISK 2013 / YORKSH	HIRE / SCARBOROUGH	/ SELBY		
SITE NAME:	Star Carr Early Mesolithic settlement site, 960m NNW of Woodhouse Farm, Seamer			
DESIGNATION:	Scheduled Monument		LIST ENTRY NUMBER:	1401425
CONDITION:	Extensive significant problems		TREND:	Declining
PRINCIPAL VULNERABILITY:	Drainage/dewatering		NEW ENTRY ?:	No
OWNER TYPE:	Private		CONTACT:	Tammy Whitaker 01904 601880
	SITE NAME:	Valley Gardens and South Cliff Gardens	Public gardens, comprising a series of seaside walks ar gardens with features from the mid C19 to the 1930s including contributions from George Knowles, Williar Skipsey, Sir Joseph Paxton, HW Smith and Alfred Shuttleworth. Deterioration of the wider park combin with cliff erosion is resulting in the loss of sections of t path systems and park integrity.	
	DESIGNATION:	Registered Park and Garden grade II, 5 LBs		
	CONDITION:	Generally satisfactory but with significant localised problems		
ALL ALL	VULNERABILITY:	Medium		
	TREND:	Declining		
© English Heritage	NEW ENTRY?:	Yes		
	OWNER TYPE:	Local authority		

SITE NAME:	Dean Road / Manor Road Cemetery		
DESIGNATION:	Conservation Area	NEW ENTRY?:	No
CONDITION:	Very bad	TREND:	Improving significantly
VULNERABILITY:	Medium	CONTACT:	Derek Green (LPA) 01723 232468

SELBY

© English Heritage

Î	SITE NAME:	Chapel to Huddleston Hall (now barn), west of house, Laith Staid Lane, Huddleston with Newthorpe	Former chapel with C15 origins, C16 rebuilding to the east and later alterations. The building is disused and the roof coverings are in poor repair, resulting in water ingress to the interior.
	DESIGNATION:	Listed Building grade II*	
	CONDITION:	Poor	
	OCCUPANCY:	Vacant/not in use	
	PRIORITY CATEGORY:	C (C)	
	OWNER TYPE:	Private	
	LIST ENTRY NUMBER:	1167970	Contact: Tammy Whitaker 01904 601880



SITE NAME: Huddleston Hall, Laith Staid Late CI6 manor house, now used as a farmhouse. The roofs are in poor condition resulting in water ingress to the Lane, Huddleston with interior, and there is some decaying stonework. A full Newthorpe repairs programme planned but work has not yet been DESIGNATION: Listed Building grade II* carried out. CONDITION: Poor OCCUPANCY: Part occupied/part in use PRIORITY CATEGORY: C (C) OWNER TYPE: Private LIST ENTRY NUMBER: Contact: Tammy Whitaker 01904 601880 1167923

© English Heritage

PRIORITY CATEGORIES

- Immediate risk of further rapid deterioration or loss of fabric; no А
- solution agreed. Immediate risk of further rapid deterioration or loss of fabric; В solution agreed but not yet implemented.
- C Slow decay; no solution agreed.
- Slow decay; solution agreed but F not yet implemented.

D

Е

Under repair or in fair to good repair, but no user identified; or under threat of vacancy with no obvious new user (applicable only to buildings capable of beneficial use).

Repair scheme in progress and (where applicable) end use or user identified; functionally redundant buildings with new use agreed but not yet implemented.

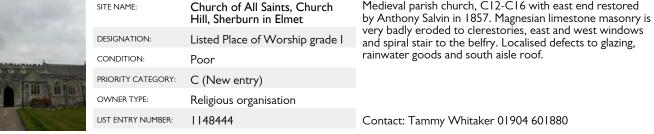
NOTE Last year's priority category is shown in brackets, otherwise 'New entry' is noted.

Contact: Tammy Whitaker 01904 601880

- CA
- LB LPA
- Conservation Area Listed Building Local Planning Authority National Park
- NP RPG Registered Park and Garden Scheduled Monument SM
- UA Unitary Authority WHS World Heritage Site

	SITE NAME:	Stables to Huddleston Hall, south east of house, Laith Staid Lane, Huddleston with Newthorpe	Stables of the late CI6 with CI9 additions and alterations. The roof coverings have some missing tiles.
	DESIGNATION:	Listed Building grade II*	
	CONDITION:	Fair	
SALAR TELL	OCCUPANCY:	Part occupied/part in use	
	PRIORITY CATEGORY:	C (C)	
© English Heritage	OWNER TYPE:	Private	
	LIST ENTRY NUMBER:	1167953	Contact: Tammy Whitaker 01904 601880

		Chunch of All Sainta Chunch	Medieval parish church CI2-CI6 with east end restored
trict Council	LIST ENTRY NUMBER:	1004181 and 1167663	Contact: Tammy Whitaker 01904 601880
	OWNER TYPE:	Private	
	PRIORITY CATEGORY:	C (C)	
	OCCUPANCY:	Part occupied/part in use	
	CONDITION:	Poor	
	DESIGNATION:	Scheduled Monument and Listed Building grade II*, 2 LBs	ashlar with some brick. The roof is modern, the building is in poor condition and the roof is deteriorating.
	SITE NAME:	Abbot's Staith Buildings, Water Lane, Selby	C15 or early C16, two storey, 'H' shaped plan warehouse built for Selby Abbey. Mainly of magnesium limestone



© English Heritage

© Selby Distr

SITE NAME:	Church of St Martin, Park Lane, Womersley	Medieval church predominantly of the CI3 and CI4, notable for a decorative scheme added by Bodley in the
DESIGNATION:	Listed Place of Worship grade I	C19. Roofs and rainwater goods in poor condition. Some stonework, most notably at the east and west ends, is very
CONDITION:	Poor	eroded. Grant offered in December 2012 under Repair Grants for Places of Worship.
PRIORITY CATEGORY:	D (New entry)	
OWNER TYPE:	Religious organisation	
LIST ENTRY NUMBER:	74486	Contact: Tammy Whitaker 01904 601880
	DESIGNATION: CONDITION: PRIORITY CATEGORY: OWNER TYPE:	Womersley DESIGNATION: Listed Place of Worship grade I CONDITION: Poor PRIORITY CATEGORY: D (New entry) OWNER TYPE: Religious organisation

© English Heritage

SITE NAME:	St Andrew's College and moat, 440m north east of College Farm, Acaster Selby			
DESIGNATION:	Scheduled Monument	LIST ENTRY NUMBER:	1017457	
CONDITION:	Generally satisfactory but with minor localised problems	TREND:	Stable	
PRINCIPAL VULNERABILITY:	Animal burrowing - moderate	NEW ENTRY?:	No	
OWNER TYPE:	Private	CONTACT:	Tammy Whitaker 01904 601880	

PRIORITY CATEGORIES

Immediate risk of further rapid deterioration or loss of fabric; no А

D

Е

- solution agreed. Immediate risk of further rapid deterioration or loss of fabric; В solution agreed but not yet implemented.
- C Slow decay; no solution agreed.

Slow decay; solution agreed but F not yet implemented.

Under repair or in fair to good repair, but no user identified; or under threat of vacancy with no obvious new user (applicable only to buildings capable of beneficial use).

Repair scheme in progress and (where applicable) end use or user identified; functionally redundant buildings with new use agreed but not yet implemented.

NOTE Last year's priority category is shown in brackets, otherwise 'New entry' is noted.

- Conservation Area Listed Building Local Planning Authority National Park CA
- LB LPA
- NP RPG
 - Registered Park and Garden Scheduled Monument
- SM
- UA Unitary Authority WHS World Heritage Site

SITE NAME:	Brocket Hall moated site, Appleton Roebuck		
DESIGNATION:	Scheduled Monument	LIST ENTRY NUMBER:	1008228
CONDITION:	Generally satisfactory but with minor localised problems	TREND:	Declining
PRINCIPAL VULNERABILITY:	Scrub/tree growth	NEW ENTRY?:	No
OWNER TYPE:	Private	CONTACT:	Tammy Whitaker 01904 601880
SITE NAME:	Mote Hill: a moated site, two fishponds and part of Appleton Roebuck	f an adjacent field s	ystem 500m west of Nun Appleton Ha
DESIGNATION:	Scheduled Monument	LIST ENTRY NUMBER:	1008229
CONDITION:	Generally satisfactory but with significant localised problems	TREND:	Unknown
PRINCIPAL VULNERABILITY:	Drainage/dewatering	NEW ENTRY?:	No
OWNER TYPE:	Private	CONTACT:	Tammy Whitaker 01904 601880
SITE NAME:	Parkshaw moated site, 170m north west of Wood	Farm, Balne	
DESIGNATION:	Scheduled Monument	LIST ENTRY NUMBER:	1016025
CONDITION:	Generally satisfactory but with significant localised problems	TREND:	Declining
PRINCIPAL VULNERABILITY:	Plant growth	NEW ENTRY?:	No
OWNER TYPE:	Private	CONTACT:	Tammy Whitaker 01904 601880
SITE NAME:	Catterton Hall moated site and adjacent building p	latform, Catterton	
DESIGNATION:	Scheduled Monument	LIST ENTRY NUMBER:	1017456
CONDITION:	Generally satisfactory but with significant localised problems	TREND:	Declining
PRINCIPAL VULNERABILITY:	Drainage/dewatering	NEW ENTRY?:	No
OWNER TYPE:	Private	CONTACT:	Tammy Whitaker 01904 601880
SITE NAME:	Castle Hill moated site, 350m south of St Peter and	d St Paul's Church,	Drax
DESIGNATION:	Scheduled Monument	LIST ENTRY NUMBER:	1017455
CONDITION:	Generally satisfactory but with significant localised problems	TREND:	Stable
PRINCIPAL VULNERABILITY:	Drainage/dewatering	NEW ENTRY?:	No
OWNER TYPE:	Private	CONTACT:	Tammy Whitaker 01904 601880
SITE NAME:	Kelfield moated site and fishpond, 180m north of K	Kelfield Church, Ke	lfield
DESIGNATION:	Scheduled Monument	LIST ENTRY NUMBER:	1017459
CONDITION:	Generally satisfactory but with minor localised problems	TREND:	Stable
PRINCIPAL VULNERABILITY:	Drainage/dewatering	NEW ENTRY?:	No
OWNER TYPE:	Private	CONTACT:	Tammy Whitaker 01904 601880
SITE NAME:	Scurff Hall moated site, Newland		
DESIGNATION:	Scheduled Monument	LIST ENTRY NUMBER:	1017485
CONDITION:	Generally satisfactory but with significant localised problems	TREND:	Declining
PRINCIPAL VULNERABILITY:	Drainage/dewatering	NEW ENTRY?:	No
OWNER TYPE:	Private	CONTACT:	Tammy Whitaker 01904 601880

PRIORITY CATEGORIES

Immediate risk of further rapid deterioration or loss of fabric; no А

- B Immediate risk of further rapid deterioration or loss of fabric; solution agreed.
 C Slow decay; no solution agreed.

 D Slow decay; solution agreed but F not yet implemented.
 E Under repair or in fair to good repair, but no user identified; or under threat of vacancy with no obvious new user (applicable only to buildings capable of beneficial use) use).

Repair scheme in progress and (where applicable) end use or user identified; functionally redundant buildings with new use agreed but not yet implemented.

NOTE Last year's priority category is shown in brackets, otherwise 'New entry' is noted.

- CA Conservation Area LB Listed Building LPA Local Planning Authon NP National Park RPG Registered Park and 0 SM Scheduled Monumen UA Unitary Authority WHS World Heritage Site Conservation Area Listed Building Local Planning Authority National Park Registered Park and Garden Scheduled Monument

SITE NAME:	Toulston medieval village, manor house site and ea	arly garden earthwo	rks, Newton Kyme cum Toulston
DESIGNATION:	Scheduled Monument	LIST ENTRY NUMBER:	1017922
CONDITION:	Generally satisfactory but with minor localised problems	TREND:	Stable
PRINCIPAL VULNERABILITY:	Permitted development	NEW ENTRY?:	No
OWNER TYPE:	Private	CONTACT:	Tammy Whitaker 01904 601880
SITE NAME:	Two Roman forts, two Roman camps, vicus, Iron A monument west of Newton Kyme, Newton Kyme	Age enclosure, Bror cum Toulston	ze Age barrows and Neolithic heng
DESIGNATION:	Scheduled Monument	LIST ENTRY NUMBER:	1017693
CONDITION:	Extensive significant problems	TREND:	Declining
PRINCIPAL VULNERABILITY:	Arable ploughing	NEW ENTRY?:	No
OWNER TYPE:	Private	CONTACT:	Tammy Whitaker 01904 601880
SITE NAME:	York prebendary manor moated site, 300m north	west of Hawthorn	Farm, Riccall
DESIGNATION:	Scheduled Monument, 2 LBs	LIST ENTRY NUMBER:	1018212
CONDITION:	Generally satisfactory but with minor localised problems	TREND:	Stable
PRINCIPAL VULNERABILITY:	Drainage/dewatering	NEW ENTRY?:	No
OWNER TYPE:	Private	CONTACT:	Tammy Whitaker 01904 601880
SITE NAME:	Paradise Lodge moated site and grange of the Prio	r of Bolton, Ryther	cum Ossendyke
DESIGNATION:	Scheduled Monument	LIST ENTRY NUMBER:	1008225
CONDITION:	Generally satisfactory but with significant localised problems	TREND:	Declining
PRINCIPAL VULNERABILITY:	Drainage/dewatering	NEW ENTRY ?:	No
OWNER TYPE:	Local authority	CONTACT:	Tammy Whitaker 01904 601880
SITE NAME:	Thorpe Hall moated monastic grange, Selby		
DESIGNATION:	Scheduled Monument, LB grade II	LIST ENTRY NUMBER:	1017460
CONDITION:	Generally satisfactory but with minor localised problems	TREND:	Unknown
PRINCIPAL VULNERABILITY:	Drainage/dewatering	NEW ENTRY?:	No
OWNER TYPE:	Private	CONTACT:	Tammy Whitaker 01904 601880
site name:	Danes Hills square barrow cemetery on Crook Mo	oor, Skipwith	
DESIGNATION:	Scheduled Monument	LIST ENTRY NUMBER:	1016619
CONDITION:	Generally satisfactory but with significant localised problems	TREND:	Declining
PRINCIPAL VULNERABILITY:	Plant growth	NEW ENTRY?:	No
OWNER TYPE:	Private	CONTACT:	Tammy Whitaker 01904 601880
site name:	Moated site and fishpond 140m south of St Helen's	s Church, Skipwith	
DESIGNATION:	Scheduled Monument	LIST ENTRY NUMBER:	1015543
CONDITION:	Generally satisfactory but with significant localised problems	TREND:	Improving
PRINCIPAL VULNERABILITY:	Drainage/dewatering	NEW ENTRY?:	No
OWNER TYPE:	Private	CONTACT:	Tammy Whitaker 01904 601880

PRIORITY CATEGORIES

Immediate risk of further rapid deterioration or loss of fabric; no А

- B Immediate risk of further rapid deterioration or loss of fabric; solution agreed.
 C Slow decay; no solution agreed.

 D Slow decay; solution agreed but F not yet implemented.
 E Under repair or in fair to good repair, but no user identified; or under threat of vacancy with no obvious new user (applicable only to buildings capable of beneficial use) use).

Repair scheme in progress and (where applicable) end use or user identified; functionally redundant buildings with new use agreed but not yet implemented.

NOTE Last year's priority category is shown in brackets, otherwise 'New entry' is noted.

- CA Conservation Area LB Listed Building LPA Local Planning Authon NP National Park RPG Registered Park and 0 SM Scheduled Monumen UA Unitary Authority WHS World Heritage Site Conservation Area Listed Building Local Planning Authority National Park Registered Park and Garden Scheduled Monument

SITE NAME:	Round barrow on Skipwith Common, 800m south east of Adamson Farm, Skipwith				
DESIGNATION:	Scheduled Monument	LIST ENTRY NUMBER:	1018604		
CONDITION:	Generally unsatisfactory with major localised problems	TREND:	Declining		
PRINCIPAL VULNERABILITY:	Plant growth	NEW ENTRY?:	No		
OWNER TYPE:	Private	CONTACT:	Tammy Whitaker 01904 601880		
SITE NAME:	Round barrow on Skipwith Common, 810m south of Skipwith Church, Skipwith				
DESIGNATION:	Scheduled Monument	LIST ENTRY NUMBER:	1018601		
CONDITION:	Generally unsatisfactory with major localised problems	TREND:	Declining		
PRINCIPAL VULNERABILITY:	Plant growth	NEW ENTRY?:	No		
OWNER TYPE:	Private	CONTACT:	Tammy Whitaker 01904 601880		
SITE NAME:	Round barrow on Skipwith Common, 830m south	east of Adamson Fa	arm, Skipwith		
DESIGNATION:	Scheduled Monument	LIST ENTRY NUMBER:	1018605		
CONDITION:	Generally unsatisfactory with major localised problems	TREND:	Declining		
PRINCIPAL VULNERABILITY:	Plant growth	NEW ENTRY?:	No		
OWNER TYPE:	Private	CONTACT:	Tammy Whitaker 01904 601880		
SITE NAME:	Danes Hills square barrow cemetery, 300m south of Adamson Farm, Skipwith / Riccall				
DESIGNATION:	Scheduled Monument	LIST ENTRY NUMBER:	1018603		
CONDITION:	Generally unsatisfactory with major localised problems	TREND:	Stable		
PRINCIPAL VULNERABILITY:	Plant growth	NEW ENTRY ?:	No		
OWNER TYPE:	Private	CONTACT:	Tammy Whitaker 01904 601880		
SITE NAME:	Steeton Hall medieval magnate's residence and manorial centre, South Milford				
DESIGNATION:	Scheduled Monument, 3 LBs	LIST ENTRY NUMBER:	1015504		
CONDITION:	Generally satisfactory but with significant localised problems	TREND:	Declining		
PRINCIPAL VULNERABILITY:	Permitted development	NEW ENTRY?:	No		
OWNER TYPE:	Private	CONTACT:	Tammy Whitaker 01904 601880		
SITE NAME:	Steeton medieval village, moated site and fishpond	s, Steeton			
DESIGNATION:	Scheduled Monument, 2 LBs	LIST ENTRY NUMBER:	1017555		
CONDITION:	Generally satisfactory but with significant localised problems	TREND:	Declining		
PRINCIPAL VULNERABILITY:	Arable ploughing	NEW ENTRY?:	No		
OWNER TYPE:	Private	CONTACT:	Tammy Whitaker 01904 601880		
SITE NAME:	Whitley Thorpe moated Templar grange site, 600r	n north west of Ful	ham House, Whitley		
DESIGNATION:	Scheduled Monument	LIST ENTRY NUMBER:	1017458		
CONDITION:	Generally satisfactory but with minor localised problems	TREND:	Stable		
PRINCIPAL VULNERABILITY:	Drainage/dewatering	NEW ENTRY?:	No		
OWNER TYPE:	Private	CONTACT:	Tammy Whitaker 01904 601880		
PRINCIPAL VULNERABILITY:					

PRIORITY CATEGORIES

Immediate risk of further rapid deterioration or loss of fabric; no А

- B Immediate risk of further rapid deterioration or loss of fabric; solution agreed.
 C Slow decay; no solution agreed.

 D Slow decay; solution agreed but F not yet implemented.
 E Under repair or in fair to good repair, but no user lidentified; or under threat of vacancy with no obvious new user (applicable only to buildings capable of beneficial use) use).

Repair scheme in progress and (where applicable) end use or user identified; functionally redundant buildings with new use agreed but not yet implemented.

NOTE Last year's priority category is shown in brackets, otherwise 'New entry' is noted.

- CA Conservation Area LB Listed Building LPA Local Planning Authon NP National Park RPG Registered Park and 0 SM Scheduled Monumen UA Unitary Authority WHS World Heritage Site

 - Conservation Area Listed Building Local Planning Authority National Park Registered Park and Garden Scheduled Monument

YORKSHIRE DALES (NP)



Barn built in 1737 for Lord Burlington. Of a high level of SITE NAME: Henry Simpson's Barn, embellishment and craftsmanship, unusual for the date. The roof was partly stripped in 1995 and the roof timbers are Appletreewick, Craven DESIGNATION: Listed Building grade II* consequently in poor condition. CONDITION: Very bad OCCUPANCY: Vacant/not in use PRIORITY CATEGORY: D (New entry) OWNER TYPE: Charity (non-heritage) LIST ENTRY NUMBER: Contact: Tammy Whitaker 01904 601880 1249282

© English Heritage

© English Heritage

© English Heritage



SITE NAME:	Barden Church, B6160, Barden, Craven	C16 former chapel. The interior is derelict and there is some water penetration and damage, despite past repairs
DESIGNATION:	Listed Building grade I, SM	to the roof. An options appraisal has been undertaken with the Estate and Yorkshire Dales National Park Authority
CONDITION:	Fair	and grant has been offered for project development.
OCCUPANCY:	Vacant/not in use	
PRIORITY CATEGORY:	D (C)	
OWNER TYPE:	Private	
LIST ENTRY NUMBER:	3 76	Contact: Tammy Whitaker 01904 601880
	DESIGNATION: CONDITION: OCCUPANCY: PRIORITY CATEGORY: OWNER TYPE:	CravenDESIGNATION:Listed Building grade I, SMCONDITION:FairOCCUPANCY:Vacant/not in usePRIORITY CATEGORY:D (C)OWNER TYPE:Private

		1151701	
SITE NAME: DESIGNATION: CONDITION:	SITE NAME:	Lodge Hall, Ingman Lodge Road, Selside, Horton in Ribblesdale, Craven	Farmhouse dated 1687. Structural cracks to main (east) front and bulge on north side. Roof reported to leak badly with attendant decay. Integral part of a working farm.
	Listed Building grade II*		
	CONDITION:	Poor	
	OCCUPANCY:	Occupied/in use	
PRIORITY CATEGORY: OWNER TYPE:	PRIORITY CATEGORY:	C (C)	
	OWNER TYPE:	Private	
	LIST ENTRY NUMBER:	1289489	Contact: Tammy Whitaker 01904 601880

	SITE NAME:	Nappa Hall, Askrigg, Richmondshire	A fortified Manor House built in 1459 for James Metcalf. A wing was added in C17. Most of the medieval portion has
	DESIGNATION:	Listed Building grade I	not been occupied for some years. There has recently been a change in ownership and some repairs have been
	CONDITION:	Poor	carried out. However, the floors in the west tower are still in a rotten and dangerous state and the roof coverings over
	OCCUPANCY:	Part occupied/part in use	the great hall and the south east wing are in very poor
	PRIORITY CATEGORY:	F (F)	condition.
	OWNER TYPE:	Private	
© English Heritage Archive	LIST ENTRY NUMBER:	1157398	Contact: Tammy Whitaker 01904 601880



		1137370	Contact. Failing Windaker of 701 001000
	SITE NAME:	Church of St Margaret, Gruel Street, Hawes, Richmondshire	1851 church with fine later furnishings. Roofs in poor condition, extensive repointing required, glazing poor. Two
	DESIGNATION: Listed Place of Worship grade II		phases of grant offered in March 2012 and March 2013 under Repair Grants for Places of Worship. First phase of repair and works underway; second phase in project development.
	PRIORITY CATEGORY:	F (D)	
	OWNER TYPE:	Religious organisation	
	LIST ENTRY NUMBER:	1166758	Contact: Tammy Whitaker 01904 601880

© English Heritage

PRIORITY CATEGORIES

- Immediate risk of further rapid deterioration or loss of fabric; no А
- Immediate risk of further rapid deterioration or loss of fabric; solution agreed but not yet В implemented.
- С Slow decay; no solution agreed.

D

Е

Slow decay; solution agreed but F not yet implemented. Under repair or in fair to good repair, but no user identified; or under threat of vacancy with no obvious powy user (coplicable only obvious new user (applicable only to buildings capable of beneficial use)

Repair scheme in progress and (where applicable) end use or user identified; functionally redundant buildings with new use agreed but not yet implemented.

NOTE Last year's priority category is shown in brackets, otherwise 'New entry' is noted.

- CA
- LB LPA
- Conservation Area Listed Building Local Planning Authority National Park
- NP RPG Registered Park and Garden Scheduled Monument
- SM
- UA WHS Unitary Authority World Heritage Site

HERITAGE AT RISK 2013 / YORKSHIRE / YORKSHIRE DALES (NP)

SITE NAME:	Kinsey Cave, Giggleswick Scar, Giggleswick, Craven				
DESIGNATION:	Scheduled Monument	LIST ENTRY NUMBER:	1010295		
CONDITION:	Extensive significant problems	TREND:	Declining		
PRINCIPAL VULNERABILITY:	Animal burrowing - extensive	NEW ENTRY?:	No		
OWNER TYPE:	Private	CONTACT:	Tammy Whitaker 01904 601880		
SITE NAME:	Multi-period lead mines and processing works and 20th century barytes mill on Grassington Moor, Grassington / Hebden, Craven				
DESIGNATION:	Scheduled Monument and Listed Building grade II	LIST ENTRY NUMBER:	1018333 and 1166878		
CONDITION:	Generally satisfactory but with significant localised problems	TREND:	Stable		
PRINCIPAL VULNERABILITY:	Dumping	NEW ENTRY?:	No		
OWNER TYPE:	Private	CONTACT:	Tammy Whitaker 01904 601880		
SITE NAME:	Meal Bank Quarry Hoffmann kiln, quarry and lime	works, Ingleton, Cr	raven		
DESIGNATION:	Scheduled Monument	LIST ENTRY NUMBER:	1020889		
CONDITION:	Generally unsatisfactory with major localised problems	TREND:	Declining		
PRINCIPAL VULNERABILITY:	Collapse	NEW ENTRY?:	No		
OWNER TYPE:	Local authority	CONTACT:	Tammy Whitaker 01904 601880		
SITE NAME:	Large univallate hillfort on Ingleborough Hill, Ingleton / Clapham cum Newby, Craven				
DESIGNATION:	Scheduled Monument	LIST ENTRY NUMBER:	1008876		
CONDITION:	Generally unsatisfactory with major localised problems	TREND:	Declining		
PRINCIPAL VULNERABILITY:	Visitor erosion - extensive	NEW ENTRY?:	No		
OWNER TYPE:	Private	CONTACT:	Tammy Whitaker 01904 601880		
SITE NAME:	Bolton Parks Lead Mine and ore works, Castle Bol	ton with East and V	Vest Bolton, Richmondshire		
DESIGNATION:	Scheduled Monument	LIST ENTRY NUMBER:	1018712		
CONDITION:	Generally unsatisfactory with major localised problems	TREND:	Declining		
PRINCIPAL VULNERABILITY:	Animal burrowing - extensive	NEW ENTRY?:	No		
OWNER TYPE:	Private	CONTACT:	Tammy Whitaker 01904 601880		
SITE NAME:	Marrick ore hearth lead smeltmill, Marrick, Richmo	ondshire			
DESIGNATION:	Scheduled Monument, 2 LBs	LIST ENTRY NUMBER:	1015824		
CONDITION:	Generally satisfactory but with significant localised problems	TREND:	Improving		
PRINCIPAL VULNERABILITY:	Dumping	NEW ENTRY?:	No		
OWNER TYPE:	Private	CONTACT:	Tammy Whitaker 01904 601880		
SITE NAME:	Gunnerside Gill lead mines and ore works, Melbec	ks, Richmondshire			
DESIGNATION:	Scheduled Monument	LIST ENTRY NUMBER:	1015830		
CONDITION:	Generally unsatisfactory with major localised problems	TREND:	Declining		
PRINCIPAL VULNERABILITY:	Collapse	NEW ENTRY?:	No		
OWNER TYPE:	Private	Tammy Whitaker 01904 601880			

PRIORITY CATEGORIES

Immediate risk of further rapid deterioration or loss of fabric; no А

- B Immediate risk of further rapid deterioration or loss of fabric; solution agreed.
 C Slow decay; no solution agreed.

 D Slow decay; solution agreed but F not yet implemented.
 E Under repair or in fair to good repair, but no user lidentified; or under threat of vacancy with no obvious new user (applicable only to buildings capable of beneficial use) use).

Repair scheme in progress and (where applicable) end use or user identified; functionally redundant buildings with new use agreed but not yet implemented.

NOTE Last year's priority category is shown in brackets, otherwise 'New entry' is noted.

- CA Conservation Area LB Listed Building LPA Local Planning Authon NP National Park RPG Registered Park and 0 SM Scheduled Monumen UA Unitary Authority WHS World Heritage Site Conservation Area Listed Building Local Planning Authority National Park Registered Park and Garden Scheduled Monument

HERITAGE AT RISK 2013 / YORKSHIRE / YORKSHIRE DALES (NP) / BARNSLEY

SITE NAME:	Beldi Hill Low Level lead mine and ore works, Muker, Richmondshire			
DESIGNATION:	Scheduled Monument, CA	LIST ENTRY NUMBER:	1015408	
CONDITION:	Generally unsatisfactory with major localised problems	TREND:	Declining	
PRINCIPAL VULNERABILITY:	Plant growth	NEW ENTRY?:	No	
OWNER TYPE:	Private	CONTACT:	Tammy Whitaker 01904 601880	
SITE NAME:	West Stonesdale lead mine and ore works, Muk	er, Richmondshire		
DESIGNATION:	Scheduled Monument	LIST ENTRY NUMBER:	1015407	
CONDITION:	Extensive significant problems	TREND:	Declining	
PRINCIPAL VULNERABILITY:	Collapse	NEW ENTRY?:	No	
OWNER TYPE:	Private	CONTACT:	Tammy Whitaker 01904 601880	
SITE NAME:	Swaledale and Arkengarthdale barns and walls, Muker / Reeth, Fremington and Healaugh / Arkengarthdale / Grinton / Marrick / Melbecks, Richmondshire			
DESIGNATION:	Conservation Area, 135 LBs, 9 SMs	NEW ENTRY?:	No	
CONDITION:	Very bad	TREND:	Deteriorating	
VULNERABILITY:	Medium	CONTACT:	Robert White (LPA) 01969 652360	

SOUTH YORKSHIRE

BARNSLEY

© Stepher

	SITE NAME:	Grimethorpe Hall, Brierley Road, Brierley	House, circa 1670, altered in C18, C19 and C20, which requires extensive repairs. Although standing in an amply
	DESIGNATION:	Listed Building grade II*	sized site, the surrounding area is residential. The setting has been eroded by construction of housing to the west.
	CONDITION:	Poor	Consent was granted for conversion to a restaurant in 2005, but the scheme failed.
	OCCUPANCY:	Vacant/not in use	
	PRIORITY CATEGORY:	C (C)	
	OWNER TYPE:	Commercial company	
© English Heritage Archive	LIST ENTRY NUMBER:	1151202	Contact: Tammy Whitaker 01904 601880

	SITE NAME:	Gun Room, Wentworth Castle, Stainborough	Probably built as a banqueting house or a bath-house, it was used as a gun room in the C19. The interior has
	DESIGNATION:	Listed Building grade II*, RPG grade I, CA	exceptionally fine plasterwork. Repairs to the walls and roof were carried out in 2006-07, but a further phase of conservation is required to the interior which is in very
	CONDITION:	Fair	poor condition.
	OCCUPANCY:	Vacant/not in use	
	PRIORITY CATEGORY:	E (E)	
	OWNER TYPE:	Charity (heritage)	
en Elliott, Purcell Miller Tritton	LIST ENTRY NUMBER:	1151066	Contact: Tammy Whitaker 01904 601880

DESIGN CONDI OCCUP PRIORIT	SITE NAME:	Dovecote at Glebe Farm, Tankersley	Stone built dovecote and cart shed, built in 1735 as part of the Glebe Farm for Richard Goodwin, Rector 1715-52. A
	DESIGNATION:	Scheduled Monument and Listed Building grade II	particularly good example, complete with full interior and a rare set of spiked protective grilles over the dove holes. In a state of serious disrepair with a temporary roof structure
	CONDITION:	Very bad	in place. Potential for low key use, ancillary to residential. Project development grant underway.
	OCCUPANCY:	Vacant/not in use	
	PRIORITY CATEGORY:	B (A)	
	OWNER TYPE:	Private	
2	LIST ENTRY NUMBER:	1016549 and 1151075	Contact: Tammy Whitaker 01904 601880

PRIORITY CATEGORIES

© English Heritage

- Immediate risk of further rapid deterioration or loss of fabric; no А
- Immediate risk of further rapid deterioration or loss of fabric; solution agreed but not yet В implemented.
- C Slow decay; no solution agreed.
- D Slow decay; solution agreed but F not yet implemented.
 E Under repair or in fair to good repair, but no user identified; or under threat of vacancy with no obvious new user (applicable only to buildings capable of beneficial use) use).
 - Repair scheme in progress and (where applicable) end use or user identified; functionally redundant buildings with new use agreed but not yet implemented.
- NOTE Last year's priority category is shown in brackets, otherwise 'New entry' is noted.

- CA Conservation Area LB Listed Building LPA Local Planning Authon NP National Park RPG Registered Park and 0 SM Scheduled Monumen UA Unitary Authority WHS World Heritage Site

 - Conservation Area Listed Building Local Planning Authority National Park Registered Park and Garden Scheduled Monument

HERITAGE AT RISK 2013 / YORKSHIRE / BARNSLEY

a a s	SITE NAME:	Low Forge, Wortley / Hunshelf	Roofless remains of an early C18 water-powered iron
1 - Carlon	DESIGNATION:	Scheduled Monument	forge, including waterwheel and tilt-hammer, associated wheelraces, forge and bloomery building; in need of repair.
2 BEILE	CONDITION:	Poor	
	OCCUPANCY:	N/A	
	PRIORITY CATEGORY:	D (C)	
	OWNER TYPE:	Private	
	LIST ENTRY NUMBER:	1020626	Contact: Tammy Whitaker 01904 601880

© English Heritage

	SITE NAME:	Church of St Peter including attached wall and gateway to south west, Brinckman Street	Church and attached wall and gateway, 1893-1910 by Temple Moore. In generally good order; nave appears to have been re-slated. Slates to chancel roof appear to be in
No A	DESIGNATION:	Listed Place of Worship grade II*	poor condition and there is salting brickwork to the Lady Chapel.
HIM	CONDITION:	Poor	
	PRIORITY CATEGORY:	C (C)	
	OWNER TYPE:	Religious organisation	
	LIST ENTRY NUMBER:	1314984	Contact: Tammy Whitaker 01904 601880
) English Heritage			

© Engl ag

	SITE NAME:	Bull House Chapel, Manchester Road, Penistone	Non-conformist chapel, previously Presbyterian and Methodist, dated to 1692. Simple, single-storey rectangular
	DESIGNATION:	Listed Place of Worship grade II	plan and constructed from coursed stone with a stone slate roof. The chapel lies in an isolated position outside the
	CONDITION:	Poor	town, adjacent to the manor. The roof and ceiling are in poor condition. Grant offered in March 2012 under Repair
	PRIORITY CATEGORY:	F (D)	Grants for Places of Worship and work is underway.
	OWNER TYPE:	Religious organisation	
	LIST ENTRY NUMBER:	1314708	Contact: Tammy Whitaker 01904 601880

© English Heritage

β¢,

k. ₩	SITE NAME:	Church of St Helen, High Street, Thurnscoe	Victorian church with Georgian tower, the rest rebuilt in 1887. Clay tiled roofs to nave and south east corner are in
	DESIGNATION:	Listed Place of Worship grade II	poor condition, although regularly repaired. Eroded stonework to porch.
1 man	CONDITION:	Poor	
	PRIORITY CATEGORY:	C (C)	
	OWNER TYPE:	Religious organisation	
	LIST ENTRY NUMBER:	1151168	Contact: Tammy Whitaker 01904 601880
A REAL PROPERTY OF A REAL PROPER			•

© English Heritage

SITE NAME:	East Gawber Hall colliery fanhouse, 800m north east of Croft Farm		
DESIGNATION:	Scheduled Monument	LIST ENTRY NUMBER:	1017748
CONDITION:	Extensive significant problems	TREND:	Declining
PRINCIPAL VULNERABILITY:	Collapse	NEW ENTRY?:	No
OWNER TYPE:	Private	CONTACT:	Tammy Whitaker 01904 601880
SITE NAME:	Elsecar Colliery Newcomen engine		·
	Elsecar Colliery Newcomen engine Scheduled Monument, CA	LIST ENTRY NUMBER:	1004790
SITE NAME:	, 0	LIST ENTRY NUMBER: TREND:	1004790 Declining
SITE NAME: DESIGNATION:	Scheduled Monument, CA Generally unsatisfactory with major localised		

PRIORITY CATEGORIES

- А
- B Immediate risk of further rapid deterioration or loss of fabric; solution agreed.
 C Slow decay; no solution agreed.

Immediate risk of further rapid deterioration or loss of fabric; no solution agreed. Immediate risk of further rapid deterioration or loss of fabric; solution agreed but not yet implemented. Slow decay; solution agreed but F Under repair or in fair to good under threat of vacancy with no obvious new user (applicable only to buildings capable of beneficial user.

use).

Repair scheme in progress and (where applicable) end use or user identified; functionally redundant buildings with new use agreed but not yet implemented.

NOTE Last year's priority category is shown in brackets, otherwise 'New entry' is noted.

- CA Conservation Area LB Listed Building LPA Local Planning Authon NP National Park RPG Registered Park and 0 SM Scheduled Monumen UA Unitary Authority WHS World Heritage Site

 - Conservation Area Listed Building Local Planning Authority National Park Registered Park and Garden Scheduled Monument

HERITAGE AT RISK 2013 / YORKSHIRE / BARNSLEY

SITE NAME:	Heavy anti-aircraft gunsite 330m south east of Low	rfield Farm	
DESIGNATION:	Scheduled Monument	LIST ENTRY NUMBER:	1019872
CONDITION:	Generally unsatisfactory with major localised problems	TREND:	Declining
PRINCIPAL VULNERABILITY:	Scrub/tree growth	NEW ENTRY?:	No
OWNER TYPE:	Private	CONTACT:	Tammy Whitaker 01904 601880
SITE NAME:	Rockley blast furnace		
DESIGNATION:	Scheduled Monument	LIST ENTRY NUMBER:	1004820
CONDITION:	Generally satisfactory but with significant localised problems	TREND:	Declining
PRINCIPAL VULNERABILITY:	Scrub/tree growth	NEW ENTRY?:	No
OWNER TYPE:	Private CONTACT: Tammy Whitaker 01904		
SITE NAME:	Rockley engine house		
DESIGNATION:	Scheduled Monument	LIST ENTRY NUMBER:	1004821
CONDITION:	Generally satisfactory but with significant localised problems	TREND:	Declining
PRINCIPAL VULNERABILITY:	Dumping	NEW ENTRY?:	No
OWNER TYPE:	Private	CONTACT:	Tammy Whitaker 01904 601880
SITE NAME:	Wortley Top Forge, Hunshelf / Thurgoland		
DESIGNATION:	Scheduled Monument, 3 LBs	LIST ENTRY NUMBER:	1018262
CONDITION:	Generally unsatisfactory with major localised problems	TREND:	Declining
PRINCIPAL VULNERABILITY:	Flooding	NEW ENTRY?:	No
OWNER TYPE:	Private	CONTACT:	Tammy Whitaker 01904 601880
SITE NAME:	Romano-British settlements at Finkle Street, Wort	ley	
DESIGNATION:	Scheduled Monument	LIST ENTRY NUMBER:	1004801
CONDITION:	Generally unsatisfactory with major localised problems	TREND:	Declining
PRINCIPAL VULNERABILITY:	Plant growth	NEW ENTRY?:	No
OWNER TYPE:			Tammy Whitaker 01904 601880
SITE NAME:	Water powered bloomery, iron forge and rolling n	nill at Low Forge, V	/ortley / Hunshelf
DESIGNATION:	Scheduled Monument	LIST ENTRY NUMBER:	1020626
CONDITION:	Extensive significant problems	TREND:	Declining
PRINCIPAL VULNERABILITY:	Collapse	NEW ENTRY?:	No
OWNER TYPE:	Private	CONTACT:	Tammy Whitaker 01904 601880
SITE NAME:	Elsecar		
DESIGNATION:	Conservation Area, 19 LBs, SM	NEW ENTRY?:	No
CONDITION:	Very bad	TREND:	Improving significantly
VULNERABILITY:	Low	CONTACT:	Tony Wiles (LPA) 01226 772 576

PRIORITY CATEGORIES

Immediate risk of further rapid deterioration or loss of fabric; no А

- B Immediate risk of further rapid deterioration or loss of fabric; solution agreed.
 C Slow decay; no solution agreed.

 D Slow decay; solution agreed but F not yet implemented.
 E Under repair or in fair to good repair, but no user lidentified; or under threat of vacancy with no obvious new user (applicable only to buildings capable of beneficial use) use).

Repair scheme in progress and (where applicable) end use or user identified; functionally redundant buildings with new use agreed but not yet implemented.

NOTE Last year's priority category is shown in brackets, otherwise 'New entry' is noted.

- CA Conservation Area LB Listed Building LPA Local Planning Authon NP National Park RPG Registered Park and 0 SM Scheduled Monumen UA Unitary Authority WHS World Heritage Site Conservation Area Listed Building Local Planning Authority National Park Registered Park and Garden Scheduled Monument

DONCASTER



SITE NAME:	Moat Hall ruins, Braithwell	Ruins of medieval monastic grange and post-medieval
DESIGNATION:	Scheduled Monument, LB grade II	dwelling, consisting of arched doorway and low walls, in poor repair.
CONDITION:	Very bad	
OCCUPANCY:	N/A	
PRIORITY CATEGORY:	B (A)	
OWNER TYPE:	Private	
LIST ENTRY NUMBER:	1012461	Contact: Tammy Whitaker 01904 601880

© English Heritage



	SITE NAME:	Stable to Hickleton Hall including the Stable Cottage and attached walls and gate piers, Hickleton Hall, Hickleton	Mid C18 stable block, now store and house with attached walls and gate piers. Possibly by James Paine, who designed Hickleton Hall, 1745-48, for Godfrey Wentworth. The stable block stands to the north of the Hall, which occupies
	DESIGNATION:	Listed Building grade II*, RPG grade II, CA	an elevated position towards the north end of the registered site. Repairs have been carried out to the roc and the building is now in fair condition, but disused.
	CONDITION:	Fair	-
	OCCUPANCY:	Vacant/not in use	
	PRIORITY CATEGORY:	F (E)	
	OWNER TYPE:	Charity (non-heritage)	
	LIST ENTRY NUMBER:	1151659	Contact: Tammy Whitaker 01904 601880

© English Heritage



A Gothic style church dating to 1827/9. It is constructed Christ Church, Thorne Road SITE NAME: from limestone ashlar with a slate roof and copper spire. It Listed Place of Worship grade has a four-stage south tower. Closed in 1989, it was DESIGNATION: II*, CA bought by Reachout Christian Fellowship in 1994. Ten years later and at significant cost, it opened again for CONDITION: Poor worship. Grant-aided remedial roof works and repairs to PRIORITY CATEGORY: falling internal ceiling plaster are underway following a grant F (C) offer in December 2012 under Repair Grants for Places of OWNER TYPE: Religious organisation Worship.

Contact: Tammy Whitaker 01904 601880

© English Heritage



	SITE NAME:	Church of St Peter, Warmsworth Road	Known as 'The White Church'. Consecrated in 1942 and mentioned in a wartime broadcast from Berlin by the
	DESIGNATION:	Listed Place of Worship grade II	notorious 'Lord Haw Haw'. Windows in poor condition.
1	CONDITION:	Poor	
	PRIORITY CATEGORY:	C (C)	
Ĩ	OWNER TYPE:	Religious organisation	
	LIST ENTRY NUMBER:	1096038	Contact: Tammy Whitaker 01904 601880

© English Heritage

	SITE NAME:	Church of St George, Church Lane, Doncaster	Major Victorian church, replacing the medieval parish church which was destroyed by fire. Several phases of
	DESIGNATION:	Listed Place of Worship grade I, CA	repair undertaken, but further work required to stonework, including central tower. Grant offered in December 2011 under Repair Grants for Places of
	CONDITION:	Poor	Worship and works underway.
	PRIORITY CATEGORY:	F (D)	
	OWNER TYPE:	Religious organisation	
	LIST ENTRY NUMBER:	1151447	Contact: Tammy Whitaker 01904 601880
ge			

© English Heritage

PRIORITY CATEGORIES

Immediate risk of further rapid deterioration or loss of fabric; no А

- solution agreed. Immediate risk of further rapid deterioration or loss of fabric; В solution agreed but not yet implemented.
- C Slow decay; no solution agreed.
- Slow decay; solution agreed but $\ \ F$ not yet implemented. Under repair or in fair to good repair, but no user identified; or under threat of vacancy with no

D

Е

LIST ENTRY NUMBER:

1286309

obvious new user (applicable only to buildings capable of beneficial use).

Repair scheme in progress and (where applicable) end use or user identified; functionally redundant buildings with new use agreed but not yet implemented.

NOTE Last year's priority category is shown in brackets, otherwise 'New entry' is noted.

CA LB LPA

ABBREVIATIONS

- Conservation Area Listed Building Local Planning Authority National Park NP RPG
- Registered Park and Garden Scheduled Monument SM

UA WHS Unitary Authority World Heritage Site

HERITAGE AT RISK 2013 / YORKSHIRE / DONCASTER

	SITE NAME:	Church of St Lawrence, Station Road, Hatfield	Norman church. C12 origin, C13 arcades, the rest mostly C15. Tower in poor condition.
	DESIGNATION:	Listed Place of Worship grade I, CA	
	CONDITION:	Poor	
	PRIORITY CATEGORY:	C (C)	
	OWNER TYPE:	Religious organisation	
	LIST ENTRY NUMBER:	1192628	Contact: Tammy Whitaker 01904 601880

© PCC

	SITE NAME:	Church of St Mary, Main Street, Sprotbrough and Cusworth	Medieval church, significant decay to medieval oak roofs. Grants offered in December 2011 and December 2012 for
	DESIGNATION:	Listed Place of Worship grade I, CA	two phases of roof repair under Repair Grants for Places of Worship. First phase complete: second phase underway.
	CONDITION:	Poor	
	PRIORITY CATEGORY:	F (D)	
	OWNER TYPE:	Religious organisation	
	LIST ENTRY NUMBER:	1192663	Contact: Tammy Whitaker 01904 601880

© PCC

SITE NAME:	Castle Hills motte and bailey castle, Langthwaite, Adwick le Street		
DESIGNATION:	Scheduled Monument	LIST ENTRY NUMBER:	1013654
CONDITION:	Generally unsatisfactory with major localised problems	TREND:	Declining
PRINCIPAL VULNERABILITY:	Vehicle damage/erosion - extensive	NEW ENTRY?:	No
OWNER TYPE:	Private	CONTACT:	Tammy Whitaker 01904 601880
SITE NAME:	Moat Hills moated site, Bentley		
DESIGNATION:	Scheduled Monument	LIST ENTRY NUMBER:	1013655
CONDITION:	Generally unsatisfactory with major localised problems	TREND:	Declining
PRINCIPAL VULNERABILITY:	Scrub/tree growth	NEW ENTRY?:	No
OWNER TYPE:	Private	CONTACT:	Tammy Whitaker 01904 601880
SITE NAME:	Site of St Helen's Chapel, Barnburgh		
DESIGNATION:	Scheduled Monument	LIST ENTRY NUMBER:	1004799
	Conorally, uportiofortom, with major localized		
CONDITION:	Generally unsatisfactory with major localised problems	TREND:	Declining
CONDITION: PRINCIPAL VULNERABILITY:		TREND: NEW ENTRY?:	Declining No
	problems		C C
PRINCIPAL VULNERABILITY:	problems Arable clipping	NEW ENTRY?:	No
PRINCIPAL VULNERABILITY: OWNER TYPE:	problems Arable clipping Private	NEW ENTRY?:	No
PRINCIPAL VULNERABILITY: OWNER TYPE: SITE NAME:	problems Arable clipping Private Manor Holt moated site, Bawtry	NEW ENTRY?: CONTACT:	No Tammy Whitaker 01904 601880
PRINCIPAL VULNERABILITY: OWNER TYPE: SITE NAME: DESIGNATION:	problems Arable clipping Private Manor Holt moated site, Bawtry Scheduled Monument Generally unsatisfactory with major localised	NEW ENTRY?: CONTACT: LIST ENTRY NUMBER:	No Tammy Whitaker 01904 601880 1012453

PRIORITY CATEGORIES

Immediate risk of further rapid deterioration or loss of fabric; no А

- B Immediate risk of further rapid deterioration or loss of fabric; solution agreed.
 C Slow decay; no solution agreed.

 D Slow decay; solution agreed but F not yet implemented.
 E Under repair or in fair to good repair, but no user lidentified; or under threat of vacancy with no obvious new user (applicable only to buildings capable of beneficial use) use).

Repair scheme in progress and (where applicable) end use or user identified; functionally redundant buildings with new use agreed but not yet implemented.

NOTE Last year's priority category is shown in brackets, otherwise 'New entry' is noted.

- CA Conservation Area LB Listed Building LPA Local Planning Authon NP National Park RPG Registered Park and 0 SM Scheduled Monumen UA Unitary Authority WHS World Heritage Site

 - Conservation Area Listed Building Local Planning Authority National Park Registered Park and Garden Scheduled Monument

HERITAGE AT RISK 2013 / YORKSHIRE / DONCASTER

SITE NAME:	Moat Hall moated site and site of external ancillary	v buildings, Braithwe	
DESIGNATION:	, Scheduled Monument, LB grade II	LIST ENTRY NUMBER:	1012461
CONDITION:	Generally satisfactory but with significant localised problems	TREND:	Improving
PRINCIPAL VULNERABILITY:	Collapse	NEW ENTRY?:	No
OWNER TYPE:	Private	CONTACT:	Tammy Whitaker 01904 601880
SITE NAME:	Roman fort at Robin Hood's Well, Burghwallis		
DESIGNATION:	Scheduled Monument	LIST ENTRY NUMBER:	1002930
CONDITION:	Extensive significant problems	TREND:	Declining
PRINCIPAL VULNERABILITY:	Arable ploughing	NEW ENTRY?:	No
OWNER TYPE:	Private	CONTACT:	Tammy Whitaker 01904 601880
SITE NAME:	Roman potteries 300yds (270m) north east of Ros	sington Bridge, Can	tley / Rossington
DESIGNATION:	Scheduled Monument	LIST ENTRY NUMBER:	1004787
CONDITION:	Generally satisfactory but with significant localised problems	TREND:	Declining
PRINCIPAL VULNERABILITY:	Other	NEW ENTRY?:	No
OWNER TYPE:	Private	CONTACT:	Tammy Whitaker 01904 601880
SITE NAME:	Edlington Wood Roman settlement, Edlington		
DESIGNATION:	Scheduled Monument LIST ENTRY NUMBER: 1004824		1004824
CONDITION:	Generally satisfactory but with significant localised _{TREND:} Declining problems		Declining
PRINCIPAL VULNERABILITY:	Metal detecting - unlicensed NEW ENTRY?: No		No
OWNER TYPE:	Private	CONTACT:	Tammy Whitaker 01904 601880
SITE NAME:	Moat Hill moated site, Fenwick		
DESIGNATION:	Scheduled Monument	LIST ENTRY NUMBER:	1011920
CONDITION:	Generally unsatisfactory with major localised problems	TREND:	Declining
PRINCIPAL VULNERABILITY:	Drainage/dewatering	NEW ENTRY?:	No
OWNER TYPE:			Tammy Whitaker 01904 601880
SITE NAME:	Castle Hill, Hampole		
DESIGNATION:	Scheduled Monument	LIST ENTRY NUMBER:	1004794
CONDITION:	Extensive significant problems	TREND:	Declining
PRINCIPAL VULNERABILITY:	Arable ploughing	NEW ENTRY?:	No
OWNER TYPE:	Private	CONTACT:	Tammy Whitaker 01904 601880
SITE NAME:	Icehouse 720m south east of Bath House Farm, Hi	gh Melton	
DESIGNATION:	Scheduled Monument, CA	LIST ENTRY NUMBER:	1020715
CONDITION:	Generally unsatisfactory with major localised problems	TREND:	Declining
PRINCIPAL VULNERABILITY:	' Vandalism NEW ENTRY?: No		
OWNER TYPE:	Private	CONTACT:	Tammy Whitaker 01904 601880

PRIORITY CATEGORIES

Immediate risk of further rapid deterioration or loss of fabric; no А

- B Immediate risk of further rapid deterioration or loss of fabric; solution agreed.
 C Slow decay; no solution agreed.

 D Slow decay; solution agreed but F not yet implemented.
 E Under repair or in fair to good repair, but no user lidentified; or under threat of vacancy with no obvious new user (applicable only to buildings capable of beneficial use) use).

Repair scheme in progress and (where applicable) end use or user identified; functionally redundant buildings with new use agreed but not yet implemented.

NOTE Last year's priority category is shown in brackets, otherwise 'New entry' is noted.

- CA Conservation Area LB Listed Building LPA Local Planning Authon NP National Park RPG Registered Park and 0 SM Scheduled Monumen UA Unitary Authority WHS World Heritage Site Conservation Area Listed Building Local Planning Authority National Park Registered Park and Garden Scheduled Monument

HERITAGE AT RISK 2013 / YORKSHIRE / DONCASTER

SITE NAME:	Earthworks on Sutton Common, Norton		
DESIGNATION:	Scheduled Monument	LIST ENTRY NUMBER:	1004816
CONDITION:	Generally satisfactory but with significant localised problems	TREND:	Declining
PRINCIPAL VULNERABILITY:	Drainage/dewatering	NEW ENTRY?:	No
OWNER TYPE:	Private	CONTACT:	Tammy Whitaker 01904 601880
SITE NAME:	Rossington Roman fort, Rossington		
DESIGNATION:	Scheduled Monument	LIST ENTRY NUMBER:	1004823
CONDITION:	Extensive significant problems	TREND:	Declining
PRINCIPAL VULNERABILITY:	Arable ploughing	NEW ENTRY?:	No
OWNER TYPE:	Private	CONTACT:	Tammy Whitaker 01904 601880
SITE NAME:	Thorpe in Balne moated site, chapel and fishpond,	Thorpe in Balne	
DESIGNATION:	Scheduled Monument, LB grade II*	LIST ENTRY NUMBER:	1012111
CONDITION:	Generally satisfactory but with significant localised problems	TREND:	Declining
PRINCIPAL VULNERABILITY:	Drainage/dewatering	NEW ENTRY?:	No
OWNER TYPE:	Private	CONTACT:	Tammy Whitaker 01904 601880
SITE NAME:	Tickhill Castle, Tickhill		
DESIGNATION:	Scheduled Monument, CA	LIST ENTRY NUMBER:	1004828
CONDITION:	Extensive significant problems	TREND:	Declining
PRINCIPAL VULNERABILITY: Collapse NEW ENTRY?:		NEW ENTRY?:	No
OWNER TYPE:	Other	CONTACT:	Tammy Whitaker 01904 601880
site name:	Hatfield High Street, Hatfield		
DESIGNATION:	Conservation Area, 11 LBs NEW ENTRY?:		No
CONDITION:	Very bad	TREND:	No significant change
VULNERABILITY:	Medium	CONTACT:	Malcolm Thomas (LPA) 01302 73519
SITE NAME:	Marr		
DESIGNATION:	Conservation Area, 6 LBs	NEW ENTRY?:	No
CONDITION:	Very bad	TREND:	Deteriorating
VULNERABILITY:	High	CONTACT:	Malcolm Thomas (LPA) 01302 73519
SITE NAME:	St George's, Doncaster		
DESIGNATION:	Conservation Area, 2 LBs, SM	NEW ENTRY?:	No
CONDITION:	Very bad	TREND:	No significant change
VULNERABILITY:	Medium	CONTACT:	Malcolm Thomas (LPA) 01302 73519
SITE NAME:	Thorne Central, Thorne		
DESIGNATION:	Conservation Area, 15 LBs, SM	NEW ENTRY?:	No
CONDITION:	Very bad	TREND:	Deteriorating
VULNERABILITY:	Medium	CONTACT:	Malcolm Thomas (LPA) 01302 73519
SITE NAME:	Thorne Road, Doncaster		
DESIGNATION:	Conservation Area, LB grade II	NEW ENTRY?:	No
CONDITION:	Poor	TREND:	Deteriorating
			Malcolm Thomas (LPA) 01302 73519

PRIORITY CATEGORIES

Immediate risk of further rapid deterioration or loss of fabric; no А

B Immediate risk of further rapid deterioration or loss of fabric; solution agreed.
 C Slow decay; no solution agreed.

 D Slow decay; solution agreed but F not yet implemented.
 E Under repair or in fair to good repair, but no user lidentified; or under threat of vacancy with no obvious new user (applicable only to buildings capable of beneficial use) use).

Repair scheme in progress and (where applicable) end use or user identified; functionally redundant buildings with new use agreed but not yet implemented.

NOTE Last year's priority category is shown in brackets, otherwise 'New entry' is noted.

- CA Conservation Area LB Listed Building LPA Local Planning Authon NP National Park RPG Registered Park and 0 SM Scheduled Monumen UA Unitary Authority WHS World Heritage Site
- Conservation Area Listed Building Local Planning Authority National Park Registered Park and Garden Scheduled Monument

HERITAGE AT RISK 2013 / YORKSHIRE / DONCASTER / PEAK DISTRICT (NP) / ROTHERHAM

SITE NAME:	Woodlands		
DESIGNATION:	Conservation Area, 26 LBs	NEW ENTRY?:	No
CONDITION:	Very bad	TREND:	Deteriorating
VULNERABILITY:	Medium	CONTACT:	Malcolm Thomas (LPA) 01302 735199

PEAK DISTRICT (NP)

× /			
SITE NAME:	Bailey Hill motte and bailey castle, High Bradfield, Bradfield, Sheffield		
DESIGNATION:	Scheduled Monument, part in CA LIST ENTRY NUMBER: 1013217		
CONDITION:	Generally unsatisfactory with major localised problems	TREND:	Declining
PRINCIPAL VULNERABILITY:	Plant growth	NEW ENTRY?:	No
OWNER TYPE:	Private CONTACT: Tammy Whitaker 01904 601		Tammy Whitaker 01904 601880
SITE NAME:	Castle Hill motte and bailey castle, High Bradfield, B	Bradfield, Sheffield	
DESIGNATION:	Scheduled Monument	LIST ENTRY NUMBER:	1017612
CONDITION:	Generally satisfactory but with significant localised _{TREND:}		Declining
PRINCIPAL VULNERABILITY:	Animal burrowing - moderate NEW ENTRY?: No		No
OWNER TYPE:	Local authority CONTACT: Tammy Whitaker 0190		Tammy Whitaker 01904 601880
SITE NAME:	Cowell Flat prehistoric field system, 350m south eas	st of Mortimer Ho	use, Bradfield, Sheffield
DESIGNATION:	Scheduled Monument LIST ENTRY NUMBER: 1017833		1017833
CONDITION:	Generally unsatisfactory with major localised TREND: Declining problems		Declining
PRINCIPAL VULNERABILITY:	Plant growth NEW ENTRY?: No		
OWNER TYPE:	Local authority CONTACT: Tammy Whitaker 01904 601880		Tammy Whitaker 01904 601880

ROTHERHAM

	SITE NAME:	25 and 27, High Street, Rotherham	Known as The Three Cranes. Late medieval house. Signs c structural decay, faulty rainwater goods.
	DESIGNATION:	Listed Building grade II*	
	CONDITION:	Poor	
ety Store S-MART was	OCCUPANCY:	Vacant/not in use	
	PRIORITY CATEGORY:	C (C)	
	OWNER TYPE:	Private	
etropolitan Borough	LIST ENTRY NUMBER:	1132712	Contact: Tammy Whitaker 01904 601880

© Rotherham Metr Council



	SITE NAME:	Keppels Column, Admirals Crest, Thorpe Common	Monumental column built 1773-80. Now on the edge of Wentworth Woodhouse Estate. The building is closed to
	DESIGNATION:	Listed Building grade II*, RPG grade II*	the public, although emergency repairs have been carried out to the viewing platform and stairwell. There are significant structural cracks and stonework erosion. The
	CONDITION:	Poor	internal staircase is unsafe.
l	OCCUPANCY:	N/A	
	PRIORITY CATEGORY:	C (C)	
	OWNER TYPE:	Local authority	
	LIST ENTRY NUMBER:	1314632	Contact: Tammy Whitaker 01904 601880

PRIORITY CATEGORIES

© English Heritage

- Immediate risk of further rapid deterioration or loss of fabric; no А
- Immediate risk of further rapid deterioration or loss of fabric; solution agreed but not yet В implemented.
- C Slow decay; no solution agreed.

use).

D Slow decay; solution agreed but F not yet implemented.
 E Under repair or in fair to good repair, but no user identified; or under threat of vacancy with no obvious new user (applicable only to buildings capable of beneficial use)

Repair scheme in progress and (where applicable) end use or user identified; functionally redundant buildings with new use agreed but not yet implemented.

NOTE Last year's priority category is shown in brackets, otherwise 'New entry' is noted.

- CA Conservation Area LB Listed Building LPA Local Planning Authon NP National Park RPG Registered Park and 0 SM Scheduled Monumen UA Unitary Authority WHS World Heritage Site
 - Conservation Area Listed Building Local Planning Authority National Park Registered Park and Garden Scheduled Monument

HERITAGE AT RISK 2013 / YORKSHIRE / ROTHERHAM

	SITE NAME:	Thorpe Salvin Old Hall (ruins of), Ladyfield Road, Thorpe Salvin	Gatehouse and imposing three storey south facade of mid C16 stone-built mansion built by Henry Sanford (died 1582) standing in an open courtyard. Grant has been
	DESIGNATION:	Scheduled Monument and Listed Buildings - 2 grade II*	offered for a condition survey.
T SELECTION OF	CONDITION:	Poor	
and the second s	OCCUPANCY:	N/A	
and the second	PRIORITY CATEGORY:	C (C)	
© English Heritage	OWNER TYPE:	Private	
	LIST ENTRY NUMBER:	1004788 and 1286372; 1314668	Contact: Tammy Whitaker 01904 601880

Sector Contraction of the sector of the sect
and the second s
and the second sec
Start Aller
The second se
I DE LA REAL PROPERTY AND
and the second sec
Contraction of the second s
and the second se
A REAL PROPERTY AND A REAL
and the second sec

© English Heritage

© English Heritage

SITE NAME:	Camellia House, Wentworth Woodhouse, Wentworth	Early C19 conservatory incorporating mid C18 section to rear, situated approx 400 metres south west of the house
DESIGNATION:	Listed Building grade II*, RPG grade II*	in the C18 and C19 gardens. Built as part of the Wentworth Estate. Set within park remodelled by Humphry Repton in the early 1790s. The condition of the
CONDITION:	Poor	Camellia House has deteriorated, in part due to vandalism and the roof and glazing are in poor condition.
OCCUPANCY:	Vacant/not in use	
PRIORITY CATEGORY:	C (New entry)	
OWNER TYPE:	Private	
LIST ENTRY NUMBER:	1286162	Contact: Tammy Whitaker 01904 601880



	SITE NAME:	Stable block and riding school, Wentworth Woodhouse, Wentworth	Stable block and riding school, 1760s, situated approximately 300 metres north west of the house
	DESIGNATION:	Listed Building grade I, RPG grade II*	
	CONDITION:	Fair	
	OCCUPANCY:	Vacant/not in use	
	PRIORITY CATEGORY:	E (E)	
	OWNER TYPE:	Private	
	LIST ENTRY NUMBER:	1203779	Contact: Tammy Whitaker 01904 601880

and the	SITE NAME:	Church of All Saints, Church Street, Wath Upon Dearne	Church with north arcades and lower part of tower dating to C12. Nave and chancel rebuilt and added to in C13 and
Se Charles	DESIGNATION:	Listed Place of Worship grade I	C14 and tower heightened in C14 or C15. Roofs, high- level masonry and rainwater goods in poor condition.
- Contraction	CONDITION:	Poor	Grant offered in December 2012 under Repair Grants for Places of Worship.
Carl Sheet in the	PRIORITY CATEGORY:	D (New entry)	
Rea The	OWNER TYPE:	Religious organisation	
	LIST ENTRY NUMBER:	1132786	Contact: Tammy Whitaker 01904 601880

© English Heritage

r.	SITE NAME:	Church of St Leonard, Doncaster Road, Thrybergh	Medieval church with fine monuments. Roofs in poor condition. Two phases of grant offered in December 2010
4 85 (MA)	DESIGNATION:	Listed Place of Worship grade II*	and December 2012 under Repair Grants for Places of Worship for repair. First phase almost complete and second phase in project development.
-	CONDITION:	Poor	
	PRIORITY CATEGORY:	F (D)	
	OWNER TYPE:	Religious organisation	
	LIST ENTRY NUMBER:	32783	Contact: Tammy Whitaker 01904 601880

© PCC

PRIORITY CATEGORIES

Immediate risk of further rapid deterioration or loss of fabric; no А

- Immediate risk of further rapid deterioration or loss of fabric; solution agreed but not yet В implemented.
- C Slow decay; no solution agreed.

 D Slow decay; solution agreed but F not yet implemented.
 E Under repair or in fair to good repair, but no user identified; or under threat of vacancy with no obvious new user (applicable only to buildings capable of beneficial use) use).

Repair scheme in progress and (where applicable) end use or user identified; functionally redundant buildings with new use agreed but not yet implemented.

NOTE Last year's priority category is shown in brackets, otherwise 'New entry' is noted.

- CA Conservation Area LB Listed Building LPA Local Planning Authon NP National Park RPG Registered Park and 0 SM Scheduled Monumen UA Unitary Authority WHS World Heritage Site
 - Conservation Area Listed Building Local Planning Authority National Park Registered Park and Garden Scheduled Monument

HERITAGE AT RISK 2013 / YORKSHIRE / ROTHERHAM

	SITE NAME:	Church of St Peter and St Paul, Todwick	Medieval church with CII nave, CI4 chancel and CI5 tower with CI8 and CI9 alterations. Tower parapets and
and the second	DESIGNATION:	Listed Place of Worship grade II*	pinnacles in poor condition.
All she star	CONDITION:	Poor	
	PRIORITY CATEGORY:	C (C)	
11	OWNER TYPE:	Religious organisation	
	LIST ENTRY NUMBER:	1151903	Contact: Tammy Whitaker 01904 601880

© PCC

SITE NAME:	Kimberworth motte and bailey castle		
DESIGNATION:	Scheduled Monument	LIST ENTRY NUMBER:	1013469
CONDITION:	Generally unsatisfactory with major localised problems	TREND:	Declining
PRINCIPAL VULNERABILITY:	Dumping	NEW ENTRY?:	No
OWNER TYPE:	Private	CONTACT:	Tammy Whitaker 01904 601880
SITE NAME:	Roman Ridge: section 110yds (100m) long, 450yds	(410m) NNE of Ki	mberworth Park Farm
DESIGNATION:	Scheduled Monument	LIST ENTRY NUMBER:	1004835
CONDITION:	Generally satisfactory but with minor localised problems	TREND:	Declining
PRINCIPAL VULNERABILITY:	Scrub/tree growth	NEW ENTRY?:	No
OWNER TYPE:	Private	CONTACT:	Tammy Whitaker 01904 601880
SITE NAME:	Roman Ridge: section 300yds (270m) long north o	f Birchwood (east c	of Chemical Cottages)
DESIGNATION:	Scheduled Monument	LIST ENTRY NUMBER:	1004813
CONDITION:	Generally satisfactory but with significant localised problems	TREND:	Declining
PRINCIPAL VULNERABILITY:	Arable clipping	NEW ENTRY?:	No
OWNER TYPE:	Private	CONTACT:	Tammy Whitaker 01904 601880
site name:	Roman Ridge: section 400yds (370m) long from Hi	ll Top Lane to Little	e Common Lane
DESIGNATION:	Scheduled Monument	LIST ENTRY NUMBER:	1004808
CONDITION:	Generally satisfactory but with significant localised problems	TREND:	Declining
PRINCIPAL VULNERABILITY:	Visitor erosion - moderate	NEW ENTRY?:	No
OWNER TYPE:	Local authority	CONTACT:	Tammy Whitaker 01904 601880
SITE NAME:	Roman Ridge: section 400yds (370m) long in Wath	Wood	
DESIGNATION:	Scheduled Monument	LIST ENTRY NUMBER:	1004811
CONDITION:	Generally satisfactory but with significant localised problems	TREND:	Declining
PRINCIPAL VULNERABILITY:	Vehicle damage/erosion - moderate	NEW ENTRY?:	No
OWNER TYPE:	Local authority	CONTACT:	Tammy Whitaker 01904 601880
SITE NAME:	Roman Ridge: south east of Hill Top (section 700y	ds (660m) long, Me	adowhall Road to Hill Top)
DESIGNATION:	Scheduled Monument	LIST ENTRY NUMBER:	1004807
CONDITION:	Generally satisfactory but with significant localised problems	TREND:	Declining
PRINCIPAL VULNERABILITY:	Deterioration - in need of management	NEW ENTRY?:	No
OWNER TYPE:	Local authority	CONTACT:	Tammy Whitaker 01904 601880

PRIORITY CATEGORIES

Immediate risk of further rapid deterioration or loss of fabric; no А

B Immediate risk of further rapid deterioration or loss of fabric; solution agreed.
 C Slow decay; no solution agreed.

 D Slow decay; solution agreed but F not yet implemented.
 E Under repair or in fair to good repair, but no user lidentified; or under threat of vacancy with no obvious new user (applicable only to buildings capable of beneficial use) use).

Repair scheme in progress and (where applicable) end use or user identified; functionally redundant buildings with new use agreed but not yet implemented.

NOTE Last year's priority category is shown in brackets, otherwise 'New entry' is noted.

- CA Conservation Area LB Listed Building LPA Local Planning Authon NP National Park RPG Registered Park and 0 SM Scheduled Monumen UA Unitary Authority WHS World Heritage Site
 - Conservation Area Listed Building Local Planning Authority National Park Registered Park and Garden Scheduled Monument

HERITAGE AT RISK 2013 / YORKSHIRE / ROTHERHAM

SITE NAME:	Swinton Pottery (The Rockingham Works), 310m	and 120m north we	est of Keeper's Cottage
DESIGNATION:	Scheduled Monument, LB grade II*	LIST ENTRY NUMBER:	1020067
CONDITION:	Generally unsatisfactory with major localised problems	TREND:	Declining
PRINCIPAL VULNERABILITY:	Natural erosion - moderate	NEW ENTRY?:	No
OWNER TYPE:	Private	CONTACT:	Tammy Whitaker 01904 601880
SITE NAME:	Roman Ridge (Roman road): section 135yds (120m	n) long, east of Hoo	ber House, Brampton Bierlow
DESIGNATION:	Scheduled Monument	LIST ENTRY NUMBER:	1004830
CONDITION:	Generally unsatisfactory with major localised problems	TREND:	Declining
PRINCIPAL VULNERABILITY:	Arable clipping	NEW ENTRY?:	No
OWNER TYPE:	Private	CONTACT:	Tammy Whitaker 01904 601880
SITE NAME:	Roman Ridge: section 300yds (270m) long on Birch	ncliff Bank, Brampto	n Bierlow
DESIGNATION:	Scheduled Monument	LIST ENTRY NUMBER:	1004809
CONDITION:	Generally satisfactory but with significant localised problems	TREND:	Declining
PRINCIPAL VULNERABILITY:	Arable clipping	NEW ENTRY?:	No
OWNER TYPE:	Private	CONTACT:	Tammy Whitaker 01904 601880
SITE NAME:	Roman Ridge: section 400yds (370m) long south o	f Abdy Farm, Bramp	oton Bierlow
DESIGNATION:	Scheduled Monument	LIST ENTRY NUMBER:	1004810
CONDITION:	Generally unsatisfactory with major localised problems	TREND:	Declining
PRINCIPAL VULNERABILITY:	Arable clipping	NEW ENTRY?:	No
OWNER TYPE:	Private	CONTACT:	Tammy Whitaker 01904 601880
SITE NAME:	Roman Ridge: section 330yds (300m) long, south c	of Dog Kennel Pond	, Wentworth Park, Wentworth
DESIGNATION:	Scheduled Monument, RPG grade II*	LIST ENTRY NUMBER:	1004833
CONDITION:	Extensive significant problems	TREND:	Declining
PRINCIPAL VULNERABILITY:	Arable ploughing	NEW ENTRY ?:	No
OWNER TYPE:	Private	CONTACT:	Tammy Whitaker 01904 601880
SITE NAME:	Roman Ridge: section 500yds (460m) long, north c	of Dog Kennel Pond	, Wentworth Park, Wentworth
DESIGNATION:	Scheduled Monument, RPG grade II*	LIST ENTRY NUMBER:	1004832
CONDITION:	Generally unsatisfactory with major localised problems	TREND:	Declining
PRINCIPAL VULNERABILITY:	Stock erosion - extensive	NEW ENTRY?:	No
OWNER TYPE:	Private	CONTACT:	Tammy Whitaker 01904 601880
SITE NAME:	Doncaster Road, Rotherham Town Centre		
DESIGNATION:	Conservation Area	NEW ENTRY?:	No
CONDITION:	Very bad	TREND:	Deteriorating
VULNERABILITY:	Medium	CONTACT:	Jonathan Bell (LPA) 01709 823811
SITE NAME:	Greasborough, Rotherham Urban		
DESIGNATION:	Conservation Area	NEW ENTRY?:	No
CONDITION:	Very bad	TREND:	Improving
VULNERABILITY:	Low	CONTACT:	Jonathan Bell (LPA) 01709 823811

PRIORITY CATEGORIES

Immediate risk of further rapid deterioration or loss of fabric; no А

B Immediate risk of further rapid deterioration or loss of fabric; solution agreed.
 C Slow decay; no solution agreed.

D Slow decay; solution agreed but F not yet implemented.
 E Under repair or in fair to good repair, but no user lidentified; or under threat of vacancy with no obvious new user (applicable only to buildings capable of beneficial use)

use).

Repair scheme in progress and (where applicable) end use or user identified; functionally redundant buildings with new use agreed but not yet implemented.

NOTE Last year's priority category is shown in brackets, otherwise 'New entry' is noted.

- CA Conservation Area LB Listed Building LPA Local Planning Authon NP National Park RPG Registered Park and 0 SM Scheduled Monumen UA Unitary Authority WHS World Heritage Site Conservation Area Listed Building Local Planning Authority National Park Registered Park and Garden Scheduled Monument

HERITAGE AT RISK 2013 / YORKSHIRE / ROTHERHAM / SHEFFIELD

SITE NAME:	Rotherham Town Centre		
DESIGNATION:	Conservation Area	NEW ENTRY?:	No
CONDITION:	Very bad	TREND:	Improving
VULNERABILITY:	JLNERABILITY: Low		Jonathan Bell (LPA) 01709 823811
SITE NAME:	Wales, Rotherham South		
SITE NAME: DESIGNATION:	Wales, Rotherham South Conservation Area	NEW ENTRY?:	No
		NEW ENTRY?: TREND:	No Deteriorating

SHEFFIELD

	SITE NAME:	Entrance Gateway to Green Lane Works, Green Lane	Imposing entrance gateway, dated 1860, incorporating a tripartite triumphal arch flanked by relief panels depicting
	DESIGNATION:	Listed Building grade II*	"Art" and "Industry" and topped with a pediment and cupola with clock stage and lantern. Rear masonry range,
	CONDITION:	Very bad	roofs and rainwater goods are in very poor condition and water ingress has caused internal timbers to decay. Grant
N.	OCCUPANCY:	Vacant/not in use	application submitted for funding towards investigative
	PRIORITY CATEGORY:	B (New entry)	works and urgent repairs.
	OWNER TYPE:	Commercial company	
	LIST ENTRY NUMBER:	1255044	Contact: Tammy Whitaker 01904 601880

© English Heritage

© English Heritage



	SITE NAME:	Gateway and adjoining walls at garden entrance to Oakes Park, Norton	Early C18 and early C19 gateway with ornamental iron gates leading to C18 gardens. The gates are rusty and the gate piers are in poor condition. The park is also at risk.
	DESIGNATION:	Listed Building grade II*, RPG grade II	
	CONDITION:	Poor	
	OCCUPANCY:	N/A	
	PRIORITY CATEGORY:	C (C)	
	OWNER TYPE:	Private	
	LIST ENTRY NUMBER:	1271161	Contact: Tammy Whitaker 01904 601880

Leah's Yard, 20-22, Cambridge

Street, Sheffield

Vacant/not in use

Local authority

Poor

D (D)

Listed Building grade II*



© English Heritage



	LIST ENTRY NUMBER:	1247012	Contact: Tammy Whitaker 01904 601880
	SITE NAME:	Nonconformist Chapel, General Cemetery, Cemetery Road, Sheffield	Cemetery chapel built in circa 1836. Lead has been stolen from the roof and not reinstated, risking further structural deterioration. Fundraising is in progress to restore the
	DESIGNATION:	Listed Building grade II*, RPG grade II*	building and open it to the public.
	CONDITION:	Poor	
H	OCCUPANCY:	Vacant/not in use	
	PRIORITY CATEGORY:	B (A)	
	OWNER TYPE:	Charity (heritage)	
	LIST ENTRY NUMBER:	1247073	Contact: Tammy Whitaker 01904 601880

been agreed.

PRIORITY CATEGORIES

- Immediate risk of further rapid deterioration or loss of fabric; no А
- solution agreed. Immediate risk of further rapid deterioration or loss of fabric; В solution agreed but not yet implemented.
- C Slow decay; no solution agreed.
- Slow decay; solution agreed but F not yet implemented. D Under repair or in fair to good repair, but no user identified; or under threat of vacancy with no Е obvious new user (applicable only to buildings capable of beneficial use).

Repair scheme in progress and (where applicable) end use or user identified; functionally redundant buildings with new use agreed but not yet implemented.

NOTE Last year's priority category is shown in brackets, otherwise 'New entry' is noted.

Mid C19 cutlery/silversmithing works, with late C19

alterations. General decay, some fire damage. Use for shops and food/drink use agreed and included in "New Retail Quarter" proposals. The scope of urgent repairs has

- CA LB LPA
- Conservation Area Listed Building Local Planning Authority National Park
- NP RPG
- Registered Park and Garden Scheduled Monument SM
- UA WHS
 - Unitary Authority World Heritage Site

	SITE NAME:	Loxley United Reformed Church, Loxley Road, Bradfield	Former church, 1787. Closed in 1994. Recently suffered from further vandalism, condition deteriorating.
	DESIGNATION:	Listed Building grade II*	
	CONDITION:	Poor	
	OCCUPANCY:	Vacant/not in use	
	PRIORITY CATEGORY:	C (C)	
L. Harris	OWNER TYPE:	Private	
	LIST ENTRY NUMBER:	1314565	Contact: Tammy Whitaker 01904 601880

© English Heritage

	SITE NAME:	Seventh Day Adventist Church adjoining school and boundary wall, Andover Street	Victorian chapel, now Seventh Day Adventist Church. Roofs and rainwater goods in poor condition.
	DESIGNATION:	Listed Place of Worship grade II	
	CONDITION:	Poor	
	PRIORITY CATEGORY:	C (C)	
	OWNER TYPE:	Religious organisation	
	LIST ENTRY NUMBER:	1246453	Contact: Tammy Whitaker 01904 601880
© English Heritage			

Parish church in the Gothic Revival style dating to 1869, SITE NAME: Church of St Mary, Howard with vestry added in 1928. Roof coverings and rainwater Road, Sheffield goods are in poor condition and water ingress has DESIGNATION: Listed Place of Worship grade II damaged internal finishes. Some glazing is in poor condition. Grant offered in March 2013 under Repair Grants for Places of Worship. CONDITION: Poor PRIORITY CATEGORY: D (New entry) OWNER TYPE: Religious organisation LIST ENTRY NUMBER: 1270449 Contact: Tammy Whitaker 01904 601880

© English Heritage

	SITE NAME:	Church of St Paul, Wordsworth Avenue, Sheffield	1960s church by Basil Spence. Repairs carried out to body of church, but extensive repair needed to the concrete
	DESIGNATION:	Listed Place of Worship grade II*	cloisters which extend from the front of the church. Some grant-aided repairs offered in March 2009 under Repair
	CONDITION:	Poor	grant-aided repairs offered in March 2009 under Repair Grants for Places of Worship have been completed. Further phases are required.
	PRIORITY CATEGORY:	B (B)	
	OWNER TYPE:	Religious organisation	
	LIST ENTRY NUMBER:	1376605	Contact: Tammy Whitaker 01904 601880

© English Heritage

STE NAME:Roma Ridge: section 600yds (550m) long betwer - June (now - June - Street) and Types Street)DEGIONATION:Scheduled MonumentINTENTIN NUMBER10480Gcondition:Generally unsatisfactory with major localised problemsTREND:DecliningPRINCIPAL VULNERABILITY:Visitor erosion - moderateNEW ENTRY:Nooffens:List AutorityConstract:Tampy Whitaker 01904 6018800STE NAME:List AutorityConstract:June - Street					
CONDITION:Generally unsatisfactory with major localised problemsTREND:DecliningPRINCIPAL VULNERABILITY:Visitor erosion - moderateNEW ENTRY?:NoOWNER TYPE:Local authorityCONTACT:Tammy Whitaker 01904 601880SITE NAME:Little Matlock rolling mill immediately south and east of Olive Terrace, BradfieldIo19857DESIGNATION:Scheduled Monument, LB grade II*IIST ENTRY NUMBER:1019857conDITION:Generally unsatisfactory with major localised problemsTREND:DecliningPRINCIPAL VULNERABILITY:OtherNEW ENTRY?:No	SITE NAME:	Roman Ridge: section 600yds (550m) long between Jenkin Lane (now Road) and Tylers Street			
CONDITION:problemsproblemsPrincipal vullerability:DecliningPRINCIPAL VULNERABILITY:Visitor erosion - moderateNEW ENTRY?:NoOWNER TYPE:Local authorityCONTACT:Tammy Whitaker 01904 601880SITE NAME:Little Matlock rolling mill immediately south and east of Olive Terrace, BradfieldDesignation:Scheduled Monument, LB grade II*LIST ENTRY NUMBER:1019857CONDITION:Generally unsatisfactory with major localised problemsTREND:DecliningPRINCIPAL VULNERABILITY:OtherNEW ENTRY?:No	DESIGNATION:	Scheduled Monument	LIST ENTRY NUMBER:	1004806	
OWNER TYPE:Local authorityCONTACT:Tammy Whitaker 01904 601880SITE NAME:Little Matlock rolling mill immediately south and east of Olive Terrace, BradfieldDESIGNATION:Scheduled Monument, LB grade II*IST ENTRY NUMBER:CONDITION:Generally unsatisfactory with major localised problemsTREND:DecliningPRINCIPAL VULNERABILITY:OtherNEW ENTRY?No	CONDITION:		TREND:	Declining	
SITE NAME: Little Matlock rolling mill immediately south and east of Olive Terrace, Bradfield DESIGNATION: Scheduled Monument, LB grade II* IST ENTRY NUMBER: 1019857 coNDITION: Generally unsatisfactory with major localised problems TREND: Declining PRINCIPAL VULNERABILITY: Other NEW ENTRY?: No	PRINCIPAL VULNERABILITY:	Visitor erosion - moderate	NEW ENTRY?:	No	
DESIGNATION:Scheduled Monument, LB grade II*LIST ENTRY NUMBER:1019857CONDITION:Generally unsatisfactory with major localised problemsTREND:DecliningPRINCIPAL VULNERABILITY:OtherNEW ENTRY?:No	OWNER TYPE:	Local authority	CONTACT:	Tammy Whitaker 01904 601880	
CONDITION: Generally unsatisfactory with major localised problems TREND: Declining PRINCIPAL VULNERABILITY: Other NEW ENTRY?: No					
problems INEND: Declining PRINCIPAL VULNERABILITY: Other NEW ENTRY: No	SITE NAME:	Little Matlock rolling mill immediately south and eas	st of Olive Terrace	, Bradfield	
		с ,			
OWNER TYPE: Private CONTACT: Tammy Whitaker 01904 601880	DESIGNATION:	Scheduled Monument, LB grade II* Generally unsatisfactory with major localised	LIST ENTRY NUMBER:	1019857	
	DESIGNATION: CONDITION:	Scheduled Monument, LB grade II* Generally unsatisfactory with major localised problems	LIST ENTRY NUMBER: TREND:	1019857 Declining	

PRIORITY CATEGORIES

Immediate risk of further rapid deterioration or loss of fabric; no А

solution agreed. Immediate risk of further rapid deterioration or loss of fabric; В solution agreed but not yet implemented.

C Slow decay; no solution agreed.

Slow decay; solution agreed but F not yet implemented. Under repair or in fair to good repair, but no user identified; or under threat of vacancy with no

D

Е

use).

obvious new user (applicable only to buildings capable of beneficial

Repair scheme in progress and (where applicable) end use or user identified; functionally redundant buildings with new use agreed but not yet implemented.

NOTE Last year's priority category is shown in brackets, otherwise 'New entry' is noted.

ABBREVIATIONS

CA LB

- LPA
- Conservation Area Listed Building Local Planning Authority National Park NP RPG
 - Registered Park and Garden Scheduled Monument
- SM

UA Unitary Authority WHS World Heritage Site

SITE NAME:	Handlands Romano-British settlement, 460m south	west of Woodseat	ts Farm, Ecclesfield
DESIGNATION:	Scheduled Monument	LIST ENTRY NUMBER:	1017835
CONDITION:	Generally satisfactory but with significant localised problems	TREND:	Declining
PRINCIPAL VULNERABILITY:	Visitor erosion - extensive	NEW ENTRY?:	No
OWNER TYPE:	Private	CONTACT:	Tammy Whitaker 01904 601880
SITE NAME:	Willow Garth moated site and fishpond, Ecclesfield	l, Ecclesfield	
designation:	Scheduled Monument	LIST ENTRY NUMBER:	1012477
CONDITION:	Generally satisfactory but with significant localised problems	TREND:	Declining
PRINCIPAL VULNERABILITY:	Scrub/tree growth	NEW ENTRY?:	No
OWNER TYPE:	Private	CONTACT:	Tammy Whitaker 01904 601880
SITE NAME:	Mousehole Forge, Malin Bridge		
DESIGNATION:	Scheduled Monument, LB grade II	LIST ENTRY NUMBER:	1004804
CONDITION:	Generally unsatisfactory with major localised problems	TREND:	Declining
PRINCIPAL VULNERABILITY:	Scrub/tree growth	NEW ENTRY?:	No
OWNER TYPE:	Private	CONTACT:	Tammy Whitaker 01904 601880
SITE NAME:	Iron Age and Roman quern workings on Wharnclif	fe Rocks, Stocksbri	dge
DESIGNATION:	Scheduled Monument	LIST ENTRY NUMBER:	1004802
	Generally unsatisfactory with major localised		De aliaia a
CONDITION:	problems	TREND:	Declining
CONDITION: PRINCIPAL VULNERABILITY:		NEW ENTRY?:	No

	SITE NAME:	Oakes Park, Sheffield	Gardens and pleasure grounds with early to mid C18
	DESIGNATION:	Registered Park and Garden grade II, 9 LBs	CI9 date. Park and gardens compromised by multiple use, condition of park is poor and listed structures in very poor
	CONDITION:	Extensive significant problems	condition.
	VULNERABILITY:	High	
	TREND:	Declining	
	NEW ENTRY ?:	No	
© English Heritage	OWNER TYPE:	Mixed, multiple owners	
	LIST ENTRY NUMBER:	1001160	Contact: Tammy Whitaker 01904 601880



© English Heritage

	SITE NAME:	Sheffield General Cemetery	Cemetery of 1836 designed by Sheffield architect Samuel
	DESIGNATION:	Registered Park and Garden grade II*, 9 LBs	Worth (fl.1830) with a chapel, catacombs and a cemetery office, and a layout which makes dramatic use of a quarried hillside site. An extension of 1846 for Anglican burials, laid
	CONDITION:	Generally unsatisfactory with major localised problems	out by Robert Marnock (1800-89). The cemetery retains both its Anglican and Non-conformist chapels (listed grade II*) the latter a building at risk. Site managed by The Friends
	VULNERABILITY:	High	of Sheffield General Cemetery.
Contraction of the	TREND:	Declining	
	NEW ENTRY?:	No	
	OWNER TYPE:	Local authority, multiple owners	
	LIST ENTRY NUMBER:	1001391	Contact: Tammy Whitaker 01904 601880

PRIORITY CATEGORIES

- Immediate risk of further rapid deterioration or loss of fabric; no А
- B Immediate risk of further rapid deterioration or loss of fabric; solution agreed.
 C Slow decay; no solution agreed.

 D Slow decay; solution agreed but F not yet implemented.
 E Under repair or in fair to good repair, but no user identified; or under threat of vacancy with no obvious new user (applicable only to buildings capable of beneficial use) use).

Repair scheme in progress and (where applicable) end use or user identified; functionally redundant buildings with new use agreed but not yet implemented.

NOTE Last year's priority category is shown in brackets, otherwise 'New entry' is noted.

- CA Conservation Area LB Listed Building LPA Local Planning Authon NP National Park RPG Registered Park and 0 SM Scheduled Monumen UA Unitary Authority WHS World Heritage Site
 - Conservation Area Listed Building Local Planning Authority National Park Registered Park and Garden Scheduled Monument

HERITAGE AT RISK 2013 / YORKSHIRE / SHEFFIELD / BRADFORD

SITE NAME:	Kelham Island		
DESIGNATION:	Conservation Area	NEW ENTRY ?:	No
CONDITION:	Very bad	TREND:	Improving
VULNERABILITY:	Low	CONTACT:	John Stonard (LPA) 0114 273 4472
SITE NAME:	Sheffield General Cemetery		
DESIGNATION:	Conservation Area	NEW ENTRY ?:	No
CONDITION:	Very bad	TREND:	Deteriorating
VULNERABILITY:	Low	CONTACT:	John Stonard (LPA) 0114 273 4472
SITE NAME:	Well Meadow		
DESIGNATION:	Conservation Area	NEW ENTRY ?:	No
CONDITION:	Very bad	TREND:	Deteriorating
VULNERABILITY:	Low	CONTACT:	John Stonard (LPA) 0114 273 4472

WEST YORKSHIRE

BRADFORD



© English Heritage Archive

SITE NAME:	Manningham Mill (ancillary buildings and boiler house), Heaton Street, Heaton, Bradford	Silk mill, with boiler house, chimney and warehouse. Built i 1873. Scheme of residential and office conversion complete. Mill no longer a risk but ancillary buildings and boiler house are. Condition surveys of at risk buildings hav
DESIGNATION:	Listed Building grade II*, CA	been commissioned with English Heritage grant aid.
CONDITION:	Fair	
OCCUPANCY:	Part occupied/part in use	
PRIORITY CATEGORY: C (C)		
OWNER TYPE:	Commercial company	
LIST ENTRY NUMBER:	1314426	Contact: Tammy Whitaker 01904 601880



LIST ENTRY NUMBER:	1314426	Contact: Tammy Whitaker 01904 601880
SITE NAME:	Leventhorpe Hall, 1289 and 1291, Thornton Road, Lower Grange, Bradford	Late C17 house with C19 additions. Windows are broken, the roof is sagging with missing slates. The east wall is failing. The site in general has substantially deteriorated but
DESIGNATION:	Listed Building grade II*	not the Hall. Residential scheme has consent for the whole site, but work has stalled.
CONDITION:	Poor	
OCCUPANCY:	Vacant/not in use	
PRIORITY CATEGORY:	D (D)	
OWNER TYPE:	Private	
LIST ENTRY NUMBER:	1133692	Contact: Tammy Whitaker 01904 601880

© English Heritage



	SITE NAME:	New Hall, Rooley Lane, Newhall	A fine C17 hall, built by the Richardson Family of Bierley Hall. Of gritstone with excellent detailing. New Hall was
	DESIGNATION:	Listed Building grade II*	formerly the club house of West Bowling Golf Club, which has now been redeveloped for commercial use. The Hall is
	CONDITION:	Poor	empty and deteriorating.
	OCCUPANCY:	Vacant/not in use	
	PRIORITY CATEGORY:	C (New entry)	
	OWNER TYPE:	Charity (non-heritage)	
	LIST ENTRY NUMBER:	3 452	Contact: Tammy Whitaker 01904 601880

© English Heritage

PRIORITY CATEGORIES

- Immediate risk of further rapid deterioration or loss of fabric; no А
- Immediate risk of further rapid deterioration or loss of fabric; solution agreed but not yet В implemented.
- C Slow decay; no solution agreed.

use).

D Slow decay: solution agreed but F not yet implemented.
 E Under repair or in fair to good repair, but no user identified; or under threat of vacancy with no obvious new user (applicable only to buildings capable of beneficial use)

Repair scheme in progress and (where applicable) end use or user identified; functionally redundant buildings with new use agreed but not yet implemented.

NOTE Last year's priority category is shown in brackets, otherwise 'New entry' is noted.

- CA LB
- LPA NP RPG
- Conservation Area Listed Building Local Planning Authority National Park
- Registered Park and Garden Scheduled Monument
- SM
- UA Unitary Authority WHS World Heritage Site

	SITE NAME:	Mill Building at Low Mills, Low Mill Lane, Keighley	Late C18. Early cotton mill, adjacent to supermarket and car park. Application approved for residential use but little
	DESIGNATION:	Listed Building grade II*	progress on site as yet.
	CONDITION:	Poor	
	OCCUPANCY:	Vacant/not in use	
	PRIORITY CATEGORY:	D (D)	
	OWNER TYPE:	Commercial company	
© English Heritage Archive	LIST ENTRY NUMBER:	1200162	Contact: Tammy Whitaker 01904 601880

	SITE NAME:	Waterloo Mill, Howden Road, Silsden	Main four storey mill is in fair condition and in use. The Chimney was extensively repaired in 2005. The engine
	DESIGNATION:	Listed Building grade II*, CA	house, which retains its engine, is in poor repair, with cracking to the concrete roof and some water penetration.
	CONDITION:	Poor	
	OCCUPANCY:	Part occupied/part in use	
	PRIORITY CATEGORY:	D (F)	
	OWNER TYPE:	Commercial company	
lge	LIST ENTRY NUMBER:	1266636	Contact: Tammy Whitaker 01904 601880

Noble Victorian church with prominent south east tower SITE NAME: Church of All Saints, Little Horton Lane and spire. Previous phases of repair complete, but some high-level stonework is in poor repair. Grant offered in Listed Place of Worship grade December 2011 for repairs under Repair Grants for Places DESIGNATION: II*, CA of Worship and works are underway. CONDITION. Poor PRIORITY CATEGORY: F (D) OWNER TYPE: Religious organisation LIST ENTRY NUMBER: 1207967 Contact: Tammy Whitaker 01904 601880

© PCC

© English Heritag

1

K+ No Kath

©

	SITE NAME:	Church of St Paul, St Paul's Avenue	Small Gothic church dating to 1838 and constructed from sandstone with ashlar dressings. Grant offered in March
	DESIGNATION:	Listed Place of Worship grade II	2011 under Repair Grants for Places of Worship for repairs to the tower, spire and rainwater goods and repairs
	CONDITION:	Poor	are underway.
	PRIORITY CATEGORY:	F (D)	
	OWNER TYPE:	Religious organisation	
	LIST ENTRY NUMBER:	1133732	Contact: Tammy Whitaker 01904 601880

© PCC

	SITE NAME:	Bradford Synagogue (Reform), Bowland Street, Bradford	Synagogue of 1880-1 in the Islamic revival style by Francis and Thomas Healey. Principal elevation of gold and red
	DESIGNATION:	Listed Place of Worship grade II*	banded ashlar with bracketed eaves and ornate pierced parapet. Central raised panel with Hebrew inscription
	CONDITION:	Poor	beneath cresting incorporating the Star of David. Roof coverings and rainwater goods in poor condition, water
	PRIORITY CATEGORY:	C (New entry)	ingress is causing damage to timbers, masonry and finishes.
	OWNER TYPE:	Religious organisation	
	LIST ENTRY NUMBER:	1227613	Contact: Tammy Whitaker 01904 601880

© English Heritage

PRIORITY CATEGORIES

- Immediate risk of further rapid deterioration or loss of fabric; no А
- solution agreed. Immediate risk of further rapid deterioration or loss of fabric; В solution agreed but not yet implemented.
- C Slow decay; no solution agreed.
- Slow decay; solution agreed but F not yet implemented.

D

Е

Under repair or in fair to good repair, but no user identified; or under threat of vacancy with no obvious new user (applicable only to buildings capable of beneficial use).

Repair scheme in progress and (where applicable) end use or user identified; functionally redundant buildings with new use agreed but not yet implemented.

NOTE Last year's priority category is shown in brackets, otherwise 'New entry' is noted.

- CA
- Conservation Area Listed Building Local Planning Authority National Park LB LPA
- NP RPG
- Registered Park and Garden Scheduled Monument SM
- UA WHS Unitary Authority World Heritage Site

	SITE NAME:	Church of St Stephen, Donisthorpe Street, Bradford	Victorian city church. The roofs are in poor condition, leading to extensive water penetration and timber decay.
	DESIGNATION:	Listed Place of Worship grade II	Two phases of grant offered in March 2012 and March 2013 under Repair Grants for Places of Worship and
	CONDITION:	Poor	works are underway.
	PRIORITY CATEGORY:	F (D)	
	OWNER TYPE:	Religious organisation	
	LIST ENTRY NUMBER:	1133174	Contact: Tammy Whitaker 01904 601880

© English Heritage

© English Heritage



De	SITE NAME:	St Michael and All Angels, Church Street, Haworth, Keighley	Large Victorian church with C16 tower. Roof coverings and rainwater goods to north elevation in poor conditio internal wall paintings also in poor condition. Repairs to
	DESIGNATION:	Listed Place of Worship grade II*, CA	roof coverings to south elevation almost completed v grant offered in December 2012 under Repair Grants Places of Worship.
	CONDITION:	Poor	
	PRIORITY CATEGORY:	F (D)	
	OWNER TYPE:	Religious organisation	
	LIST ENTRY NUMBER:	1283403	Contact: Tammy Whitaker 01904 601880
	CONDITION: PRIORITY CATEGORY: OWNER TYPE:	II*, CA Poor F (D) Religious organisation	Places of Worship.

SITE NAME:	Church of St Paul, Kirkgate, Shipley	Commissioners' Church of 1823-25 designed in the Perpendicular style by John Oates of Halifax. Roofs,
DESIGNATION:	Listed Place of Worship grade II	rainwater goods, high-level masonry and glazing in poor condition.
CONDITION:	Poor	
PRIORITY CATEGORY:	C (New entry)	
OWNER TYPE:	Religious organisation	
LIST ENTRY NUMBER:	1133546	Contact: Tammy Whitaker 01904 601880

© English Heritage

	m	T	SITE NAME:	Church of St James, Thornton Road, Thornton	Large Victorian church with Morris glass. Slate roofs in poor condition. Two phases of grant offered in March 2011
		3	DESIGNATION:	Listed Place of Worship grade II	and March 2013 under Repair Grants for Places of Worship for repairs. First phase almost complete and
	40 7	1	CONDITION:	Poor	second phase in project development.
	Sand H	T	PRIORITY CATEGORY:	F (D)	
	IN t		OWNER TYPE:	Religious organisation	
		1	LIST ENTRY NUMBER:	1133695	Contact: Tammy Whitaker 01904 601880

© English Heritage

SITE NAME:	Cup and ring marked rock north of Pennythorn Hill, Baildon			
DESIGNATION:	Scheduled Monument	LIST ENTRY NUMBER:	1012684	
CONDITION:	Generally unsatisfactory with major localised problems	TREND:	Declining	
PRINCIPAL VULNERABILITY:	Visitor erosion - extensive	NEW ENTRY?:	No	
OWNER TYPE:	Local authority	CONTACT:	Tammy Whitaker 01904 601880	
SITE NAME:	Cup-marked rock on slight bank north east of Glov	vershaw quarry, Bai	ildon	
SITE NAME: DESIGNATION:	Cup-marked rock on slight bank north east of Glov Scheduled Monument	vershaw quarry, Bai LIST ENTRY NUMBER:	ildon 1009724	
		. ,		
DESIGNATION:	Scheduled Monument Generally satisfactory but with significant localised	LIST ENTRY NUMBER:	1009724	

PRIORITY CATEGORIES

Immediate risk of further rapid deterioration or loss of fabric; no А

Immediate risk of further rapid deterioration or loss of fabric; solution agreed but not yet В implemented.

C Slow decay; no solution agreed.

use).

D Slow decay; solution agreed but F not yet implemented.
 E Under repair or in fair to good repair, but no user lacentified; or under threat of vacancy with no obvious new user (applicable only to buildings capable of beneficial use)

Repair scheme in progress and (where applicable) end use or user identified; functionally redundant buildings with new use agreed but not yet implemented.

NOTE Last year's priority category is shown in brackets, otherwise 'New entry' is noted.

- CA Conservation Area LB Listed Building LPA Local Planning Authon NP National Park RPG Registered Park and 0 SM Scheduled Monumen UA Unitary Authority WHS World Heritage Site
 - Conservation Area Listed Building Local Planning Authority National Park Registered Park and Garden Scheduled Monument

HERITAGE AT RISK 2013 / YOR	KSHIRE / BRADFORD			
SITE NAME:	Enclosed settlement known as 'Soldier's Trench' in	cluding a cup-mark	ed rock, Baildon	
DESIGNATION:	Scheduled Monument	LIST ENTRY NUMBER:	1009718	
CONDITION:	Generally unsatisfactory with major localised problems	TREND:	Declining	
PRINCIPAL VULNERABILITY:	Visitor erosion - extensive	No		
OWNER TYPE:	Local authority	CONTACT:	Tammy Whitaker 01904 601880	
SITE NAME:	Round cairn and curving bank on Pennythorn Hill,	Baildon		
DESIGNATION:	Scheduled Monument	LIST ENTRY NUMBER:	1012683	
CONDITION:	Generally unsatisfactory with major localised problems	Declining		
PRINCIPAL VULNERABILITY:	Plant growth	NEW ENTRY?:	No	
OWNER TYPE:	Local authority	CONTACT:	Tammy Whitaker 01904 601880	
SITE NAME:	Twelve Apostles stone circle, Burley Moor, Burley			
DESIGNATION:	Scheduled Monument	LIST ENTRY NUMBER:	1011763	
CONDITION:	Generally unsatisfactory with major localised problems	TREND:	Declining	
PRINCIPAL VULNERABILITY:	Visitor erosion - extensive	NEW ENTRY?:	No	
OWNER TYPE:	Private	CONTACT:	Tammy Whitaker 01904 601880	
ITE NAME:	Late prehistoric enclosed settlement known as Ca	tstones Ring on Cat	stones Hill, Cullingworth	
DESIGNATION:	Scheduled Monument	LIST ENTRY NUMBER:	1018240	
CONDITION:	Generally satisfactory but with significant localised problems	TREND:	Declining	
PRINCIPAL VULNERABILITY:	Plant growth NEW ENT		No	
OWNER TYPE:	Private	CONTACT:	Tammy Whitaker 01904 601880	
SITE NAME:	Cairn 330m north of Woodhead on Harden Moor	, Harden		
DESIGNATION:	Scheduled Monument	LIST ENTRY NUMBER:	1018239	
CONDITION:	Generally satisfactory but with significant localised problems	TREND:	Declining	
PRINCIPAL VULNERABILITY:	Plant growth	NEW ENTRY?:	No	
OWNER TYPE:	Local authority	CONTACT:	Tammy Whitaker 01904 601880	
SITE NAME:	Cairnfield, carved rocks and associated curved ban Reservoir, Ilkley	k at north west end	l of Green Crag Slack, east of Gill He	
DESIGNATION:	Scheduled Monument	LIST ENTRY NUMBER:	1013872	
CONDITION:	Generally unsatisfactory with major localised problems	TREND:	Declining	
PRINCIPAL VULNERABILITY:	Vandalism	NEW ENTRY?:	No	
OWNER TYPE:	Local authority	CONTACT:	Tammy Whitaker 01904 601880	
SITE NAME:	Cup and Ring marked rock known as the Hanging	Stone Rock, Ilkley		
DESIGNATION:	Scheduled Monument	LIST ENTRY NUMBER:	1012008	
CONDITION:	Generally satisfactory but with significant localised problems	TREND:	Declining	
PRINCIPAL VULNERABILITY:	Vandalism	NEW ENTRY?:	No	
OWNER TYPE:	Local authority	CONTACT:	Tammy Whitaker 01904 601880	

PRIORITY CATEGORIES

Immediate risk of further rapid deterioration or loss of fabric; no А

- B Immediate risk of further rapid deterioration or loss of fabric; solution agreed.
 C Slow decay; no solution agreed.

 D Slow decay; solution agreed but F not yet implemented.
 E Under repair or in fair to good repair, but no user lidentified; or under threat of vacancy with no obvious new user (applicable only to buildings capable of beneficial use) use).

Repair scheme in progress and (where applicable) end use or user identified; functionally redundant buildings with new use agreed but not yet implemented.

NOTE Last year's priority category is shown in brackets, otherwise 'New entry' is noted.

- CA Conservation Area LB Listed Building LPA Local Planning Authon NP National Park RPG Registered Park and 0 SM Scheduled Monumen UA Unitary Authority WHS World Heritage Site

 - Conservation Area Listed Building Local Planning Authority National Park Registered Park and Garden Scheduled Monument

SITE NAME:	Enclosure with c	arved rocks and disturbed cairn kr	nown as Green Cra	g Enclosure, Ilkley
DESIGNATION:	Scheduled Monument		LIST ENTRY NUMBER:	1012840
CONDITION:	Generally satisfactory but with significant localised problems		TREND:	Declining
PRINCIPAL VULNERABILITY:	Plant growth		NEW ENTRY?:	No
OWNER TYPE:	Local authority		CONTACT:	Tammy Whitaker 01904 601880
	SITE NAME:	Whinburn, Keighley	Gardens and ple	asure grounds partly laid out c1897 with
	DESIGNATION:	Registered Park and Garden grade II, 3 LBs	additional formal landscaping and features dating from 1 to 1938, with some design work in the latter period by Mawson and Son. Formerly owned by Bradford City Council, now in private ownership and lay vacant for a number of years suffering decay and vandalism. New owners in process of repairing house and grounds.	
	CONDITION:	Generally satisfactory but with minor localised problems		
	VULNERABILITY:	Low		
	TREND:	Unknown		
	NEW ENTRY?:	No		
© English Heritage	OWNER TYPE:	Private		
	LIST ENTRY NUMBER:	1001643	Contact: Tammy	Whitaker 01904 601880

STE NAME Apsley Crescent, Manningham, Bradford DESIGNATION: Conservation Area, 15 LBs NEW ENTRY?: No CONDITION: Poor TREND: Deteriorating VULNERABILITY: Low CONTACT: Jon Ackroyd (LPA) 012 STE NAME: Devonshire Park and Cliffe Castle, Keighley Deteriorating DESIGNATION: Conservation Area, 10 LBs NEW ENTRY?: No CONDITION: Poor TREND: Deteriorating VULNERABILITY: Low CONTACT: Jon Ackroyd (LPA) 012 STE NAME: Great Horton Deteriorating DESIGNATION: Conservation Area, 42 LBs NEW ENTRY?: No CONDITION: Very bad TREND: Deteriorating VULNERABILITY: Low CONTACT: Jon Ackroyd (LPA) 012 STE NAME: Heaton Estates Deteriorating DESIGNATION: Conservation Area, 8 LBs NEW ENTRY?: Yes CONDITION: Poor TREND: Deteriorating VULNERABILITY: Low CONTACT: Jon Ackroyd (LPA) 012 STE NAME: Heaton Estates Deterioratin	
CONDITION: Poor TREND: Deteriorating VULNERABILITY: Low CONTACT: Jon Ackroyd (LPA) 012 SITE NAME Devonshire Park and Cliffe Castle, Keighley Image: Contact: Jon Ackroyd (LPA) 012 DESIGNATION: Conservation Area, 10 LBs NEW ENTRY: No CONDITION: Poor TREND: Deteriorating VULNERABILITY: Low CONTACT: Jon Ackroyd (LPA) 012 SITE NAME Great Horton Deteriorating Image: Contact: Jon Ackroyd (LPA) 012 SITE NAME Great Horton Image: Contact: Jon Ackroyd (LPA) 012 SITE NAME Conservation Area, 42 LBs NEW ENTRY: No CONDITION: Very bad TREND: Deteriorating VULNERABILITY: Low CONTACT: Jon Ackroyd (LPA) 012 SITE NAME Heaton Estates Image: Conservation Area, 8 LBs NEW ENTRY: Yes CONDITION: Poor TREND: Deteriorating Image: Contact: Jon Ackroyd (LPA) 012 SITE NAME Heaton Estates Image: Contact: Jon Ackroyd (LPA) 012 Image: Contact: Jon Ackroyd (LPA) 012	
VULNERABILITY: Low CONTACT: Jon Ackroyd (LPA) 012 STE NAME Devonshire Park and Cliffe Castle, Keighley Designation: No DESIGNATION: Conservation Area, 10 LBs NEW ENTRY: No CONDITION: Poor TREND: Deteriorating VULNERABILITY: Low CONTACT: Jon Ackroyd (LPA) 012 STE NAME: Great Horton Deteriorating Deteriorating DESIGNATION: Conservation Area, 42 LBs NEW ENTRY: No CONDITION: Very bad TREND: Deteriorating VULNERABILITY: Low CONTACT: Jon Ackroyd (LPA) 012 STE NAME: Heaton Estates Deteriorating Deteriorating VULNERABILITY: Low CONTACT: Jon Ackroyd (LPA) 012 STE NAME: Heaton Estates Deteriorating Deteriorating DESIGNATION: Conservation Area, 8 LBs NEW ENTRY: Yes CONDITION: Poor TREND: Deteriorating VULNERABILITY: Low CONTACT: Jon Ackroyd (LPA) 012 STE NAME: Idle and The Green Deteriorating	
SITE NAME Devonshire Park and Cliffe Castle, Keighley DESIGNATION: Conservation Area, 10 LBs NEW ENTRY?: No CONDITION: Poor TREND: Deteriorating VULNERABILITY: Low contact: Jon Ackroyd (LPA) 012 SITE NAME: Great Horton Deteriorating DESIGNATION: Conservation Area, 42 LBs NEW ENTRY?: No CONDITION: Very bad TREND: Deteriorating VULNERABILITY: Low contact: Jon Ackroyd (LPA) 012 SITE NAME: Geneat Horton Deteriorating VULNERABILITY: VULNERABILITY: Low contact: Jon Ackroyd (LPA) 012 SITE NAME: Heaton Estates Deteriorating DESIGNATION: Conservation Area, 8 LBs NEW ENTRY?: Yes CONDITION: Poor TREND: Deteriorating VULNERABILITY: Low contact: Jon Ackroyd (LPA) 012 SITE NAME: Idle and The Green Site NAME Deteriorating DESIGNATION: Conservation Area, 34 LBs NEW ENTRY?: No CONDITION: <t< td=""><td></td></t<>	
DESIGNATION: Conservation Area, 10 LBs NEW ENTRY?: No condition: Poor TREND: Deteriorating vulnerABILITY: Low CONTACT: Jon Ackroyd (LPA) 012 SITE NAME: Great Horton Site Name: No DESIGNATION: Conservation Area, 42 LBs NEW ENTRY?: No condition: Very bad TREND: Deteriorating vulnerABILITY: Low CONTACT: Jon Ackroyd (LPA) 012 site NAME: Heaton Estates Deteriorating vulnerABILITY: Low CONTACT: Jon Ackroyd (LPA) 012 site NAME: Heaton Estates Site NAME: Deteriorating DESIGNATION: Conservation Area, 8 LBs NEW ENTRY?: Yes condition: Poor TREND: Deteriorating vulnerABILITY: Low CONTACT: Jon Ackroyd (LPA) 012 site NAME: Idle and The Green Site NAME: No DESIGNATION: Conservation Area, 34 LBs NEW ENTRY?: No condition: Very bad TREND: Deteriorating vulnerABILITY:	'4 433952
CONDITION:PoorTREND:DeterioratingVULNERABILITY:LowCONTACT:Jon Ackroyd (LPA) 012SITE NAME:Great HortonNEW ENTRY:NoDESIGNATION:Conservation Area, 42 LBsNEW ENTRY:NoCONDITION:Very badTREND:DeterioratingVULNERABILITY:LowCONTACT:Jon Ackroyd (LPA) 012SITE NAME:Heaton EstatesSTEEND:DeterioratingDESIGNATION:Conservation Area, 8 LBsNEW ENTRY:YesCONDITION:PoorTREND:DeterioratingVULNERABILITY:LowCONTACT:Jon Ackroyd (LPA) 012SITE NAME:Heaton EstatesSTEEND:DeterioratingDESIGNATION:Conservation Area, 8 LBsNEW ENTRY:YesSITE NAME:Idle and The GreenSTEEND:DeterioratingSITE NAME:Idle and The GreenNoSTEEND:DESIGNATION:Very badTREND:DeterioratingVULNERABILITY:LowCONTACT:Jon Ackroyd (LPA) 012VULNERABILITY:LowCONTACT:Jon Ackroyd (LPA) 012	
VULNERABILITY: Low CONTACT: Jon Ackroyd (LPA) 012 SITE NAME: Great Horton NEW ENTRY: No DESIGNATION: Conservation Area, 42 LBs NEW ENTRY: No CONDITION: Very bad TREND: Deteriorating VULNERABILITY: Low CONTACT: Jon Ackroyd (LPA) 012 SITE NAME: Heaton Estates CONTACT: Jon Ackroyd (LPA) 012 SITE NAME: Conservation Area, 8 LBs NEW ENTRY: Yes CONDITION: Poor TREND: Deteriorating VULNERABILITY: Low Contact:: Jon Ackroyd (LPA) 012 SITE NAME: Meaton Estates NEW ENTRY: Yes CONDITION: Poor CONTACT: Deteriorating VULNERABILITY: Low CONTACT: Jon Ackroyd (LPA) 012 SITE NAME: Idle and The Green Site Name: No DESIGNATION: Conservation Area, 34 LBs NEW ENTRY: No CONDITION: Very bad TREND: Deteriorating VULNERABILITY: Low CONTACT: Jon Ackroyd (LPA) 012	
SITE NAME: Great Horton DESIGNATION: Conservation Area, 42 LBs NEW ENTRY: No CONDITION: Very bad TREND: Deteriorating VULNERABILITY: Low CONTACT: Jon Ackroyd (LPA) 012 SITE NAME: Heaton Estates CONTACT: Yes DESIGNATION: Conservation Area, 8 LBs NEW ENTRY: Yes CONDITION: Poor TREND: Deteriorating VULNERABILITY: Low CONTACT: Jon Ackroyd (LPA) 012 SITE NAME: Heaton Estates Secondition: Yes CONDITION: Poor TREND: Deteriorating VULNERABILITY: Low CONTACT: Jon Ackroyd (LPA) 012 SITE NAME: Idle and The Green Secondition: No DESIGNATION: Conservation Area, 34 LBs NEW ENTRY: No CONDITION: Yey bad TREND: Deteriorating VULNERABILITY: Low CONTACT: Jon Ackroyd (LPA) 012	
DESIGNATION: Conservation Area, 42 LBs NEW ENTRY?: No CONDITION: Very bad TREND: Deteriorating VULNERABILITY: Low CONTACT: Jon Ackroyd (LPA) 012 SITE NAME: Heaton Estates Very ENTRY?: Yes CONDITION: Conservation Area, 8 LBs NEW ENTRY?: Yes CONDITION: Poor TREND: Deteriorating VULNERABILITY: Low CONTACT: Jon Ackroyd (LPA) 012 SITE NAME: Helaton Estates NEW ENTRY?: Yes CONDITION: Poor TREND: Deteriorating VULNERABILITY: Idle and The Green SITE NAME: Idle and The Green SITE NAME: Very bad TREND: Deteriorating VULNERABILITY: Low CONTACT: No CONDITION: Very bad TREND: Deteriorating VULNERABILITY: Low CONTACT: Jon Ackroyd (LPA) 012 VULNERABILITY: Low CONTACT: Jon Ackroyd (LPA) 012	'4 433952
CONDITION:Very badTREND:DeterioratingVULNERABILITY:LowCONTACT:Jon Ackroyd (LPA) 012SITE NAME:Heaton EstatesSet ENTRY:YesCONDITION:Conservation Area, 8 LBsNEW ENTRY:YesCONDITION:PoorTREND:DeterioratingVULNERABILITY:LowCONTACT:Jon Ackroyd (LPA) 012SITE NAME:Idle and The GreenSet ENTRY:NoDESIGNATION:Conservation Area, 34 LBsNEW ENTRY:NoCONDITION:Very badTREND:DeterioratingVULNERABILITY:LowCONTACT:Jon Ackroyd (LPA) 012VULNERABILITY:LowCONTACT:Jon Ackroyd (LPA) 012	
VULNERABILITY:LowCONTACT:Jon Ackroyd (LPA) 012SITE NAME:Heaton EstatesDESIGNATION:Conservation Area, 8 LBsNEW ENTRY?:YesCONDITION:PoorTREND:DeterioratingVULNERABILITY:LowCONTACT:Jon Ackroyd (LPA) 012SITE NAME:Idle and The GreenCONTACT:Jon Ackroyd (LPA) 012DESIGNATION:Conservation Area, 34 LBsNEW ENTRY?:NoCONDITION:Very badTREND:DeterioratingVULNERABILITY:LowCONTACT:Jon Ackroyd (LPA) 012	
SITE NAME: Heaton Estates DESIGNATION: Conservation Area, 8 LBs NEW ENTRY?: Yes CONDITION: Poor TREND: Deteriorating VULNERABILITY: Low CONTACT: Jon Ackroyd (LPA) 012 SITE NAME: Idle and The Green NEW ENTRY?: No DESIGNATION: Conservation Area, 34 LBs NEW ENTRY?: No CONDITION: Very bad TREND: Deteriorating VULNERABILITY: Low CONTACT: Jon Ackroyd (LPA) 012	
DESIGNATION: Conservation Area, 8 LBs NEW ENTRY?: Yes CONDITION: Poor TREND: Deteriorating VULNERABILITY: Low CONTACT: Jon Ackroyd (LPA) 012 SITE NAME: Idle and The Green NEW ENTRY?: No DESIGNATION: Conservation Area, 34 LBs NEW ENTRY?: No CONDITION: Very bad TREND: Deteriorating VULNERABILITY: Low CONTACT: Jon Ackroyd (LPA) 012	'4 433952
CONDITION: Poor TREND: Deteriorating VULNERABILITY: Low CONTACT: Jon Ackroyd (LPA) 012 SITE NAME: Idle and The Green Idle and The Green DESIGNATION: Conservation Area, 34 LBs NEW ENTRY?: No CONDITION: Very bad TREND: Deteriorating VULNERABILITY: Low CONTACT: Jon Ackroyd (LPA) 012	
VULNERABILITY: Low CONTACT: Jon Ackroyd (LPA) 012 SITE NAME: Idle and The Green Site Name: New ENTRY?: No DESIGNATION: Conservation Area, 34 LBs NEW ENTRY?: No CONDITION: Very bad TREND: Deteriorating VULNERABILITY: Low CONTACT: Jon Ackroyd (LPA) 012	
SITE NAME: Idle and The Green DESIGNATION: Conservation Area, 34 LBs NEW ENTRY?: No CONDITION: Very bad TREND: Deteriorating VULNERABILITY: Low CONTACT: Jon Ackroyd (LPA) 012	
DESIGNATION: Conservation Area, 34 LBs NEW ENTRY?: No CONDITION: Very bad TREND: Deteriorating VULNERABILITY: Low CONTACT: Jon Ackroyd (LPA) 012	'4 433952
CONDITION: Very bad TREND: Deteriorating VULNERABILITY: Low CONTACT: Jon Ackroyd (LPA) 012	
VULNERABILITY: Low CONTACT: Jon Ackroyd (LPA) 012	
SITE NAME Little Horton Lane Bradford Trident	'4 433952
DESIGNATION: Conservation Area, 60 LBs NEW ENTRY?: Yes	
CONDITION: Poor TREND: Deteriorating	
VULNERABILITY: Low CONTACT: Jon Ackroyd (LPA) 012	4 433952

PRIORITY CATEGORIES

Immediate risk of further rapid deterioration or loss of fabric; no А

Immediate risk of further rapid deterioration or loss of fabric; solution agreed but not yet В

implemented. C Slow decay; no solution agreed.

 D Slow decay; solution agreed but F not yet implemented.
 E Under repair or in fair to good repair, but no user identified; or under threat of vacancy with no obvious new user (applicable only to buildings capable of beneficial use) use).

Repair scheme in progress and (where applicable) end use or user identified; functionally redundant buildings with new use agreed but not yet implemented.

NOTE Last year's priority category is shown in brackets, otherwise 'New entry' is noted.

- CA Conservation Area LB Listed Building LPA Local Planning Authon NP National Park RPG Registered Park and 0 SM Scheduled Monumen UA Unitary Authority WHS World Heritage Site Conservation Area Listed Building Local Planning Authority National Park Registered Park and Garden Scheduled Monument

HERITAGE AT RISK 2013 / YORKSHIRE / BRADFORD / CALDERDALE

SITE NAME:	North Park Road		
DESIGNATION:	Conservation Area, 12 LBs, RPG grade II	NEW ENTRY ?:	No
CONDITION:	Very bad	TREND:	Deteriorating
VULNERABILITY:	Low	CONTACT:	Jon Ackroyd (LPA) 01274 433952
SITE NAME:	Southfield Square, Manningham, Bradford		
DESIGNATION:	Conservation Area, 6 LBs	NEW ENTRY ?:	Yes
CONDITION:	Poor	TREND:	Deteriorating
VULNERABILITY:	Low	CONTACT:	Jon Ackroyd (LPA) 01274 433952
SITE NAME:	St Paul		
DESIGNATION:	Conservation Area, 18 LBs	NEW ENTRY?:	No
CONDITION:	Very bad	TREND:	Deteriorating
VULNERABILITY:	Low	CONTACT:	Jon Ackroyd (LPA) 01274 433952
SITE NAME:	The Goitside, Bradford		
DESIGNATION:	Conservation Area, 5 LBs	NEW ENTRY?:	No
CONDITION:	Very bad	TREND:	Deteriorating
VULNERABILITY:	Low	CONTACT:	Jon Ackroyd (LPA) 01274 433952
SITE NAME:	Thornton		
DESIGNATION:	Conservation Area, 52 LBs	NEW ENTRY ?:	No
CONDITION:	Very bad	TREND:	Deteriorating
VULNERABILITY:	Low	CONTACT:	Jon Ackroyd (LPA) 01274 433952

BRADFORD / KIRKLEES / LEEDS

and the second second	SITE NAME:	Battle of Adwalton Moor, Drighlington	The 1643 battle during the English Civil War on moorland outside Bradford in which some 14,000 men fought, gave
	DESIGNATION:	Registered Battlefield, LB grade II	control of the north of England to the Royalists. The battlefield faces various development pressures, notably
	CONDITION:	Generally satisfactory but with significant localised problems	from an industrial zone at its west end.
The second s	VULNERABILITY:	Medium	
	TREND:	Declining	
	PRIORITY CATEGORY:	A	
© Battlefields Trust	OWNER TYPE:	Private	
	LIST ENTRY NUMBER:	1000000	Contact: Tammy Whitaker 01904 601880

CALDERDALE



SITE NAME:	Double aisled barn to north west of Kirklees Priory Gatehouse, Kirklees Park, Brighouse	Aisled barn. gone), with a clad. Whole corner of sta
DESIGNATION:	Listed Building grade I	unstable. A r consideratio
CONDITION:	Fair	
OCCUPANCY:	Part occupied/part in use	
PRIORITY CATEGORY:	C (C)	
OWNER TYPE:	Private	
LIST ENTRY NUMBER:	33848	Contact: Tai

One of the farm buildings of the Priory (now a CI5 timber frame, which was later stonee complex continuing to decay. North east tables and north threshing porch appear report on development options is under on by the owners.

© English Heritage

<u> </u>	T	\ A /I •. I	01004	101000
onfact:	Lammy	Whitaker	01904	601880

PRIORITY CATEGORIES

- Immediate risk of further rapid deterioration or loss of fabric; no А
- solution agreed. Immediate risk of further rapid deterioration or loss of fabric; В solution agreed but not yet implemented.
- C Slow decay; no solution agreed.
- D Slow decay: solution agreed but F not yet implemented.
 E Under repair or in fair to good repair, but no user identified; or under threat of vacancy with no obvious new user (applicable only to buildings capable of beneficial use)

use).

Repair scheme in progress and (where applicable) end use or user identified; functionally redundant buildings with new use agreed but not yet implemented.

NOTE Last year's priority category is shown in brackets, otherwise 'New entry' is noted.

- CA LB
- LPA
- Conservation Area Listed Building Local Planning Authority National Park Registered Park and Garden Scheduled Monument NP RPG
- SM
- UA Unitary Authority WHS World Heritage Site

HERITAGE AT RISK 2013 / YORKSHIRE / CALDERDALE

© English

© English Heritage

© Fn

Internet	SITE NAME:	Home Farm Building No. 6, Kirklees Park, Brighouse	Early C17 cowhouse, two cell house, possibly slaughter house. Gable wall partially collapsed and unstable.
	DESIGNATION:	Listed Building grade II*	
C OTTAL A	CONDITION:	Very bad	
	OCCUPANCY:	Vacant/not in use	
	PRIORITY CATEGORY:	A (A)	
	OWNER TYPE:	Private	
h Heritage	LIST ENTRY NUMBER:	1133805	Contact: Tammy Whitaker 01904 601880

SITE	SITE NAME:	Kirklees Priory Gatehouse, Kirklees Park, Brighouse	Gatehouse to the Priory (now gone). Early C16, part timber-framed. Holding repairs in place, but beginning to
	DESIGNATION:	Listed Building grade II*	fail. Feasibility and consent for office or dwelling recently obtained. Timber decay ongoing, so that work is becoming
	CONDITION:	Poor	urgently necessary.
OCCUPANCY: PRIORITY CATEGO OWNER TYPE:	OCCUPANCY:	Vacant/not in use	
	PRIORITY CATEGORY:	A (A)	
	OWNER TYPE:	Private	
9	LIST ENTRY NUMBER:	1314039	Contact: Tammy Whitaker 01904 601880

Aisled barn, early C16, encased in stone during the early to SITE NAME: L-shaped aisled barn, Kirklees Park, Brighouse mid C17. Part of a little used farm complex. Area of roof missing to north and some timber decay to frame. DESIGNATION: Listed Building grade II* CONDITION: Fair OCCUPANCY: Vacant/not in use PRIORITY CATEGORY: C (C) OWNER TYPE: Private LIST ENTRY NUMBER: 1133808 Contact: Tammy Whitaker 01904 601880 © English Heritage

	SITE NAME:	Malthouse, Kirklees Park, Brighouse	Malthouse, late C17. It forms part of a little used farm complex. Building appears to be in a stable condition.
	DESIGNATION:	Listed Building grade I	
11 P	CONDITION:	Fair	
	OCCUPANCY:	Vacant/not in use	
	PRIORITY CATEGORY:	C (C)	
	OWNER TYPE:	Private	
nglish Heritage	LIST ENTRY NUMBER:	1133809	Contact: Tammy Whitaker 01904 601880

SITE NAME: Former lock-up, 121, Keighley Located on the north side of the A629 Halifax - Keighley Road, the lock-up is a small two storey building of coursed Road, Illingworth, Halifax sandstone walls and stone slate roof dated 1823. The DESIGNATION: Listed Building grade II* building is vacant. The roof covering and roof drainage is in very poor condition. Community asset transfer to a local CONDITION: Very bad preservation group is being considered. OCCUPANCY: Vacant/not in use PRIORITY CATEGORY: A (A) OWNER TYPE: Local authority LIST ENTRY NUMBER: 1314017 Contact: Tammy Whitaker 01904 601880 © English Heritage

PRIORITY CATEGORIES

Immediate risk of further rapid deterioration or loss of fabric; no А

- solution agreed. Immediate risk of further rapid В deterioration or loss of fabric; solution agreed but not yet implemented.
- C Slow decay; no solution agreed.
- Slow decay; solution agreed but $\ \ F$ not yet implemented.

D

Е

use).

Under repair or in fair to good repair, but no user identified; or under threat of vacancy with no obvious new user (applicable only to buildings capable of beneficial

Repair scheme in progress and (where applicable) end use or user identified; functionally redundant buildings with new use agreed but not yet implemented.

NOTE Last year's priority category is shown in brackets, otherwise 'New entry' is noted.

- CA
- LB LPA
- Conservation Area Listed Building Local Planning Authority National Park NP
- RPG Registered Park and Garden Scheduled Monument
- SM
- UA WHS Unitary Authority World Heritage Site

HERITAGE AT RISK 2013 / YORKSHIRE / CALDERDALE

	SITE NAME:	Scout Hall, Lee Lane, Halifax	Late C17 house. Part repaired with English Heritage grant,
	DESIGNATION:	Listed Building grade II*	part derelict. Repair and reuse under discussion with Conservation Officer at Calderdale.
	CONDITION:	Poor	
	OCCUPANCY:	Vacant/not in use	
	PRIORITY CATEGORY:	B (B)	
	OWNER TYPE:	Private	
	LIST ENTRY NUMBER:	1203783	Contact: Tammy Whitaker 01904 601880
For all the Library and			

© English Heritage

	SITE NAME:	Broad Bottom Old Hall, Mytholmroyd, Hebden Royd	Late medieval timber-framed open hall encased in stone in the mid C16. Watertight but vacant for some years.
	DESIGNATION:	Listed Building grade II*	Vulnerable to decay without a sustaining use.
IIIII	CONDITION:	Fair	
	OCCUPANCY:	Vacant/not in use	
	PRIORITY CATEGORY:	C (C)	
FT DOWN	OWNER TYPE:	Private	
sh Heritage	LIST ENTRY NUMBER:	1279330	Contact: Tammy Whitaker 01904 601880

© English



© English Heritage Archive

	SITE NAME:	Barn to north west of Greenwood Lee, Widdop Road, Heptonstall	Late CI6 aisled barn. Major failure of roof structure and loss of roof covering.
- Pro	DESIGNATION:	Listed Building grade II*	
	CONDITION:	Very bad	
	OCCUPANCY:	Vacant/not in use	
- 24	PRIORITY CATEGORY:	C (C)	
	OWNER TYPE:	Private	
	LIST ENTRY NUMBER:	1265719	Contact: Tammy Whitaker 01904 601880

	SITE NAME:	Christ Church, Wharfe Street, Sowerby Bridge	Fine early C19 town church with prominent west tower. Lower parts of the church repaired with grant offered in
	DESIGNATION:	Listed Place of Worship grade II, CA	March 2008 under Repair Grants for Places of Worship. Tower roof and parapets poor; grant-aided repairs are underway following an offer in March 2012 under Repair
	CONDITION:	Poor	Grants for Places of Worship.
	PRIORITY CATEGORY:	F (D)	
	OWNER TYPE:	Religious organisation	
	LIST ENTRY NUMBER:	3 376	Contact: Tammy Whitaker 01904 601880

© English Heritage

No. and

SITE	NAME:	Church of St James, Church Lane, Hebden Royd	Early C19 Gothic church, with additions by Richard Norman-Shaw. The roof covering and rainwater goods are
DESI	IGNATION:	Listed Place of Worship grade II	in poor condition, with consequential damage to the interior.
CON	NDITION:	Poor	
PRICE PRICE	ORITY CATEGORY:	C (New entry)	
own	NER TYPE:	Religious organisation	
LIST	ENTRY NUMBER:	1229139	Contact: Tammy Whitaker 01904 601880

© English Heritage

PRIORITY CATEGORIES

Immediate risk of further rapid deterioration or loss of fabric; no А

- Immediate risk of further rapid deterioration or loss of fabric; solution agreed but not yet В implemented.
- C Slow decay; no solution agreed.

 D Slow decay; solution agreed but F not yet implemented.
 E Under repair or in fair to good repair, but no user lidentified; or under threat of vacancy with no obvious new user (applicable only to buildings capable of beneficial use) use).

Repair scheme in progress and (where applicable) end use or user identified; functionally redundant buildings with new use agreed but not yet implemented.

NOTE Last year's priority category is shown in brackets, otherwise 'New entry' is noted.

- CA Conservation Area LB Listed Building LPA Local Planning Authon NP National Park RPG Registered Park and 0 SM Scheduled Monumen UA Unitary Authority WHS World Heritage Site Conservation Area Listed Building Local Planning Authority National Park Registered Park and Garden Scheduled Monument

HERITAGE AT RISK 2013 / YORKSHIRE / CALDERDALE

HERITAGE AT RISK 2013 / YORK	SHIRE / CALDERDALE				
	SITE NAME:	Hope Baptist Church, New Road, Hebden Bridge, Hebden Royd	1857 classical chapel and Sunday school. Extensive repair carried out to roofs but rainwater goods still poor and hi level pointing required. Grant offered in March 2012 und Repair Grants for Places of Worship and works are underway.		
	DESIGNATION:	Listed Place of Worship grade II, CA			
	CONDITION:	Poor			
States and states	PRIORITY CATEGORY:	F (F)			
	OWNER TYPE:	Religious organisation			
© English Heritage	LIST ENTRY NUMBER:	1230080	Contact: Tammy	Whitaker 01904 601880	
	SITE NAME:	Church of St Michael and All Angels, Burnley Road, Todmorden	A Gothic/Tudor Revival church dating to 1902 with embattled west tower and octagonal spire. The building constructed from hammer-dressed stone with ashlar dressings. Roofs, rainwater goods and masonry of north aisle, porch, clergy vestry and chancel are in poor condit with dry rot present in these areas. Tower and spire are also in poor condition. Grant offered in March 2013 und Repair Grants for Places of Worship.		
	DESIGNATION:	Listed Place of Worship grade II			
	CONDITION:	Poor			
	PRIORITY CATEGORY:	D (New entry)			
	OWNER TYPE:	Religious organisation			
Kall and a second second	LIST ENTRY NUMBER:	1133755	Contact: Tammy	Whitaker 01904 601880	
© English Heritage					
SITE NAME:	Camp at Kirklees	s Park			
DESIGNATION:	Scheduled Monur	nent	LIST ENTRY NUMBER:	1005806	
CONDITION:	Generally unsatist problems	Generally unsatisfactory with major localised problems		Declining	
PRINCIPAL VULNERABILITY:	Scrub/tree growt	Scrub/tree growth		Νο	

PRINCIPAL VULNERABILITY:	Scrub/tree growth	NEW ENTRY?:	No		
OWNER TYPE:	Private	CONTACT:	Tammy Whitaker 01904 601880		
SITE NAME:	Mill gas plant, Shaw Lodge Mills				
DESIGNATION:	Scheduled Monument	LIST ENTRY NUMBER:	1005783		
CONDITION:	Generally unsatisfactory with major localised problems	TREND:	Declining		
PRINCIPAL VULNERABILITY:	Collapse	NEW ENTRY ?:	No		
OWNER TYPE:	Private	CONTACT:	Tammy Whitaker 01904 601880		
SITE NAME:	Ventilation chimney and furnace house 260m south of Park Farm				
DESIGNATION:	Scheduled Monument, part in RPG grade II	LIST ENTRY NUMBER:	1017655		
CONDITION:	Generally unsatisfactory with major localised problems	TREND:	Declining		
PRINCIPAL VULNERABILITY:	Collapse	NEW ENTRY?:	No		
OWNER TYPE:	Private	CONTACT:	Tammy Whitaker 01904 601880		
SITE NAME:	Blackstone Edge Roman road (see also Rochdale, Greater Manchester), Ripponden				
DESIGNATION:	Scheduled Monument	LIST ENTRY NUMBER:	1005819		
CONDITION:	Generally satisfactory but with significant localised problems	TREND:	Declining		
PRINCIPAL VULNERABILITY:	Vehicle damage/erosion - extensive	NEW ENTRY?:	No		
OWNER TYPE:	Utility	CONTACT:	Tammy Whitaker 01904 601880		

PRIORITY CATEGORIES

Immediate risk of further rapid deterioration or loss of fabric; no А

- B Immediate risk of further rapid deterioration or loss of fabric; solution agreed.
 C Slow decay; no solution agreed.

 D Slow decay; solution agreed but F not yet implemented.
 E Under repair or in fair to good repair, but no user identified; or under threat of vacancy with no obvious new user (applicable only to buildings capable of beneficial use) use).

Repair scheme in progress and (where applicable) end use or user identified; functionally redundant buildings with new use agreed but not yet implemented.

NOTE Last year's priority category is shown in brackets, otherwise 'New entry' is noted.

- CA Conservation Area LB Listed Building LPA Local Planning Authon NP National Park RPG Registered Park and 0 SM Scheduled Monumen UA Unitary Authority WHS World Heritage Site
 - Conservation Area Listed Building Local Planning Authority National Park Registered Park and Garden Scheduled Monument

HERITAGE AT RISK 2013 / YORKSHIRE / CALDERDALE / KIRKLEES

SITE NAME:	Cairnfield on Ringstone Edge Moor, 240m south w	est of Clay House,	Ripponden
DESIGNATION:	Scheduled Monument	LIST ENTRY NUMBER:	1018560
CONDITION:	Generally unsatisfactory with major localised problems	TREND:	Declining
PRINCIPAL VULNERABILITY:	Arable ploughing	NEW ENTRY?:	No
OWNER TYPE:	Private	CONTACT:	Tammy Whitaker 01904 601880
SITE NAME:	Akroydon		
DESIGNATION:	Conservation Area, 27 LBs	NEW ENTRY ?:	No
CONDITION:	Poor	TREND:	Deteriorating
VULNERABILITY:	Medium	CONTACT:	Kate Peach (LPA) 01422 392268
SITE NAME:	Elland		
DESIGNATION:	Conservation Area, 19 LBs	NEW ENTRY ?:	No
CONDITION:	Very bad	TREND:	Deteriorating
VULNERABILITY:	Low	CONTACT:	Kate Peach (LPA) 01422 392268
SITE NAME:	Todmorden		
DESIGNATION:	Conservation Area, 47 LBs	NEW ENTRY?:	No
CONDITION:	Poor	TREND:	Deteriorating
VULNERABILITY:	Low	CONTACT:	Kate Peach (LPA) 01422 392268

KIRKLEES

10	SITE NAME:	Milnsbridge House, 2-6, Dowker Street, Huddersfield	Mid C18 house now in engineering use. Pediments conceal modern flat roof. Scheme approved for residential
	DESIGNATION:	Listed Building grade II*	conversion but works not yet commenced.
	CONDITION:	Fair	
	OCCUPANCY:	Part occupied/part in use	
	PRIORITY CATEGORY:	E (E)	
	OWNER TYPE:	Private	
© Kirklees Metropolitan Borough Council	LIST ENTRY NUMBER:	1290158	Contact: Tammy Whitaker 01904 601880



© English Heritage

cil	LIST ENTRY NUMBER:	1290158	Contact: Tammy Whitaker 01904 601880
	SITE NAME:	Boiler house, engine house, rope race, water tower and powerhouse at Westwood Mills, Lowestwood Lane, Linthwaite, Huddersfield	An early C19 mill complex, with some later C19 alterations. Buildings include former scribbling, carding and fulling mill, office, warehouse, workshops, boiler and engine house. Interiors and roofs stripped for refurbishment. Part lacks roof covering.
	DESIGNATION:	Listed Building grade II*	
	CONDITION:	Very bad	
	OCCUPANCY:	Vacant/not in use	
	PRIORITY CATEGORY:	A (New entry)	
	OWNER TYPE:	Commercial company	
	LIST ENTRY NUMBER:	1271263	Contact: Tammy Whitaker 01904 601880

PRIORITY CATEGORIES

- Immediate risk of further rapid deterioration or loss of fabric; no А
- Immediate risk of further rapid deterioration or loss of fabric; solution agreed but not yet В
- implemented. C Slow decay; no solution agreed.
- D Slow decay; solution agreed but F not yet implemented.
 E Under repair or in fair to good repair, but no user identified; or under threat of vacancy with no obvious new user (applicable only to buildings capable of beneficial use) use).

Repair scheme in progress and (where applicable) end use or user identified; functionally redundant buildings with new use agreed but not yet implemented.

NOTE Last year's priority category is shown in brackets, otherwise 'New entry' is noted.

- CA Conservation Area LB Listed Building LPA Local Planning Authon NP National Park RPG Registered Park and 0 SM Scheduled Monumen UA Unitary Authority WHS World Heritage Site

 - Conservation Area Listed Building Local Planning Authority National Park Registered Park and Garden Scheduled Monument

	HERITAGE AT	⁻ RISK 2013	/ YORKSHIRE	/ KIRKLEES
--	-------------	------------------------	-------------	------------

OCCUPANCY:

PRIORITY CATEGORY:

LIST ENTRY NUMBER:

Land	SITE NAME:	Mill Dam at Westwood Mills, Lowestwood Lane, Linthwaite, Huddersfield	An early C19 mill complex, with some later C19 alterations. Buildings include former scribbling, carding and fulling mill, office, warehouse, workshops, boiler and engine
a a v famile alli	DESIGNATION:	Listed Building grade II*	house. Interiors and roofs stripped for refurbishment. Part lacks roof covering.
© English Heritage	CONDITION:	Very bad	0
	OCCUPANCY:	Vacant/not in use	
	PRIORITY CATEGORY:	A (New entry)	
	OWNER TYPE:	Commercial company	
	LIST ENTRY NUMBER:	1271264	Contact: Tammy Whitaker 01904 601880
	SITE NAME:	North Range at Westwood Mills, Lowestwood Lane, Linthwaite, Huddersfield	An early C19 mill complex with some later C19 alterations Buildings include former scribbling, carding, and fulling mill, office, warehouse workshops, boiler and engine house.
	DESIGNATION:	Listed Building grade II*	Interiors and roofs stripped for refurbishment. Part lacks roof covering.
	CONDITION:	Very bad	5

Vacant/not in use

A (A)

1217132

1216966

C	Engli	sh F	ler	itage
---	-------	------	-----	-------



	OWNER TYPE:	Commercial company	
	LIST ENTRY NUMBER:	1216965	Contact: Tammy Whitaker 01904 601880
No. of the lot of the	SITE NAME:	Offices and workshop ranges at Westwood Mills, Lowestwood Lane, Linthwaite, Huddersfield	An early C19 mill complex, with some later C19 alterations. Buildings include former scribbling, carding and fulling mill, office, warehouse, workshops, boiler and engine
	DESIGNATION:	Listed Building grade II*	house. Interiors and roofs stripped for refurbishment. Part lacks roof covering.
	CONDITION:	Very bad	-
	OCCUPANCY:	Vacant/not in use	
-	PRIORITY CATEGORY:	A (New entry)	
2	OWNER TYPE:	Commercial company	

© English Heritage



An early C19 mill complex, with some later C19 West Block at Westwood Mills, SITE NAME: Lowestwood Lane, Linthwaite, alterations. Buildings include former scribbling, carding and Huddersfield fulling mill, office, warehouse, workshops, boiler and engine house. Interiors and roofs stripped for refurbishment. Part DESIGNATION: Listed Building grade II* lacks roof covering. CONDITION: Very bad OCCUPANCY: Vacant/not in use PRIORITY CATEGORY: A (New entry) OWNER TYPE: Commercial company LIST ENTRY NUMBER:

© English Heritage



	SITE NAME:	Hopton Congregational Church, Calder Road, Mirfield	Former church and attached school buildings to rear dated 1829. Largely unaltered and retaining box pews in the body
	DESIGNATION:	Listed Building grade II*	of the church and original windows throughout. Water penetration has resulted in patches of timber decay and a
-	CONDITION:	Fair	failing roof truss. Planning Permission granted for enabling development subject to a Section 106 agreement over
	OCCUPANCY:	Vacant/not in use	phasing of repair work to the church. Some repairs to roof
E	PRIORITY CATEGORY:	C (C)	already carried out.
1	OWNER TYPE:	Private	
	LIST ENTRY NUMBER:	1134675	Contact: Tammy Whitaker 01904 601880

© English Heritage

PRIORITY CATEGORIES

- Immediate risk of further rapid deterioration or loss of fabric; no А
- solution agreed. Immediate risk of further rapid deterioration or loss of fabric; в solution agreed but not yet implemented.
- C Slow decay; no solution agreed.
- Slow decay; solution agreed but F not yet implemented.

D

Е

Under repair or in fair to good repair, but no user identified; or under threat of vacancy with no obvious new user (applicable only to buildings capable of beneficial use).

Repair scheme in progress and (where applicable) end use or user identified; functionally redundant buildings with new use agreed but not yet implemented.

NOTE Last year's priority category is shown in brackets, otherwise 'New entry' is noted.

Contact: Tammy Whitaker 01904 601880

Contact: Tammy Whitaker 01904 601880

- CA
- LB LPA
- Conservation Area Listed Building Local Planning Authority National Park NP RPG
- Registered Park and Garden Scheduled Monument
- SM
- UA Unitary Authority WHS World Heritage Site

KM	SITE NAME:	Christ Church, Church Lane, Batley and Liversedge	1812-16 by Thomas Taylor of Leeds. Gothic in style with west tower. Tower roofs are in poor repair. Grant offered
1 X	DESIGNATION:	Listed Place of Worship grade II	in March 2012 under Repair Grants for Places of Worship and works underway.
	CONDITION:	Poor	
1 Har	PRIORITY CATEGORY:	F (D)	
	OWNER TYPE:	Religious organisation	
CITER OF MALES	LIST ENTRY NUMBER:	1313710	Contact: Tammy Whitaker 01904 601880

© English Heritage

SITE NAME:	Parish Church of St Peter, Kirkgate, Birstall	One of the earliest churches to occupy the present site of St Peter's was built circa 1100. The present church was
 DESIGNATION:	Listed Place of Worship grade II*	essentially rebuilt in the 1860s. Grant offered in December 2010 under Repair Grants for Places of Worship for roof
CONDITION:	Poor	and masonry repairs, and works are underway.
PRIORITY CATEGORY:	F (D)	
OWNER TYPE:	Religious organisation	
LIST ENTRY NUMBER:	34648	Contact: Tammy Whitaker 01904 601880

© English Heritage

	SITE NAME:	Church of St Mary, Spen Lane, Cleckheaton	1850-51 by Dobson of Leeds, Gothic in style with north west tower. Tower in poor repair. Chancel and south
	DESIGNATION:	Listed Place of Worship grade II	transept roofs are leaking. Grant offered in March 2012 under Repair Grants for Places of Worship and works
	CONDITION:	Poor	underway.
	PRIORITY CATEGORY:	F (D)	
	OWNER TYPE:	Religious organisation	
	LIST ENTRY NUMBER:	846 3	Contact: Tammy Whitaker 01904 601880

© English Heritage

	SITE NAME:	Church of St Michael and All Angels, Church Street, Dewsbury	Fine medieval tower, chancel and side chapels. Nave and aisles by GE Street. The Savile Chapel, built in 1477 contains fine glass of the same date. This rare medieval
	DESIGNATION:	Listed Place of Worship grade I	survival of glass is now threatened and needs to be displayed within a controlled environment if it is to survive.
TO ALC FOLLA	CONDITION:	Poor	Grant offered in December 2011 under Repair Grants for Places of Worship for this purpose and also to carry out a
	PRIORITY CATEGORY:	F (D)	programme of urgent conservation works to restore
© English Heritage	OWNER TYPE:	Religious organisation	important C17 and C18 funerary monuments, all of which have suffered damage from water ingress; works are now
	LIST ENTRY NUMBER:	1200754	underway.
			Contact: Tammy Whitaker 01904 601880
	SITE NAME:	Church of St Michael, Church Street, Denby Dale	Church in the Perpendicular style. South wall probably early medieval, the rest early C15 with slightly later tower
	DESIGNATION:	Listed Place of Worship grade I	and chapel of 1632. Tower roof, rainwater goods and south porch in poor condition. Grant offered in December
	CONDITION:	Poor	2012 under Repair Grants for Places of Worship.
	PRIORITY CATEGORY:	D (New entry)	
	OWNER TYPE:	Religious organisation	

© English Heritage

PRIORITY CATEGORIES

- Immediate risk of further rapid deterioration or loss of fabric; no А
- Immediate risk of further rapid deterioration or loss of fabric; solution agreed but not yet В implemented.
- C Slow decay; no solution agreed.

1135290

LIST ENTRY NUMBER:

 D Slow decay; solution agreed but F not yet implemented.
 E Under repair or in fair to good repair, but no user identified; or under threat of vacancy with no obvious new user (applicable only to buildings capable of beneficial use) use).

Repair scheme in progress and (where applicable) end use or user identified; functionally redundant buildings with new use agreed but not yet implemented.

NOTE Last year's priority category is shown in brackets, otherwise 'New entry' is noted.

Contact: Tammy Whitaker 01904 601880

- CA LB LPA NP RPG SM
- Conservation Area Listed Building Local Planning Authority National Park Registered Park and Garden Scheduled Monument
- UA Unitary Authority WHS World Heritage Site

P A	SITE NAME:	Church of St Aidan, Radcliffe Street, Skelmanthorpe, Denby Dale	St Aidan's was opened on September 28 1895. Urgent repairs have been carried out to the bellcote and chimney. Further roof repairs will be required in the future.
	DESIGNATION:	Listed Place of Worship grade II	
	CONDITION:	Poor	
	PRIORITY CATEGORY:	C (C)	
Constant of	OWNER TYPE:	Religious organisation	
	LIST ENTRY NUMBER:	1135306	Contact: Tammy Whitaker 01904 601880
CC			

© PCC

100

E.

+	SITE NAME:	Church of the Holy Spirit, Bath Road, Heckmondwike	Roman Catholic church, 1914-15, with minor late C20 alterations. Byzantine revival style. Grant offered in March
	DESIGNATION:	Listed Place of Worship grade II	2011 under Repair Grants for Places of Worship for roof and window repairs and works are underway.
A THE	CONDITION:	Poor	
	PRIORITY CATEGORY:	F (D)	
	OWNER TYPE:	Religious organisation	
	LIST ENTRY NUMBER:	1379826	Contact: Tammy Whitaker 01904 601880

© English Heritage

	SITE NAME:	Church of St Peter, Kirkgate, Huddersfield	The present church is the third to have stood on the site and was built in 1836. The internal plaster work and the
	DESIGNATION:	Listed Place of Worship grade II*	roofs have been repaired with grant offers in December 2010 under Repair Grants for Places of Worship. A further
	CONDITION:	Poor	grant offered in December 2012 under Repair Grants for Places of Worship towards stonework repairs and work is
	PRIORITY CATEGORY:	F (D)	underway.
	OWNER TYPE:	Religious organisation	
	LIST ENTRY NUMBER:	1134977	Contact: Tammy Whitaker 01904 601880

© English Heritage

	SITE NAME:	Church of St Thomas, Manchester Road, Huddersfield	Church of 1857-59 by Sir George Gilbert Scott with impressive south west tower and spire. Roofs and tower
	DESIGNATION:	Listed Place of Worship grade II*	masonry in poor condition. Grant offered in December 2011 under Repair Grants for Places of Worship and
1.13	CONDITION:	Poor	works underway for roof repairs.
a Tank	PRIORITY CATEGORY:	D (D)	
	OWNER TYPE:	Religious organisation	
- The second	LIST ENTRY NUMBER:	1134950	Contact: Tammy Whitaker 01904 601880

© English Heritage

ato. No	SITE NAME:	The Apostolic Church, Mountjoy Road, Huddersfield	Small mid-C19 Apostolic Church constructed from ashlar to facade, with rock-cut stone elsewhere and rusticated
	DESIGNATION:	Listed Place of Worship grade II	quoins. Simple rectangular plan with four-bay facade. In poor condition.
	CONDITION:	Poor	
	PRIORITY CATEGORY:	C (C)	
	OWNER TYPE:	Religious organisation	
-	LIST ENTRY NUMBER:	1228182	Contact: Tammy Whitaker 01904 601880

© English Heritage

PRIORITY CATEGORIES

- Immediate risk of further rapid deterioration or loss of fabric; no А
- Immediate risk of further rapid deterioration or loss of fabric; solution agreed but not yet В implemented.
- C Slow decay; no solution agreed.
- D Slow decay; solution agreed but F not yet implemented.
 E Under repair or in fair to good repair, but no user lidentified; or under threat of vacancy with no obvious new user (applicable only to buildings capable of beneficial use) use).

Repair scheme in progress and (where applicable) end use or user identified; functionally redundant buildings with new use agreed but not yet implemented.

NOTE Last year's priority category is shown in brackets, otherwise 'New entry' is noted.

- CA Conservation Area LB Listed Building LPA Local Planning Authon NP National Park RPG Registered Park and 0 SM Scheduled Monumen UA Unitary Authority WHS World Heritage Site

 - Conservation Area Listed Building Local Planning Authority National Park Registered Park and Garden Scheduled Monument

K	SITE NAME:	Church of St John, St John's Road, Huddersfield	Fine Victorian church by William Butterfield. West tower and spire. Structural movement in south wall. Two phases
	DESIGNATION:	Listed Place of Worship grade II*	of grant offered in December 2011 and December 2012 under Repair Grants for Places of Worship and works
	CONDITION:	Poor	underway.
	PRIORITY CATEGORY:	F (B)	
	OWNER TYPE:	Religious organisation	
	LIST ENTRY NUMBER:	1217625	Contact: Tammy Whitaker 01904 601880

© English Heritage

	Shelley Far Bank, Kirkburton poor repair. Grant offered in March 2012 under Reg	1785-86 classical chapel with stone slate roof. Roofs in poor repair. Grant offered in March 2012 under Repair	
	DESIGNATION:	Listed Place of Worship grade II	Grants for Places of Worship and repair works are underway.
	CONDITION:	Poor	
	PRIORITY CATEGORY:	F (D)	
	OWNER TYPE:	Religious organisation	
and the case	LIST ENTRY NUMBER:	1183949	Contact: Tammy Whitaker 01904 601880

© English Heritage

	SITE NAME:	Church of St Bartholomew, Greens End Road, Meltham	Georgian church with early Victorian tower and late Victorian chancel. The tower stonework is in poor
	DESIGNATION:	Listed Place of Worship grade II	condition and the interior damp. The roof coverings are failing. Grant offered in March 2012 under Repair Grants
	CONDITION:	Poor	for Places of Worship for tower repair. Further phases of repair will be necessary.
	PRIORITY CATEGORY:	D (D)	repair win be necessary.
	OWNER TYPE:	Religious organisation	
	LIST ENTRY NUMBER:	1313662	Contact: Tammy Whitaker 01904 601880

© English Heritage

SITE NAME:	Church of St Mary, Church Lane, Mirfield	Large Victorian church dating from 1871, designed in the Early English style by Sir George Gilbert Scott. High-level
DESIGNATION:	Listed Place of Worship grade II*	tower masonry and tower roof covering are in poor condition, rainwater goods are also in poor condition.
CONDITION:	Poor	These defects are allowing water into the building, which is damaging the fabric and finishes of the church.
PRIORITY CATEGORY:	C (New entry)	
OWNER TYPE:	Religious organisation	
LIST ENTRY NUMBER:	1134677	Contact: Tammy Whitaker 01904 601880

© English Heritage

STE NAMEEmerge Degrade Degrad					
CONDITION:Generally unsatisfactory with major localised problemsTREND:DecliningPRINCIPAL VULNERABILITY:Scrub/tree growthNEW ENTRY?:NoOWNER TYPE:PrivateCONTACT:Tammy Whitaker 01904 601880SITE NAME:Late prehistoric enclosed settlement on Castle Hill, Storm north of BrowtowInterstore Lodge, Denby DaleDESIGNATION:Scheduled MonumentLIST ENTRY NUMBER:1018554CONDITION:Extensive significant problemsTREND:DecliningPRINCIPAL VULNERABILITY:Arable ploughingNEW ENTRY?:No	SITE NAME:	Emley Day Holes, 200m east of Churchill Farm, Denby Dale			
CONDITION: problems FRINCIPAL VULNERABILITY: Scrub/tree growth NEW ENTRY?: No OWNER TYPE: Private CONTACT: Tammy Whitaker 01904 601880 SITE NAME: Late prehistoric enclosed settlement on Castle Hill Som north of Brown by Dale DESIGNATION: Scheduled Monument LIST ENTRY NUMBER: 1018554 CONDITION: Extensive significant problems TREND: Declining PRINCIPAL VULNERABILITY: Arable ploughing NEW ENTRY?: No	DESIGNATION:	Scheduled Monument	LIST ENTRY NUMBER:	1017656	
OWNER TYPE: Private CONTACT: Tammy Whitaker 01904 601880 SITE NAME: Late prehistoric enclosed settlement on Castle Hills Stom north of Broadstone Lodge, Denby Dale DESIGNATION: Scheduled Monument LIST ENTRY NUMBER: 1018554 CONDITION: Extensive significant problems TREND: Declining PRINCIPAL VULNERABILITY: Arable ploughing NEW ENTRY?: No	CONDITION:		TREND:	Declining	
SITE NAME: Late prehistoric enclosed settlement on Castle Hill >50m north of Brownet Lodge, Denby Dale DESIGNATION: Scheduled Monument LIST ENTRY NUMBER: 1018554 CONDITION: Extensive significant problems TREND: Declining PRINCIPAL VULNERABILITY: Arable ploughing NEW ENTRY?: No	PRINCIPAL VULNERABILITY:	Scrub/tree growth	NEW ENTRY?:	No	
DESIGNATION: Scheduled Monument LIST ENTRY NUMBER: 1018554 CONDITION: Extensive significant problems TREND: Declining PRINCIPAL VULNERABILITY: Arable ploughing NEW ENTRY?: No	OWNER TYPE:	Private	CONTACT:	Tammy Whitaker 01904 601880	
CONDITION: Extensive significant problems TREND: Declining PRINCIPAL VULNERABILITY: Arable ploughing NEW ENTRY?: No	SITE NAME:	Late prehistoric enclosed settlement on Castle Hill, 550m north of Broadstone Lodge, Denby Dale			
PRINCIPAL VULNERABILITY: Arable ploughing NEW ENTRY?: No	DESIGN LATION I				
	DESIGNATION:	Scheduled Monument	LIST ENTRY NUMBER:	1018554	
OWNER TYPE:PrivateCONTACT:Tammy Whitaker 01904 601880					
	CONDITION:	Extensive significant problems	TREND:	Declining	

PRIORITY CATEGORIES

Immediate risk of further rapid deterioration or loss of fabric; no А

B Immediate risk of further rapid deterioration or loss of fabric; solution agreed.
 C Slow decay; no solution agreed.

 D Slow decay; solution agreed but F not yet implemented.
 E Under repair or in fair to good repair, but no user identified; or under threat of vacancy with no obvious new user (applicable only to buildings capable of beneficial use) use).

Repair scheme in progress and (where applicable) end use or user identified; functionally redundant buildings with new use agreed but not yet implemented.

NOTE Last year's priority category is shown in brackets, otherwise 'New entry' is noted.

- CA Conservation Area LB Listed Building LPA Local Planning Authon NP National Park RPG Registered Park and 0 SM Scheduled Monumen UA Unitary Authority WHS World Heritage Site Conservation Area Listed Building Local Planning Authority National Park Registered Park and Garden Scheduled Monument

HERITAGE AT RISK 2013 / YORKSHIRE / KIRKLEES / LEEDS

SITE NAME:	Medieval ironstone pits south of Bentley Grange, I	Denby Dale	
DESIGNATION:	Scheduled Monument	LIST ENTRY NUMBER:	1005786
CONDITION:	Generally satisfactory but with significant localised problems	TREND:	Declining
PRINCIPAL VULNERABILITY:	Scrub/tree growth	NEW ENTRY?:	No
OWNER TYPE:	Private	CONTACT:	Tammy Whitaker 01904 601880
SITE NAME:	Crosland Lower Hall moated site, Meltham		
DESIGNATION:	Scheduled Monument	LIST ENTRY NUMBER:	1013896
CONDITION:	Generally satisfactory but with significant localised problems	TREND:	Declining
PRINCIPAL VULNERABILITY:	Development requiring planning permission	NEW ENTRY?:	No
OWNER TYPE:	Private	CONTACT:	Tammy Whitaker 01904 601880
site name:	Birkby, Huddersfield		
DESIGNATION:	Conservation Area	NEW ENTRY?:	No
CONDITION:	Very bad	TREND:	Deteriorating
VULNERABILITY:	High	CONTACT:	Anne Ross (LPA) 01484 222066
SITE NAME:	Dewsbury		
DESIGNATION:	Conservation Area	NEW ENTRY?:	No
CONDITION:	Very bad	TREND:	Deteriorating
VULNERABILITY:	Medium	CONTACT:	Anne Ross (LPA) 01484 222066
SITE NAME:	Edgerton, Huddersfield		
DESIGNATION:	Conservation Area	NEW ENTRY?:	No
CONDITION:	Poor	TREND:	Deteriorating
VULNERABILITY:	Medium	CONTACT:	Anne Ross (LPA) 01484 222066
SITE NAME:	Holmfirth		
DESIGNATION:	Conservation Area	NEW ENTRY?:	No
CONDITION:	Poor	TREND:	No significant change
VULNERABILITY:	High	CONTACT:	Anne Ross (LPA) 01484 222066

LEEDS



SITE NAME: Rothwell Castle, Church Street (off) DESIGNATION: Scheduled Monument, CA CONDITION: Poor OCCUPANCY: N/A PRIORITY CATEGORY: C (C) OWNER TYPE: Private LIST ENTRY NUMBER: 1005792

Ruined chapel to medieval manor complex. C14. Masonry needs to be consolidated. The site is part of an active Local Heritage Initiative scheme to investigate its surroundings.

© English Heritage

Contact: Tammy Whitaker 01904 601880

PRIORITY CATEGORIES

Immediate risk of further rapid deterioration or loss of fabric; no А

D

Е

- solution agreed. Immediate risk of further rapid deterioration or loss of fabric; В solution agreed but not yet implemented.
- C Slow decay; no solution agreed.
- Slow decay; solution agreed but F not yet implemented.

Under repair or in fair to good repair, but no user identified; or under threat of vacancy with no obvious new user (applicable only to buildings capable of beneficial use).

Repair scheme in progress and (where applicable) end use or user identified; functionally redundant buildings with new use agreed but not yet implemented.

NOTE Last year's priority category is shown in brackets, otherwise 'New entry' is noted.

- CA LB LPA
- Conservation Area Listed Building Local Planning Authority National Park
- NP RPG
- Registered Park and Garden Scheduled Monument SM
- UA WHS Unitary Authority World Heritage Site

HERITAGE AT RISK 2013 / YORKSH	ire / Leeds		
A	SITE NAME:	Stank Hall quasi-manorial site, Dewsbury Road	Remains of a major yeoman farm of sub-manorial type, with surviving barn of C15 of eight bays. Southern-most
	DESIGNATION:	Scheduled Monument and Listed Building grade II*, CA	bays rebuilt in stone mid C17. Roof slates missing. Temporary roof now put in place.
	CONDITION:	Very bad	
The second of	OCCUPANCY:	Vacant/not in use	
	PRIORITY CATEGORY:	A (A)	
	OWNER TYPE:	Local authority	
	LIST ENTRY NUMBER:	1002985 and 1375339	Contact: Tammy Whitaker 01904 601880
	SITE NAME:	Temple Works gate lodge, Marshall Street, Holbeck	Small derelict gate lodge to spinning, water, steam and flax mill of 1836-40 designed by Bonomi in the Egyptian style.
MI - LUID	DESIGNATION:	Listed Building grade II*, CA	Walls stable, but lacks a roof.
	CONDITION:	Poor	
ANTON SALES	OCCUPANCY:	N/A	
	PRIORITY CATEGORY:	С (С)	
	OWNER TYPE:	Commercial company	
© English Heritage Archive	LIST ENTRY NUMBER:	1375166	Contact: Tammy Whitaker 01904 601880
A.	SITE NAME:	Ledston Hall, Hall Lane, Ledston	Country house now partly subdivided into flats, situated in
	DESIGNATION:	Listed Building grade I, RPG grade II*	late C17/C18 walled gardens with terraces to south and west, grass terraces to the east and an early C18 park to the north. Five periods of building starting in c1200 with
	CONDITION:	Poor	chapel and kitchen. Landscape condition is generally fair to good. A conservation plan and strategic plan have been
	OCCUPANCY:	Part occupied/part in use	completed for the estate and discussions are ongoing about
	PRIORITY CATEGORY:	D (E)	future long-term uses. A programme of priority repairs has been identified.
	OWNER TYPE:	Private	
© English Heritage	LIST ENTRY NUMBER:	1237569	Contact: Tammy Whitaker 01904 601880
100000	SITE NAME:	First Leeds White Cloth Hall, 98-101 (consecutive), Kirkgate, Leeds	An exceptionally rare example of an early C18 arcaded cloth hall, built in 1711. The building is derelict and deteriorating, the west wing was subjected to emergency
an and a second second	DESIGNATION:	Listed Building grade II*, CA	demolition in 2010. Part of generally dilapidated block along Kirkgate, which has been included in a Heritage
	CONDITION:	Very bad	Lottery Fund Townscape Heritage Initiative programme.
	OCCUPANCY:	Vacant/not in use	
	PRIORITY CATEGORY:	C (C)	
	OWNER TYPE:	Commercial company	
© English Heritage	LIST ENTRY NUMBER:	1375042	Contact: Tammy Whitaker 01904 601880
-	SITE NAME:	Temple Mill, Marshall Street, Holbeck, Leeds	Brick-vaulted former spinning shed by Bonomi, Egyptian facade, 1836-40. Brick-vaulted roof with circular rooflights.
A A	DESIGNATION:	Listed Building grade I, CA	Failure of tie bar has caused collapse of two front bays. Other bays vulnerable to similar failure. Proposals for
/ TELAN	CONDITION:	Very bad	structural repair have been developed and are under discussion.
	OCCUPANCY:	Vacant/not in use	
A THE FEEL	PRIORITY CATEGORY:	D (D)	
	OWNER TYPE:	Commercial company	
	LIST ENTRY NUMBER:	1375162	Contact: Tammy Whitaker 01904 601880
© English Heritage			

PRIORITY CATEGORIES

- Immediate risk of further rapid deterioration or loss of fabric; no А
- B Immediate risk of further rapid deterioration or loss of fabric; solution agreed.
 C Slow decay; no solution agreed.

 D Slow decay; solution agreed but F not yet implemented.
 E Under repair or in fair to good repair, but no user lidentified; or under threat of vacancy with no obvious new user (applicable only to buildings capable of beneficial use) use).

Repair scheme in progress and (where applicable) end use or user identified; functionally redundant buildings with new use agreed but not yet implemented.

NOTE Last year's priority category is shown in brackets, otherwise 'New entry' is noted.

- CA Conservation Area LB Listed Building LPA Local Planning Authon NP National Park RPG Registered Park and 0 SM Scheduled Monumen UA Unitary Authority WHS World Heritage Site
 - Conservation Area Listed Building Local Planning Authority National Park Registered Park and Garden Scheduled Monument

	SITE NAME:	Hunslet Mill, Goodman Street, Hunslet, Leeds	Flax mill of 1838 with later infill in south block. Housing development agreed, but not yet underway.
	DESIGNATION:	Listed Building grade II*	
	CONDITION:	Poor	
	OCCUPANCY:	Vacant/not in use	
	PRIORITY CATEGORY:	D (D)	
and the second	OWNER TYPE:	Commercial company	
	LIST ENTRY NUMBER:	1256253	Contact: Tammy Whitaker 01904 601880



© English Heritage Archive

© English Heritage Archive

	SITE NAME:	St Marys Convent Church (Mount Saint Mary), Church Road, Richmond Hill, Leeds	Former Roman Catholic Church, 1852, by Joseph Hansom. Chancel and transepts by EW Pugin, 1866. Gothic style. Presbytery roof slates are partly missing, the windows are
	DESIGNATION:	Listed Building grade II*	boarded and broken and the interior of the church has been stripped. Surveyed following concern of the Council
	CONDITION:	Poor	for public safety. Holding works have been undertaken. Housing development has received consent.
a dit.	OCCUPANCY:	Vacant/not in use	rousing development has received consent.
	PRIORITY CATEGORY:	D (D)	
	OWNER TYPE:	Commercial company	
	LIST ENTRY NUMBER:	1255558	Contact: Tammy Whitaker 01904 601880

Memorial to Queen Victoria, Woodhouse Lane, Woodhouse

Gazebo north of Clumpcliffe

Farmhouse, Methley Lane, Methley, Rothwell

Listed Building grade II*

Listed Building grade II*

Moor, Leeds

Local authority

Poor

N/A

C (C)

1255642



SITE NAME:

DESIGNATION:

CONDITION:

OCCUPANCY:

OWNER TYPE:

SITE NAME:

DESIGNATION:

PRIORITY CATEGORY:

LIST ENTRY NUMBER:

© English Heritage Archive



© English Heritage



	CONDITION:	Very bad			
	OCCUPANCY:	Vacant/not in use			
- STITLE	PRIORITY CATEGORY:	A (B)			
	OWNER TYPE:	Private			
	LIST ENTRY NUMBER:	1135669	Contact: Tammy Whitaker 01904 601880		
	SITE NAME:	Thorpe Hall, Middleton Lane, Thorpe on the Hill	Former farmhouse, 1735. Unitary Development Plan proposes employment land use allocation (offices). Some		
DE	DESIGNATION:	Listed Building grade II*	windows broken and gutters failed. Ceiling collapsed in one room. Roof holed.		
	CONDITION:	Very bad			
	OCCUPANCY:	Vacant/not in use			
	PRIORITY CATEGORY:	A (A)			
	OWNER TYPE:	Private			

discussed.

© English Heritage

PRIORITY CATEGORIES

- Immediate risk of further rapid deterioration or loss of fabric; no А
- solution agreed. Immediate risk of further rapid deterioration or loss of fabric; В solution agreed but not yet implemented.
- С Slow decay; no solution agreed.
- Slow decay; solution agreed but F not yet implemented. Under repair or in fair to good repair, but no user identified; or under threat of vacancy with no

1135039

LIST ENTRY NUMBER:

D

Е

use)

Repair scheme in progress and (where applicable) end use or user identified; functionally redundant buildings with new use agreed but not yet implemented. obvious new user (applicable only to buildings capable of beneficial

NOTE Last year's priority category is shown in brackets, otherwise 'New entry' is noted.

Contact: Tammy Whitaker 01904 601880

1903 by Sir George Frampton. Portland stone base

The figure of Industry is severely damaged and now in store. The remaining bronzes are corroding. Formerly

Hunting lodge dated 1708 on rainwater heads. Total

flanking roofs has failed. Residential conversion being

collapse of the front elevation. Temporary cover on the

located in front of the Town Hall.

Contact: Tammy Whitaker 01904 601880

supporting an enthroned bronze statue of Queen Victoria. The base is flanked by bronzes of "Peace" and "Industry".

- CA
- LB LPA
- Conservation Area Listed Building Local Planning Authority National Park NP
- RPG
- Registered Park and Garden Scheduled Monument SM ŬA
- Unitary Authority World Heritage Site WHS

-	SITE NAME:	Church of the Epiphany, Beech Lane	Grade I listed 1930s art deco church. Roofs and windows in poor condition. Phase one grant offered in December
	DESIGNATION:	Listed Place of Worship grade I	2010 under Repair Grants for Places of Worship and work is underway. Grant offered in December 2012 under
THE REAL	CONDITION:	Poor	Repair Grants for Places of Worship and investigative work for phase two is in progress.
The state	PRIORITY CATEGORY:	D (D)	
	OWNER TYPE:	Religious organisation	
	LIST ENTRY NUMBER:	1255904	Contact: Tammy Whitaker 01904 601880

© English Heritage



and a second	SITE NAME:	Church of St Stephen, Morris Lane	Original church dates to 1829. A new spire was erected in the 1830s after a lightening strike. Grant offered in March	
	DESIGNATION:	Listed Place of Worship grade II	2011 under Repair Grants for Places of Worship for chancel roof repairs and works are underway.	
i s	CONDITION:	Poor		
	PRIORITY CATEGORY:	F (D)		
	OWNER TYPE:	Religious organisation		
1995	LIST ENTRY NUMBER:	1375210	Contact: Tammy Whitaker 01904 601880	

© English Heritage

. dea	SITE NAME:	Church of St Wilfrid, Selby Road	Significant 1930s Expressionist church. Roof in very poor structural condition. One phase of repair complete with
A MAR	DESIGNATION:	Listed Place of Worship grade II*	grant offered in December 2010 under Repair Grants for Places of Worship. Further grants under Repair Grants for
	CONDITION:	Poor	Places of Worship offered in March 2011 and March 2012 for further work.
6	PRIORITY CATEGORY:	F (D)	
-	OWNER TYPE:	Religious organisation	
- All Contract	LIST ENTRY NUMBER:	1256092	Contact: Tammy Whitaker 01904 601880

© English Heritage

0.0

1. A	SITE NAME:	Church of St Mark, St Mark's Road	Early C19 Commissioners' Church with fine west tower. Grant offered in March 2010 under Repair Grants for
	DESIGNATION:	Listed Place of Worship grade II	Places of Worship for roof repairs which are complete. A further grant offered in March 2012 for tower, vestry roof
	CONDITION:	Poor	and aisle stonework.
5 MIA	PRIORITY CATEGORY:	D (D)	
	OWNER TYPE:	Religious organisation	
	LIST ENTRY NUMBER:	1256144	Contact: Tammy Whitaker 01904 601880

© English Heritage

1.1	SITE NAME:	Church of St Paul, Whitehall Road, Morley	Church in the Gothic Revival style dating to 1876-78 with sanctuary remodelled c1928 by Sir Charles Nicholson.
-	DESIGNATION:	Listed Place of Worship grade II	Roofs and windows in poor condition. Grant offered in March 2013 under Repair Grants for Places of Worship.
	CONDITION: Poor	Poor	
	PRIORITY CATEGORY:	D (New entry)	
Service Ar	OWNER TYPE:	Religious organisation	
	LIST ENTRY NUMBER:	1313446	Contact: Tammy Whitaker 01904 601880

© English Heritage

PRIORITY CATEGORIES

Immediate risk of further rapid deterioration or loss of fabric; no А

- Immediate risk of further rapid deterioration or loss of fabric; solution agreed but not yet В implemented.
- C Slow decay; no solution agreed.

 D Slow decay; solution agreed but F not yet implemented.
 E Under repair or in fair to good repair, but no user identified; or under threat of vacancy with no obvious new user (applicable only to buildings capable of beneficial use) use).

Repair scheme in progress and (where applicable) end use or user identified; functionally redundant buildings with new use agreed but not yet implemented.

NOTE Last year's priority category is shown in brackets, otherwise 'New entry' is noted.

- CA Conservation Area LB Listed Building LPA Local Planning Authon NP National Park RPG Registered Park and 0 SM Scheduled Monumen UA Unitary Authority WHS World Heritage Site
 - Conservation Area Listed Building Local Planning Authority National Park Registered Park and Garden Scheduled Monument

A A A A A A A A A A A A A A A A A A A	SITE NAME:	Church of St Andrew, Haw Lane, Yeadon and Guiseley	Church by Thomas and Francis Healey dating to 1890-91 in the Arts and Crafts Perpendicular style. Distinctive
	DESIGNATION:	Listed Place of Worship grade II	octagonal bell turret with wooden traceried bellcote and ogival cap. Roofs, rainwater goods and some glazing in
	CONDITION:	Poor	poor condition. Bell turret also in poor condition. Water ingress has caused internal rot and damage to finishes.
	PRIORITY CATEGORY:	D (New entry)	Grant offered in March 2013 under Repair Grants for
	OWNER TYPE:	Religious organisation	Places of Worship.
	LIST ENTRY NUMBER:	3 3 7	Contact: Tammy Whitaker 01904 601880

© English Heritage

SITE NAME:	Cairn west of Craven Hall Hill		
DESIGNATION:	Scheduled Monument	LIST ENTRY NUMBER:	1010355
CONDITION:	Generally unsatisfactory with major localised problems	TREND:	Declining
PRINCIPAL VULNERABILITY:	Plant growth	NEW ENTRY?:	No
OWNER TYPE:	Private	CONTACT:	Tammy Whitaker 01904 601880
SITE NAME:	Medieval farmstead in Ireland Wood, 150m nort	h east of Cookridge H	lospital
DESIGNATION:	Scheduled Monument	LIST ENTRY NUMBER:	1018553
CONDITION:	Generally unsatisfactory with major localised problems	TREND:	Declining
PRINCIPAL VULNERABILITY:	Vehicle damage/erosion - extensive	NEW ENTRY?:	No
OWNER TYPE:	Other	CONTACT:	Tammy Whitaker 01904 601880
site name:	Stone hut circle settlement in Clayton Wood on	the south west side o	of Iveson Drive
DESIGNATION:	Scheduled Monument	LIST ENTRY NUMBER:	1018814
CONDITION:	Generally unsatisfactory with major localised problems	TREND:	Declining
PRINCIPAL VULNERABILITY:	Visitor erosion - extensive	NEW ENTRY?:	No
OWNER TYPE:	Local authority	CONTACT:	Tammy Whitaker 01904 601880
site name:	Stone hut circle settlement in Iveson Wood		
DESIGNATION:	Scheduled Monument	LIST ENTRY NUMBER:	1018815
CONDITION:	Generally unsatisfactory with major localised problems	TREND:	Declining
PRINCIPAL VULNERABILITY:	Visitor erosion - extensive	NEW ENTRY?:	No
OWNER TYPE:	Local authority	CONTACT:	Tammy Whitaker 01904 601880
site name:	Linear earthwork, part of the Aberford Dyke sys Aberford / Stutton with Hazlewood	stem, extending 770m	east from Humphrey Dale Cottage,
DESIGNATION:	Scheduled Monument	LIST ENTRY NUMBER:	1016953
CONDITION:	Extensive significant problems	TREND:	Declining
PRINCIPAL VULNERABILITY:	Arable ploughing	NEW ENTRY?:	No
OWNER TYPE:	Private	CONTACT:	Tammy Whitaker 01904 601880
SITE NAME:	Linear earthworks known as Woodhouse Moor Lotherton cum Aberford / Saxton with Scarthing		, part of the Aberford Dyke system,
DESIGNATION:	Scheduled Monument	LIST ENTRY NUMBER:	1016954
	Generally unsatisfactory with major localised	TREND:	Declining
CONDITION:	problems	Includ.	Deciming
CONDITION: PRINCIPAL VULNERABILITY:		NEW ENTRY?:	No

PRIORITY CATEGORIES

Immediate risk of further rapid deterioration or loss of fabric; no А

solution agreed. Immediate risk of further rapid deterioration or loss of fabric; solution agreed but not yet implemented. В

C Slow decay; no solution agreed.

 D Slow decay; solution agreed but F not yet implemented.
 E Under repair or in fair to good repair, but no user lidentified; or under threat of vacancy with no obvious new user (applicable only to buildings capable of beneficial use) use).

Repair scheme in progress and (where applicable) end use or user identified; functionally redundant buildings with new use agreed but not yet implemented.

NOTE Last year's priority category is shown in brackets, otherwise 'New entry' is noted.

- CA Conservation Area LB Listed Building LPA Local Planning Authon NP National Park RPG Registered Park and 0 SM Scheduled Monumen UA Unitary Authority WHS World Heritage Site Conservation Area Listed Building Local Planning Authority National Park Registered Park and Garden Scheduled Monument

SITE NAME:	Howley Hall: a 16th century country house and gardens, Morley			
DESIGNATION:	Scheduled Monument		LIST ENTRY NUMBER:	1016323
CONDITION:	Generally satisfactory but with significant localised problems		TREND:	Declining
PRINCIPAL VULNERABILITY:	Scrub/tree grow	th	NEW ENTRY?:	No
OWNER TYPE:	Private		CONTACT:	Tammy Whitaker 01904 601880
SITE NAME:	Settlement site r	evealed by aerial photography nea	r Moat House, Wal	ton / Wighill
DESIGNATION:	Scheduled Monu	ment	LIST ENTRY NUMBER:	1003801
CONDITION:	Extensive significa	ant problems	TREND:	Declining
PRINCIPAL VULNERABILITY:	Arable ploughing		NEW ENTRY?:	No
OWNER TYPE:	Private		CONTACT:	Tammy Whitaker 01904 601880
à Nh	SITE NAME:	Oulton Hall	Park and pleasur	e grounds laid out in 1809-10 in part to
	DESIGNATION:	Registered Park and Garden grade II, 2 LBs, part in CA	designs by Humphry Repton, with mid C19 additions b WA Nesfield. Chequered C20 history and now split as hotel and golf course. De Vere hotel group restored th main building. The garden layout survives in part but go course and new development predominate.	
	CONDITION:	Generally satisfactory but with significant localised problems		
	VULNERABILITY:	Low		
1	TREND:	Stable		
	NEW ENTRY?:	No		
© English Heritage	OWNER TYPE:	Mixed, multiple owners		
	LIST ENTRY NUMBER:	1000413	Contact: Tammy Whitaker 01904 601880	
4	SITE NAME:	High Royds Hospital, Aireborough	The grounds of an echelon-style psychiatric hospital, opened in 1888, including airing courts, sports ground	
	DESIGNATION:	Registered Park and Garden grade II, LB grade II	residential use in grounds. Historic	arkland. Hospital under conversion to cluding extensive new build within the clandscape now significantly compromise
	CONDITION:	Extensive significant problems	and peripheral ar	reas neglected.

© English Heritage

	1001107		
SITE NAME:	Buslingthorpe, Leeds		
DESIGNATION:	Conservation Area	NEW ENTRY?:	No
CONDITION:	Poor	TREND:	Deteriorating
VULNERABILITY:	High	CONTACT:	Phil Ward (LPA) 0113 247 8146
SITE NAME:	Chapeltown, Leeds		
DESIGNATION:	Conservation Area, 10 LBs	NEW ENTRY?:	No
CONDITION:	Very bad	TREND:	Improving significantly
VULNERABILITY:	Low	CONTACT:	Phil Ward (LPA) 0113 247 8146
SITE NAME:	Headingley Hill, Hyde Park and Woodhouse Moor,	Leeds	
DESIGNATION:	Conservation Area	NEW ENTRY?:	Yes
CONDITION:	Poor	TREND:	Deteriorating

PRIORITY CATEGORIES

VULNERABILITY:

A Immediate risk of further rapid deterioration or loss of fabric; no

Immediate risk of further rapid deterioration or loss of fabric; solution agreed but not yet В implemented.

C Slow decay; no solution agreed.

VULNERABILITY:

NEW ENTRY ?:

OWNER TYPE:

LIST ENTRY NUMBER:

TREND:

Low

D

Е

High

No

Declining

1001469

Mixed, multiple owners

Slow decay: solution agreed but F not yet implemented. Under repair or in fair to good repair, but no user identified; or under threat of vacancy with no obvious new user (applicable only to buildings capable of beneficial use) use).

Repair scheme in progress and (where applicable) end use or user identified; functionally redundant buildings with new use agreed but not yet implemented.

NOTE Last year's priority category is shown in brackets, otherwise 'New entry' is noted.

CONTACT:

Contact: Tammy Whitaker 01904 601880

ABBREVIATIONS

Phil Ward (LPA) 0113 247 8146

CA LB LPA

NP RPG SM

Conservation Area Listed Building Local Planning Authority National Park Registered Park and Garden Scheduled Monument

UA Unitary Authority WHS World Heritage Site

HERITAGE AT RISK 2013 / YORKSHIRE / LEEDS / WAKEFIELD

SITE NAME:	Holbeck, Leeds		
DESIGNATION:	Conservation Area	NEW ENTRY?:	No
CONDITION:	Very bad	TREND:	No significant change
VULNERABILITY:	BILITY: Medium		Phil Ward (LPA) 0113 247 8146
SITE NAME:	Stank Hall, Leeds		
DESIGNATION:	Conservation Area, 3 LBs, SM	NEW ENTRY?:	No
CONDITION:	Very bad	TREND:	Deteriorating
VULNERABILITY:	Medium	CONTACT:	Phil Ward (LPA) 0113 247 8146

WAKEFIELD

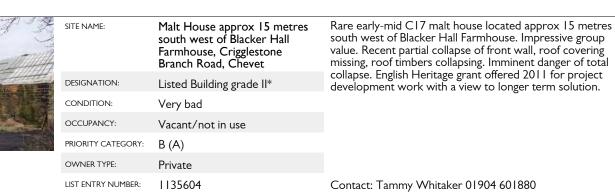


	SITE NAME:	Crown Court House, Wood Street	Built in 1810 in neo-Greek style with extensions of 1849- 50. Two storeys, sandstone ashlar with banded rustication			
	DESIGNATION:	Listed Building grade II*, CA	to all walls. Tetrastyle Doric pedimented portico with eight side steps to stylobate. Central door flanked by sash			
	CONDITION:	Very bad	windows with glazing bars. Plain parapets to one-storey side wings. Set back two-storey left section has three pairs			
	OCCUPANCY:	Vacant/not in use	of windows and an entablature and blocking course			
1400	PRIORITY CATEGORY:	A (New entry)	continuous with return of main block. Unoccupied, grave condition. Roofs in very poor condition. No solution			
	OWNER TYPE:	Private	agreed.			
	LIST ENTRY NUMBER:	1258996	Contact: Tammy Whitaker 01904 601880			

© English Heritage

© English Heritage





	SITE NAME:	Pontefract Castle, Pontefract	Substantial ruins comprising motte, bailey and Saxon
	DESIGNATION:	Scheduled Monument, CA	cemetery. The fabric of the ruins needs substantial consolidation. A condition survey has been prepared.
	CONDITION:	Poor	Grant has been awarded for the first three phases of repair. Emergency works complete.
	OCCUPANCY:	N/A	repair. Energency works complete.
	PRIORITY CATEGORY:	B (B)	
	OWNER TYPE:	Local authority	
	LIST ENTRY NUMBER:	1010127	Contact: Tammy Whitaker 01904 601880

© English Heritage

	SITE NAME:	The Hermitage, Southgate, Pontefract	The Hermitage consists of two below ground chambers hewn out of sandstone. The deeper chamber dates from
	DESIGNATION:	Listed Building grade I	1386 and consists of a short corridor which leads to a spiral stair which descends to a well. The second chamber,
	CONDITION:	Poor	known as the Oratory, is later and consists of a spiral stair which leads to a cell with altar and fireplace. At risk due to
	OCCUPANCY:	Vacant/not in use	flooding. Following completion of a Hydrological Surve
	PRIORITY CATEGORY:	F (A)	solution to flooding has been identified and is being implemented.
	OWNER TYPE:	Health authority	
	LIST ENTRY NUMBER:	1135427	Contact: Tammy Whitaker 01904 601880

© English Heritage

PRIORITY CATEGORIES

- Immediate risk of further rapid deterioration or loss of fabric; no А
- solution agreed. Immediate risk of further rapid deterioration or loss of fabric; в solution agreed but not yet implemented.
- C Slow decay; no solution agreed.
- Slow decay; solution agreed but F not yet implemented.

D

Е

Under repair or in fair to good repair, but no user identified; or under threat of vacancy with no obvious new user (applicable only to buildings capable of beneficial use).

Repair scheme in progress and (where applicable) end use or user identified; functionally redundant buildings with new use agreed but not yet implemented.

NOTE Last year's priority category is shown in brackets, otherwise 'New entry' is noted.

- CA LB
- LPA
- Conservation Area Listed Building Local Planning Authority National Park NP RPG
- Registered Park and Garden Scheduled Monument SM
- UA Unitary Authority WHS World Heritage Site



SITE NAME:	Church in Bretton Park, Park Lane, West Bretton	Church built in 1744 by Sir William Wentworth for his own estate. Ashlar with stone slate roof. In poor condition with
DESIGNATION:	Listed Building grade II*, RPG grade II	water ingress due to condition of roof and rainwater goods. Subject of English Heritage grant with repairs starting Summer 2013.
CONDITION:	Very bad	
OCCUPANCY:	Vacant/not in use	
PRIORITY CATEGORY:	F (New entry)	
OWNER TYPE:	Charity (non-heritage)	
LIST ENTRY NUMBER:	1135462	Contact: Tammy Whitaker 01904 601880

	SITE NAME:	Quaker Meeting House, Pontefract Road, Ackworth	A two storey building in classical style constructed in 1847 from sandstone ashlar with a slate roof. It is currently in use
- Th	DESIGNATION:	Listed Place of Worship grade II*, CA	as part of a school. Low level stonework is badly erodin Two windows are broken. Roof in poor repair.
	CONDITION:	Poor	
	PRIORITY CATEGORY:	C (C)	
	OWNER TYPE:	Religious organisation	
	LIST ENTRY NUMBER:	1135475	Contact: Tammy Whitaker 01904 601880
glish Heritage			

	SITE NAME:	Church of St Mary, New Road, Badsworth	Medieval village church with fine west tower. The sandstone of the south elevation is much eroded. Grant
	DESIGNATION:	Listed Place of Worship grade I, CA	offered in December 2011 under Repair Grants for Places of Worship for repair and works underway.
n nt n	condition: Poor		
	PRIORITY CATEGORY:	F (D)	
	OWNER TYPE:	Religious organisation	
	LIST ENTRY NUMBER:	1052219	Contact: Tammy Whitaker 01904 601880
© English Heritage			

Church of St John, Jackson Rock-faced magnesian limestone church dating to 1878 in SITE NAME: CI2 northern French style to designs of Sir Arthur Lane, Darrington Blomfield. Roofs, masonry and windows are in poor Listed Place of Worship grade II, DESIGNATION: condition. CA CONDITION: Poor PRIORITY CATEGORY: C (New entry) OWNER TYPE: Religious organisation LIST ENTRY NUMBER: 1135502 Contact: Tammy Whitaker 01904 601880

© English Heritage

© Engli

	,
DESIGNATION: Listed Place of Worship grade II* masonry and rainwater goods are in poor condition.	Grant Iaces
CONDITION: Poor of Worship.	
PRIORITY CATEGORY: D (New entry)	
OWNER TYPE: Religious organisation	
LIST ENTRY NUMBER: 1288962 Contact: Tammy Whitaker 01904 601880	Lane, Featherstonethe late C19 and re-ordered in the late 1990s. Roofs, masonry and rainwater goods are in poor condition. Grant offered in December 2012 under Repair Grants for Places of Worship.RITY CATEGORY:D (New entry)NER TYPE:Religious organisation

© English Heritage

PRIORITY CATEGORIES

- Immediate risk of further rapid deterioration or loss of fabric; no А
- solution agreed. Immediate risk of further rapid deterioration or loss of fabric; В solution agreed but not yet implemented.
- C Slow decay; no solution agreed.
- Slow decay; solution agreed but F not yet implemented.

D

Е

Under repair or in fair to good repair, but no user identified; or under threat of vacancy with no obvious new user (applicable only to buildings capable of beneficial use).

Repair scheme in progress and (where applicable) end use or user identified; functionally redundant buildings with new use agreed but not yet implemented.

NOTE Last year's priority category is shown in brackets, otherwise 'New entry' is noted.

- CA LB
- LPA
- Conservation Area Listed Building Local Planning Authority National Park NP RPG
- Registered Park and Garden Scheduled Monument
- SM
- UA Unitary Authority WHS World Heritage Site

	SITE NAME:	Church of the Holy Trinity, Church Street, Ossett	Impressive Victorian church with central tower and spire. Mostly in good repair but stonework and glazing to the
	DESIGNATION:	Listed Place of Worship grade II*	west and east elevations is in poor condition. Work to repair the west end is complete with a grant offered in
	CONDITION:	Poor	December 2010 under Repair Grants for Places of Worship and grant offered in December 2012 under
	PRIORITY CATEGORY:	D (D)	Repair Grants for Places of Worship for repair works
	OWNER TYPE:	Religious organisation	the east end.
	LIST ENTRY NUMBER:	84049	Contact: Tammy Whitaker 01904 601880

© English Heritage

-	SITE NAME:	Church of St Giles, Market Place, Pontefract	Medieval and Georgian town church. North aisle roof and stonework to north and south elevations in poor condition.	
	DESIGNATION:	Listed Place of Worship grade II*, CA	Grant offered in December 2011 under Repair Grants for Places of Worship for repair of masonry to south elevation and repair works in progress. Further phases required.	
	CONDITION:	Poor		
	PRIORITY CATEGORY:	D (D)		
	OWNER TYPE:	Religious organisation		
	LIST ENTRY NUMBER:	1135461	Contact: Tammy Whitaker 01904 601880	

© English Heritage

	SITE NAME:	Church of St Paul, St Paul's Drive, Wakefield	Church of 1823-25 by Atkinson of York, with west tower. Roof in poor condition. Grant offered in March 2012 under
	DESIGNATION:	Listed Place of Worship grade II	Repair Grants for Places of Worship for repair and works are underway.
	CONDITION:	Poor	
	PRIORITY CATEGORY:	F (D)	
	OWNER TYPE:	Religious organisation	
	LIST ENTRY NUMBER:	1273436	Contact: Tammy Whitaker 01904 601880

© English Heritage

SITE NAME:	Earthwork west of Ferrybridge, Knottingley		
DESIGNATION:	Scheduled Monument	LIST ENTRY NUMBER:	1005789
CONDITION:	Extensive significant problems	TREND:	Declining
PRINCIPAL VULNERABILITY:	Arable ploughing	NEW ENTRY?:	No
OWNER TYPE:	Private	CONTACT:	Tammy Whitaker 01904 601880
SITE NAME:	Ferrybridge near Knottingley, Brotherton		
DESIGNATION:	Scheduled Monument, 2 LBs	LIST ENTRY NUMBER:	1005799
CONDITION:	Generally satisfactory but with significant localised problems	TREND:	Declining
PRINCIPAL VULNERABILITY:	Vandalism	NEW ENTRY?:	No
OWNER TYPE:	Local authority	CONTACT:	Tammy Whitaker 01904 601880
SITE NAME:	Newland Preceptory, Newland with Woodhouse N	100r / Normanton	
DESIGNATION:	Scheduled Monument, 2 LBs	LIST ENTRY NUMBER:	1012153
CONDITION:	Extensive significant problems	TREND:	Declining
PRINCIPAL VULNERABILITY:	Development requiring planning permission	NEW ENTRY?:	No
OWNER TYPE:	Private	CONTACT:	Tammy Whitaker 01904 601880

PRIORITY CATEGORIES

Immediate risk of further rapid deterioration or loss of fabric; no А

- Immediate risk of further rapid deterioration or loss of fabric; solution agreed but not yet В
- implemented. C Slow decay; no solution agreed.

 D Slow decay; solution agreed but F not yet implemented.
 E Under repair or in fair to good repair, but no user lacentified; or under threat of vacancy with no obvious new user (applicable only to buildings capable of beneficial use) use).

Repair scheme in progress and (where applicable) end use or user identified; functionally redundant buildings with new use agreed but not yet implemented.

NOTE Last year's priority category is shown in brackets, otherwise 'New entry' is noted.

- CA Conservation Area LB Listed Building LPA Local Planning Authon NP National Park RPG Registered Park and 0 SM Scheduled Monumen UA Unitary Authority WHS World Heritage Site
 - Conservation Area Listed Building Local Planning Authority National Park Registered Park and Garden Scheduled Monument

HERITAGE AT RISK 2013 / YORKSHIRE / WAKEFIELD / YORK (UA)

DESIGNATION: Scheduled Monument Carl and Honsonic Workings, Shartschr DESIGNATION: Scheduled Monument UIST ENTRY NUMBER: 1018399 cONDITION: Generally satisfactory but with significant localised problems Private Contract NEW ENTRY: No OWNER TYPE: Private CONTACT: Tammy Whitaker 01904 601880 STE NAME: Ste of post-medieval tannery, Felkirk, South HiendU STE NAME: Scheduled Monument UIST ENTRY NUMBER: 1005775 CONDITION: Generally unsatisfactory with major localised problems Private CONTACT: Declining PRINCIPAL VULNERABILITY: Vandalism Variation		()		
CONDITION:Generally satisfactory but with significant localised problemsTREND:DecliningPRINCIPAL VULNERABILITY:Vehicle damage/erosion - moderateNEW ENTRY?:Noowner TYPE:PrivateCONTACT:Tammy Whitaker 01904 601880STE NAME:Site of post-medieval tannery, Felkirk, South HieroryIoo5775DESIGNATION:Scheduled MonumentLIST ENTRY NUMBER:1005775conDITION:Generally unsatisfactory with major localised problemsNEW ENTRY?:NoOWNER TYPE:VandalismNEW ENTRY?:Noowner TYPE:PrivateCONTACT:Tammy Whitaker 01904 601880STE NAME:VandalismNEW ENTRY?:Noowner TYPE:VandalismNEW ENTRY?:Noowner TYPE:PrivateCONTACT:Tammy Whitaker 01904 601880STE NAME:Prehistoric enclosed settlement known as South KITY?:NoDESIGNATION:Scheduled MonumentLIST ENTRY NUMBER:1018818CONDITION:Generally unsatisfactory with major localised problemsINET ENTRY NUMBER:1018818CONDITION:Scheduled MonumentINET ENTRY NUMBER:1018818CONDITION:Generally unsatisfactory with major localised problemsTREND:DecliningCONDITION:Generally unsatisfactory with major localised problemsNEW ENTRY?NoPRINCIPAL VULNERABILITY:Plant growthNEW ENTRY?No	SITE NAME:	Sharlston Common coal and ironstone workings, S	harlston	
PRINCIPAL VULNERABILITY:Vehicle damage/erosion - moderateNEW ENTRY:NoOWNER TYPE:PrivateCONTACT:Tammy Whitaker 01904 601880SITE NAME:Site of post-medieval tannery, Felkirk, South Hiendle1005775DESIGNATION:Scheduled MonumentLIST ENTRY NUMBER:1005775CONDITION:Generally unsatisfactory with major localised problemsTREND:DecliningPRINCIPAL VULNERABILITY:VandalismNEW ENTRY:NoOWNER TYPE:PrivateCONTACT:Tammy Whitaker 01904 601880STE NAME:Scheduled MonumentNEW ENTRY:NoSTE NAME:PrivateCONTACT:NoSTE NAME:Scheduled MonumentUST ENTRY NUMBER:1018818STE NAME:Scheduled MonumentUST ENTRY NUMBER:1018818CONDITION:Generally unsatisfactory with major localisedTREND:1018818STE NAME:Scheduled MonumentUST ENTRY NUMBER:1018818CONDITION:Generally unsatisfactory with major localisedTREND:DecliningCONDITION:ProblemsScheduled MonumentNEW ENTRY:NoCONDITION:ProblemsNEW ENTRY:NoPRINCIPAL VULNERABILITY:Plant growthNEW ENTRY:No	DESIGNATION:	Scheduled Monument	LIST ENTRY NUMBER:	1018399
OWNER TYPE: Private CONTACT: Tammy Whitaker 01904 601880 SITE NAME: Site of post-medieval tannery, Felkirk, South Hiender 1005775 DESIGNATION: Scheduled Monument LIST ENTRY NUMBER: 1005775 CONDITION: Generally unsatisfactory with major localised problems TREND: Declining PRINCIPAL VULNERABILITY: Vandalism NEW ENTRY: No OWNER TYPE: Private CONTACT: Tammy Whitaker 01904 601880 SITE NAME: Prehistoric enclosed settlement known as South Kirky and Moorthorpe Tammy Whitaker 01904 601880 SITE NAME: Scheduled Monument LIST ENTRY NUMBER: 1018818 OGUNTACT: Scheduled Monument LIST ENTRY NUMBER: 1018818 CONDITION: Scheduled Monument LIST ENTRY NUMBER: 1018818 CONDITION: Scheduled Monument LIST ENTRY NUMBER: 1018818 CONDITION: Generally unsatisfactory with major localised problems TREND: Declining CONDITION: Generally unsatisfactory with major localised problems NEW ENTRY: No PRINCIPAL VULNERABILITY: Plant growth NEW ENTRY: No	CONDITION:		TREND:	Declining
Site of post-medieval tannery, Felkirk, South Hiend Insternation Insternation DESIGNATION: Scheduled Monument Insternation 1005775 CONDITION: Generally unsatisfactory with major localised problems rrenD: Declining PRINCIPAL VULNERABILITY: Vandalism New ENTRY: No OWNER TYPE: Private CONTACT: Tammy Whitaker 01904 601880 SITE NAME: Prehistoric enclosed settlement known as South VI-VEARABILITY: Io18818 DESIGNATION: Scheduled Monument LIST ENTRY NUMBER: Io18818 CONDITION: Generally unsatisfactory with major localised problems Internation: Io18818 DESIGNATION: Scheduled Monument LIST ENTRY NUMBER: Io18818 CONDITION: Plant growth Imago New ENTRY: No	PRINCIPAL VULNERABILITY:	Vehicle damage/erosion - moderate	NEW ENTRY?:	No
DESIGNATION:Scheduled MonumentLIST ENTRY NUMBER:1005775CONDITION:Generally unsatisfactory with major localised problemsTREND:DecliningPRINCIPAL VULNERABILITY:VandalismNEW ENTRY?:NoOWNER TYPE:Preinstoric enclosed settlement known as South Kirkby and MoorthorpeTammy Whitaker 01904 601880SITE NAME:Prehistoric enclosed settlement known as South Kirkby and Moorthorpe1018818DESIGNATION:Scheduled MonumentUST ENTRY NUMBER:1018818CONDITION:Generally unsatisfactory with major localised problemsTREND:DecliningPRINCIPAL VULNERABILITY:Plant growthNEW ENTRY?:No	OWNER TYPE:	Private	CONTACT:	Tammy Whitaker 01904 601880
CONDITION:Generally unsatisfactory with major localised problemsTREND:DecliningPRINCIPAL VULNERABILITY:VandalismNEW ENTRY:NoOWNER TYPE:PrivateCONTACT:Tammy Whitaker 01904 6018800SITE NAME:Prehistoric enclosed settlement known as South K-V-V-V-V-V-V-V-V-V-V-V-V-V-V-V-V-V-V-V	SITE NAME:	Site of post-medieval tannery, Felkirk, South Hiendley		
CONDITION:problemsPreventionDecliningPRINCIPAL VULNERABILITY:VandalismNEW ENTRY?:NoOWNER TYPE:PrivateCONTACT:Tammy Whitaker 01904 601880SITE NAME:Prehistoric enclosed settlement known as South Kirkby and MoorthorpeSouth Kirkby and MoorthorpeDESIGNATION:Scheduled MonumentLIST ENTRY NUMBER:1018818CONDITION:Generally unsatisfactory with major localised problemsTREND:DecliningPRINCIPAL VULNERABILITY:Plant growthNEW ENTRY?:No	DESIGNATION:	Scheduled Monument	LIST ENTRY NUMBER:	1005775
OWNER TYPE:PrivateCONTACT:Tammy Whitaker 01904 601880SITE NAME:Prehistoric enclosed settlement known as South Kirky Camp, South Kirkby and MoorthorpeDESIGNATION:Scheduled MonumentLIST ENTRY NUMBER:1018818CONDITION:Generally unsatisfactory with major localised problemsTREND:DecliningPRINCIPAL VULNERABILITY:Plant growthNEW ENTRY?:No	CONDITION:		TREND:	Declining
SITE NAME: Prehistoric enclosed settlement known as South Kirkby Camp, South Kirkby and Moorthorpe DESIGNATION: Scheduled Monument LIST ENTRY NUMBER: 1018818 CONDITION: Generally unsatisfactory with major localised problems TREND: Declining PRINCIPAL VULNERABILITY: Plant growth NEW ENTRY?: No	PRINCIPAL VULNERABILITY:	Vandalism	NEW ENTRY?:	No
DESIGNATION: Scheduled Monument LIST ENTRY NUMBER: 1018818 CONDITION: Generally unsatisfactory with major localised problems TREND: Declining PRINCIPAL VULNERABILITY: Plant growth NEW ENTRY?: No	OWNER TYPE:	Private	CONTACT:	Tammy Whitaker 01904 601880
CONDITION:Generally unsatisfactory with major localised problemsTREND:DecliningPRINCIPAL VULNERABILITY:Plant growthNEW ENTRY?:No	SITE NAME:	Prehistoric enclosed settlement known as South K	irkby Camp, South	Kirkby and Moorthorpe
problems new entry?: No	DESIGNATION:	Scheduled Monument	LIST ENTRY NUMBER:	1018818
	CONDITION:		TREND:	Declining
OWNER TYPE: Local authority CONTACT: Tammy Whitaker 01904 601880	PRINCIPAL VULNERABILITY:	Plant growth	NEW ENTRY?:	No
	OWNER TYPE:	Local authority	CONTACT:	Tammy Whitaker 01904 601880

WAKEFIELD / BARNSLEY / KIRKLEES

	SITE NAME:	Bretton Hall, West Bretton / Denby Dale / High Hoyland	Pleasure grounds of late C18 and early C19, parkland of C18 with earlier origins. Associations with Richard Woods
	DESIGNATION:	Registered Park and Garden grade II, 23 LBs, part in CA	and Robert Marnock. Part of parkland accommodates Yorkshire Sculpture Park, part country park. Hall is owned by Wakefield Council who is negotiating with potential
	CONDITION:	Generally satisfactory but with significant localised problems	purchaser of the Hall for hotel use. First phase of conservation and repair works now complete including the restoration of dramatic views across the lakes. Repairs
	VULNERABILITY:	Medium	ongoing to church in grounds under English Heritage grant
	TREND:	Improving	aid.
© English Heritage	NEW ENTRY ?:	No	
	OWNER TYPE:	Mixed, multiple owners	
	LIST ENTRY NUMBER:	1001217	Contact: Tammy Whitaker 01904 601880

DRK (UA)			
	SITE NAME:	Church of St Mary, Jackson's Walk, Askham Richard	Late C12 church with earlier origins, restored in 1879. Bell turret, high-level stonework and glazing in poor condition.
	DESIGNATION:	Listed Place of Worship grade II*, CA	Grant offered in December 2012 under Repair Grants for Places of Worship.
	CONDITION:	Poor	
	PRIORITY CATEGORY:	D (New entry)	
	OWNER TYPE:	Religious organisation	
	LIST ENTRY NUMBER:	1316686	Contact: Tammy Whitaker 01904 601880
glish Heritage			

© Engli

YO

SITE NAME:	Strensall, York, Strensall with Towthorpe		
DESIGNATION:	Conservation Area, 7 LBs	NEW ENTRY ?:	No
CONDITION:	Poor	TREND:	Deteriorating
VULNERABILITY:	Medium	CONTACT:	Janine Riley (LPA) 01904 551305

PRIORITY CATEGORIES

- A Immediate risk of further rapid deterioration or loss of fabric; no
- Immediate risk of further rapid deterioration or loss of fabric; solution agreed but not yet В implemented.
- C Slow decay; no solution agreed.
- D Slow decay; solution agreed but F not yet implemented.
 E Under repair or in fair to good repair, but no user identified; or under threat of vacancy with no obvious new user (applicable only to buildings capable of beneficial use)

use).

Repair scheme in progress and (where applicable) end use or user identified; functionally redundant buildings with new use agreed but not yet implemented.

NOTE Last year's priority category is shown in brackets, otherwise 'New entry' is noted.

- CA Conservation Area LB Listed Building LPA Local Planning Authon NP National Park RPG Registered Park and 0 SM Scheduled Monumen UA Unitary Authority WHS World Heritage Site
 - Conservation Area Listed Building Local Planning Authority National Park Registered Park and Garden Scheduled Monument

HERITAGE AT RISK 2013 / YORKSHIRE / YORK (UA)

SITE NAME:	The Racecourse and Terry's Factory, York		
DESIGNATION:	Conservation Area, 9 LBs	NEW ENTRY?:	No
CONDITION:	Poor	TREND:	No significant change
VULNERABILITY:	High	CONTACT:	Janine Riley (LPA) 01904 551305

PRIORITY CATEGORIES

Immediate risk of further rapid deterioration or loss of fabric; no А

- Immediate risk of further rapid deterioration or loss of fabric; solution agreed but not yet В
- implemented. C Slow decay; no solution agreed.

 D Slow decay; solution agreed but F not yet implemented.
 E Under repair or in fair to good repair, but no user identified; or under threat of vacancy with no obvious new user (applicable only to buildings capable of beneficial use) use).

Repair scheme in progress and (where applicable) end use or user identified; functionally redundant buildings with new use agreed but not yet implemented.

NOTE Last year's priority category is shown in brackets, otherwise 'New entry' is noted.

- CA Conservation Area LB Listed Building LPA Local Planning Authon NP National Park RPG Registered Park and 0 SM Scheduled Monumen UA Unitary Authority WHS World Heritage Site Conservation Area Listed Building Local Planning Authority National Park Registered Park and Garden Scheduled Monument



This document is one in a series of publications produced as part of English Heritage's national Heritage at Risk programme. More information about Heritage at Risk and other titles in the series can be found at **www.english-heritage.org.uk/risk**

HERITAGE AT RISK

Published October 2013 by English Heritage I Waterhouse Square, 138-142 Holborn, London ECIN 2ST

© Copyright English Heritage 2013

If you require an alternative accessible version of this document (for instance in audio, Braille or large print) please contact our Customer Services Department: Telephone: 0870 333 1181 Fax: 01793 414926 Textphone: 0800 015 0516 E-mail: <u>customers@english-heritage.org.uk</u>