



EAST MIDLANDS

Contents

HERITAGE AT RISK	
THE REGISTER	VII
Content and criteria	VII
Criteria for inclusion on the Register	VIII
Reducing the risks	Х
Publications and guidance	XIII
Key to the entries	XV
Entries on the Register by local planning authority	XVII
Derby, City of (UA)	Ι
Derbyshire Amber Valley Bolsover Chesterfield Derbyshire Dales High Peak North East Derbyshire Peak District (NP) South Derbyshire	2 5 6 7 8 10 11
Leicester, City of (UA)	14
Leicestershire Blaby Charnwood Harborough Hinckley and Bosworth Melton North West Leicestershire	16 16 17 19 20 21 22
Lincolnshire Boston East Lindsey Lincoln North Kesteven South Holland South Kesteven West Lindsey	23 23 25 32 33 36 39 44

Northamptonshire	50
Daventry	50
East Northamptonshire	52
Kettering	54
Northampton	54
South Northamptonshire	55
Wellingborough	56
Nottingham, City of (UA)	57
Nottinghamshire	58
Ashfield	58
Bassetlaw	59
Broxtowe	62
Gedling	63
Mansfield	64
Newark and Sherwood	65
Rushcliffe	67
Rutland (UA)	68



HERITAGE A

2013

Œ

Ē

EAST MIDLANDS



Heritage at Risk is our campaign to save listed buildings and important historic sites, places and landmarks from neglect or decay. At its heart is the Heritage at Risk Register, an online database containing details of each site known to be at risk. It is analysed and updated annually and this leaflet summarises the results. Heritage at Risk teams are now in each of our nine local offices, delivering national expertise locally.

The good news is that we are on target to save 25% (1,137) of the sites that were on the Register in 2010 by 2015. From a scenic saw mill at

Shirley to Boston's first bank, this success is down to good partnerships with owners, developers, the Heritage Lottery Fund, Natural England, councils and local groups. It will be increasingly important to build on these partnerships to achieve the overall aim of reducing the number of sites on the Register. Anthony Streeten, Planning and Conservation Director, East Midlands

The introduction to our Heritage at Risk Register last year noted that the raw statistics could not express the many significant successes within step-by-step projects that eventually lead to positive solutions for 'at risk' heritage. Thirteen buildings have come off the Register this year, but we recognise that this achievement represents the combined efforts of many people and organisations applied over several years, or in some cases, many years.

Collaboration and persistence were certainly required at 116 High Street Boston. Robust action by the local authority in applying its statutory powers was matched by the enthusiasm and skill of a buildings preservation trust and funding from several sources. This building was placed on the first national Buildings at Risk Register, the forerunner of today's Heritage at Risk Register, in 1998. Its rescue, at times in serious doubt, we now celebrate as an important landmark in the Heritage at Risk campaign.

The progress we noted at North Leverton Mill in Nottinghamshire and at St Helen's House in Derby last year has culminated in both being removed from the Register this year. Both of these buildings, special for very different reasons, now have long and productive futures ahead of them.

Of course new challenges continue to be identified. The grade II* Manor House at Thorpe Mandeville in Northamptonshire, an impressive eighteenth century residence, has entered the Register this year after its new owner and the local authority discovered serious problems with its roofs.

Characterising and quantifying risk are the first steps towards finding solutions. Our work to improve knowledge of the condition of places of worship across the East Midlands will continue this year. This will help to focus our expertise and the available funding on the cases of greatest need. Pilot projects to survey the levels of risk among grade II buildings have been undertaken in Derbyshire and Nottinghamshire.

Nowhere is collaboration and persistence more needed than in conservation areas at risk. Nine have been removed from the Register this year, including Tuxford which featured in our priority list. Seventeen, however, have been added, which reflects the consequences of long-term threats to the traditional role of our high streets coupled with challenging economic times. Considerable success, however, is being achieved in Derby where the City Council's partnership work with owners, backed by English Heritage, is revitalising entire historic streets.

National surveys to understand risk to scheduled monuments and to target resources available through Natural England stewardship schemes were pioneered here in the East Midlands. Though the format of these schemes will now change, we look forward to new frameworks that will deliver similarly impressive solutions for rural monuments, designed landscapes and buildings at risk.

Ben Robinson, Principal Adviser, Heritage at Risk

NORTH LEVERTON WINDMILL, NOTTINGHAMSHIRE

North Leverton Windmill has a fascinating history. It was built by a collective of local farmers in 1813 to "grind corn not only for the members of the Company, but also for other farmers and industrious poor persons, at a fee decided upon by the directors". The windmill required extensive repairs, supported by an English Heritage grant, in order to ensure that it was able to celebrate 200 years of wind powered milling in 2013. This wonderful grade II* building, now in Trust ownership and open to the public, has been removed from the Heritage at Risk Register.

BUILDINGS AND STRUCTURES

- Nationally, 4.1% of grade I and II* listed buildings (excluding places of worship) are on the Register. In the East Midlands the percentage is 7.7% (127 buildings).
- 13 building or structure entries have been removed from the 2012 East Midlands Register because their futures have been secured, but 5 have been added.

PLACES OF WORSHIP

- Of the 477 listed places of worship assessed in the East Midlands, 83 are on the Register.
- 14 places of worship have been removed from the 2012 Register following repair work.

ARCHAEOLOGY

- 3,265 (16.5%) of England's 19,792 scheduled monuments are on the Register, of which 125 are in the East Midlands.
- 3 archaeology entries have been removed from the 2012 Register for positive reasons and I has been added.
- 23.2% of archaeology entries (29) on the East Midlands baseline 2009 Register have been removed for positive reasons, compared to the national figure of 21.1%.
- Nationally, damage from arable cultivation is the greatest risk factor, accounting for 43% of those on the Register. In the East Midlands the proportion is 80%.

PARKS AND GARDENS

• 100 (6.2%) of England's 1,624 registered parks and gardens are on the Register. In the East Midlands, 6 are on the Register, the same as last year.

BATTLEFIELDS


• Of the 43 registered battlefields in England, 6 are on the Register. None of the 5 registered battlefields in the East Midlands are on the Register.

WRECK SITES

• Of the 46 protected wreck sites around England's coast, 4 are on the Register. There are no protected wreck sites off the coast of the East Midlands.

CONSERVATION AREAS

- 8,179 of England's 9,839 conservation areas have been surveyed by local authorities. 510 (6.2%) are on the Register. Of the 947 conservation areas surveyed in the East Midlands, 64 (6.8%) are on the Register.
- 7 conservation areas have been removed from the 2012 East Midlands Register for positive reasons, but 17 have been added.



CHURCH OF ST JAMES THE GREATER, AB KETTLEBY, LEICESTERSHIRE

When the church of St James the Greater at Ab Kettleby closed at Christmas 2006 because of its dangerous condition it was feared that it would never host services again. But the community rallied to the cause. The church is open once more and has been removed from the Heritage at Risk Register.



Heritage assets are assessed based on the nature of the site. Buildings and structures include listed buildings (excluding listed places of worship) and structural scheduled monuments; archaeology assessments cover earthworks and buried archaeology.

PRIORITY HAR SITES

- Boston Conservation Area, Lincolnshire
- Chester House, Higham Road, Irchester, Wellingborough, Northamptonshire
- Derwent Valley Mills World Heritage Site: North Mill, Bridge Foot, Belper and Darley Abbey Mills (Long Mill, West Mill, North Mill, Engine House, Boiler House, preparation building, cottage, workshop and cart sheds), Old Lane, Derby
- Former maltings of Bass Industrial Estate, Mareham Lane, Sleaford, North Kesteven, Lincolnshire
- Harlaxton Manor, Harlaxton (Registered Park and Garden), South Kesteven, Lincolnshire
- Scraptoft Hall, Church Hill, Scraptoft, Harborough, Leicestershire
- Snibston Colliery, Ashby Road, North West Leicestershire
- The Crescent, Buxton, High Peak, Derbyshire
- The Station Conservation Area, Nottingham
- Worksop Priory gatehouse, Cheapside, Worksop, Bassetlaw, Nottinghamshire

The East Midlands office is also responsible for the priority site of Grimsby Ice Factory, which appears on the Yorkshire Heritage at Risk Register.



116 HIGH STREET, BOSTON

BACKGROUND AND HISTORY:

A townhouse, a bank, a Diocesan Home for 'fallen women', a potato merchant's establishment. I 16 High Street Boston has had a varied past, but its future looked very bleak indeed after 25 years of vacancy and neglect.

Listed at grade II* this impressive building was built as a private residence during the early 18th century. Boston was Lincolnshire's Georgian boomtown. To service the bustling port's growing commercial importance William Garfit established Lincolnshire's first bank at 116 High Street during 1754, and subsequently expanded to the adjacent 114.

The Garfit family moved on in the 1890s and 116 changed hands several

times until a potato merchant moved in. This led to several unsympathetic changes, such as concreting over the garden, but the problems became much worse when the building became vacant. It suffered heritage crime. The roof was damaged, letting water in and causing rampant wet and dry rot. Unwise structural alterations compounded by a lack of maintenance threatened to pull the building apart.

Unfortunately the owner did not make the necessary urgent repairs to save this important building, so Boston Borough Council took direct action, first serving an Urgent Works Notice and installing structural scaffolding, then eventually compulsorily purchasing 116.

IS IT AT RISK?

No. 116 High Street was removed from the Heritage at Risk Register in 2013. It was on the Register from 1998 to 2012.

WHAT'S THE CURRENT SITUATION?

Though in a precarious state, the elegant red brick building, with its original panelling and fireplaces remained a valuable asset. Its loss would have been a disaster. FOR MORE INFORMATION CONTACT:

Principal Heritage at Risk Adviser English Heritage East Midlands 44 Derngate Northampton NNI IUH

Telephone: 01604 735 400

Email: eastmidlands@ english-heritage.org.uk

Following the compulsory purchase by Boston Borough Council, The Heritage Trust for Lincolnshire, a building preservation trust, took on the building in 2008. With considerable financial and technical support from English Heritage, the Heritage Lottery Fund and the Architectural Heritage Fund, and additional funding from the European Development Fund and John Paul Getty Jr Trust, the Trust began a programme of repairs that would lead to new community uses for 116 High Street.

Local residents and members of the High Street Neighbourhood Group helped to build support for the project, wishing to see a notorious eyesore transformed into a building that Boston could be proud of.

Even after securing the necessary funding, many technical challenges had to be overcome during the 15 months of repairs and construction work. However, that work is now complete. The building is no longer on the Heritage at Risk Register and The Lincolnshire Community Foundation has a range of social enterprise and business users lined up to breathe life into the next chapter of the building's history.

Find out what's at risk by searching or downloading the online Heritage at Risk Register at **www.english-heritage.org.uk/har** If you would like this document in a different format, please contact our customer services department on telephone: 0870 333 1181 fax: 01793 414926 textphone: 01793 414878 email: customers@english-heritage.org.uk

THE REGISTER Content and criteria

DESIGNATION

Definition

All the historic environment matters but there are some elements which warrant extra protection through the planning system. These are included in the National Heritage List for England (http://list.englishheritage.org.uk). Since 1882, when the first Act protecting ancient monuments and archaeological remains was passed, government has been developing the designation system. Listing emerged from the post-blitz 1940s Planning Acts, and is now applied to about half a million buildings ranging from palaces to street lamps. Almost 20,000 archaeological sites are scheduled, which introduces management controls. Some 1,624 designed landscapes are registered, as are 43 battlefields, and 46 wreck sites are protected.

English Heritage, as the government's expert adviser, is responsible for making recommendations – but it is still the Secretary of State at the Department for Culture Media and Sport who makes the decisions on whether an asset is designated. Understanding and appreciation develop constantly, which makes keeping the designation base up-to-date a never-ending challenge.

While responding to threat-driven cases, we increasingly seek to work strategically through the National Heritage Protection Plan. Recent developments have seen a greater striving for openness and transparency in the process of designating a site, and better communication of what makes something special. A change in legislation, part of the Enterprise and Regulatory Reform Act, makes this possible.

Alongside the nationally designated assets found on the National Heritage List for England are locally designated assets. Best know are conservation areas, but local authorities can also create lists of locally valued assets. Most archaeological sites of significance are not scheduled, but rely on local identification and management for their protection.

LISTED BUILDINGS

A listed building is a building (or structure) that has been designated as being of 'special architectural or historic interest'. The older and rarer a building is, the more likely it is to be listed. Buildings less than 30 years old are listed only if they are of outstanding quality and under threat. There are over 376,000 listing entries on the National Heritage List for England. Listed buildings are graded I, II* and II. Grade I and II* are particularly important buildings of outstanding interest; together they amount to 8% of all listed buildings. The remaining 92% are of special interest and are listed grade II.

Entries on the statutory list of buildings of special architectural or historic interest may comprise a number of separate buildings. Formal residential terraces are the most obvious example. Entries on this Register reflect how buildings are grouped and recorded on the statutory list.

Structures can occasionally be dual designated (both listed as buildings and scheduled as monuments). In such cases, scheduling controls take precedence.

SCHEDULED MONUMENTS

Scheduled monuments include single archaeological sites and complex archaeological landscapes. 19,792 examples have been designated because of their national importance. (Scheduled monuments are not graded). They cover human activity from the prehistoric era, such as burial mounds, to 20th century military and industrial remains. For the millennia before written history, archaeology is the only testament to innumerable generations of people of whom there is no other record.

The later 20th century saw unprecedented changes to the landscape. As a result, types of historic site that once were commonplace began to become rare. Those that survive often represent just small islands of what once characterised broad sweeps of our towns and countryside. Although protected by law, scheduled monuments are still at risk from a wide range of processes and intense pressures outside of the planning system. These include damage from cultivation, forestry and – often most seriously of all – wholly natural processes such as scrub growth, animal burrowing and erosion.

REGISTERED PARKS AND GARDENS

There are 1,624 designed landscapes on the current English Heritage *Register of Historic Parks and Gardens of Special Historic Interest.* These registered landscapes are graded I, II* or II, and include private gardens, public parks and other green spaces, country estates and cemeteries. They are valued for their design, diversity and historical importance and in contrast to the number of listed buildings and scheduled monuments, registered parks and gardens is a very small group of assets.

Inclusion on the English Heritage Register of Historic Parks and Gardens brings no additional statutory controls, but there is a presumption in favour of conservation of the designated site. Local authorities are required to consult English Heritage on applications affecting sites registered as grade I or II* and the Garden History Society on sites of all grades. The setting of designated heritage assets can also protect registered landscapes.

REGISTERED BATTLEFIELDS

English Heritage's *Register of Historic Battlefields* was set up in 1995, and is our youngest category of designation. Its aim is to protect and promote those sites where history was made through conflict. They range from the Battle of Maldon (991) to Sedgemoor (1185): almost half date from the period of the the civil wars in the mid-17th century. These are cherished for their memory, and for the respect owing to those who were killed, and whose remains still lie in the field.

Protection is needed to prevent encroachment through inappropriate development, or insensitive (and damaging) metal detecting, which can permanently alter the archaeological records. As with registered parks and gardens, there is a clear presumption in favour of protecting registered battlefields in Government planning policy. Battlefields are not graded.

PROTECTED WRECK SITES

England's 46 protected wreck sites represent a tiny proportion of the 33,000 odd pre-1945 wrecks and recorded casualties that are known to lie in the territorial sea. Wreck sites can be of importance for different reasons: the distinctive design or construction of a ship, the story it can tell about its past, its association with notable people or events and its cargo. The Protection of Wrecks Act 1973 empowers the appropriate Secretary of State to designate a restricted area around a vessel to protect it or its contents from unauthorised interference, and English Heritage administers the attendant licensing scheme for divers seeking access.

CONSERVATION AREAS

Conservation areas are designated by local authorities and are areas of special architectural or historic interest the character or appearance of which it is desirable to preserve or enhance. For more than 40 years conservation areas have proved a highly effective mechanism for managing change on an area-wide basis. There are currently over 9,800 conservation areas in England including town and city centres, suburbs, industrial areas, rural landscapes, cemeteries and residential areas. They form the historic backcloth to national and local life and are a crucial component of local identity and community cohesion.

Criteria for inclusion on the Register

RISK ASSESSMENTS

A risk assessment of a heritage asset is based on the nature of the site. Building or structure assessments, for instance, include listed buildings (but not listed places of worship) and structural scheduled monuments; archaeology assessments cover earthworks and buried archaeology.

BUILDINGS AND STRUCTURES

Buildings or structures (not in use as a public place of worship) considered for inclusion on this Register must be listed grade I or II*, (or grade II in London) or be a structural scheduled monument with upstanding masonry remains. Buildings or structures are assessed for inclusion on the basis of condition and, where applicable, occupancy (or use) reflecting the fact that a building which is occupied is generally less vulnerable than one that is not.

Occupancy (or use) is noted as 'vacant', 'part occupied', 'occupied', 'not applicable', or occasionally, 'unknown'. Many structures fall into the 'not applicable' category as they can be ruins, walls, gates, headstones or boundary stones.

Condition is noted as 'very bad', 'poor', 'fair' or 'good'. The condition of buildings or structures on the Register typically ranges from 'very bad' to 'poor', 'fair' and (occasionally) 'good' reflecting the fact that some buildings or structures capable of use are vulnerable to becoming at risk because they are empty, under-used or face redundancy without a new use to secure their future. Assessing vulnerability in the case of buildings in fair condition necessarily involves judgement and discretion. A few buildings on the Register are in good condition, having been repaired or mothballed, but a new use or owner is still to be secured.

Buildings or structures are removed from the Register when they are fully repaired/consolidated, and their future secured through either occupation and use, or through the adoption of appropriate management.

PLACES OF WORSHIP

Places of worship considered for inclusion on this Register must be listed grade I, II* or II and be used as a public place of worship at least six times a year.

Places of worship are assessed on the basis of condition only. If the place of worship is in 'very bad' or 'poor' condition it is added to the Register. Once on the Register, places of worship can move through the condition categories (e.g. from very bad to poor, to fair, even good) as repairs are implemented and the condition improves, until they are fully repaired and can be removed from the Register.

English Heritage has assessed a proportion of the 14,800 listed places of worship. We are working with the respective denominations to assess the remaining places of worship. Those that are identified as at risk will be included on the Register.

ARCHAEOLOGY

Archaeology assessments cover earthworks and buried archaeology. The archaeological sites on this Register have been identified as being at risk because of their condition and vulnerability, the trend in their condition, and their likely future vulnerability. A site's condition is expressed in terms of the scale and severity of adverse effects on it, ranging from those with 'extensive significant problems' to others that have only 'minor localised problems'.

Archaeological entries are removed from the Register once sufficient progress has been made to address identified issues, demonstrating a significant reduction in the level of risk.

PARKS AND GARDENS

The assessment of parks and gardens starts with an appraisal of the condition and vulnerability of each registered landscape. Steps being taken by owners to address problems are also taken into consideration.

Parks and gardens assessed as being at risk are typically affected by development and neglect. They have frequently been altered by development or are faced with major change. The original function of these landscapes has often changed; and divided ownership often results in the loss of the cohesive conservation of the historic designs.

Park and garden entries are removed from the Register once plans are put in place to address issues and positive progress is being made.

BATTLEFIELDS

Battlefields deemed to be at risk of loss of historic significance are included on this Register.

The identified risks and threats come from development pressure – for example, because they lie on urban fringes or are subject to development pressures within the site; arable cultivation, and unregulated metal-detecting. One major impact or a combination of several factors can be enough to raise the risk at a particular site.

Battlefields are removed from the Register when either actual damaging activities are reversed or managed, or threats recede due to effective management planning.

WRECK SITES

English Heritage has audited all designated wreck sites to identify those most at risk based on their current condition, vulnerability and the way they are being managed. Wrecks are vulnerable to both environmental and human impacts. Risks that contribute to the inclusion on the Register range from unauthorised access to erosion and fishing damage.

The monitoring process ensures that the significance of the site is identified and maintained.

In spite of the inherent difficulties in caring for this type of site, careful management must be maintained.

Wrecks are removed from the Register once an appropriate management and monitoring regime is operational.

CONSERVATION AREAS

English Heritage has asked every local authority in England to complete (and update as appropriate) a survey of its conservation areas, highlighting current condition, threats and trends, identifying those that are deteriorating, or are in very bad or poor condition and are not expected to change significantly in the next three years, as being defined as at risk.

The methodology for assessing conservation areas at risk has been refined since the first survey in 2008/2009. The information collated provides a detailed assessment of each conservation area and an overall category for condition, vulnerability and trend is included for each conservation area on this Register. Conservation areas identified as at risk in 2009, but not reassessed since using the revised methodology, are included on the Register but with limited information.

Conservation areas are removed from the Register once plans have been put in place to address the issues that led to the conservation area being at risk, and once positive progress is being made.

Reducing the risks

English Heritage is committed to securing a year-on-year reduction in the number of heritage sites at risk as part of our National Heritage Protection Plan (2011-2015). We have set ourselves a target to remove 25% of entries (1,137) published on the 2010 Register by 2015. Whilst this is a challenge given the number of entries on the Register and the different kinds of risk they face, good progress is being made.

To help address this challenge we have created dedicated Heritage at Risk teams in each local office. We have published our National Heritage at Risk Strategy which is supported by nine local strategies. Key objectives of the strategy are to understand what factors lead to heritage sites becoming at risk, what most influences their removal from the Register, and to achieve this through partnership, stimulating economic regeneration and growth, and maximising the benefit of our expertise and resources.

Whilst each type of heritage asset and individual site will require its own approach and solution, there are some general approaches that are relevant to all at risk assets. Resolving cases requires working in close partnership with owners, local planning authorities and other relevant organisations and partners. The provision of clear advice and understanding are essential.

Maintenance and where appropriate, occupation are key to preventing heritage assets becoming at risk, whilst maintenance of those already at risk will prevent them from decaying further. Without maintenance, the cost of repair and consolidation escalates, the challenge for owners and occupiers increases, and the scope for affordable solutions declines.

English Heritage provides a wide range of published guidance on reducing the risks, including on new uses for heritage assets, finding partners and funding, and on enforcing urgent works and repairs, on our website: **www.english-heritage.org.uk** or the Historic Environment Local Management (HELM) website: **www.helm.org.uk**

Historic Environment Records, and local heritage at risk registers maintained by local authorities, are repositories of information on local historic assets. They underpin the work of local authority historic environment services, the inclusion of information about condition can help improve the protection, conservation and management of heritage assets.

BUILDINGS AND STRUCTURES

English Heritage's role in securing the future of buildings and structures that are on the Register is primarily to provide practical advice, guidance and resources to local authorities, owners and developers.

Our local Heritage at Risk teams can help with analysis of the issues, investigating the feasibility of options and brokering solutions. We can advise on sources of grant aid and, where possible and appropriate, the provision of English Heritage's own grants. Our national advisers and specialists in structural engineering, quantity surveying, development economics and law provide support for local teams on particularly difficult cases. We work closely with grant providers, notably the Heritage Lottery Fund and Natural England as these are essential in helping secure the future of buildings or structures on the Register. In very exceptional cases, English Heritage may acquire and repair a particularly important building or structure, where it is clear that this is the only way of securing its long-term future. More information on funding can be found on the HELM website and at www.english-heritage.org.uk/professional/funding

Local authorities have a primary role in protecting the historic environment. The creation of a local heritage at risk register is the first step in tackling neglected buildings. A local register, often compiled with the help of voluntary groups can identify the scale of the problem, promote monitoring and help prioritise resources and action. A range of enforcement powers are available for local authorities to tackle listed buildings at risk but declining resources in local authorities means that these powers are often under-used. In a bid to help, English Heritage now has a legal adviser dedicated to heritage at risk. We can also provide grant aid to underwrite some of the costs involved in serving Urgent Works Notices and Repairs Notices on historic buildings and we hope that this, together with our published guidance (Stopping the Rot) will encourage local authorities to take action to save historic buildings.

Building preservation trusts (BPTs) offer a tried and tested way of saving many buildings at risk. In 2012 English Heritage joined forces with the Architectural Heritage Fund to employ four Heritage at Risk Officers to help not-for-profit organisations take forward building at risk projects. We also provide support for an Industrial Heritage Support Officer based at Ironbridge to work with similar groups running industrial sites. These officers aim to provide a supportive network offering guidance on the establishment of new BPTs, access to funding, training, information and links to associated groups. Case studies and our guidance on the transfer of heritage assets to community and voluntary organisations can be found at www.helm.org.uk/guidance-library/pillarsof-the-community-the-transfer-of-local-authorityheritage-assets

PLACES OF WORSHIP

Regular maintenance helps to keep all buildings in good condition but those suffering major problems need repairs to minimise the risks to both the structure and the contents. Keeping drains and gutters clear so that water is taken away from the building efficiently is the most important thing congregations can do as it stops small problems developing into unnecessary crises. The overflowing gutter soon soaks the wall beneath, rots the roof timbers behind it and makes the whole building vulnerable.

In some areas congregations group together to engage reputable contractors at competitive rates to clear gutters and rainwater goods. Such co-operation enables them to get good quality work carried out at reasonable prices by firms that understand historic buildings. The Maintenance Co-operatives project run by the Society for the Protection of Ancient Buildings will further help to connect, inform and empower those people who look after places of worship.

This year the Heritage Lottery Fund has started funding the new Grants for Places of Worship scheme, the main focus of which is fabric repairs but now also includes small changes to enhance community use of the building. English Heritage's architects and surveyors, based in our local Heritage at Risk teams, provide technical advice to the Heritage Lottery Fund on fabric repairs to ensure appropriate conservation standards are met.

The Government's Listed Places of Worship scheme, enabling the reclaiming of VAT on eligible repairs, maintenance and authorised alterations, is available to all listed places of worship, whether they have obtained grants or are funding work themselves. Local and national charities also offer grants.

English Heritage supports congregations wanting to keep their places of worship in use and recognises the need for appropriate new facilities such as kitchens and toilets that are sensitive to the building's special character. *New Work in Historic Places of Worship* (published 2012) helps congregations understand how changes can be achieved.

A network of support officers, employed locally but partfunded by English Heritage, offer advice and encouragement to congregations. Projects to effect repairs, develop necessary new facilities, provide community facilities, and welcome visitors are all transforming buildings that were once thought to be unfit for purpose.

ARCHAEOLOGY

The continuing success in reducing the number of archaeological sites on the Register, even in difficult economic times, demonstrates the value which owners and land managers place upon the monuments in their care, and more and more are addressing their long-term management on a regular basis. Many scheduled monuments are now on land subject to an agreement under Natural England's Environmental Stewardship schemes, administered on behalf of Defra. Continuing partnership with Defra and Natural England has resulted in much more effective information sharing which we use in analysing, updating and publishing so that resources – whether Environmental Stewardship or English Heritage can be more closely targeted where they will have the greatest impact. We have agreed a joint target with Natural England to specifically reduce the number of scheduled monuments on the 2010 Register by 25% by 2015. We also continue to work closely with the Heritage Lottery Fund to help identify those important monuments deserving of grant aid for major stabilisation or repair work.

Nationally, damage from arable cultivation is still the greatest risk factor to archaeological entries on the Register. To help address this, the Conservation of Scheduled Monuments in Cultivation (COSMIC) project, a national survey which looks at ways in which further damage can be avoided whilst enabling cultivation to continue wherever possible will begin reporting in the autumn. Some causes of risk are neither so obvious nor dramatic in their effects however. Analysis of entries on the Register shows that unmanaged woodland, tree, scrub and bracken growth is one of the most widespread causes of long-term damage to both urban and rural archaeological sites, even if the effects are not as visible or as immediately destructive as other processes. In most cases simple, low cost but regular maintenance is the key, the delivery of which will always be reliant upon the help and goodwill of landowners.

PARKS AND GARDENS

Although a statutory list, the Register of Historic Parks and Gardens of Special Historic Interest in itself brings no additional statutory powers, it instead works through the development control system to provide a valuable tool for the protection of the sites it includes. The Government's National Planning Policy Framework (NPPF) stresses the desirability of sustaining and enhancing the significance of all heritage assets and finding viable uses consistent with their conservation. The NPPF states that great weight must be given to the conservation of sites included on the Register of Historic Parks and Gardens of Special Historic Interest and that substantial harm or loss of such features can only be justified in exceptional cases.

Most historic parks and gardens are either privately owned or in trust. In addition, local authorities are responsible for nearly all the public parks and cemeteries in our towns and cities. Registered parks and gardens are typically large, complex heritage assets, many in multiple ownership, and it can take many years to identify and implement solutions to reduce the risks to parks and gardens. To help reduce the risks, English Heritage encourages and works with owners to develop conservation management strategies. Our landscape architects can help tailor conservation management plans and funding packages for individual landscape features or whole sites. We work with partners, such as Natural England and the Heritage Lottery Fund, to help source funding to secure sustainable futures for parks and gardens at risk.

Further information and conservation guidance for parks, gardens and designed landscapes is available at: www.english-heritage.org.uk/professional/advice/ advice-by-topic/parks-and-gardens

BATTLEFIELDS

As with registered parks and gardens, the *Register of Historic Battlefields* brings no additional statutory controls to registered battlefields, but the *National Planning Policy Framework* makes it clear that registered battlefields are of equal significance to scheduled monuments, buildings listed grade I and II*, grade I and II* registered parks and gardens and protected wreck sites. Therefore, the positive conservation and management of registered battlefields is a core element of current heritage legislation.

English Heritage continues to work with owners to develop management plans for registered battlefields and, in appropriate cases, contribute towards the cost of management plans. We work to develop positive landscape strategies with owners and partners such as Defra. In some circumstances, we may encourage the conversion from arable to pasture of especially sensitive locations to protect battlefield archaeology from the effects of ploughing and as part of a wider drive to prevent unauthorised or damaging metal-detecting.

English Heritage also continues to encourage greater access to battlefields and improve their amenity value and visitors' appreciation of the impact these historic events had on our development as a nation.

Local authorities can also invite comments from the Battlefields Trust on planning applications affecting the setting of registered sites.

WRECK SITES

At the strategic level, the major sources of risk to designated wreck sites have been identified. In terms of high-priority sites, practical requirements have also been implemented through conservation management plans.

Risks to protected wreck sites can often be reduced through education, provision of marker buoys, or planning policies that take full account of their national importance. However, some sites require significant resources to stabilise their condition or to carry out detailed archaeological assessments of their conservation requirements. Although English Heritage has statutory power to allocate funds to promote the preservation and maintenance of protected wreck sites, its financial resources can solve only a small proportion of the problems.

In spite of the inherent difficulties with caring for this type of site, careful management must be maintained if we are to avoid the loss of wreck sites. It is therefore close co-operation between the owners of protected wreck sites (where known), authorised divers and all organisations charged with care for the marine and coastal environment, that will make the real difference to their long-term survival.

Practical advice on the management of historic wreck sites, whether at the coast-edge or under water, is available from English Heritage (maritime@englishheritage.org.uk) and from **www.helm.org.uk**

CONSERVATION AREAS

The risks to conservation areas are difficult to address as they cover large areas of land: they include the spaces between buildings and trees as well as buildings and structures and therefore involve many different owners and methods of management. Looking after conservation areas is a responsibility shared by those of us who own homes and businesses within them as well as those of us whose job it is to manage the spaces between the buildings or make decisions about their future.

The Conservation Areas Survey, completed by local authorities, provides us with an understanding of what is particularly affecting the character and appearance of conservation areas: what is working well or what is putting them at risk. Strong planning policies, guidance and a clear management strategy for individual conservation areas, backed up by effective enforcement, are all critical in managing change in these areas. This is, however, extremely difficult at a time when local authorities across the country are reducing their staff numbers. Armed with the information provided by conservation area surveys, we, local authorities and other partners will have the evidence to direct resources much more accurately towards those conservation areas at greatest risk.

There are opportunities for members of the local community to get involved as well, either individually or through groups. Some local groups have helped to prepare character Appraisals and Management Plans for conservation areas whilst others have carried out their own assessments to identify management issues. Further information on how you can get involved is available at: www.english-heritage.org.uk/caring/ get-involved/improving-your-neighbourhood/

Publications and guidance

English Heritage has produced the following publications relating to heritage at risk, including:

Buildings at Risk: a New Strategy (1998)

Caring for Places of Worship 2010 (2010) - a report on the condition of England's listed places of worship and the needs of the congregations

Heritage at Risk 2010 - report (2010)

Heritage at Risk: Conservation Areas (2009)

Heritage at Risk 2013 – national summary leaflet and regional summary leaflets for: East Midlands, East of England, London, North East, North West, South East, South West, West Midlands, and Yorkshire

Heritage at Risk Register 2013 – detailed listings for: East Midlands, East of England, London, North East, North West, South East, South West, West Midlands, and Yorkshire can be downloaded from our website or viewed on an interactive database: www.english-heritage.org.uk/risk

Monuments at Risk (2008) – summary of scheduled monuments at risk for: East Midlands, East of England, London, North East, North West, South East, South West, West Midlands, and Yorkshire

The Monuments at Risk initiative 2003-08 (2010)

Protected Wreck Sites at Risk: A Risk Management Handbook (2007)

Saving London: 20 Years of Heritage at Risk in the Capital (2010)

Stopping the Rot: A Guide to Enforcement Action to Save Historic Buildings (2011)

Vacant Historic Buildings: An Owner's Guide to Temporary Uses, Maintenance and Mothballing (2011)

HERITAGE AT RISK ON THE WEB

To find out more about the Heritage at Risk programme visit **www.english-heritage.org.uk/risk** where you will find an interactive database providing detailed information on all heritage sites at risk nationally.

Details of all nationally designated historic places in England are available in one place on the National Heritage List for England online database: http://list.english-heritage.org.uk For further information about the different classes of designated heritage assets, including listed buildings, scheduled monuments, registered parks and gardens, registered battlefields and protected wreck sites visit the Heritage Protection section of our website www.english-heritage.org.uk/heritageprotection

CONSERVATION POLICIES AND GUIDANCE

The following publications are among the numerous guidance documents available on our website: www.english-heritage.org.uk/publications or www.english-heritage.org.uk/helm

Caring for Historic Graveyard and Cemetery Monuments (2011)

Caring for Our Shipwreck Heritage: Guidelines on the First Aid Treatment and Conservation Management of Finds Recovered from Designated Wreck Sites Resulting from Licensed Investigations (2012)

Caring for Places of Worship (2010) – a practical booklet for everyone involved in caring for England's listed places of worship

Constructive Conservation in Practice (2008)

Constructive Conservation: Sustainable Growth for History Places (2013)

Conservation Principles, Policies and Guidance for the Sustainable Management of the Historic Environment (2008)

Creativity and Care: New Works in English Cathedrals (2009)

The Disposal of Historic Buildings: Guidance Note for Government Departments and Non-Departmental Public Bodies (2010)

Enabling Development and the Conservation of Significant Places (2008)

Farming the Historic Landscape: Caring for Archaeological sites on Arable Land (2004)

Farming the Historic Landscape: Caring for Archaeological Sites in Grassland (2004)

Guidance Notes and Application Forms for Grants to Local Authorities:

- Grants to Local Authorities to Underwrite Urgent Works Notices (1998)
- Acquisition Grants to Local Authorities to Underwrite Repairs Notices (1998)
- Grants for Historic Buildings, Monuments and Designed Landscapes (2004)

Heritage at Risk: Conservation Areas (2009) – guidance for local authorities on conservation area management

Heritage Crime Prevention: A guide for Owners, Tenants and managers of Heritage Assets (2013)

Heritage Crime Risk: Quick Assessment Tool (2013)

Heritage Works: the use of Historic Buildings in Regeneration (2013)

Managing Local Authority Heritage Assets: Some Guiding Principles for Decision Makers (2003)

New Uses for Former Places of Worship (2010)

New Work in Historic Places of Worship (2012)

Options for the Disposal of Redundant Churches and Other Places of Worship (2010)

Paradise Preserved: An Introduction to the Assessment, Evaluation, Conservation and Management of Historic Cemeteries (2002)

Pillars of the Community: the Transfer of Local Heritage Assets (2011)

Scheduled Monument Consent: a Guide for Owners and Occupiers (2009)

Shared Interest: Celebrating Investment in the Historic Environment (2006)

Theft of Metal from Church Buildings (2011)

Understanding Place: Conservation Area Designation, Appraisal and Management (2011)

Valuing Places: Good Practice in Conservation Areas (2011)

If you would like further information about any of these publications, please contact:

English Heritage Customer Services Department PO Box 569, Swindon SN2 2YP Telephone: 0870 333 1181 Fax: 01793 414926 Email: customers@english-heritage.org.uk



This Register includes the following risk assessment types:

- Buildings and structures
 - grade I and II* listed buildings and structural scheduled monuments
- Places of worship
- grade I, II* and II listed buildings
- Archaeology
 - scheduled monuments earthworks and buried archaeology
- Parks and gardens
- Conservation areas

ORDER

Entries are grouped and ordered alphabetically, first by County (dark grey bands) or Unitary Authority (light grey bands), and then by Local Planning Authority (National Park/Unitary Authority/District or Borough). A blank band denotes the end of a county and the beginning of a unitary authority.

Note: since January 2013 the East Midlands team has absorbed responsibility for heritage at risk in North Lincolnshire (UA) and North East Lincolnshire (UA) alongside other planning advisory work. Entries are included on the Yorkshire Register in order to maintain consistency of statistical trends.

Within each planning authority, entries are grouped by risk assessment type in the following order:

- Buildings and structures
- Places of worship
- Archaeology
- Parks and gardens
- Conservation areas

Within each risk assessment type, entries are ordered alphabetically by parish, locality and street/site name (except for conservation areas which are ordered by site name only).

DESIGNATION

The principal designation is noted for each entry and includes:

- Listed Building (LB) grade I or II*
- Listed Place of Worship grade I, II* or II
- Scheduled Monument (SM)
- Registered Park and Garden (RPG) grade I, II* or II
- Conservation Area (CA)

Other designations that apply to the designated site, including location within a World Heritage Site (WHS), are also noted.

If an entry is dual designated (both listed and scheduled), 'and' rather than a comma is used (eg 'Scheduled Monument and Listed Building grade I'). If a scheduled monument entry is dual designated with a number of listed buildings, each is separated by a semicolon.

The National Heritage List Entry Number is included for all entries (except conservation areas). If a site is dual designated, all relevant List Entry Numbers are included.

CONDITION

For buildings (including places of worship) at risk, condition is graded as: 'very bad', 'poor', 'fair' and 'good'.

For sites that cover areas (scheduled monuments (archaeology assessments) and parks and gardens) one overall condition category is recorded. The category may relate only to the part of the site or monument that is at risk and not the whole site:

- extensive significant problems
- generally unsatisfactory with major localised problems
- generally satisfactory but with significant localised problems
- generally satisfactory but with minor localised problems
- optimal
- unknown (is noted for a number of scheduled monuments that are below-ground and where their condition cannot be established).

For conservation areas, condition is categorised as: 'very bad', 'poor', 'fair' and 'optimal'.

If a site has suffered from heritage crime it is noted in the summary. Heritage crime is defined as any offence which harms the heritage asset or its setting and includes arson, graffiti, lead theft and vandalism.

OCCUPANCY / USE

For buildings (excluding places of worship) that can be occupied or have a use, the main vulnerability is vacancy, or under-use. Occupancy (or use) is noted as follows:

- vacant
- part occupied
- occupied
- unknown
- not applicable

VULNERABILITY

Principal vulnerability is noted for archaeology assessments and may relate only to the part of the site that is at risk, and include:

- animal burrowing
- arable ploughing
- coastal erosion
- collapse
- deterioration in need of management
- scrub/tree growth
- visitor erosion.

For parks and gardens and conservation areas, vulnerability is noted as high, medium or low.

PRIORITY CATEGORY

Priority for action is assessed on a scale of A to F, where 'A' is the highest priority for a site which is deteriorating rapidly with no solution to secure its future, and 'F' is the lowest priority.

For buildings and structures and places of worship the following priority categories are used as an indication of trend and as a means of prioritising action:

- A Immediate risk of further rapid deterioration or loss of fabric; no solution agreed.
- **B** Immediate risk of further rapid deterioration or loss of fabric; solution agreed but not yet implemented.
- C Slow decay; no solution agreed.
- D Slow decay; solution agreed but not yet implemented.
- E Under repair or in fair to good repair, but no user identified; or under threat of vacancy with no obvious new user (applicable only to buildings capable of beneficial use).
- F Repair scheme in progress and (where applicable) end use or user identified; functionally redundant buildings with new use agreed but not yet implemented.

2012 priority categories are given in brackets, otherwise 'New entry' is noted.

TREND

Trend for archaeology entries and parks and gardens may relate only to the part of the site that is at risk and is categorised as:

- declining
- stable
- improving
- unknown

For conservation areas trend is categorised as:

- deteriorating
- deteriorating significantly
- no significant change
- improving
- improving significantly
- unknown

OWNERSHIP

A principal ownership category is given for each entry, and if sites are in divided ownership, a 'multiple' ownership category is noted.

CONTACT

This is the local Heritage at Risk Principal who acts as a first point of contact for the case, and to whom enquiries should be addressed.

For conservation areas, the contact is the conservation/planning officer at the relevant local planning authority (indicated by 'LPA').

We are not in any sense agents for the owners of the sites included, but we will endeavour to put people in touch with them where appropriate.

- CA Conservation Area
- EH English Heritage
- HLF Heritage Lottery Fund
- LB Listed Building
- LPA Local Planning Authority
- NP National Park
- RPG Registered Park and Garden
- SM Scheduled Monument
- UA Unitary Authority

Entries on the Register by local planning authority

Local Planning Authority	Building and structure entries	Place of worship entries	Archaeology entries	Park and garden entries	Battlefield entries	Wreck site entries	Conservation area entries
DERBY, CITY OF (UA)							
Derby, City of (UA)	4	I	0	0	0	0	2
DERBYSHIRE							
Amber Valley	12		0	0	0	0	0
Bolsover	3	2	0	0	0	0	2
Chesterfield	2	0	0	0	0	0	0
Derbyshire Dales	4	2	2	0	0	0	0
Erewash	0	0	0	0	0	0	0
High Peak	5	2		0	0	0	0
North East Derbyshire	2	0		0	0	0	3
Peak District (NP)	0	0		0	0	0	0
South Derbyshire	8	3	2		0	0	0
LEICESTER, CITY OF (UA	A)						
Leicester, City of (UA)	7	3	0	0	0	0	4
LEICESTERSHIRE							
Blaby	0		2	0	0	0	0
Charnwood	5				0	0	2
Harborough	3	2		0	0	0	0
Hinckley and Bosworth		2	0	0	0	0	3
Melton	I	8	0	0	0	0	0
North West Leicestershire	2	2	0	0	0	0	0
Oadby and Wigston	0	0	0	0	0	0	0
LINCOLNSHIRE							
Boston	2	3		0	0	0	2
East Lindsey	8	7	25	0	0	0	6
Lincoln	2	3		0	0	0	6
North Kesteven	3	7	8	0	0	0	0
South Holland	3	6	4	0	0	0	2
South Kesteven	7	7	12		0	0	
West Lindsey	11	6	12		0	0	4
NORTHAMPTONSHIRE							
Corby	0	0	0	0	0	0	0
Daventry	8	4	3	0	0	0	0
East Northamptonshire	6		2	0	0	0	0
Kettering		0	0	0	0	0	0
Northampton		0		0	0	0	
South Northamptonshire	3		5	0	0	0	0
Wellingborough	-	0	2	0	0	0	

Local Planning Authority	Building and structure entries	Place of worship entries	Archaeology entries	Park and garden entries	Battlefield entries	Wreck site entries	Conservation area entries
NOTTINGHAM, CITY OF	- (UA)						
Nottingham, City of (UA)	0	0	0	0	0	0	14
NOTTINGHAMSHIRE							
Ashfield	0	0	0		0	0	
Bassetlaw	10	3	1		0	0	2
Broxtowe	3	0		0	0	0	3
Gedling	2		1	0	0	0	0
Mansfield	0	0		0	0	0	2
Newark and Sherwood	2	2	8	0	0	0	3
Rushcliffe		2	2	0	0	0	0
RUTLAND (UA)							
Rutland (UA)	2	0	0	0	0	0	0
TOTAL	135	83	101	6	0	0	64

Distantion: Listed Building grade [I*] Characteria The building is vacauat and its future use uncertain. The is considering an holistic approach to the redevelopment. Second Construction: Pair occupied/part in use Pair occupied/part in use Considering an holistic approach to the redevelopment. Second Construction: Pair occupied/part in use Pair occupied/part in use Considering an holistic approach to the redevelopment. Second Construction: Cocupied/part in use Paires/Abbey Mills (North Complex) North Mill, engine house, boiler house, boire house, boire house, boiler house, boire house, boiler house, b	DERBY, CITY OF (UA)			
Design A1 (ON) Listed Building grade II* Councel has continued to mothball the building and is considering an holistic approach to the redevelopment. COUNDER Fair COUNDER Fair Councel has continued to mothball the building and is considering an holistic approach to the redevelopment. Under Fair Councel has continued to mothball the building and is considering an holistic approach to the redevelopment. Pregen Heinge Ardre Listed Building grade II* Councel has continued to mothball the building and is considering an holistic approach to the redevelopment. Pregen Heinge Ardre Listed Building grade II* Contact: Ben Robinson 01480 412107 Iter Harrey MARRE [215234 Contact: Ben Robinson 01480 412107 Iter Harrey MARRE Darley Abbey, Derby Former manufacturing cotton textile factory built by the format score bore building with at the plane house, boiler house house, boiler house, boiler house, boiler house, boile		SITE NAME:		internal condition of the building is poor but fair overall.
CONDITION: Fair Considering an holistic approach to the redevelopment: the site. OCCUPANOT: Part occupied/part in use considering an holistic approach to the redevelopment: the site. Program 1 beinge Arebie C (C) considering an holistic approach to the redevelopment. Program 1 beinge Arebie UIT BNTRY NUMBER [2] 5234 Contact: Ben Robinson 01480 412107 Image Arebie Darley Abbey, Mills (North Mill, enging Complex) North Mill, enging Complex) North Mill, enging Complex) North St or Conf. Extensive de of parapets indicating leaking gutters. Spalling to brickwa at high level. Image Arebie Design ATTON Listed Building grade II*, CA, WHS Image Arebie Concurrent (C) Concurrent (C) Image Arebie Construction (C) Contact: Ben Robinson 01480 412107 Image Arebie Construction (C) Contact: Ben Robinson 01480 412107 Image Arebie Construction (C) Contact: Ben Robinson 01480 412107 Image Arebie Construction (C) Contact: Ben Robinson 01480 412107 Image Arebie Contact: Ben Robinson 01480 412107 Contact: Ben Robinson 01480 412107 Image Arebie Contact: Ben Robinson 01480 412107 Contact: Ben Robinson 01480 412107 Image		DESIGNATION:	Listed Building grade II*	The building is vacant and its future use uncertain. The Cit Council has continued to mothball the building and is
CCCUPANCY: Part occupied/part in use PHORITY OCTEGORY: C(C) Dergial Heritage Archive Local authority Contact: Ben Robinson 01480 412107 Dergial Heritage Archive Lat ENTRY NUMBER: 1215234 Contact: Ben Robinson 01480 412107 Dergial Heritage Archive STE NAME: Darley Abbey Mills (North Complex) North Mill, engine puse, bloit, house, Cold Lane, Darley Abbey, Derby br Former manufacturing cotton textile factory built by the from the mid 1820s, is a three-storye brick building will archive Abbey, Derby br DERGINATION: Listed Building grade II*, CA, WHS Former manufacturing cotton textile factory built by the from the mid 1820s, is a three-storye brick building will archive Abbey, Derby br DERGINATION: Listed Building grade II*, CA, WHS Former manufacturing cotton textile factory built by the from the mid 1820s, is a three-storye brick building will ar high level. DERGINATION: Listed Building grade II*, CA, WHS Former manufacturing cotton complex) preparation building cottage, workshop and car sheds, Old Lane, Darley Abbey Derby Known as the proto-fireproof building, this range forms northerimost part of the former manufacturing cotton toxtile factory built by the Evans family of Darley Abbey Derby DERGINATION: Listed Building grade II*, CA, WHS Known as the proto-fireproof building, this range forms northerimost part of the former manufacturing cotton toxtile factory built by the Evans family of Darley Abbey. Long Mill br the story		CONDITION:	Fair	considering an holistic approach to the redevelopment of
OWNER TYPE: Local authority Darley Abbey Mills (North Complex) North Mill, engine house, boiler house, Old Lane, Darley Abbey, Derby Darley Abbey, Darley Abbey, Dar		OCCUPANCY:	Part occupied/part in use	the site.
Description function Darley Abbey Mills (North Complex North Mill, engine house, boiler house, oblich rouse, oblich with with the mining leaking gutters. Spalling to brick with attic, in need of repair with works to roof, extensive de from the minil 1920s, is a three-storey brick building with attic, in need of repair with works to roof, extensive de from the minil 1920s, is a three-storey brick building with attic, in need of repair with works to roof, extensive de at high level. PDerby Cly Courded Desconation: Fair Control (C) MONER TIPE Contact: Ben Robinson 01480 412107 STE NAME Darley Abbey Mills (North Complex) preparation building, cottage, workshop and cart steds, Old Lane, Darley Abbey, Derby Perby Perby Known as the proto-freproof building, this range forms rother most part of the former manufacturing cotton restile factory built by the Evans finnily of Darley Abbey Daring from C1790, the Laneped brick range is in poor occupance: Known as the proto-freproof building, this range forms rother most part of the former manufacturing cotton restile factory built by the Evans finnily of Darley Abbey Darley Abbey Mills (North Contact: Ben Robinson 01480 412107 PDERFy Cly Cavedi Darley Abbey Mills (South Contact: Ben Robinson 01480 412107 Contact: Ben Robinson 01480 412107 PDERFy Cly Cavedi<		PRIORITY CATEGORY:	C (C)	
STE NAME: Darley Abbey Mills (North Complex) North Mill, engine house, boiler house, oblich hous		OWNER TYPE:	Local authority	
Support Complex, North Mil, engine house, Darley Abbey, Derby Evans family of Darley Abbey. North Mil, thought to da from the mid 1820s, is a three-storey brick building with the building grade II*, CA, WHS Evans family of Darley Abbey. North Mil, engine from the mid 1820s, is a three-storey brick building with the building grade II*, CA, WHS Derby Cry Cound Desconation: Listed Building grade II*, CA, WHS Counter the building with works to roof, extensive de of parapets indicating leaking gutters. Spalling to brickwa at high level. Derby Cry Cound Extensive C (C) OWNER TIFFE Commercial company UIST ENTRY NUMBER 1067808 Contact: Ben Robinson 01480 412107 STE NAME: Darley Abbey Mills (North Complex) preparation building, cottage, workshop and cart sheds, Old Lane, Darley Abbey, Derby Known as the proto-freproof building, this range forms northerminost part of the former manufacturing cotton textile factory built by the Evans family of Darley Abbey. Derby Derby DEREVY Cry Cound Else Building grade II*, CA, WHS Known as the proto-freproof building, this range forms northerminost part of the former manufacturing cotton for og gutteri sheds, Old Lane, Darley Abbey, Derby Contact: Ben Robinson 01480 412107 Derby Cry Cound File MME: Darley Abbey Mills (South Concurance: C (C) OCCUPATION: Listed Building grade II*, CA, WHS File South Derby Cry Cound File Romercial company C (C) <t< td=""><td>D English Heritage Archive</td><td>LIST ENTRY NUMBER:</td><td>1215234</td><td>Contact: Ben Robinson 01480 412107</td></t<>	D English Heritage Archive	LIST ENTRY NUMBER:	1215234	Contact: Ben Robinson 01480 412107
DESIGNATION: Listed Building grade II*, CA, WHS at high level. at high level. Fair OCCUPANCY: Occupied/in use PRORITY CATEGORY: C (C) OWNER TYPE: Commercial company UST ENTRY NUMBER: 1067808 STE NAME: Darley Abbey Mills (North Complex) preparation building cottage, workshop and cart sheds, Old Lane, Darley Abbey, Derby Known as the proto-fireproof building, this range forms northermost part of the former manufacturing cotton statile factory built by the Evans family of Darley Abbey, Derby Derby City Council Designation: Listed Building grade II*, CA, Derby Derby City Council Designation: Parley Abbey Mills (North Complex) preparation building cottage, workshop and cart sheds, Old Lane, Darley Abbey, Derby Known as the proto-fireproof building, this range forms northermost part of the former manufacturing cotton cordition with water ingress through roof, poor gutteri eroled brickwork and bowed east gable. Designation: Pison Cocupied/in use PRORITY CATEGORY: C (C) OWNER TYPE: Commercial company LIST ENTRY NUMBER: 1067809 STEE NAME: Darley Abbey Mills (South Complex) Long Mill and West WHS Former manufacturing cotton textiles factory built by the stric, rebuilt and enlarge dilowing fine dines strores stric, rebuilt and enlarge of dolwing	and the set of all	SITE NAME:	Complex) North Mill, engine house, boiler house, Old Lane,	Former manufacturing cotton textile factory built by the Evans family of Darley Abbey. North Mill, thought to date from the mid 1820s, is a three-storey brick building with attic. In need of repair with works to roof, extensive decay
OCCUPANCY: OCcupied/in use PRIORITY CATEGORY: C (C) OWNER TYPE: Commercial company UST ENTRY NUMBER: 1067808 STE NAME: Darley Abbey Mills (North Complex) preparation building, cottage, workshop and cart sheds, Old Lane, Darley Abbey, Diel (South Contact: Ben Robinson 01480 412107 STE NAME: Darley Abbey Mills (North Complex) preparation building, cottage, workshop and cart sheds, Old Lane, Darley Abbey, Derby Known as the proto-fireproof building, this range forms northernmost part of the former manufacturing cotton textile factory built by the Evans family of Darley Abbey Derby Distionation: Listed Building grade II*, CA, WHS Contact: Ben Robinson 01480 412107 Derby City Coundi Distionation: Listed Building grade II*, CA, WHS Contact: Ben Robinson 01480 412107 Distionation: Listed Building grade II*, CA, WHS Contact: Ben Robinson 01480 412107 Distionation: Commercial company Contact: Ben Robinson 01480 412107 Distion: Darley Abbey Mills (South Complex) Long Mill, Old Lane, Derby Contact: Ben Robinson 01480 412107 STE NAME: Darley Abbey Mills (South Complex) Long Mill and West Mill, Old Lane, Derby Former manufacturing cotton textiles factory built by the Vest Mill added ci 819-21. The exterior of both buildin West Mill added ci 819-21. The exterior of both buildin West Mill addded ci 819-21. The exterior of both buildin		DESIGNATION:		
PB Derby City Council PRIORITY CATEGORY: C (C) OWNER TYPE: Commercial company UST ENTRY NUMBER: 1067808 Contact: Ben Robinson 01480 412107 STEE NAME: Darley Abbey Mills (North Complex) preparation building, cottage, workshop and cart sheds, Old Lane, Darley Abbey, Derby Known as the proto-fireproof building, this range forms northernmost part of the former manufacturing cotton textile factory built by the Evans family of Darley Abbey, Derby Derby City Council EsignAttion: Listed Building grade II*, CA, WHS O Derby City Council Poor Contact: Ben Robinson 01480 412107 Derby City Council DesignAttion: Listed Building grade II*, CA, WHS O Derby City Council PRIORITY CATEGORY: C (C) OWNER TYPE: Commercial company Contact: Ben Robinson 01480 412107 STE NAME: Darley Abbey Mills (South Complex) Long Mill and West Mill, Old Lane, Derby Former manufacturing cotton textiles factory built by the Sunt of five story store of body Mill, Old Lane, Derby STE NAME: Darley Abbey Mills (South Complex) Long Mill and West Mill added c1819-21. The exterior of both building straits milly of Darley Abbey. Long Mill, Old Lane, Derby STE NAME: Darley Abbey Mills (South Complex) Long Mill and West Mill added c1819-21. The exterior of both building West Mill added c1819-21. The exterior of both building West Mill added c1819-21. The		CONDITION:	Fair	
OWNER TYPE Commercial company LIST ENTRY NUMBER: 1067808 Contact: Ben Robinson 01480 412107 INFERNATION: Darley Abbey Mills (North Complex) preparation building, cottage, workshop and cart sheds, Old Lane, Darley Abbey, Derby Known as the proto-fireproof building, this range forms northernmost part of the former manufacturing cotton textile factory built by the Evans family of Darley Abbey Dating from c1790, the L shaped brick range is in poor condition with water ingress through nor, foor gutterin eroded brickwork and bowed east gable. Derby City Council Poor OWNER TYPE: C (C) OWNER TYPE: C (C) OWNER TYPE: Commercial company UIST ENTRY NUMBER: 1067809 STEE NAME: Darley Abbey Mills (South Complex) Long Mill and West Mill, Old Lane, Derby DESIGNATION: Parley Abbey Mills (South Complex) Long Mill and West Mill, Old Lane, Derby DESIGNATION: Listed Building grade I, CA, WHS	Derby City Council	OCCUPANCY:	Occupied/in use	
OWNER TYPE: Commercial company LIST ENTRY NUMBER: 1067808 Contact: Ben Robinson 01480 412107 INFENSION: Darley Abbey Mills (North Complex) preparation building, cottage, workshop and cart sheets, Old Lane, Darley Abbey, Derby Known as the proto-fireproof building, this range forms northernmost part of the former manufacturing cotton fire twile factory built by the Evans family of Darley Abbey, Darley Abbey, Darley Abbey, Derby PENDETION: Listed Building grade II*, CA, WHS Known as the proto-fireproof building, this range forms northernmost part of the former manufacturing cotton textile factory built by the Evans family of Darley Abbey, Long Mill, Of Lane, Derby INTE NAME: Darley Abbey Mills (South Complex) Long Mill and West Mill, Of Lane, Derby Former manufacturing cotton textiles factory built by the Evans family of Darley Abbey, Long Mill, of five storeys attic, rebuilt and enlarged following fire damage in 1788 INTE NAME: Darley Abbey Mills (South Complex) Long Mill added cl 819-21. The exterior of both buildin expersof decay incuding significant loss of render uper store		PRIORITY CATEGORY:	C (C)	
BITE NAME: Darley Abbey Mills (North Complex) preparation building, cottage, workshop and cart sheds, Old Lane, Darley Abbey, Derby Abbey, Derby Child and Charley Abbey, Derby Charley Abbey, Derby Charley Abbey, Derby Charley Abbey, Complex) Contact: Ben Robinson 01480 412107 PROFITY CATEGORY: Darley Abbey Mills (South Complex) Long Mill and West Mill, Old Lane, Derby Former manufacturing cotton textiles factory built by the Evans family of Darley Abbey. Long Mill, of five storeys attic, rebuilt and enlarged following fire damage in 1788 West Mill added c1819-21. The exterior of both buildin exhibit signs of decay including significant loss of render upper storeys (Long Mill), cavernous stone decay, localities and the complex of t		OWNER TYPE:	Commercial company	
Omplex) preparation building, cottage, workshop and cart sheds, Old Lane, Darley Abbey, Derby northernmost part of the former manufacturing cotton textile factory built by the Evans family of Darley Abbey, Daring from c1790, the L shaped brick range is in poor condition with water ingress through roof, poor gutteril eroded brickwork and bowed east gable. Designation: Listed Building grade II*, CA, WHS Occuprance: Occupied/in use PRIORITY CATEGORY: C (C) OWNER TYPE: Commercial company LIST ENTRY NUMBER: 1067809 STE NAME: Darley Abbey Mills (South Complex) Long Mill and West Mill, Old Lane, Derby DESIGNATION: Listed Building grade I, CA, WHS		LIST ENTRY NUMBER:	1067808	Contact: Ben Robinson 01480 412107
DESIGNATION: Listed Building grade II*, CA, WHS CONDITION: Poor OCCUPANCY: Occupied/in use PRIORITY CATEGORY: C (C) OWNER TYPE: Commercial company LIST ENTRY NUMBER: 1067809 STTE NAME: Darley Abbey Mills (South Complex) Long Mill and West Mill, Old Lane, Derby DESIGNATION: Listed Building grade I, CA, WHS		SITE NAME:	Complex) preparation building, cottage, workshop and cart sheds, Old Lane, Darley Abbey,	textile factory built by the Evans family of Darley Abbey. Dating from c1790, the L shaped brick range is in poor condition with water ingress through roof, poor guttering,
OCCCUPANCY: Occupied/in use PRIORITY CATEGORY: C (C) OWNER TYPE: Commercial company LIST ENTRY NUMBER: 1067809 Contact: Ben Robinson 01480 412107 SITE NAME: Darley Abbey Mills (South Complex) Long Mill and West Mill, Old Lane, Derby Designation: Listed Building grade I, CA, WHS		DESIGNATION:		eroded brickwork and bowed east gable.
PRIORITY CATEGORY: C (C) OWNER TYPE: Commercial company LIST ENTRY NUMBER: 1067809 Contact: Ben Robinson 01480 412107 STE NAME: Darley Abbey Mills (South Complex) Long Mill and West Mill, Old Lane, Derby Designation: Listed Building grade I, CA, WHS		CONDITION:	Poor	
INDEXTIGATION: C (C) OWNER TYPE: Commercial company LIST ENTRY NUMBER: 1067809 Contact: Ben Robinson 01480 412107 SITE NAME: Darley Abbey Mills (South Complex) Long Mill and West Mill, Old Lane, Derby DESIGNATION: Listed Building grade I, CA, WHS	-	OCCUPANCY:	Occupied/in use	
LIST ENTRY NUMBER: 1067809 Contact: Ben Robinson 01480 412107 Image: Stre NAME: Darley Abbey Mills (South Complex) Long Mill and West Mill, Old Lane, Derby Former manufacturing cotton textiles factory built by the Evans family of Darley Abbey. Long Mill, of five storeys attic, rebuilt and enlarged following fire damage in 1788 Image: Designation: Listed Building grade I, CA, WHS West Mill added c1819-21. The exterior of both buildin exhibit signs of decay including significant loss of render upper storeys (Long Mill), cavernous stone decay, locality of the storeys of the stor	Derby City Council	PRIORITY CATEGORY:	C (C)	
SITE NAME: Darley Abbey Mills (South Complex) Long Mill and West Mill, Old Lane, Derby Former manufacturing cotton textiles factory built by the Evans family of Darley Abbey. Long Mill, of five storeys attic, rebuilt and enlarged following fire damage in 1788 West Mill added c1819-21. The exterior of both buildine while storeys (Long Mill), cavernous stone decay, locality of the storeys (Long Mill), cavernous stone decay, locality of the storeys (Long Mill), cavernous stone decay, locality of the storeys (Long Mill), cavernous stone decay, locality of the storeys (Long Mill), cavernous stone decay, locality of the storeys (Long Mill), cavernous stone decay, locality of the storeys (Long Mill), cavernous stone decay, locality of the storeys (Long Mill), cavernous stone decay, locality of the storeys (Long Mill), cavernous stone decay, locality of the storeys (Long Mill), cavernous stone decay, locality of the storeys (Long Mill), cavernous stone decay, locality of the storeys (Long Mill), cavernous stone decay, locality of the storeys (Long Mill), cavernous stone decay, locality of the storeys (Long Mill), cavernous stone decay, locality of the storeys (Long Mill), cavernous stone decay, locality of the storeys (Long Mill), cavernous stone decay, locality of the storeys (Long Mill), cavernous store decay, locality of the storeys (Long Mill), cavernous store decay, locality of the storeys (Long Mill), cavernous store decay, locality of the storeys (Long Mill), cavernous store decay, locality of the storeys (Long Mill), cavernous store decay, locality of the storeys (Long Mill), cavernous store decay, locality of the storeys (Long Mill), cavernous store decay, locality of the storeys (Long Mill), cavernous store decay, locality of the storeys (Long Mill), cavernous store decay, locality of the storeys (Long Mill), cavernous store decay, locality of the storeys (Long Mill), cavernous store decay, locality of the storeys (Long Mill), cavernous store decay,		OWNER TYPE:	Commercial company	
Complex) Long Mill and West Mill, Old Lane, DerbyEvans family of Darley Abbey. Long Mill, of five storeys attic, rebuilt and enlarged following fire damage in 1788 West Mill added c1819-21. The exterior of both buildin exhibit signs of decay including significant loss of render upper storeys (Long Mill), cavernous stone decay, local		LIST ENTRY NUMBER:	1067809	Contact: Ben Robinson 01480 412107
DESIGNATION: Listed Building grade I, CA, WHS Listed Building state I, CA, WHS Listed Building stat	0 0 0 0 10 0 0 0	SITE NAME:	Complex) Long Mill and West	Former manufacturing cotton textiles factory built by the Evans family of Darley Abbey. Long Mill, of five storeys an attic, rebuilt and enlarged following fire damage in 1788.
	000 "10000	DESIGNATION:		exhibit signs of decay including significant loss of render to
		CONDITION:	Poor	evidence of faulty rainwater goods leading to water ingres

© English Heritage

11

OCCUPANCY:

OWNER TYPE:

PRIORITY CATEGORY:

LIST ENTRY NUMBER:

PRIORITY CATEGORIES А

- Immediate risk of further rapid deterioration or loss of fabric; no
- Immediate risk of further rapid deterioration or loss of fabric; solution agreed but not yet В implemented.
- C Slow decay; no solution agreed.

 D Slow decay: solution agreed but F not yet implemented.
 E Under repair or in fair to good repair, but no user identified; or under threat of vacancy with no obvious new user (applicable only to buildings capable of beneficial use) use).

Vacant/not in use

Commercial company

C (C)

1279399

Repair scheme in progress and (where applicable) end use or user identified; functionally redundant buildings with new use agreed but not yet implemented.

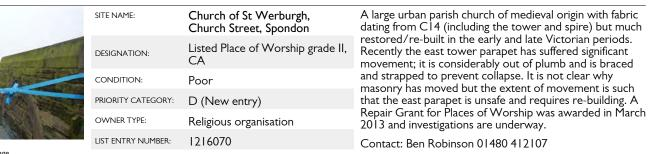
NOTE Last year's priority category is shown in brackets, otherwise 'New entry' is noted.

Contact: Ben Robinson 01480 412107

- CA LB LPA NP RPG SM

- Conservation Area Listed Building Local Planning Authority National Park Registered Park and Garden Scheduled Monument
- UA Unitary Authority WHS World Heritage Site

HERITAGE AT RISK 2013 / EAST MIDLANDS / DERBY, CITY OF (UA) / AMBER VALLEY

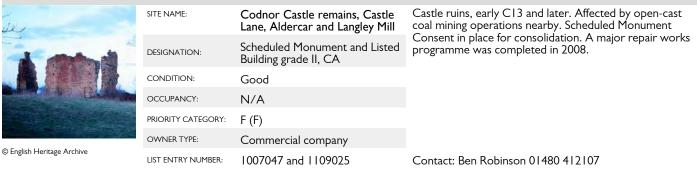


© English Heritage

SITE NAME:	City Centre, Derby		
DESIGNATION:	Conservation Area, 83 LBs, WHS	NEW ENTRY ?:	No
CONDITION:	Very bad	TREND:	Improving
VULNERABILITY:	Low	CONTACT:	Chloe Oswald (LPA) 01332 640809
SITE NAME:	Green Lane and St Peter's, Arboretum Ward	d	
DESIGNATION:	Conservation Area	NEW ENTRY ?:	Yes
CONDITION:	Very bad	TREND:	Deteriorating significantly
VULNERABILITY:	Low	CONTACT:	Chloe Oswald (LPA) 01332 640809
	2011		

DERBYSHIRE

AMBER VALLEY





		/	
	LIST ENTRY NUMBER:	1007047 and 1109025	Contact: Ben Robinson 01480 412107
and and and	SITE NAME:	East and south boundary walls to eastern farmyard at Dalley Farm, Ashbourne Road, Belper	Boundary walls early C19, coursed stone. Part of underused farm complex. Discussions have been undertaken with owner and Amber Valley Borough
	DESIGNATION:	Listed Building grade II*, CA, WHS	Council concerning the possibility of alternative uses including holiday lets. However proposals have not been developed further. Minor repairs and maintenance are
	CONDITION:	Fair	ongoing. A condition survey has recently been prepared.
-2	OCCUPANCY:	Part occupied/part in use	
1	PRIORITY CATEGORY:	E (E)	
	OWNER TYPE:	Private	
	LIST ENTRY NUMBER:	1087427	Contact: Ben Robinson 01480 412107

© English Heritage

PRIORITY CATEGORIES

Immediate risk of further rapid deterioration or loss of fabric; no А

D

Е

- solution agreed. Immediate risk of further rapid В deterioration or loss of fabric; solution agreed but not yet implemented.
- С Slow decay; no solution agreed.
- Slow decay; solution agreed but F not yet implemented.
- Under repair or in fair to good repair, but no user identified; or under threat of vacancy with no obvious new user (applicable only to buildings capable of beneficial use)

Repair scheme in progress and (where applicable) end use or user identified; functionally redundant buildings with new use agreed but not yet implemented.

NOTE Last year's priority category is shown in brackets, otherwise 'New entry' is noted.

- Conservation Area Listed Building CA LB
- Local Planning Authority National Park I PA
- NP
- Registered Park and Garden Scheduled Monument RPG SM
- ÍΙΑ
- Unitary Authority World Heritage Site WHS

	SITE NAME:	North eastern range of farm buildings at Dalley Farm, Ashbourne Road, Belper	L shaped range early and later C19, ashlar with slate roofs. Discussions have been undertaken with owner and Amber Valley Borough Council concerning the possibility of
	DESIGNATION:	Listed Building grade II*, CA, WHS	alternative uses including holiday lets. However proposals have not been developed further. Minor repairs and maintenance are ongoing. A condition survey has been
	CONDITION:	Fair	prepared.
	OCCUPANCY:	Part occupied/part in use	
	PRIORITY CATEGORY:	E (E)	
© English Heritage	OWNER TYPE:	Private	
	LIST ENTRY NUMBER:	1087431	Contact: Ben Robinson 01480 412107
	SITE NAME:	North wing of Dalley Farmhouse, Ashbourne Road, Belper	Farmhouse CI7 and later. Some further alterations by Strutt. Discussions have been undertaken with owner and Amber Valley Borough Council concerning the possibility
	DESIGNATION:	Listed Building grade II*, CA, WHS	of alternative uses including holiday lets. However proposals have not been developed further. Minor repairs and maintenance are ongoing. A condition survey has been
	CONDITION:	Fair	prepared.
	OCCUPANCY:	Part occupied/part in use	
	PRIORITY CATEGORY:	E (E)	
© English Heritage	OWNER TYPE:	Private	
	LIST ENTRY NUMBER:	1087426	Contact: Ben Robinson 01480 412107
	SITE NAME:	Range of farm buildings forming western side of west farmyard at Dalley Farm, Ashbourne Road, Belper	Stable range with loft above, early C19. Eastern facade, red brick, rear facade coursed stone. Discussions have been undertaken with owner and Amber Valley Borough Council concerning the possibility of alternative uses
	designation:	Listed Building grade II*, CA,	including holiday lets. However proposals have not been developed further. Minor repairs and maintenance are
		WHS	ongoing. A condition survey has been prepared.
	CONDITION:	Fair	ongoing. A condition survey has been prepared.
	CONDITION: OCCUPANCY:		ongoing. A condition survey has been prepared.
		Fair	ongoing. A condition survey has been prepared.
© English Heritage	OCCUPANCY:	Fair Part occupied/part in use	ongoing. A condition survey has been prepared.
© English Heritage	OCCUPANCY: PRIORITY CATEGORY:	Fair Part occupied/part in use E (E)	ongoing. A condition survey has been prepared. Contact: Ben Robinson 01480 412107
© English Heritage	OCCUPANCY: PRIORITY CATEGORY: OWNER TYPE:	Fair Part occupied/part in use E (E) Private 1087430 Range of farm buildings fronting north side of east and west farmyards at Dalley Farm,	Contact: Ben Robinson 01480 412107 Range of buildings ashlar and red brick with slates and tiles, early C19. Discussions have been undertaken with owner and Amber Valley Borough Council concerning the possibility of alternative uses including holiday lets.
Image: a constraint of the second	OCCUPANCY: PRIORITY CATEGORY: OWNER TYPE: LIST ENTRY NUMBER:	Fair Part occupied/part in use E (E) Private 1087430 Range of farm buildings fronting north side of east and west	Contact: Ben Robinson 01480 412107 Range of buildings ashlar and red brick with slates and tiles, early C19. Discussions have been undertaken with owner and Amber Valley Borough Council concerning the possibility of alternative uses including holiday lets. However proposals have not been developed further. Minor repairs and maintenance are ongoing. A condition
© English Heritage	OCCUPANCY: PRIORITY CATEGORY: OWNER TYPE: LIST ENTRY NUMBER: SITE NAME:	Fair Part occupied/part in use E (E) Private 1087430 Range of farm buildings fronting north side of east and west farmyards at Dalley Farm, Ashbourne Road, Belper	Contact: Ben Robinson 01480 412107 Range of buildings ashlar and red brick with slates and tiles, early C19. Discussions have been undertaken with owner and Amber Valley Borough Council concerning the possibility of alternative uses including holiday lets. However proposals have not been developed further.
Image: A series of the seri	OCCUPANCY: PRIORITY CATEGORY: OWNER TYPE: LIST ENTRY NUMBER: SITE NAME: DESIGNATION:	Fair Part occupied/part in use E (E) Private 1087430 Range of farm buildings fronting north side of east and west farmyards at Dalley Farm, Ashbourne Road, Belper Listed Building grade II*, CA, WHS	Contact: Ben Robinson 01480 412107 Range of buildings ashlar and red brick with slates and tiles, early C19. Discussions have been undertaken with owner and Amber Valley Borough Council concerning the possibility of alternative uses including holiday lets. However proposals have not been developed further. Minor repairs and maintenance are ongoing. A condition
	OCCUPANCY: PRIORITY CATEGORY: OWNER TYPE: LIST ENTRY NUMBER: SITE NAME: DESIGNATION: CONDITION:	FairPart occupied/part in useE (E)Private1087430Range of farm buildings fronting north side of east and west farmyards at Dalley Farm, Ashbourne Road, BelperListed Building grade II*, CA, WHSFairPart occupied/part in use	Contact: Ben Robinson 01480 412107 Range of buildings ashlar and red brick with slates and tiles, early C19. Discussions have been undertaken with owner and Amber Valley Borough Council concerning the possibility of alternative uses including holiday lets. However proposals have not been developed further. Minor repairs and maintenance are ongoing. A condition
Image: A set of the	OCCUPANCY: PRIORITY CATEGORY: OWNER TYPE: LIST ENTRY NUMBER: SITE NAME: DESIGNATION: CONDITION: OCCUPANCY:	Fair Part occupied/part in use E (E) Private 1087430 Range of farm buildings fronting north side of east and west farmyards at Dalley Farm, Ashbourne Road, Belper Listed Building grade II*, CA, WHS	Contact: Ben Robinson 01480 412107 Range of buildings ashlar and red brick with slates and tiles, early C19. Discussions have been undertaken with owner and Amber Valley Borough Council concerning the possibility of alternative uses including holiday lets. However proposals have not been developed further. Minor repairs and maintenance are ongoing. A condition
	OCCUPANCY: PRIORITY CATEGORY: OWNER TYPE: LIST ENTRY NUMBER: SITE NAME: SITE NAME: CONDITION: CONDITION: CONDITION: PRIORITY CATEGORY:	Fair Part occupied/part in use E (E) Private 1087430 Range of farm buildings fronting north side of east and west farmyards at Dalley Farm, Ashbourne Road, Belper Listed Building grade II*, CA, WHS Fair Part occupied/part in use E (E)	Contact: Ben Robinson 01480 412107 Range of buildings ashlar and red brick with slates and tiles, early C19. Discussions have been undertaken with owner and Amber Valley Borough Council concerning the possibility of alternative uses including holiday lets. However proposals have not been developed further. Minor repairs and maintenance are ongoing. A condition

PRIORITY CATEGORIES

- Immediate risk of further rapid deterioration or loss of fabric; no А
- B Immediate risk of further rapid deterioration or loss of fabric; solution agreed.
 C Slow decay; no solution agreed.

 D Slow decay; solution agreed but F not yet implemented.
 E Under repair or in fair to good repair, but no user identified; or under threat of vacancy with no obvious new user (applicable only to buildings capable of beneficial use) use).

Repair scheme in progress and (where applicable) end use or user identified; functionally redundant buildings with new use agreed but not yet implemented.

NOTE Last year's priority category is shown in brackets, otherwise 'New entry' is noted.

- CA Conservation Area LB Listed Building LPA Local Planning Authon NP National Park RPG Registered Park and 0 SM Scheduled Monumen UA Unitary Authority WHS World Heritage Site Conservation Area Listed Building Local Planning Authority National Park Registered Park and Garden Scheduled Monument

HERITAGE AT RISK 2013 / EAST MIDLANDS / AMBER VALLEY



SITE NAME:	Stable range and carriage entrance dividing east and west farmyards at Dalley Farm, Ashbourne Road, Belper	Stable range and entrance, early C19. Ashlar, tile and old slates. Gable has clock above window. Discussions have been undertaken with owner and Amber Valley Borough Council concerning the possibility of alternative uses
DESIGNATION:	Listed Building grade II*, CA, WHS	including holiday lets. However proposals have not been developed further. Minor repairs and maintenance are ongoing. A condition survey has been prepared.
CONDITION:	Fair	
OCCUPANCY:	Part occupied/part in use	
PRIORITY CATEGORY:	E (E)	
OWNER TYPE:	Private	
LIST ENTRY NUMBER:	1087428	Contact: Ben Robinson 01480 412107

© English Heritage



	SITE NAME:	North Mill, Bridge Foot, Belper	Mill, 1803-4. Important example of an early 'fireproof' construction. Used for offices and part leased for museum
	DESIGNATION:	Listed Building grade I, CA, WHS	use. Amber Valley Borough Council and English Heritage are deeply concerned about the condition of the roof.
	CONDITION:	Poor	Discussions with the owner have secured some temporary repairs and the introduction of mechanical ventilation.
	OCCUPANCY:	Part occupied/part in use	However re-roofing is required. Monitoring is ongoing.
	PRIORITY CATEGORY:	C (C)	
	OWNER TYPE:	Commercial company	
© English Heritage	LIST ENTRY NUMBER:	1186846	Contact: Ben Robinson 01480 412107

Road archway and footbridge

Listed Building grade II*, CA,

Commercial company

Horsley Castle, Horsley

Scheduled Monument, CA

F

Belper

WHS

Fair

N/A

E (E)

Poor N/A C (C) Private 1009293

1087395

(including offices), Bridge Foot,

	Ling	-	E
/ .	-		/

© English Heritage



	SITE NAME:
112	DESIGNATION:
	CONDITION:
	OCCUPANCY:
	PRIORITY CATEGORY
	OWNER TYPE:
	LIST ENTRY NUMBER:

D

Е

SITE NAME:

DESIGNATION:

CONDITION:

OCCUPANCY:

OWNER TYPE:

PRIORITY CATEGORY:

LIST ENTRY NUMBER:

Contact: Ben Robinson 01480 412107

Footbridge linking former mills. Late C18-early C19.

there has been no damage for some years, suggesting

require complete renewal in the medium term.

Concern regarding threat of damage by traffic, however

signage installed by Derbyshire County Council has been

successful. Roof has been turnerised and patched and will

Military Royal Castle from C12-C14. Base of small Norman keep. Quarried extensively in C19. Substantial masonry remains (walls up to five metres high in places) but in woodland under heavy scrub/ivy cover.

Contact: Ben Robinson 01480 412107

© English Heritage

PRIORITY CATEGORIES

- Immediate risk of further rapid deterioration or loss of fabric; no
- solution agreed. Immediate risk of further rapid В deterioration or loss of fabric; solution agreed but not yet implemented.
- C Slow decay; no solution agreed.

Slow decay; solution agreed but not yet implemented. Under repair or in fair to good

repair, but no user identified; or under threat of vacancy with no obvious new user (applicable only to buildings capable of beneficial use)

Repair scheme in progress and (where applicable) end use or user identified; functionally redundant buildings with new use agreed but not yet implemented.

NOTE Last year's priority category is shown in brackets, otherwise 'New entry' is noted.

ABBREVIATIONS

- Conservation Area Listed Building CA LB
- I PA
- Local Planning Authority National Park NP
- RPG
- Registered Park and Garden Scheduled Monument SM

UA Unitary Authority WHS World Heritage Site

HERITAGE AT RISK 2013 / EAST MIDLANDS / AMBER VALLEY / BOLSOVER

IST ENTRY NUMBER:	1109156 and 1014829	Contact: Ben Robinson 01480 412107	
OWNER TYPE:	Private		
RIORITY CATEGORY:	C (C)		
DCCUPANCY:	Unknown		
CONDITION:	Poor		
DESIGNATION:	Listed Building grade I and Scheduled Monument, CA	slipped stone slates leaving holes in the roof and the possibility of water ingress. There is also vegetation growth on parts of the property.	
ITE NAME:	South Wingfield Manor Farmhouse, South Wingfield	Farmhouse east of the inner gateway of South Wingfield Manor, mid C18, with stone slate and pantile roofs. Some	
	ESIGNATION: ONDITION: CCUPANCY:	Farmhouse, South Wingfield ESIGNATION: Listed Building grade I and Scheduled Monument, CA ONDITION: Poor CCUPANCY: Unknown	

	SITE NAME:	Church of St Andrew, Station Road, Langley Mill, Aldercar and Langley Mill	Norman-Gothick style. A Repair Grant for Places of Worship was awarded in March 2011 to re-slate south
	DESIGNATION:	Listed Place of Worship grade II	roof slates. Development work has been completed; works are underway, progressing well and due to complete in
	CONDITION:	Poor	summer 2013.
	PRIORITY CATEGORY:	F (D)	
	OWNER TYPE:	Religious organisation	
	LIST ENTRY NUMBER:	1335404	Contact: Ben Robinson 01480 412107

© Langley Mill PCC

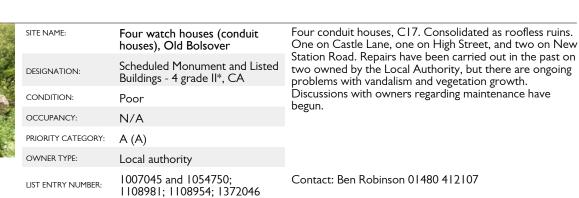
© English Heritage

dia.

BOLSOVER

	SITE NAME:	Four watch houses (conduit	Four conduit houses, C17. Consolidated as roofless ruins.
	LIST ENTRY NUMBER:	1367143	Contact: Ben Robinson 01480 412107
© English Heritage	OWNER TYPE:	Private, multiple owners	
	PRIORITY CATEGORY:	A (A)	
	OCCUPANCY:	Vacant/not in use	2013 or early 2014.
	CONDITION:	Very bad	to include re-roofing, structural repairs, plaster conservation and repair, which should commence later in
	DESIGNATION:	Listed Building grade II*, RPG grade II, CA	ornamental plaster. Corrugated sheet roof. Not used and in very poor condition internally. An English Heritage grant was offered and accepted in 2013 for urgent repairs. Work
	SITE NAME:	Banqueting house at Barlborough Hall, Ward Lane, Barlborough	Late C16 stone banqueting house, with attached range of outbuildings, to the west. Faces south over the gazebo or pool garden, with formal fishpond. Contains fine





© English Heritage

PRIORITY CATEGORIES

Immediate risk of further rapid deterioration or loss of fabric; no А

D

Е

- solution agreed. Immediate risk of further rapid deterioration or loss of fabric; в solution agreed but not yet implemented.
- C Slow decay; no solution agreed.

Slow decay; solution agreed but F not yet implemented.

Under repair or in fair to good repair, but no user identified; or under threat of vacancy with no obvious new user (applicable only to buildings capable of beneficial use).

Repair scheme in progress and (where applicable) end use or user identified; functionally redundant buildings with new use agreed but not yet implemented.

NOTE Last year's priority category is shown in brackets, otherwise 'New entry' is noted.

- CA
- LB LPA
- Conservation Area Listed Building Local Planning Authority National Park
- NP RPG Registered Park and Garden Scheduled Monument
- SM
- UA Unitary Authority WHS World Heritage Site

HERITAGE AT RISK 2013 / FAST MIDLANDS / BOLSOVER / CHESTERFIELD

	SITE NAME:	Engine house, chimney and headstocks to the former Pleasley Colliery, Chesterfield Road, Pleasley	Disused colliery buildings, late C19 with headstocks and winding engines. Major programme of repairs funded by East Midlands Development Agency commenced in November 2009 and were completed in 2011, although
	DESIGNATION:	Scheduled Monument and Listed Building grade II	further substantial works are required. Winner of an English Heritage Angel Award in 2011.
	CONDITION:	Fair	
	OCCUPANCY:	N/A	
© English Heritage	PRIORITY CATEGORY:	F (F)	
O English Herhage	OWNER TYPE:	Government or agency	
	LIST ENTRY NUMBER:	1015641 and 1045855	Contact: Ben Robinson 01480 412107



A large parish church dating from late CI3 with CI4, CI7 and C20 contributions. Devastated by fire in the 1890s SITE NAME Church of St Mary, High Street, Old Bolsover (restored in 1897 by L Ambler) and again in the 1960s Listed Place of Worship grade (restored again in 1961-2). There has been significant DESIGNATION: II*, CA subsidence due to past mining activities and this led to the west tower being underpinned by means of adjustable CONDITION: Poor concrete wedges in the early 1990s. Though the church appears to be stable, some of the wedges have PRIORITY CATEGORY: C (New entry) deteriorated and investigation is required. A Repair Grant OWNER TYPE-Religious organisation for Places of Worship was awarded in December 2012 and investigations are due to take place in 2013. LIST ENTRY NUMBER: 1054045

© English Heritage



Contact: Ben Robinson 01480 412107 An urban parish church dating from C13 with contributions from C14, C15, C16 and 1878. There is evidence of SITE NAME: Church of St Michael, Church Street, South Normanton movement above the north belfry. The tower pinnacles DESIGNATION: Listed Place of Worship grade II* and parapet are open jointed and there is some cramp damage. Some masonry is unstable. Tower access is CONDITION: Poor precarious and does not encourage routine inspection. Tower gutters are choked with vegetation. A Repair Grant PRIORITY CATEGORY: C (New entry) for Places of Worship was awarded in December 2012 for OWNER TYPE: Religious organisation investigations (currently in progress) and repairs. LIST ENTRY NUMBER: 1108933 Contact: Ben Robinson 01480 412107

© English Heritage

SITE NAME:	Bolsover, Old Bolsover		
DESIGNATION:	Conservation Area, 50 LBs, RPG grade II*, 3 SMs	NEW ENTRY?:	Yes
CONDITION:	CONDITION: Very bad		Deteriorating
VULNERABILITY: Medium		CONTACT:	Kim Wyatt (LPA) 01246 242288
SITE NAME:	Clowne, Clowne / Whitwell		
SITE NAME: DESIGNATION:	Clowne, Clowne / Whitwell Conservation Area, 5 LBs, SM	NEW ENTRY?:	Yes
		NEW ENTRY?: TREND:	Yes Deteriorating
DESIGNATION:	Conservation Area, 5 LBs, SM		

CHESTERFIELD

199	SITE NAME:	Brampton Manor Barn, Old Hall Road	Medieval barn. Massive cruck trusses under stone/slate roof which require repair. Threat to timber frame inside.
	DESIGNATION:	Scheduled Monument and Listed Building grade II	
	CONDITION:	Poor	
CANCELLA MALERAL	OCCUPANCY:	Part occupied/part in use	
	PRIORITY CATEGORY:	C (C)	
-	OWNER TYPE:	Private	
	LIST ENTRY NUMBER:	1004600 and 1031926	Contact: Ben Robinson 01480 412107

PRIORITY CATEGORIES

© English Heritage

- Immediate risk of further rapid deterioration or loss of fabric; no
- solution agreed. Immediate risk of further rapid В deterioration or loss of fabric; solution agreed but not yet implemented.
- C Slow decay; no solution agreed.
- Slow decay; solution agreed but $\ \ F$ not yet implemented. D Е Under repair or in fair to good repair, but no user identified; or under threat of vacancy with no obvious new user (applicable only to buildings capable of beneficial

use).

Repair scheme in progress and (where applicable) end use or user identified; functionally redundant buildings with new use agreed but not yet implemented.

NOTE Last year's priority category is shown in brackets, otherwise 'New entry' is noted.

ABBREVIATIONS

- Conservation Area Listed Building CA LB
- I PA

ŬA

- Local Planning Authority National Park NP
- RPG
- Registered Park and Garden Scheduled Monument SM
 - Unitary Authority World Heritage Site

WHS

HERITAGE AT RISK 2013 / FAST MIDI ANDS / CHESTERFIELD / DERBYSHIRE DALES

SITE NAME:

DESIGNATION:

CONDITION:

OCCUPANCY:

OWNER TYPE:

PRIORITY CATEGORY:

LIST ENTRY NUMBER:

LIST ENTRY NUMBER:

	SITE NAME:	Walton Works, Walton Fields Road, Brampton	Former cotton wick mill, late C18 and later; significant for its early and novel fireproof construction. Mainly three
	DESIGNATION:	Listed Building grade II*	storeys with two and four storey elements. The building is vacant and for sale following closure of the manufacturing
	CONDITION:	Fair	business and clearance of the modern buildings from the site. Proposals for conversion of the mill within a mixed use
	OCCUPANCY:	Vacant/not in use	scheme have been submitted to Chesterfield Borough
	PRIORITY CATEGORY:	C (C)	Council.
	OWNER TYPE:	Private	
	LIST ENTRY NUMBER:	1391084	Contact: Ben Robinson 01480 412107

© English Heritage

DERBYSHIRE DALES

	SITE NAME:	Cromford Mill, Buildings I, 17, 18, 26 and Aqueduct, Mill Road, Cromford	Cotton mills, built from 1771. Gritstone with Welsh slate roofs. Building 1 is of four storeys. Shell of all buildings largely restored. Buildings 18 (illustrated) and 26 were the
	DESIGNATION:	Listed Building grade I, CA, WHS	original mill on the site, once five storeys, now three storeys. Plans for future use(s) remain to be finalised. Listed Building Consent and Planning Permission granted
	CONDITION:	Fair	for Building 17. Masterplan being developed.
	OCCUPANCY:	Part occupied/part in use	
© English Heritage	PRIORITY CATEGORY:	E (E)	
	OWNER TYPE:	Charity (heritage)	
	LIST ENTRY NUMBER:	1248010	Contact: Ben Robinson 01480 412107



© English Heritage



Haarlem Mill, Derby Road, Cotton spinning mill, 1777-1780, four storeys, red brick SITE NAME: over rubble gritstone ground floor, Welsh slate roof. Wirksworth Vacant for many years, the building exhibits signs of decay DESIGNATION: Listed Building grade II* and requires repairs to roof, windows and joinery. CONDITION: Fair OCCUPANCY: Vacant/not in use PRIORITY CATEGORY C (C) Commercial company OWNER TYPE:

Stable block and Coach House

at Longford Hall Farm, Long

Listed Building grade II*

Lane, Longford

Vacant/not in use

Very bad

A (A)

Private

1281396

1335116

© English Heritage

and the second s	SITE NAME:	Stydd Hall and attached garden wall, Stydd Lane, Yeaveley	Medieval tower house with C17 and circa 1840 alterations. Occupied, however the condition of the roof has
101 100	DESIGNATION:	Listed Building grade II*, SM	deteriorated to a point whereby second floor ceilings have been lost and the second floor is not habitable. Rainwater
A A A A	CONDITION:	Very bad	disposal is poor and some roof timbers have suffered significant deterioration. The roof is occupied by a large
	OCCUPANCY:	Occupied/in use	number of bats. An English Heritage for grant has been
	PRIORITY CATEGORY:	A (A)	accepted for urgent repairs to include re-roofing. Development activities are underway and repairs are
	OWNER TYPE:	Private	anticipated to take place in 2014.
eritage	LIST ENTRY NUMBER:	1204898	Contact: Ben Robinson 01480 412107

© English Heritage

PRIORITY CATEGORIES

- Immediate risk of further rapid deterioration or loss of fabric; no
- solution agreed. Immediate risk of further rapid deterioration or loss of fabric; В solution agreed but not yet implemented.
- C Slow decay; no solution agreed.
- Slow decay; solution agreed but F not yet implemented.

D

Е

- Under repair or in fair to good repair, but no user identified; or under threat of vacancy with no obvious new user (applicable only to buildings capable of beneficial use).
- Repair scheme in progress and (where applicable) end use or user identified; functionally redundant buildings with new use agreed but not yet implemented.
- NOTE Last year's priority category is shown in brackets, otherwise 'New entry' is noted.

Stable block circa 1760-65 attributed to the Derby

application is being considered.

Contact: Ben Robinson 01480 412107

Contact: Ben Robinson 01480 412107

architect Joseph Pickford. Red brickwork with stone

Fine stable interior with Tuscan columns. The building

continues to deteriorate rapidly. Repeated incidents of heritage crime have caused damage to dressings, loss of historic fabric and water ingress. An English Heritage grant

dressings. Whitehurst of Derby clock on central pediment.

- Conservation Area Listed Building CA LB
- I PA
- Local Planning Authority National Park NP
- RPG Registered Park and Garden Scheduled Monument
- SM ŬA
- Unitary Authority World Heritage Site WHS

HERITAGE AT RISK 2013 / EAST MIDLANDS / DERBYSHIRE DALES / HIGH PEAK

	SITE NAME:	Church of St John, Long Lane, Alkmonton	Mid-C19 parish church. Building is assumed to be brick- lined and pitched roofs are covered in decorative clay tiles.
	DESIGNATION:	Listed Place of Worship grade II	Painted decoration internally is of exceptionally high quality, rare for a small rural parish church. There is a long history
	CONDITION:	Poor	of structural movement, evidenced by the localised patch repointing and rebedding externally. The pattern and cause
	PRIORITY CATEGORY:	D (D)	of movement is currently not understood. A two stage
	OWNER TYPE:	Religious organisation	Repair Grant for Places of Worship, which includes structural monitoring, was offered in March 2011.
	LIST ENTRY NUMBER:	1335021	Monitoring is ongoing. Development activities should complete by September 2013.
			complete by September 2015.

© English Heritage

© English Heritage



A A	SITE NAME:	Church of Holy Trinity, Main Street, Middleton by Wirksworth, Wirksworth	Church of simple form and rectangular plan, built in 1844 by Newton in the Victorian Gothic, Perpendicular style. The single storey west extension was added in c1925.
	DESIGNATION:	Listed Place of Worship grade II, CA	Masonry repairs were completed in 2011 with a Repair Grant for Places of Worship. A second Repair Grant for Places of Worship was awarded in March 2012 to re-slate
	CONDITION:	Poor	the nave and chancel roof (a single pitched roof) and to replace undersized rainwater goods. Development work
	PRIORITY CATEGORY:	D (D)	has been completed and repairs are anticipated to start in
	OWNER TYPE:	Religious organisation	summer 2013.
	LIST ENTRY NUMBER:	879	Contact: Ben Robinson 01480 412107

Contact: Ben Robinson 01480 412107

SITE NAME:	Bradley Park bowl barrow, Bradley		
DESIGNATION:	Scheduled Monument	LIST ENTRY NUMBER:	1008067
CONDITION:	Extensive significant problems	TREND:	Declining
PRINCIPAL VULNERABILITY:	Arable ploughing	NEW ENTRY ?:	No
OWNER TYPE: Private		CONTACT:	Ben Robinson 01480 412107
SITE NAME:	Wyaston hlaew, Edlaston and Wyaston		
DESIGNATION:	Scheduled Monument	LIST ENTRY NUMBER:	1009099
CONDITION: Extensive significant problems		TREND:	Declining
PRINCIPAL VULNERABILITY:	PRINCIPAL VULNERABILITY: Arable ploughing		No
OWNER TYPE:	Private	CONTACT:	Ben Robinson 01480 412107

HIGH PEAK



SITE NAME:	The Crescent, Buxton
DESIGNATION:	Listed Building grade I, RPG grade II, CA
CONDITION:	Poor
OCCUPANCY:	Vacant/not in use
PRIORITY CATEGORY:	D (D)
OWNER TYPE:	Local authority, multiple owners
LIST ENTRY NUMBER:	1257876

1780-1790. Lodging Houses and hotel designed by John Carr of York for the 5th Duke of Devonshire as part of the speculative development of Buxton as a spa resort. External repairs were completed 1993-96 after intervention by the Secretary of State. Permission has been given to convert to a luxury spa hotel. The scheme has attracted substantial funding from Heritage Lottery Fund and English Heritage. Work on a first phase enabling contract is now substantially complete (June 2013) whilst the envelope of the Pump Room has been repaired.

© English Heritage Archive



SITE NAME:	Stodhart Tunnel, Hayfield Road, Chapel-en-le-Frith	Tramway tunnel entrance, 1796. Consider surviving rail-related tunnel in the world
DESIGNATION:	Listed Building grade II*	missing, repointing and vegetation remo penetrating the tunnel roof and attache
CONDITION:	Poor	due to tree roots. Concern over the dis which requires propping. Local trust for
OCCUPANCY:	N/A	forward repairs, they have referred land
PRIORITY CATEGORY:	B (B)	problems to Land Registry.
OWNER TYPE:	Private	
LIST ENTRY NUMBER:	334843	Contact: Ben Robinson 01480 412107

Contact: Ben Robinson 01480 412107

nce, 1796. Considered to be oldest innel in the world. Some stones vegetation removal needed. Water roof and attached walls are bowing ncern over the distorted tunnel lining ng. Local trust formed to take nave referred land ownership istry.

© English Heritage

PRIORITY CATEGORIES

- Immediate risk of further rapid deterioration or loss of fabric; no А
- solution agreed. Immediate risk of further rapid deterioration or loss of fabric; в solution agreed but not yet implemented.
- C Slow decay; no solution agreed.
- Slow decay; solution agreed but F not yet implemented.

D

Е

Under repair or in fair to good repair, but no user identified; or under threat of vacancy with no obvious new user (applicable only to buildings capable of beneficial use).

Repair scheme in progress and (where applicable) end use or user identified; functionally redundant buildings with new use agreed but not yet implemented.

NOTE Last year's priority category is shown in brackets, otherwise 'New entry' is noted.

- CA LB
- LPA
- Conservation Area Listed Building Local Planning Authority National Park
- NP RPG Registered Park and Garden Scheduled Monument
- SM
- UA Unitary Authority WHS World Heritage Site

HERITAGE AT RISK 2013 / EAST MID	DLANDS / HIGH PEAK		
	SITE NAME:	Cowdale quarry, limestone extraction and processing site, King Sterndale	Cowdale quarry retains elements of the complete industrial process of lime quarrying and processing within their original setting. Some of the standing structures are in a
	DESIGNATION:	Scheduled Monument	very bad condition.
	CONDITION:	Very bad	
	OCCUPANCY:	N/A	
The state of the second	PRIORITY CATEGORY:	A (A)	
Semilar Providence	OWNER TYPE:	Private	
© English Heritage	LIST ENTRY NUMBER:	1399726	Contact: Ben Robinson 01480 412107
A	SITE NAME:	Torr Vale Mill, New Mills	Remarkable survival of a textile factory, circa 1790.
	DESIGNATION:	Listed Building grade II*, CA	Proposals for comprehensive repair and re-use have not come to fruition. Partial business use by the owner of part
	CONDITION:	Very bad	of one block is now in place, however the complex still requires comprehensive repair. The owner has now
	OCCUPANCY:	Part occupied/part in use	secured consents for the conversion of some
	PRIORITY CATEGORY:	A (A)	areas/buildings to new commercial uses. These have yet to be implemented. Significant collapse to the front of one
	OWNER TYPE:	Commercial company	building has been comprehensively repaired by the owner.
	LIST ENTRY NUMBER:	972	English Heritage is working with the owner to complete a condition survey of the roof of building B.
© English Heritage			Contact: Ben Robinson 01480 412107
A MARCHINE	SITE NAME:	Terminal (trans-shipment) Warehouse, Peak Forest Canal, Whaley Bridge	Stone built warehouse of three bays dated 1832. Central bay straddles canal, outer bays formerly housed northern terminus sidings of the Cromford & High Peak Railway.
	DESIGNATION:	Listed Building grade II*, CA	Continuing to deteriorate with roof needing repairs, its roof now leaks badly. Owners are now exploring a scheme
	CONDITION:	Fair	for re-use with the Local Authority and English Heritage.
	OCCUPANCY:	Vacant/not in use	
	PRIORITY CATEGORY:	C (C)	
	OWNER TYPE:	Charity (heritage)	
© English Heritage	LIST ENTRY NUMBER:	1088081	Contact: Ben Robinson 01480 412107

SITE NAME:	Christ Church, Macclesfield Road, Burbage	A large church situated in the centre of Burbage. Of Romanesque Revival style dating from 1860. The building,
DESIGNATION:	Listed Place of Worship grade II	by Henry Currey, was funded by the seventh Duke of Devonshire. Pitched roofs and roof drainage were in poor
CONDITION:	Poor	condition and the building suffered significant condensati A Repair Grant for Places of Worship was offered in Ma
PRIORITY CATEGORY:	B (B)	2011 to assess and prioritise roof repairs and to undertake
OWNER TYPE:	Religious organisation	an initial phase of repairs. The first of three identified phases was completed in December 2012.
LIST ENTRY NUMBER:	1259182	Contact: Ben Robinson 01480 412107
	DESIGNATION: CONDITION: PRIORITY CATEGORY: OWNER TYPE:	Road, BurbageDESIGNATION:Listed Place of Worship grade IICONDITION:PoorPRIORITY CATEGORY:B (B)OWNER TYPE:Religious organisation

© English Heritage



1	SITE NAME:	Church of St Edmund, Back Street, Castleton	Parish church of C12 origin with contributions from C14 and C19. St Edmunds has a history of significant
4	DESIGNATION:	Listed Place of Worship grade II*, CA	condensation. The nave roof structure, previously ceiled, is exposed and has modern proprietary board infill panels. Rainwater disposal is problematic; hoppers and gullies are
1	CONDITION:	Poor	prone to blocking and large patches of internal plaster are damp stained. The nave roof was re-covered with EH and
2.4	PRIORITY CATEGORY:	C (New entry)	HLF grant funding c1996 but repairs were subsequently
	OWNER TYPE:	Religious organisation	required and funded by EH and the HLF in 2010. Condensation problems continue and the HLF have
LIST ENTRY NUMBER:		1087866	offered a grant for further investigative work.
			Contact: Ben Robinson 01480 412107

© English Heritage

- A Immediate risk of further rapid deterioration or loss of fabric; no solution agreed.
 B Immediate risk of further rapid deterioration or loss of fabric; solution agreed but not yet implemented.
 C Slow decay; no solution agreed.

use).

D Slow decay; solution agreed but F not yet implemented.
 E Under repair or in fair to good repair, but no user identified; or under threat of vacancy with no obvious new user (applicable only to buildings capable of beneficial use)

Repair scheme in progress and (where applicable) end use or user identified; functionally redundant buildings with new use agreed but not yet implemented. NOTE Last year's priority category is shown in brackets, otherwise 'New entry' is noted.

- CA Conservation Area LB Listed Building LPA Local Planning Authon NP National Park RPG Registered Park and 0 SM Scheduled Monumen UA Unitary Authority WHS World Heritage Site

 - Conservation Area Listed Building Local Planning Authority National Park Registered Park and Garden Scheduled Monument

HERITAGE AT RISK 2013 / EAST MIDLANDS / HIGH PEAK / NORTH EAST DERBYSHIRE

SITE NAME:	Cowdale Quarry limestone extraction and process	sing site 540m nortl	h east of Staden Manor, King Sterndale
DESIGNATION:	Scheduled Monument	LIST ENTRY NUMBER:	1399726
CONDITION:	Extensive significant problems	TREND:	Declining
PRINCIPAL VULNERABILITY:	Deterioration - in need of management	NEW ENTRY?:	No
OWNER TYPE:	Private	CONTACT:	Ben Robinson 01480 412107

	SITE
	DES
C BRIE	CON
	000
	PRIC
	~

NORTH EAST DERBYSHIRE					
	SITE NAME:	Barn at Frith Hall Farm, Frith Hall Lane, Brampton	Cruck barn dated by dendrochronology to 1602. Seven cruck trusses, later extension. Clad in coal-measures		
	DESIGNATION:	Listed Building grade II*	sandstone. Corrugated asbestos and steel roof covering. Roof needs some work, timbers are being exposed to		
	CONDITION:	Poor	moisture. Repairs under a Natural England Stewardship Scheme have been approved.		
	OCCUPANCY:	Occupied/in use			
	PRIORITY CATEGORY:	D (C)			
	OWNER TYPE:	Private			
© English Heritage	LIST ENTRY NUMBER:	1218534	Contact: Ben Robinson 01480 412107		

	SITE NAME:	Coke ovens, Dronfield	Coke ovens, C19. Divided ownership and in gradual
	DESIGNATION:	Scheduled Monument	decline. Conservation plan and commissioned survey completed. Vegetation now removed. Discussions in hand
SEE	CONDITION:	Very bad	for the future of the monument with local archaeology and history groups.
	OCCUPANCY:	N/A	
P	PRIORITY CATEGORY:	D (D)	
	OWNER TYPE:	Private	
	LIST ENTRY NUMBER:	1018379	Contact: Ben Robinson 01480 412107

© English Heritage

SITE NAME:	Ruins of Trinity Chapel, Brackenfield		
DESIGNATION:	Scheduled Monument, LB grade II	LIST ENTRY NUMBER:	1007037
CONDITION:	Extensive significant problems	TREND:	Declining
PRINCIPAL VULNERABILITY:	Scrub/tree growth	NEW ENTRY?:	No
OWNER TYPE:	Private	CONTACT:	Ben Robinson 01480 412107
SITE NAME:	Clay Cross Town Centre, Clay Cross		
DESIGNATION:	Conservation Area, LB grade II	NEW ENTRY?:	No
CONDITION:	Very bad	TREND:	Improving
VULNERABILITY:	High	CONTACT:	Lisa Walton (LPA) 01246 217180
SITE NAME:	Eckington and Renishaw Park, Eckington / Killamars	'n	
DESIGNATION:	Conservation Area, 38 LBs, RPG grade I, part in SM	NEW ENTRY?:	No
CONDITION:	Very bad	TREND:	Improving
VULNERABILITY:	Medium	CONTACT:	Lisa Walton (LPA) 01246 217180
SITE NAME:	Morton		
DESIGNATION:	Conservation Area, 5 LBs	NEW ENTRY?:	Yes
CONDITION:	Poor	TREND:	No significant change
VULNERABILITY:	High	CONTACT:	Lisa Walton (LPA) 01246 217180

PRIORITY CATEGORIES

Immediate risk of further rapid deterioration or loss of fabric; no А

- Immediate risk of further rapid deterioration or loss of fabric; solution agreed but not yet В implemented.
- C Slow decay; no solution agreed.

 D Slow decay; solution agreed but F not yet implemented.
 E Under repair or in fair to good repair, but no user identified; or under threat of vacancy with no obvious new user (applicable only to buildings capable of beneficial use) use).

Repair scheme in progress and (where applicable) end use or user identified; functionally redundant buildings with new use agreed but not yet implemented.

NOTE Last year's priority category is shown in brackets, otherwise 'New entry' is noted.

- CA Conservation Area LB Listed Building LPA Local Planning Authon NP National Park RPG Registered Park and 0 SM Scheduled Monumen UA Unitary Authority WHS World Heritage Site Conservation Area Listed Building Local Planning Authority National Park Registered Park and Garden Scheduled Monument

HERITAGE AT RISK 2013 / EAST MIDLANDS / PEAK DISTRICT (NP) / SOUTH DERBYSHIRE

PEAK DISTRICT (NP)			
SITE NAME:	Alport smelt mill, Harthill, Derbyshire Dales		
DESIGNATION:	Scheduled Monument	LIST ENTRY NUMBER:	1009704
CONDITION:	Extensive significant problems	TREND:	Declining
PRINCIPAL VULNERABILITY:	Scrub/tree growth	NEW ENTRY?:	No
OWNER TYPE:	Private, multiple owners	CONTACT:	Ben Robinson 01480 412107

SOUTH DERBYSHIRE



© English Heritage

© English Heritage

SITE NAME:	Coalbrookdale footbridge, (on former Egginton Estate), Egginton	Footbridge, 1812. Cast-iron curved bridge. Bears inscription 'Coalbrookdale 1812'. Structurally unsound, sections of the ironwork are missing or corroded. The
DESIGNATION:	Listed Building grade II*	upstream flood arches have partially collapsed.
CONDITION:	Very bad	
OCCUPANCY:	N/A	
PRIORITY CATEGORY:	A (A)	
OWNER TYPE:	Private	
LIST ENTRY NUMBER:	1140125	Contact: Ben Robinson 01480 412107

	SITE NAME:	Elvaston Castle, Borrowash Road, Elvaston	Country house, 1633, altered C18 and early C19, has formal gardens to the south, south east, pleasure grounds
	DESIGNATION:	Listed Building grade II*, RPG grade II*	to the north and north east, and a range of courtyards and outbuildings to the west. Gardens were laid out 1830-1851 by William Barron. Permanent repairs to garden structures,
	CONDITION:	Fair	survey report and strategic options report all complete with grant from English Heritage.
	OCCUPANCY:	Part occupied/part in use	with grant nom English Fichtage.
	PRIORITY CATEGORY:	C (C)	
	OWNER TYPE:	Local authority	
	LIST ENTRY NUMBER:	1334604	Contact: Ben Robinson 01480 412107

1	SITE NAME:	Shardlow Hall, London Road, Shardlow and Great Wilne	Built in 1684. Small country house. Early C18 additions wings built late C18. Former offices of Ministry of
S. A. inter	DESIGNATION:	Listed Building grade II*, CA	Agriculture, Fisheries and Food (MAFF). Surrounded by poor quality C20 buildings. Roof in need of repair.
	CONDITION:	Fair	
	OCCUPANCY:	Part occupied/part in use	
	PRIORITY CATEGORY:	C (C)	
and the second	OWNER TYPE:	Private	
© South Derbyshire District Council	LIST ENTRY NUMBER:	1088368	Contact: Ben Robinson 01480 412107



ouncil	LIST ENTRY NUMBER:	1088368	Contact: Ben Robinson 01480 412107	
h	SITE NAME: Four bottle kilns at TG Greens Pottery, John Street, Church Gresley, Swadlincote		Four C19 pottery kilns and surrounding building. Building is vacant and has suffered theft of lead to roof resulting in severe water ingress. Roof trusses are suffering from decay	
	DESIGNATION:	Listed Building grade II*	due to wetness and the truss ends are particularly at risk because of stolen lead. If decay is allowed to continue	
	CONDITION:	Very bad	there is a risk of collapse. New owner.	
Ma 1	OCCUPANCY:	Vacant/not in use		
3.1	PRIORITY CATEGORY:	A (A)		
A AL	OWNER TYPE:	Private		
	LIST ENTRY NUMBER:	1280950	Contact: Ben Robinson 01480 412107	

PRIORITY CATEGORIES

© English Heritage

- Immediate risk of further rapid deterioration or loss of fabric; no А
- Immediate risk of further rapid deterioration or loss of fabric; solution agreed but not yet В implemented.
- C Slow decay; no solution agreed.

 D Slow decay; solution agreed but F not yet implemented.
 E Under repair or in fair to good repair, but no user identified; or under threat of vacancy with no obvious new user (applicable only to buildings capable of beneficial use) use).

Repair scheme in progress and (where applicable) end use or user identified; functionally redundant buildings with new use agreed but not yet implemented.

NOTE Last year's priority category is shown in brackets, otherwise 'New entry' is noted.

- CA Conservation Area LB Listed Building LPA Local Planning Authon NP National Park RPG Registered Park and 0 SM Scheduled Monumen UA Unitary Authority WHS World Heritage Site Conservation Area Listed Building Local Planning Authority National Park Registered Park and Garden Scheduled Monument

Mark Con	SITE NAME:	Swarkestone Bridge, Stanton by Bridge / Swarkestone	River bridge and causeway combine to form the largest surviving stone bridge in England. Spans River Trent.
	DESIGNATION:	Scheduled Monument and Listed Building grade I, part in CA	Medieval. Alterations in C18. Bridge at risk from the volume of traffic. Unacceptable damage to parapets occurring from regular road traffic accidents. Further traffic
- At De	CONDITION:	Fair	calming measures and enforcement of weight restrictions are required. Repair and maintenance programme
	OCCUPANCY:	N/A	underway.
A Stander	PRIORITY CATEGORY:	F (F)	
	OWNER TYPE:	Local authority	
South Derbyshire District Council	LIST ENTRY NUMBER:	1007076 and 1088337	Contact: Ben Robinson 01480 412107
13	SITE NAME:	Remains of Swarkestone Old Hall, Derby Road, Swarkestone	Remains of Swarkestone Old Hall and complex of walls relating to the gardens of the Old Hall, C16. All buildings
R.M	DESIGNATION:	Listed Building grade II*, RPG grade II*, CA	are in a state of decay with dislodged bricks and stone work particularly prevalent to the tops of walls and in openings. Owner working with Natural England through
A THE	CONDITION:	Poor	Environmental Stewardship Scheme to address these
	OCCUPANCY:	N/A	issues. Cows now replaced by sheep thereby reducing attrition to walls.
	PRIORITY CATEGORY:	D (D)	
	OWNER TYPE:	Private	
© English Heritage	LIST ENTRY NUMBER:	1280604	Contact: Ben Robinson 01480 412107
	SITE NAME:	Walton Hall, attached stables and garden wall, Main Street, Walton upon Trent	Small early C18 country house in red brick with stone detailing, a delightful symmetrical box. The house is generally in good condition, some repairs needed to
	DESIGNATION:	Listed Building grade II*, CA	window joinery. The stables have structural cracks to brickwork, are generally in a poor state of repair and I no use. Grade II outbuildings are in a poor condition. property is for sale via Knight Frank (June 2013) and d
	CONDITION:	Fair	
	OCCUPANCY:	Part occupied/part in use	can be viewed online.
and the states	PRIORITY CATEGORY:	C (C)	
	OWNER TYPE:	Private	
nglish Heritage	LIST ENTRY NUMBER:	1159300	Contact: Ben Robinson 01480 412107
ARAR	SITE NAME:	Weston Hall, Main Street, Weston upon Trent	Ambitious country house c1625-30, only partly built. Upper floors vacant, and in need of repair, with decay in
	DESIGNATION:	Listed Building grade II*	floor structures. Permission for various works to upgrade the kitchen and bar facilities was granted in 2011. Whilst
	CONDITION:	Fair	the business on the lower floors is doing well the upper
	OCCUPANCY:	Part occupied/part in use	floors remain unused.
	PRIORITY CATEGORY:	C (C)	
	OWNER TYPE:	Private	
South Derbyshire District Council	LIST ENTRY NUMBER:	1088352	Contact: Ben Robinson 01480 412107



	SITE NAME:	Church of St George and St Mary, Church Street, Church Gresley	Largely C14 church, incorporating part of a C12 monastic church. The tower is C15 and the rest is C18 and C19. The church lies to the north of a former colliery site and
	DESIGNATION:	Listed Place of Worship grade II*	there is a history of structural movement, including to the stair turret. A Repair Grant for Places of Worship was
	CONDITION:	Poor	awarded in December 2010 for monitoring, tree management, drainage and tower turret repairs.
	PRIORITY CATEGORY:	B (B)	Monitoring suggests movement is not ongoing. Tree
	OWNER TYPE:	Religious organisation	management and localised drainage repairs have been undertaken and turret repairs are anticipated to commence
Ø.,	LIST ENTRY NUMBER:	1204963	in autumn 2013.
			Contact: Ben Robinson 01480 412107

© English Heritage

PRIORITY CATEGORIES

- Immediate risk of further rapid deterioration or loss of fabric; no А
- B Immediate risk of further rapid deterioration or loss of fabric; solution agreed.
 C Slow decay; no solution agreed.

- D Slow decay; solution agreed but F not yet implemented.
 E Under repair or in fair to good repair, but no user identified; or under threat of vacancy with no obvious new user (applicable only to buildings capable of beneficial use) use).

Repair scheme in progress and (where applicable) end use or user identified; functionally redundant buildings with new use agreed but not yet implemented.

NOTE Last year's priority category is shown in brackets, otherwise 'New entry' is noted.

- CA Conservation Area LB Listed Building LPA Local Planning Authon NP National Park RPG Registered Park and 0 SM Scheduled Monumen UA Unitary Authority WHS World Heritage Site
 - Conservation Area Listed Building Local Planning Authority National Park Registered Park and Garden Scheduled Monument

HERITAGE AT RISK 2013 / EAST MIDLANDS / SOUTH DERBYSHIRE

	SITE NAME:	Church of St Wystan, Willington Road, Repton	Large parish church with surviving elements from the C9 and C10. Much of the structure is of C13 origin, modified
	DESIGNATION:	Listed Place of Worship grade I, CA	in C14 and C15 including the tower and spire. The church is predominantly of square coursed walling/ashlar throughout. Spire and tower masonry requires some re-
	CONDITION:	Poor	pointing, localised repair and renewal. A Repair Grant 1 Places of Worship was offered in December 2011. Rep
CATHER.	PRIORITY CATEGORY:	F (B)	are underway and progressing well; work is due to
	OWNER TYPE:	Religious organisation	complete in summer 2013.
	LIST ENTRY NUMBER:	1334560	Contact: Ben Robinson 01480 412107
tage			

© English Herita

Street, Swadlincote DESIGNATION: Listed Place of Worship grade II, CA CONDITION: PRIORITY CATEGORY: C (C)				
DESIGNATION: Listed Place of Worship grade II, CA some gulleys are blocked or support vegetation growth. CONDITION: Poor all slopes. Internally, many boards have a white bloom which could suggest they are damp. A Quinquennial Inspection has recently been undertaken (March 2011).		SITE NAME:		A cruciform plan church with polygonal east end, 1846, by HI Stevens. The masonry is generally sound but some
CONDITION: Poor all slopes. Internally, many boards have a white bloom which could suggest they are damp. A Quinquennial Inspection has recently been undertaken (March 2011).		DESIGNATION:		some gulleys are blocked or support vegetation growth.
PRIORITY CATEGORY: C (C) Inspection has recently been undertaken (March 2011).		CONDITION:	Poor	all slopes. Internally, many boards have a white bloom which could suggest they are damp. A Quinquennial Inspection has recently been undertaken (March 2011)
Emergency repairs have been carried out		PRIORITY CATEGORY:	C (C)	
OWNER TYPE: Religious organisation		OWNER TYPE:	Religious organisation	Emergency repairs have been carried out.
LIST ENTRY NUMBER: 1334524 Contact: Ben Robinson 01480 412107		LIST ENTRY NUMBER:	1334524	Contact: Ben Robinson 01480 412107

© English Heritage

SITE NAME:	Swarkestone Lows round barrow cemetery and part of an aggregate field system 300m north west of The Lowes Farm, Swarkestone			
DESIGNATION:	Scheduled Monument	LIST ENTRY NUMBER:	1019060	
CONDITION:	Extensive significant problems	TREND:	Declining	
PRINCIPAL VULNERABILITY:	Arable ploughing	NEW ENTRY?:	No	
OWNER TYPE:	Private CONTACT: Ben Robinson 01480 412107			
SITE NAME:	Twyford henge and Round Hill bowl barrow, Twyford and Stenson			
DESIGNATION:	Scheduled Monument	LIST ENTRY NUMBER:	1011436	
DESIGNATION: CONDITION:	Scheduled Monument Extensive significant problems	LIST ENTRY NUMBER: TREND:	1011436 Declining	



© English Heritage

	Twyford henge a	nd Round Hill bowl barrow, Twyfo	ord and Stenson	
	Scheduled Monur	nent	LIST ENTRY NUMBER:	1011436
	Extensive significa	nt problems	TREND:	Declining
Y:	Animal burrowing - moderate		NEW ENTRY?:	No
	Private		CONTACT:	Ben Robinson 01480 412107
	SITE NAME:	Elvaston Castle, Elvaston	A unique Victorian fantasy, the great work of designer William Barron, which showcased the use of native and exotic evergreen trees as a winter garden. Later one of country's earliest country parks. High use and lack of investment over many years has seen major decline in t condition of infrastructure, built and planted features. Uncertain future. English Heritage has grant-aided repail listed structures within the garden, and reports and appraisals to help inform future direction of site.	
	DESIGNATION:	Registered Park and Garden grade II*, 19 LBs		
	CONDITION:	Generally unsatisfactory with major localised problems		
	VULNERABILITY:	High		
	TREND:	Declining		
T SA A	NEW ENTRY?:	No		
	OWNER TYPE:	Mixed, multiple owners		
	LIST ENTRY NUMBER:	R: 1000404 Contact: Be		pinson 01480 412107

PRIORITY CATEGORIES

- Immediate risk of further rapid deterioration or loss of fabric; no А
- Immediate risk of further rapid deterioration or loss of fabric; solution agreed but not yet В implemented.
- C Slow decay; no solution agreed.

 D Slow decay; solution agreed but F not yet implemented.
 E Under repair or in fair to good repair, but no user identified; or under threat of vacancy with no obvious new user (applicable only to buildings capable of beneficial use) use).

Repair scheme in progress and (where applicable) end use or user identified; functionally redundant buildings with new use agreed but not yet implemented.

NOTE Last year's priority category is shown in brackets, otherwise 'New entry' is noted.

- CA LB LPA NP RPG SM
- Conservation Area Listed Building Local Planning Authority National Park Registered Park and Garden Scheduled Monument
- UA Unitary Authority WHS World Heritage Site

LEICESTER, CITY OF (UA) SITE NAME: Abbey ruins, Abbey Park Scheduled Monument and Listed DESIGNATION: Buildings - 3 grade I, part in RPG grade II CONDITION: Fair OCCUPANCY: N/A PRIORITY CATEGORY E (E)

© English Heritage

© English Heritage



	PRIORITY CATEGORY:	F (F)	
	OWNER TYPE:	Local authority	
	LIST ENTRY NUMBER:	1012149 and 1074051; 1074052; 1361406	Contact: Ben Robinson 01480 412107
û	SITE NAME:	County Court including remains of Leicester Castle - John O'Gaunts cellar, Castle Yard	Building on site of Castle built by Robert Le Bossu circa 1168. The present brick facade dates to c1695. Converted to courts in 1856, now redundant. Slighted in the Civil
	DESIGNATION:	Listed Building grade I and Scheduled Monument	War. The John O'Gaunt cellar is in urgent need of repair. Ingress of water placing the fabric at risk. A conservation plan for the whole Court is being prepared.
	CONDITION:	Fair	
	OCCUPANCY:	Vacant/not in use	
	PRIORITY CATEGORY:	C (C)	
	OWNER TYPE:	Local authority	
	LIST ENTRY NUMBER:	1200622 and 1012147	Contact: Ben Robinson 01480 412107

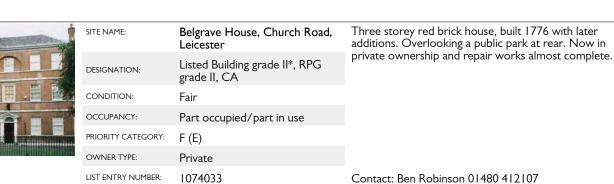
Foundations of former Augustinian monastery founded in 1143. Ruins located in Abbey grounds, added to northern end of the C19 public park in 1930s. Precinct walls in

management and maintenance is required. Includes grade II remains of Cavendish House - at risk. Work continues.

generally fair condition although further vegetation



© English Heritage



D

Е

© Leicester City Council

~	SITE NAME:	HSBC Bank, 31, Granby Street, Leicester	Former HSBC bank, 1872-74 by Joseph Goddard in the French Gothic Revival style. Large banking hall with
11111	DESIGNATION:	Listed Building grade II*, CA	elaborate timber roof and fine stained glass. Currently vacant with some repairs required to the roof and upper
-10	CONDITION:	Fair	floors.
	OCCUPANCY:	Vacant/not in use	
	PRIORITY CATEGORY:	E (E)	
	OWNER TYPE:	Commercial company	
	LIST ENTRY NUMBER:	1074047	Contact: Ben Robinson 01480 412107

PRIORITY CATEGORIES

- Immediate risk of further rapid deterioration or loss of fabric; no А
- solution agreed. Immediate risk of further rapid deterioration or loss of fabric; В solution agreed but not yet implemented.
- С Slow decay; no solution agreed.
- Slow decay; solution agreed but F not yet implemented.

Under repair or in fair to good repair, but no user identified; or under threat of vacancy with no obvious new user (applicable only to buildings capable of beneficial use)

Repair scheme in progress and (where applicable) end use or user identified; functionally redundant buildings with new use agreed but not yet implemented.

NOTE Last year's priority category is shown in brackets, otherwise 'New entry' is noted.

ABBREVIATIONS

ŬA

- CA
- LB I PA
- Conservation Area Listed Building Local Planning Authority National Park NP
- RPG
- Registered Park and Garden Scheduled Monument SM

Unitary Authority World Heritage Site WHS

HERITAGE AT RISK 2013 / EAST MIDLANDS / LEICESTER, CITY OF (UA)

	SITE NAME:	Former Bank, 2, St Martins, Leicester	Former bank 1900-1902. Later additions in monumental ashlar stone and fine internal fittings to commercial banking
	DESIGNATION:	Listed Building grade II*, CA	hall design. Currently empty. New uses agreed and consents in place, repair works completed.
	CONDITION:	Fair	
	OCCUPANCY:	Vacant/not in use	
	PRIORITY CATEGORY:	F (E)	
	OWNER TYPE:	Commercial company	
ester City Council	LIST ENTRY NUMBER:	1074810	Contact: Ben Robinson 01480 412107
And the second se			

-	SITE NAME:	St Saviour's Church, St Saviour's Road, Leicester	Former church built 1875-7 by Sir GG Scott. Brick in the Early English style with a broach spire, gable and rose
	DESIGNATION:	Listed Building grade II*	window which dominates the locality. No longer in ecclesiastical use and vacant. There are some structural
	CONDITION:	Poor	issues. Proposals for new use and alterations are being discussed.
A DECOMPTION OF THE	OCCUPANCY:	Vacant/not in use	
	PRIORITY CATEGORY:	C (C)	
	OWNER TYPE:	Religious organisation	
© English Heritage	LIST ENTRY NUMBER:	1074774	Contact: Ben Robinson 01480 412107

Magazine Gateway Regimental

Scheduled Monument and Listed

Buildings - 3 grade I; I grade II,

Museum, The Newarke,

Leicester

13 LBs

Vacant/not in use

Local authority

Fair

E (E)

OWNER TYPE:



© Eng	glish	Heritag	e
-------	-------	---------	---

© Leice



1012147 and 1200622; Contact: Ben Robinson 01480 412107 LIST ENTRY NUMBER: 1184902; 1074069; 1200655 SITE NAME: Founded c1107 as a collegiate chapel attached to Leicester Church of St Mary De Castro, Castle. Fabric dates from early CI3 and CI4, with later CI5 and CI8 alterations, plus 1853-4 restoration by Sir Castle Yard, Leicéster Listed Place of Worship grade I, George Gilbert Scott. Spire masonry is thin walled, poorly DESIGNATION: SM bonded and the lower sandstone section has inherently poor weathering properties which are not helped by its CONDITION: Very bad limestone top. There is ongoing movement and concerns over structural integrity. Two Repair Grants for Places of PRIORITY CATEGORY: A (B) Worship have been awarded since December 2011 for OWNER TYPE: Religious organisation emergency stabilisation work and repairs. Repairs are LIST ENTRY NUMBER: anticipated to commence in 2013. 1074070

© English Heritage



			Contact: Ben Robinson 01480 412107
1	SITE NAME:	Leicester Hebrew Congregation, Highfield Street, Leicester	Synagogue and schoolrooms by A Wakerley, 1897-8 and 1901. Fire escape added in late C20. In general fair order and well maintained. There is movement at the fire escape
SWA.	DESIGNATION:	Listed Place of Worship grade II	abutment, and above the gallery door. The tower dome is suffering from water ingress. Subsoil is clay and there is a
	CONDITION: Poor PRIORITY CATEGORY: D (D)	Poor	large tree in close proximity. A Repair Grant for Places of Worship was awarded in March 2012 for investigations and
		D (D)	urgent repairs. Work has been tendered and is due to start
e e	OWNER TYPE: Religious organisation in summer 2013.		in summer 2013.
	LIST ENTRY NUMBER:	1389696	Contact: Ben Robinson 01480 412107

© English Heritage

PRIORITY CATEGORIES

- Immediate risk of further rapid deterioration or loss of fabric; no А
- solution agreed. Immediate risk of further rapid В deterioration or loss of fabric; solution agreed but not yet implemented.
- C Slow decay; no solution agreed.
- Slow decay; solution agreed but F not yet implemented.

D

Е

Under repair or in fair to good repair, but no user identified; or under threat of vacancy with no obvious new user (applicable only to buildings capable of beneficial use)

Repair scheme in progress and (where applicable) end use or user identified; functionally redundant buildings with new use agreed but not yet implemented.

NOTE Last year's priority category is shown in brackets, otherwise 'New entry' is noted.

The Eastern Gate of The Newarke, a fortified religious

but vacant since 1999. The City Council has drafted a conservation statement and options appraisal to guide its

re-use. Some repairs undertaken in 2011.

college, built circa 1410. Last used as a regimental museum

- Conservation Area Listed Building CA
- LB I PA
- Local Planning Authority National Park NP
- Registered Park and Garden Scheduled Monument RPG
- SM ŬA
- Unitary Authority World Heritage Site WHS

HERITAGE AT RISK 2013 / EAST MIDLANDS / LEICESTER, CITY OF (UA) / BLABY

	SITE NAME:	Serbian Orthodox Church of St George, Rutland Street, Leicester	Built in 1823-7 by William Parsons and chancel added by Sir Arthur Blomfield in 1879. Now in use as a Serbian Orthodox place of worship in the centre of Leicester.
EA	DESIGNATION:	Listed Place of Worship grade II, CA	Ashlar stonework. Extensive re-slating and works to rainwater goods and drainage is required. Fungus growth noted internally, extensive decay of plaster ceilings and wall
1244 La Contra Vin	CONDITION:	Very bad	finishes. An initial body of repair work to roofs and roof timbers should be completed later in 2013, funded in part
	PRIORITY CATEGORY:	B (B)	via a Repair Grant for Places of Worship. A further grant
	OWNER TYPE:	Religious organisation	under this scheme was offered in March 2013 for additional urgent repair work.
© English Heritage	LIST ENTRY NUMBER:	1299776	Contact: Ben Robinson 01480 412107

SITE NAME:	All Saints, Leicester		
DESIGNATION:	Conservation Area	NEW ENTRY ?:	No
CONDITION:	Very bad	TREND:	Deteriorating significantly
VULNERABILITY:	Medium	CONTACT:	Jenny Timothy (LPA) 0116 252 7296
SITE NAME:			
SITE INAME:	Cathedral Guildhall, Leicester		
DESIGNATION:	Conservation Area, LB grade II*	NEW ENTRY?:	No
CONDITION:	Very bad	TREND:	Improving significantly
VULNERABILITY:	Medium	CONTACT:	Jenny Timothy (LPA) 0116 252 7296
SITE NAME:	Characteriza Latination		
SHE MAIME:	Churchgate, Leicester		
DESIGNATION:			
DESIGNATION:	Conservation Area	NEW ENTRY ?:	No
CONDITION:	Conservation Area Very bad	NEW ENTRY?: TREND:	No Deteriorating
CONDITION:	Very bad	TREND:	Deteriorating
CONDITION:	Very bad	TREND:	Deteriorating
CONDITION: VULNERABILITY:	Very bad Low	TREND:	Deteriorating
CONDITION: VULNERABILITY: SITE NAME:	Very bad Low Market Place, Leicester	TREND: CONTACT:	Deteriorating Jenny Timothy (LPA) 0116 252 7296
CONDITION: VULNERABILITY: SITE NAME: DESIGNATION:	Very bad Low Market Place, Leicester Conservation Area	TREND: CONTACT: NEW ENTRY?:	Deteriorating Jenny Timothy (LPA) 0116 252 7296 No

LEICESTERSHIRE

BLABY

	SITE NAME:	St Peters Church, Church Lane, Whetstone	Church, with C13 and C14 fabric and alterations in the C15. Restored in 1856 and further work carried out in
	DESIGNATION:	Listed Place of Worship grade I	1895-7 following the collapse of the spire. The slated roofs and rainwater goods are generally in a poor condition. A
	CONDITION:	Poor	Repair Grant for Places of Worship was offered in December 2012, and it is anticipated that repair work will
	PRIORITY CATEGORY:	C (New entry)	commence in 2014 following a period of development and
	OWNER TYPE:	Religious organisation	investigations.
	LIST ENTRY NUMBER:	1245457	Contact: Ben Robinson 01480 412107

© English Heritage

SITE NAME:	Bowl barrow at Wigston Parva, Wigston Parva		
DESIGNATION:	Scheduled Monument	LIST ENTRY NUMBER:	1010197
CONDITION:	Extensive significant problems	TREND:	Declining
PRINCIPAL VULNERABILITY:	Arable ploughing	NEW ENTRY ?:	No
OWNER TYPE:	Private	CONTACT:	Ben Robinson 01480 412107

PRIORITY CATEGORIES

Immediate risk of further rapid deterioration or loss of fabric; no А

- Immediate risk of further rapid deterioration or loss of fabric; solution agreed but not yet В implemented.
- C Slow decay; no solution agreed.

 D Slow decay; solution agreed but F not yet implemented.
 E Under repair or in fair to good repair, but no user identified; or under threat of vacancy with no obvious new user (applicable only to buildings capable of beneficial use) use).

Repair scheme in progress and (where applicable) end use or user identified; functionally redundant buildings with new use agreed but not yet implemented.

NOTE Last year's priority category is shown in brackets, otherwise 'New entry' is noted.

- CA Conservation Area LB Listed Building LPA Local Planning Authon NP National Park RPG Registered Park and 0 SM Scheduled Monumen UA Unitary Authority WHS World Heritage Site

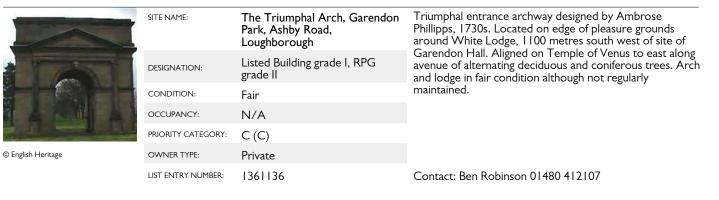
 - Conservation Area Listed Building Local Planning Authority National Park Registered Park and Garden Scheduled Monument

HERITAGE AT RISK 2013 / EAST MIDLANDS / BLABY / CHARNWOOD

SITE NAME:	Crop mark of a bowl barrow at Wigston Parva, Wigston Parva			
DESIGNATION:	Scheduled Monument LIST ENTRY NUMBER: 1010200			
CONDITION:	Extensive significant problems	TREND:	Declining	
PRINCIPAL VULNERABILITY:	Arable ploughing	NEW ENTRY?:	No	
OWNER TYPE:	Private	CONTACT:	Ben Robinson 01480 412107	

CHARNWOOD

	SITE NAME:	The Temple of Venus, Garendon Park, Ashby Road, Loughborough	Temple designed by Ambrose Phillipps, 1730s. Located in open parkland, one kilometre SSW of site of Garendon Hall. Aligned on triumphal arch to west along avenue of
	DESIGNATION:	Listed Building grade II*, RPG grade II	alternating deciduous and coniferous trees. Temple not used, but in fair condition although not regularly maintained.
	CONDITION: OCCUPANCY:	Fair	
		Vacant/not in use	
The station of the state	PRIORITY CATEGORY:	C (C)	
© English Heritage	OWNER TYPE:	Private	
	LIST ENTRY NUMBER:	1116109	Contact: Ben Robinson 01480 412107



OR & C	SITE NAME:	Taylor's Bell Foundry (on east side of Cobden Street), Freehold Street, Loughborough	Bell foundry, 1859, with later C19 and early C20 additions and alterations. The only operational purpose-built bell foundry in England and the buildings have been in
JOW TATUDERS BELLFOUNDERS	DESIGNATION:	Listed Building grade II*	continuous use for the built purpose. Roof coverings in poor condition and there is evidence of water ingress.
	CONDITION:	Poor	Taylors have plans to encourage community engagement and increase public access. English Heritage grant offered in
	OCCUPANCY:	Occupied/in use 2012 fo	2012 for project development works.
	PRIORITY CATEGORY:	C (C)	
	OWNER TYPE:	Commercial company	
© English Heritage	LIST ENTRY NUMBER:	1236293	Contact: Ben Robinson 01480 412107

	SITE NAME:	Taylor's Bell Foundry (on west side of Cobden Street), Freehold Street, Loughborough	Bell foundry, 1859, with later C19 and early C20 additions and alterations. The only operational purpose-built bell foundry in England and the buildings have been in continuous use for the built purpose. Roof coverings in poor condition and there is evidence of water ingress. Taylors have plans to encourage community engagement and increase public access. English Heritage grant offered ir	
	DESIGNATION:	Listed Building grade II*		
	CONDITION:	Poor		
	OCCUPANCY:	Occupied/in use	2012 for project development works.	
	PRIORITY CATEGORY:	C (C)		
	OWNER TYPE:	Commercial company		
	LIST ENTRY NUMBER:	1264685	Contact: Ben Robinson 01480 412107	

PRIORITY CATEGORIES

© English Heritage

- Immediate risk of further rapid deterioration or loss of fabric; no А
- solution agreed. Immediate risk of further rapid deterioration or loss of fabric; В solution agreed but not yet implemented.
- C Slow decay; no solution agreed.
- Slow decay; solution agreed but F not yet implemented.

D

Е

use).

Under repair or in fair to good repair, but no user identified; or under threat of vacancy with no obvious new user (applicable only to buildings capable of beneficial

Repair scheme in progress and (where applicable) end use or user identified; functionally redundant buildings with new use agreed but not yet implemented.

NOTE Last year's priority category is shown in brackets, otherwise 'New entry' is noted.

- CA
- LB LPA
- Conservation Area Listed Building Local Planning Authority National Park NP RPG
 - Registered Park and Garden Scheduled Monument
- SM
- UA Unitary Authority WHS World Heritage Site

HERITAGE AT RISK 2013 / EAST MIDLANDS / CHARNWOOD



	SITE NAME:	Ulverscroft Priory ruins, Priory Lane, Ulverscroft	Remains of Augustinian monastery, C13. Part of the outbuilding restored as two cottages. Parlour/Prior's
	DESIGNATION:	Scheduled Monument and Listed Building grade I	lodgings propped with temporary roof. Schedule of repairs have been prepared. Discussions in progress concerning long term sustainable use.
	CONDITION:	Very bad	
	OCCUPANCY:	N/A	
AL.	PRIORITY CATEGORY:	D (E)	
	OWNER TYPE:	Private	
	LIST ENTRY NUMBER:	1008554 and 1295073	Contact: Ben Robinson 01480 412107

© English Heritage



SITE NAME:	Church of All Saints, Church Street, Seagrave	A church rebuilt CI	
DESIGNATION:	Listed Place of Worship grade II*, CA	several sta coursed m parapets.	
CONDITION:	Poor	structure i covering to	
PRIORITY CATEGORY:	B (B)	previous e	
OWNER TYPE:	Religious organisation	Rainwater Grant for	
LIST ENTRY NUMBER:	1230528	repairs ex	

of CI3 and CI5 date, restored and chancel 9. The tower appears to have been raised in ages with differing characteristics of ashlar/square nasonry and later rebuilt ashlar crenulated There is evidence of movement in the church necessitating ground investigations. The roof to the north aisle is in very poor condition with extensive patch repairs failing to cure the leaks. goods require overhaul and repair. A Repair Places of Worship offered in December 2011, pected to be completed in 2013.

Contact: Ben Robinson 01480 412107

SITE NAME:	Roman villa north	n of Hamilton Grounds Farm, Bark	by Thorpe	
DESIGNATION:	Scheduled Monument		LIST ENTRY NUMBER:	1005073
CONDITION:	Extensive significant problems		TREND:	Declining
PRINCIPAL VULNERABILITY:	Arable ploughing		NEW ENTRY ?:	No
OWNER TYPE:	Private		CONTACT:	Ben Robinson 01480 412107
Allen	SITE NAME:	Garendon Park, Shepshed	A remnant Arcadian landscape c1730, complete with triumphal arch and temple (both buildings at risk), designed by Ambrose Phillipps, a member of the Society of Dilettanti. Now seriously degraded and setting under threat from major local planning proposal, urban expansion and associated infrastructure. English Heritage engaged in ongoing discussion to find sustainable future for site.	
	DESIGNATION:	Registered Park and Garden grade II, 12 LBs, SM		
2 - A-	CONDITION:	Generally satisfactory but with significant localised problems		
	VULNERABILITY:	High		
	TREND:	Declining		
	NEW ENTRY?:	No		
© English Heritage	OWNER TYPE:	Private		
	LIST ENTRY NUMBER:	1000379	Contact: Ben Ro	binson 01480 412107

SITE NAME:	Shelthorpe		
DESIGNATION:	Conservation Area	NEW ENTRY ?:	No
CONDITION:	Poor	TREND:	Deteriorating
VULNERABILITY:	Low	CONTACT:	Mark Fennell (LPA) 01509 634748
SITE NAME:	Shepshed		
SITE NAME: DESIGNATION:	Shepshed Conservation Area, 12 LBs	NEW ENTRY?:	No
	· · · · · · · · · · · · · · · · · · ·	NEW ENTRY?: TREND:	No Deteriorating
DESIGNATION:	Conservation Area, 12 LBs		

PRIORITY CATEGORIES

Immediate risk of further rapid deterioration or loss of fabric; no А

- solution agreed. Immediate risk of further rapid deterioration or loss of fabric; В solution agreed but not yet implemented.
- C Slow decay; no solution agreed.

Slow decay; solution agreed but F not yet implemented.

D

Е

Under repair or in fair to good repair, but no user identified; or under threat of vacancy with no obvious new user (applicable only to buildings capable of beneficial use).

Repair scheme in progress and (where applicable) end use or user identified; functionally redundant buildings with new use agreed but not yet implemented.

NOTE Last year's priority category is shown in brackets, otherwise 'New entry' is noted.

- CA
- LB LPA
- Conservation Area Listed Building Local Planning Authority National Park NP RPG
 - Registered Park and Garden Scheduled Monument
- SM
- UA Unitary Authority WHS World Heritage Site

HARBOROUGH

- describer	SITE NAME:	Scraptoft Hall, Scraptoft	Country house rebuilt 1723 with outbuildings and stables.
DE E E E	DESIGNATION:	Listed Building grade II*, CA	Wrought iron screen gates also listed grade II* with attached wall. Following a Public Inquiry in 2010 consent
	CONDITION:	Very bad	granted for use of building as extra care facility, including building in the curtilage. Some site security improvement
	OCCUPANCY:	Vacant/not in use	works carried out but the building's future remains in doubt
	PRIORITY CATEGORY:	C (C)	and it remains in a seriously dilapidated condition.
	OWNER TYPE:	Commercial company	
	LIST ENTRY NUMBER:	1061724	Contact: Ben Robinson 01480 412107

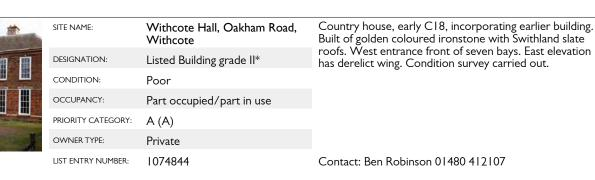
© English Heritage

© English Heritage

SITE NAME:	Walls, gate piers and gates, Church Hill, Scraptoft	Wrought iron screen gates with attached wall also listed grade II* belonging to country house rebuilt 1723 with
DESIGNATION:	Listed Building grade II*, CA	outbuildings and stables. Following a Public Inquiry in 2010 consent granted for use of building as extra care facility,
CONDITION:	Poor	including building in the curtilage. Some site security improvement works carried out but the building's future
OCCUPANCY:	Vacant/not in use	remains in doubt and it remains in a seriously dilapidated and perilous condition.
PRIORITY CATEGORY:	C (New entry)	
OWNER TYPE:	Commercial company	
LIST ENTRY NUMBER:	1061725	Contact: Ben Robinson 01480 412107
	DESIGNATION: CONDITION: OCCUPANCY: PRIORITY CATEGORY: OWNER TYPE:	DESIGNATION:Listed Building grade II*, CACONDITION:PoorOCCUPANCY:Vacant/not in usePRIORITY CATEGORY:C (New entry)OWNER TYPE:Commercial company

ALC: N

© English Heritage Archive



	SITE NAME:	Church of St Andrew, Main Street, Burton Overy	Rural parish church, comprising chancel with north chancel chapel, nave with north aisle, south porch and three-stage
n Å	DESIGNATION:	Listed Place of Worship grade II*, CA	west tower. C13, with contributions from C14, C15 and C17. Restored 1864-8. The chancel-chapel valley gutter has failed leading to water ingress. Roof timbers in close
	CONDITION:	Very bad	proximity have suffered significant deathwatch beetle attack. A Repair Grant for Places of Worship was offered
	PRIORITY CATEGORY:	D (New entry)	in December 2012 and it is anticipated that repairs will
	OWNER TYPE:	Religious organisation	commence in 2014.
	LIST ENTRY NUMBER:	1061587	Contact: Ben Robinson 01480 412107

© English Heritage



	SITE NAME:	Church of St Peter, Loddington Road, Tilton on the Hill, Tilton	A grand parish church in a prominent position in the village. The earliest fabric dates from the late C12 and the spire
	DESIGNATION:	Listed Place of Worship grade I, CA	and south aisle are mid to late C14. Restored in 1854 by RC Hussey. Urgent masonry repairs, including structural repairs, are required to the spire (limestone) and tower
	CONDITION:	Poor	(ironstone). A Repair Grant for Places of Worship was awarded in December 2011. A repair scheme is currently
	PRIORITY CATEGORY:	B (B)	being tendered and work is anticipated to commence in
	OWNER TYPE:	Religious organisation	summer 2013.
Contraction of the	LIST ENTRY NUMBER:	1074839	Contact: Ben Robinson 01480 412107

© English Heritage

PRIORITY CATEGORIES

- Immediate risk of further rapid deterioration or loss of fabric; no А
- solution agreed. Immediate risk of further rapid deterioration or loss of fabric; В solution agreed but not yet implemented.
- C Slow decay; no solution agreed.
- Slow decay; solution agreed but F not yet implemented.

D

Е

Under repair or in fair to good repair, but no user identified; or under threat of vacancy with no obvious new user (applicable only to buildings capable of beneficial use).

Repair scheme in progress and (where applicable) end use or user identified; functionally redundant buildings with new use agreed but not yet implemented.

NOTE Last year's priority category is shown in brackets, otherwise 'New entry' is noted.

ABBREVIATIONS

- CA
- LB LPA
- Conservation Area Listed Building Local Planning Authority National Park NP RPG
- Registered Park and Garden Scheduled Monument
- SM

UA Unitary Authority WHS World Heritage Site

HERITAGE AT RISK 2013 / EAST MIDLANDS / HARBOROUGH / HINCKLEY AND BOSWORTH

SITE NAME:	Moated site at Ingarsby, Hungarton		
DESIGNATION:	Scheduled Monument	LIST ENTRY NUMBER:	1010839
CONDITION:	Extensive significant problems	TREND:	Declining
PRINCIPAL VULNERABILITY:	Vehicle damage/erosion - extensive	NEW ENTRY?:	No
OWNER TYPE:	Utility	CONTACT:	Ben Robinson 01480 412107

HINCKLEY AND BOSWORTH

the star	SITE NAME:	Stables and kennels to Bradgate House, Bradgate Hill, Groby	Complex of brick stables and kennels built 1856 to accommodate the 7th Earl of Stamford's 47 horses.
	DESIGNATION:	Listed Building grade II*	Vaguely Jacobean style. Largely ruinous before 1988. Now derelict and in very bad condition. Future uses constrained
	CONDITION:	Very bad	by location near to mineral workings. Consolidation works completed but some areas have deteriorated further.
	OCCUPANCY:	Vacant/not in use	Structural failure is visible at the junction of main tower a
	PRIORITY CATEGORY:	B (B)	courtyard ranges.
	OWNER TYPE:	Commercial company	
© Hinckley and Bosworth Borough	LIST ENTRY NUMBER:	1361383	Contact: Ben Robinson 01480 412107



	SITE NAME:	Church of All Saints, Church Lane, Cadeby	A small rural parish church with fabric dating to C13 and C15. Extensive restoration by H Goddard in 1867. All
R.	DESIGNATION:	Listed Place of Worship grade II*, CA	roofs are tiled and in a poor condition, particularly at eaves and abutments. Rainwater goods are in poor condition and rainwater disposal in general is poor, with undersized
	CONDITION:	Poor	gutters. The external render of the chancel has failed locally. A Repair Grant for Places of Worship has been offered in March 2013 and development work is under
	PRIORITY CATEGORY:	A (New entry)	
	OWNER TYPE:	Religious organisation	
100	LIST ENTRY NUMBER:	1074283	Contact: Ben Robinson 01480 412107

© English Heritage

Council

	SITE NAME:	Church of St Martin, Church Lane, Stapleton	Church, early C14 origin, with early C19 box pews, gallery and early C20 spire. The church is well cared for but the
	DESIGNATION:	Listed Place of Worship grade II*	spire requires partial re-building. The upper section has suffered movement; there is some external cracking and
	CONDITION:	Very bad	displaced masonry, caused by a corroded metal cross tree A number of spire blocks have perished and require replacement. A Repair Grant for Places of Worship was
	PRIORITY CATEGORY:	B (B)	
N 18-14	OWNER TYPE:	Religious organisation	awarded in December 2011 for spire repairs but, due to a shortfall in funding, the PCC are exploring other funding
and the second s	LIST ENTRY NUMBER:	1074234	sources and their options.
			Contact: Ben Robinson 01480 412107

© English Heritage

SITE NAME:	Hinckley Town Centre		
DESIGNATION:	Conservation Area, 23 LBs, SM	NEW ENTRY?:	Yes
CONDITION:	Very bad	TREND:	Deteriorating
VULNERABILITY:	Low	CONTACT:	Barry Whirrity (LPA) 01455 238141
SITE NAME:	Hollycroft, Hinckley		
DESIGNATION:	Conservation Area	NEW ENTRY?:	No
CONDITION:	Very bad	TREND:	Deteriorating
VULNERABILITY:	Low	CONTACT:	Barry Whirrity (LPA) 01455 238141
SITE NAME:	Ratby		
DESIGNATION:	Conservation Area, 3 LBs	NEW ENTRY?:	No
CONDITION:	Poor	TREND:	Deteriorating
VULNERABILITY:	Low	CONTACT:	Barry Whirrity (LPA) 01455 238141

PRIORITY CATEGORIES

Immediate risk of further rapid deterioration or loss of fabric; no А

solution agreed. Immediate risk of further rapid deterioration or loss of fabric; solution agreed but not yet В implemented.

C Slow decay; no solution agreed.

 D Slow decay; solution agreed but F not yet implemented.
 E Under repair or in fair to good repair, but no user identified; or under threat of vacancy with no obvious new user (applicable only to buildings capable of beneficial use) use).

Repair scheme in progress and (where applicable) end use or user identified; functionally redundant buildings with new use agreed but not yet implemented.

NOTE Last year's priority category is shown in brackets, otherwise 'New entry' is noted.

ABBREVIATIONS

CA LB LPA NP RPG SM

Conservation Area Listed Building Local Planning Authority National Park Registered Park and Garden Scheduled Monument

UA Unitary Authority WHS World Heritage Site

HERITAGE AT RISK 2013 / EAST MIDLANDS / MELTON

MELTON



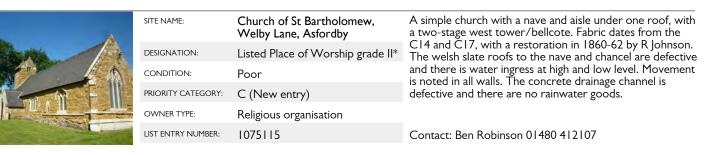
SITE NAME:	Squires Monument north west of Church of St James, Melton Road, Burton Lazars, Burton and Dalby	Chest tomb, 1781, within the churchyard of St James. There is some lamination and deterioration of the stonework and the supporting stepped base is showing signs of slipping and is open jointed. An English Heritage
DESIGNATION:	Listed Building grade II*	grant has been offered for restoration and urgent repair.
CONDITION:	Fair	
OCCUPANCY:	N/A	
PRIORITY CATEGORY:	C (C)	
OWNER TYPE:	Unknown	
LIST ENTRY NUMBER:	1307784	Contact: Ben Robinson 01480 412107

© English Heritage



SITE NAME:	Church of All Saints, Church Lane, Asfordby	A large rural parish church with fabric dating from the C14 with C15 and C19 work. Restored by GG Scott in 1866-67
DESIGNATION:	Listed Place of Worship grade I, CA	(chancel) and again in 1868-9 (main body of the church). The roof coverings require renewal and repair. Water ingress has been a long-term problem as evidenced by
CONDITION:	Poor	timber decay.
PRIORITY CATEGORY:	A (New entry)	
OWNER TYPE:	Religious organisation	
LIST ENTRY NUMBER:	1360866	Contact: Ben Robinson 01480 412107

© English Heritage



© English Heritage

SITE NAME:	Church of St Denys, Main Street, Goadby Marwood, Eaton	St Denys has an early CI4 nave and three-stage west tower. The north aisle is CI3, the chancel mid-CI4 and
DESIGNATION:	Listed Place of Worship grade I, CA	there are later re-workings. Generally in good condition, however several roofs are fatigued and there is some timber decay. English Heritage grant-aided some repairs in
CONDITION:	Fair	the past and a Repair Grant for Places of Worship was awarded in December 2010 to renew north vestry roof coverings and to locally repair the south aisle roof. Ther appears to be below-ground drainage and this requires assessment. Vestry and local south aisle roof repairs
PRIORITY CATEGORY:	D (D)	
OWNER TYPE:	Religious organisation	
LIST ENTRY NUMBER:	1360902	completed in 2012.
		Contact: Ben Robinson 01480 412107
	DESIGNATION: CONDITION: PRIORITY CATEGORY: OWNER TYPE:	Street, Goadby Marwood, Eaton DESIGNATION: Listed Place of Worship grade I, CA CONDITION: Fair PRIORITY CATEGORY: D (D) OWNER TYPE: Religious organisation

© English He



SITE NAME:	Church of St Mary, Main Street, Freeby	A C14 church with significant structural problems. One window has been propped and wide cracks are evident
DESIGNATION:	Listed Place of Worship grade I, CA	elsewhere. However, the structure appears to be stable. Extensive investigation has been undertaken with grant aid. A Repair Grant for Places of Worship of $\pm 192,000$ has
CONDITION:	Very bad	been offered and accepted for a range of repairs. It is hoped that the church will be transferred to the Churches
PRIORITY CATEGORY:	A (A)	Conservation Trust upon completion of this work.
OWNER TYPE:	Religious organisation	
LIST ENTRY NUMBER:	1360855	Contact: Ben Robinson 01480 412107

© English Heritage

PRIORITY CATEGORIES

- Immediate risk of further rapid deterioration or loss of fabric; no А
- solution agreed. Immediate risk of further rapid deterioration or loss of fabric; В solution agreed but not yet implemented.
- C Slow decay; no solution agreed.
- Slow decay; solution agreed but $\ \ F$ not yet implemented.

D

Е

Under repair or in fair to good repair, but no user identified; or under threat of vacancy with no obvious new user (applicable only to buildings capable of beneficial use).

Repair scheme in progress and (where applicable) end use or user identified; functionally redundant buildings with new use agreed but not yet implemented.

NOTE Last year's priority category is shown in brackets, otherwise 'New entry' is noted.

- CA LB
- LPA
- Conservation Area Listed Building Local Planning Authority National Park NP RPG
 - Registered Park and Garden Scheduled Monument
- SM
- UA WHS Unitary Authority World Heritage Site
- 21

HERITAGE AT RISK 2013 / EAST MIDLANDS / MELTON / NORTH WEST LEICESTERSHIRE

* *	SITE NAME:	Church of St Peter, Main Street, Kirby Bellars	A large parish church, thought to have been a former priory church, of CI3 origin with CI4, CI5 and CI6 work.
	DESIGNATION:	Listed Place of Worship grade I	Restored late C18, in 1820, and again late C19. Walling is ironstone and the spire is limestone. By 2011, tower
2	CONDITION:	Very bad	masonry was severely eroded and spire lucarnes appeared to have suffered movement. The integrity of some
- ORS	PRIORITY CATEGORY:	F (B)	masonry, including the north east corner of tower was of
the state of the	OWNER TYPE:	Religious organisation	concern. Emergency works, including strapping displaced masonry was undertaken by the PCC. A Repair Grant for
	LIST ENTRY NUMBER:	1261717	Places of Worship was awarded in December 2011 for repairs. These are due to be complete in summer 2013.
			repairs. These are due to be complete in summer 2015.

© English Heritage

ir i	SITE NAME:	Church of St John the Baptist, Church Lane, Muston	Church, C13 nave and aisles, C14 tower and chancel. Restored 1875-6 by C Kirk. The roofs are covered in
-	DESIGNATION:	Listed Place of Worship grade II*	different materials (the south aisle is covered in felt). There are no flashings to the south porch roof. The slated boiler
	CONDITION:	Poor	roof has many slates missing and is letting in water. Repointing is required to the ironstone tower and there is
	PRIORITY CATEGORY:	C (C)	poor cementitious pointing to walls elsewhere.
	OWNER TYPE:	Religious organisation	
	LIST ENTRY NUMBER:	1360899	Contact: Ben Robinson 01480 412107

Contact: Ben Robinson 01480 412107

© English Heritage

	SITE NAME:	Church of St Peter, Main Street, Redmile	Parish church, C13 fabric with C14 tower and chancel. C15 and C19 remodelling. The south aisle roof was re-covered
	DESIGNATION:	Listed Place of Worship grade II*, CA	in felt during the 1980s, however by 2011 the covering had reached the end of its life. Rainwater disposal had been poor and eaves masonry has suffered as a result. Ironstone
	CONDITION:	Poor	masonry is weathered generally and some defects require urgent attention. Ivy growth to west wall and vestry
	PRIORITY CATEGORY:	F (D)	rainwater goods required management. A Repair Grant for
	OWNER TYPE:	Religious organisation	Places of Worship was awarded in December 2011 for urgent works. These are progressing well and completion is
A STREET STREET STREET STREET	LIST ENTRY NUMBER:	1075013	anticipated by late summer 2013.
© English Heritage			Contact: Ben Robinson 01480 412107

	SITE NAME:	Church of St Michael, Church Walk, Twyford and Thorpe	Late C15 origin and restored in 1861 by H Goddard. Bellcote, porch and north transept added 1869 by RW
	DESIGNATION:	Listed Place of Worship grade II	Goddard. The roofs are in poor condition and require re- covering. There are some structural concerns as the roof
VALU	CONDITION:	Poor	has spread and the south wall and south porch has suffe displacement. A Repair Grant for Places of Worship wa
	PRIORITY CATEGORY:	B (New entry)	offered in March 2013 and it is hoped that repair work will
	OWNER TYPE:	Religious organisation	commence on site during the summer of 2013. Extensive preliminary work has already been undertaken under the
352	LIST ENTRY NUMBER:	1061249	same grant scheme.
			Contact: Ben Robinson 01480 412107

© English Heritage

NORTH WEST LEICESTERSHIRE

SITE NAME: DESIGNATION:	Snibston Colliery, Ashby Road Scheduled Monument	Buildings, structures, machinery and buried remains of former Snibston Colliery, now part of the Snibston Discovery Park. Colliery and adjoining railway built 1832-4
CONDITION:	Poor	by the engineers George and Robert Stephenson.
OCCUPANCY:	N/A	Leicestershire County Council has a scheme of repair in progress on site under Scheduled Monument Consent.
PRIORITY CATEGORY:	F (B)	
OWNER TYPE:	Local authority	
LIST ENTRY NUMBER:	1018472	Contact: Ben Robinson 01480 412107

© English Heritage

- Immediate risk of further rapid deterioration or loss of fabric; no А
- solution agreed. Immediate risk of further rapid deterioration or loss of fabric; solution agreed but not yet В implemented.
- C Slow decay; no solution agreed.

 D Slow decay; solution agreed but F not yet implemented.
 E Under repair or in fair to good repair, but no user identified; or under threat of vacancy with no obvious new user (applicable only to buildings capable of beneficial use) use).

Repair scheme in progress and (where applicable) end use or user identified; functionally redundant buildings with new use agreed but not yet implemented.

NOTE Last year's priority category is shown in brackets, otherwise 'New entry' is noted.

- CA LB LPA NP RPG SM
- Conservation Area Listed Building Local Planning Authority National Park Registered Park and Garden Scheduled Monument
- UA Unitary Authority WHS World Heritage Site

HERITAGE AT RISK 2013 / EAST MIDLANDS / NORTH WEST LEICESTERSHIRE / BOSTON

SITE NAME:

DESIGNATION:

CONDITION:

OWNER TYPE:

PRIORITY CATEGORY:

LIST ENTRY NUMBER:



© English H

THE MARKET IT	SITE NAME:	Former Midland Railway Station, Station Road, Ashby-de-la- Zouch	Former railway station, opened in 1849 and closed in 1964, it was subsequently converted to offices. Tracks ran both sides of the building. The building is in a Greek Classical
	DESIGNATION:	Listed Building grade II*, CA	style and may be by the little known architect Robert Chaplin who designed the nearby hotel and the now
	CONDITION:	Fair	demolished spa baths in the same style. It has suffered from heritage crime and is vacant. The scheme for conversion,
	OCCUPANCY:	Vacant/not in use	approved in 2012, has yet to be implemented.
	PRIORITY CATEGORY:	E (E)	
and the second second	OWNER TYPE:	Private	
© North West Leicestershire District Council	LIST ENTRY NUMBER:	1361623	Contact: Ben Robinson 01480 412107

	SITE NAME:	Church of St Michael and All Angels, Church Street, Appleby Magna	A church of possibly C14 origin, occupying elevated position west of a former moated manor house. In 2010 urgent repairs were needed including spire and tower masonry repairs, and re-pointing, tower rainwater dispo improvements and local repairs, to south aisle roof coverings. A Repair Grant for Places of Worship was awarded in December 2010. Grant-aided work included rebuilding the spire top, completed in early 2013. Eviden suggests below-ground drainage is defective and this
	DESIGNATION:	Listed Place of Worship grade II*, CA	
A BERKEL	CONDITION:	Poor	
	PRIORITY CATEGORY:	C (D)	
Contraction of Contra	OWNER TYPE:	Religious organisation	requires investigation and attention, subject to funds.
Heritage	LIST ENTRY NUMBER:	1177814	Contact: Ben Robinson 01480 412107

Church of St John the Baptist, Church Street, Oakthorpe and

Listed Place of Worship grade II

Donisthorpe

C (New entry)

1361232

Religious organisation

Poor



© English Heritage

LINCOLNSHIRE

BOSTON

	SITE NAME:	All Saints Church, Main Road, Benington	Early C13 ashlar faced church with late C14 tower. Restored by James Fowler in 1873. Closed as a church
A A A A A A A A A A A A A A A A A A A	DESIGNATION:	Listed Building grade I	2003. Urgent repairs undertaken to north aisle roof in 2012. Further repair work still needed. Plans to use the
TAT IL	CONDITION:	Poor	building as a centre for heritage activities, plus other rural service and community uses is progressing. Development
- DI	OCCUPANCY:	N/A	grants secured from the Heritage Lottery Fund and
	PRIORITY CATEGORY:	B (B)	Challenge Fund for this purpose.
	OWNER TYPE:	Private, multiple owners	
© English Heritage	LIST ENTRY NUMBER:	1062077	Contact: Ben Robinson 01480 412107



4-1-	SITE NAME:	Rochford Tower, Rochford Tower Lane, Fishtoft	Brick tower, c1460 with C17 and C19 alterations. There are vertical cracks in the brickwork on the north and west
	DESIGNATION:	Scheduled Monument and Listed Building grade I, LB grade II	elevations. The infill in the original west window is collapsing inwards. Brickwork on the parapet is unstable together with the unroofed interior. Minimal repairs were
	CONDITION:	Very bad	carried out in 1988, including repointing the south east turret. Nothing has been done since.
	OCCUPANCY:	N/A	turret. Notining has been done since.
	PRIORITY CATEGORY:	A (A)	
	OWNER TYPE:	Private	
	LIST ENTRY NUMBER:	1016693 and 1062088	Contact: Ben Robinson 01480 412107

PRIORITY CATEGORIES

- Immediate risk of further rapid deterioration or loss of fabric; no А
- solution agreed. Immediate risk of further rapid deterioration or loss of fabric; В solution agreed but not yet implemented.
- C Slow decay; no solution agreed.
- Slow decay; solution agreed but F not yet implemented. D Under repair or in fair to good repair, but no user identified; or under threat of vacancy with no Е obvious new user (applicable only to buildings capable of beneficial

use).

- Repair scheme in progress and (where applicable) end use or user identified; functionally redundant buildings with new use agreed but not yet implemented.
- NOTE Last year's priority category is shown in brackets, otherwise 'New entry' is noted.

Described by Pevsner as 'the least altered of the lancet-

style churches in the country'. 1838, by HI Stevens. Nave, embattled three-stage tower and short alter chapel

(chancel). The nave and chancel roof coverings are at the

end of their lives with evidence of slipped slates and temporary repairs. Rainwater goods (plastic) are brittle and

Contact: Ben Robinson 01480 412107

under-capacity.

- CA
- LB LPA
- Conservation Area Listed Building Local Planning Authority National Park NP RPG
- Registered Park and Garden Scheduled Monument SM
- UA Unitary Authority WHS World Heritage Site

HERITAGE AT RISK 2013 / EAST MIDLANDS / BOSTON

A	SITE NAME:	Church of St Peter and St Paul, Church Lane, Algarkirk	Grade I listed parish church dating from the C12. The roof slopes are in poor condition and require extensive re-
A A Lorda	DESIGNATION:	Listed Place of Worship grade I	roofing. Improvements to rainwater and drainage system and repairs to high level stonework are required. The
	CONDITION:	Very bad	church is also experiencing structural movement, cracking to walling and damage to windows. The church has
	PRIORITY CATEGORY:	B (B)	suffered from heritage crime in the recent past. A Repair
	OWNER TYPE:	Religious organisation	Grant for Places of Worship was offered in December 2011, repair works due to start on site autumn 2013.
	LIST ENTRY NUMBER:	1164857	Contact: Ben Robinson 01480 412107

© English Heritage

	SITE NAME:	Church of All Saints, Old Main Road, Fosdyke	Parish church of 1871 in the Geometric style constructed from red brick with ashlar dressings and slate roof with
	DESIGNATION:	Listed Place of Worship grade II	covered spire. The building is in poor condition, particularly due to dense vegetation encasing the tower. This has been
	CONDITION:	Poor	killed off at the roots, but removing it from brickwork will
	PRIORITY CATEGORY:	C (C)	cause damage. The guttering is tired and broken throughout. There is also a large crack above the east
	OWNER TYPE:	Religious organisation	window.
	LIST ENTRY NUMBER:	1360494	Contact: Ben Robinson 01480 412107

© English Heritage

	SITE NAME:	Church of St Peter and St Paul, High Street, Kirton in Holland, Kirton	A large C12 parish church with later alterations. A restoration scheme was undertaken by Hodgson Fowler in 1907. The nave roof covering has failed despite patch repairs being undertaken and now requires renewal. The church has suffered from heritage crime. A Repair Grant for Places of Worship was offered in December 2010 and
11	DESIGNATION:	Listed Place of Worship grade I, CA	
	CONDITION:	Poor	repairs are underway.
	PRIORITY CATEGORY:	F (B)	
	OWNER TYPE:	Religious organisation	
© English Heritage	LIST ENTRY NUMBER:	1062022	Contact: Ben Robinson 01480 412107

SITE NAME:	Multon Hall moated site, Frampton		
DESIGNATION:	Scheduled Monument	LIST ENTRY NUMBER:	1018584
CONDITION:	Extensive significant problems	TREND:	Declining
PRINCIPAL VULNERABILITY:	Arable ploughing	NEW ENTRY ?:	No
OWNER TYPE:	Private	CONTACT:	Ben Robinson 01480 412107
SITE NAME:	Boston, Boston Town Centre		
DESIGNATION:	Conservation Area, 225 LBs	NEW ENTRY ?:	No
CONDITION:	Very bad	TREND:	Improving
VULNERABILITY:	Medium	CONTACT:	Chris Holliday (LPA) 01205 314337
SITE NAME:	Kirton		
DESIGNATION:	Conservation Area, 10 LBs	NEW ENTRY ?:	No
CONDITION:	Poor	TREND:	Deteriorating
VULNERABILITY:	High	CONTACT:	Chris Holliday (LPA) 01205 314337

PRIORITY CATEGORIES

Immediate risk of further rapid deterioration or loss of fabric; no А

- Immediate risk of further rapid deterioration or loss of fabric; solution agreed but not yet В
- implemented. C Slow decay; no solution agreed.

 D Slow decay; solution agreed but F not yet implemented.
 E Under repair or in fair to good repair, but no user lidentified; or under threat of vacancy with no obvious new user (applicable only to buildings capable of beneficial use) use).

Repair scheme in progress and (where applicable) end use or user identified; functionally redundant buildings with new use agreed but not yet implemented.

NOTE Last year's priority category is shown in brackets, otherwise 'New entry' is noted.

- CA Conservation Area LB Listed Building LPA Local Planning Authon NP National Park RPG Registered Park and 0 SM Scheduled Monumen UA Unitary Authority WHS World Heritage Site Conservation Area Listed Building Local Planning Authority National Park Registered Park and Garden Scheduled Monument

EAST LINDSEY

Ô

© East Lindsey

© English Heritage

AV	SITE NAME:	Church Close (The Old Parsonage), High Street, Coningsby	Former rectory, now house. C14 and C15 with later additions and alterations. Rare domestic example of a C14 cruck framed hall, with high status carvings. Only the C19
	DESIGNATION:	Listed Building grade I	wing is occupied. Water ingress from roof, decaying timberwork, and cracks in brickwork. English Heritage
	CONDITION:	Poor	grant offered in 2012 for a broad scope of development work including a condition survey.
	OCCUPANCY:	Part occupied/part in use	work including a condition survey.
人名吉拉派	PRIORITY CATEGORY:	C (C)	
	OWNER TYPE:	Private	
© English Heritage	LIST ENTRY NUMBER:	1215282	Contact: Ben Robinson 01480 412107

	SITE NAME:	Friskney Methodist Chapel, Chapel Lane, Friskney	Typical Fenland chapel of 1839, with later alterations. No longer used for worship. A feasibility study has been
	DESIGNATION:	Listed Building grade II*	carried out, and the building has been marketed. The building is showing signs of deterioration.
	CONDITION:	Fair	
	OCCUPANCY:	Vacant/not in use	
	PRIORITY CATEGORY:	E (E)	
the second	OWNER TYPE:	Religious organisation	
y District Council	LIST ENTRY NUMBER:	1267369	Contact: Ben Robinson 01480 412107

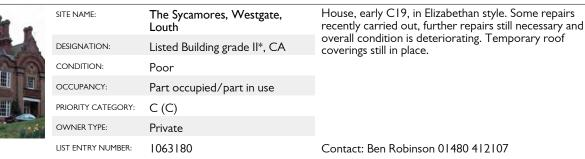


SITE NAME: Roman curtain wall, late C3 to mid C4, which survives as Remains of Roman wall, both standing masonry and as buried remains in various Horncastle ownerships. One visible section has been incorporated into Scheduled Monument and Listed Horncastle Library. The condition of each section of the DESIGNATION: Buildings - 5 grade I, 2 LBs, CA monument varies, but uncontrolled vegetation growth and weathering threatens the exposed sections. CONDITION: Poor N/A OCCUPANCY: PRIORITY CATEGORY: C (C) OWNER TYPE: Other not for profit group 1005034 and 1063769; Contact: Ben Robinson 01480 412107 LIST ENTRY NUMBER: 1251668; 1262504; 1262720;

© East Lindsey D



	SITE NAME:	St Margaret's Church, Church Lane, Keddington	Former Parish Church, early C12 to C14. Restored 1862. External repairs required, fair condition overall. Local
THE REAL PROPERTY OF	DESIGNATION:	Listed Building grade II*	Planning Authority has granted consent for conversion to residential use. Re-roofed and some repairs undertaken.
m 1 m	CONDITION:	Fair	Still vacant.
	OCCUPANCY: PRIORITY CATEGORY:	Vacant/not in use	
		F (D)	
- A Mar	OWNER TYPE:	Private	
District Council	LIST ENTRY NUMBER:	1359987	Contact: Ben Robinson 01480 412107



© English Heritage

PRIORITY CATEGORIES

Immediate risk of further rapid deterioration or loss of fabric; no А

D

Е

use).

- solution agreed. Immediate risk of further rapid deterioration or loss of fabric; В solution agreed but not yet implemented.
- C Slow decay; no solution agreed.
- Slow decay; solution agreed but F not yet implemented.
- Under repair or in fair to good repair, but no user identified; or under threat of vacancy with no obvious new user (applicable only to buildings capable of beneficial

1262704

- Repair scheme in progress and (where applicable) end use or user identified; functionally redundant buildings with new use agreed but not yet implemented.
- NOTE Last year's priority category is shown in brackets, otherwise 'New entry' is noted.

- Conservation Area Listed Building CA LB
- LPA
- Local Planning Authority National Park NP
- RPG
- Registered Park and Garden Scheduled Monument SM
- UA WHS Unitary Authority World Heritage Site

. 877 2	SITE NAME:	Church of All Saints, Church Lane, Maltby Le Marsh	Former parish church, late C13 to early C14, tower rebuilt in 1700, chancel altered 1788. The building has been sold
	DESIGNATION:	Listed Building grade II*	and Planning Permission has been granted for change of use to an artist's studio. Some repairs have been carried out.
	CONDITION:	Fair	
	OCCUPANCY:	Vacant/not in use	
	PRIORITY CATEGORY:	D (D)	
	OWNER TYPE:	Private	
Council	LIST ENTRY NUMBER:	46990	Contact: Ben Robinson 01480 412107

TIAT.	SITE NAME:	Revesby Abbey and stable yard, Main Road, Revesby	Country house and stable block, 1845, approached from the south by a 1km drive, set in a medieval deer park, landscaped in late C18. In poor condition. English Heritage funded temporary emergency repairs in 1987. House, gardens and stable privately owned. Current owner has
	DESIGNATION:	Listed Building grade I, RPG grade II, CA	
	CONDITION:	Very bad	made progress with repairs to the stable block, but the main house is still at serious risk.
	OCCUPANCY:	Vacant/not in use	
	PRIORITY CATEGORY:	F (F)	
	OWNER TYPE:	Private	
st Lindsey District Council	LIST ENTRY NUMBER:	1288157	Contact: Ben Robinson 01480 412107

The Tower on the Moor, Horncastle Road, Woodhall Spa

Building grade II*

Religious organisation

1359683

Scheduled Monument and Listed



0	English	Heritage

© East

© East Lindsey District Co



New owner has undertaken a condition survey. Poor N/A PRIORITY CATEGORY: C (C) OWNER TYPE: Private LIST ENTRY NUMBER: 1017216 and 1359921 Contact: Ben Robinson 01480 412107 Church, built in 1838 by ED Rainey of Spilsby. A simple SITE NAME: Church of St Benedict, Church brick church with nave, chancel, tower and later vestry Street, Candlesby, Candlesby with Gunby extension. The slate roofs are heavily tingled with a number of missing or slipped slates. The roofs appear to have a DESIGNATION: Listed Place of Worship grade II case of nail fatigue. A Repair Grant for Places of Worship was offered in 2012. CONDITION: Poor PRIORITY CATEGORY: D (C)

© English Heritage



	SITE NAME:	Church of St Mary, Church Lane, East Barkwith	A C12 church with many phases of development through the centuries. Restored in the 1860s. The tower parapet
	DESIGNATION:	Listed Place of Worship grade II*	was unsafe and has been taken down as an emergency measure. Water ingress evident via the slate roofs. The
	CONDITION:	Fair	rainwater goods require overhauling. Works are also required to the underground drainage system. A Repair
	PRIORITY CATEGORY:	F (D)	Grant for Places of Worship was offered in December
1	OWNER TYPE:	Religious organisation	2010, repairs due to be completed by autumn 2013.
	LIST ENTRY NUMBER:	1063096	Contact: Ben Robinson 01480 412107

© English Heritage

PRIORITY CATEGORIES

- Immediate risk of further rapid deterioration or loss of fabric; no А
- solution agreed. Immediate risk of further rapid deterioration or loss of fabric; В solution agreed but not yet implemented.
- C Slow decay; no solution agreed.
- Slow decay; solution agreed but F not yet implemented.

D

Е

OWNER TYPE:

LIST ENTRY NUMBER:

Under repair or in fair to good repair, but no user identified; or under threat of vacancy with no obvious new user (applicable only to buildings capable of beneficial use)

Repair scheme in progress and (where applicable) end use or user identified; functionally redundant buildings with new use agreed but not yet implemented.

NOTE Last year's priority category is shown in brackets, otherwise 'New entry' is noted.

Contact: Ben Robinson 01480 412107

Brick tower, C15. Former hunting/lookout tower. An

uncontrolled scrub over partially buried brick wall remains.

octagonal stair tower and buried remains survive. Structurally stable, but facing brickwork requires

consolidation. Vegetation growth at high level and

- Conservation Area Listed Building CA
- LB I PA
- Local Planning Authority National Park NP
- RPG
- Registered Park and Garden Scheduled Monument SM
- UA WHS Unitary Authority World Heritage Site

Mich	SITE NAME: Church of All Saints, Main Street, Gautby, Edlington w Wispington	Street, Gautby, Edlington with	A simple church from the outside comprising a nave, chancel and tower to the west end, but with a grand interior. Rebuilt in 1754 by Robert Vyner of Gautby Park a
	DESIGNATION:	Listed Place of Worship grade II*	a family chapel. Includes some medieval fabric. Significant tile slippage has occurred to the nave and chancel roofs
-0-	CONDITION:	Poor	which has resulted in water ingress and internal damage. Open joints to the tower brickwork at high level and full height cracks to the east end and south elevation of the chancel. Some other spalling brickwork and inappropriate repairs which are exacerbating decay. Grant-aided repair
	PRIORITY CATEGORY:	D (D)	
EN PER LA	OWNER TYPE:	Religious organisation	
- HARA	LIST ENTRY NUMBER:	1359914	project due to start in 2013.
D English Heritage			Contact: Ben Robinson 01480 412107

	SITE NAME:	Church of St Helen, Biscathorpe, Gayton Le Wold	Small rural parish church of 1847 by WA Nicholson of Lincoln in a Gothic style. Lined stucco render with ashlar
	DESIGNATION:	Listed Place of Worship grade II*	dressings and a slated roof. There is localised render failure and broken glass. Localised slate roof defects are evident,
	CONDITION:	Poor	and there is evidence of water ingress through the tower and nave roofs. Isolated iron cramp damage.
	PRIORITY CATEGORY:	C (C)	and have roots. Isolated non-cramp damage.
	OWNER TYPE:	Religious organisation	
	LIST ENTRY NUMBER:	1168152	Contact: Ben Robinson 01480 412107

© English Heritage

	SITE NAME:	Church of St Andrew, Hole Gate, Halton Holegate	A large parish church. The nave rises with high clerestory windows above north and south aisles. Early work dates
	DESIGNATION:	Listed Place of Worship grade II*	from C14 with an early C15 west tower. Fine internal ceiling to chancel and angels affixed to corbel brackets in
	CONDITION:	Poor	nave. The tower has had recent repairs; the roofs to the main church are leaking and require renewal. A Repair
	PRIORITY CATEGORY:	B (New entry)	Grant for Places of Worship offered in December 2012,
	OWNER TYPE:	Religious organisation	and work is expected to start in 2014.
	LIST ENTRY NUMBER:	1359727	Contact: Ben Robinson 01480 412107

© English Heritage

	SITE NAME:	Church of St Peter, Main Street, Raithby cum Maltby	A parish church extensively rebuilt in the C19 by WA Nicholson, re-using some late C13 fragments. Built in a
	DESIGNATION:	Listed Place of Worship grade II	Gothic style with ornate pierced parapets and pinnacles, the church consists of a west tower, nave, short chancel,
	CONDITION:	Poor	north aisle and south porch. Much of the church is contemporary with the 1839 reconstruction. The
	PRIORITY CATEGORY:	B (New entry)	underlying timber structure of the nave roof is in poor
	OWNER TYPE:	Religious organisation	condition with evidence of decay due to condensation in the internal void. A Repair Grant for Places of Worship
	LIST ENTRY NUMBER:	1063699	was offered in March 2013 for roof repairs.
			Contact: Ben Robinson 01480 412107

© English Heritage



SITE NAME:	Church of St Martin, Church Lane, Welton Le Marsh	The church seems to have been rebuilt in the late C18 on a medieval footprint, the base still surviving as a limestone
DESIGNATION:	Listed Place of Worship grade II*	plinth. The tower is of three stages, the round-headed west main door at its base. The nave has two C14-style
CONDITION:	Poor	windows on each side, and the chancel just an east window. The interior is classical. Repair Grant for Places of
PRIORITY CATEGORY:	D (New entry)	Worship offered in December 2012 to replace the tower
OWNER TYPE:	Religious organisation	roof coverings. It is anticipated that repairs will commence in 2014 after a period of development.
LIST ENTRY NUMBER:	1063626	Contact: Ben Robinson 01480 412107

© English Heritage

PRIORITY CATEGORIES

Immediate risk of further rapid deterioration or loss of fabric; no А

- Immediate risk of further rapid deterioration or loss of fabric; solution agreed but not yet В implemented.
- C Slow decay; no solution agreed.
- D Slow decay: solution agreed but F not yet implemented.
 E Under repair or in fair to good repair, but no user identified; or under threat of vacancy with no obvious new user (applicable only to buildings capable of beneficial use) use).

Repair scheme in progress and (where applicable) end use or user identified; functionally redundant buildings with new use agreed but not yet implemented.

NOTE Last year's priority category is shown in brackets, otherwise 'New entry' is noted.

ABBREVIATIONS

- CA LB LPA NP RPG SM
- Conservation Area Listed Building Local Planning Authority National Park Registered Park and Garden Scheduled Monument

- UA Unitary Authority WHS World Heritage Site

SITE NAME:	Settlement site, Aswardby		
DESIGNATION:	Scheduled Monument	LIST ENTRY NUMBER:	1004955
CONDITION:	Extensive significant problems	TREND:	Declining
PRINCIPAL VULNERABILITY:	Arable ploughing	NEW ENTRY?:	No
OWNER TYPE:	Private	CONTACT:	Ben Robinson 01480 412107
SITE NAME:	Neolithic long barrow 350m south west of Syca	more Farm, Binbrook	
DESIGNATION:	Scheduled Monument	LIST ENTRY NUMBER:	1018893
CONDITION:	Extensive significant problems	TREND:	Declining
PRINCIPAL VULNERABILITY:	Arable ploughing	NEW ENTRY?:	No
OWNER TYPE:	Private	CONTACT:	Ben Robinson 01480 412107
SITE NAME:	Slight univallate hillfort on Swinhope Hill 430m r	north west of Glen Inr	nes House, Binbrook
DESIGNATION:	Scheduled Monument	LIST ENTRY NUMBER:	1018839
CONDITION:	Extensive significant problems	TREND:	Declining
PRINCIPAL VULNERABILITY:	Arable ploughing	NEW ENTRY?:	No
OWNER TYPE:	Private	CONTACT:	Ben Robinson 01480 412107
SITE NAME:	Neolithic long barrow 280m south of Burgh Top	o Farm, Burgh on Bain	I
DESIGNATION:	Scheduled Monument	LIST ENTRY NUMBER:	1013904
CONDITION:	Generally unsatisfactory with major localised problems	TREND:	Declining
PRINCIPAL VULNERABILITY:	Arable clipping	NEW ENTRY ?:	No
OWNER TYPE:	Private	CONTACT:	Ben Robinson 01480 412107
SITE NAME:	Neolithic long barrow, three Bronze Age bowl l Calcethorpe with Kelstern	parrows and enclosure	e 600m and 785m east of Poke Holes,
DESIGNATION:	Scheduled Monument	LIST ENTRY NUMBER:	1018892
CONDITION:	Extensive significant problems	TREND:	Declining
PRINCIPAL VULNERABILITY:	Arable ploughing	NEW ENTRY?:	No
OWNER TYPE:	Private	CONTACT:	Ben Robinson 01480 412107
SITE NAME:	Neolithic long barrow 525m north east of Valley St. Andrew	y House: one of a grou	up known as Deadmen's Graves, Claxl
DESIGNATION:	Scheduled Monument	LIST ENTRY NUMBER:	1017464
CONDITION:	Extensive significant problems	TREND:	Declining
PRINCIPAL VULNERABILITY:	Arable ploughing	NEW ENTRY?:	No
OWNER TYPE:	Private	CONTACT:	Ben Robinson 01480 412107
SITE NAME:	Bowl barrow 600m WSW of New Buildings, Do	nington on Bain	
DESIGNATION:	Scheduled Monument	LIST ENTRY NUMBER:	1013893
CONDITION:	Extensive significant problems	TREND:	Declining
PRINCIPAL VULNERABILITY:	Arable ploughing	NEW ENTRY?:	No
OWNER TYPE:	Private	CONTACT:	Ben Robinson 01480 412107

PRIORITY CATEGORIES

Immediate risk of further rapid deterioration or loss of fabric; no А

- B Immediate risk of further rapid deterioration or loss of fabric; solution agreed.
 C Slow decay; no solution agreed.

 D Slow decay; solution agreed but F not yet implemented.
 E Under repair or in fair to good repair, but no user lidentified; or under threat of vacancy with no obvious new user (applicable only to buildings capable of beneficial use) use).

Repair scheme in progress and (where applicable) end use or user identified; functionally redundant buildings with new use agreed but not yet implemented.

NOTE Last year's priority category is shown in brackets, otherwise 'New entry' is noted.

- CA Conservation Area LB Listed Building LPA Local Planning Authon NP National Park RPG Registered Park and 0 SM Scheduled Monumen UA Unitary Authority WHS World Heritage Site Conservation Area Listed Building Local Planning Authority National Park Registered Park and Garden Scheduled Monument

SITE NAME:	Bowl barrow 420m ESE of South Walk Farm, G	ayton Le Wold	
DESIGNATION:	Scheduled Monument	LIST ENTRY NUMBER:	1013925
CONDITION:	Generally unsatisfactory with major localised problems	TREND:	Declining
RINCIPAL VULNERABILITY:	Arable clipping	NEW ENTRY?:	No
OWNER TYPE:	Private	CONTACT:	Ben Robinson 01480 412107
ITE NAME:	St Peter's Church, Low Toynton		
DESIGNATION:	Scheduled Monument, LB grade II*	LIST ENTRY NUMBER:	1004937
CONDITION:	Generally unsatisfactory with major localised problems	TREND:	Declining
PRINCIPAL VULNERABILITY:	Scrub/tree growth	NEW ENTRY?:	No
DWNER TYPE:	Private	CONTACT:	Ben Robinson 01480 412107
ITE NAME:	Bowl barrow 100m south west of Gally Hill Far	m, Ludford	
DESIGNATION:	Scheduled Monument	LIST ENTRY NUMBER:	1013891
CONDITION:	Generally unsatisfactory with major localised problems	TREND:	Declining
PRINCIPAL VULNERABILITY:	Animal burrowing - moderate	NEW ENTRY?:	No
DWNER TYPE:	Private	CONTACT:	Ben Robinson 01480 412107
ITE NAME:	Neolithic long barrow 680m west of Maidenwe	l House, Maidenwell	
DESIGNATION:	Scheduled Monument	LIST ENTRY NUMBER:	1018891
CONDITION:	Extensive significant problems	TREND:	Declining
RINCIPAL VULNERABILITY:	Arable ploughing	NEW ENTRY ?:	No
OWNER TYPE:	Private	CONTACT:	Ben Robinson 01480 412107
ITE NAME:	Neolithic long barrow 850m ENE of Ruckland H	louse, Maidenwell	
DESIGNATION:	Scheduled Monument	LIST ENTRY NUMBER:	1013913
CONDITION:	Extensive significant problems	TREND:	Declining
PRINCIPAL VULNERABILITY:	Arable ploughing	NEW ENTRY?:	No
OWNER TYPE:	Private	CONTACT:	Ben Robinson 01480 412107
ITE NAME:	Neolithic long barrow 870m ENE of Ruckland H	louse, Maidenwell	
DESIGNATION:	Scheduled Monument	LIST ENTRY NUMBER:	1015203
CONDITION:	Extensive significant problems	TREND:	Declining
RINCIPAL VULNERABILITY:	Arable ploughing	NEW ENTRY?:	No
DWNER TYPE:	Private	CONTACT:	Ben Robinson 01480 412107
ITE NAME:	Neolithic long barrow 300m south east of Flint	Hill House, Scamblesb	у
DESIGNATION:	Scheduled Monument	LIST ENTRY NUMBER:	1015196
CONDITION:	Extensive significant problems	TREND:	Declining
RINCIPAL VULNERABILITY:	Arable ploughing	NEW ENTRY?:	No
DWNER TYPE:	Private	CONTACT:	Ben Robinson 01480 412107
ITE NAME:	Neolithic long barrow and two Bronze Age bov	vl barrows 250m nort	h east of Cold Harbour Farm, Stenigc
DESIGNATION:	Scheduled Monument	LIST ENTRY NUMBER:	1016670
CONDITION:	Extensive significant problems	TREND:	Declining
PRINCIPAL VULNERABILITY:	Arable ploughing	NEW ENTRY?:	No
OWNER TYPE:	Private	CONTACT:	Ben Robinson 01480 412107
RIORITY CATEGORIES			ABBREVIATIONS
Immediate risk of further rapid deterioration or loss of fabric;			CA Conservation Area ority category is LB Listed Building

A infinitedate task of further rapid deterioration or loss of fabric; no solution agreed.
 B Immediate risk of further rapid deterioration or loss of fabric; solution agreed but not yet implemented.
 C Slow decay; no solution agreed.

Bow detripplemented.
 E Under repair or in fair to good repair, but no user identified; or under threat of vacancy with no obvious new user (applicable only to buildings capable of beneficial use)

use).

(where applicable) end use or user identified; functionally redundant buildings with new use agreed but not yet implemented.

Last year's priority category is shown in brackets, otherwise 'New entry' is noted.

- LB Listed Building LPA Local Planning Authority NP National Park RPG Registered Park and Garden SM Scheduled Monument UA Unitary Authority WHS World Heritage Site

HERITAGE AT RISK 2013 / EAST			
SITE NAME:	Small multivallate hillfort 340m south east c	of North Road Farm, Tatte	rshall Thorpe
DESIGNATION:	Scheduled Monument	LIST ENTRY NUMBER:	1018353
CONDITION:	Extensive significant problems	TREND:	Declining
PRINCIPAL VULNERABILITY:	Arable ploughing	NEW ENTRY?:	No
OWNER TYPE:	Private	CONTACT:	Ben Robinson 01480 412107
SITE NAME:	Neolithic long barrow and Bronze Age bow	vl barrow 680m ESE of Mar	nor House, Tetford
DESIGNATION:	Scheduled Monument	LIST ENTRY NUMBER:	1017465
CONDITION:	Extensive significant problems	TREND:	Declining
PRINCIPAL VULNERABILITY:	Arable ploughing	NEW ENTRY?:	No
OWNER TYPE:	Private	CONTACT:	Ben Robinson 01480 412107
SITE NAME:	Neolithic long barrow 300m east of Fording	gton House Farm, Ulceby v	with Fordington
DESIGNATION:	Scheduled Monument	LIST ENTRY NUMBER:	1013902
CONDITION:	Extensive significant problems	TREND:	Declining
PRINCIPAL VULNERABILITY:	Arable ploughing	NEW ENTRY ?:	No
OWNER TYPE:	Private	CONTACT:	Ben Robinson 01480 412107
SITE NAME:	Neolithic long barrow 320m north west of	Skendleby Psalter, Ulceby	with Fordington
DESIGNATION:	Scheduled Monument	LIST ENTRY NUMBER:	1013918
CONDITION:	Extensive significant problems	TREND:	Declining
PRINCIPAL VULNERABILITY:	Arable ploughing	NEW ENTRY ?:	No
OWNER TYPE:	Private	CONTACT:	Ben Robinson 01480 412107
SITE NAME:	Neolithic long barrow 750m north west of Lodge Farm: also known as Giants Hills III, Ulceby with Fordington		
DESIGNATION:	Scheduled Monument	LIST ENTRY NUMBER:	1014935
CONDITION:	Extensive significant problems	TREND:	Declining
PRINCIPAL VULNERABILITY:	Arable ploughing	NEW ENTRY?:	No
OWNER TYPE:	Private	CONTACT:	Ben Robinson 01480 412107
SITE NAME:	Iron Age and Romano-British enclosure, so	uth of village, Welton Le V	Vold
DESIGNATION:	Scheduled Monument	LIST ENTRY NUMBER:	1004936
CONDITION:	Extensive significant problems	TREND:	Declining
PRINCIPAL VULNERABILITY:	Arable ploughing	NEW ENTRY ?:	No
OWNER TYPE:	Private	CONTACT:	Ben Robinson 01480 412107
SITE NAME:	Neolithic long barrow 575m WSW of Man	or Warren Farm, Welton I	_e Wold
DESIGNATION:	Scheduled Monument	LIST ENTRY NUMBER:	1013908
CONDITION:	Extensive significant problems	TREND:	Declining
PRINCIPAL VULNERABILITY:	Arable ploughing	NEW ENTRY ?:	No
OWNER TYPE:	Private	CONTACT:	Ben Robinson 01480 412107
SITE NAME:	Neolithic long barrow and Bronze Age bow	vl barrow 630m north wes	t of Warren Farm, Welton Le Wolc
DESIGNATION:	Scheduled Monument	LIST ENTRY NUMBER:	1015772
CONDITION:	Extensive significant problems	TREND:	Declining
PRINCIPAL VULNERABILITY:	Arable ploughing	NEW ENTRY ?:	No
OWNER TYPE:	Private	CONTACT:	Ben Robinson 01480 412107

PRIORITY CATEGORIES

Immediate risk of further rapid deterioration or loss of fabric; no А

B Immediate risk of further rapid deterioration or loss of fabric; solution agreed.
 C Slow decay; no solution agreed.

 D Slow decay; solution agreed but F not yet implemented.
 E Under repair or in fair to good repair, but no user lidentified; or under threat of vacancy with no obvious new user (applicable only to buildings capable of beneficial use) use).

Repair scheme in progress and (where applicable) end use or user identified; functionally redundant buildings with new use agreed but not yet implemented.

NOTE Last year's priority category is shown in brackets, otherwise 'New entry' is noted.

- CA Conservation Area LB Listed Building LPA Local Planning Authon NP National Park RPG Registered Park and 0 SM Scheduled Monumen UA Unitary Authority WHS World Heritage Site Conservation Area Listed Building Local Planning Authority National Park Registered Park and Garden Scheduled Monument

SITE NAME:	Two Neolithic long barrows 400m west of	f Field Farm, West Ashby	
DESIGNATION:	Scheduled Monument	LIST ENTRY NUMBER:	1013915
CONDITION:	Extensive significant problems	TREND:	Declining
PRINCIPAL VULNERABILITY:	Arable ploughing	NEW ENTRY ?:	No
OWNER TYPE:	Private	CONTACT:	Ben Robinson 01480 412107
SITE NAME:	Small multivallate hillfort 460m east of Old	Abbey Farm, Woodhall Sp	a
DESIGNATION:	Scheduled Monument	LIST ENTRY NUMBER:	1017880
CONDITION:	Extensive significant problems	TREND:	Declining
PRINCIPAL VULNERABILITY:	Arable ploughing	NEW ENTRY?:	No
OWNER TYPE:	Private	CONTACT:	Ben Robinson 01480 412107
SITE NAME:	Alford, town centre, Alford		
DESIGNATION:	Conservation Area, 46 LBs	NEW ENTRY?:	No
CONDITION:	Very bad	TREND:	Deteriorating
VULNERABILITY:	Medium	CONTACT:	Robert Walker (LPA) 01507 61314
SITE NAME:	Binbrook, village centre, Binbrook		
DESIGNATION:	Conservation Area, 8 LBs, SM	NEW ENTRY?:	No
CONDITION:	Poor	TREND:	Deteriorating
VULNERABILITY:	High	CONTACT:	Robert Walker (LPA) 01507 61314
SITE NAME:	Horncastle		
DESIGNATION:	Conservation Area, 113 LBs, SM	NEW ENTRY?:	No
CONDITION:	Fair	TREND:	Deteriorating
VULNERABILITY:	Medium	CONTACT:	Robert Walker (LPA) 01507 61314
SITE NAME:	South Willingham, village core, South Willi	ngham	
DESIGNATION:	Conservation Area, 7 LBs	NEW ENTRY?:	Yes
CONDITION:	Poor	TREND:	No significant change
VULNERABILITY:	High	CONTACT:	Robert Walker (LPA) 01507 61314
SITE NAME:	Spilsby, town centre, Spilsby		
DESIGNATION:	Conservation Area, 32 LBs, SM	NEW ENTRY?:	Yes
CONDITION:	Poor	TREND:	No significant change
VULNERABILITY:	High	CONTACT:	Robert Walker (LPA) 01507 61314
SITE NAME:	Wainfleet, All Saints and St Marys, Wainfle	et All Saints / Wainfleet St.	Mary / Croft
DESIGNATION:	Conservation Area, 23 LBs, 2 SMs	NEW ENTRY?:	No
CONDITION:	Very bad	TREND:	Deteriorating
VULNERABILITY:	High	CONTACT:	Robert Walker (LPA) 01507 61314

PRIORITY CATEGORIES

Immediate risk of further rapid deterioration or loss of fabric; no А

- B Immediate risk of further rapid deterioration or loss of fabric; solution agreed.
 C Slow decay; no solution agreed.

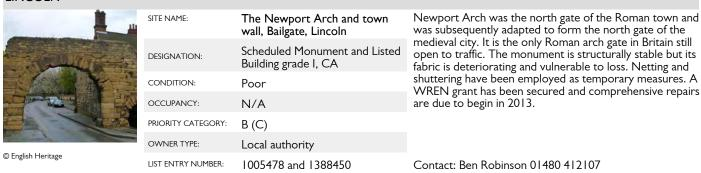
 D Slow decay; solution agreed but F not yet implemented.
 E Under repair or in fair to good repair, but no user identified; or under threat of vacancy with no obvious new user (applicable only to buildings capable of beneficial use) use).

Repair scheme in progress and (where applicable) end use or user identified; functionally redundant buildings with new use agreed but not yet implemented.

NOTE Last year's priority category is shown in brackets, otherwise 'New entry' is noted.

- CA Conservation Area LB Listed Building LPA Local Planning Authon NP National Park RPG Registered Park and 0 SM Scheduled Monumen UA Unitary Authority WHS World Heritage Site
- Conservation Area Listed Building Local Planning Authority National Park Registered Park and Garden Scheduled Monument

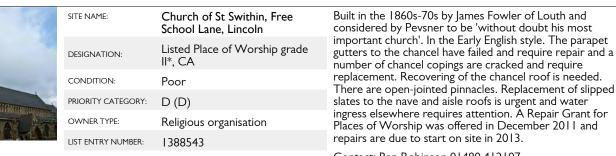
LINCOLN



	and the second
~ T	
	T

	SITE NAME:	Colonia wall and lower west gate, The Park, Lincoln	The remains of the lower west gate of the Roman colonia and adjoining walls. The remains were excavated in the
	DESIGNATION:	Scheduled Monument and Listed Building grade I, CA	1970s and now serve as a thoroughfare. Weathering and vandalism have caused significant fabric loss. Vegetation is encroaching on the length of colonia wall north of the gate.
	CONDITION:	Very bad	
	OCCUPANCY:	N/A	
T	PRIORITY CATEGORY:	A (A)	
	OWNER TYPE:	Local authority	
	LIST ENTRY NUMBER:	1004986 and 1388731	Contact: Ben Robinson 01480 412107





© English Heritage

© English Heritage



Contact: Ben Robinson 01480 412107 Ancient church with CII nave and tower. Some general SITE NAME: Church of St Peter at Gowts, High Street, Lincoln erosion of stonework and pointing. The tower in particular has evidence of past structural movement possibly related Listed Place of Worship grade I, DESIGNATION: to decay in the belframe. Further investigation of cause and CA monitoring may be required. CONDITION: Poor C (New entry) PRIORITY CATEGORY: OWNER TYPE: Religious organisation LIST ENTRY NUMBER: Contact: Ben Robinson 01480 412107 1388599

© English Heritage



	SITE NAME:	Cathedral Church of the Blessed Virgin Mary, Minster Yard, Lincoln	One of England's finest cathedrals and an iconic Lincolnshire landmark. Established in 1072, with works C12, C13, C14 and C15. Ongoing programmes of repair
С	DESIGNATION:	Listed Place of Worship grade I, CA	are addressing the progressive decay of historic fabric. The overall condition of high level masonry and some roofs remain of particular concern due to the large repairs deficit
	CONDITION:	Poor	identified in the Cathedrals Fabric Survey. English Heritage grant offered in March 2013 towards urgent repair work to
	PRIORITY CATEGORY:	D (D)	the west front.
	OWNER TYPE:	Religious organisation	
	LIST ENTRY NUMBER:	1388680	Contact: Ben Robinson 01480 412107

© Works Department at Lincoln Cathedral

PRIORITY CATEGORIES

- Immediate risk of further rapid deterioration or loss of fabric; no
- solution agreed. Immediate risk of further rapid В deterioration or loss of fabric; solution agreed but not yet implemented.
- С Slow decay; no solution agreed.
- Slow decay; solution agreed but F not yet implemented. Under repair or in fair to good

D

Е

repair, but no user identified; or under threat of vacancy with no obvious new user (applicable only to buildings capable of beneficial use)

Repair scheme in progress and (where applicable) end use or user identified; functionally redundant buildings with new use agreed but not yet implemented.

NOTE Last year's priority category is shown in brackets, otherwise 'New entry' is noted.

ABBREVIATIONS

- Conservation Area Listed Building LB
- I PA
- Local Planning Authority National Park NP
- RPG
- Registered Park and Garden Scheduled Monument SM ΪA

Unitary Authority World Heritage Site WHS

HERITAGE AT RISK 2013 / EAST MIDLANDS / LINCOLN / NORTH KESTEVEN

SITE NAME:	Lime kilns at The Dell, off Wragby Road		
DESIGNATION:	Scheduled Monument, part in CA	LIST ENTRY NUMBER:	1021082
CONDITION:	Generally unsatisfactory with major localised problems	TREND:	Declining
PRINCIPAL VULNERABILITY:	Natural erosion - moderate	NEW ENTRY?:	Yes
OWNER TYPE:	Utility	CONTACT:	Ben Robinson 01480 412107
SITE NAME:	Carline, Lincoln		
DESIGNATION:	Conservation Area, LB grade II*	NEW ENTRY ?:	Yes
CONDITION:	Poor	TREND:	Deteriorating
VULNERABILITY:	High	CONTACT:	Arthur Ward (LPA) 01522 873479
SITE NAME:	Cathedral and City Centre, Lincoln		
DESIGNATION:	Conservation Area, 321 LBs, 21 SMs	NEW ENTRY ?:	No
CONDITION:	Poor	TREND:	Deteriorating significantly
VULNERABILITY:	High	CONTACT:	Arthur Ward (LPA) 01522 873479
SITE NAME:	Gowts Bridge, Lincoln		
DESIGNATION:	Conservation Area, LB grade II	NEW ENTRY?:	No
CONDITION:	Poor	TREND:	No significant change
VULNERABILITY:	High	CONTACT:	Arthur Ward (LPA) 01522 873479
SITE NAME:	Lindum and Arboretum, Lincoln		
DESIGNATION:	Conservation Area, 20 LBs, RPG grade II	NEW ENTRY ?:	Yes
CONDITION:	Poor	TREND:	No significant change
VULNERABILITY:	High	CONTACT:	Arthur Ward (LPA) 01522 873479
SITE NAME:	Swanpool, Lincoln		
DESIGNATION:	Conservation Area	NEW ENTRY?:	No
CONDITION:	Poor	TREND:	Deteriorating
VULNERABILITY:	High	CONTACT:	Arthur Ward (LPA) 01522 873479
SITE NAME:	West Parade and Brayford, Lincoln		
DESIGNATION:	Conservation Area, 9 LBs, SM	NEW ENTRY ?:	No
CONDITION:	Poor	TREND:	Deteriorating significantly
VULNERABILITY:	High	CONTACT:	Arthur Ward (LPA) 01522 873479

NORTH KESTEVEN



	SITE NAME:	Somerton Castle and outbuildings, Castle Lane, Boothby Graffoe	Castle and outbuildings, early C14. Parts have now been converted into a farmhouse. Detached towers are covered in ivy. Stone has fallen from one of the vaults and water
	DESIGNATION:	Scheduled Monument and Listed Buildings - 2 grade I, LB grade I	penetration is likely on the north east tower. The south west tower is eroding badly on the north side where it is exposed to the elements.
	CONDITION:	Very bad	
	OCCUPANCY:	Unknown	
	PRIORITY CATEGORY:	A (A)	
	OWNER TYPE:	Private	
	LIST ENTRY NUMBER:	1005015 and 1360511; 1061975	Contact: Ben Robinson 01480 412107

© English Heritage Archive

PRIORITY CATEGORIES

- Immediate risk of further rapid deterioration or loss of fabric; no А
- Immediate risk of further rapid deterioration or loss of fabric; solution agreed but not yet В implemented.
- C Slow decay; no solution agreed.

 D Slow decay; solution agreed but F not yet implemented.
 E Under repair or in fair to good repair, but no user identified; or under threat of vacancy with no obvious new user (applicable only to buildings capable of beneficial use) use).

Repair scheme in progress and (where applicable) end use or user identified; functionally redundant buildings with new use agreed but not yet implemented.

NOTE Last year's priority category is shown in brackets, otherwise 'New entry' is noted.

- CA Conservation Area LB Listed Building LPA Local Planning Authon NP National Park RPG Registered Park and 0 SM Scheduled Monumen UA Unitary Authority WHS World Heritage Site Conservation Area Listed Building Local Planning Authority National Park Registered Park and Garden Scheduled Monument

	SITE NAME:	The Manor House, Sleaford, Helpringham	C17 and earlier, with C18 and C19 alterations. Severe structural problems to oldest part, dendro-dated to C15.
	DESIGNATION:	Listed Building grade II*, CA	English Heritage grant-aided urgent works. Further repairs are required. English Heritage and the Local Planning
	CONDITION:	Very bad	Authority have discussed further statutory interventions.
	OCCUPANCY:	Vacant/not in use	
	PRIORITY CATEGORY:	A (A)	
and the second second	OWNER TYPE:	Private	
© North Kesteven District Council	LIST ENTRY NUMBER:	1061814	Contact: Ben Robinson 01480 412107

Church of St Oswald, Heckington Road, Howell,

Asgarby and Howell

Religious organisation

Religious organisation

1360525

Poor

B (B)

1061833

Listed Place of Worship grade II*



	SITE NAME:	Former maltings of Bass Industrial Estate, Mareham Lane, Sleaford	Maltings, 1892-1905. Only partly used and deteriorating. Although partly destroyed by fire this is a robust building. feasibility study has been undertaken in collaboration with		
	DESIGNATION:	Listed Building grade II*	Phoenix Trust. Building sold. Planning Permission and Listed Building Consent given for mixed use conversion.		
	CONDITION:	Poor			
	OCCUPANCY:	Part occupied/part in use			
	PRIORITY CATEGORY:	D (C)			
8	OWNER TYPE:	Commercial company			
	LIST ENTRY NUMBER:	1062154	Contact: Ben Robinson 01480 412107		

A church dating from the C13, restored in 1870, with a

nave, chancel, arcaded north aisle and north east chapel.

goods require some repair. A Repair Grant for Places of Worship was offered in December 2011, with re-roofing

including work to the pew platform and chancel. The PCC

are also exploring options for additional community use.

works due to start on site autumn 2013.

Contact: Ben Robinson 01480 412107

The roof coverings to the north aisle and north east chapel are much repaired and require renewal. There is internal water staining to the north east chapel. The rainwater

© English Heritage Archive



SITE NAME:

DESIGNATION:

CONDITION:

OWNER TYPE:

OWNER TYPE:

D

Е

LIST ENTRY NUMBER:

PRIORITY CATEGORY:

LIST ENTRY NUMBER:

© English Heritage



© English Heritage



S	ITE NAME:	Church of St Mary, Main Street, Ashby De La Launde and Bloxholm	A small parish church; the earliest parts, particularly the nave and arcade arches, are C14 or late C13 with a later Perpendicular tower. The chancel appears to be a later
C	DESIGNATION:	Listed Place of Worship grade I, CA	reconstruction contemporary with the porch, likely early C19 with the coade stone coat of arms to G Manners. The nave and chancel have fine ribbed and vaulted plaster
C	CONDITION:	Poor	ceilings. Stonework to the tower parapet is deteriorating due to rusting iron cramps and roof slating to the nave and
Ρ	RIORITY CATEGORY:	D (New entry)	north aisle need replacement due largely to failed fixings. A
C	OWNER TYPE:	Religious organisation	Repair Grant for Places of Worship was offered in 2012.
L	IST ENTRY NUMBER:	1261473	Contact: Ben Robinson 01480 412107
S	ITE NAME:	Church of All Saints, Main Street, Beckingham	Grade I listed medieval church which has previously faced closure. The chancel, organ chamber/vestry, nave and
DESIGNATION:	DESIGNATION:	Listed Place of Worship grade I	north aisle have all been re-roofed under the Repair Grant for Places of Worship Scheme. Repairs to the south aisle
C	CONDITION:	Poor	and south porch roofs have been previously undertaken and repairs to the tower roof and associated timber work
Ρ	RIORITY CATEGORY:	B (B)	have recently been completed. Further repairs are needed

© English Heritage

PRIORITY CATEGORIES

Immediate risk of further rapid deterioration or loss of fabric; no А

- solution agreed. Immediate risk of further rapid deterioration or loss of fabric; В solution agreed but not yet implemented.
- C Slow decay; no solution agreed.
- Slow decay; solution agreed but $\ \ F$ not yet implemented.
- Under repair or in fair to good repair, but no user identified; or under threat of vacancy with no obvious new user (applicable only to buildings capable of beneficial use).

Repair scheme in progress and (where applicable) end use or user identified; functionally redundant buildings with new use agreed but not yet implemented.

NOTE Last year's priority category is shown in brackets, otherwise 'New entry' is noted.

Contact: Ben Robinson 01480 412107

ABBREVIATIONS

- CA
- LB I PA
- Conservation Area Listed Building Local Planning Authority National Park NP
- RPG Registered Park and Garden Scheduled Monument
- SM

UA Unitary Authority WHS World Heritage Site

A

	SITE NAME:	Church of St Oswald, Main Street, Blankney	Church dating from CI2, restored in the 1880s by Carpenter and Ingelow. Entry via the lych gate by GF
	DESIGNATION:	Listed Place of Worship grade II*, CA	Bodley. The south east tower buttress is failing, stonework is shattered and cracking and the cause is believed to be rusting iron cramps. The north east buttress appears to
	CONDITION:	Fair	have had similar problems in the past. The rainwater goods require complete overhaul. A Repair Grant for Places of
The second second	PRIORITY CATEGORY:	F (B)	Worship was awarded in December 2010 to address these
A L	OWNER TYPE:	Religious organisation	issues. The project is almost complete.
	LIST ENTRY NUMBER:	1064285	Contact: Ben Robinson 01480 412107
h Heritage			

© English Heritage



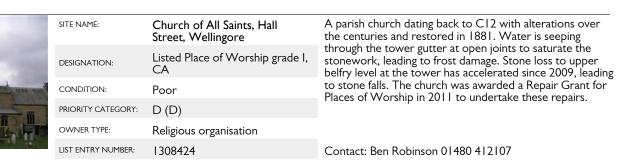
Yr	SITE NAME:	Church of St Swithin, Main Road, Leadenham	Grade I listed church dating from the C13 with nave, clerestory, chancel, arcaded north and south aisles and a
	DESIGNATION:	Listed Place of Worship grade I, CA	tower with pinnacles surmounted with a crocketed spire. The vestry and organ loft are located at the north east end and there is a north and south porch. The significant
Dans.	CONDITION:	Poor	painted ceiling to the chancel was designed and implemented by Pugin in 1841 and was restored in 2008.
たて	PRIORITY CATEGORY:	B (B)	Significant water ingress via roof coverings has caused
1. 300	OWNER TYPE:	Religious organisation	extensive damage and urgent recovering is necessary. A Repair Grant for Places of Worship has been offered. Roof
	LIST ENTRY NUMBER:	47388	repairs due to start autumn 2013.
			Contact: Ben Robinson 01480 412107

© English Heritage



SITE NAME: Church of St Chad, North End, Welbourn A large village church dating from the C12, C13 and C14, consisting of nave, north and south aisles, chancel, west tower with tall crocketed spires and south porch. Significantly reconstructed in 1650 by John Welbourne. Several roofs require re-slating, in particular the nave and south aisle. There has been a long history of water ingress through the south aisle roof. Works also needed to rainwater goods and below-ground drainage. Grant offered in December 2010, and works commenced on site May 2013. UST ENTRY NUMBER: 1061852				
DESIGNATION: Listed Place of Worship grade I, CA Significantly reconstructed in 1650 by John Welbourne. Several roofs require re-slating, in particular the nave and south aisle. There has been a long history of water ingress through the south aisle roof. Works also needed to rainwater goods and below-ground drainage. Grant offered in December 2010, and works commenced on site May 2013.	ř	SITE NAME:	, , , ,	consisting of nave, north and south aisles, chancel, west
PRIORITY CATEGORY: F (D) OWNER TYPE: Religious organisation In December 2010, and works commenced on site May 2013.		DESIGNATION:		Significantly reconstructed in 1650 by John Welbourne. Several roofs require re-slating, in particular the nave and
PRIORITY CATEGORY: F (D) owner type: Religious organisation control of the second s		CONDITION:	Poor	south aisle. There has been a long history of water ingress
OWNER TYPE: Religious organisation 2013.		PRIORITY CATEGORY:	F (D)	rainwater goods and below-ground drainage. Grant offered
LIST ENTRY NUMBER: 1061852 Contact: Ben Robinson 01480 412107	Y	OWNER TYPE:	Religious organisation	· · · · · · · · · · · · · · · · · · ·
		LIST ENTRY NUMBER:	1061852	Contact: Ben Robinson 01480 412107

© English Heritage



© English Heritage

SITE NAME:	Hall Close: a medieval and post-medieval hall complex south of Dovecote Lane, with dovecote, gardens, fishponds, churchyard and cultivation remains, Aubourn Haddington and South Hykeham				
DESIGNATION:	Scheduled Monument	LIST ENTRY NUMBER:	1021080		
CONDITION:	Generally unsatisfactory with major localised problems	TREND:	Declining		
PRINCIPAL VULNERABILITY:	Natural erosion - extensive	NEW ENTRY?:	No		
OWNER TYPE:	NER TYPE: Private		Ben Robinson 01480 412107		
SITE NAME:	Haverholme Priory, Ewerby and Evedon				
DESIGNATION:	Scheduled Monument, 3 LBs	LIST ENTRY NUMBER:	1004984		
CONDITION:	Extensive significant problems	TREND:	Declining		
PRINCIPAL VULNERABILITY:	Arable ploughing	NEW ENTRY ?:	No		
OWNER TYPE:	Private	CONTACT:	Ben Robinson 01480 412107		

PRIORITY CATEGORIES

Immediate risk of further rapid deterioration or loss of fabric; no А

D

Е

use).

solution agreed. Immediate risk of further rapid deterioration or loss of fabric; в solution agreed but not yet implemented.

C Slow decay; no solution agreed.

Slow decay; solution agreed but F not yet implemented.

Under repair or in fair to good repair, but no user identified; or under threat of vacancy with no obvious new user (applicable only to buildings capable of beneficial

Repair scheme in progress and (where applicable) end use or user identified; functionally redundant buildings with new use agreed but not yet implemented.

NOTE Last year's priority category is shown in brackets, otherwise 'New entry' is noted.

ABBREVIATIONS

CA

- LB LPA
- Conservation Area Listed Building Local Planning Authority National Park
- NP RPG Registered Park and Garden Scheduled Monument
- SM

UA Unitary Authority WHS World Heritage Site

HERITAGE AT RISK 2013 / EAST MIDLANDS / NORTH KESTEVEN / SOUTH HOLLAND

SITE NAME:	Settlement site 650yds (600m) east of Holme Hous	se, Heckington	
DESIGNATION:	Scheduled Monument	LIST ENTRY NUMBER:	1004927
CONDITION:	Extensive significant problems	TREND:	Declining
PRINCIPAL VULNERABILITY:	Arable ploughing	NEW ENTRY?:	No
OWNER TYPE:	Private	CONTACT:	Ben Robinson 01480 412107
SITE NAME:	Roman villa west of Hill Holt Farm, Norton Disney	,	
DESIGNATION:	Scheduled Monument	LIST ENTRY NUMBER:	1005018
CONDITION:	Extensive significant problems	TREND:	Declining
PRINCIPAL VULNERABILITY:	Arable ploughing	NEW ENTRY?:	No
OWNER TYPE:	Private	CONTACT:	Ben Robinson 01480 412107
SITE NAME:	Butt Mound bowl barrow, Butt Lees, Silk Willough	by	
DESIGNATION:	Scheduled Monument	LIST ENTRY NUMBER:	1018899
CONDITION:	Generally unsatisfactory with major localised problems	TREND:	Declining
PRINCIPAL VULNERABILITY:	Arable clipping	NEW ENTRY?:	No
OWNER TYPE:	Private	CONTACT:	Ben Robinson 01480 412107
SITE NAME:	Folk Moot bowl barrow, Butt Lees, Silk Willoughby	/	
DESIGNATION:	Scheduled Monument	LIST ENTRY NUMBER:	1018900
CONDITION:	Generally unsatisfactory with major localised problems	TREND:	Declining
PRINCIPAL VULNERABILITY:	Arable clipping	NEW ENTRY?:	No
OWNER TYPE:	Private	CONTACT:	Ben Robinson 01480 412107
SITE NAME:	Silk Willoughby village cross, Silk Willoughby		
DESIGNATION:	Scheduled Monument, LB grade II	LIST ENTRY NUMBER:	1009234
CONDITION:	Generally satisfactory but with significant localised problems	TREND:	Declining
PRINCIPAL VULNERABILITY:	Natural erosion - extensive	NEW ENTRY?:	No
OWNER TYPE:	Local authority	CONTACT:	Ben Robinson 01480 412107
SITE NAME:	Silkby Chapel remains, Butt Lees, Silk Willoughby		
DESIGNATION:	Scheduled Monument	LIST ENTRY NUMBER:	1018901
CONDITION:	Generally unsatisfactory with major localised problems	TREND:	Declining
	pi cereine		
PRINCIPAL VULNERABILITY:	Arable ploughing	NEW ENTRY ?:	No
		NEW ENTRY?: CONTACT:	No Ben Robinson 01480 412107

SOUTH HOLLAND

	SITE NAME:	Crowland Manor, 5, East Street, Crowland	Former Manor, 1690, with mid C18 additions possibly by William Sands the younger of Spalding. Limestone ashlar
	DESIGNATION:	Listed Building grade II*, CA	north front and red brick south front with ashlar dressings. Some works undertaken internally but external repair work
	CONDITION:	Poor	appears incomplete. Missing stone slates from part of the roof has led to water ingress. Brickwork bulging, but
	OCCUPANCY:	Occupied/in use	structural condition uncertain.
	PRIORITY CATEGORY:	A (A)	
	OWNER TYPE:	Other not for profit group	
	LIST ENTRY NUMBER:	1359273	Contact: Ben Robinson 01480 412107

© English Heritage

PRIORITY CATEGORIES

- C Slow decay; no solution agreed.
- A Immediate risk of further rapid deterioration or loss of fabric; no solution agreed.
 B Immediate risk of further rapid deterioration or loss of fabric; solution agreed but not yet implemented.
 C Slow decay: no solution agreed.
 D Slow decay; solution agreed but F not yet implemented.
 C Slow decay: no solution agreed.
 D Slow decay; solution agreed but F not yet implemented.
 D Slow decay; solution agreed but not yet implemented.
 D Slow decay; solution agreed but F not yet implemented.
 D Slow decay; solution agreed but not yet implemented.
 D Slow decay; solution agreed but not yet implemented.
 D Slow decay; solution agreed but not yet implemented. use).
 - Repair scheme in progress and (where applicable) end use or user identified; functionally redundant buildings with new use agreed but not yet implemented.
- NOTE Last year's priority category is shown in brackets, otherwise 'New entry' is noted.

- Conservation Area Listed Building Local Planning Authority National Park Registered Park and Garden Scheduled Monument
- CA Conservation Area LB Listed Building LPA Local Planning Authon NP National Park RPG Registered Park and 0 SM Scheduled Monumen UA Unitary Authority WHS World Heritage Site

HERITAGE AT RISK 2013 / EAST MIDLANDS / SOUTH HOLLAND

	SITE NAME:	Sneaths Mill, Lutton Gowts, Lutton	Octagonal brick tower windmill, 1779. Unique in Lincolnshire and the oldest surviving tower mill in the
	DESIGNATION:	Listed Building grade I	county. Ceased to work in the 1930s and emergency repairs carried out in 1992. Urgent repairs to make the
	CONDITION:	Fair	building weathertight and secure were completed in 2011 with English Heritage grant aid and support from other
	OCCUPANCY:	Vacant/not in use	sources.
	PRIORITY CATEGORY:	E (E)	
1 5 MA	OWNER TYPE:	Charity (heritage)	
	LIST ENTRY NUMBER:	1064530	Contact: Ben Robinson 01480 412107

© English Heritage

© English Heritage



House, C17 refronted in the C18 and incorporating SITE NAME: Old office block of Land Settlement Association, Mallard medieval monastic ruins. Stands within an area of intensive market gardens with no curtilage. Suffering serious structural damage. Urgent works were carried out in 2004, Road, Low Fulney, Spalding DESIGNATION: Listed Building grade II* underwritten by English Heritage grant aid. In 2008 permission was granted to build glasshouses near to the CONDITION: Very bad building, further restricting the curtilage. OCCUPANCY: Vacant/not in use PRIORITY CATEGORY: A (A) OWNER TYPE: Private LIST ENTRY NUMBER: 1359567 Contact: Ben Robinson 01480 412107

	SITE NAME:	Church of St Mary, Barrier Bank, Cowbit	Parish church c1380, tower built and nave extended 1480- 86, restored 1882. West tower has significant historic lean,
	DESIGNATION:	Listed Place of Worship grade I	but no evidence yet of continuing movement. Tower roof in poor condition, with water leaks evident in tower
	CONDITION:	Poor	base/ceiling. Porch roof needs replacing, as there is potential for water ingress.
	PRIORITY CATEGORY:	A (A)	
	OWNER TYPE:	Religious organisation	
	LIST ENTRY NUMBER:	1064482	Contact: Ben Robinson 01480 412107

© English Heritage

	SITE NAME:	The Abbey Church of our Lady, St Bartholomew and St Guthlac, Abbey Walk, Crowland	Crowland Abbey was founded in the early C8, commemorating the site of St Guthlac's hermitage. It was re-founded as a Benedictine Abbey in the mid-C10. The
	DESIGNATION:	Listed Place of Worship grade I, SM, CA	Abbey church is now a parish church with substantial ruins to its south side. Repairs on the parish church roof have recently been completed. However, the ruined nave, with
	CONDITION:	Poor	its important west front, is deteriorating. Falling masonry has caused safety concerns.
	PRIORITY CATEGORY:	B (D)	has caused safety concerns.
	OWNER TYPE:	Religious organisation	
© English Heritage	LIST ENTRY NUMBER:	1064550	Contact: Ben Robinson 01480 412107
	SITE NAME:	Church of Holy Trinity, Hillgate, Gedney Hill	Parish church dating from the late C14 and mid C15, restored by James Fowler of Louth in the 1870s. The
	DESIGNATION:	Listed Place of Worship grade II*	church is unusual for Lincolnshire for its internal timber frame and fine timber nave arcades. There are deeply
	CONDITION:	Poor	eroded sections of pointing to the tower, decay to structural timbers to the tower roof and water ingress via
	PRIORITY CATEGORY:	C (C)	the tower roof covering.

Religious organisation

||4677|

© English Heritage

PRIORITY CATEGORIES

- Immediate risk of further rapid deterioration or loss of fabric; no А
- solution agreed. Immediate risk of further rapid deterioration or loss of fabric; в solution agreed but not yet implemented.
- C Slow decay; no solution agreed.
- Slow decay; solution agreed but F not yet implemented.

OWNER TYPE:

D

Е

LIST ENTRY NUMBER:

Under repair or in fair to good repair, but no user identified; or under threat of vacancy with no obvious new user (applicable only to buildings capable of beneficial use).

Repair scheme in progress and (where applicable) end use or user identified; functionally redundant buildings with new use agreed but not yet implemented.

NOTE Last year's priority category is shown in brackets, otherwise 'New entry' is noted.

Contact: Ben Robinson 01480 412107

- CA
- LB LPA
- Conservation Area Listed Building Local Planning Authority National Park NP RPG
 - Registered Park and Garden Scheduled Monument
- SM
- UA Unitary Authority WHS World Heritage Site

HERITAGE AT RISK 2013 / EAST MIDLANDS / SOUTH HOLLAND

A A A	SITE NAME:	Broad Street Methodist Church and attached Sunday School, Broad Street, Spalding	Methodist church, built by F Boreham in 1887. The attached Sunday School serves as a church hall and provides services to the wider community. Red brick
	DESIGNATION:	Listed Place of Worship grade II, CA	construction with ashlar dressings and decorative banding The extensive slate roofs have been considerably tingled indicating widespread nail fatigue. Re-roofing is now
	CONDITION:	Poor	urgently required. Water ingress elsewhere has damaged interior plaster work, brickwork and stonework. Some
	PRIORITY CATEGORY:	F (B)	structural damage to the south east end of the churc
DI EITR	OWNER TYPE:	Religious organisation	Repair Grant for Places of Worship was offered in March 2012 and repairs are now on site.
© English Heritage	LIST ENTRY NUMBER:	1067614	Contact: Ben Robinson 01480 412107

	SITE NAME:	Church of St Paul, Holbeach Road, Spalding	A large Victorian church on the edge of Spalding, c1878, and designed by George Gilbert Scott in the Early English
	DESIGNATION:	Listed Place of Worship grade I	Gothic style. The roof coverings are showing signs of failure and there has been water ingress as a result. The roof
	CONDITION:	Poor	coverings now need replacement. A Repair Grant for Places of Worship was offered in March 2013 and repairs
	PRIORITY CATEGORY:	D (New entry)	to several roofs is anticipated to commence in the summer
	OWNER TYPE:	Religious organisation	of 2014.
	LIST ENTRY NUMBER:	1306702	Contact: Ben Robinson 01480 412107

© English Heritage

A	SITE NAME:	Church of St Mary, Main Street, Weston	Church dating from 1170, much modified in the late C12 and C13. Primarily early English in style with fine interior.
	DESIGNATION:	Listed Place of Worship grade I	The nave and chancel roofs require urgent repair due to failure of the coverings. A Repair Grant for Places of
	CONDITION:	Very bad	Worship was awarded in December 2010. Repairs are due to be completed in 2013.
	PRIORITY CATEGORY:	F (D)	
	OWNER TYPE:	Religious organisation	
	LIST ENTRY NUMBER:	1064475	Contact: Ben Robinson 01480 412107

© English Heritage

SITE NAME:	Settlement north east of Whitebread Farm, Crow	land	
DESIGNATION:	Scheduled Monument	LIST ENTRY NUMBER:	1004978
CONDITION:	Extensive significant problems	TREND:	Declining
PRINCIPAL VULNERABILITY:	Arable ploughing	NEW ENTRY?:	No
OWNER TYPE:	Private	CONTACT:	Ben Robinson 01480 412107
SITE NAME:	Settlement north of The Parks, Deeping St. Nichol	as	
DESIGNATION:	Scheduled Monument	LIST ENTRY NUMBER:	1004980
CONDITION:	Extensive significant problems	TREND:	Declining
PRINCIPAL VULNERABILITY:	Arable ploughing	NEW ENTRY?:	No
OWNER TYPE:	Private	CONTACT:	Ben Robinson 01480 412107
SITE NAME:	Settlement south west of The Parks, Deeping St. N	Nicholas	
DESIGNATION:	Scheduled Monument	LIST ENTRY NUMBER:	1004981
CONDITION:	Extensive significant problems	TREND:	Declining
PRINCIPAL VULNERABILITY:	Arable ploughing	NEW ENTRY?:	No
OWNER TYPE:	Private	CONTACT:	Ben Robinson 01480 412107

PRIORITY CATEGORIES

Immediate risk of further rapid deterioration or loss of fabric; no А

- Immediate risk of further rapid deterioration or loss of fabric; solution agreed but not yet В
- implemented. C Slow decay; no solution agreed.

 D Slow decay; solution agreed but F not yet implemented.
 E Under repair or in fair to good repair, but no user identified; or under threat of vacancy with no obvious new user (applicable only to buildings capable of beneficial use) use).

Repair scheme in progress and (where applicable) end use or user identified; functionally redundant buildings with new use agreed but not yet implemented.

NOTE Last year's priority category is shown in brackets, otherwise 'New entry' is noted.

- CA Conservation Area LB Listed Building LPA Local Planning Authon NP National Park RPG Registered Park and 0 SM Scheduled Monumen UA Unitary Authority WHS World Heritage Site

 - Conservation Area Listed Building Local Planning Authority National Park Registered Park and Garden Scheduled Monument

HERITAGE AT RISK 2013 / EAST MIDLANDS / SOUTH HOLLAND / SOUTH KESTEVEN

SITE NAME:

DESIGNATION:

CONDITION:

OCCUPANCY:

OWNER TYPE:

PRIORITY CATEGORY:

site name:	Settlement south east of Lower Delgate Farm, V	Veston	
DESIGNATION:	Scheduled Monument	LIST ENTRY NUMBER:	1002945
CONDITION:	Extensive significant problems	TREND:	Declining
PRINCIPAL VULNERABILITY:	Arable ploughing	NEW ENTRY?:	No
OWNER TYPE:	Private	CONTACT:	Ben Robinson 01480 412107
site name:	Dawsmere, Gedney		
DESIGNATION:	Conservation Area, 3 LBs	NEW ENTRY?:	No
CONDITION:	Very bad	TREND:	Deteriorating significantly
VULNERABILITY:	High	CONTACT:	Paul Jackson (LPA) 01775 761161
SITE NAME:	Long Sutton		
DESIGNATION:	Conservation Area, 29 LBs	NEW ENTRY ?:	No
CONDITION:	Very bad	TREND:	No significant change
VULNERABILITY:	Medium	CONTACT:	Paul Jackson (LPA) 01775 761161

SOUTH KESTEVEN

	SITE NAME:	Angel and Royal Hotel, High Street, Grantham	Medieval inn dating from C15 with substantial C18 additions at the rear. Currently in use as a hotel, much of
	DESIGNATION:	Listed Building grade I, CA	the ornately decorated stone frontage has suffered severe corrosion, and many of the corniced figures are now
	CONDITION:	Fair	unrecognisable or missing. The building is otherwise in good condition.
	OCCUPANCY:	Occupied/in use	2003 contaition
	PRIORITY CATEGORY:	C (C)	
	OWNER TYPE:	Commercial company	
lish Heritage	LIST ENTRY NUMBER:	1062486	Contact: Ben Robinson 01480 412107

Bridge over lake, Grantham

Listed Building grade II*, RPG

Road, Harlaxton

Religious organisation

grade II*

Poor

N/A

A (A)



© English Heritage

© Englis



© English Heritage

-5-C	LIST ENTRY NUMBER:	1187968	Contact: Ben Robinson 01480 412107
	SITE NAME:	Ornamental garden steps 50 metres south west of Harlaxton Manor, Grantham Road, Harlaxton	Ornamental garden steps, 1838-1844, situated in the early C19 formal gardens to the south west of the house. Retaining wall in poor condition. Steps are sound although some rebedding needed. Repointing needed for open
China China	DESIGNATION:	Listed Building grade II*, RPG grade II*	joints. Significant erosion of detail. Condition survey undertaken with English Heritage grant aid.
THE LA	CONDITION:	Poor	
	OCCUPANCY:	N/A	
ige	PRIORITY CATEGORY:	C (C)	
	OWNER TYPE:	Educational (independent)	
	LIST ENTRY NUMBER:	1236717	Contact: Ben Robinson 01480 412107

PRIORITY CATEGORIES

- Immediate risk of further rapid deterioration or loss of fabric; no А
- solution agreed. Immediate risk of further rapid deterioration or loss of fabric; В solution agreed but not yet implemented.
- C Slow decay; no solution agreed.
- Slow decay; solution agreed but F not yet implemented.

D

Е

Under repair or in fair to good repair, but no user identified; or under threat of vacancy with no obvious new user (applicable only to buildings capable of beneficial use).

Repair scheme in progress and (where applicable) end use or user identified; functionally redundant buildings with new use agreed but not yet implemented.

NOTE Last year's priority category is shown in brackets, otherwise 'New entry' is noted.

Circa 1822-1838. Impressive stone bridge over lake:

important part of the historic landscape. Several balusters missing and vegetation growing out of parapets. Evidence of severe frost shattering and crumbling stonework.

- CA LB
- LPA
- Conservation Area Listed Building Local Planning Authority National Park NP RPG
 - Registered Park and Garden Scheduled Monument
- SM
- UA Unitary Authority WHS World Heritage Site

	SITE NAME:	Railway tunnel attached to Harlaxton Manor, Grantham Road, Harlaxton	Curved brick viaduct containing a narrow gauge railway for supplying the service courtyard, 1838-1844. Part repaired; screen wall and platform remain in derelict state. Conditio survey undertaken. Further brickwork and masonry repair
1 El	DESIGNATION:	Listed Building grade I, RPG grade II*	and repointing is needed.
	CONDITION:	Poor	
	OCCUPANCY:	N/A	
Service States	PRIORITY CATEGORY:	C (C)	
English Heritage	OWNER TYPE:	Educational (independent)	
	LIST ENTRY NUMBER:	1298440	Contact: Ben Robinson 01480 412107
	SITE NAME:	Walls, steps and gazebos south west of forecourt at Harlaxton Manor, Grantham Road, Harlaxton	Walls, steps and gazebos, 1838-1854, situated in the early C19 formal gardens to the south west of the house. Gazebo to south west in very bad condition; gate piers and ironwork to south west lower lawn also in very bad
	DESIGNATION:	Listed Building grade I, RPG grade II*	condition. Other structures in poor condition. Condition survey undertaken with English Heritage grant aid. Further monitoring being carried out with a view to phasing repair.
	CONDITION:	Poor	
	OCCUPANCY:	N/A	
	PRIORITY CATEGORY:	C (C)	
© English Heritage	OWNER TYPE:	Educational (independent)	
	LIST ENTRY NUMBER:	1187969	Contact: Ben Robinson 01480 412107
	SITE NAME:	Greyfriars Gate, Stamford	Part late CI4 or early CI5, restored with substantial
	DESIGNATION:	Scheduled Monument, LB grade II, CA	additions, late C19. The lodges and chamber are no lo used. Some evidence of historic structural movement visible. The chamber over the arch and south lodges h
	CONDITION:	Poor	suffered water ingress. North lodge roof has decayed beyond repair. Minor repair works completed, major
	OCCUPANCY:	Vacant/not in use	repairs due to commence in 2013. Discussions have taken
	PRIORITY CATEGORY:	E (C)	place to investigate possible uses.
	OWNER TYPE:	Health authority	
D English Heritage	LIST ENTRY NUMBER:	1004973	Contact: Ben Robinson 01480 412107
	SITE NAME:	Seats, balustrades and terraces to east of Stoke Rochford Hall, Stoke Rochford	Seats, balustrades and terraces to the east of Stoke Rochford Hall. 1841-45, by William Burn. The low level solid panelled terrace walls are in poor condition. Rusting
	DESIGNATION:	Listed Building grade I, RPG grade II*	ironwork cramps are blowing and jacking up the stonework. The capping is deteriorating due to frost damage. The damage is progressive and accelerating. Som
	CONDITION:	Poor	balusters have been lost.
	OCCUPANCY:	N/A	
A A A A A A A A A A A A A A A A A A A	PRIORITY CATEGORY:	A (A)	
🕽 English Heritage	OWNER TYPE:	Unknown	
	LIST ENTRY NUMBER:	1360353	Contact: Ben Robinson 01480 412107
	SITE NAME:	Church of St Thomas a Becket, Manor Road, Burton Coggles	Small parish church with C12 plus early C13, C14 and C17 work. Restoration of 1874. Significant damage to roof of
* A Z	DESIGNATION:	Listed Place of Worship grade I, CA	north aisle leaving it with temporary covers and unstable parapet masonry. Risk from water ingress through north aisle roof. Water ingress also to abutment of tower wall
	CONDITION:	Very bad	and clerestory. High level masonry in need of repair, with some evidence of movement in tower masonry. Glazing in
	PRIORITY CATEGORY:	B (A)	poor condition. Heritage Lottery Fund repair grant offered
There is a second se	OWNER TYPE:	Religious organisation	in December 2012.
	LIST ENTRY NUMBER:	1317197	Contact: Ben Robinson 01480 412107
🛛 English Heritage			

- A infinitedate task of further rapid deterioration or loss of fabric; no solution agreed.
 B Immediate risk of further rapid deterioration or loss of fabric; solution agreed but not yet implemented.
 C Slow decay; no solution agreed.

- b) not yet implemented.
 E) Under repair or in fair to good repair, but no user identified; or under threat of vacancy with no obvious new user (applicable only to buildings capable of beneficial use) use).
- (where applicable) end use or user identified; functionally redundant buildings with new use agreed but not yet implemented.
- Last year's priority category is shown in brackets, otherwise 'New entry' is noted.

- LB
 Listed Building

 LPA
 Local Planning Authority

 NP
 National Park

 RPG
 Registered Park and Garden

 SM
 Scheduled Monument

 UA
 Unitary Authority

 WHS
 World Heritage Site

SITE NAME:

DESIGNATION:

CONDITION:

OWNER TYPE:

PRIORITY CATEGORY:

LIST ENTRY NUMBER:

CA

Poor

A (A)

1168300

Religious organisation

	SITE NAME:	Parish Church of St Vincent, Church Lane, Caythorpe	Parish church with work dating from the C13, C14, C16, C17 and C18 and an 1860 addition and restoration by Sir
	DESIGNATION:	Listed Place of Worship grade I, CA	GG Scott. A well maintained church which is unusual in that it has a central arcade to the nave. There are leaks the nave and south transept roof that have not been cu following repeated patch repairing. The spire is open jointed and the top of the tower pinnacle recently fell. Rainwater goods require some work. A Repair Grant for
	CONDITION:	Poor	
	PRIORITY CATEGORY:	B (B)	
	OWNER TYPE:	Religious organisation	Places of Worship was offered in December 2011, repair work due to start on site autumn 2013.
	LIST ENTRY NUMBER:	1317320	Contact: Ben Robinson 01480 412107

© English Heritage



	SITE NAME:	Church of St Michael and All Angels, Main Street, Edenham	Parish church with C8, C12, C13, C15 and early C16 fabric, plus C19 work. Rainwater goods in need of repair.
	DESIGNATION:	Listed Place of Worship grade I	Significant risk of loss of historic fabric of chancel roof and risk to important monuments below from water ingress.
	CONDITION:	Poor	General masonry in good order but tower parapets and high level masonry are deeply open jointed and will require
	PRIORITY CATEGORY:	B (A)	repair. The porch barrel-vaulted plaster ceiling is dama
	OWNER TYPE:	Religious organisation	from water ingress. A Repair Grant for Places of Worship was offered in December 2012, with repairs due on site in
	LIST ENTRY NUMBER:	1146587	2014.
			Contact: Ben Robinson 01480 412107

© English Heritage



© English Heritage

	Grantham	Grantham, rises to 86m and is one of the most famous
DESIGNATION:	Listed Place of Worship grade I, CA	Lincolnshire landmarks. In 1947 when problems with the stability of the very top of the spire were noticed, the top 16ft was dismantled and replaced. It is now apparent that
CONDITION:	Very bad	the section below that is in distress, and this has been examined by steeplejacks, a structural engineer and the
PRIORITY CATEGORY:	B (New entry)	church architect. Iron cramps have rusted and expanded,
OWNER TYPE:	Religious organisation	causing the top of the spire to become displaced. A Repair Grant for Places of Worship has been offered and work is
LIST ENTRY NUMBER:	1062501	due to start in 2014.
		Contact: Ben Robinson 01480 412107
SITE NAME:	Church of St James, Church Street, Skillington	A church dating from the CII (with later alterations). There are problems with rising damp and the below-
	~	

Church of St Wulfram,

ground drainage system needs to be investigated. It is Listed Place of Worship grade I, possible that part of the nave requires re-roofing, and the north aisle and south transept/chapel and porch roof coverings require repair.

Contact: Ben Robinson 01480 412107

The steeple of St Wulfram's, known as the Glory of

© English Heritage



SITE NAME:	Church of St Michael and All Angels, Main Street, Uffington	The church dates to c1200 with alterations in the C13, C14 and C15, followed by a substantial restoration in the 1860s
DESIGNATION:	Listed Place of Worship grade I, CA	by Edward Browning of Stamford. The C15 Casewick Chapel is to the north. The north chapel and chancel needs re-roofing, and works to the organ loft and porch are
CONDITION:	Fair	required. A Repair Grant for Places of Worship was offered in December 2011 and work is due to be
PRIORITY CATEGORY:	F (B)	completed in 2013.
OWNER TYPE:	Religious organisation	
LIST ENTRY NUMBER:	1062590	Contact: Ben Robinson 01480 412107

© English Heritage

PRIORITY CATEGORIES

- Immediate risk of further rapid deterioration or loss of fabric; no А
- solution agreed. Immediate risk of further rapid deterioration or loss of fabric; В solution agreed but not yet implemented.
- C Slow decay; no solution agreed.

D

Е

Slow decay; solution agreed but F not yet implemented. Under repair or in fair to good repair, but no user identified; or under threat of vacancy with no obvious powy user (coplicable only obvious new user (applicable only to buildings capable of beneficial use).

Repair scheme in progress and (where applicable) end use or user identified; functionally redundant buildings with new use agreed but not yet implemented.

NOTE Last year's priority category is shown in brackets, otherwise 'New entry' is noted.

- CA
- LB LPA
- Conservation Area Listed Building Local Planning Authority National Park NP RPG
- Registered Park and Garden Scheduled Monument SM
- UA Unitary Authority WHS World Heritage Site

	SITE NAME:	Church of St James, Village Street, Woolsthorpe By Belvoir	Church, 1847 by GG Place of Nottingham. Built in the early C14 style on the site of the former St Mary's Chapel of
	DESIGNATION:	Listed Place of Worship grade II, CA	Ease. Has suffered problems associated with structural movement. The floor and pew platforms have subsided and the north aisle arcade exhibits cracks. Evidence of
	CONDITION:	Very bad	timber decay and failing plaster work, water ingress at junction of the roofs with gables. A Repair Grant for Pl
	PRIORITY CATEGORY:	D (D)	of Worship was offered in March 2012 and project
	OWNER TYPE:	Religious organisation	development activities continue.
	LIST ENTRY NUMBER:	1168645	Contact: Ben Robinson 01480 412107
ch Horitago			

© English Heritage

Sh

SITE NAME:	Roman marching camp, Ancaster			
DESIGNATION:	Scheduled Monument LIST ENTRY NUMBER: 1004958			
CONDITION:	Extensive significant problems	TREND:	Declining	
PRINCIPAL VULNERABILITY:	Arable ploughing	NEW ENTRY?:	No	
OWNER TYPE:	Private	CONTACT:	Ben Robinson 01480 412107	
site name:	Dovecote at Barholm Old Hall, Barholm and Sto	we		
DESIGNATION:	Scheduled Monument, LB grade II*, CA	LIST ENTRY NUMBER:	1018683	
CONDITION:	Generally unsatisfactory with major localised problems	TREND:	Declining	
PRINCIPAL VULNERABILITY:	Collapse	NEW ENTRY?:	No	
OWNER TYPE:	Private	CONTACT:	Ben Robinson 01480 412107	
SITE NAME:	Bronze Age saltern, Billingborough			
DESIGNATION:	Scheduled Monument	LIST ENTRY NUMBER:	1004961	
CONDITION:	Generally unsatisfactory with major localised problems	TREND:	Declining	
PRINCIPAL VULNERABILITY:	Animal burrowing - moderate	NEW ENTRY?:	No	
OWNER TYPE:	Private	CONTACT:	Ben Robinson 01480 412107	
site name:	Roman site, Priors Meadow, Deeping St. James			
DESIGNATION:	Scheduled Monument	LIST ENTRY NUMBER:	1004985	
CONDITION:	Extensive significant problems	TREND:	Declining	
PRINCIPAL VULNERABILITY:	Arable ploughing	NEW ENTRY?:	No	
OWNER TYPE:	Private	CONTACT:	Ben Robinson 01480 412107	
SITE NAME:	Five barrows north west of Heath Farm, Great F	onton		
DESIGNATION:	Scheduled Monument	LIST ENTRY NUMBER:	1004998	
CONDITION:	Extensive significant problems	TREND:	Declining	
PRINCIPAL VULNERABILITY:	Arable ploughing	NEW ENTRY?:	No	
OWNER TYPE:	Private	CONTACT:	Ben Robinson 01480 412107	
SITE NAME:	Settlement site at Greatford, Greatford / Barhol	m and Stowe		
DESIGNATION:	Scheduled Monument	LIST ENTRY NUMBER:	1004957	
CONDITION:	Extensive significant problems	TREND:	Declining	
PRINCIPAL VULNERABILITY:	Arable ploughing	NEW ENTRY?:	No	
OWNER TYPE: Private CONTACT: Ben Robinson 014		Ben Robinson 01480 412107		

PRIORITY CATEGORIES

Immediate risk of further rapid deterioration or loss of fabric; no А

- B Immediate risk of further rapid deterioration or loss of fabric; solution agreed.
 C Slow decay; no solution agreed.

 D Slow decay; solution agreed but F not yet implemented.
 E Under repair or in fair to good repair, but no user lidentified; or under threat of vacancy with no obvious new user (applicable only to buildings capable of beneficial use) use).

Repair scheme in progress and (where applicable) end use or user identified; functionally redundant buildings with new use agreed but not yet implemented.

NOTE Last year's priority category is shown in brackets, otherwise 'New entry' is noted.

- CA Conservation Area LB Listed Building LPA Local Planning Authon NP National Park RPG Registered Park and 0 SM Scheduled Monumen UA Unitary Authority WHS World Heritage Site

 - Conservation Area Listed Building Local Planning Authority National Park Registered Park and Garden Scheduled Monument

HERITAGE AT RISK 2013 / EAST MI	DLANDS / SOUTH RES	TEVEN			
SITE NAME:	Settlement site e	ast of Greatford village, Greatford	l / Barholm and Sto	we	
DESIGNATION:	Scheduled Monur	ment	LIST ENTRY NUMBER:	1004934	
CONDITION:	Extensive significa	ant problems	TREND:	Declining	
PRINCIPAL VULNERABILITY:	Arable ploughing		NEW ENTRY ?:	No	
OWNER TYPE:	Private		CONTACT:	Ben Robinson 01480 412107	
ITE NAME:	Settlement betwe	een Long Drove and Dowsby Dra	in, Rippingale		
DESIGNATION:	Scheduled Monur	ment	LIST ENTRY NUMBER:	1004977	
ONDITION:	Extensive significa	ant problems	TREND:	Declining	
RINCIPAL VULNERABILITY:	Arable ploughing		NEW ENTRY?:	No	
WNER TYPE:	Private		CONTACT:	Ben Robinson 01480 412107	
ITE NAME:	Settlement betwe	een Rippingale Running Dike and I	ong Drove, Rippin	gale	
DESIGNATION:	Scheduled Monur	ment	LIST ENTRY NUMBER:	1004976	
CONDITION:	Extensive signification	ant problems	TREND:	Declining	
RINCIPAL VULNERABILITY:	Arable ploughing		NEW ENTRY?:	No	
DWNER TYPE:	Private		CONTACT:	Ben Robinson 01480 412107	
SITE NAME:	Site of Cistercian	grange, Ropsley and Humby			
DESIGNATION:	Scheduled Monur	ment	LIST ENTRY NUMBER:	1005038	
CONDITION:	Extensive signification	ant problems	TREND:	Declining	
RINCIPAL VULNERABILITY:	Arable ploughing		NEW ENTRY?:	No	
OWNER TYPE:	Private		CONTACT:	Ben Robinson 01480 412107	
ITE NAME:	Causewayed cam	np, Uffington			
DESIGNATION:	Scheduled Monur	ment	LIST ENTRY NUMBER:	1004938	
CONDITION:	Extensive signification	ant problems	TREND:	Declining	
RINCIPAL VULNERABILITY:	Arable ploughing		NEW ENTRY?:	No	
OWNER TYPE:	Private		CONTACT:	Ben Robinson 01480 412107	
ITE NAME:	Barrow south we	est of Stroxton, on parish bounda	ry, Wyville cum Hu	ngerton / Little Ponton and Stroxton	
DESIGNATION:	Scheduled Monur	nent	LIST ENTRY NUMBER:	1004999	
CONDITION:	Generally unsatist problems	factory with major localised	TREND:	Declining	
PRINCIPAL VULNERABILITY:	Arable ploughing		NEW ENTRY?:	No	
OWNER TYPE:	Private		CONTACT:	Ben Robinson 01480 412107	
	SITE NAME:	Harlaxton Manor, Harlaxton	A mid C19 prospective park and gardens with		
States The	DESIGNATION: Registered Park and Garden		contemporary Jacobean/Baroque garden buildings, w kitchen garden and house. Split management of lands		



© English Heritage

grade II*, 17 LBs and conversion of house and gardens to institutional use, deterioration of built features (buildings at risk) and parkland. Ongoing benefit of English Heritage secular grant Generally satisfactory but with CONDITION: significant localised problems aid. VULNERABILITY: High TREND: Declining NEW ENTRY ?: No OWNER TYPE: Local authority, multiple owners LIST ENTRY NUMBER: 1000982

Contact: Ben Robinson 01480 412107

PRIORITY CATEGORIES

- Immediate risk of further rapid deterioration or loss of fabric; no А
- Immediate risk of further rapid deterioration or loss of fabric; solution agreed but not yet В implemented.
- C Slow decay; no solution agreed.
- Slow decay; solution agreed but F not yet implemented. Under repair or in fair to good repair, but no user identified; or under threat of vacancy with no obvious new user (applicable only to buildings capable of beneficial

D

Е

use).

Repair scheme in progress and (where applicable) end use or user identified; functionally redundant buildings with new use agreed but not yet implemented.

NOTE Last year's priority category is shown in brackets, otherwise 'New entry' is noted.

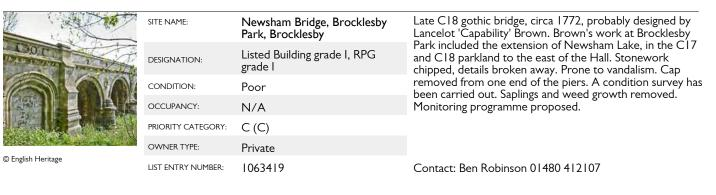
- CA
- LB LPA
- Conservation Area Listed Building Local Planning Authority National Park NP RPG
- Registered Park and Garden Scheduled Monument SM
- UA Unitary Authority WHS World Heritage Site

HERITAGE AT RISK 2013 / EAST MIDLANDS / SOUTH KESTEVEN / WEST LINDSEY

SITE NAME:	Grantham		
DESIGNATION:	Conservation Area, 156 LBs, 2 SMs	NEW ENTRY?:	No
CONDITION:	Very bad	TREND:	Improving
VULNERABILITY:	Low	CONTACT:	Kerry Walmsley (LPA) 01476 406 472

WEST LINDSEY

Ørage Ørage	SITE NAME:	Holgate Monument, Brocklesby Park, Brocklesby	Monument 1785, by James Wyatt. Set in C19 formal garden of Brocklesby Hall. The pedestal stone needs to be reset and there are minor cracks to the urn. Advice on
	DESIGNATION:	Listed Building grade I, RPG grade I	reset and there are minor cracks to the urn. Advice on repairs has been sought.
	CONDITION:	Fair	
	OCCUPANCY:	N/A	
	PRIORITY CATEGORY:	C (C)	
	OWNER TYPE:	Private	
	LIST ENTRY NUMBER:	1063417	Contact: Ben Robinson 01480 412107



dish Heritage	SITE NAME:	Newsham Lodge, Brocklesby Park, Brocklesby	Gate lodge to Brocklesby Park, early C19. Disused. Decay of stonework and details. Roof repairs have been carried
	DESIGNATION:	Listed Building grade II*, RPG grade I	out. Permissions obtained to restore to residential use.
	CONDITION:	Fair	
	OCCUPANCY:	Vacant/not in use	
	PRIORITY CATEGORY:	D (D)	
	OWNER TYPE:	Private	
	LIST ENTRY NUMBER:	1166070	Contact: Ben Robinson 01480 412107



© English Heritage

© Englis

SITE NAME: DESIGNATION: CONDITION: OCCUPANCY:	The Hermitage, Brocklesby Park, Brocklesby	A late C18 root house, located one kilometre to the south of Brocklesby Hall in a woodland belt. A rare survival			
	DESIGNATION:	Listed Building grade I, RPG grade I	nationally. Around 50% of the interior work has been lost. Condition survey undertaken, undergrowth cleared, external drainage provided and repairs to exterior		
	Fair	undertaken. Specification for repairs of internal features prepared.			
	N/A	prepared.			
	PRIORITY CATEGORY:	NRY: F(A)			
OWNER TYPE:	Private				
	LIST ENTRY NUMBER:	1063418	Contact: Ben Robinson 01480 412107		

PRIORITY CATEGORIES

Immediate risk of further rapid deterioration or loss of fabric; no А

- solution agreed. Immediate risk of further rapid deterioration or loss of fabric; в solution agreed but not yet implemented.
- C Slow decay; no solution agreed.
- Slow decay; solution agreed but F not yet implemented.

D

Е

Under repair or in fair to good repair, but no user identified; or under threat of vacancy with no obvious new user (applicable only to buildings capable of beneficial use).

Repair scheme in progress and (where applicable) end use or user identified; functionally redundant buildings with new use agreed but not yet implemented.

NOTE Last year's priority category is shown in brackets, otherwise 'New entry' is noted.

- CA LB
- LPA
- Conservation Area Listed Building Local Planning Authority National Park NP RPG
- Registered Park and Garden Scheduled Monument SM
- UA Unitary Authority WHS World Heritage Site

	SITE NAME:	Gateway, lodge and wall, Fillingham Castle, Ermine Street, Fillingham	Main gateway and entrance lodges to country house park. Known as Ermine Lodge, circa 1775. Battlemented Gothick style. The turret to the right hand lodge has missing
	DESIGNATION:	Listed Building grade II*, RPG grade II	stonework at the top and is in danger of further collapse. The screen wall at the far right is leaning inwards. The main lodge rooms in the turrets flanking the entrance arch are
	CONDITION:	Very bad	roofless with saplings growing inside.
	OCCUPANCY:	Vacant/not in use	
- All and a second second	PRIORITY CATEGORY:	A (A)	
© English Heritage	OWNER TYPE:	Private	
	LIST ENTRY NUMBER:	1309134	Contact: Ben Robinson 01480 412107

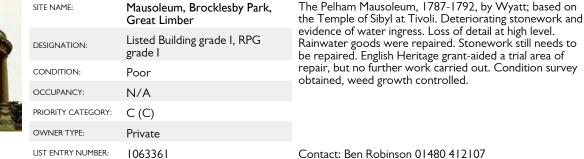


XA	SITE NAME:	Bridge over lakes at Norton Place, Norton Place, Glentham	Bridge, 1776 by John Carr. Parapet has collapsed and damage is occurring from tree roots; the sluice gate and	
	DESIGNATION:	Listed Building grade II*	weirs are blocked. Some trees have been removed but bridge continues to deteriorate. TCV (The Conservation	
	CONDITION:	Very bad	Volunteers) have retrieved pieces of the balustrade from the water.	
	OCCUPANCY:	N/A		
	PRIORITY CATEGORY:	A (A)		
	OWNER TYPE:	Private		
	LIST ENTRY NUMBER:	1165038	Contact: Ben Robinson 01480 412107	

© English Heritage

© English Heritage





	SITE NAME:	Gate, mounting block and wall, Kettlethorpe Hall, Hall Lane, Kettlethorpe	Gateway, CI4 with CI8 alterations. Eroded brickwork, repointing and repair required.
	DESIGNATION:	Listed Building grade II*	
	CONDITION:	Fair	
	OCCUPANCY:	N/A	
	PRIORITY CATEGORY:	C (C)	
	OWNER TYPE:	Private	
© English Heritage Archive	LIST ENTRY NUMBER:	47 72	Contact: Ben Robinson 01480 412107



	SITE NAME:	Gates and piers to Nettleham Hall, Hall Lane, Nettleham	Gate and gate piers, circa 1720. Attributed to Francis or William Smith of Warwick. Relocated from the demolished
	DESIGNATION:	Listed Building grade I	St Peter at Arches Church in Lincoln and once led to Nettleham Hall. Badly corroded ironwork, displaced
	CONDITION:	Very bad	stonework. Some Victorian railings have been stolen from the side walls. Damaged stonework.
	OCCUPANCY:	N/A	
	PRIORITY CATEGORY:	A (A)	
	OWNER TYPE:	Private	
	LIST ENTRY NUMBER:	1165868	Contact: Ben Robinson 01480 412107

© English Heritage

PRIORITY CATEGORIES

- Immediate risk of further rapid deterioration or loss of fabric; no А
- solution agreed. Immediate risk of further rapid deterioration or loss of fabric; В solution agreed but not yet implemented.
- C Slow decay; no solution agreed.
- Slow decay; solution agreed but F not yet implemented.

D

Е

Under repair or in fair to good repair, but no user identified; or under threat of vacancy with no obvious new user (applicable only to buildings capable of beneficial use).

Repair scheme in progress and (where applicable) end use or user identified; functionally redundant buildings with new use agreed but not yet implemented.

NOTE Last year's priority category is shown in brackets, otherwise 'New entry' is noted.

- CA LB
- LPA
- Conservation Area Listed Building Local Planning Authority National Park NP
- RPG Registered Park and Garden Scheduled Monument
- SM
- UA Unitary Authority WHS World Heritage Site

HERITAGE AT RISK 2013 / EAST M	idlands / West lind s	SEY	
F	SITE NAME:	Torksey Castle, Trent Side, Torksey	Remains of country house of 1560 slighted in the Civil Wa (west wall and part of south wall remain). Major structural
	DESIGNATION:	Scheduled Monument and Listed Building grade I	repairs were carried out in 1991 and a watching brief was maintained. The main structure appears stable but repairs to exposed brickwork required. Fabric and buried remains
All Ban	CONDITION:	Poor	under threat from vegetation growth. A condition survey has been carried out and options for repairs, access and interpretation are being investigated.
	OCCUPANCY:	N/A	
	PRIORITY CATEGORY:	C (C)	
	OWNER TYPE:	Other not for profit group	
) English Heritage	LIST ENTRY NUMBER:	1005056 and 1064079	Contact: Ben Robinson 01480 412107
THE	SITE NAME:	Torksey Viaduct over River Trent, Trent Side, Torksey	Tubular iron girder railway bridge and viaduct, 1849. Designed by John Fowler. The main span was strengthene
THE PARTY OF THE P	DESIGNATION:	Listed Building grade II*	in 1897. Disused since the closure of the line in 1959. The timber fenders remain in poor condition and there are
Balling	CONDITION:	Fair	signs of corrosion and staining.
VALE MEN	OCCUPANCY:	N/A	
	PRIORITY CATEGORY:	C (C)	
	OWNER TYPE:	Private	
D English Heritage	LIST ENTRY NUMBER:	1359456	Contact: Ben Robinson 01480 412107
	SITE NAME:	Church of St Cuthbert, Thorpe Lane, Brattleby	A parish church dating from CI I with alterations through the centuries, restored and partially rebuilt by James
DA. "	DESIGNATION:	Listed Place of Worship grade II*, CA	Fowler in 1885. Urgent repairs are required to the spire covering, the tower stonework is showing signs of damag and the tower gutter is inadequate. Parts of the tower
	CONDITION:	Poor	masonry have deeply eroded joints and eroded string
	PRIORITY CATEGORY:	F (D)	courses. A Repair Grant for Places of Worship was offere in December 2010. Repairs are nearing completion 2013.
	OWNER TYPE:	Religious organisation	
	LIST ENTRY NUMBER:	1063378	Contact: Ben Robinson 01480 412107
) English Heritage			
	SITE NAME:	Church of All Saints, Lincoln Road, Holton cum Beckering	Rural parish church. C13 origin and contributions of C14 and C15. Later C19 restorations by GG Scott. Rainwater
	DESIGNATION:	Listed Place of Worship grade I	goods in poor state. They are rusty, broken and have missing components. South slope of nave roof is tingled,
	CONDITION:	Poor	with some slipped slates. Some urgent repairs have been undertaken.
THE R. DOWNER	PRIORITY CATEGORY:	A (A)	
CERT AND	OWNER TYPE:	Religious organisation	
		1044025	

© English Heritage

SITE NAME:	Church of St Michael, East Torrington, Legsby	Victorian church of 1848-50 by SS Teulon. Widespread roof defects to all slated roofs, with nave requiring re-
DESIGNATION:	Listed Place of Worship grade II	roofing. The west elevation has widespread open joints. Some missing eaves stones to north of nave. Evidence of
CONDITION:	Very bad	water ingress internally.
PRIORITY CATEGORY:	A (A)	
OWNER TYPE:	Religious organisation	
LIST ENTRY NUMBER:	1359514	Contact: Ben Robinson 01480 412107
	DESIGNATION: CONDITION: PRIORITY CATEGORY: OWNER TYPE:	Torrington, Legsby DESIGNATION: Listed Place of Worship grade II CONDITION: Very bad PRIORITY CATEGORY: A (A) OWNER TYPE: Religious organisation

© English Heritage

PRIORITY CATEGORIES

Immediate risk of further rapid deterioration or loss of fabric; no А

- Immediate risk of further rapid deterioration or loss of fabric; solution agreed but not yet В implemented.
- C Slow decay; no solution agreed.

LIST ENTRY NUMBER:

1064035

 D Slow decay; solution agreed but F not yet implemented.
 E Under repair or in fair to good repair, but no user lidentified; or under threat of vacancy with no obvious new user (applicable only to buildings capable of beneficial use) use).

Repair scheme in progress and (where applicable) end use or user identified; functionally redundant buildings with new use agreed but not yet implemented.

NOTE Last year's priority category is shown in brackets, otherwise 'New entry' is noted.

Contact: Ben Robinson 01480 412107

- CA Conservation Area LB Listed Building LPA Local Planning Authon NP National Park RPG Registered Park and 0 SM Scheduled Monumen UA Unitary Authority WHS World Heritage Site Conservation Area Listed Building Local Planning Authority National Park Registered Park and Garden Scheduled Monument

ALX.	SITE NAME:	Church of St Margaret, Usselby, Osgodby	Two cell CI4 church, restored CI8 and CI9. Nave, chancel and west bellcote. Random rubble ironstone with
	DESIGNATION:	Listed Place of Worship grade II	gauged brick window arches, roofs are diminished random slate. Timber window frames, cast iron casements and
A	CONDITION:	Poor	plain leaded glazing. Numerous issues including ivy growth, blocked and slipped downpipes, localised defects and
	PRIORITY CATEGORY:	A (A)	cracks and broken glass. Roofs appear to be in good order but bellcote at risk of immediate loss.
	OWNER TYPE:	Religious organisation	but delicote at risk of immediate loss.
Town of the second	LIST ENTRY NUMBER:	1166119	Contact: Ben Robinson 01480 412107

© English Heritage

11	SITE NAME:	Church of St Lawrence and St George, School Lane, Springthorpe	A parish church dating to CII. Inadequate rusty rainwater goods and a poor drainage system have led to decay of historic fabric, evident in open joints, and frost-damaged
	DESIGNATION:	Listed Place of Worship grade I, CA	stonework at hopper locations. Evidence of rising damp through loss of detail to C12 inner south porch doorway. The slate roofs are being maintained but some slopes are
	CONDITION:	Poor	heavily 'tingled' indicating that extensive nail fatigue may be present and that roofs may require re-roofing.
All the second	PRIORITY CATEGORY:	C (C)	present and that roots may require re-rooming.
	OWNER TYPE:	Religious organisation	
© English Heritage	LIST ENTRY NUMBER:	1146616	Contact: Ben Robinson 01480 412107

	SITE NAME:	Church of St Peter, Main Street, Torksey	Church dating to the early CI3 with alterations in the late CI3 and CI6. Restored in the 1820s. The churchyard is
Miller and we are	DESIGNATION:	Listed Place of Worship grade II*	well maintained, with help from the local community. The tower roof covering requires replacement as water ingress
	CONDITION:	Poor	has caused decay of the boarding beneath. One of the principal roof members has been propped. The bell frame
	PRIORITY CATEGORY:	F (B)	is badly decayed. Damp penetration to the nave, aisle and
	OWNER TYPE:	Religious organisation	chancel due to flashing defects. Rainwater goods require overhaul and repair. A Repair Grant for Places of Worship
ALL THE ALL AND A	LIST ENTRY NUMBER:	1064078	was offered in December 2011 and repair works are due for completion in 2013.

© Diocese of Lincoln

Contact: Ben Robinson 01480 412107

SITE NAME:	D-shaped barrow and enclosure 250m east of New	Close Plantation,	Glentham
DESIGNATION:	Scheduled Monument	LIST ENTRY NUMBER:	1017333
CONDITION:	Extensive significant problems	TREND:	Declining
PRINCIPAL VULNERABILITY:	Arable ploughing	NEW ENTRY?:	No
OWNER TYPE:	Private	CONTACT:	Ben Robinson 01480 412107
SITE NAME:	Roman fort, Marton		
DESIGNATION:	Scheduled Monument	LIST ENTRY NUMBER:	1004935
CONDITION:	Extensive significant problems	TREND:	Declining
PRINCIPAL VULNERABILITY:	Arable ploughing	NEW ENTRY?:	No
OWNER TYPE:	Private	CONTACT:	Ben Robinson 01480 412107
SITE NAME:	Roman fort and camp, Newton on Trent		
DESIGNATION:	Scheduled Monument LIST ENTRY NUMBER: 1003608		1003608
CONDITION:	Extensive significant problems	TREND:	Declining
PRINCIPAL VULNERABILITY:	Arable ploughing	NEW ENTRY?:	No
OWNER TYPE:	Private	CONTACT:	Ben Robinson 01480 412107

PRIORITY CATEGORIES

Immediate risk of further rapid deterioration or loss of fabric; no А

- Immediate risk of further rapid deterioration or loss of fabric; solution agreed but not yet В
- implemented. C Slow decay; no solution agreed.

 D Slow decay; solution agreed but F not yet implemented.
 E Under repair or in fair to good repair, but no user lidentified; or under threat of vacancy with no obvious new user (applicable only to buildings capable of beneficial use) use).

Repair scheme in progress and (where applicable) end use or user identified; functionally redundant buildings with new use agreed but not yet implemented.

NOTE Last year's priority category is shown in brackets, otherwise 'New entry' is noted.

- CA Conservation Area LB Listed Building LPA Local Planning Authon NP National Park RPG Registered Park and 0 SM Scheduled Monumen UA Unitary Authority WHS World Heritage Site Conservation Area Listed Building Local Planning Authority National Park Registered Park and Garden Scheduled Monument

Control Contro Contro <th></th> <th></th> <th></th> <th></th>				
CONDITION-I Excensive significant problems TEND: Declining Minicipal VulnitAbilitY Arable ploughing Nov No Minicipal VulnitAbilitY Arable ploughing CONTACT: Ben Robinson 01480 412107 Ministram Ownby Roman settlement, Ownby / Fillingham Excensive significant problems TEND: Declining Scheduled Monument, part in RPG grade II TERM: NUMBER Declining Declining RENGENAL VULRENABUTY Arable ploughing No Declining CONTACT: Private Ownest TYPE No DECIMITOR: Scheduled Monument ULTERTX NUMBER 1013886 CONTACT: Scheduled Monument ULTERTX NUMBER 1013910 Excensive significant problems TEND: Declining CONTACT: Scheduled Monument ULTERTX NUMBER 1013901 Excensitio	SITE NAME:			
REBLICAL VULBERABLITY: Arable ploughing New XITTY: No CONVERT TYP: Private CONVERT TYP: Ben Robinson 01480 412107 CONVERT TYP: Ownby Roman sectlement, Ownby / Fillingham USTENTYX: HERE 1004922 CONVERT TYP: Scheduled Monument, part in RPG grade II USTENTYX: HERE No CONVERT TYP: Arable ploughing New XITTY: No CONVERT TYP: Arable ploughing No No CONVERT TYP: Arable ploughing No No CONVERT TYP: Arable ploughing No No CONVERT TYP: Private CONTACT: Ben Robinson 01480 412107 Stheduled Monument USTENTYN MERIEN No No CONVERT TYP: Private CONTACT: Ben Robinson 01480 412107 Stheduled Monument USTENTYN MERIEN No No CONVERT TYP: Private CONTACT: Ben Robinson 01480 412107 Stheduled Monument USTENTYN NARGEN 1013865 No CONVERT TYP: Private CONTACT: Ben Robinso				
DWNERTYPE: Private CONTACT: Ben Robinson 01480 412107 SREENANCEN Scheduled Monument, part in RPG grade II 181 HURY NUMPER 1004922 DESIGNATION Extensive significant problems 19883 Declining SREENANCEN Extensive significant problems 19883 Declining SREENANCEN Arable ploughing No CONTACT Ben Robinson 01480 412107 SREENANCEN Scheduled Monument UDT DRTW NUMBER 101 3886 Declining SREENANCEN Scheduled Monument UDT DRTW NUMBER No Declining SREENANCEN Scheduled Monument UDT DRTW NUMBER No Declining SREENANCEN Scheduled Monument IDT DRTW NUMBER No Declining SREENANCEN Scheduled Monument IDT DRTW NUMBER No Declining SREENANCEN Scheduled Monument IDT DRTW NUMBER Declining Declining SREENANCEN Scheduled Monument IDT DRTW NUMBER Declining Declining SREENANCEN Scheduled Monument UDT DRTW NUMBER D		- · ·		-
Designation Ownby Roman settlement, Ownby / Fillingham Designation Scheduled Monument, part in RPG grade II USER MATCR Declining CONDITION Extensive significant problems TREAD: Declining RIBICARLY MURRARUTT: Arable ploughing NEV ENTRY: No CONTACT: Ben Robinson 01480 412107 Arable ploughing NEV ENTRY: No CONTACT: Ben Robinson 01480 412107 Arable ploughing TEND: Declining CONTACT: Scheduled Monument ISET NURY: No CONTACT: Ben Robinson 01480 412107 Extensive significant problems Nev ENTRY: No Scheduled Monument ISET NURY: No Extensive significant problems Nev ENTRY: No SCHEduled Monument ISET NURY: No Extensive significant problems No SCHEduled Monument ISET NURY: No ISET NURY: No SCHEduled Monument ISET NURY: No ISET NURY: No SCHEduled Monument ISET NURY: No ISET NURY:				
Designation Scheduled Monument, part in RPG grade II LET ENTER MARKER 1004922 CONDITION Extensive significant problems TIRNE Declining REMARKAM MUNIFIERALITY: Arable ploughing NEW ENTER: No REMARKAM MUNIFIERALITY: Arable ploughing NEW ENTER: No Scheduled Monument CENTRACE: Ben Robinson 01480 412107 ENTERNALIC Ash Hill long barrow in Swinhope Park, Swinhope Declining ENTERNALIC Ash Hill long barrow in Swinhope Park, Swinhope Declining ENTERNALIC Ash Hill long barrow in Swinhope Park, Swinhope No ENTERNALIC Animal burrowing - moderate NEW ENTER: No ENTERNALIC Commonities significant problems TIRNE: Declining ENTERNALIC Commonities significant problems TIRNE: No ENTERNALIC Contract:: Ben Robinson 01480 412107 ENTERNALIC Contract:: Ben Robinson 01480 412107 ENTERNALIC Contract:: Ben Robinson 01480 412107 ENTERNALIC Animal burrowing - moderate NEW ENTER: No	OWNER TYPE:	Private	CONTACT:	Ben Robinson 01480 412107
Contention Extensive significant problems TREND: Deckning MARIGUAL VULNERARUTY: Arable ploughing New KH KR: No OWNER TIME: Arable ploughing CONTACE: Ben Robinson 01480.412107 THE MARE: Ash Hill long barrow in Swinhope Park, Swinhope Instrument Instrument Instrument Instrument Instrument Instrument Instrument Instrument Deckning Converse: Private Converse: Private Converse: No Converse: Private Converse: Converse: No Instrument Converse: Private Converse: No Instrument Instrument Converse: Private Converse: Instrument Instrument Instrument Converse: Private Converse: No Instrument Instrument Converse: Private Converse: Instrument Instrument No Converse: Private Converse: No Instrument Instrument Instrument	site name:	Owmby Roman settlement, Owmby / Fillingham	I	
RENCIPAL VULNERABILITI: Arable ploughing New Partner: No OWNERTITYE: Private CONTACT: Ben Robinson 01480 412107 THE NAME: Ash Hill long barrow in Swinhope Park, Swinhope Declining DESIGNATION Scheduled Monument UST ENTRY NUMBER Declining CONTACT: Ben Robinson 01480 412107 Declining RENCERAL VULNERABILITY: Animal burrowing - moderate NO OWNERTITYE: Private ContrAct:: Ben Robinson 01480 412107 GENERATION: Scheduled Monument UST ENTRY NUMBER 1013885 DESIGNATION: Scheduled Monument UST ENTRY NUMBER 1013885 DESIGNATION: Scheduled Monument UST ENTRY NUMBER 1013885 CONDITION Extensive significant problems TREND: Declining Scheduled Monument UST ENTRY NUMBER No Declining CONDITION Extensive significant problems TREND: Declining CONTRICH Scheduled Monument UST ENTRY NUMBER No CONTRICH Scheduled Monument UST ENTRY NUMBER	DESIGNATION:	Scheduled Monument, part in RPG grade II	LIST ENTRY NUMBER:	1004922
DWNERTTY: Private CONTACT: Ben Robinson 01480 412107 Ads Hill long barrow in Swinhope Park, Swinhope USE INTERNATION: Scheduled Monument USE INTERNATION: Declining CONTACT: Ben Robinson 01480 412107 TREND: Declining CONTACT: Ben Robinson 01480 412107 No CONTACT: Ben Robinson 01480 412107 No CONTACT: Private Contract: Ben Robinson 01480 412107 CONTACT: Private Contract: Ben Robinson 01480 412107 CONTRACT: Private Contract: Ben Robinson 01480 412107	CONDITION:	Extensive significant problems	TREND:	Declining
Ash Hill long barrow in Swinhope Park, Swinhope Second Stress BITE NAME Ash Hill long barrow in Swinhope Park, Swinhope ISTENTATIONE Dig 3886 CONNERTIVE Scheduled Monument ISTENTATIONE Declining CONNERTIVE Animal burrowing - moderate NOV Ben Robinson 01480 412107 STEE NAME Contract Ben Robinson 01480 412107 Ben Robinson 01480 412107 STEE NAME Comwell's Grave, a Neolithic long barrow 300m west of Hoe Hill Farm, Swinhope Declining DEGENATIONE Scheduled Monument ISTENTATY NUMBER 1013885 CONTRACT, UNRERABUTY: Animal burrowing - moderate NO Declining PRINCIPAL VULNERABUTY: Animal burrowing - moderate NO Secondation OWNER TYPE Private CONTACT: Ben Robinson 01480 412107 Stressive significant problems TEND Declining Scheduled Monument ISTENTRY NUMBER 1013901 CONDINN Extensive significant problems TEND Declining Stressive significant problems TEND Declining Stressive significant problems <t< td=""><td>PRINCIPAL VULNERABILITY:</td><td>Arable ploughing</td><td>NEW ENTRY?:</td><td>No</td></t<>	PRINCIPAL VULNERABILITY:	Arable ploughing	NEW ENTRY?:	No
DesiGNATION Scheduled Monument LST ENTRY NUMBER 1013886 CONDITION: Generally unsatisfactory with major localised problems TRINC: Declining RRINCIPAL VULNERABILITY: Animal burrowing - moderate NEW ENTRY: No DOWNER TYPE: Private CONTACT: Ben Robinson 01480 412107 STEE NAME: Cromwell's Grave, a Neolithic long barrow 300m west of Hoe Hill Farm, Swinhope Declining DEBIGNATION: Scheduled Monument LST ENTRY: No DEBIGNATION: Extensive significant problems TRIND: Declining RRINCIPAL VULNERABILITY: Animal burrowing - moderate NEW ENTRY: No OWNER TYPE: Private CONTACT: Ben Robinson 01480 412107 OWNER TYPE: Private CONTACT: Ben Robinson 01480	OWNER TYPE:	Private	CONTACT:	Ben Robinson 01480 412107
CONDITION: Generally unsatisfactory with major localised problems TREND: Declining SINCREA VULNERABULTY: Animal burrowing - moderate NEW ENTRY: No SINCREA VULNERABULTY: Private CONTACT: Ben Robinson 01480 412107 ATE NAME: Cromwell's Grave, a Neolithic long barrow 300m west of Hoe Hill Farm. Swinhope Declining SISSGNATION: Extensive significant problems INTEND: Declining RINCRAL VULNERABULTY: Animal burrowing - moderate No Declining RINCRAL VULNERABULTY: Animal burrowing - moderate No Declining OWNER TYPE: Private CONTACT: Ben Robinson 01480 412107 OWNER TYPE: Private CONTACT: Ben Robinson 01480 412107 TITE NAME: Neolithic long barrow 450m west of Hoe Hill Farm. Swinhope Declining CONTACT: Ben Robinson 01480 412107 Declining TITE NAME: Neolithic long barrow 380m south west of Thorgan-Weiter NUMERER 1013901 CONTACT: Ben Robinson 01480 412107 Declining TITE NAME: Neolithic long barrow 380m south west of Thorgan-Weiter NUMERER 102035	SITE NAME:	Ash Hill long barrow in Swinhope Park, Swinhop	be	
problems Deciming PREMICIPAL VULNERABULITY: Animal burrowing - moderate NEW ENTRY: No OWNER TYPE: Private CONTACT: Ben Robinson 01480 412107 UTE NAME: Cromwell's Grave, a Neolithic long barrow 300m west of Hoe Hill Farm, Swinhope Designations: Scheduled Monument UTE ENTRY NUMBER: 1013885 DESIGNATION: Extensive significant problems TRUND: Declining REWARD TYPE: Private CONTACT: Ben Robinson 01480 412107 OWNER TYPE: Private CONTACT: Ben Robinson 01480 412107 Stress Name: Neolithic long barrow 450m west of Hoe Hill Farm, Swinhope CONTACT: Ben Robinson 01480 412107 Stress Name: Neolithic long barrow 450m west of Hoe Hill Farm, Swinhope Declining DESIGNATION: Scheduled Monument UST ENTRY NUMBER: 1013901 CONTACT: Ben Robinson 01480 412107 Stress Value Significant problems TREND: Declining CONTACT: Ben Robinson 01480 412107 Stress Value Significant problems TREND: Declining CONTACT: Ben Robinson 01480	DESIGNATION:	Scheduled Monument	LIST ENTRY NUMBER:	1013886
NUMBER TYPE: Private CONTACT: Ben Robinson 01480 412107 SHIT NAME: Cromwell's Grave, a Neolithic long barrow 300m west of Hoe Hill Farm, Swinhope Designation DESIGNATION: Scheduled Monument UIST ENTRY NUMBER: 1013885 DESIGNATION: Extensive significant problems TREND: Declining OWNER TYPE: Animal burrowing - moderate NEW ENTRY: No OWNER TYPE: Private CONTACT: Ben Robinson 01480 412107 STEE NAME: Neolithic long barrow 450m west of Hoe Hill Farm, Swinhope Declining DESIGNATION: Scheduled Monument LIST ENTRY NUMBER: 1013901 CONDITION: Extensive significant problems New ENTRY: No CONDITION: Extensive significant problems TREND: Declining CONDITION: Extensive significant problems TREND: Declining	CONDITION:		TREND:	Declining
STRE NAME: Cromwell's Grave, a Neolithic long barrow 300m wet of Hoe Hill Farm. Swinhope DESIGNATION: Scheduled Monument UST ENTRE NUMBER 1013885 DESIGNATION: Extensive significant problems TREND: Declining RRINCIPAL VOLDERABUTY: Animal burrowing - moderate NeW ENTRY: No OWNER TYPE: Private CONTACT: Ben Robinson 01480 412107 STRE NAME: Neolithic long barrow 450m west of Hoe Hill Farm. Swinhope UST ENTRE NUMBER 1013901 STRE NAME: Neolithic long barrow 450m west of Hoe Hill Farm. Swinhope UST ENTRE NUMBER 1013901 STRE NAME: Neolithic long barrow 450m west of Hoe Hill Farm. Swinhope UST ENTRE NUMBER 1013901 STRE NAME: Neolithic long barrow 450m west of Thorgan/Swinhope 1013901 Scheduled Monument No OWNER TYPE: Private Contract: Ben Robinson 01480 412107 STRE NAME: Neolithic long barrow 380m south west of Thorgan/Swinhope 1020359 STRE NAME: Neolithic long barrow 380m south west of Thorgan/Swinhope 1020359 CONDITION: Extensive significant problems REND: Declining	PRINCIPAL VULNERABILITY:	Animal burrowing - moderate	NEW ENTRY ?:	No
DESIGNATION:Scheduled MonumentUST ENTRY NUMBER:1013885CONDITION:Extensive significant problemsTREND:DecliningRRINCIPAL VULNERABILITY:Animal burrowing - moderateNew ENTRY:NoOWNER TYPE:PrivateCONTACT:Ben Robinson 01480 412107STET NAME:Neolithic long barrow 450m west of Hoe Hill Farm:WinhopeDESIGNATION:Scheduled MonumentLIST ENTRY NUMBER:1013901CONDITION:Extensive significant problemsTREND:DecliningCONDITION:Extensive significant problemsNew ENTRY:NoOWNER TYPE:PrivateCONTACT:Ben Robinson 01480 412107PRINCIPAL VULNERABILITY:Arable ploughingNEW ENTRY:NoOWNER TYPE:PrivateCONTACT:Ben Robinson 01480 412107STET NAME:Neolithic long barrow 380m south west of Thorgan-VDecliningBERIGNATION:Scheduled MonumentLIST ENTRY:NoCONDITION:Extensive significant problemsTREND:DecliningRINCIPAL VULNERABILITY:Arable ploughingNEW ENTRY:NoOWNER TYPE:PrivateCONTACT:Ben Robinson 01480 412107STET NAME:Stet of medieval town, TorkseyStet of medieval town, TorkseyStet of medieval town, TorkseySTET NAME:Scheduled MonumentLIST ENTRY NUMBER:1004991CONTACT:Extensive significant problemsTREND:DecliningSTET NAME:Neolithic long barrow 300m ESE of Walesby Top FarrierNoSTET NAME: </td <td>OWNER TYPE:</td> <td>Private</td> <td>CONTACT:</td> <td>Ben Robinson 01480 412107</td>	OWNER TYPE:	Private	CONTACT:	Ben Robinson 01480 412107
CONDITION:Extensive significant problemsTREND:DecliningRRINCIPAL VULNERABILITY:Animal burrowing - moderateNow ENTRY:NoDWN BRI TYPE:PrivateCONTACT:Ben Robinson 01480 412107DESIGNATION:Neolithic long barrow 450m west of Hoe Hill Farm.Scheduled MonumentUST ENTRY NUMBER:DESIGNATION:Scheduled MonumentUST ENTRY NUMBER:1013901CONDITION:Extensive significant problemsTREND:DecliningCONDITION:Arable ploughingNEW ENTRY:NoOWNER TYPE:PrivateCONTACT:Ben Robinson 01480 412107OWNER TYPE:Scheduled MonumentUST ENTRY NUMBER:1020359CONDITION:Extensive significant problemsTREND:DecliningCONDITION:Scheduled MonumentUST ENTRY NUMBER:1020359CONDITION:Extensive significant problemsTREND:DecliningCONDITION:Scheduled MonumentUST ENTRY NUMBER:1004991CONDITION:Scheduled MonumentUST ENTRY NUMBER:1004991CONDITION:Scheduled MonumentUST ENTRY NUMBER:1004991CONDITION:Extensive significant problemsTREND:DecliningCONDITION:Extensive significant problemsTREND:NoCONDITION:Extensive significant problemsREND:DecliningCONDITION:Extensive significant problemsREND:NoCONDITION:Extensive significant problemsREND:NoCONDITION:ConDITION:Sched	SITE NAME:	Cromwell's Grave, a Neolithic long barrow 300	m west of Hoe Hill Fa	rm, Swinhope
RRINCIPAL VOLINERABILITY: Animal burrowing - moderate NEW ENTRY: No OWNER TYPE: Private CONTACT: Ben Robinson 01480 412107 STEE NAME: Neolithic long barrow 450m west of Hoe Hill Farm, Swinhope 1013901 DESIGNATION: Scheduled Monument UST ENTRY NUMBER: 1013901 CONTON: Extensive significant problems TREND: Declining DENGRNATION: Arable ploughing NEW ENTRY: No OWNER TYPE: Private CONTACT: Ben Robinson 01480 412107 STEE NAME: Neolithic long barrow 380m south west of Thorgan-Usuan No OWNER TYPE: Private CONTACT: Ben Robinson 01480 412107 STEE NAME: Neolithic long barrow 380m south west of Thorgan-Usuan ISTE ENTRY NUMBER: 1020359 CONTOTION: Scheduled Monument UST ENTRY NUMBER: 1020359 CONTOTION: Extensive significant problems TREND: Declining OWNER TYPE: Private CONTACT: Ben Robinson 01480 412107 STEE NAME: Site of medieval town, Torksey Declining Declining DESIGNATION: Scheduled Monument UST ENTRY NUMB	DESIGNATION:	Scheduled Monument	LIST ENTRY NUMBER:	1013885
OWNER TYPE:PrivateCONTACT:Ben Robinson 01480 412107STE NAME:Neolithic long barrow 450m west of Hoe Hill Farm. Swinhope1013901101DEGIONATION:Scheduled MonumentLIST ENTRY NUMBER:1013901101CONTION:Extensive significant problemsTREND:Declining101OWNER TYPE:PrivateCONTACT:Ben Robinson 01480 412107STE NAME:Neolithic long barrow 380m south west of Thorgan-YNo1020359STE NAME:Neolithic long barrow 380m south west of Thorgan-Y10203591020359STE NAME:Scheduled MonumentLIST ENTRY NUMBER:1020359CONDITION:Extensive significant problemsNEW ENTRY:NoOWNER TYPE:PrivateCONTACT:Ben Robinson 01480 412107OWNER TYPE:Scheduled MonumentLIST ENTRY NUMBER:1020359OWNER TYPE:PrivateCONTACT:Ben Robinson 01480 412107STE NAME:Scheduled MonumentLIST ENTRY NUMBER:1004991OWNER TYPE:Scheduled MonumentLIST ENTRY NUMBER:1004991CONDITION:Extensive significant problemsTREND:DecliningCONDITION:Scheduled MonumentLIST ENTRY NUMBER:1004991CONDITION:Scheduled MonumentLIST ENTRY NUMBER:1004991CONDITION:Arable ploughingNEW ENTRY:NoCONDITION:Scheduled MonumentLIST ENTRY NUMBER:101314CONDITION:Scheduled MonumentLIST ENTRY NUMBER:1013914CONTACT:	CONDITION:	Extensive significant problems	TREND:	Declining
STE NAME Neolithic long barrow 450m west of Hoe Hill Farm, Swinhope 1013901 DESIGNATION: Scheduled Monument LIST ENTRY NUMBER 1013901 CONDITION: Extensive significant problems TREND: Declining Private CONTACT: Ben Robinson 01480 412107 Scheduled Monument UIST ENTRY NUMBER 1020359 DESIGNATION: Scheduled Monument UIST ENTRY NUMBER 1020359 Private CONDITION: Extensive significant problems TREND: Declining RRINCIPAL VULNERABILITY: Arable ploughing NEW ENTRY: NO DESIGNATION: Scheduled Monument UIST ENTRY NUMBER 1020359 RRINCIPAL VULNERABILITY: Arable ploughing NEW ENTRY: NO Declining RRINCIPAL VULNERABILITY: Arable ploughing NEW ENTRY: NO DESIGNATION: Scheduled Monument UIST ENTRY NUMBER 1004991 TREND: Declining RRINCIPAL VULNERABILITY: Arable ploughing NEW ENTRY: NO DESIGNATION: Scheduled Monument UIST ENTRY NUMBER 1004991 TREND: Declining RRINCIPAL VULNERABILITY: Arable ploughing NEW ENTRY: NO DESIGNATION: Scheduled Monument UIST ENTRY NUMBER 1004991 TREND: Declining RRINCIPAL VULNERABILITY: Arable ploughing NEW ENTRY: NO DESIGNATION: Scheduled Monument UIST ENTRY NUMBER 1004991 TREND: DEClining RRINCIPAL VULNERABILITY: Arable ploughing NEW ENTRY: No DESIGNATION: Scheduled Monument UIST ENTRY NUMBER 1004991 TREND: DEClining RRINCIPAL VULNERABILITY: Arable ploughing NEW ENTRY: No DESIGNATION: Scheduled Monument UIST ENTRY NUMBER 101391 TREND: DEClining RRINCIPAL VULNERABILITY: Scheduled Monument UIST ENTRY NUMBER 101391 Scheduled Monument VIST ENTRY NUMBER	PRINCIPAL VULNERABILITY:	Animal burrowing - moderate	NEW ENTRY ?:	No
DESIGNATION:Scheduled MonumentLIST ENTRY NUMBER:1013901CONDITION:Extensive significant problemsTREND:DecliningCONDITION:Arable ploughingNEW ENTRY:NoOWNER TYPE:PrivateCONTACT:Ben Robinson 01480 412107SITE NAMENeolithic long barrow 380m south west of Thorgan/>UNEW ENTRY NUMBER:1020359DESIGNATION:Scheduled MonumentLIST ENTRY NUMBER:1020359CONDITION:Extensive significant problemsTREND:DecliningCONTACT:Ben Robinson 01480 412107New ENTRY NUMBER:NoCONDITION:Extensive significant problemsTREND:DecliningCONTACT:Ben Robinson 01480 412107New ENTRY:NoCONTACT:Ben Robinson 01480 412107Scheduled MonumentLIST ENTRY NUMBER:CONTACT:Ben Robinson 01480 412107Scheduled MonumentLIST ENTRY NUMBER:CONTION:Extensive significant problemsTREND:DecliningCONTION:Extensive significant problemsTREND:DecliningCONTION:Extensive significant problemsTREND:DecliningCONTION:Extensive significant problemsTREND:NoCONTACT:PrivateOONTACT:Ben Robinson 01480 412107CONTION:Extensive significant problemsTREND:DecliningCONTACT:PrivateOONTACT:Ben Robinson 01480 412107CONTACT:PrivateNew ENTRY:NoCONTACT:Ben Robinson 01480 412107Scheduled Monument<	OWNER TYPE:	Private	CONTACT:	Ben Robinson 01480 412107
CONDITION:Extensive significant problemsTREND:DecliningPRINCIPAL VULNERABILITY:Arable ploughingNEW ENTRY:NoOWNER TYPE:PrivateCONTACT:Ben Robinson 01480 412107STEE NAMENeolithic long barrow 380m south west of ThorgaryHouse, ThorgaryDESIGNATION:Scheduled MonumentUST ENTRY NUMBER:1020359CONDITION:Extensive significant problemsTREND:DecliningCONDITION:Extensive significant problemsNEW ENTRY:NoOWNER TYPE:PrivateOntact:Ben Robinson 01480 412107DESIGNATION:Arable ploughingNEW ENTRY:NoOWNER TYPE:PrivateCONTACT:Ben Robinson 01480 412107DESIGNATION:Scheduled MonumentLIST ENTRY NUMBER:1004991OWNER TYPE:Site of medieval town, TorkseyDecliningDESIGNATION:Scheduled MonumentLIST ENTRY NUMBER:1004991CONDITION:Extensive significant problemsTREND:DecliningRRINCIPAL VULNERABILITY:Arable ploughingNEW ENTRY:NoOWNER TYPE:PrivateCONTACT:Ben Robinson 01480 412107DESIGNATION:Scheduled MonumentUST ENTRY NUMBER:1013914OWNER TYPE:PrivateCONTACT:Ben Robinson 01480 412107DESIGNATION:Scheduled MonumentUST ENTRY NUMBER:1013914OWNER TYPE:PrivateScheduled MonumentUST ENTRY NUMBER:1013914DESIGNATION:Scheduled MonumentUST ENTRY NUMBER: <td>SITE NAME:</td> <td>Neolithic long barrow 450m west of Hoe Hill Fa</td> <td>arm, Swinhope</td> <td></td>	SITE NAME:	Neolithic long barrow 450m west of Hoe Hill Fa	arm, Swinhope	
RRINCIPAL VULNERABILITY: Arable ploughing NEW ENTRY: No OWNER TYPE: Private CONTACT: Ben Robinson 01480 412107 SITE NAME: Neolithic long barrow 380m south west of Thorganby House, Thorganby JUST ENTRY NUMBER: 1020359 DESIGNATION: Scheduled Monument LIST ENTRY NUMBER: 1020359 CONDITION: Extensive significant problems TREND: Declining OWNER TYPE: Private CONTACT: Ben Robinson 01480 412107 STEE NAME: Site of medieval town, Torksey Declining DESIGNATION: Scheduled Monument LIST ENTRY NUMBER: 1004991 CONDITION: Extensive significant problems TREND: Declining STEE NAME: Site of medieval town, Torksey Declining Declining DESIGNATION: Scheduled Monument LIST ENTRY NUMBER: 1004991 CONDITION: Extensive significant problems TREND: Declining DESIGNATION: Scheduled Monument LIST ENTRY NUMBER: 1004991 CONDITION: Arable ploughing New ENTRY: No STEE NAME: Neolithic long barrow 300m ESE of Walesby Top Tart:	DESIGNATION:	Scheduled Monument	LIST ENTRY NUMBER:	1013901
OWNER TYPE:PrivateCONTACT:Ben Robinson 01480 412107SITE NAME:Neolithic long barrow 380m south west of Thorgar/House,	CONDITION:	Extensive significant problems	TREND:	Declining
SITE NAME Neolithic long barrow 380m south west of Thorgan/ House, Thorgan/ DESIGNATION: Scheduled Monument LIST ENTRY NUMBER: 1020359 CONDITION: Extensive significant problems TREND: Declining RRINCIPAL VULNERABILITY: Arable ploughing New ENTRY: No OWNER TYPE: Private CONTACT: Ben Robinson 01480 412107 STE NAME Site of medieval town, Torksey IST ENTRY NUMBER: 1004991 CONDITION: Scheduled Monument LIST ENTRY NUMBER: 1004991 CONDITION: Extensive significant problems TREND: Declining CONDITION: Extensive significant problems NEW ENTRY: No CONDITION: Frivate CONTACT: Ben Robinson 01480 412107 CONDITION: Extensive significant problems TREND: Declining CONDITION: Frivate CONTACT: Ben Robinson 01480 412107 CONDITION: Arable ploughing NEW ENTRY: No CONDITION: Frivate CONTACT: Ben Robinson 01480 412107 CONTACT: Ben Robinson 01480 412107 TREND: Declining CO	PRINCIPAL VULNERABILITY:	Arable ploughing	NEW ENTRY?:	No
DESIGNATION:Scheduled MonumentLIST ENTRY NUMBER:1020359CONDITION:Extensive significant problemsTREND:DecliningPRINCIPAL VULNERABILITY:Arable ploughingNEW ENTRY?:NoOWNER TYPE:PrivateCONTACT:Ben Robinson 01480 412107SITE NAME:Site of medieval town, TorkseySte entry NUMBER:1004991DESIGNATION:Scheduled MonumentLIST ENTRY NUMBER:1004991CONDITION:Extensive significant problemsTREND:DecliningPRINCIPAL VULNERABILITY:Arable ploughingNEW ENTRY?:NoOWNER TYPE:PrivateCONTACT:Ben Robinson 01480 412107STE NAME:Scheduled MonumentLIST ENTRY NUMBER:1004991CONDITION:Extensive significant problemsTREND:DecliningOWNER TYPE:PrivateCONTACT:Ben Robinson 01480 412107STE NAME:Neolithic long barrow 300m ESE of Walesby Top Farm, WalesbyScheduled MonumentDESIGNATION:Scheduled MonumentLIST ENTRY NUMBER:1013914CONDITION:Extensive significant problemsTREND:DecliningCONDITION:Extensive significant problemsTREND:DecliningREND:Arable ploughingNEW ENTRY?:No	OWNER TYPE:	Private	CONTACT:	Ben Robinson 01480 412107
CONDITION:Extensive significant problemsTREND:DecliningPRINCIPAL VULNERABILITY:Arable ploughingNEW ENTRY?:NoDOWNER TYPE:PrivateCONTACT:Ben Robinson 01480 412107Designation:Site of medieval town, TorkseyIST ENTRY NUMBER:1004991CONDITION:Extensive significant problemsIST ENTRY NUMBER:1004991CONDITION:Extensive significant problemsNEW ENTRY?:NoPRINCIPAL VULNERABILITY:Arable ploughingNEW ENTRY?:NoDeviner TYPE:PrivateContact:Ben Robinson 01480 412107Deviner TYPE:Scheduled MonumentNEW ENTRY?:NoDeviner TYPE:Scheduled MonumentIST ENTRY NUMBER:IO13914Designation:Scheduled MonumentIST ENTRY NUMBER:IO13914DESIGNATION:Extensive significant problemsIST ENTRY NUMBER:IO13914DESIGNATION:Scheduled MonumentIST ENTRY NUMBER:IO13914CONDITION:Extensive significant problemsIREND:DecliningCONDITION:Extensive significant problemsIREND:DecliningCONDITION:Extensive significant problemsIREND:DecliningCONDITION:Arable ploughingNEW ENTRY?No	SITE NAME:	Neolithic long barrow 380m south west of Tho	rganby House, Thorga	nby
PRINCIPAL VULNERABILITY: Arable ploughing NEW ENTRY: No OWNER TYPE: Private CONTACT: Ben Robinson 01480 412107 SITE NAME: Site of medieval town, Torksey UST ENTRY NUMBER: 1004991 DESIGNATION: Scheduled Monument LIST ENTRY NUMBER: 1004991 CONDITION: Extensive significant problems TREND: Declining PRINCIPAL VULNERABILITY: Arable ploughing NEW ENTRY: No OWNER TYPE: Private CONTACT: Ben Robinson 01480 412107 SITE NAME: Neolithic long barrow 300m ESE of Walesby Top Farry: No SITE NAME: Scheduled Monument LIST ENTRY NUMBER: 1013914 DESIGNATION: Scheduled Monument UST ENTRY NUMBER: 1013914 CONDITION: Extensive significant problems TREND: Declining DESIGNATION: Scheduled Monument UST ENTRY NUMBER: 1013914 CONDITION: Extensive significant problems TREND: Declining CONDITION: Extensive significant problems TREND: Declining CONDITION: Extensive significant problems TREND: Decli	DESIGNATION:	Scheduled Monument	LIST ENTRY NUMBER:	1020359
OWNER TYPE:PrivateCONTACT:Ben Robinson 01480 412107SITE NAME:Site of medieval town, TorkseyISTE NAME:1004991DESIGNATION:Scheduled MonumentIIST ENTRY NUMBER:1004991CONDITION:Extensive significant problemsTREND:DecliningPRINCIPAL VULNERABILITY:Arable ploughingNEW ENTRY?:NoOWNER TYPE:PrivateCONTACT:Ben Robinson 01480 412107STE NAME:Neolithic long barrow 300m ESE of Walesby Top Far, WalesbyInternet of the significant problemsIIST ENTRY NUMBER:DESIGNATION:Scheduled MonumentIIST ENTRY NUMBER:1013914CONDITION:Extensive significant problemsTREND:DecliningONDITION:Extensive significant problemsNEW ENTRY?:NoPRINCIPAL VULNERABILITY:Arable ploughingNEW ENTRY?:No	CONDITION:	Extensive significant problems	TREND:	Declining
STRE NAME: Site of medieval town, Torksey DESIGNATION: Scheduled Monument LIST ENTRY NUMBER: 1004991 CONDITION: Extensive significant problems TREND: Declining PRINCIPAL VULNERABILITY: Arable ploughing NEW ENTRY: No OWNER TYPE: Private CONTACT: Ben Robinson 01480 412107 STRE NAME: Neolithic long barrow 300m ESE of Walesby Top F=m, Walesby 1013914 DESIGNATION: Scheduled Monument LIST ENTRY NUMBER: 1013914 CONDITION: Extensive significant problems TREND: Declining	PRINCIPAL VULNERABILITY:	Arable ploughing	NEW ENTRY?:	No
Designation:Scheduled MonumentLIST ENTRY NUMBER:1004991CONDITION:Extensive significant problemsTREND:DecliningPRINCIPAL VULNERABILITY:Arable ploughingNEW ENTRY?:NoOWNER TYPE:PrivateCONTACT:Ben Robinson 01480 412107SITE NAME:Neolithic long barrow 300m ESE of Walesby Top Farry Number:1013914DESIGNATION:Scheduled MonumentLIST ENTRY NUMBER:1013914CONDITION:Extensive significant problemsTREND:DecliningPRINCIPAL VULNERABILITY:Arable ploughingNEW ENTRY?:No	OWNER TYPE:	Private	CONTACT:	Ben Robinson 01480 412107
CONDITION:Extensive significant problemsTREND:DecliningPRINCIPAL VULNERABILITY:Arable ploughingNEW ENTRY?:NoOWNER TYPE:PrivateCONTACT:Ben Robinson 01480 412107STITE NAME:Neolithic long barrow 300m ESE of Walesby Top F	SITE NAME:	Site of medieval town, Torksey		
PRINCIPAL VULNERABILITY: Arable ploughing NEW ENTRY?: No OWNER TYPE: Private CONTACT: Ben Robinson 01480 412107 SITE NAME: Neolithic long barrow 300m ESE of Walesby Top Farm, Walesby Designation: Scheduled Monument LIST ENTRY NUMBER: I013914 I013914 CONDITION: Extensive significant problems TREND: Declining PRINCIPAL VULNERABILITY: Arable ploughing NEW ENTRY?: No	DESIGNATION:	Scheduled Monument	LIST ENTRY NUMBER:	1004991
OWNER TYPE: Private CONTACT: Ben Robinson 01480 412107 SITE NAME: Neolithic long barrow 300m ESE of Walesby Top Farm, Walesby Stensive significant problems IIST ENTRY NUMBER: 1013914 DESIGNATION: Scheduled Monument LIST ENTRY NUMBER: 1013914 CONDITION: Extensive significant problems TREND: Declining PRINCIPAL VULNERABILITY: Arable ploughing NEW ENTRY?: No	CONDITION:	Extensive significant problems	TREND:	Declining
STEE NAME: Neolithic long barrow 300m ESE of Walesby Top Farry Walesby DESIGNATION: Scheduled Monument LIST ENTRY NUMBER: 1013914 CONDITION: Extensive significant problems TREND: Declining PRINCIPAL VULNERABILITY: Arable ploughing NEW ENTRY?: No	PRINCIPAL VULNERABILITY:	Arable ploughing	NEW ENTRY ?:	No
DESIGNATION: Scheduled Monument LIST ENTRY NUMBER: 1013914 CONDITION: Extensive significant problems TREND: Declining PRINCIPAL VULNERABILITY: Arable ploughing NEW ENTRY?: No	OWNER TYPE:	Private	CONTACT:	Ben Robinson 01480 412107
CONDITION: Extensive significant problems TREND: Declining PRINCIPAL VULNERABILITY: Arable ploughing NEW ENTRY?: No	SITE NAME:	Neolithic long barrow 300m ESE of Walesby To	p Farm, Walesby	
PRINCIPAL VULNERABILITY: Arable ploughing NEW ENTRY?: No	DESIGNATION:	Scheduled Monument	LIST ENTRY NUMBER:	1013914
	CONDITION:	Extensive significant problems	TREND:	Declining
	PRINCIPAL VULNERABILITY:		NEW ENTRY ?:	No
	OWNER TYPE:		CONTACT:	Ben Robinson 01480 412107

PRIORITY CATEGORIES

Immediate risk of further rapid deterioration or loss of fabric; no А

B Immediate risk of further rapid deterioration or loss of fabric; solution agreed.
 C Slow decay; no solution agreed.

 D Slow decay; solution agreed but F not yet implemented.
 E Under repair or in fair to good repair, but no user lidentified; or under threat of vacancy with no obvious new user (applicable only to buildings capable of beneficial use) use).

Repair scheme in progress and (where applicable) end use or user identified; functionally redundant buildings with new use agreed but not yet implemented.

NOTE Last year's priority category is shown in brackets, otherwise 'New entry' is noted.

- CA Conservation Area LB Listed Building LPA Local Planning Authon NP National Park RPG Registered Park and 0 SM Scheduled Monumen UA Unitary Authority WHS World Heritage Site
 - Conservation Area Listed Building Local Planning Authority National Park Registered Park and Garden Scheduled Monument

SITE NAME:	Neolithic long mortuary enclosure and two Bronze Age bowl barrows immediately north of Otby To Walesby			s immediately north of Otby Top Farm
DESIGNATION:	Scheduled Monument		LIST ENTRY NUMBER:	1018862
CONDITION:	Extensive significant problems Arable ploughing		TREND:	Declining
PRINCIPAL VULNERABILITY:			NEW ENTRY?:	No
OWNER TYPE:	Private		CONTACT:	Ben Robinson 01480 412107
	SITE NAME:	Brocklesby Park, Brocklesby / Cabourne / Caistor / Great Limber / Kirmington / Swallow / Ulceby	Extensive late C18 landscape park by Lancelot Brown Humphry Repton and Thomas White. Numerous Cla buildings in park and pleasure grounds. Remnant early formal gardens around house. Edwardian formal gard	
90 2 . 2 E	DESIGNATION:	Registered Park and Garden grade I, 39 LBs	Some listed struc	blacement scheme remains incomplete. tures within landscape remain at risk, Land and woodland management
Mare .	CONDITION:	Generally satisfactory but with significant localised problems		gh percentage of park remains under
	VULNERABILITY:	Low		
) English Heritage	TREND:	Stable		
	NEW ENTRY?:	No		
	OWNER TYPE:	Private		
	LIST ENTRY NUMBER:	1000971	Contact: Ben Ro	binson 01480 412107
SITE NAME:	Bridge Street, Sa	xilby, Saxilby with Ingleby		
	Bridge Street, Sa Conservation Are		NEW ENTRY?:	Νο
SITE NAME: DESIGNATION: CONDITION:	-		NEW ENTRY?: TREND:	No Unknown
DESIGNATION: CONDITION:	Conservation Are			
DESIGNATION: CONDITION: VULNERABILITY:	Conservation Are Very bad		TREND:	Unknown
	Conservation Are Very bad Medium Caistor		TREND:	Unknown
	Conservation Are Very bad Medium Caistor	ea	TREND: CONTACT:	Unknown Sarah Harrison (LPA) 01427 676653
DESIGNATION: CONDITION: VULNERABILITY: SITE NAME: DESIGNATION: CONDITION:	Conservation Are Very bad Medium Caistor Conservation Are	ea	TREND: CONTACT: NEW ENTRY?:	Unknown Sarah Harrison (LPA) 01427 676653 No
DESIGNATION:	Conservation Are Very bad Medium Caistor Conservation Are Very bad Low	ea	TREND: CONTACT: NEW ENTRY?: TREND:	Unknown Sarah Harrison (LPA) 01427 676653 No Improving
DESIGNATION: CONDITION: //ULNERABILITY: SITE NAME: DESIGNATION: CONDITION: //ULNERABILITY:	Conservation Are Very bad Medium Caistor Conservation Are Very bad Low Gainsborough To	ea, 50 LBs, part in SM	TREND: CONTACT: NEW ENTRY?: TREND:	Unknown Sarah Harrison (LPA) 01427 676653 No Improving
DESIGNATION: CONDITION: /ULNERABILITY: SITE NAME: CONDITION: /ULNERABILITY: SITE NAME: SITE NAME: DESIGNATION:	Conservation Are Very bad Medium Caistor Conservation Are Very bad Low Gainsborough To Conservation Are	ea, 50 LBs, part in SM	TREND: CONTACT: NEW ENTRY?: TREND: CONTACT:	Unknown Sarah Harrison (LPA) 01427 676653 No Improving Sarah Harrison (LPA) 01427 676653
DESIGNATION: CONDITION: AULNERABILITY: SITE NAME: DESIGNATION: CONDITION: AULNERABILITY: SITE NAME: DESIGNATION: CONDITION:	Conservation Are Very bad Medium Caistor Conservation Are Very bad Low Gainsborough To	ea, 50 LBs, part in SM	TREND: CONTACT: NEW ENTRY?: TREND: CONTACT:	Unknown Sarah Harrison (LPA) 01427 676653 No Improving Sarah Harrison (LPA) 01427 676653
DESIGNATION: CONDITION: /ULNERABILITY: DESIGNATION: CONDITION: /ULNERABILITY: DESIGNATION: CONDITION: /ULNERABILITY: /ULNERABILITY:	Conservation Are Very bad Medium Caistor Conservation Are Very bad Low Gainsborough To Conservation Are Very bad	ea, 50 LBs, part in SM	TREND: CONTACT: NEW ENTRY?: TREND: CONTACT: NEW ENTRY?: TREND:	Unknown Sarah Harrison (LPA) 01427 676653 No Improving Sarah Harrison (LPA) 01427 676653 No Improving significantly
DESIGNATION: CONDITION: AULNERABILITY: DESIGNATION: CONDITION: AULNERABILITY: DESIGNATION: CONDITION: CONDITION: CONDITION: CONDITION: CONDITION: CONDITION: CONDITION: CONDITION:	Conservation Are Very bad Medium Caistor Conservation Are Very bad Low Gainsborough To Conservation Are Very bad Very bad Medium	ea, 50 LBs, part in SM pwn, Gainsborough ea, 38 LBs	TREND: CONTACT: NEW ENTRY?: TREND: CONTACT: NEW ENTRY?: TREND:	Unknown Sarah Harrison (LPA) 01427 676653 No Improving Sarah Harrison (LPA) 01427 676653 No Improving significantly
DESIGNATION: CONDITION: VULNERABILITY: SITE NAME: DESIGNATION: CONDITION: VULNERABILITY:	Conservation Are Very bad Medium Caistor Conservation Are Very bad Low Gainsborough To Conservation Are Very bad Medium Market Rasen	ea, 50 LBs, part in SM pwn, Gainsborough ea, 38 LBs	TREND: CONTACT: NEW ENTRY?: TREND: CONTACT: NEW ENTRY?: TREND: CONTACT:	Unknown Sarah Harrison (LPA) 01427 676653 No Improving Sarah Harrison (LPA) 01427 676653 No Improving significantly Sarah Harrison (LPA) 01427 676653

PRIORITY CATEGORIES

Immediate risk of further rapid deterioration or loss of fabric; no А

- B Immediate risk of further rapid deterioration or loss of fabric; solution agreed.
 C Slow decay; no solution agreed.

 D Slow decay; solution agreed but F not yet implemented.
 E Under repair or in fair to good repair, but no user lidentified; or under threat of vacancy with no obvious new user (applicable only to buildings capable of beneficial use) use).

Repair scheme in progress and (where applicable) end use or user identified; functionally redundant buildings with new use agreed but not yet implemented.

NOTE Last year's priority category is shown in brackets, otherwise 'New entry' is noted.

ABBREVIATIONS

- CA Conservation Area LB Listed Building LPA Local Planning Authon NP National Park RPG Registered Park and 0 SM Scheduled Monumen UA Unitary Authority WHS World Heritage Site Conservation Area Listed Building Local Planning Authority National Park Registered Park and Garden Scheduled Monument

49

NORTHAMPTONSHIRE

DAVENTRY



SITE NAME:	Well house to south west of Fawsley Farm, Fawsley	Early C16 well house in dressed stone with brick. Pyramidal roof in stone slabs. A Management Plan has been prepared
DESIGNATION:	Listed Building grade II*	and Natural England are considering assistance with funding, but the repair and conservation work has not yet
CONDITION:	Poor	commenced.
OCCUPANCY:	N/A	
PRIORITY CATEGORY:	C (C)	
OWNER TYPE:	Private	
LIST ENTRY NUMBER:	1343553	Contact: Ben Robinson 01480 412107

© Daventry District Council



SITE NAME:	Canal enclosure walls to north, Bridge Street, Lower Weedon, Weedon Bec	Canal walls, early C19. Site underused for many years and in poor condition. Outline scheme for reuse of site agreed at Public Inquiry in 2000 but has never been implemented.
DESIGNATION:	Listed Building grade II*	The Weedon Depot complex was sold in early 2013 and discussions are being held with the Local Authority
CONDITION:	Poor	regarding future use of the site. It is anticipated that a fabric condition survey will be prepared to inform priorities for
OCCUPANCY:	N/A	action and establish costs for repair.
PRIORITY CATEGORY:	B (New entry)	
OWNER TYPE:	Private	
LIST ENTRY NUMBER:	1076513	Contact: Ben Robinson 01480 412107

© English Heritage



Canal walls, early C19. Site underused for many years and SITE NAME: Canal enclosure walls to south, Weedon Bec in poor condition. Outline scheme for reuse of site agreed at Public Inquiry in 2000 but has never been implemented. DESIGNATION: Listed Building grade II* The Weedon Depot complex was sold in early 2013 and discussions are being held with the Local Authority CONDITION: Poor regarding future use of the site. It is anticipated that a fabric OCCUPANCY: N/A condition survey will be prepared to inform priorities for action and establish costs for repair. PRIORITY CATEGORY: B (B) OWNER TYPE: Private LIST ENTRY NUMBER: 1281680 Contact: Ben Robinson 01480 412107

© English Heritage



Defensive walls and bastions, early C19. Site underused for SITE NAME: Outer wall and north west many years and in poor condition. Ongoing deterioration bastion, Weedon Bec of outer walls and failure of localised joints. The Weedon Listed Building grade II* Depot complex was sold in early 2013 and discussions are being held with the Local Authority regarding future use of CONDITION: Poor the site. It is anticipated that a fabric condition survey will OCCUPANCY: N/A be prepared to inform priorities for action and establish costs for repair. PRIORITY CATEGORY: A (A) OWNER TYPE: Private LIST ENTRY NUMBER: 1076512 Contact: Ben Robinson 01480 412107

© English Heritage



	SITE NAME:	Outer wall and south east bastion, Bridge Street, Lower Weedon, Weedon Bec	Defensive walls and bastions, early C19. Site underused for many years and in poor condition. Ongoing deterioration of outer walls and failure of localised joints. The Weedon
AND ALC IT	DESIGNATION:	Listed Building grade II*	Depot complex was sold in early 2013 and discussions are being held with the Local Authority regarding future use of
	CONDITION:	Poor	the site. It is anticipated that a fabric condition survey will be prepared to inform priorities for action and establish
	OCCUPANCY:	N/A	costs for repair. Image shows north west bastion.
	PRIORITY CATEGORY:	A (New entry)	
	OWNER TYPE:	Private	
	LIST ENTRY NUMBER:	1342980	Contact: Ben Robinson 01480 412107

© English Heritage

PRIORITY CATEGORIES

- Immediate risk of further rapid deterioration or loss of fabric; no
- solution agreed. Immediate risk of further rapid В deterioration or loss of fabric; solution agreed but not yet implemented.
- C Slow decay; no solution agreed.
- Slow decay; solution agreed but F not yet implemented. Under repair or in fair to good

D

Е

- repair, but no user identified; or under threat of vacancy with no obvious new user (applicable only to buildings capable of beneficial use).
- Repair scheme in progress and (where applicable) end use or user identified; functionally redundant buildings with new use agreed but not yet implemented.
- NOTE Last year's priority category is shown in brackets, otherwise 'New entry' is noted.

ABBREVIATIONS

WHS

- Conservation Area Listed Building CA
- LB LPA
- Local Planning Authority National Park NP
- RPG
- Registered Park and Garden Scheduled Monument SM
- UÁ
 - Unitary Authority World Heritage Site

HERITAGE AT RISK 2013 / EAST MIDLANDS / DAVENTR'
--

	SITE NAME:	Outer walls and north east bastion, Bridge Street, Lower Weedon, Weedon Bec	Defensive walls and bastions, early C19. Site underused for many years and in poor condition. Ongoing deterioration of outer walls and failure of localised joints. The Weedon
	DESIGNATION:	Listed Building grade II*	Depot complex was sold in early 2013 and discussions are being held with the Local Authority regarding future use of
	CONDITION:	Poor	the site. It is anticipated that a fabric condition survey will be prepared to inform priorities for action and establish
A CONTRACTOR OF A CONTRACTOR O	OCCUPANCY:	N/A	costs for repair. Image shows north west bastion.
	PRIORITY CATEGORY:	A (New entry)	
	OWNER TYPE:	Private	
© English Heritage	LIST ENTRY NUMBER:	1281700	Contact: Ben Robinson 01480 412107

1 The	SITE NAME:	West lodge, Weedon Depot, Bridge Street, Lower Weedon, Weedon Bec	Lodge/gatehouse, early C19. Site underused for many years and was in poor condition. All structural repairs now complete and external steps reinstated. Building fully
TATI	DESIGNATION:	Listed Building grade II*	weathertight but remains vacant. The Weedon Depot complex was sold in early 2013 and discussions are being
	CONDITION:	Good	held with the Local Authority regarding future use of the site.
	OCCUPANCY:	Vacant/not in use	Site.
T T	PRIORITY CATEGORY:	E (E)	
	OWNER TYPE:	Private	
nglish Heritage	LIST ENTRY NUMBER:	1203443	Contact: Ben Robinson 01480 412107



© Eng

*	SITE NAME:	Gate arch south of south front of Manor House, Winwick Manor, Winwick	Gate arch, early C17. Some open joints and stonework decay. There is a gradual loss of decorative details from natural erosion. Repairs planned but not yet implemented.
THE	DESIGNATION:	Listed Building grade II*	
	CONDITION:	Fair	
	OCCUPANCY:	N/A	
V	PRIORITY CATEGORY:	D (D)	
	OWNER TYPE:	Private	
	LIST ENTRY NUMBER:	1278961	Contact: Ben Robinson 01480 412107

All Saints Church is of medieval origin, rebuilt in 1849 by Church of All Saints, High SITE NAME: Street, Braunston Hussey and restored 1874 by Butterfield. The church comprises chancel with south chapel, aisled nave, south Listed Place of Worship grade II, porches and west tower with spire. The slate roofs are in DESIGNATION: CA poor condition and require patch repair, possibly wholesale replacement. Valley gutters are defective and have reached the end of their lives. Rainwater goods are CONDITION: Poor also in poor condition and require overhaul and repair. PRIORITY CATEGORY: C (C) OWNER TYPE: Religious organisation LIST ENTRY NUMBER: 1342987 Contact: Ben Robinson 01480 412107

© English Heritage

© English Heritage



SITE NAME:	Church of the Holy Cross, Church Walk, Daventry	A large urban church in a classical design by David Hiorne and constructed between 1752-8. Walling is ironstone;
DESIGNATION:	Listed Place of Worship grade I, CA	parapet balusters are generally of limestone (there are some limestone substitutes) and are capped by ironstone. Some high level masonry has weathered particularly poorly
CONDITION:	Poor	and this has been exacerbated by concrete weatherings to the balustrade and parapet cornice. Some balusters had
PRIORITY CATEGORY:	F (D)	been removed to prevent falls. A Repair Grant for Places of
OWNER TYPE:	Religious organisation	Worship was awarded in 2011 to develop and undertake urgent masonry repairs. Work is in progress and is
LIST ENTRY NUMBER:	1067696	anticipated to be completed in 2013.
		Contact: Ben Robinson 01480 412107

© English Heritage

PRIORITY CATEGORIES

- Immediate risk of further rapid deterioration or loss of fabric; no А
- solution agreed. Immediate risk of further rapid deterioration or loss of fabric; в solution agreed but not yet implemented.
- C Slow decay; no solution agreed.
- Slow decay; solution agreed but F not yet implemented.

D

Е

Under repair or in fair to good repair, but no user identified; or under threat of vacancy with no obvious new user (applicable only to buildings capable of beneficial use).

Repair scheme in progress and (where applicable) end use or user identified; functionally redundant buildings with new use agreed but not yet implemented.

NOTE Last year's priority category is shown in brackets, otherwise 'New entry' is noted.

- CA
- LB LPA
- Conservation Area Listed Building Local Planning Authority National Park
- NP RPG Registered Park and Garden Scheduled Monument
- SM
- UA WHS Unitary Authority World Heritage Site

HERITAGE AT RISK 2013 / EAST MIDLANDS / DAVENTRY / EAST NORTHAMPTONSHIRE

	SITE NAME:	Church of All Saints, Church Street, Naseby	A village church with C13 fabric plus later C14, C18 and C19 work. Gutters and downpipes have not been cleared
	DESIGNATION:	Listed Place of Worship grade II*	and maintained in recent years. Plant growth and blockages have accelerated deterioration and have also led to the
	CONDITION:	Very bad	deterioration of high level masonry and internal plaster failures (including plaster falls). A Repair Grant for Places of
	PRIORITY CATEGORY:	F (B)	Worship was awarded in December 2011. Urgent
	OWNER TYPE:	Religious organisation	masonry and plaster repairs and the replacement of rainwater goods is underway (July 2013) and completion is
	LIST ENTRY NUMBER:	34344	anticipated late summer.
			Contact: Ben Robinson 01480 412107

© English Heritage

Salara and

1 th	SITE NAME:	Church of St Peter and St Paul, Church Lane, Watford	Picturesque church, probably of very early C14 origin with C15 and C18 work. Restored C19. Masonry is a
	DESIGNATION:	Listed Place of Worship grade I	combination of ironstone and sandstone and is heavily weathered in places; there have been some isolated
	CONDITION:	Very bad	masonry failures. A Repair Grant for Places of Worship was awarded in December 2011. Tower roof coverings are
	PRIORITY CATEGORY:	F (B)	being renewed and urgent tower masonry repairs and
	OWNER TYPE:	Religious organisation	some rainwater disposal improvements are currently in progress. Work is anticipated to complete by late summer
	LIST ENTRY NUMBER:	1077018	2013. Further drainage improvements may be required and will be subject to the availability of funds.
			win be subject to the availability of funds.

© English Heritage

Contact: Ben Robinson 01480 412107

STE NAMEUnivaliate hillfort 250m south and a bowl barrow 300m south east of Castle Dykes Farm, FarthingstoneDESIGNATION:Scheduled MonumentUST ENTRY NUMBER:1018857CONDITION:Extensive significant problemsTREND:DecliningPRINCIPAL VULNERABILITY:Arable ploughingNEW ENTRY?:NoOWNER TYPE:PrivateCONTACT:Ben Robinson 01480 412107STE NAME:Two bowl barrows and a henge 600m east of Mill Hill Farm, NasebyDESIGNATION:Scheduled MonumentLIST ENTRY NUMBER:1012148CONDITION:Extensive significant problemsTREND:DecliningPRINCIPAL VULNERABILITY:Arable ploughingNEW ENTRY?:NoOWINER TYPE:PrivateCONTACT:Ben Robinson 01480 412107STE NAME:Site of Bannaventa, Norton / WhiltonCONTACT:Ben Robinson 01480 412107STE NAME:Scheduled MonumentLIST ENTRY NUMBER:1003879OWINER TYPE:PrivateSite of Bannaventa, Norton / WhiltonDecliningSTE NAME:Scheduled MonumentLIST ENTRY NUMBER:1003879CONDITION:Extensive significant problemsTREND:DecliningPRINCIPAL VULNERABILITY:Arable ploughingNEW ENTRY:NoOWINER TYPE:PrivateSite of Bannaventa, Norton / WhiltonDecliningDESIGNATION:Scheduled MonumentLIST ENTRY NUMBER:1003879CONDITION:Extensive significant problemsTREND:DecliningPRINCIPAL VULNERABILITY:Arable ploughingNEW ENTRY?:<					
CONDITION:Extensive significant problemsTREND:DecliningPRINCIPAL VULNERABILITY:Arable ploughingNEW ENTRY?:NoOWNER TYPE:PrivateCONTACT:Ben Robinson 01480 412107SITE NAME:Two bowl barrows and a henge 600m east of Mill Hill Farm, NasebyDesignation:DESIGNATION:Scheduled MonumentLIST ENTRY NUMBER:1012148CONDITION:Extensive significant problemsTREND:DecliningPRINCIPAL VULNERABILITY:Arable ploughingNEW ENTRY?:NoOWNER TYPE:PrivateCONTACT:Ben Robinson 01480 412107SITE NAME:Site of Bannaventa, Norton / WhiltonCONTACT:Ben Robinson 01480 412107SITE NAME:Site of Bannaventa, Norton / WhiltonUIST ENTRY NUMBER:1003879DESIGNATION:Scheduled MonumentLIST ENTRY NUMBER:1003879CONDITION:Extensive significant problemsTREND:DecliningPRINCIPAL VULNERABILITY:Arable ploughingNEW ENTRY:NoPRINCIPAL VULNERABILITY:Arable ploughingNEW ENTRY NUMBER:1003879CONDITION:Extensive significant problemsTREND:DecliningPRINCIPAL VULNERABILITY:Arable ploughingNEW ENTRY:No	SITE NAME:	Univallate hillfort 250m south and a bowl barrow 300m south east of Castle Dykes Farm, Farthingstone			
PRINCIPAL VULNERABILITY:Arable ploughingNEW ENTRY?:NoOWNER TYPE:PrivateCONTACT:Ben Robinson 01480 412107SITE NAME:Two bowl barrows and a henge 600m east of Mill Hill Farm, NasebyDESIGNATION:Scheduled MonumentLIST ENTRY NUMBER:IO12148CONDITION:Extensive significant problemsTREND:PRINCIPAL VULNERABILITY:Arable ploughingNEW ENTRY?:NoOWNER TYPE:PrivateCONTACT:Ben Robinson 01480 412107STE NAME:Site of Bannaventa, Norton / WhiltonDESIGNATION:Scheduled MonumentDESIGNATION:Scheduled MonumentUSTE NAME:Site of Bannaventa, Norton / WhiltonDESIGNATION:Scheduled MonumentDESIGNATION:Scheduled MonumentUST ENTRY NUMBER:1003879CONDITION:Extensive significant problemsTREND:DecliningPRINCIPAL VULNERABILITY:Arable ploughingNEW ENTRY?:No	DESIGNATION:	Scheduled Monument	LIST ENTRY NUMBER:	1018857	
OWNER TYPE:PrivateCONTACT:Ben Robinson 01480 412107SITE NAME:Two bowl barrows and a henge 600m east of Mill HIFArm, NasebyDESIGNATION:Scheduled MonumentLIST ENTRY NUMBER:1012148CONDITION:Extensive significant problemsTREND:DecliningPRINCIPAL VULNERABILITY:Arable ploughingNEW ENTRY?:NoOWNER TYPE:PrivateCONTACT:Ben Robinson 01480 412107SITE NAME:Site of Bannaventa, Norton / WhiltonLIST ENTRY NUMBER:1003879DESIGNATION:Extensive significant problemsTREND:DecliningCONDITION:Extensive significant problemsTREND:DecliningPRINCIPAL VULNERABILITY:Arable ploughingNEW ENTRY?NoPRINCIPAL VULNERABILITY:Arable ploughingNEW ENTRY?No	CONDITION:	Extensive significant problems	TREND:	Declining	
STE NAMETwo bowl barrows and a henge 600m east of Mill Hill Farm, NasebyDESIGNATION:Scheduled MonumentLIST ENTRY NUMBER:1012148CONDITION:Extensive significant problemsTREND:DecliningPRINCIPAL VULNERABILITY:Arable ploughingNEW ENTRY?:NoOWNER TYPE:PrivateCONTACT:Ben Robinson 01480 412107SITE NAME:Site of Bannaventa, Norton / WhiltonUST ENTRY NUMBER:1003879DESIGNATION:Extensive significant problemsTREND:DecliningOUTION:Extensive significant problemsTREND:DecliningPRINCIPAL VULNERABILITY:Arable ploughingNEW ENTRY NUMBER:1003879CONDITION:Extensive significant problemsTREND:DecliningPRINCIPAL VULNERABILITY:Arable ploughingNEW ENTRY?:No	PRINCIPAL VULNERABILITY:	Arable ploughing	NEW ENTRY?:	No	
DESIGNATION:Scheduled MonumentLIST ENTRY NUMBER:1012148CONDITION:Extensive significant problemsTREND:DecliningPRINCIPAL VULNERABILITY:Arable ploughingNEW ENTRY?:NoOWNER TYPE:PrivateCONTACT:Ben Robinson 01480 412107SITE NAME:Site of Bannaventa, Norton / WhiltonUST ENTRY NUMBER:1003879DESIGNATION:Scheduled MonumentLIST ENTRY NUMBER:1003879CONDITION:Extensive significant problemsTREND:DecliningPRINCIPAL VULNERABILITY:Arable ploughingNEW ENTRY?:No	OWNER TYPE:	Private	CONTACT:	Ben Robinson 01480 412107	
CONDITION:Extensive significant problemsTREND:DecliningPRINCIPAL VULNERABILITY:Arable ploughingNEW ENTRY:NoOWNER TYPE:PrivateCONTACT:Ben Robinson 01480 412107SITE NAME:Site of Bannaventa, Norton / WhiltonISTE ENTRY NUMBER:1003879DESIGNATION:Extensive significant problemsIREND:DecliningCONDITION:Extensive significant problemsNEW ENTRY:NoPRINCIPAL VULNERABILITY:Arable ploughingNEW ENTRY:No	SITE NAME:	Two bowl barrows and a henge 600m east of Mill H	lill Farm, Naseby		
PRINCIPAL VULNERABILITY: Arable ploughing NEW ENTRY?: No OWNER TYPE: Private CONTACT: Ben Robinson 01480 412107 SITE NAME: Site of Bannaventa, Norton / Whilton LIST ENTRY NUMBER: 1003879 DESIGNATION: Scheduled Monument LIST ENTRY NUMBER: 1003879 CONDITION: Extensive significant problems TREND: Declining PRINCIPAL VULNERABILITY: Arable ploughing NEW ENTRY?: No	DESIGNATION:	Scheduled Monument LIST ENTRY NUMBER: 1012148		1012148	
OWNER TYPE:PrivateCONTACT:Ben Robinson 01480 412107SITE NAME:Site of Bannaventa, Norton / WhiltonDESIGNATION:Scheduled MonumentLIST ENTRY NUMBER:1003879CONDITION:Extensive significant problemsTREND:DecliningPRINCIPAL VULNERABILITY:Arable ploughingNEW ENTRY?:No	CONDITION:	Extensive significant problems	TREND:	Declining	
Site of Bannaventa, Norton / Whilton DESIGNATION: Scheduled Monument LIST ENTRY NUMBER: 1003879 CONDITION: Extensive significant problems TREND: Declining PRINCIPAL VULNERABILITY: Arable ploughing NEW ENTRY?: No	PRINCIPAL VULNERABILITY:	Arable ploughing	NEW ENTRY?:	No	
DESIGNATION:Scheduled MonumentLIST ENTRY NUMBER:1003879CONDITION:Extensive significant problemsTREND:DecliningPRINCIPAL VULNERABILITY:Arable ploughingNEW ENTRY?:No	OWNER TYPE:	Private	CONTACT:	Ben Robinson 01480 412107	
CONDITION: Extensive significant problems TREND: Declining PRINCIPAL VULNERABILITY: Arable ploughing NEW ENTRY?: No	SITE NAME:	Site of Bannaventa, Norton / Whilton			
PRINCIPAL VULNERABILITY: Arable ploughing NEW ENTRY: No	DESIGNATION:	Scheduled Monument	LIST ENTRY NUMBER:	1003879	
	CONDITION:	Extensive significant problems	TREND:	Declining	
OWNER TYPE: Private CONTACT: Ben Robinson 01480 412107	PRINCIPAL VULNERABILITY:	Arable ploughing	NEW ENTRY?:	No	
	OWNER TYPE:	Private	CONTACT:	Ben Robinson 01480 412107	

EAST NORTHAMPTONSHIRE

	SITE NAME:	Apethorpe Hall, Apethorpe	Country house, late C15/early C17. Following Public
	DESIGNATION:	Listed Building grade I, RPG grade II	Inquiry in 2004 the Secretary of State confirmed the Compulsory Purchase Order. English Heritage took possession of the site in September 2004. The first phase
	CONDITION:	Poor	of repair works, to the State Apartment ranges, was completed in 2004-8. A second phase of repairs
	OCCUPANCY:	Vacant/not in use	commenced in 2010 and is due for completion in 2014.
	PRIORITY CATEGORY:	E (D)	Repairs to the exterior of the Hall Range were completed in 2012, with repairs to the West Range and Orangery
	OWNER TYPE:	English Heritage	programmed for 2013.
h Heritage	LIST ENTRY NUMBER:	1040083	Contact: Ben Robinson 01480 412107

© English

ne - un III -

PRIORITY CATEGORIES

- Immediate risk of further rapid deterioration or loss of fabric; no А
- Immediate risk of further rapid deterioration or loss of fabric; solution agreed but not yet В implemented.
- C Slow decay; no solution agreed.

 D Slow decay; solution agreed but F not yet implemented.
 E Under repair or in fair to good repair, but no user identified; or under threat of vacancy with no obvious new user (applicable only to buildings capable of beneficial use) use).

Repair scheme in progress and (where applicable) end use or user identified; functionally redundant buildings with new use agreed but not yet implemented.

NOTE Last year's priority category is shown in brackets, otherwise 'New entry' is noted.

- CA LB LPA NP RPG SM
- Conservation Area Listed Building Local Planning Authority National Park Registered Park and Garden Scheduled Monument
- UA Unitary Authority WHS World Heritage Site

*	SITE NAME:	Ashton Mill, Oundle Road, Ashton	Former water-powered corn mill, adapted circa 1900 to form electricity-generating and water-pumping station for
	DESIGNATION:	Listed Building grade II*, CA	the Ashton Estate. Housed the Dragonfly Museum until 2001, since unoccupied. Roof has been repaired but
	CONDITION:	Poor	further works required. English Heritage has awarded a
	OCCUPANCY:	Vacant/not in use	development grant to carry out surveys and make building safe and secure in advance of proposals for conversion to
	PRIORITY CATEGORY:	C (D)	working museum and café. Grant-aided development activities due to complete in summer 2013.
	OWNER TYPE:	Commercial company	
© English Heritage	LIST ENTRY NUMBER:	1040278	Contact: Ben Robinson 01480 412107
- + 2 ×	SITE NAME:	Lilford Hall, Lilford-cum- Wigsthorpe	Country house, 1635 and 1656, extended and altered in C18 by Henry Flitcroft and in C19 and early C20. The roo
A- mean al	DESIGNATION:	Listed Building grade I	covering is in poor condition leading to water ingress and distress to the upper storeys. The front bays require
	CONDITION:	Poor	structural attention. A schedule of urgent repairs has been
	OCCUPANCY:	Part occupied/part in use	identified but not implemented, and no long-term solution has been agreed.
	PRIORITY CATEGORY:	С (С)	5
	OWNER TYPE:	Private	
	LIST ENTRY NUMBER:	1189554	Contact: Ben Robinson 01480 412107
© English Heritage		1107551	Contact. Derricolinson of 100 11210/
	SITE NAME:	Gates, gatepiers and attached screens approx 600m SE of south front of Drayton House, Drayton Road, Lowick	Early C18 gates, gate piers and screens for the Duchess of Norfolk. The screen has steadily deteriorated since circa 1900 and the Estate took preventative action in circa 1970 by removing the ironwork panels to safe store. The stone
	DESIGNATION:	Listed Building grade I, RPG grade I	piers show clear evidence of splitting and delamination caused by expansion of internal ironwork and ground movement. English Heritage awarded a small development
	CONDITION:	Very bad	grant to assess repair needs in June 2013. It is anticipated that Natural England will grant aid repairs and that work
Marine State	OCCUPANCY:	N/A	may commence later in 2013.
© English Heritage	PRIORITY CATEGORY:	A (A)	
	OWNER TYPE:	Private	
	LIST ENTRY NUMBER:	1040294	Contact: Ben Robinson 01480 412107
A	SITE NAME:	Stanwick Hall, Higham Road, Stanwick, Raunds	C18 house with earlier origins. A noble house in a prominent position overlooking the Nene Valley. Some
	DESIGNATION:	Listed Building grade II*	structural failings and a maintenance backlog put the building at risk. It is anticipated that repair work will be
	CONDITION:	Fair	finished in 2013.
When the second se	OCCUPANCY:	Vacant/not in use	
	PRIORITY CATEGORY:	F (F)	
	OWNER TYPE:	Private	
© English Heritage	OWNER TYPE:	Private 1192263	Contact: Ben Robinson 01480 412107
© English Heritage	LIST ENTRY NUMBER:	1192263	
© English Heritage			Roofless ruin of rectangular stone dovecote, C16-C18. Stone nesting boxes with alighting steps inside. Partial
© English Heritage	LIST ENTRY NUMBER:	1192263 Dovecote on site of manor	Roofless ruin of rectangular stone dovecote, C16-C18.
© English Heritage	LIST ENTRY NUMBER:	1192263 Dovecote on site of manor house and gardens, Wakerley Scheduled Monument, part in LB	Roofless ruin of rectangular stone dovecote, C16-C18. Stone nesting boxes with alighting steps inside. Partial collapse of north and east walls has occurred and other
© English Heritage	LIST ENTRY NUMBER: SITE NAME: DESIGNATION:	1 192263 Dovecote on site of manor house and gardens, Wakerley Scheduled Monument, part in LB grade II, CA	Roofless ruin of rectangular stone dovecote, C16-C18. Stone nesting boxes with alighting steps inside. Partial collapse of north and east walls has occurred and other
De English Heritage	LIST ENTRY NUMBER: SITE NAME: DESIGNATION: CONDITION:	I 192263 Dovecote on site of manor house and gardens, Wakerley Scheduled Monument, part in LB grade II, CA Poor	Roofless ruin of rectangular stone dovecote, C16-C18. Stone nesting boxes with alighting steps inside. Partial collapse of north and east walls has occurred and other
© English Heritage	LIST ENTRY NUMBER: SITE NAME: DESIGNATION: CONDITION: OCCUPANCY:	1192263 Dovecote on site of manor house and gardens, Wakerley Scheduled Monument, part in LB grade II, CA Poor N/A	Roofless ruin of rectangular stone dovecote, C16-C18. Stone nesting boxes with alighting steps inside. Partial collapse of north and east walls has occurred and other

PRIORITY CATEGORIES

- Immediate risk of further rapid deterioration or loss of fabric; no А
- Immediate risk of further rapid deterioration or loss of fabric; solution agreed but not yet В
- implemented. C Slow decay; no solution agreed.
- D Slow decay; solution agreed but F not yet implemented.
 E Under repair or in fair to good repair, but no user identified; or under threat of vacancy with no obvious new user (applicable only to buildings capable of beneficial use)

use).

Repair scheme in progress and (where applicable) end use or user identified; functionally redundant buildings with new use agreed but not yet implemented.

NOTE Last year's priority category is shown in brackets, otherwise 'New entry' is noted.

- CA Conservation Area LB Listed Building LPA Local Planning Authon NP National Park RPG Registered Park and 0 SM Scheduled Monumen UA Unitary Authority WHS World Heritage Site Conservation Area Listed Building Local Planning Authority National Park Registered Park and Garden Scheduled Monument

HERITAGE AT RISK 2013 / EAST MIDLANDS / EAST NORTHAMPTONSHIRE / KETTERING / NORTHAMPTON



Church of St Peter, Berrister Place, Raunds Listed Place of Worship grade I Very bad PRIORITY CATEGORY: A (New entry) Religious organisation LIST ENTRY NUMBER: 1192206

Large urban church dating circa C12, C13 and C14 with important wall paintings. Restored C19. History of movement at west end and localised defects including poor rainwater disposal and flashings may have contributed Glass has been removed and openings boarded. North west corner of the north aisle has settled and local underpinning is required. Monitoring over more than 18 month's suggests no significant ongoing movement. An extensive scheme to underpin the west end of the church has been proposed. Some internal plaster actively deteriorating including decorative elements which is of concern.

Contact: Ben Robinson 01480 412107

SITE NAME:	Crow Hill Iron Age hillfort with associated Iron Age, Roman and Medieval settlements, Irthlingborough				
DESIGNATION:	Scheduled Monument	LIST ENTRY NUMBER:	1013267		
CONDITION:	Extensive significant problems	TREND:	Declining		
PRINCIPAL VULNERABILITY:	Arable ploughing	NEW ENTRY ?:	No		
OWNER TYPE:	Private	CONTACT:	Ben Robinson 01480 412107		
SITE NAME:	Roman villa, Little Addington				
SITE NAME: DESIGNATION:	Roman villa, Little Addington Scheduled Monument	LIST ENTRY NUMBER:	1003630		
		LIST ENTRY NUMBER: TREND:	1 003630 Declining		
DESIGNATION:	Scheduled Monument				

KETTERING

© English Heritage



SITE NAME:	Barton Seagrave Hall, Barton Road, Barton Seagrave	C18 house with earlier core, acquired by Charles Wicksteed in early C20. Was largely unused until sold by
DESIGNATION:	Listed Building grade II*, CA	the Wicksteed Trust in 2012. Is now in the process of being sympathetically converted to the Barton Hall Hotel
CONDITION:	Fair	by the new owner. The ground floor restaurant and bar areas were restored and opened in late 2012 and repairs
OCCUPANCY:	Part occupied/part in use	are now being carried out to the first floor and roofs so
PRIORITY CATEGORY:	F (D)	that bedrooms can be opened in late 2013.
OWNER TYPE:	Commercial company	
LIST ENTRY NUMBER:	1372597	Contact: Ben Robinson 01480 412107

© English Heritage

NORTHAMPTON

	SITE NAME:	Delapre Abbey, Northampton	House incorporating remains of medieval abbey, C16 and C17, within registered battlefield and public park. Areas of
	DESIGNATION:	Listed Building grade II*, RB, CA	stone erosion to ashlar dressings, poor pointing, most
III About	CONDITION:	Poor	window frames in need of repair and rusty rainwater goods. Several roofs are in very poor condition. Awarded
	OCCUPANCY:	Vacant/not in use	Heritage Lottery Fund Stage 1 grant to develop plans for
	PRIORITY CATEGORY:	B (E)	repair of external fabric and restoration of the C19 decorated rooms. English Heritage has awarded a grant for
	OWNER TYPE:	Local authority	urgently necessary repairs to the roofs in advance of possible Heritage Lottery Fund Stage 2 grant.
and the second sec	LIST ENTRY NUMBER:	1039791	Contact: Ben Robinson 01480 412107

© English Heritage

SITE NAME:	Multivallate hillfort at Hunsbury Hill		
DESIGNATION:	Scheduled Monument	LIST ENTRY NUMBER:	1012150
CONDITION:	Extensive significant problems	TREND:	Declining
PRINCIPAL VULNERABILITY:	Scrub/tree growth	NEW ENTRY ?:	No
OWNER TYPE:	Local authority	CONTACT:	Ben Robinson 01480 412107

PRIORITY CATEGORIES

Immediate risk of further rapid deterioration or loss of fabric; no А

- solution agreed. Immediate risk of further rapid В deterioration or loss of fabric; solution agreed but not yet implemented.
- C Slow decay; no solution agreed.
- Slow decay; solution agreed but F not yet implemented.

D

Е

Under repair or in fair to good repair, but no user identified; or under threat of vacancy with no obvious new user (applicable only to buildings capable of beneficial use)

Repair scheme in progress and (where applicable) end use or user identified; functionally redundant buildings with new use agreed but not yet implemented.

NOTE Last year's priority category is shown in brackets, otherwise 'New entry' is noted.

ABBREVIATIONS

ŬA

- Conservation Area Listed Building CA LB
- LPA
- Local Planning Authority National Park NP
- RPG Registered Park and Garden Scheduled Monument

- SM
- Unitary Authority World Heritage Site WHS

HERITAGE AT RISK 2013 / EAST MIDLANDS / NORTHAMPTON / SOUTH NORTHAMPTONSHIRE

SITE NAME:	St Crispin Hospital, Upton		
DESIGNATION:	Conservation Area, 2 LBs	NEW ENTRY ?:	No
CONDITION:	Very bad	TREND:	Improving significantly
VULNERABILITY:	Medium	CONTACT:	Jenny Ballinger (LPA) 01604 837787

SOUTH NORTHAMPTONSHIRE

- Allinon	SITE NAME:	Terrace gardens, Castle Ashby Park, Castle Ashby	Terraced gardens, 1864, to north and east of Castle Ashby House. Designed by WB Thomas with decorated Blashfield
© English Heritage Archive	DESIGNATION:	Listed Building grade II*, RPG grade I, CA	terracotta balustrading and other features. Balustrade in very poor state and large sections have been dismantled. Part replacement with artificial replica.
	CONDITION:	Very bad	
	OCCUPANCY:	N/A	
	PRIORITY CATEGORY:	A (A)	
	OWNER TYPE:	Private	
	LIST ENTRY NUMBER:	1189676	Contact: Ben Robinson 01480 412107

	SITE NAME:	Stable block and outbuildings at Wakefield Lodge, Potterspury	Stable block, outbuildings and attached walls and gate piers. Mid C18. Maintenance required to interior.
	DESIGNATION:	Listed Building grade II*	
	CONDITION:	Poor	
	OCCUPANCY:	Part occupied/part in use	
	PRIORITY CATEGORY:	E (E)	
	OWNER TYPE:	Private	
nglish Heritage	LIST ENTRY NUMBER:	1190683	Contact: Ben Robinson 01480 412107

© Eng



SITE NAME:	Manor House, Thorpe Mandeville, Thorpe Mandeville	Manor House, early C18 with mid C19 and C20 additions. The condition of several principal roof slopes is of cause for
DESIGNATION:	Listed Building grade II*	concern. There is evidence of extensive slate slippage, missing ridge tiles and leaking gutters. Minor repairs to the
CONDITION:	Poor	roofs and rainwater goods have been undertaken. The new owner is exploring options for repair and future use.
OCCUPANCY:	Part occupied/part in use	
PRIORITY CATEGORY:	C (New entry)	
OWNER TYPE:	Private	
LIST ENTRY NUMBER:	1041127	Contact: Ben Robinson 01480 412107

© English Heritage



© English Heritage

Fabric is of C12/C13 origin with early C14 additions and alterations. Restored c1870 and 1881-2 by JM Townsend. SITE NAME: Church of St Leonard, Main Street, Aston Le Walls The church is well cared for but by 2011 nave roof DESIGNATION: Listed Place of Worship grade I covering had reached the end of its life and west porch slates fixings were failing leading to internal ceiling plaster CONDITION: Fair failures. A Heritage Lottery Fund grant was offered PRIORITY CATEGORY: F (D) December 2011 to repair the roofs, west porch ceiling plaster and clerestory masonry. Work was completed in OWNER TYPE: Religious organisation June 2013. There are some structural cracks to the tower which is being investigated. LIST ENTRY NUMBER: 1040412 Contact: Ben Robinson 01480 412107

PRIORITY CATEGORIES

- Immediate risk of further rapid deterioration or loss of fabric; no А
- solution agreed. Immediate risk of further rapid deterioration or loss of fabric; В solution agreed but not yet implemented.
- C Slow decay; no solution agreed.
- Slow decay; solution agreed but F not yet implemented.

D

Е

Under repair or in fair to good repair, but no user identified; or under threat of vacancy with no obvious new user (applicable only to buildings capable of beneficial use).

Repair scheme in progress and (where applicable) end use or user identified; functionally redundant buildings with new use agreed but not yet implemented.

NOTE Last year's priority category is shown in brackets, otherwise 'New entry' is noted.

- CA
- Conservation Area Listed Building Local Planning Authority National Park LB LPA
- NP
- RPG Registered Park and Garden Scheduled Monument
- SM
- UA Unitary Authority WHS World Heritage Site
- 55

HERITAGE AT RISK 2013 / EAST MIDLANDS / SOUTH NORTHAMPTONSHIRE / WELLINGBOROUGH

SITE NAME:	Roman villa, Chipping Warden and Edgcote		
DESIGNATION:	Scheduled Monument	LIST ENTRY NUMBER:	1006616
CONDITION:	Generally satisfactory but with significant localised problems	TREND:	Improving
PRINCIPAL VULNERABILITY:	Development requiring planning permission	NEW ENTRY?:	No
OWNER TYPE:	Private	CONTACT:	Ben Robinson 01480 412107
SITE NAME:	Roman villa south east of Cosgrove Hall, Cosgrove	9	
DESIGNATION:	Scheduled Monument, part in CA	LIST ENTRY NUMBER:	1003874
CONDITION:	Extensive significant problems	TREND:	Declining
PRINCIPAL VULNERABILITY:	Arable ploughing	NEW ENTRY?:	No
OWNER TYPE:	Private	CONTACT:	Ben Robinson 01480 412107
SITE NAME:	Roman villa north of Road Hill Farm, Harpole		
DESIGNATION:	Scheduled Monument	LIST ENTRY NUMBER:	1003901
CONDITION:	Extensive significant problems	TREND:	Declining
PRINCIPAL VULNERABILITY:	Arable ploughing	NEW ENTRY?:	No
OWNER TYPE:	Private	CONTACT:	Ben Robinson 01480 412107
SITE NAME:	Roman villa south east of Stokegap Lodge, Stoke B	ruerne	
DESIGNATION:	Scheduled Monument	LIST ENTRY NUMBER:	1003878
CONDITION:	Extensive significant problems	TREND:	Declining
PRINCIPAL VULNERABILITY:	Arable ploughing	NEW ENTRY?:	No
OWNER TYPE:	Private	CONTACT:	Ben Robinson 01480 412107
SITE NAME:	Sulgrave bowl barrow, Sulgrave		
DESIGNATION:	Scheduled Monument	LIST ENTRY NUMBER:	1010248
CONDITION:	Generally unsatisfactory with major localised problems	TREND:	Declining
PRINCIPAL VULNERABILITY:	Animal burrowing - moderate	NEW ENTRY?:	No
OWNER TYPE:	Private	CONTACT:	Ben Robinson 01480 412107

WELLINGBOROUGH

n 44	SITE NAME:	Chester House, Higham Road, Irchester	Farmhouse, late C17 and C18. The farmhouse suffered a serious fire in May 2010, leading to complete loss of the
	DESIGNATION:	Listed Building grade II*	roof and gutting of the interior. Repair of the roof and external envelope was completed in early 2013. A Heritage
	CONDITION:	Fair	Lottery Fund Stage I grant was awarded to develop the Chester Farm site for heritage, education and commercial
	OCCUPANCY:	Vacant/not in use	uses. Discussions are being held on restoration of the
	PRIORITY CATEGORY:	F (B)	farmhouse interior, with the aim of using the building as offices.
	OWNER TYPE:	Local authority	
e	LIST ENTRY NUMBER:	1371729	Contact: Ben Robinson 01480 412107

© English Heritage

SITE NAME:	Site revealed by aerial photography north of Easton Lodge, Easton Maudit		
DESIGNATION:	Scheduled Monument	LIST ENTRY NUMBER:	1003876
CONDITION:	Extensive significant problems	TREND:	Declining
PRINCIPAL VULNERABILITY:	Arable ploughing	NEW ENTRY?:	No
OWNER TYPE:	Private	CONTACT:	Ben Robinson 01480 412107

PRIORITY CATEGORIES

A Immediate risk of further rapid deterioration or loss of fabric; no

- Immediate risk of further rapid deterioration or loss of fabric; solution agreed but not yet В implemented.
- C Slow decay; no solution agreed.

 D Slow decay; solution agreed but F not yet implemented.
 E Under repair or in fair to good repair, but no user identified; or under threat of vacancy with no obvious new user (applicable only to buildings capable of beneficial use) use).

Repair scheme in progress and (where applicable) end use or user identified; functionally redundant buildings with new use agreed but not yet implemented.

NOTE Last year's priority category is shown in brackets, otherwise 'New entry' is noted.

ABBREVIATIONS

- CA LB LPA NP RPG SM
- Conservation Area Listed Building Local Planning Authority National Park Registered Park and Garden Scheduled Monument

UA Unitary Authority WHS World Heritage Site

HERITAGE AT RISK 2013 / EAST MIDLANDS / WELLINGBOROUGH / NOTTINGHAM, CITY OF (UA)

SITE NAME:	Romano-British settlement and pottery kilns west	of Ecton North Loo	dge, Ecton / Sywell
DESIGNATION:	Scheduled Monument	LIST ENTRY NUMBER:	1006636
CONDITION:	Extensive significant problems	TREND:	Declining
PRINCIPAL VULNERABILITY:	Arable ploughing	NEW ENTRY?:	No
OWNER TYPE:	Private	CONTACT:	Ben Robinson 01480 412107
SITE NAME:	Wellingborough Town Centre		
DESIGNATION:	Conservation Area	NEW ENTRY?:	No
CONDITION:	Poor	TREND:	Deteriorating
VULNERABILITY:	Low	CONTACT:	Alex Stevenson (LPA) 01933 231925

NOTTINGHAM, CITY OF (UA)

SITE NAME:	Alfreton Road/Gamble Street, Nottingham		
DESIGNATION:	Conservation Area, 2 LBs	NEW ENTRY?:	No
CONDITION:	Very bad	TREND:	Deteriorating
VULNERABILITY:	High	CONTACT:	Thomas Street (LPA) 0115 8764080
SITE NAME:	Basford Hall, Nottingham		
DESIGNATION:	Conservation Area, LB grade II	NEW ENTRY?:	Yes
CONDITION:	Poor	TREND:	No significant change
VULNERABILITY:	High	CONTACT:	Thomas Street (LPA) 0115 8764080
SITE NAME:	Canning Circus, Nottingham		
DESIGNATION:	Conservation Area, 25 LBs, RPG grade II	NEW ENTRY ?:	No
CONDITION:	Very bad	TREND:	Deteriorating
VULNERABILITY:	Medium	CONTACT:	Thomas Street (LPA) 0115 8764080
site name:	Hine Hall, Nottingham		
DESIGNATION:	Conservation Area	NEW ENTRY?:	No
CONDITION:	Poor	TREND:	Deteriorating
VULNERABILITY:	Medium	CONTACT:	Thomas Street (LPA) 0115 8764080
SITE NAME:	Mapperley Hospital, Nottingham		
DESIGNATION:	Conservation Area, LB grade II	NEW ENTRY ?:	Yes
CONDITION:	Fair	TREND:	Deteriorating
VULNERABILITY:	Medium	CONTACT:	Thomas Street (LPA) 0115 8764080
SITE NAME:	New Lenton, Nottingham		
DESIGNATION:	Conservation Area, 8 LBs	NEW ENTRY ?:	No
CONDITION:	Poor	TREND:	Deteriorating
VULNERABILITY:	Low	CONTACT:	Thomas Street (LPA) 0115 8764080
SITE NAME:	Nottingham Canal, Nottingham		
DESIGNATION:	Conservation Area, 8 LBs	NEW ENTRY?:	Yes
CONDITION:	Very bad	TREND:	Improving significantly

PRIORITY CATEGORIES

- Immediate risk of further rapid deterioration or loss of fabric; no А
- solution agreed. Immediate risk of further rapid deterioration or loss of fabric; solution agreed but not yet В implemented.
- C Slow decay; no solution agreed.

 D Slow decay; solution agreed but F not yet implemented.
 E Under repair or in fair to good repair, but no user identified; or under threat of vacancy with no obvious new user (applicable only to buildings capable of beneficial use) use).

Repair scheme in progress and (where applicable) end use or user identified; functionally redundant buildings with new use agreed but not yet implemented.

NOTE Last year's priority category is shown in brackets, otherwise 'New entry' is noted.

- CA Conservation Area LB Listed Building LPA Local Planning Authon NP National Park RPG Registered Park and 0 SM Scheduled Monumen UA Unitary Authority WHS World Heritage Site
 - Conservation Area Listed Building Local Planning Authority National Park Registered Park and Garden Scheduled Monument

HERITAGE AT RISK 2013 / EAST MIDLANDS / NOTTINGHAM, CITY OF (UA) / ASHFIELD

SITE NAME:	Old Sneinton, Nottingham		
DESIGNATION:	Conservation Area, 7 LBs	NEW ENTRY ?:	No
CONDITION:	Very bad	TREND:	Deteriorating
VULNERABILITY:	Medium	CONTACT:	Thomas Street (LPA) 0115 876408
SITE NAME:	Sneinton Market, Nottingham		
DESIGNATION:	Conservation Area, 9 LBs	NEW ENTRY ?:	No
CONDITION:	Very bad	TREND:	Deteriorating
VULNERABILITY:	High	CONTACT:	Thomas Street (LPA) 0115 876408
SITE NAME:	Star Buildings, Nottingham		
DESIGNATION:	Conservation Area	NEW ENTRY ?:	No
CONDITION:	Fair	TREND:	Deteriorating
VULNERABILITY:	Medium	CONTACT:	Thomas Street (LPA) 0115 876408
SITE NAME:	The Arboretum, Nottingham		
DESIGNATION:	Conservation Area, 39 LBs, RPG grade II	NEW ENTRY ?:	No
CONDITION:	Very bad	TREND:	No significant change
VULNERABILITY:	Low	CONTACT:	Thomas Street (LPA) 0115 876408
SITE NAME:	The Station, Nottingham		
DESIGNATION:	Conservation Area, 5 LBs	NEW ENTRY ?:	No
CONDITION:	Very bad	TREND:	Deteriorating
VULNERABILITY:	Medium	CONTACT:	Thomas Street (LPA) 0115 876408
SITE NAME:	Waterloo Promenade, Nottingham		
DESIGNATION:	Conservation Area, 5 LBs	NEW ENTRY ?:	Yes
CONDITION:	Poor	TREND:	Deteriorating
VULNERABILITY:	Medium	CONTACT:	Thomas Street (LPA) 0115 876408
SITE NAME:	Wilford House, Nottingham		
DESIGNATION:	Conservation Area, 2 LBs	NEW ENTRY?:	No
CONDITION:	Poor	TREND:	No significant change
VULNERABILITY:	High	CONTACT:	Thomas Street (LPA) 0115 876408

NOTTINGHAMSHIRE

ASHFIELD



© English Heritage

SITE NAME:	Annesley Hall, Annesley	CI3
DESIGNATION:	Registered Park and Garden grade II*, 5 LBs, 2 SMs	terr gro coh
CONDITION:	Generally satisfactory but with significant localised problems	dev Stev first
VULNERABILITY:	High	parl
TREND:	Stable	wou Nev
NEW ENTRY?:	No	
OWNER TYPE:	Mixed, multiple owners	
LIST ENTRY NUMBER:	1001077	Cor

3 park with remains of C13 motte and bailey castle. C17 races abut the Hall with late C19 garden, pleasure ounds and walled garden. Site at risk due to lack of nesive management and internal and external velopment pressures. Support via Environmental wardship and ongoing dialogue with Forest Enterprise in t instance. Research and survey on extent of surviving kland features and interpretation of archive sources ould be of great benefit, particularly across Annesley, wstead and Papplewick.

ntact: Ben Robinson 01480 412107

PRIORITY CATEGORIES

- Immediate risk of further rapid deterioration or loss of fabric; no А
- solution agreed. Immediate risk of further rapid deterioration or loss of fabric; В solution agreed but not yet implemented.
- C Slow decay; no solution agreed.
- D Slow decay; solution agreed but F not yet implemented.

Е

use).

Under repair or in fair to good repair, but no user identified; or under threat of vacancy with no obvious new user (applicable only to buildings capable of beneficial

Repair scheme in progress and (where applicable) end use or user identified; functionally redundant buildings with new use agreed but not yet implemented.

NOTE Last year's priority category is shown in brackets, otherwise 'New entry' is noted.

- CA LB
- LPA
- Conservation Area Listed Building Local Planning Authority National Park NP RPG
- Registered Park and Garden Scheduled Monument SM
- UA Unitary Authority WHS World Heritage Site

HERITAGE AT RISK 2013 / EAST MIDLANDS / ASHFIELD / BASSETLAW

SITE NAME:	Annesley, Annesley / Newstead		
DESIGNATION:	Conservation Area	NEW ENTRY ?:	Yes
CONDITION:	Very bad	TREND:	Deteriorating
VULNERABILITY:	High	CONTACT:	Simon Britt (LPA) 01909 533427

BASSETLAW

	SITE NAME:	Worksop Priory gatehouse, Cheapside, Worksop	Gatehouse, early C14. Poor condition, with laminated stonework and advanced decay to the sculptural figures.
	DESIGNATION:	Listed Building grade I, CA	The main first floor hall is in partial use as a dance studio. The gatehouse requires comprehensive repair, as
	CONDITION:	Poor	demonstrated by a condition survey funded by grant aid from English Heritage. Repairs to chapel are to be carried
	OCCUPANCY:	Part occupied/part in use	out with funding secured via a Repair Grant for Places of
	PRIORITY CATEGORY:	D (D)	Worship.
	OWNER TYPE:	Religious organisation	
	LIST ENTRY NUMBER:	1045028	Contact: Ben Robinson 01480 412107

© English Heritage

State and the	SITE NAME:	Worksop Manor Lodge, Lodge Farm Lane, Worksop	Hunting Lodge circa 1590 to Worksop Manor by Robert Smythson. Devastated by fire in June 2007. Roof and upper
	DESIGNATION:	Listed Building grade I	three floors destroyed. Front gable taken down due to instability. Temporary roof in place.
	CONDITION:	Poor	
	OCCUPANCY:	Part occupied/part in use	
	PRIORITY CATEGORY:	A (A)	
Ċ.	OWNER TYPE:	Private	
	LIST ENTRY NUMBER:	1045041	Contact: Ben Robinson 01480 412107

© English Heritage

© English Heritage

		-
TATE	A	

	SITE NAME:	Remains of cloister wall adjoining Church of St Cuthbert and St Mary, Worksop Priory, Priorswell Road, Worksop	Remains of cloister wall to Augustinian monastery founded in C12. Fair condition but with some loose stonework. Requires monitoring and maintenance given vulnerability to vandalism in this area. Local authority grant offered for
	DESIGNATION:	Listed Building grade I, CA	condition survey and management plan.
	CONDITION:	Fair	
	OCCUPANCY:	N/A	
	PRIORITY CATEGORY:	C (C)	
	OWNER TYPE:	Religious organisation	
	LIST ENTRY NUMBER:	1156758	Contact: Ben Robinson 01480 412107



Ruined church dating to early C12, of ashlar, dressed SITE NAME: Church of St James, Haughton rubble and coursed rubble. Remains include nave, chancel, Scheduled Monument and Listed and north chantry. Trees growing close to the base of the main upstanding remains. The corner of the west wall is DESIGNATION: Building grade II* collapsing. Vegetation growth over early herringbone CONDITION: Poor fabric. OCCUPANCY: N/A PRIORITY CATEGORY: C (C) OWNER TYPE: Private LIST ENTRY NUMBER: 1006396 and 1267085 Contact: Ben Robinson 01480 412107

© English Heritage

PRIORITY CATEGORIES

- Immediate risk of further rapid deterioration or loss of fabric; no А
- solution agreed. Immediate risk of further rapid deterioration or loss of fabric; В solution agreed but not yet implemented.
- C Slow decay; no solution agreed.
- Slow decay; solution agreed but F not yet implemented.

D

Е

Under repair or in fair to good repair, but no user identified; or under threat of vacancy with no obvious new user (applicable only to buildings capable of beneficial use).

Repair scheme in progress and (where applicable) end use or user identified; functionally redundant buildings with new use agreed but not yet implemented.

NOTE Last year's priority category is shown in brackets, otherwise 'New entry' is noted.

- CA
- LB LPA
- Conservation Area Listed Building Local Planning Authority National Park NP RPG
- Registered Park and Garden Scheduled Monument
- SM
- UA Unitary Authority WHS World Heritage Site
- 59

HERITAGE AT RISK 2013 / EAST MIDLANDS / BASSETLAW

	SITE NAME:	Hodsock Priory Gatehouse, Hodsock	Early C16 gatehouse and bridge. Imposing entrance to later house with gardens. Whilst the house is occupied and used
	DESIGNATION:	Listed Building grade I	as a wedding venue, the gatehouse is unused and requires comprehensive maintenance. Owner is aware of the
	CONDITION:	Fair	situation and has commissioned a professional condition survey.
	OCCUPANCY:	Vacant/not in use	
	PRIORITY CATEGORY:	C (C)	
	OWNER TYPE:	Private	
tage	LIST ENTRY NUMBER:	87689	Contact: Ben Robinson 01480 412107



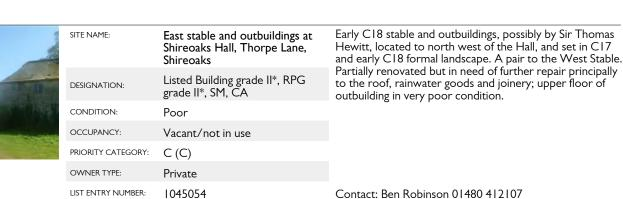
	SITE NAME:	Gateway and walls from Manor Farm to churchyard, Torksey Street, Rampton	Limestone gate and brick walls, mid C16. Stonework on the south face is very eroded, particularly on decorative plaques and lintel above the gateway; repointing is needed	
	DESIGNATION:	Listed Building grade I	The north face (including plaques) is less eroded, but repointing also needed. Brick walls are eroded and in need	
	CONDITION:	Poor	of repointing.	
	OCCUPANCY:	N/A		
	PRIORITY CATEGORY:	D (D)		
	OWNER TYPE:	Private		
	LIST ENTRY NUMBER:	1276407	Contact: Ben Robinson 01480 412107	

© English Heritage

© English Heritage

© English Herita





	SITE NAME:	Shireoaks Hall, Thorpe Lane, Shireoaks	Country house, circa 1600 with later alterations, set in remains of C17 and early C18 gardens. Rubble eroded. In
TILLEV.	DESIGNATION:	Listed Building grade II*, RPG grade II*, SM, CA	need of repointing. Structural cracks, sections of ashlar dressings missing. Some parts unroofed, some windows unglazed/unboarded. North east elevation is partially
TITT	CONDITION:	Very bad	collapsed and overgrown. Large cracks visible on upper storey raising risk of further significant deterioration and
	OCCUPANCY:	Vacant/not in use	possible collapse.
	PRIORITY CATEGORY:	A (A)	
	OWNER TYPE:	Private	
© English Heritage	LIST ENTRY NUMBER:	1370408	Contact: Ben Robinson 01480 412107



	SITE NAME:	West stable at Shireoaks Hall, Thorpe Lane, Shireoaks	Early C18 stable and outbuildings, possibly by Sir Thomas Hewitt, located to north west of the Hall, and set in C17		
	DESIGNATION:	Listed Building grade II*, RPG grade II*, SM, CA	and early C18 formal landscape. A pair to the East Stable. Partially renovated but in need of further repairs especially to roof and also stonework of the outbuilding.		
	CONDITION:	Poor	-		
	OCCUPANCY:	Vacant/not in use			
	PRIORITY CATEGORY:	C (C)			
	OWNER TYPE:	Private			
	LIST ENTRY NUMBER:	1045055	Contact: Ben Robinson 01480 412107		

© English Heritage

PRIORITY CATEGORIES

- Immediate risk of further rapid deterioration or loss of fabric; no А
- solution agreed. Immediate risk of further rapid deterioration or loss of fabric; В solution agreed but not yet implemented.
- C Slow decay; no solution agreed.
- Slow decay; solution agreed but F not yet implemented.

D

Е

Under repair or in fair to good repair, but no user identified; or under threat of vacancy with no obvious new user (applicable only to buildings capable of beneficial use).

Repair scheme in progress and (where applicable) end use or user identified; functionally redundant buildings with new use agreed but not yet implemented.

NOTE Last year's priority category is shown in brackets, otherwise 'New entry' is noted.

- CA LB
- LPA
- Conservation Area Listed Building Local Planning Authority National Park NP RPG
- Registered Park and Garden Scheduled Monument SM
- UA Unitary Authority WHS World Heritage Site

HERITAGE AT RISK 2013 / EAST MIDLANDS / BASSETLAW



SITE NAME: Arch at Serlby Park, Serlby Road, Serlby, Styrrup with Oldcotes DESIGNATION: Listed Building grade II* CONDITION: Poor OCCUPANCY: N/A PRIORITY CATEGORY: C (C) OWNER TYPE: Private LIST ENTRY NUMBER: 1224495 Contact: Ben Robinson 01480 412107

Early C18 archway of dressed coursed rubble stone and brick. Erosion of stone and extensive open mortar jointing.

© English Heritage



	SITE NAME:	Church of St Peter and St Paul, North Green, East Drayton	A parish church of late C12 origins with C13 and C15 work. Restored in 1857 by the Ecclesiastical
	DESIGNATION:	Listed Place of Worship grade I, CA	Commissioners. Heavily embattled and described by Pevsner as a 'very complete' late medieval church externally. The condition of the roof timbers is very poor
	CONDITION:	Very bad	where primary beam ends and wall plates are set into masonry. Clear evidence of extensive deathwatch beetle
	PRIORITY CATEGORY:	B (B)	activity. Unsympathetic repairs carried out previously. A
	OWNER TYPE:	Religious organisation	Repair Grant for Places of Worship was offered December 2011, and repair works are due to commence late summer
	LIST ENTRY NUMBER:	1212946	2013.

© English Heritage



Contact: Ben Robinson 01480 412107 A grand parish church in the centre of East Retford. C13 SITE NAME Church of St Swithun, Churchgate, East Retford origins, with major rebuilding work in the 1650s following the collapse of the central tower. The church is suffering Listed Place of Worship grade from many leaks internally with the south transept of DESIGNATION: II*, CA particular concern. Repairs needed to roof coverings, rainwater goods and high level masonry repairs. Some roof CONDITION: Very bad coverings repaired with a Repair Grant for Places of PRIORITY CATEGORY: Worship in 2010 and a further grant offered in 2011 to B (B) repair the tower and transept roofs. Repair work due to OWNER TYPE: Religious organisation commence summer 2013. LIST ENTRY NUMBER: 1370346 Contact: Ben Robinson 01480 412107

© English Heritage

	SITE NAME:	Church of St Mary, Park Street, Worksop	A lofty urban church consisting principally of a simple nave with eastern semi-octagonal sanctuary. Constructed as a
	DESIGNATION:	Listed Place of Worship grade II, CA	single design circa 1838 by ME Hadfield for the Duke of Norfolk. The roof coverings are suffering from nail fatigue and consequent regular slippage from the steep pitches.
	CONDITION:	Poor	Repairs are also required to parapet gutters and rainwater goods. A Repair Grant for Places of Worship was offered
	PRIORITY CATEGORY:	D (D)	in March 2012 and repair work due to commence summer
A CONTRACTOR	OWNER TYPE:	Religious organisation	2013.
	LIST ENTRY NUMBER:	1045758	Contact: Ben Robinson 01480 412107

© English Heritage

SITE NAME:	Roman fort and a section of Roman road 350m north west of Holly House Farm, Scaftworth			
DESIGNATION:	Scheduled Monument	LIST ENTRY NUMBER:	1018529	
CONDITION:	Extensive significant problems	TREND:	Declining	
PRINCIPAL VULNERABILITY:	Drainage/dewatering	NEW ENTRY?:	No	
OWNER TYPE:	Private	CONTACT:	Ben Robinson 01480 412107	

PRIORITY CATEGORIES

Immediate risk of further rapid deterioration or loss of fabric; no А

D

Е

- solution agreed. Immediate risk of further rapid В deterioration or loss of fabric; solution agreed but not yet implemented.
- C Slow decay; no solution agreed.
- Slow decay; solution agreed but $\ \ F$ not yet implemented.

Under repair or in fair to good repair, but no user identified; or under threat of vacancy with no obvious new user (applicable only to buildings capable of beneficial use).

Repair scheme in progress and (where applicable) end use or user identified; functionally redundant buildings with new use agreed but not yet implemented.

NOTE Last year's priority category is shown in brackets, otherwise 'New entry' is noted.

- LB
- I PA
- Conservation Area Listed Building Local Planning Authority National Park NP
- RPG Registered Park and Garden Scheduled Monument SM
- UA WHS
 - Unitary Authority World Heritage Site

HERITAGE AT RISK 2013 / EAST MIDLANDS / BASSETLAW / BROXTOWE

	SITE NAME:	Shireoaks Hall, Shireoaks	The core of an extensive late C17 and early C18 landscape
	DESIGNATION: grade	Registered Park and Garden grade II*, 4 LBs, part in SM, part in CA	park with early C17 gardens and a grand late C17 water feature. The site is deteriorating, in multiple ownership with buildings at risk and a lack of strategic management. External development has had an impact upon its setting
MALAXE	CONDITION:	Extensive significant problems	and understanding.
	VULNERABILITY:	High	
a stalling	TREND:	Declining	
	NEW ENTRY?:	No	
© English Heritage	OWNER TYPE:	Private, multiple owners	
	LIST ENTRY NUMBER:	1000367	Contact: Ben Robinson 01480 412107

SITE NAME:	Nether Langwith, Langwith		
DESIGNATION:	Conservation Area	NEW ENTRY ?:	Yes
CONDITION:	Very bad	TREND:	No significant change
VULNERABILITY:	Low	CONTACT:	Oliver Scott (LPA) 01909 533191
SITE NAME:	Worksop		
DESIGNATION:	Conservation Area, 60 LBs, SM	NEW ENTRY ?:	No
DESIGNATION: CONDITION:	Conservation Area, 60 LBs, SM Very bad	NEW ENTRY?: TREND:	No Improving

BROXTOWE

解釋

	SITE NAME:	Bennerley Viaduct, Awsworth Road (Part located in Erewash Borough), Awsworth	Railway viaduct, 1878-9. Lattice ironwork structure. Disused but partly repaired. The risk arises from the need for continuing maintenance.
	DESIGNATION:	Listed Building grade II*	
	CONDITION:	Fair	
	OCCUPANCY:	N/A	
© English Heritage	PRIORITY CATEGORY:	C (C)	
	OWNER TYPE:	Charity (non-heritage)	
	LIST ENTRY NUMBER:	1140437	Contact: Ben Robinson 01480 412107



ALC: NAME	SITE NAME:	Remains of Beauvale Priory, New Road, Greasley	Ruins of Carthusian Monastery, 1143-1537. Extensive repairs carried out with English Heritage and
ALL MORE TO	DESIGNATION:	Scheduled Monument and Listed Buildings - 2 grade II, 2 LBs	Nottinghamshire County Council grant aid. Some further works required to Gatehouse.
	CONDITION:	Poor	
	OCCUPANCY:	N/A	
	PRIORITY CATEGORY:	F (F)	
5	OWNER TYPE:	Other not for profit group	
	LIST ENTRY NUMBER:	1002920 and 1278052; 1248104	Contact: Ben Robinson 01480 412107

© English Heritage

PRIORITY CATEGORIES

- Immediate risk of further rapid deterioration or loss of fabric; no А
- Immediate risk of further rapid deterioration or loss of fabric; solution agreed but not yet В implemented.
- C Slow decay; no solution agreed.

 D Slow decay; solution agreed but F not yet implemented.
 E Under repair or in fair to good repair, but no user identified; or under threat of vacancy with no obvious new user (applicable only to buildings capable of beneficial use) use).

Repair scheme in progress and (where applicable) end use or user identified; functionally redundant buildings with new use agreed but not yet implemented.

NOTE Last year's priority category is shown in brackets, otherwise 'New entry' is noted.

- CA Conservation Area LB Listed Building LPA Local Planning Authon NP National Park RPG Registered Park and 0 SM Scheduled Monumen UA Unitary Authority WHS World Heritage Site

 - Conservation Area Listed Building Local Planning Authority National Park Registered Park and Garden Scheduled Monument

HERITAGE AT RISK 2013 / EAST MIDLANDS / BROXTOWE / GEDLING

a to	SITE NAME:	Summerhouse at the Yews, Kimberly Road, Nuthall	A Gothic summerhouse dating to 1759, probably by Thomas Wright, formerly in the garden of Nuthall Temple.
	DESIGNATION:	Listed Building grade II*, CA	Coursed and square rubble and brick with ashlar dressings and pantile roof. The roof has gone at the apex and ashlar
00.	CONDITION:	Poor	steps are subsiding.
	OCCUPANCY:	Vacant/not in use	
	PRIORITY CATEGORY:	C (C)	
State State	OWNER TYPE:	Private	
sh Heritage	LIST ENTRY NUMBER:	1248177	Contact: Ben Robinson 01480 412107

SITE NAME:	Greasley Castle, Greasley		
DESIGNATION:	Scheduled Monument, 3 LBs	LIST ENTRY NUMBER:	1020943
CONDITION:	Generally unsatisfactory with major localised problems	TREND:	Declining
PRINCIPAL VULNERABILITY:	Deterioration - in need of management	NEW ENTRY?:	No
OWNER TYPE:	Private CONTACT:		Ben Robinson 01480 412107
SITE NAME:	Eastwood		
DESIGNATION:	Conservation Area, 4 LBs	NEW ENTRY?:	No
CONDITION:	Very bad	TREND:	No significant change
VULNERABILITY:	High	CONTACT:	Martin Rich (LPA) 0115 917 3468
site name:	Kimberley		
DESIGNATION:	Conservation Area, LB grade II	NEW ENTRY?:	No
CONDITION:	Very bad	TREND:	Unknown
VULNERABILITY:	Medium	CONTACT:	Martin Rich (LPA) 0115 917 3468
SITE NAME:	Nuthall		
DESIGNATION:	Conservation Area, 12 LBs	NEW ENTRY?:	No
CONDITION:	Very bad	TREND:	No significant change
VULNERABILITY:	High	CONTACT:	Martin Rich (LPA) 0115 917 3468

GEDLING

© English Heritage

© English

SITE NAME:	Newstead Abbey and adjoining boundary wall, Newstead Park, Newstead	FL
DESIGNATION:	Listed Building grade I, RPG grade II*	r r
CONDITION:	Fair	
OCCUPANCY:	Part occupied/part in use	
PRIORITY CATEGORY:	C (C)	
OWNER TYPE:	Local authority	
LIST ENTRY NUMBER:	1265325	C

Priory circa 1165, country house, now museum. Home of Lord Byron, poet. Set in formal gardens with medieval origins. Stonework of the ruined west end of abbey requires repair. Nottingham City Council is now operating reduced opening hours to the house (Sundays only).

Contact: Ben Robinson 01480 412107

PRIORITY CATEGORIES

- Immediate risk of further rapid deterioration or loss of fabric; no А
- Immediate risk of further rapid deterioration or loss of fabric; solution agreed but not yet В implemented.
- C Slow decay; no solution agreed.

 D Slow decay: solution agreed but F not yet implemented.
 E Under repair or in fair to good repair, but no user identified; or under threat of vacancy with no obvious new user (applicable only to buildings capable of beneficial use) use).

Repair scheme in progress and (where applicable) end use or user identified; functionally redundant buildings with new use agreed but not yet implemented.

NOTE Last year's priority category is shown in brackets, otherwise 'New entry' is noted.

- CA LB
- **L**PA
- NP RPG SM
- Conservation Area Listed Building Local Planning Authority National Park Registered Park and Garden Scheduled Monument
- UA Unitary Authority WHS World Heritage Site

HERITAGE AT RISK 2013 / EAST MI	dlands / gedling / i	MANSFIELD		
dock, Ne		The Cannon Fort and adjoining dock, Newstead Park, Newstead	across the lake a Lord Byron kept	1750 built as an eye-catcher to be seen nd as a mooring for the ship which the fifth for entertaining his friends with mock
TAN THE	DESIGNATION:	Listed Building grade II*, RPG grade II*	naval battles. Upper lake of medieval origin, extended in the 1740s, is located in the grounds to the west of the abbey. Structurally sound but needs maintenance. Nottingham City Council has submitted Heritage Lottery Fund application.	
	CONDITION:	Fair		
	OCCUPANCY:	N/A		
	PRIORITY CATEGORY: D (D)			
© English Heritage	OWNER TYPE:	Local authority		
	LIST ENTRY NUMBER:	1264406	Contact: Ben Rol	binson 01480 412107
	SITE NAME:	Church of the Good Shepherd, Thackery's Lane, Woodthorpe	A fine modern concrete church designed on Liturgica Movement principles with stained glass windows by P	
*	DESIGNATION:	Listed Place of Worship grade II*	problems requiri	hurch is suffering severe concrete decay ng urgent specialist attention to avoid loss
1	CONDITION:	Poor	of historic fabric.	Evidence of water ingress. The limited of covering necessitates renewal. A Repair
	PRIORITY CATEGORY:	B (B)	Grant for Places	of Worship was offered in December
The contract of	OWNER TYPE:	Religious organisation	2011 and repair v	work is due to commence in 2013.
	LIST ENTRY NUMBER:	1376603	Contact: Ben Ro	binson 01480 412107
© English Heritage				
SITE NAME:	Round Hill, Lamb	ley		
DESIGNATION:	Scheduled Monur	nent	LIST ENTRY NUMBER:	1006379
CONDITION:	Generally satisfactory but with significant localised problems		TREND:	Declining
PRINCIPAL VULNERABILITY:	Arable clipping		NEW ENTRY?:	No
OWNER TYPE:	Private		CONTACT:	Ben Robinson 01480 412107
MANSFIELD				
SITE NAME:	Roman villa ESE d	of Northfield House		
DESIGNATION:	Scheduled Monur	nent	LIST ENTRY NUMBER:	1006387
CONDITION:	Extensive significa	nt problems	TREND:	Declining
PRINCIPAL VULNERABILITY:	Arable ploughing		NEW ENTRY?:	No
OWNER TYPE:	Private		CONTACT:	Ben Robinson 01480 412107
SITE NAME:	Bridge Street, Ma	Insfield		
DESIGNATION:	Conservation Are	ea, 27 LBs	NEW ENTRY?:	No
CONDITION:	Very bad		TREND:	Deteriorating
VULNERABILITY:	Low		CONTACT:	Denise Varley (LPA) 01623 463806
SITE NAME:	West Gate, Mans	field		
DESIGNATION:	Conservation Are	ea, 26 LBs	NEW ENTRY?:	Yes
CONDITION:	Poor		TREND:	Deteriorating
VULNERABILITY:	Low		CONTACT:	Denise Varley (LPA) 01623 463806

PRIORITY CATEGORIES

Immediate risk of further rapid deterioration or loss of fabric; no А

- Immediate risk of further rapid deterioration or loss of fabric; solution agreed but not yet В
- implemented. C Slow decay; no solution agreed.

 D Slow decay; solution agreed but F not yet implemented.
 E Under repair or in fair to good repair, but no user identified; or under threat of vacancy with no obvious new user (applicable only to buildings capable of beneficial use) use).

Repair scheme in progress and (where applicable) end use or user identified; functionally redundant buildings with new use agreed but not yet implemented.

NOTE Last year's priority category is shown in brackets, otherwise 'New entry' is noted.

- CA Conservation Area LB Listed Building LPA Local Planning Authon NP National Park RPG Registered Park and 0 SM Scheduled Monumen UA Unitary Authority WHS World Heritage Site
 - Conservation Area Listed Building Local Planning Authority National Park Registered Park and Garden Scheduled Monument

NEWARK AND SHERWOOD					
	SITE NAME:	Ollerton Hall, Main Street, Ollerton	Country house, circa 1700. Sold by Local Authority to Pullen Homes in 2007. The new owner subsequently		
	DESIGNATION:	Listed Building grade II*, CA	started to execute the 1990 permission for care home use and undertake limited repairs to the hall. Elements of the		
	CONDITION:	Poor	scheme were unauthorised and enforcement was carried out. Work on site stalled and has not restarted. The owner		
	OCCUPANCY:	Vacant/not in use	has appealed against refusal of permission for residential		
	PRIORITY CATEGORY:	C (C)	conversion.		
salling some state	OWNER TYPE:	Commercial company			
© English Heritage Archive	LIST ENTRY NUMBER:	1045598	Contact: Ben Robinson 01480 412107		



	SITE NAME:	North range at The Saracen's Head, Market Place, Southwell	Unoccupied wing of the Hotel. The Hotel (including the north range) has been dated at circa 1460 with early and
	DESIGNATION:	Listed Building grade II*, CA	late C19 and C20 alterations and additions. The north range is a two storey six bay range of timber-framed close
	CONDITION:	Poor	studding with brick underbuild and nogging. Irregular fenestration with mainly late C19 casements. Some decay,
	OCCUPANCY:	Vacant/not in use	collapse of the lime ash floor and limited penetration by
	PRIORITY CATEGORY:	C (C)	vegetation.
	OWNER TYPE:	Commercial company	
	LIST ENTRY NUMBER:	1369925	Contact: Ben Robinson 01480 412107

© Alan Joyce, Architects



	SITE NAME:	Church of All Saints, Chapel Lane, Coddington	Large parish church, possibly of C13 or C14 origin, with plain clay tile roof. Significant restoration in 1864-5 by GF
	DESIGNATION:	Listed Place of Worship grade II*, CA	Bodley. Extensive nail fatigue to fixing battens and slipped, broken tiles. Potential for fall of isolated tiles or the sudden failure of larger areas of tiling. Various items of maintenance
	CONDITION:	Poor	work required including some high level masonry to flue stack. A Repair Grant for Places of Worship was offere
	PRIORITY CATEGORY:	B (New entry)	December 2012. Development work is underway and the
	OWNER TYPE:	Religious organisation	repairs to the roof and masonry are expected to commence in 2014.
	LIST ENTRY NUMBER:	1157230	Contact: Ben Robinson 01480 412107

: 2	SITE NAME:	Church of St Mary, Church Lane, Kilvington	Small parish church. Rebuilt in 1852 on the site of the earlier church. Built in lias walling there is a consequent
	DESIGNATION:	Listed Place of Worship grade II	widespread stone erosion issue and the south porch has a significant structural fault resulting in a displaced gable and
	CONDITION:	Poor	arch masonry. Associated accumulation of general maintenance needs and low level damp related decay.
	PRIORITY CATEGORY:	A (New entry)	maintenance needs and low level damp related decay.
	OWNER TYPE:	Religious organisation	
LI	LIST ENTRY NUMBER:	178578	Contact: Ben Robinson 01480 412107

© English Heritage

© English Heritage

SITE NAME:	Mound south of Sand Lane, Besthorpe		
DESIGNATION:	Scheduled Monument	LIST ENTRY NUMBER:	1003477
CONDITION:	Generally unsatisfactory with major localised problems	TREND:	Declining
PRINCIPAL VULNERABILITY:	Animal burrowing - moderate	NEW ENTRY?:	No
OWNER TYPE:	Private	CONTACT:	Ben Robinson 01480 412107

PRIORITY CATEGORIES

Immediate risk of further rapid deterioration or loss of fabric; no А

- Immediate risk of further rapid deterioration or loss of fabric; solution agreed but not yet В implemented.
- C Slow decay; no solution agreed.

 D Slow decay; solution agreed but F not yet implemented.
 E Under repair or in fair to good repair, but no user identified; or under threat of vacancy with no obvious new user (applicable only to buildings capable of beneficial use) use).

Repair scheme in progress and (where applicable) end use or user identified; functionally redundant buildings with new use agreed but not yet implemented.

NOTE Last year's priority category is shown in brackets, otherwise 'New entry' is noted.

- CA Conservation Area LB Listed Building LPA Local Planning Authon NP National Park RPG Registered Park and 0 SM Scheduled Monumen UA Unitary Authority WHS World Heritage Site Conservation Area Listed Building Local Planning Authority National Park Registered Park and Garden Scheduled Monument

HERITAGE AT RISK 2013 / EAST MIDLANDS / NEWARK AND SHERWOOD

SITE NAME:	Site discovered by aerial photography NNE of villa	ge, Cromwell	
DESIGNATION:	Scheduled Monument	LIST ENTRY NUMBER:	1003487
CONDITION:	Extensive significant problems	TREND:	Declining
PRINCIPAL VULNERABILITY:	Arable ploughing	NEW ENTRY?:	No
OWNER TYPE:	Private	CONTACT:	Ben Robinson 01480 412107
SITE NAME:	Roman vexillation fortress 310m and 530m south	of Osmanthorpe Ma	anor, Edingley
DESIGNATION:	Scheduled Monument	LIST ENTRY NUMBER:	1018122
CONDITION:	Extensive significant problems	TREND:	Declining
PRINCIPAL VULNERABILITY:	Arable ploughing	NEW ENTRY?:	No
OWNER TYPE:	Private	CONTACT:	Ben Robinson 01480 412107
SITE NAME:	Roman camp 470m south of Carr Banks Farm, Far	nsfield	
DESIGNATION:	Scheduled Monument	LIST ENTRY NUMBER:	1018121
CONDITION:	Extensive significant problems	TREND:	Declining
PRINCIPAL VULNERABILITY:	Arable ploughing	NEW ENTRY?:	No
OWNER TYPE:	Private	CONTACT:	Ben Robinson 01480 412107
SITE NAME:	Moated site 750m north west of Dairy Farm, New	vark	
DESIGNATION:	Scheduled Monument	LIST ENTRY NUMBER:	1016051
CONDITION:	Extensive significant problems	TREND:	Declining
PRINCIPAL VULNERABILITY:	Arable ploughing	NEW ENTRY?:	No
OWNER TYPE:	Private	CONTACT:	Ben Robinson 01480 412107
SITE NAME:	Iron Age settlement, South Muskham		
DESIGNATION:	Scheduled Monument	LIST ENTRY NUMBER:	1003494
CONDITION:	Extensive significant problems	TREND:	Declining
PRINCIPAL VULNERABILITY:	Arable ploughing	NEW ENTRY?:	No
OWNER TYPE:	Private	CONTACT:	Ben Robinson 01480 412107
SITE NAME:	Site of pit alignments, South Muskham		
DESIGNATION:	Scheduled Monument	LIST ENTRY NUMBER:	1003493
CONDITION:	Extensive significant problems	TREND:	Declining
PRINCIPAL VULNERABILITY:	Arable ploughing	NEW ENTRY?:	No
OWNER TYPE:	Private	CONTACT:	Ben Robinson 01480 412107
SITE NAME:	Bowl barrow 160m south east of Wharf Farm, Th	orpe	
DESIGNATION:	Scheduled Monument	LIST ENTRY NUMBER:	1017563
CONDITION:	Extensive significant problems	TREND:	Declining
PRINCIPAL VULNERABILITY:	Arable ploughing	NEW ENTRY?:	No
OWNER TYPE:	Private	CONTACT:	Ben Robinson 01480 412107
SITE NAME:	Newark		
DESIGNATION:	Conservation Area, 351 LBs, RPG grade I, 5 SMs	NEW ENTRY?:	No
CONDITION:	Very bad	TREND:	Unknown

PRIORITY CATEGORIES

Immediate risk of further rapid deterioration or loss of fabric; no А

- B Immediate risk of further rapid deterioration or loss of fabric; solution agreed.
 C Slow decay; no solution agreed.

 D Slow decay; solution agreed but F not yet implemented.
 E Under repair or in fair to good repair, but no user lidentified; or under threat of vacancy with no obvious new user (applicable only to buildings capable of beneficial use) use).

Repair scheme in progress and (where applicable) end use or user identified; functionally redundant buildings with new use agreed but not yet implemented.

NOTE Last year's priority category is shown in brackets, otherwise 'New entry' is noted.

- CA Conservation Area LB Listed Building LPA Local Planning Authon NP National Park RPG Registered Park and 0 SM Scheduled Monumen UA Unitary Authority WHS World Heritage Site
 - Conservation Area Listed Building Local Planning Authority National Park Registered Park and Garden Scheduled Monument

HERITAGE AT RISK 2013 / EAST MIDLANDS / NEWARK AND SHERWOOD / RUSHCLIFFE

SITE NAME:	Ollerton, Ollerton and Boughton			
DESIGNATION:	Conservation Area, 10 LBs	NEW ENTRY?:	No	
CONDITION:	Very bad	TREND:	Unknown	
VULNERABILITY:	High	CONTACT:	Amy Schofield (LPA) 01636 655857	
SITE NAME:	Upton			
SITE NAME: DESIGNATION:	Upton Conservation Area, 22 LBs	NEW ENTRY?:	Yes	
	•	NEW ENTRY?: TREND:	Yes Unknown	

RUSHCLIFFE



A less	SITE NAME:	Conservatory at Flintham Hall, Flintham	Conservatory, 1853-59, integral to house. Cast iron superstructure with high percentage of original glass,
	DESIGNATION:	Listed Building grade I, RPG grade II, CA	deteriorating and failing due in part to ventilation problems and water ingress leading to loss of historic fabric. Water damage to interior stonework.
	CONDITION:	Poor	
	OCCUPANCY:	Occupied/in use	
	PRIORITY CATEGORY:	C (C)	
	OWNER TYPE:	Private	
	LIST ENTRY NUMBER:	1272727	Contact: Ben Robinson 01480 412107

SITE NAME:	Church of St Giles, Fern Road, Cropwell Bishop	Grade I parish church dating back to the C13, with numerous problems. There are signs that extensive
DESIGNATION:	Listed Place of Worship grade I	structural movement is causing damage to the historic fabric. It is not clear if this movement is ongoing. Repairs
CONDITION:	Very bad	are also required to the rainwater goods and the roofs. The church has suffered from heritage crime. Heritage
PRIORITY CATEGORY:	A (A)	Lottery Fund repair grant offered December 2012, and it is hoped that repair work will commence in 2014.
OWNER TYPE:	Religious organisation	hoped that repair work will commence in 2014.
LIST ENTRY NUMBER:	1045650	Contact: Ben Robinson 01480 412107

© English Heritage

© English Heritage

	SITE NAME:	Parish Church of St Andrew, Church Lane, Langar, Langar cum Barnstone	A large village church built to a grand scale. Heavily restored in the 1860s. Prominent crossing tower with crenulated parapets. A Repair Grant for Places of Worship
	DESIGNATION:	Listed Place of Worship grade I, CA	for structural repair to the north transept has been completed spring 2013. There remain a number of rainwater management issues and dampness in low level
	CONDITION:	Poor	masonry still threatens several important monuments within the church.
and All the set is it	PRIORITY CATEGORY:	С (В)	
	OWNER TYPE:	Religious organisation	
© English Heritage	LIST ENTRY NUMBER:	1264793	Contact: Ben Robinson 01480 412107

SITE NAME:	Margidunum Roman Station, East Bridgford / Shelford and Newton / Bingham / Car Colston		
DESIGNATION:	Scheduled Monument	LIST ENTRY NUMBER:	1006395
CONDITION:	Extensive significant problems	TREND:	Declining
PRINCIPAL VULNERABILITY:	Arable ploughing	NEW ENTRY?:	No
OWNER TYPE:	Private	CONTACT:	Ben Robinson 01480 412107

PRIORITY CATEGORIES

Immediate risk of further rapid deterioration or loss of fabric; no А

- Immediate risk of further rapid deterioration or loss of fabric; solution agreed but not yet В implemented.
- C Slow decay; no solution agreed.

 D Slow decay; solution agreed but F not yet implemented.
 E Under repair or in fair to good repair, but no user identified; or under threat of vacancy with no obvious new user (applicable only to buildings capable of beneficial use) use).

Repair scheme in progress and (where applicable) end use or user identified; functionally redundant buildings with new use agreed but not yet implemented.

NOTE Last year's priority category is shown in brackets, otherwise 'New entry' is noted.

- CA Conservation Area LB Listed Building LPA Local Planning Authon NP National Park RPG Registered Park and 0 SM Scheduled Monumen UA Unitary Authority WHS World Heritage Site Conservation Area Listed Building Local Planning Authority National Park Registered Park and Garden Scheduled Monument

HERITAGE AT RISK 2013 / EAST MIDLANDS / RUSHCLIFFE / RUTLAND (UA)

SITE NAME:	Succession of rectilinear enclosures south west of Shelford Manor, Shelford and Newton		
DESIGNATION:	Scheduled Monument	LIST ENTRY NUMBER:	1006372
CONDITION:	Extensive significant problems	TREND:	Declining
PRINCIPAL VULNERABILITY:	Arable ploughing	NEW ENTRY?:	No
OWNER TYPE:	Private	CONTACT:	Ben Robinson 01480 412107

RUTLAND (UA)

© English Heritage Archive

© English Heritage Archive



and a second sec	SITE NAME:	Old Hall ruins, Exton Park, Exton	Hall house, late C16/early C17, located in C19 pleasure grounds, c150 metres south of house, with remains of C17
	DESIGNATION:	Scheduled Monument and Listed Building grade II, RPG grade II	terraces to south east. Vegetation managed, but the ruins are decaying steadily. Parts are well preserved, particularly south elevation and chimneys. West gable is vulnerable
	CONDITION:	Fair	with cracks, open joints and unsupported masonry. Retains architectural features such as fireplace surrounds and
	OCCUPANCY:	N/A	timbers worthy of preservation.
	PRIORITY CATEGORY:	C (C)	
	OWNER TYPE:	Private	
	LIST ENTRY NUMBER:	1005477 and 1073771	Contact: Ben Robinson 01480 412107



	SITE NAME:	Oakham Castle walls, Market Place, Oakham	Castle walls in earthen ramparts, C12. Exposed stonework is subject to decay and displacement by vegetation. A		
	DESIGNATION:	Scheduled Monument, 2 LBs, CA	second phase Heritage Lottery Fund grant application is in progress from Rutland County Council to include repairs.		
13	CONDITION:	Poor			
	OCCUPANCY:	N/A			
KAN	PRIORITY CATEGORY:	B (B)			
	OWNER TYPE:	Local authority			
	LIST ENTRY NUMBER:	1010702	Contact: Ben Robinson 01480 412107		

PRIORITY CATEGORIES

Immediate risk of further rapid deterioration or loss of fabric; no А

- solution agreed. Immediate risk of further rapid deterioration or loss of fabric; solution agreed but not yet В
- implemented. C Slow decay; no solution agreed.

 D Slow decay; solution agreed but F not yet implemented.
 E Under repair or in fair to good repair, but no user identified; or under threat of vacancy with no obvious new user (applicable only to buildings capable of beneficial use) use).

Repair scheme in progress and (where applicable) end use or user identified; functionally redundant buildings with new use agreed but not yet implemented.

NOTE Last year's priority category is shown in brackets, otherwise 'New entry' is noted.

- CA LB LPA NP RPG SM
- Conservation Area Listed Building Local Planning Authority National Park Registered Park and Garden Scheduled Monument
- UA Unitary Authority WHS World Heritage Site



This document is one in a series of publications produced as part of English Heritage's national Heritage at Risk programme. More information about Heritage at Risk and other titles in the series can be found at **www.english-heritage.org.uk/risk**

HERITAGE AT RISK

Published October 2013 by English Heritage I Waterhouse Square, 138-142 Holborn, London ECIN 2ST

© Copyright English Heritage 2013