

SOUTH WEST

Contents

HERITAGE AT RISK	3
Reducing the risks	6
Publications and guidance	9
THE REGISTER	11
Content and assessment criteria	11
Key to the entries	13
Bath and North East Somerset (UA) Bournemouth (UA) Bristol, City of (UA) Cornwall (UA) Devon Dorset Gloucestershire Isles of Scilly (UA) North Somerset (UA) Plymouth, City of (UA) Poole (UA) Somerset South Gloucestershire (UA) Swindon (UA) Torbay (UA)	16 19 22 53 113 155 169 173 174 177 178 191
Wiltshire (UA)	196



2010 marks the publication of the third edition of our Heritage at Risk Register. It identifies which of this country's most important grade I and II* listed buildings, scheduled monuments, registered parks and gardens, registered battlefields, protected wreck sites and conservation areas are threatened by development pressures, neglect or decay. The Heritage at Risk Register also monitors the changing condition of assets to help us prioritise where our resources and expertise can best be deployed. This year, we undertook a pioneering 15% sample

survey of England's 14,500 listed places of worship to help us understand the condition of the thousands of designated churches, chapels, synagogues, mosques and temples and other faith buildings that are the spiritual focus for our communities. They face many different kinds of challenges and we need to help congregations ensure their future.

The expansion of the Heritage at Risk Register in the South West means our understanding of the threats facing our most important historic assets is improving year on year. However, finding solutions for so many, and such a diverse range of historic structures and places remains a challenge for us and our partners, not least in the current economic climate.

The global financial recession and its consequences are having an impact on progress in dealing with Heritage at Risk. Funding is becoming ever more difficult to obtain and competition is increasing for scarce public grants and subsidies. It is clear that capital spending, particularly by public sector bodies, will be squeezed for some time to come, which may mean significantly reduced investment in the repair and adaptation of publicly owned buildings and assets. Developers with the will and resources to take on 'at risk' buildings are becoming harder to find, and agreed development schemes may not now be implemented until the economy recovers. As a result, it may be that charitable and voluntary organisations such as building preservation trusts and friends groups have a greater role to play in saving vulnerable heritage assets.

A number of important buildings that have been at risk for several years have suffered further as a direct consequence of the economic downturn. Repair schemes at Tonedale Mills in Somerset, and the historic World War Two aerodrome at Yatesbury in Wiltshire both ceased when developers abandoned the site. The future of these buildings is particularly uncertain; their condition is once again deteriorating, their repair costs are rising, and it could take many years to find another suitable solution for them.

However, we have made progress in other areas over the last year. Devonport Guildhall and 81 Montpelier Terrace, Cheltenham, are among the buildings at risk that have been removed from the Register following the completion of repairs. We also have a strong partnership with Natural England that allows vulnerable scheduled monuments to be included in Higher Level Environmental Stewardship schemes. We are grateful to a number of local authorities for helping us to improve our shared understanding of the condition of the Region's conservation areas.

Tackling the most vulnerable historic assets is always challenging, and becomes even more so in a recession. We will use this time to target the most urgent repairs to ensure the most vulnerable sites are not lost.

A. Vinn

Andrew Vines, Planning and Development Regional Director, South West

Contact: Kara Fitzhugh, Business Manager, English Heritage South West Region, 29/30 Queen Square, Bristol, BST 4ND Telephone: 0117 9750700 Fax: 0117 9750706 Email: kara.fitzhugh@english-heritage.org.uk

TONEDALE MILLS, WELLINGTON, SOMERSET

The Tonedale woollen mill complex closed in the late 1990s after nearly two hundred years of operation. It is recognised as one of the best-preserved historic textile sites in the country, but its grade II* buildings became progressively more derelict and were placed on the Buildings at Risk Register in 2001. Conversion work began in 2008, but the development was abandoned a few months later with the start of the economic downturn. Several government agencies are discussing possible solutions for the site, which is now in the hands of the official receiver.

LISTED BUILDINGS

- I in 32 (3.1%) grade I and II* listed buildings are at risk nationally. In the South West this falls to 2.2% (155 sites).
- 9 sites were removed from the 2009 regional Register during the year, but 17 new sites were added.
- Since publication of the 1999 baseline Register 55.4% of the region's buildings at risk (102) have been removed from the regional Register as their futures have been secured, compared to the national figure of 50.7% (724).
- Nationally, £6.2m was offered to 76 sites on the Register during 2009/10. In the South West we awarded grants totalling £594k to 8 sites.

CONSERVATION AREAS

- 272 local authorities (81%) have taken part in our national survey of conservation areas, 28 of which were in the South West region.
- We now have information for 7,388 of England's 9,300 designated conservation areas, of which 920 are in the South West.
- 549 (7.4%) of the conservation areas for which we have information are at risk, 107 (11.6%) of them in our region.

SCHEDULED MONUMENTS

- Approximately 1 in 6 (17.2%) of England's 19,731 scheduled monuments are at risk, this rises to 20.2% (1409 sites) in the South West region.
- The total at risk has reduced by I40 (4.0%) since 2009, of which 32 (2.2%) were in this region.
- Arable ploughing and unrestricted plant, scrub or tree growth account for nearly two thirds of sites at risk. The South West follows the national trend in this respect.
- Nationally, 82% of scheduled monuments at risk are in private ownership, falling to 75% in the South West.
- Of the £450k offered to owners of scheduled monuments at risk in 2009/10, £31k was awarded to 24 sites in our region.

REGISTERED PARKS AND GARDENS

- I in 16 of England's 1,606 registered parks and gardens are at risk, with an increase from 6.0% (96) in 2009 to 6.2% (99) this year. In the South West, 16 of our 293 sites are at risk (5.5%).
- Nationally, 5 sites have been added and 2 removed from the Register but no change in the South West.

REGISTERED BATTLEFIELDS

- Of the 43 registered battlefields in England, 6 are at risk, I less than in 2009.
- None of the 8 registered battlefields in the South West is at risk following the removal of Langport from the Register during the year:

PROTECTED SHIP WRECKS

- Of the 46 protected wreck sites around England's coast, 8 are at risk, a fall of 1 since 2009.
- I of the 23 protected wreck sites off the coast of the South West is at risk, a reduction of I since last year the *Royal Anne* has been removed following the implementation of an improved management regime.



LELANT, CORNWALL

More than one hundred and fifty of Cornwall's most vulnerable wayside crosses have recently been fitted with microchips to discourage their theft.

© Ann Preston-Jones, Cornwall Historic Environment Services

7,093
GRADE I AND II*
LISTED
BUILDINGS
IN THE SOUTH WEST

20,2% OF THE REGION'S 6,974 SCHEDULED MONUMENTS ARE AT RISK

110% OF CONSERVATION AREAS SURVEYED IN THE REGION ARE AT RISK

J2 SITES ON THE 2009 REGISTER RECEIVED GRANT AID

CARING FOR PLACES OF WORSHIP

Places of worship make a huge contribution to our towns and villages. They sit at the heart of communities, dominating skylines and landscapes. They are the product of centuries of invested skill and philanthropy. Most remain as places of prayer and spirituality but others have acquired new social uses that benefit a much wider cross-section of urban and rural society.

Like all buildings, they require regular maintenance to keep them in good condition. They also need to adapt to the evolving needs of their congregations and the wider community. Responsibility for their care falls almost entirely on the shoulders of volunteers, and for many smaller congregations the burden can be heavy.

We have therefore undertaken a series of consultation events with congregations, user groups and local authorities to identify the biggest concerns of those who manage these very special places. Places of Worship are particularly close to the heart of local communities, but in practice it is often just a handful of dedicated individuals who maintain them. They face unique challenges, which are illustrated in an accompanying report.

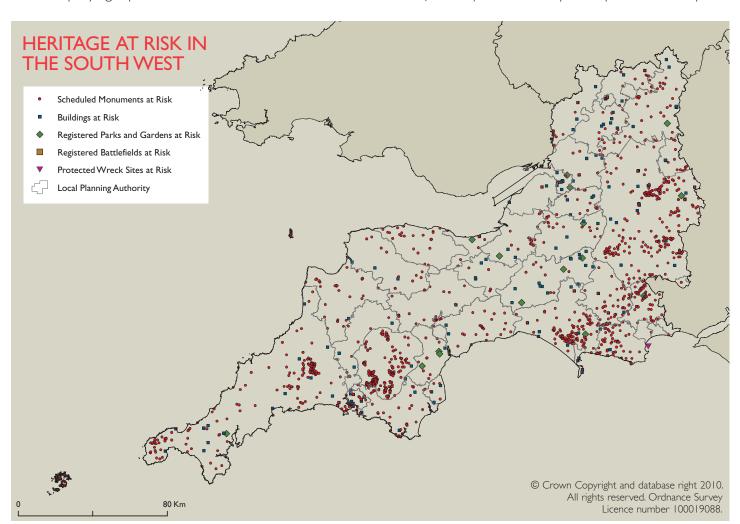
What we know

- 45% of all grade I buildings are places of worship.
- 85% of listed places of worship belong to the Church of England.
- Up to I in IO could be at risk from leaking roofs, faulty gutters or eroding stonework.
- 1,850 repair projects at 1,567 buildings have shared £171m of English Heritage and Heritage Lottery Fund grant aid since 2002/3.

What congregations want to understand better

- Why their building has been listed and what that means.
- How to get permission to make changes and find expert help.
- How to raise money for one-off projects and day-to-day maintenance.
- Who will look after their buildings in the future.

All of these are considered in our booklet *Caring for Places of Worship*, sent to every listed place of worship.



For more information, see www.english-heritage.org.uk/risk or contact your English Heritage regional office.

If you would like this document in a different format, please contact our customer services department on telephone: 0870 333 1181 fax: 01793 414926 textphone: 01793 414878 email: customers@english-heritage.org.uk

Reducing the risks

English Heritage is committed to securing a year-on-year reduction in the number of heritage sites at risk. This will be challenging given the number of assets now on the register and the different kinds of risk they face. Each asset type and individual case will require its own approach and solution.

There are, however, some general approaches that are relevant to all assets at risk. Resolving cases requires working in close partnership with owners, local planning authorities and other relevant organisations and partners. Advice and understanding are essential. Historic Environment Records, maintained by local authorities, are repositories of information on local historic assets. They underpin the work of local authority historic environment services and can help improve the protection, conservation and management of heritage assets.

Maintenance of heritage assets is essential if they are not to become 'at risk', and to prevent those that are already at risk from decaying further and thereby escalating the cost of their repair and consolidation. Buildings, for instance, decay rapidly when left empty. Avoiding vacancy through short-term lets or schemes that provide protection through residential occupation are low-cost ways of maintaining buildings until permanent solutions can be found.

English Heritage provides on-line advice and guidance to local authorities, owners and managers of sites through the Historic Environment Local Management (HELM) website www.helm.org.uk.

LISTED BUILDINGS

English Heritage's role in securing the future of buildings at risk is primarily to provide practical advice, guidance and resources to local authorities and owners. Our involvement in cases is determined by the importance of the building and the complexity of the issues. We can help with analysis of the issues, investigation of the feasibility of options and brokering solutions. Although buildings at risk will continue to be a priority for English Heritage repair grants, grant-aid is limited in relation to demand. Grants from other public sources, notably the Heritage Lottery Fund, continue to be essential in helping secure the future of buildings at risk.

In very exceptional cases, English Heritage may acquire and repair a particularly important building at risk, where it is clear that the scale and complexity of problems are such that direct involvement is the best way of securing the building's long-term future.

Local authorities have a primary role in protecting the historic environment. The creation of a local 'at risk' register is the first step in tackling neglected buildings in order to assess and monitor the scale of the problem and prioritise resources and action. Local authorities can also take action to secure the preservation of historic buildings through the use of statutory notices. Some councils have a successful track record, but generally these powers are under-used. It is essential that local authorities make best use of their powers to secure buildings at risk, to 'stop the rot' and prevent the costs escalating beyond the point where it is economic to repair.

To help local authorities make more frequent and timely use of their statutory powers, English Heritage runs a grant scheme to underwrite a significant proportion of the irrecoverable costs involved in serving Urgent Works and Repairs Notices.

Building preservation trusts can be the key to saving many buildings at risk. Some trusts cover geographical areas; others specialise in particular types of building or are formed to save just one building. Determined individuals and trusts have saved numerous buildings at risk, working in partnership with other organisations such as local and national amenity societies, including SAVE Britain's Heritage, the Society for the Protection of Ancient Buildings, The Victorian Society and the Georgian Group.

SCHEDULED MONUMENTS

Although a significant proportion of scheduled monuments remain at risk, in many cases the problems can be reduced by either small changes to land management or better-informed decision-making. This is reinforced by the success in reducing the number of monuments at risk since the release of the interim figures in 2008, which shows how the simple act of disseminating information and advice can go a long way towards improving conditions. English Heritage provides on-line advice to the owners and managers of sites via the Historic Environment Local Management website www.helm.org.uk; through its Historic Environment Field Advisers and through the network of local authority Historic Environment Countryside Advisers that we have co-sponsored with local authority partners.

While most owners and managers of scheduled monuments address their long-term care on a regular basis, some monuments do require significant resources to stabilise their condition, to carry out repairs, or to change the way in which the land on and around them is used. English Heritage therefore works closely with Natural England who deliver the Environmental Stewardship agri-environment scheme on behalf of Defra and who are active in helping develop management regimes which include scheduled monuments. We also help the Heritage Lottery Fund to identify important sites deserving grant-aid.

The English Heritage National Monuments Record and local authority Historic Environment Records have increased the information available to land managers and we are continuing to develop their services. A new Selected Heritage Inventory for Natural England (SHINE) will soon allow owners to view online information on scheduled monuments and other archaeological features on their holdings.

In all cases — whether for rural or urban monuments — close co-operation with owners and land managers is the key to making further progress.

REGISTERED PARKS AND GARDENS

Inclusion on the Register brings no additional statutory controls, but there is a presumption in favour of the conservation of all designated assets in the planning system. The Government's new Planning Policy Statement 5 *Planning for the Historic Environment* (PPS 5) and its supporting Practice Guide will help planning authorities to assess and mitigate the impact of development on our irreplaceable heritage of designed landscapes.

English Heritage can engage only with the proposals for change to the highest graded designed landscapes and where the impact on historic significance is greatest. We will continue to tackle the skills crisis facing historic parks and gardens through sector-wide initiatives.

English Heritage encourages the development of conservation management plans for registered historic parks and gardens, especially those in multiple ownership. We are also keen for bursars and estate teams to use management plans to help conserve important but fragile landscapes in the care of schools, hospitals, hotels and other institutional owners.

REGISTERED BATTLEFIELDS

As with registered parks and gardens, this designation brings no additional statutory controls, but there is a presumption in favour of conservation of registered battlefields in the new PPS 5.

English Heritage will continue to work with owners to develop management plans for registered sites and, in appropriate cases, contribute towards the cost of management plans. We will develop positive landscape strategies with owners and partners such as Defra. In some circumstances, we may encourage the conversion from arable to pasture of especially sensitive locations to protect battlefield archaeology from the effects of ploughing and as part of a wider drive to prevent unauthorised or damaging metal-detecting.

English Heritage will also continue to encourage greater access to battlefields and improve their amenity value and visitors' appreciation of the impact these historic events had on our development as a nation.

Local authorities can help reduce the risk to battlefields by designating registered battlefields as conservation areas. This provides further protection and makes sure that registered battlefields are explicitly taken into account in Local Development Frameworks. Local authorities can also invite comments from the Battlefields Trust on planning applications affecting the setting of registered sites.

PROTECTED WRECK SITES

At the strategic level, the major sources of risk to designated wreck sites have now been identified. In terms of high-priority sites, practical requirements have also been identified in conservation management plans.

Risks to protected wreck sites can often be reduced through education, provision of marker buoys, or planning policies that take full account of their national importance. However, some sites require significant resources to stabilise their condition or to carry out detailed archaeological assessments of their conservation requirements. Although English Heritage has statutory power to allocate funds to promote the preservation and maintenance of protected wreck sites, its financial resources can solve only a small proportion of the problems.

In spite of the inherent difficulties with caring for this type of site, careful management must be maintained if we are to avoid the loss of wreck sites. It is therefore close co-operation between the owners of protected wreck sites (where known), authorised divers and all organisations charged with care for the marine and coastal environment, that will make the real difference to their long-term survival.

Practical advice on the management of historic wreck sites, whether at the coast-edge or under water, is available from English Heritage's Maritime Archaeology Team (maritime@english-heritage.org.uk) and from www.helm.org.uk.

CONSERVATION AREAS

The risks to conservation areas are difficult to address as they cover large areas of land and involve many different owners. Looking after them is thus a responsibility we all share – those of us who visit them to work or for enjoyment, those of us who own homes and businesses in them, those of us whose job it is to manage the spaces between the buildings and make decisions about their future.

Overall understanding of their character, development of a robust management regime and engagement by the public are therefore the keys to providing them with sustainable long-term futures. A conservation area is more likely to improve over time if the local authority commits itself to employing a dedicated conservation officer and to appointing an elected member as a heritage champion to promote the historic environment within the council. It also depends on members of the local community engaging either individually or through some form of conservation area advisory committee.

Armed with the information provided by the survey, we and our regional partners will have the evidence to direct resources and investment much more accurately towards those conservation areas at greatest risk. We will also want to target those with the greatest potential to improve the quality of life and economic prospects of people in the villages, towns and cities of which they are such crucially important components.

Publications and guidance

English Heritage has produced the following publications relating to heritage at risk, including:

- Buildings at Risk: a New Strategy (1998)
- Caring for Places of Worship 2010 (2010) a report on the condition of England's listed places of worship and the needs of the congregations
- Heritage at Risk: Conservation Areas (2009)
- Heritage at Risk 2010 national report and summaries for each of our nine regions: East Midlands, East of England, London, North East, North West, South East, South West, West Midlands, Yorkshire and the Humber
- Heritage at Risk Register 2010 detailed listings for each of our nine regions: East Midlands, East of England, London, North East, North West, South East, South West, West Midlands, Yorkshire and the Humber can be downloaded from our website or viewed as an interactive database: www.english-heritage.org.uk/risk
- Monuments at Risk (2008) summary of scheduled monuments at risk in each of our nine regions: East Midlands, East of England, London, North East, North West, South East, South West, West Midlands, Yorkshire and the Humber
- Protected Wreck Sites at Risk: A Risk Management Handbook (2007)
- The Monuments at Risk initiative 2003–08 (2010)

HERITAGE AT RISK ON THE WEB

To find out more about the Heritage 'at risk' programme visit www.english-heritage.org.uk/risk where you will find an interactive database providing detailed information on all heritage sites 'at risk' nationally.

For further information about the different classes of designated heritage assets, including listed buildings, conservation areas, scheduled monuments, registered parks and gardens, registered battlefields and protected wreck sites visit the Heritage Protection section of our website www.english-heritage.org.uk/heritageprotection

CONSERVATION POLICIES AND GUIDANCE

The following publications are among the numerous helpful guidance documents now available on our website: www.english-heritage.org.uk/publications or www.english-heritage.org.uk/helm

Caring for Places of Worship (2010) — a practical booklet for everyone involved in caring for England's listed places of worship

Constructive Conservation in Practice (2008)

Conservation Principles, Policies and Guidance for the Sustainable Management of the Historic Environment (2008)

Creativity and Care: New Works in English Cathedrals (2009)

Enabling Development and the Conservation of Significant Places (2008)

Farming the Historic Landscape: Caring for Archaeological sites on Arable Land (2004)

Farming the Historic Landscape: Caring for Archaeological sites in Grassland (2004)

Guidance on the Management of Conservation Areas (2006)

Guidance on Conservation Area Appraisals (2006)

Guidance Notes and Application Forms for Grants to Local Authorities:

- Grants to Local Authorities to Underwrite Urgent Works Notices (1998)
- Acquisition Grants to Local Authorities to Underwrite Repairs Notices (1998)
- Grants for Historic Buildings, Monuments and Designed Landscapes (2004)

Heritage at Risk: Conservation Areas (2009) — guidance for local authorities

Managing Local Authority Heritage Assets: Some Guiding Principles for Decision Makers (2003)

New Uses for Former Places of Worship (2010)

Options for the Disposal of Redundant Churches and Other Places of Worship (2010)

Paradise Preserved: An Introduction to the Assessment, Evaluation, Conservation and Management of Historic Cemeteries (2002)

Scheduled Monument Consent: a Guide for Owners and Occupiers (2009)

Shared Interest: Celebrating Investment in the Historic Environment (2006)

Stopping the Rot: a Step by Step Guide to Serving Urgent Works and Repairs Notices (1998)

The Disposal of Historic Buildings: Guidance Note for Government Departments and Non-Departmental Public Bodies (DCMS, 1999). A new version is being prepared

If you would like further information about any of these publications, please contact:

English Heritage Customer Services Department PO Box 569, Swindon SN2 2YP Telephone: 0870 333 1181

Fax: 01793 414926

Email: customers@english-heritage.org.uk

THE REGISTER

Content and criteria

DESIGNATION

All the historic environment matters but there are some elements which warrant extra protection through the planning system. Since 1882, when the first Act protecting ancient monuments and archaeological remains was passed, government has been developing the designation system. Listing emerged from the post-blitz 1940s Planning Acts, and is now applied to about half a million buildings ranging from palaces to street lamps. Almost 20,000 archaeological sites are scheduled, which introduces tight management controls. Some 1,606 designed landscapes are registered, as are 43 battlefields, and 46 wreck sites are protected.

English Heritage, as the government's expert adviser, is responsible for making recommendations — but it is still the Secretary of State at the Department for Culture Media and Sport who makes the decisions on whether a site is designated. Understanding and appreciation develop constantly, which makes keeping the designation base up to date a never-ending challenge. While responding to threat-driven cases, we also seek to work strategically. Recent developments have seen a greater striving for openness and transparency in the process of designating a site, and better communication of what makes something special.

Conservation areas are designated locally by local planning authorities. They are areas of special architectural or historic interest the character or appearance of which it is desirable to preserve or enhance.

LISTED BUILDINGS Definition

A listed building is a building (or structure) that has been designated as being of 'special architectural or historic interest'. The older and rarer a building is, the more likely it is to be listed. Buildings less than 30 years old are listed only if they are of outstanding quality and under threat.

Listed buildings are graded I, II* and II. Grade I and II* are particularly important buildings of outstanding interest; together they amount to 8% of all listed buildings. The remaining 92% are of special interest and are listed grade II.

Entries on the statutory list of buildings of special architectural or historic interest may comprise a number of separate buildings. Formal residential terraces are the most obvious example. Entries on this register reflect how buildings are grouped and recorded on the statutory list.

Structures can occasionally be both listed as buildings and scheduled as monuments.

Criteria for inclusion on this register

Buildings considered for inclusion on this register must be listed grade I or II*, (or grade II in London) or be a structural scheduled monument. Buildings are assessed for inclusion on the basis of condition and, where applicable, occupancy (or use). The condition of buildings on the register ranges from 'very bad' to 'poor', 'fair' and (occasionally) 'good'. The register also includes buildings that are vulnerable to becoming at risk because they are empty, under-used or face redundancy without a new use to secure their future.

Occupancy (or use) is noted as 'vacant', 'part occupied', 'occupied', or occasionally, 'unknown'; for many structural monuments, occupancy is not applicable.

Assessing vulnerability in the case of a building in fair condition necessarily involves judgement and discretion. A few buildings on the register are in good condition, having been repaired or mothballed, but a new use or owner is still to be secured.

Buildings are removed from the 'at risk' register when they are fully repaired/consolidated, their future secured, and where appropriate, occupied.

Priority for action

Once a building is identified as 'at risk' or vulnerable and included on the register, priority for action is assessed on a scale of A to F, where 'A' is the highest priority for a building which is deteriorating rapidly with no solution to secure its future, and 'F' is the lowest priority where a repair scheme is in progress and an end use has been secured.

SCHEDULED MONUMENTS Definition

Scheduled monuments include archaeological sites and landscapes, and 19,731 examples have been designated because of their national importance. Scheduled monuments are not graded, and most have limited potential for beneficial use. They cover human activity from the prehistoric era, such as burial mounds, to 20th century military and industrial remains. For the millennia before written history, scheduled monuments are the only testament to innumerable generations of people of whom there is no other record.

The later 20th century saw unprecedented changes to the landscape. As a result, types of historic site that once were commonplace began to become rare. Those that survive often represent just small islands of what once characterised broad sweeps of our towns and countryside. Although protected by law, scheduled monuments are still at risk from a wide range of processes. In particular, they can frequently be exposed to intense pressures beyond the reach

of the planning system. These include damage from cultivation, forestry and — often most seriously of all — wholly natural processes such as scrub growth, animal burrowing and erosion.

Criteria for inclusion on this register

Scheduled monuments included on this register have been identified as being 'at risk' because of their condition and vulnerability, the trend in their condition, and their likely future vulnerability. A site's condition is expressed in terms of the scale and severity of adverse effects on it, ranging from those with 'extensive significant problems' to others that have only 'minor localised problems'.

Monuments are removed from the register once sufficient progress has been made to address identified issues, demonstrating a significant reduction in the level of risk.

REGISTERED PARKS AND GARDENS Definition

There are 1,606 designed landscapes on the current English Heritage Register of Historic Parks and Gardens of Special Historic Interest. These registered landscapes are graded I, II* or II, and include private gardens, public parks and other green spaces, country estates and cemeteries. They are valued for their design, diversity and historical importance and in contrast to the number of listed buildings and scheduled monuments, registered parks and gardens is a very small group of assets.

Inclusion on the English Heritage Register of Historic Parks and Gardens brings no additional statutory controls, but there is a presumption in favour of conservation of the designated site. Local authorities are required to consult English Heritage on applications affecting sites registered as grade I or II* and the Garden History Society on sites of all grades.

Criteria for inclusion on this register

The identification of registered parks and gardens at risk begins with an appraisal of the condition and vulnerability of each registered landscape. Steps being taken by owners to address problems are also taken into consideration.

Landscapes assessed as being 'at risk' are typically affected by development and neglect. They have frequently been altered by development or are faced with major change. The original function of these landscapes has often changed; and divided ownership often results in the loss of the cohesive conservation of the historic designs.

Landscapes are removed from the register once plans are put in place to address issues and positive progress is being made.

REGISTERED BATTLEFIELDS Definition

English Heritage's Register of Historic Battlefields has identified 43 nationally significant sites ranging in date from 991 to 1685. These are places where people risked their lives fighting for a cause and where history was made. The outcome of these battles was influenced by where they were fought and traces of the events will have been left across the landscape. Battlefields are cherished for many reasons, as a commemoration of the event and those who died, as a resource for understanding the course of the battle, and for the light they can shed on the times in which the battle was fought. They are vulnerable to insensitive development and to poorly managed investigation such as large-scale metal-detecting. While this designation introduces no additional statutory controls, one of its primary objectives is to encourage policies and other mechanisms that ensure that change and development affecting battlefields are sensitive and appropriate.

Criteria for inclusion on this register

Battlefields deemed to be 'at risk' of loss of historic significance are included on this register. The identified risks and threats come from development pressure – for example, because they lie on urban fringes or are subject to development pressures within the site; arable cultivation, and unregulated metal-detecting. One major impact or a combination of several factors can be enough to raise the risk at a particular site.

Battlefields are removed from the register when either actual damaging activities are reversed or managed, or threats recede due to effective management planning.

PROTECTED WRECK SITES Definition

England's 46 protected wreck sites represent a tiny proportion of the 32,476 pre-1945 wrecks and recorded casualties that are known to lie in the territorial sea. Wreck sites can be of importance for different reasons: the distinctive design or construction of a ship, the story it can tell about its past, its association with notable people or events, its cargo, flora and fauna or its role as a focus for the local community. The Protection of Wrecks Act 1973 empowers the appropriate Secretary of State to designate a restricted area around a vessel to protect it or its contents from unauthorised interference.

Local authorities are able to react to foreshore infrastructure projects through the planning process, thereby securing the preservation of important remains in this intertidal zone.

Criteria for inclusion on this register

English Heritage has audited all designated wreck sites to identify those most at risk based on their current condition, vulnerability and the way they are being managed.

Wrecks are vulnerable to both environmental and human impacts. Risks that contribute to the inclusion on the register range from unauthorised access to erosion and fishing damage.

What needs to be done to ensure that the significance of the sites is maintained is identified as part of the monitoring process. In spite of the inherent difficulties in caring for this type of site, careful management must be maintained.

Wrecks are removed from the register once an appropriate management and monitoring regime is operational.

CONSERVATION AREAS Definition

Conservation areas are designated by local authorities and are areas of special architectural or historic interest the character or appearance of which it is desirable to preserve or enhance. For more than 40 years conservation areas have proved a highly effective mechanism for managing change on an area-wide basis. There are currently some 9,300 conservation areas in England including town and city centres, suburbs, industrial areas, rural landscapes, cemeteries and residential areas. They form the historic backcloth to national and local life and are a crucial component of local identity and community cohesion.

Criteria for inclusion on this register

English Heritage has asked every local authority in England to complete a survey of its conservation areas, highlighting current condition, threats and trends, identifying those that are expected to deteriorate, or are in very bad or poor condition and are not expected to change significantly in the next three years, being defined as at risk.

The methodology for assessing conservation areas at risk has been refined since the first survey in 2008/2009. The information collated this year provides a more detailed assessment of each conservation area and an overall category for condition, vulnerability and trend is included for each conservation area on this register. Conservation areas identified as 'at risk' last year, but not reassessed using the revised methodology, are included on the register but with more limited information.

Conservation areas are removed from the register once issues have been identified, plans put in place to address them and positive progress is being made.

Key to the entries

This register includes the following heritage assets at risk:

- grade I and II* listed buildings and structural scheduled monuments
- scheduled monuments
- registered parks and gardens
- registered battlefields (where applicable)
- protected wreck sites (where applicable)
- conservation areas

ORDER

Entries are grouped and ordered alphabetically first by county or unitary authority, and then by local planning authority (unitary authority/national park/district or borough).

Asset types are grouped within the relevant planning authority in the following order:

- listed buildings and structural scheduled monuments
- scheduled monuments
- · registered parks and gardens
- registered battlefields
- protected wreck sites (listed at the end of the county or unitary authority off which they are located)
- conservation areas

Within each asset type, sites are ordered alphabetically by parish, locality, street and site name.

DESIGNATION

The principal designation is noted for each entry, and includes:

- Listed Building (LB) grade I, II* or II
- Scheduled Monument (SM)
- Registered Park and Garden (RPG) grade I, II* or II
- Registered Battlefield
- Protected Wreck Site
- Conservation Area (CA)

Other designations that apply to buildings at risk and registered parks and gardens at risk, including their location within a World Heritage Site (WHS), are also noted where applicable.

The monument number is noted for scheduled monuments.

CONDITION

For buildings at risk, condition is graded as: 'very bad', 'poor', 'fair' and 'good'.

For sites that cover areas (scheduled monuments, registered parks and gardens and protected wreck sites) one overall condition category is recorded. The category may relate only to the part of the site or monument that is at risk and not the whole site:

- extensive significant problems
- generally unsatisfactory with major localised problems
- generally satisfactory but with significant localised problems
- generally satisfactory but with minor localised problems
- optimal
- unknown (is noted for a number of scheduled monuments that are below-ground and where their condition cannot be established).

For conservation areas, condition is categorised as: 'very bad', 'poor', 'fair' and 'optimal'.

OCCUPANCY

For buildings that can be occupied or have a use, the main vulnerability is vacancy, or under-use. Occupancy (or use) is noted as follows:

- vacant
- part occupied
- occupied
- unknown
- not applicable

VULNERABILITY

Principal vulnerability is noted for scheduled monuments and may relate only to the part of the monument which is at risk, and include:

- · animal burrowing
- · arable ploughing
- coastal erosion
- collapse
- deterioration in need of management
- scrub / tree growth
- visitor erosion.

For registered parks and gardens, protected wreck sites and conservation areas, vulnerability is noted as high, medium or low.

PRIORITY

For buildings at risk, the following priority categories are used as an indication of trend and as a means of prioritising action:

- A Immediate risk of further rapid deterioration or loss of fabric; no solution agreed.
- **B** Immediate risk of further rapid deterioration or loss of fabric; solution agreed but not yet implemented.
- C Slow decay; no solution agreed.
- **D** Slow decay; solution agreed but not yet implemented.
- E Under repair or in fair to good repair, but no user identified; or under threat of vacancy with no obvious new user (applicable only to buildings capable of beneficial use).
- **F** Repair scheme in progress and (where applicable) end use or user identified; functionally redundant buildings with new use agreed but not yet implemented.

If the priority category has changed since the 2009 register, the previous category is given in brackets.

TREND

Trend for scheduled monuments, registered parks and gardens, registered battlefields and protected wreck sites may relate only to the part of the site that is at risk and is categorised as:

- declining
- stable
- improving
- unknown

For conservation areas trend is categorised as:

- expected to deteriorate significantly
- · expected to deteriorate
- deteriorating
- unknown
- · no significant change expected
- expected to show some improvement

OWNERSHIP

A principal ownership category is given for each entry, although many scheduled monuments, registered parks and gardens, and registered battlefields are in divided ownership. For registered parks and gardens, single or multiple ownership is noted.

CONTACT

This is the member of the English Heritage regional team who acts as a first point of contact for the case, and to whom enquiries should be addressed.

For conservation areas, the contact is the conservation/planning officer at the relevant local planning authority (indicated by 'LA' on the register).

We are not in any sense agents for the owners of the sites included, but we will endeavour to put people in touch with them where appropriate.

ABBREVIATIONS

CA Conservation Area EH English Heritage

HLF Heritage Lottery Fund LA/LPA Local Planning Authority

LB/LBs Listed Building/s
NP National Park

RPG Registered Park and Garden SM/SMs Scheduled Monument/s UA Unitary Authority WHS World Heritage Site

BATH AND NORTH EAST SOMERSET (UA)



SITE NAME: King Edwards School, Broad Street, Rath

DESIGNATION: Listed Building Grade II*, WHS, CA Fair CONDITION:

OCCUPANCY: Vacant E (E) PRIORITY-

Company OWNERSHIP:

School, 1752. A scheme for use as a hotel was submitted but withdrawn in 2006. Works to repair the roof have been successfully completed. The threat of decay has therefore diminished but the building remains vacant. The owner has initiated discussions regarding reuse and a new application for hotel use has been submitted and is under consideration.

Contact: Isla Macneal 0117 975 0742

Cleveland Baths, SITE NAME: Hampton Row,

Bath


DESIGNATION: Listed Building Grade II*, WHS, CA

CONDITION: Very bad OCCUPANCY: Vacant C(A)PRIORITY:

OWNERSHIP: Local authority

Dating from 1815, Cleveland Baths are believed to be the oldest surviving public outdoor swimming pools in England. A diminutive Georgian crescent houses the changing rooms and Caretakers Cottage. The Cleveland Pool Trust carried out a feasibility study in 2006 and are currently undertaking a business plan, condition survey and scheme design with English Heritage grant aid.

Contact: Sarah Ball 0117 975 0666



SITE NAME: Hinton Priory, Hinton Charterhouse

DESIGNATION: Listed Building Grade I, SM

CONDITION: Poor

occupancy: Not applicable

C(C)PRIORITY Private OWNERSHIP:

Early C13 Carthusian monastery, chapter house and refectory still standing. Later stables, coachhouse and garden buildings incorporate earlier material and follow original complex layout of cloister and cells. All structures in use except chapterhouse. Decay and subsidence across site causing structural damage.

Contact: Veryan Heal 0117 975 0717



St Thomas a Beckett Church, SITE NAME: Pensford. **Publow**

DESIGNATION: Listed Building Grade II*, CA

OCCUPANCY: Not applicable

F (C) PRIORITY

CONDITION:

OWNERSHIP: Private

Parish church. Late C14 tower. The remainder of the church was rebuilt 1869. The tower and nave of this redundant church are in separate ownership. The tower is owned by the Churches Conservation Trust which repairs and opens the tower to the public. Planning permission and listed building consent were granted for conversion to a single family dwelling in October 2008 and some work has been carried out on site.

Contact: Isla Macneal 0117 975 0742

	The second	
SITE NAME:		

Wansdyke: section 1230yds (1120m) eastwards from Burnt House Inn, Odd Down

	(
DESIGNATION:	Scheduled Monument (No. BA93)	CONDITION:	Generally unsatisfactory
			with major localised problems
PRINCIPAL VULNERABILITY:	Gardening	TREND:	Declining
OWNERSHIP:	Private	CONTACT:	Veryan Heal 0117 975 0717

Camerton Romano-British town and associated Prehistoric and early medieval monuments, Camerton SITE NAME:

DESIGNATION:	Scheduled Monument (No. 11509)	CONDITION:	Extensive significant problems
			i.e. under plough, collapse
PRINCIPAL VULNERABILITY:	Arable ploughing	TREND:	Stable
OWNERSHIP:	Private	CONTACT:	Veryan Heal 0117 975 0717

Richmont Castle, East Harptree

DESIGNATION:	Scheduled Monument (No. BA120)	CONDITION:	Generally satisfactory
			but with significant localised problems
PRINCIPAL VULNERABILITY:	Deterioration – in need of management	TREND:	Declining
OWNERSHIP:	Private	CONTACT:	Veryan Heal 0117 975 0717

PRIORITY (FOR BUILDINGS)

SITE NAME

- Immediate risk of further rapid deterioration or loss of fabric; no solution agreed.
- Immediate risk of further rapid deterioration or loss of fabric; solution agreed but not yet implemented.
- C Slow decay; no solution agreed.
- D Slow decay; solution agreed but not yet implemented.
- Under repair or in fair to good repair, but no user identified; or under threat of vacancy with no obvious new user (applicable only to buildings capable of beneficial use).
- Repair scheme in progress Repair scheme in progress and (where applicable) end use or user identified; functionally redundant buildings with new use agreed but not yet implemented.

NOTE:

If the priority category has changed since the 2009 register, the previous category is given in brackets.

ABBREVIATIONS

CA LB/LBs Conservation Area Conservation Area Listed Building/s National Park Registered Park and Garden Scheduled Monument/s Unitary Authority World Heritage Site NIP RPG SM/SMs UA WHS

SITE NAME:	Roman road 720yds (660m) long, north of	f Abbey Farm, Hinto	on Charterhouse
DESIGNATION:	Scheduled Monument (No. BA20)	CONDITION:	Extensive significant problems
			i.e. under plough, collapse
PRINCIPAL VULNERABILITY:	Arable ploughing	TREND:	Declining
OWNERSHIP:	Private	CONTACT:	Veryan Heal 0117 975 0717
SITE NAME:	Stantonbury camp and adjacent sections o	of Wansdyke, Marks	bury
DESIGNATION:	Scheduled Monument (No. BA72)	CONDITION:	Generally unsatisfactory
DESIGNATION.	Scheduled Fioriament (140. B) (72)	CONDITION.	with major localised problems
PRINCIPAL VULNERABILITY:	Extensive animal burrowing	TREND:	Declining
OWNERSHIP:	Other	CONTACT:	Veryan Heal 0117 975 0717
SITE NAME:	Lansdown Roman camp, North Stoke		
DESIGNATION:	Scheduled Monument (No. BA21)	CONDITION:	Generally satisfactory
			but with significant localised problems
PRINCIPAL VULNERABILITY:	Arable ploughing	TREND:	Declining
OWNERSHIP:	Private	CONTACT:	Veryan Heal 0117 975 0717
SITE NAME:	Little Down camp, North Stoke		
DECICALATION	·	CONDITION	Extensive significant problems
DESIGNATION:	Scheduled Monument (No. BA73)	CONDITION:	· ·
DDINIGIDAL VILLA ISSA SOLITA	Amble plaughing	TDF\ !=	i.e. under plough, collapse
PRINCIPAL VULNERABILITY:	Arable ploughing Private	TREND:	Declining Veryan Heal 0117 975 0717
OWNERSHIP:	rivate	CONTACT:	veryan mear 0117 773 0717
SITE NAME:	Wansdyke: south east of Newbarn Farm, N	Norton Malreward	
DESIGNATION:	Scheduled Monument (No. BA168)	CONDITION:	Generally satisfactory
	A 11 P '		but with significant localised problems
PRINCIPAL VULNERABILITY:	Arable clipping	TREND:	Declining
OWNERSHIP:	Private	CONTACT:	Veryan Heal 0117 975 0717
SITE NAME:	Roman villa at Upper Hayes, Wellow		
DESIGNATION:	Scheduled Monument (No. BA91)	CONDITION:	Generally satisfactory
	,		but with minor localised problems
PRINCIPAL VULNERABILITY:	Arable clipping	TREND:	Declining
			_
	Private	CONTACT:	Veryan Heal 0117 975 0717
	Private	CONTACT:	Veryan Heal 0117 975 0717
OWNERSHIP:	Private Bathampton	CONTACT:	Veryan Heal 0117 975 0717
OWNERSHIP: SITE NAME:		CONTACT: CONDITION:	Veryan Heal 0117 975 0717 At risk
OWNERSHIP: SITE NAME: DESIGNATION:	Bathampton Conservation Area Unknown		·
OWNERSHIP: SITE NAME: DESIGNATION: VULNERABILITY:	Bathampton Conservation Area	CONDITION:	At risk
OWNERSHIP: SITE NAME: DESIGNATION: VULNERABILITY: CONTACT:	Bathampton Conservation Area Unknown	CONDITION:	At risk
OWNERSHIP: SITE NAME: DESIGNATION: VULNERABILITY: CONTACT: SITE NAME:	Bathampton Conservation Area Unknown lan Lund (LA) 01225 477 687	CONDITION:	At risk
OWNERSHIP: SITE NAME: DESIGNATION: VULNERABILITY: CONTACT: SITE NAME: DESIGNATION:	Bathampton Conservation Area Unknown lan Lund (LA) 01225 477 687 Batheaston	CONDITION: TREND:	At risk Deteriorating
OWNERSHIP: SITE NAME: DESIGNATION: VULNERABILITY: CONTACT: SITE NAME: DESIGNATION: VULNERABILITY:	Bathampton Conservation Area Unknown lan Lund (LA) 01225 477 687 Batheaston Conservation Area	CONDITION: TREND: CONDITION:	At risk Deteriorating At risk
OWNERSHIP: SITE NAME: DESIGNATION: VULNERABILITY: CONTACT: SITE NAME: DESIGNATION: VULNERABILITY: CONTACT:	Bathampton Conservation Area Unknown lan Lund (LA) 01225 477 687 Batheaston Conservation Area Unknown	CONDITION: TREND: CONDITION:	At risk Deteriorating At risk
OWNERSHIP: SITE NAME: DESIGNATION: VULNERABILITY: CONTACT: SITE NAME: DESIGNATION: VULNERABILITY: CONTACT:	Bathampton Conservation Area Unknown lan Lund (LA) 01225 477 687 Batheaston Conservation Area Unknown lan Lund (LA) 01225 477 687 Chew Magna	CONDITION: TREND: CONDITION: TREND:	At risk Deteriorating At risk Deteriorating
OWNERSHIP: SITE NAME: DESIGNATION: VULNERABILITY: CONTACT: SITE NAME: DESIGNATION: VULNERABILITY: CONTACT: SITE NAME: USIGNATION: VULNERABILITY: VULNERABILITY: VULNERABILITY:	Bathampton Conservation Area Unknown lan Lund (LA) 01225 477 687 Batheaston Conservation Area Unknown lan Lund (LA) 01225 477 687	CONDITION: TREND: CONDITION:	At risk Deteriorating At risk

- A Immediate risk of further rapid deterioration or loss of fabric; no solution agreed.

 B Immediate risk of further rapid deterioration or loss of fabric; solution agreed but not yet implemented.
- C Slow decay; no solution agreed.
- D Slow decay; solution agreed but not yet implemented.
- E Under repair or in fair to good repair, but no user identified; or under threat of vacancy with no obvious new user (applicable only to buildings capable of beneficial use).
- F Repair scheme in progress and (where applicable) end use or user identified; functionally redundant buildings with new use agreed but not yet implemented.

NOTE: NOTE: If the priority category has changed since the 2009 register, the previous category is given in brackets.

ABBREVIATIONS

Conservation Area Listed Building/s National Park Registered Park and Garden Scheduled Monument/s Unitary Authority World Heritage Site CA LB/LBs NP RPG SM/SMs UA WHS

SITE NAME:	Chew Stoke		
DESIGNATION:	Conservation Area	CONDITION:	At risk
/ULNERABILITY:	Unknown	TREND:	Deteriorating
CONTACT:	lan Lund (LA) 01225 477 687		S
	· /		
SITE NAME:	Compton Martin		
DESIGNATION:	Conservation Area	CONDITION:	At risk
VULNERABILITY:	Unknown	TREND:	Deteriorating
CONTACT:	lan Lund (LA) 01225 477 687		
SITE NAME:	Corston		
DESIGNATION:	Conservation Area	CONDITION:	At risk
VULNERABILITY:	Unknown	TREND:	Deteriorating
CONTACT:	lan Lund (LA) 01225 477 687		
SITE NAME:	Englishcombe		
			A
DESIGNATION:	Conservation Area	CONDITION:	At risk
VULNERABILITY:	Unknown	TREND:	Deteriorating
CONTACT:	lan Lund (LA) 01225 477 687		
SITE NAME:	Hinton Blewett		
DESIGNATION:	Conservation Area	CONDITION:	At risk
VULNERABILITY:	Unknown	TREND:	Deteriorating
CONTACT:	lan Lund (LA) 01225 477 687		O CONTRACTOR OF THE CONTRACTOR
SITE NAME:	Hinton Charterhouse (including The Green)		
	Conservation Area	CONDITION:	At risk
DECICNIATION:			
		TRENID:	Deteriorating
VULNERABILITY:	Unknown	TREND:	Deteriorating
VULNERABILITY:		TREND:	Deteriorating
VULNERABILITY: CONTACT:	Unknown	TREND:	Deteriorating
VULNERABILITY: CONTACT: SITE NAME:	Unknown Ian Lund (LA) 01225 477 687	TREND:	Deteriorating At risk
VULNERABILITY: CONTACT: SITE NAME: DESIGNATION:	Unknown Ian Lund (LA) 01225 477 687 Keynsham Dapps Hill, Keynsham		
VULNERABILITY: CONTACT: SITE NAME: DESIGNATION: VULNERABILITY:	Unknown Ian Lund (LA) 01225 477 687 Keynsham Dapps Hill, Keynsham Conservation Area	CONDITION:	At risk
VULNERABILITY: CONTACT: SITE NAME: DESIGNATION: VULNERABILITY: CONTACT:	Unknown lan Lund (LA) 01225 477 687 Keynsham Dapps Hill, Keynsham Conservation Area Unknown lan Lund (LA) 01225 477 687	CONDITION:	At risk
VULNERABILITY: CONTACT: SITE NAME: DESIGNATION: VULNERABILITY: CONTACT:	Unknown Ian Lund (LA) 01225 477 687 Keynsham Dapps Hill, Keynsham Conservation Area Unknown Ian Lund (LA) 01225 477 687 Keynsham High Street, Keynsham	CONDITION:	At risk Deteriorating
VULNERABILITY: CONTACT: SITE NAME: DESIGNATION: VULNERABILITY: CONTACT: SITE NAME:	Unknown Ian Lund (LA) 01225 477 687 Keynsham Dapps Hill, Keynsham Conservation Area Unknown Ian Lund (LA) 01225 477 687 Keynsham High Street, Keynsham Conservation Area	CONDITION:	At risk Deteriorating At risk
VULNERABILITY: CONTACT: SITE NAME: DESIGNATION: VULNERABILITY: CONTACT: SITE NAME: DESIGNATION: VULNERABILITY:	Unknown Ian Lund (LA) 01225 477 687 Keynsham Dapps Hill, Keynsham Conservation Area Unknown Ian Lund (LA) 01225 477 687 Keynsham High Street, Keynsham Conservation Area Unknown	CONDITION: TREND:	At risk Deteriorating
VULNERABILITY: CONTACT: SITE NAME: DESIGNATION: VULNERABILITY: CONTACT: SITE NAME: DESIGNATION: VULNERABILITY:	Unknown Ian Lund (LA) 01225 477 687 Keynsham Dapps Hill, Keynsham Conservation Area Unknown Ian Lund (LA) 01225 477 687 Keynsham High Street, Keynsham Conservation Area	CONDITION: TREND: CONDITION:	At risk Deteriorating At risk
VULNERABILITY: CONTACT: SITE NAME: DESIGNATION: VULNERABILITY: CONTACT: SITE NAME: DESIGNATION: VULNERABILITY: CONTACT:	Unknown Ian Lund (LA) 01225 477 687 Keynsham Dapps Hill, Keynsham Conservation Area Unknown Ian Lund (LA) 01225 477 687 Keynsham High Street, Keynsham Conservation Area Unknown	CONDITION: TREND: CONDITION: TREND:	At risk Deteriorating At risk
VULNERABILITY: CONTACT: SITE NAME: DESIGNATION: VULNERABILITY: CONTACT: DESIGNATION: VULNERABILITY: CONTACT: SITE NAME: SITE NAME:	Unknown Ian Lund (LA) 01225 477 687 Keynsham Dapps Hill, Keynsham Conservation Area Unknown Ian Lund (LA) 01225 477 687 Keynsham High Street, Keynsham Conservation Area Unknown Ian Lund (LA) 01225 477 687	CONDITION: TREND: CONDITION: TREND:	At risk Deteriorating At risk
DESIGNATION: VULNERABILITY: CONTACT: SITE NAME: DESIGNATION: VULNERABILITY: VULNERABILITY: VULNERABILITY:	Unknown Ian Lund (LA) 01225 477 687 Keynsham Dapps Hill, Keynsham Conservation Area Unknown Ian Lund (LA) 01225 477 687 Keynsham High Street, Keynsham Conservation Area Unknown Ian Lund (LA) 01225 477 687 Midsomer Norton and Welton, Norton-Radstock	CONDITION: TREND: CONDITION: TREND:	At risk Deteriorating At risk Deteriorating
VULNERABILITY: CONTACT: SITE NAME: DESIGNATION: VULNERABILITY: VULNERABILITY:	Unknown Ian Lund (LA) 01225 477 687 Keynsham Dapps Hill, Keynsham Conservation Area Unknown Ian Lund (LA) 01225 477 687 Keynsham High Street, Keynsham Conservation Area Unknown Ian Lund (LA) 01225 477 687 Midsomer Norton and Welton, Norton-Radstock Conservation Area	CONDITION: TREND: CONDITION: TREND:	At risk Deteriorating At risk Deteriorating At risk
VULNERABILITY: CONTACT: SITE NAME: DESIGNATION: VULNERABILITY: CONTACT:	Unknown Ian Lund (LA) 01225 477 687 Keynsham Dapps Hill, Keynsham Conservation Area Unknown Ian Lund (LA) 01225 477 687 Keynsham High Street, Keynsham Conservation Area Unknown Ian Lund (LA) 01225 477 687 Midsomer Norton and Welton, Norton-Radstock Conservation Area Unknown	CONDITION: TREND: CONDITION: TREND:	At risk Deteriorating At risk Deteriorating At risk
VULNERABILITY: CONTACT: SITE NAME: DESIGNATION: VULNERABILITY: CONTACT:	Unknown Ian Lund (LA) 01225 477 687 Keynsham Dapps Hill, Keynsham Conservation Area Unknown Ian Lund (LA) 01225 477 687 Keynsham High Street, Keynsham Conservation Area Unknown Ian Lund (LA) 01225 477 687 Midsomer Norton and Welton, Norton-Radstock Conservation Area Unknown Ian Lund (LA) 01225 477 687 Newton St Loe	CONDITION: TREND: CONDITION: TREND: CONDITION: TREND:	At risk Deteriorating At risk Deteriorating At risk Deteriorating
VULNERABILITY: CONTACT: SITE NAME: DESIGNATION:	Unknown Ian Lund (LA) 01225 477 687 Keynsham Dapps Hill, Keynsham Conservation Area Unknown Ian Lund (LA) 01225 477 687 Keynsham High Street, Keynsham Conservation Area Unknown Ian Lund (LA) 01225 477 687 Midsomer Norton and Welton, Norton-Radstock Conservation Area Unknown Ian Lund (LA) 01225 477 687	CONDITION: TREND: CONDITION: TREND:	At risk Deteriorating At risk Deteriorating At risk

- A Immediate risk of further rapid deterioration or loss of fabric; no solution agreed.

 B Immediate risk of further rapid deterioration or loss of fabric; solution agreed but not yet implemented.
- C Slow decay; no solution agreed.
- D Slow decay; solution agreed but not yet implemented.
- E Under repair or in fair to good repair, but no user identified; or under threat of vacancy with no obvious new user (applicable only to buildings capable of beneficial use).
- F Repair scheme in progress and (where applicable) end use or user identified; functionally redundant buildings with new use agreed but not yet implemented.

NOTE:

NOTE:
If the priority category
has changed since the 2009
register, the previous category
is given in brackets.

ABBREVIATIONS

Conservation Area Listed Building/s National Park Registered Park and Garden Scheduled Monument/s Unitary Authority World Heritage Site CA LB/LBs NP RPG SM/SMs UA WHS

STE NAME SOUTH Stoke DESIGNATION: CONSERVATION PRINCE DESIGNATION: CONSTRUCT: IAN LUND (LA) 01225 477 687 STE NAME RASTOCK (Including Paulton Basin) DESIGNATION: CONSTRUCT: IAN LUND (LA) 01225 477 687 STE NAME RASTOCK (Including Paulton Basin) DESIGNATION: CONSERVATION Area CONDITION: At risk CONSTRUCT: IAN LUND (LA) 01225 477 687 STE NAME RASTOCK (Including Braysdown and Clandown) DESIGNATION: CONSTRUCT: IAN LUND (LA) 01225 477 687 STE NAME SOUTH Stoke DESIGNATION: CONSTRUCT: IAN LUND (LA) 01225 477 687 STE NAME SOUTH STOKE TIEND: DETICIONATION: CONSTRUCT: CONSTRUCT: IAN LUND (LA) 01225 477 687 STE NAME SOUTH STOKE TIEND: DETICIONATION: CONSTRUCT: CON				
VALINEARABILITY: Unknown Paulton (including Paulton Basin) DESIGNATION: CONSERVATION: Unknown THEND: DESIGNATION: Unknown THEND: DESIGNATION: THEND: THEND: DESIGNATION: THEND: DETIGNATION: THEND: THEND: DETIGNATION: THEND: THEND: THEND: DETIGNATION: THEND: THEND: DETIGNATION: THEND: THEND	SITE NAME:	North Stoke		
CONTACT: Ian Lund (LA) 01225 477 687 STE NAME Paulton (including Paulton Basin) DESIGNATION COnservation Area CONDITION: At risk VULNERABILITY: Unknown TREND: Deteriorating STE NAME Radstock (including Braysdown and Clandown) DESIGNATION: Conservation Area CONDITION: At risk VULNERABILITY: Unknown TREND: Deteriorating STE NAME South Stoke STE NAME South Stoke STE NAME South Stoke VULNERABILITY: Unknown TREND: Deteriorating STE NAME DESIGNATION: Conservation Area CONDITION: At risk VULNERABILITY: Unknown TREND: Deteriorating STE NAME Timsbury STE NAME Timsbury DESIGNATION: Conservation Area CONDITION: At risk VULNERABILITY: Unknown TREND: Deteriorating STE NAME Timsbury DESIGNATION: Conservation Area CONDITION: At risk VULNERABILITY: Unknown TREND: Deteriorating STE NAME Timsbury DESIGNATION: Conservation Area CONDITION: At risk VULNERABILITY: Unknown TREND: Deteriorating STE NAME VULNERABILITY: Unknown TREND: Deteriorating DESIGNATION: At risk STE NAME VULNERABILITY: Unknown TREND: Deteriorating STE NAME VULNERABILITY: Unknown TREND: Deteriorating STE NAME VULNERABILITY: Unknown TREND: Deteriorating	DESIGNATION:	Conservation Area	CONDITION:	At risk
SITE NAME Paulton (including Paulton Basin) DESIGNATION CONSERVATION Area CONDITION At risk VULNERABLITY: Unknown TREND: Deteriorating SITE NAME RAdstock (including Braysdown and Clandown) DESIGNATION CONSERVATION Area CONDITION At risk VULNERABLITY: Unknown TREND: Deteriorating SITE NAME South Stoke DESIGNATION CONSERVATION Area CONDITION At risk VULNERABLITY: Unknown TREND: Deteriorating SITE NAME South Stoke DESIGNATION CONSERVATION Area CONDITION At risk VULNERABLITY: Unknown TREND: Deteriorating SITE NAME TIMBSURY SITE NAME CONSERVATION Area CONDITION At risk VULNERABLITY: Unknown TREND: Deteriorating SITE NAME TIMBSURY SITE NAME TIMBSURY SITE NAME TIMBSURY SITE NAME Unknown TREND: Deteriorating SITE NAME Unknown TREND: Deteriorating SITE NAME VULNERABLITY: Unknown At risk VULNERABLITY: Unknown TREND: Deteriorating DESIGNATION At risk VULNERABLITY: Unknown TREND: Deteriorating	VULNERABILITY:	Unknown	TREND:	Deteriorating
DESIGNATION: Conservation Area CONDITION: At risk VULNERABILITY: Unknown TREND: Deteriorating CONTACT: Ian Lund (LA) 01225 477 687 SITE NAME: Radstock (including Braysdown and Clandown) DESIGNATION: Conservation Area CONDITION: At risk VULNERABILITY: Unknown TREND: Deteriorating SITE NAME: South Stoke DESIGNATION: Conservation Area CONDITION: At risk VULNERABILITY: Unknown TREND: Deteriorating SITE NAME: Deteriorating SITE NAME: Timsbury DESIGNATION: Conservation Area CONDITION: At risk VULNERABILITY: Unknown TREND: Deteriorating SITE NAME: Timsbury DESIGNATION: Conservation Area CONDITION: At risk VULNERABILITY: Unknown TREND: Deteriorating CONTACT: Ian Lund (LA) 01225 477 687 SITE NAME: Willow DESIGNATION: Conservation Area CONDITION: At risk VULNERABILITY: Unknown TREND: Deteriorating CONTACT: Ian Lund (LA) 01225 477 687 SITE NAME: Wellow DESIGNATION: Conservation Area CONDITION: At risk VULNERABILITY: Unknown TREND: Deteriorating DESIGNATION: Conservation Area CONDITION: At risk VULNERABILITY: Unknown TREND: Deteriorating DESIGNATION: Conservation Area CONDITION: At risk VULNERABILITY: Unknown TREND: Deteriorating	CONTACT:	lan Lund (LA) 01225 477 687		
DESIGNATION: Conservation Area CONDITION: At risk VULNERABILITY: Unknown TREND: Deteriorating CONTACT: Ian Lund (LA) 01225 477 687 SITE NAME: Radstock (including Braysdown and Clandown) DESIGNATION: Conservation Area CONDITION: At risk VULNERABILITY: Unknown TREND: Deteriorating SITE NAME: South Stoke DESIGNATION: Conservation Area CONDITION: At risk VULNERABILITY: Unknown TREND: Deteriorating SITE NAME: Deteriorating SITE NAME: Timsbury DESIGNATION: Conservation Area CONDITION: At risk VULNERABILITY: Unknown TREND: Deteriorating SITE NAME: Timsbury DESIGNATION: Conservation Area CONDITION: At risk VULNERABILITY: Unknown TREND: Deteriorating CONTACT: Ian Lund (LA) 01225 477 687 SITE NAME: Willow DESIGNATION: Conservation Area CONDITION: At risk VULNERABILITY: Unknown TREND: Deteriorating CONTACT: Ian Lund (LA) 01225 477 687 SITE NAME: Wellow DESIGNATION: Conservation Area CONDITION: At risk VULNERABILITY: Unknown TREND: Deteriorating DESIGNATION: Conservation Area CONDITION: At risk VULNERABILITY: Unknown TREND: Deteriorating DESIGNATION: Conservation Area CONDITION: At risk VULNERABILITY: Unknown TREND: Deteriorating				
VULNERABILITY: VULNER	SITE NAME:	Paulton (including Paulton Basin)		
CONTACT: Ian Lund (LA) 01225 477 687 SITE NAME: Radstock (including Braysdown and Clandown) DESIGNATION: Conservation Area CONDITION: At risk VULNERABILITY: Unknown TREND: Deteriorating CONTACT: Ian Lund (LA) 01225 477 687 SITE NAME: South Stoke DESIGNATION: CONSERVATION Area CONDITION: At risk VULNERABILITY: Unknown TREND: Deteriorating CONTACT: Ian Lund (LA) 01225 477 687 SITE NAME: Timsbury DESIGNATION: CONSERVATION Area CONDITION: At risk VULNERABILITY: Unknown TREND: Deteriorating CONTACT: Ian Lund (LA) 01225 477 687 SITE NAME: Timsbury DESIGNATION: CONSERVATION Area CONDITION: At risk VULNERABILITY: Unknown TREND: Deteriorating CONTACT: Ian Lund (LA) 01225 477 687 SITE NAME: Wellow DESIGNATION: CONSERVATION Area CONDITION: At risk VULNERABILITY: Unknown TREND: Deteriorating CONTACT: Ian Lund (LA) 01225 477 687 DESIGNATION: CONSERVATION Area CONDITION: At risk VULNERABILITY: Unknown Area CONDITION: At risk VULNERABILITY: Unknown TREND: Deteriorating DESIGNATION: CONSERVATION Area CONDITION: At risk VULNERABILITY: Unknown TREND: Deteriorating	DESIGNATION:	Conservation Area	CONDITION:	At risk
STE NAME: Radstock (including Braysdown and Clandown) DESIGNATION: Conservation Area CONDITION: At risk VULNERABILITY: Unknown STE NAME: South Stoke DESIGNATION: Conservation Area CONDITION: At risk VULNERABILITY: Unknown STE NAME: Timsbury DESIGNATION: Conservation Area CONDITION: At risk VULNERABILITY: Unknown STE NAME: Timsbury DESIGNATION: Conservation Area CONDITION: At risk VULNERABILITY: Unknown STE NAME: Timsbury DESIGNATION: Conservation Area CONDITION: At risk VULNERABILITY: Unknown STE NAME: VULNERABILITY: Unknown TREND: Deteriorating CONTACT: Ian Lund (LA) 01225 477 687 STE NAME: Wellow DESIGNATION: Conservation Area CONDITION: At risk VULNERABILITY: Unknown TREND: Deteriorating CONTACT: Ian Lund (LA) 01225 477 687 DESIGNATION: Conservation Area CONDITION: At risk VULNERABILITY: Unknown DESIGNATION: Conservation Area CONDITION: At risk VULNERABILITY: Unknown DESIGNATION: Conservation Area CONDITION: At risk VULNERABILITY: Unknown DESIGNATION: DETERIOR: DETE	VULNERABILITY:	Unknown	TREND:	Deteriorating
DESIGNATION: CONSERVATION Area VULNERABILITY: Unknown SITE NAME: DESIGNATION: CONDITION: In Lund (LA) 01225 477 687 SITE NAME: DESIGNATION: Unknown TREND: Deteriorating CONDITION: At risk CONDITION: At risk CONDITION: At risk CONDITION: At risk CONDITION: Deteriorating CONTACT: In Lund (LA) 01225 477 687 SITE NAME: Timsbury DESIGNATION: CONSERVATION Area CONDITION: At risk UNKNOWN TREND: Deteriorating CONTACT: Deteriorating CONTACT: SITE NAME: Wellow SITE NAME: Wellow DESIGNATION: CONDITION: At risk UNKNOWN TREND: Deteriorating CONTACT: Deteriorating CONDITION: At risk Deteriorating CONTACT: Deteriorating CONDITION: Deteriorating CONTACT: Deteriorating	CONTACT:	lan Lund (LA) 01225 477 687		
DESIGNATION: CONSERVATION Area VULNERABILITY: Unknown SITE NAME: DESIGNATION: CONDITION: In Lund (LA) 01225 477 687 SITE NAME: DESIGNATION: Unknown TREND: Deteriorating CONDITION: At risk CONDITION: At risk CONDITION: At risk Deteriorating CONTACT: In Lund (LA) 01225 477 687 SITE NAME: Timsbury DESIGNATION: CONSERVATION Area CONDITION: At risk UNKNOWN TREND: Deteriorating CONTACT: Deteriorating CONDITION: At risk UNKNOWN TREND: Deteriorating CONTACT: SITE NAME: Wellow SITE NAME: Wellow DESIGNATION: CONDITION: At risk UNKNOWN TREND: Deteriorating CONDITION: At risk Deteriorating CONDITION: At risk Deteriorating CONDITION: Deteriorating CONDITION: Deteriorating CONDITION: Deteriorating	CITE NAME	Padstack (including Prayedown and Clandown)		
VULNERABILITY: Unknown TREND: Deteriorating CONTACT: lan Lund (LA) 01225 477 687 SITE NAME: South Stoke DESIGNATION: Conservation Area CONDITION: At risk VULNERABILITY: Unknown TREND: Deteriorating SITE NAME: Timsbury DESIGNATION: Conservation Area CONDITION: At risk VULNERABILITY: Unknown TREND: Deteriorating SITE NAME: Timsbury DESIGNATION: Conservation Area CONDITION: At risk VULNERABILITY: Unknown TREND: Deteriorating SITE NAME: Wellow SITE NAME: Wellow DESIGNATION: COnservation Area CONDITION: At risk VULNERABILITY: Unknown TREND: Deteriorating DESIGNATION: Onservation Area CONDITION: At risk VULNERABILITY: Unknown TREND: Deteriorating DESIGNATION: Onservation Area CONDITION: At risk VULNERABILITY: Unknown TREND: Deteriorating	SITE INAME:	` · · · · · · · · · · · · · · · · · · ·		
In Lund (LA) 01225 477 687 SITE NAME: SOUTH Stoke SITE NAME: CONSERVATION: CONSERVATION: CONSERVATION: CONTACT: In Lund (LA) 01225 477 687 SITE NAME: Timsbury DESIGNATION: CONSERVATION: CONTACT: In Lund (LA) 01225 477 687 SITE NAME: Wellow DESIGNATION: CONSERVATION: CONSERVATION: CONSERVATION: CONSERVATION: CONSERVATION: CONSERVATION: CONSERVATION: CONDITION: At risk VULNERABILITY: DESIGNATION: CONDITION: DESCRIPTION: DES	DESIGNATION:		CONDITION:	
SITE NAME: SOUTH Stoke DESIGNATION: CONSERVATION Area CONDITION: DETERMINE CONTACT: In Lund (LA) 01225 477 687 SITE NAME: Timsbury DESIGNATION: CONSERVATION Area CONDITION: At risk VULNERABILITY: CONSERVATION Area CONDITION: At risk VULNERABILITY: DESIGNATION: CONTACT: In Lund (LA) 01225 477 687 SITE NAME: SITE NAME: VULNERABILITY: UNknown CONTACT: In Lund (LA) 01225 477 687 SITE NAME: VULNERABILITY: CONSERVATION: CONSERVAT	VULNERABILITY:		TREND:	Deteriorating
DESIGNATION: Conservation Area CONDITION: At risk VULNERABILITY: Unknown TREND: Deteriorating CONTACT: lan Lund (LA) 01225 477 687 SITE NAME: Timsbury DESIGNATION: Conservation Area CONDITION: At risk VULNERABILITY: Unknown TREND: Deteriorating SITE NAME: Wellow SITE NAME: Wellow DESIGNATION: Conservation Area CONDITION: At risk VULNERABILITY: Deteriorating SITE NAME: Unknown TREND: Deteriorating DESIGNATION: CONSERVATION Area CONDITION: At risk VULNERABILITY: Deteriorating DESIGNATION: CONSERVATION Area CONDITION: At risk VULNERABILITY: Unknown TREND: Deteriorating	CONTACT:	lan Lund (LA) 01225 477 687		
VULNERABILITY: Unknown TREND: Deteriorating CONTACT: Ian Lund (LA) 01225 477 687 SITE NAME: Timsbury DESIGNATION: Conservation Area CONDITION: At risk VULNERABILITY: Unknown TREND: Deteriorating SITE NAME: Wellow DESIGNATION: COnservation Area CONDITION: At risk VULNERABILITY: Deteriorating SITE NAME: Unknown TREND: Deteriorating DESIGNATION: COnservation Area CONDITION: At risk VULNERABILITY: Deteriorating VULNERABILITY: Deteriorating Deteriorating CONDITION: At risk VULNERABILITY: Deteriorating	SITE NAME:	South Stoke		
CONTACT: Ian Lund (LA) 01225 477 687 SITE NAME: Timsbury DESIGNATION: CONSERVATION Area CONDITION: At risk VULNERABILITY: Unknown In Lund (LA) 01225 477 687 SITE NAME: Wellow DESIGNATION: CONSERVATION Area CONDITION: At risk VULNERABILITY: DESIGNATION: CONSERVATION Area CONDITION: At risk VULNERABILITY: Unknown TREND: Deteriorating	DESIGNATION:	Conservation Area	CONDITION:	At risk
CONTACT: Ian Lund (LA) 01225 477 687 SITE NAME: Timsbury DESIGNATION: CONSERVATION Area CONDITION: At risk VULNERABILITY: Unknown In Lund (LA) 01225 477 687 SITE NAME: Wellow DESIGNATION: CONSERVATION Area CONDITION: At risk VULNERABILITY: DESIGNATION: CONSERVATION Area CONDITION: At risk VULNERABILITY: Unknown TREND: Deteriorating	VULNERABILITY:	Unknown	TREND:	Deteriorating
DESIGNATION: Conservation Area CONDITION: At risk VULNERABILITY: Unknown TREND: Deteriorating CONTACT: lan Lund (LA) 01225 477 687 SITE NAME: Wellow DESIGNATION: Conservation Area CONDITION: At risk VULNERABILITY: Unknown TREND: Deteriorating	CONTACT:	lan Lund (LA) 01225 477 687		<u> </u>
DESIGNATION: Conservation Area CONDITION: At risk VULNERABILITY: Unknown TREND: Deteriorating CONTACT: lan Lund (LA) 01225 477 687 SITE NAME: Wellow DESIGNATION: Conservation Area CONDITION: At risk VULNERABILITY: Unknown TREND: Deteriorating				
VULNERABILITY: Unknown TREND: Deteriorating CONTACT: lan Lund (LA) 01225 477 687 SITE NAME: Wellow DESIGNATION: Conservation Area CONDITION: At risk VULNERABILITY: Unknown TREND: Deteriorating	SITE NAME:	Timsbury		
CONTACT: lan Lund (LA) 01225 477 687 SITE NAME: Wellow DESIGNATION: Conservation Area CONDITION: At risk VULNERABILITY: Deteriorating	DESIGNATION:	Conservation Area	CONDITION:	At risk
SITE NAME: Wellow DESIGNATION: Conservation Area CONDITION: At risk VULNERABILITY: Unknown TREND: Deteriorating	VULNERABILITY:	Unknown	TREND:	Deteriorating
DESIGNATION: Conservation Area condition: At risk vulnerability: Unknown Trend: Deteriorating	CONTACT:	lan Lund (LA) 01225 477 687		
DESIGNATION: Conservation Area condition: At risk vulnerability: Unknown Trend: Deteriorating	SITE NIAME:	Wellow		
VULNERABILITY: Unknown TREND: Deteriorating	SITE I MALIE			
· · · · · · · · · · · · · · · · · · ·	DESIGNATION:		CONDITION:	
CONTACT: lan Lund (LA) 01225 477 687	VULNERABILITY:		TREND:	Deteriorating
	CONTACT:	lan Lund (LA) 01225 477 687		

BOURNEMOUTH (UA)

SITE NAME:	Two round barrows 300yds (270m) north we	est of Double Dy	kes, Hengistbury Head, Bournemouth
DESIGNATION:	Scheduled Monument (No. BO820)	CONDITION:	Generally unsatisfactory
			with major localised problems
PRINCIPAL VULNERABILITY:	Scrub / tree growth	TREND:	Declining
OWNERSHIP:	Local Authority	CONTACT:	Veryan Heal 0117 975 0717
SITE NAME:	Holdenhurst Village East, Hurn		
DESIGNATION:	Conservation Area	CONDITION:	At risk
VULNERABILITY:	Unknown	TREND:	Deteriorating

BRISTOL, CITY OF (UA)

CONTACT:



Lower Lodge to Ashton Court, SITE NAME: Ashton Road,

Bristol

Andy Williams (LA) 01202 451169

DESIGNATION: Listed Building Grade II*, CA, RPG II

Very bad CONDITION:

Vacant OCCUPANCY: A(A)

OWNERSHIP: Local authority

Picturesque Gothic style entrance lodge built 1805 by Henry Wood. Limestone ashlar, two storeys with wrought iron gates. Vacant with hole in main roof and signs of structural distress in ashlar. Doors and windows blocked on ground floor but upper storey open to weather. A scheme for grant-aided restoration is under negotiation.

Contact: Justin Ayton 0117 975 0687

PRIORITY (FOR BUILDINGS)

- A Immediate risk of further rapid deterioration or loss of fabric; no solution agreed.
- Immediate risk of further rapid deterioration or loss of fabric; solution agreed but not yet implemented.
- C Slow decay; no solution agreed.
- D Slow decay; solution agreed but not yet implemented.
- E Under repair or in fair to good repair, but no user identified; or under threat of vacancy with no obvious new user (applicable only to buildings capable of beneficial use).
- F Repair scheme in progress and (where applicable) end use or user identified; functionally redundant buildings with new use agreed but not yet implemented.

NOTE:

If the priority category has changed since the 2009 register, the previous category is given in brackets.

ABBREVIATIONS

CA LB/LBs NP RPG SM/SMs UA WHS

Conservation Area Listed Building/s National Park Registered Park and Garden Scheduled Monument/s Unitary Authority World Heritage Site



SITE NAME: Mortimer House, Clifton Down Road,

Bristol

DESIGNATION: Listed Building Grade II*, CA

CONDITION: Poor
OCCUPANCY: Vacant
PRIORITY: C (New)
OWNERSHIP: Private

Imposing mid C18 palladian suburban villa, until recently in hospital use, now vacant. Roofs are deteriorating and there is significant water ingress. The building has recently changed ownership and negotiations have commenced.

Contact: Justin Ayton 0117 975 0687



SITE NAME: Clifton Observatory, Clifton.

Bristol

DESIGNATION: Listed Building Grade II*, CA

condition: Fair

occupancy: Part occupied

PRIORITY: F (F)

OWNERSHIP: Private

Former windmill, now camera obscura. Built C18, camera obscura early C19. Interior winding stair leads up to obscura and down to a tunnel leading to Ghyston's Cave on the side of the Avon Gorge. Following extensive negotiations, a scheme of repair and conversion is advanced and consent has been given to restore the observatory dome in conjunction with restaurant use.

Contact: Justin Ayton 0117 975 0687



SITE NAME: Stair turret (Holy Cross) Inns Court Vicarage,

Inns Court Green, Knowle, Bristol

DESIGNATION: Listed Building Grade II*

CONDITION: Fair
OCCUPANCY: Vacant
PRIORITY: D (C)

OWNERSHIP: Religious organisation

C15 stair turret attached to C20 building. Situated in middle of a housing estate. The roof has recently been repaired but a long term use is still being sought for the building.



SITE NAME: Church of St Michael and attached railings, St Michaels Hill, Bristol

DESIGNATION: Listed Building Grade II*, CA

condition: Poor occupancy: Vacant PRIORITY: B (B)

OWNERSHIP: Religious organisation

Church, rebuilt in 1775-77 in a Gothick style, but retaining the mid C15 tower; the interior is divided in three aisles by classical colonnades and has some late C19 fittings. The church is now redundant, and has been vacant for over six years. Scheme proposed for new denominational church use.

Contact: Business Manager 0117 975 0700

Contact: Justin Ayton 0117 975 0687



SITE NAME: 28 Portland Square,

St Paul, Bristol

DESIGNATION: Listed Building Grade I, CA

condition: Poor occupancy: Vacant

PRIORITY: C (C)

OWNERSHIP: Company

One of a terrace of seven houses located in a largely complete Georgian square, designed by Daniel Hague and built 1789-1820. Limestone ashlar, brick stacks, slate mansard roofs, double-depth plan. Late Georgian style, four storeys with attic and basement. Unoccupied with broken windows and leaking roof. Consent for conversion to mixed use granted 2009.

Contact: Justin Ayton 0117 975 0687



SITE NAME: 31 and 32 Portland Square,

St Paul, Bristol

DESIGNATION: Listed Building Grade I, CA

CONDITION: Very bad OCCUPANCY: Vacant PRIORITY: D (D)
OWNERSHIP: Private

Terraced houses, 1789-1820. Emergency repairs carried out with English Heritage grant aid. Wind and weathertight, but masonry continues to decay. There has been a partial collapse of the facade. Consent has been given for repair and residential conversion.

Contact: Justin Ayton 0117 975 0687

PRIORITY (FOR BUILDINGS)

- A Immediate risk of further rapid deterioration or loss of fabric; no solution agreed.
- B Immediate risk of further rapid deterioration or loss of fabric; solution agreed but not yet implemented.
- C Slow decay; no solution agreed.
- D Slow decay; solution agreed but not yet implemented.
- E Under repair or in fair to good repair, but no user identified; or under threat of vacancy with no obvious new user (applicable only to buildings capable of beneficial use).
- Repair scheme in progress and (where applicable) end use or user identified; functionally redundant buildings with new use agreed but not yet implemented.

NOTE:

If the priority category has changed since the 2009 register, the previous category is given in brackets.

ABBREVIATIONS

CA Conservation Area
LB/LBs Listed Building/s
NP National Park
RPG Registered Park and Garden
SM/SMs Scheduled Monument/s
UA Unitary Authority
WHS World Heritage Site



Carriage Works, SITE NAME: 104 Stokes Croft,

Bristol

DESIGNATION: Listed Building Grade II*, CA

Very bad CONDITION: Vacant OCCUPANCY: A(A)PRIORITY

OWNERSHIP:

PRIORITY:

Carriage works, 1862. A notable building in a manner recognised as particular to the city. Large and complex site including 4 Ashley Road (grade II) also in very bad condition. A planning application for mixed use development has been refused and is subject to appeal.

Contact: Justin Ayton 0117 975 0687



St James Priory, SITE NAME: Whitson Street. Horsefair, Bristol

Private

DESIGNATION: Listed Building Grade I

Very bad CONDITION: Part occupied OCCUPANCY: F(C)

Religious organisation OWNERSHIP:

Redundant former parish church, an important medieval priory site in Bristol city centre. The church, which was the former nave of the priory church, retains a surprising amount of Romanesque fabric. A substantial HLF grant has been awarded and EH has also offered grant towards major repairs. Work is progressing well with main scaffolding and a temporary roof in place. Works to be completed May 2011.

Contact: Business Manager 0117 975 0700



Timber Lodge, SITE NAME: Blaise Castle Estate, Henbury Road, Henbury

DESIGNATION: Listed Building Grade II*, CA, RPG II*

CONDITION: OCCUPANCY: Vacant PRIORITY: C(C)

OWNERSHIP: Local authority

Early C19 cottage ornée, finely detailed and of uncommon design. Repairs were grant-aided by English Heritage but the building has subsequently been vandalised. Roof now covered with metal sheeting. Options for use are being explored by Bristol City Council.

Contact: Business Manager 0117 975 0700

	h.	I land	
	1		tald.
	100		N.
			ã

SITE NAME

Anti-aircraft gun site, Purdown, Bristol

Scheduled Monument (No. BS184) Generally unsatisfactory DESIGNATION CONDITION: with major localised problems Declining PRINCIPAL VULNERABILITY: Deterioration – in need of management TREND: Private Robert Iles 0117 9750662 OWNERSHIP CONTACT

Civil War earthworks on Brandon Hill, Bristol SITE NAME:

DESIGNATION:	Scheduled Monument (No. BS118)	CONDITION:	Generally unsatisfactory
			with major localised problems
PRINCIPAL VULNERABILITY:	Deterioration – in need of management	TREND:	Declining
OWNERSHIP:	Local Authority	CONTACT:	Robert Iles 0117 9750662

Heavy Anti-aircraft battery 520m east of Holes Mouth, Bristol SITE NAME:

DESIGNATION:	Scheduled Monument (No. 28885)	CONDITION:	Generally unsatisfactory
			with major localised problems
PRINCIPAL VULNERABILITY:	Vandalism	TREND:	Declining
OWNERSHIP:	Local Authority	CONTACT:	Robert Iles 0117 9750662

BRISTOL, CITY OF (UA) / BATH AND NORTH EAST SOMERSET (UA)



Brislington House, SITE NAME: Bristol

DESIGNATION: Registered Park and Garden Grade II*, also CA, 5 LBs

Extensive significant problems

VULNERABILITY: High Declining TREND:

OWNERSHIP:

One of the first and most influential asylum landscapes in Britain. Now subdivided between a Sixth Form College, private residential development in the former asylum building, extensive commercial sports facilities, industrial units and a management training centre. Nevertheless some components of the designed landscape survive. Currently its designation is being re-evaluated by English Heritage. Part of the park is in Bath and North East Somerset Unitary Authority.

Contact: Kim Auston 0117 975 0696

PRIORITY (FOR BUILDINGS)

- Immediate risk of further rapid deterioration or loss of fabric; no solution agreed.
- Immediate risk of further rapid deterioration or loss of fabric; solution agreed but not yet implemented.
- C Slow decay; no solution agreed.
- D Slow decay; solution agreed but not yet implemented.
- Under repair or in fair to good repair, but no user identified; or under threat of vacancy with no obvious new user (applicable only to buildings capable of beneficial use).
- Repair scheme in progress Repair scheme in progress and (where applicable) end use or user identified; functionally redundant buildings with new use agreed but not yet implemented.

NOTE:

If the priority category has changed since the 2009 register, the previous category is given in brackets.

ABBREVIATIONS

CA LB/LBs NIP RPG SM/SMs UA WHS

Conservation Area Conservation Area Listed Building/s National Park Registered Park and Garden Scheduled Monument/s Unitary Authority World Heritage Site

BRISTOL, CITY OF (UA)

DESIGNATION: Conservation Area condition: At risk

VULNERABILITY: Unknown TREND: Deteriorating

CONTACT: Kingsley Fulbrook (LA) 0117 9222966

CORNWALL (UA)



SITE NAME: Codda Farmhouse,
Bolventor,
Altarnun

DESIGNATION: Listed Building Grade II*

condition: Poor

occupancy: Part occupied

PRIORITY: C (C)

OWNERSHIP: Private

Farmhouse. C17 or earlier. Partly collapsed. Although some repairs to the habitable part of the house have been undertaken, the shippon and ancillary buildings are in poor condition. The temporary roof has recently been renewed and listed building consent granted for repair of the collapsing gable end.

Contact: Francis Kelly 0117 975 0725



SITE NAME: Scraesdon Fort,
Antony

DESIGNATION: Listed Building Grade II, SM

CONDITION: Poor
OCCUPANCY: Vacant
PRIORITY: F (F)

ownership: Government

Built 1868, used for military training purposes. A programme of works to remove vegetation and rotting timber has been carried out, the main gates have been repaired and there is a commitment to renew the bridge. The blocked drains in the south moat have been cleared. Further works are required to stop water ingress west of the entrance. A conservation plan has been prepared for the site.

Contact: Michael Turner 020 7973 3808



SITE NAME: Tregantle Fort, Antony

DESIGNATION: Listed Building Grade II, SM

condition: Fair occupancy: Vacant priority: F (F)

ownership: Government

Fort, built 1858-1865. The Keep is vacant, with no end use identified. A phased programme of repairs to the roof is complete. The interior is still in poor condition, but now drying out. Replacement windows and doors have been agreed and partially carried out.

Contact: Michael Turner 020 7973 3808



Barn about 40 metres south east of Tremaer, Maer, Bude Stratton

DESIGNATION: Listed Building Grade II*

condition: Poor

occupancy: Part occupied

PRIORITY: C(C)

OWNERSHIP: Private

Rare example of late medieval barn in Cornwall in a hamlet now dominated by a popular caravan site not far from Bude. Approximately one third of the historic roof of cruck type (rare in Cornwall) survived late C20 fire. Historic element not in use and in poor condition. Small cob-built rear wing roofless and collapsing. Remainder re-roofed in corrugated iron and last used as riding stables.

Contact: Francis Kelly 0117 975 0725



Boiler House to Robinson's Shaft at South Crofty Mine, Station Road, Pool, Carn Brea

DESIGNATION: Listed Building Grade II*, WHS

condition: Poor occupancy: Vacant priority: F (D)

OWNERSHIP: Local authority

Boiler house to pump engine, built 1903. Relates to an outstanding group of early C20 buildings around Robinson's Shaft, the most complete surviving part of South Crofty mine. Remarkable for its degree of preservation. Boiler house is unroofed and internal machinery at risk. Works to convert Robinson's complex into a heritage centre are underway and are expected to be completed summer 2011.

Contact: Simon Ramsden 0117 975 0676

PRIORITY (FOR BUILDINGS)

- A Immediate risk of further rapid deterioration or loss of fabric; no solution agreed.
- B Immediate risk of further rapid deterioration or loss of fabric; solution agreed but not yet implemented.
- C Slow decay; no solution agreed.
- D Slow decay; solution agreed but not yet implemented.
- E Under repair or in fair to good repair, but no user identified; or under threat of vacancy with no obvious new user (applicable only to buildings capable of beneficial use).
- F Repair scheme in progress and (where applicable) end use or user identified; functionally redundant buildings with new use agreed but not yet implemented.

NOTE:

If the priority category has changed since the 2009 register, the previous category is given in brackets.

ABBREVIATIONS

CA Conservation Area
LB/LBs Listed Building/s
NP National Park
RPG Registered Park and Garden
SM/SMs Scheduled Monument/s
UA Unitary Authority
WHS World Heritage Site



Carpenters' shop, workshops and SITE NAME: forge at Robinson's Shaft, South Crofty, Station Road, Pool, Carn Brea

DESIGNATION: Listed Building Grade II*, WHS

CONDITION: Vacant OCCUPANCY:

PRIORITY:

F(D) Local authority OWNERSHIP:

Carpenters' shop, sawmill, workshop and forge, built 1903-10. Building not secure or weather tight and the missing and deteriorating timber boarding is a concern. Part of the Robinson's complex, the most complete surviving part of the South Crofty mine, remarkable for its degree of preservation. Works to convert Robinson's complex into a heritage centre are underway and are expected to be completed summer 2011.

Contact: Simon Ramsden 0117 975 0676



SITE NAME: at Robinson's Shaft, South Crofty Mine. Station Road, Pool, Carn Brea

DESIGNATION: Listed Building Grade II*, WHS

Poor CONDITION:

Part occupied OCCUPANCY:

F(D) PRIORITY:

Local authority OWNERSHIP:

Compressor House and associated buildings Whim engine house and compressor house, chimney and electricity sub-station (1908-09). Part of the Robinson's Shaft complex, the most complete surviving part of South Crofty workings, the last working tin mine in Europe. Site is under constant threat from vandalism. Works to convert Robinson's complex into a heritage centre are underway and are expected to be completed summer 2011.

Contact: Simon Ramsden 0117 975 0676



SITE NAME: South Crofty Mine, Station Road, Pool, Carn Brea

DESIGNATION: Listed Building Grade II*, WHS

CONDITION: Vacant OCCUPANCY:

PRIORITY:

F(D)Local authority OWNERSHIP:

Pump Engine House at Robinson's Shaft, Pump engine house to tin mine, built in 1903. Part of the Robinson's Shaft complex, which is the most complete surviving part of South Crofty workings, the last working tin mine in Europe. Remarkable for its degree of preservation. Site faces constant threat from vandalism. Works to convert Robinson's complex into a heritage centre are underway and are expected to be completed summer 2011.

Contact: Simon Ramsden 0117 975 0676



SITE NAME: 13 High Street, Launceston

DESIGNATION: Listed Building Grade II*

Poor CONDITION:

Part occupied

A(A)PRIORITY

Company OWNERSHIP:

Jettied and timber framed corner house, prominent on town's market square. Roof structure is in very poor condition with partial collapse, valley plate propped. Lintels of principal first floor window propped. Listed building consent for structural repairs was submitted 2009. Building has new tenant and some of the structural work begun but condition of building remains serious.

Contact: Francis Kelly 0117 975 0725



Freemasons Hall, SITE NAME: Quay Street, Lostwithiel

DESIGNATION: Listed Building Grade I, CA

CONDITION: occupancy: Vacant E (E) PRIORITY-

OWNERSHIP: Trust C13 former hall of the Duchy Palace, a masonic hall since 1878. A building preservation trust has acquired the building; an options appraisal has been carried out and proposals for its re-use are being developed. English Heritage has offered grant for investigation and repair.

Contact: Francis Kelly 0117 975 0725



SITE NAME: Dry sand and green sand shop, Perran Foundry, Perran Wharf, Mylor

DESIGNATION: Listed Building Grade II

Very bad CONDITION: Not applicable OCCUPANCY:

PRIORITY: B (B) Private OWNERSHIP:

Early to mid C19 mould and casting buildings, subsequently used for storage. This is the main furnace building. Impressive and surprisingly intact but very vulnerable because of its deteriorating condition. Urgent repairs carried out early 2005. Listed building consent and planning permission for repair and conversion granted 2008.

Contact: Business Manager 0117 975 0700

PRIORITY (FOR BUILDINGS)

- Immediate risk of further rapid deterioration or loss of fabric; no solution agreed.
- Immediate risk of further rapid deterioration or loss of fabric; solution agreed but not yet implemented.
- C Slow decay; no solution agreed.
- D Slow decay; solution agreed but not yet implemented.
- Under repair or in fair to good repair, but no user identified; or under threat of vacancy with no obvious new user (applicable only to buildings capable of beneficial use).
- Repair scheme in progress Repair scheme in progress and (where applicable) end use or user identified; functionally redundant buildings with new use agreed but not yet implemented.

NOTE:

If the priority category has changed since the 2009 register, the previous category is given in brackets.

ABBREVIATIONS

Conservation Area CA LB/LBs Conservation Area Listed Building/s National Park Registered Park and Garden Scheduled Monument/s Unitary Authority World Heritage Site NIP RPG SM/SMs UA WHS



SITE NAME: Engineers Shop,
Perran Foundry,
Perran Wharf, Mylor

DESIGNATION: Listed Building Grade II*

condition: Very bad occupancy: Not applicable

PRIORITY: B (B)

OWNERSHIP: Private

Engineers shop, boring mill and pattern shop circa early/mid C18. This building's machinery was driven by two waterwheels turned by water from the leat passing parallel to the south and discharged into the river running parallel on the north side. The machinery has since been removed but many of the original openings survive. Listed building consent and planning permission for repair and conversion granted 2008.

Contact: Business Manager 0117 975 0700



New Pattern Shop,
Perran Foundry,
Perran Wharf, Mylor

DESIGNATION: Listed Building Grade II*

CONDITION: Very bad
OCCUPANCY: Not applicable

PRIORITY: B (B)

OWNERSHIP: Private

Early C19 pattern shop. It is one of the most visually exciting buildings on site and despite serious problems retains most of its original structural fabric. A loading doorway at the southwest end of the building is spanned by an arched iron lintel dated 1865. Urgent repairs carried out early 2005. Listed building consent and planning permission for repair and conversion granted 2008.

Contact: Business Manager 0117 975 0700



SITE NAME: Warehouse

(formerly listed as office), Perran Foundry, Perran Wharf, Mylor

DESIGNATION: Listed Building Grade II*

condition: Very bad occupancy: Not applicable

PRIORITY: B (B)

OWNERSHIP: Private

Mid C19 warehouse serving the former iron foundry, subsequently used as offices. It forms part of the Perran Foundry site which was established in 1791 and was the second major iron foundry to be established in Cornwall. Urgent repairs were carried out early 2005. Listed building consent and planning permission for repair and conversion granted 2008.

Contact: Business Manager 0117 975 0700



SITE NAME: Trinity Methodist Chapel, Chywoone Hill, Newlyn,

Penzance

DESIGNATION: Listed Building Grade II*, CA

CONDITION: Poor

occupancy: Not applicable

PRIORITY: C (C)

OWNERSHIP: Religious organisation

Nonconformist Wesleyan chapel circa 1834, enlarged 1866. One of the best and most complete early C19 chapels in Cornwall. No longer used for religious worship. English Heritage grant for investigation and repaired offered 2010.

Contact: Francis Kelly 0117 975 0725



SITE NAME: Sara's Foundry, Tolgus Place,

Redruth

DESIGNATION: Listed Building Grade II*

condition: Very bad occupancy: Not applicable

PRIORITY: A (A)

D: 4

ownership: Private

C19 and C20 iron foundry and engineering works, containing a large quantity of tools and associated machinery. Buildings continue to deteriorate and are now in a very vulnerable condition. Discussions are taking place about the possibility of the Princes Trust taking on the building.

Contact: Phil McMahon 0117 975 0699



SITE NAME: Charlestown Methodist Church, Charlestown Road,

St Austell

DESIGNATION: Listed Building Grade II*, WHS, CA

CONDITION: Very bad OCCUPANCY: Vacant

PRIORITY: B (A)

OWNERSHIP: Private

Wesleyan chapel (1827) and attached schoolroom (mid C19). No longer used for worship. Building weathertight following Urgent Works Notice but condition is very bad with collapse of organ floor imminent and rear building gutted. Conversion of rear school block and stabilisation of chapel agreed.

Contact: Francis Kelly 0117 975 0725

PRIORITY (FOR BUILDINGS)

- A Immediate risk of further rapid deterioration or loss of fabric; no solution agreed.
- B Immediate risk of further rapid deterioration or loss of fabric; solution agreed but not yet implemented.
- C Slow decay; no solution agreed.
- D Slow decay; solution agreed but not yet implemented.
- E Under repair or in fair to good repair, but no user identified; or under threat of vacancy with no obvious new user (applicable only to buildings capable of beneficial use).
- F Repair scheme in progress and (where applicable) end use or user identified; functionally redundant buildings with new use agreed but not yet implemented.

NOTE: If the priority category has changed since the 2009 register, the previous category is given in brackets.

ABBREVIATIONS

CA Conservation Area
LB/LBs Listed Building/s
NP National Park
RPG Registered Park and Garden
SM/SMs Scheduled Monument/s
UA Unitary Authority
WHS World Heritage Site



Hockings House SITE NAME: Bible Christian Chapel,

St Cleer

DESIGNATION: Listed Building Grade II*

Very bad CONDITION: Not applicable

A(A)PRIORITY Private OWNERSHIP:

OCCUPANCY:

Chapel dated 1846. Exceptionally well-preserved interior with gallery and good quality original fittings including leaders' pew. Now separated from the small Sunday school. Gig House attached provides scope for modest conversion. The new owner has submitted plans for modern conversion.

Contact: Francis Kelly 0117 975 0725



Calf House at Lithiack SITE NAME: and stable adjacent to North. Port Eliot Estate, St Germans

DESIGNATION: Listed Building Grade II*

Poor CONDITION: Vacant OCCUPANCY: C (New) PRIORITY: Private OWNERSHIP:

Late C18/early C19 Estate agricultural building. Attributed to Sloane for the Port Eliot Estate. Owner is in discussion with the Local Authority regarding future use of the building.

Contact: Francis Kelly 0117 975 0725



Porthmeor Pilchard Cellars SITE NAME: and Studios, 13, 15 and 17 Back Road West, St Ives

DESIGNATION: Listed Building Grade II*, CA Poor CONDITION: OCCUPANCY: Occupied

B (New) PRIORITY: Trust OWNERSHIP:

Built in the C19 and extended around 1900, the Studios were home to many important artists of the internationally known St Ives School. The net lofts below retain rare pilchard processing tanks. The building is still in use today, but requires extensive repair. A scheme has been agreed and the Trust is seeking to raise funds from charitable sources. English Heritage grant for investigation and repairs offered.

Contact: Simon Ramsden 0117 975 0676



SITE NAME: Gatehouse

to Trenethick Barton Farmhouse, Wendron

DESIGNATION: Listed Building Grade I

CONDITION: Very bad occupancy: Vacant B (B) PRIORITY: Private OWNERSHIP-

Gatehouse or barbican, C16. Granite ashlar gatehouse with scantle slate roof. Now in a precarious condition with protective roof.

Contact: Francis Kelly 0117 975 0725



Wesleyan Chapel, SITE NAME:

Porkellis, Wendron

DESIGNATION: Listed Building Grade II

Poor CONDITION:

occupancy: Part occupied

C (C) PRIORITY

Private OWNERSHIP:

1866 Wesleyan Methodist chapel. The congregation has moved into the Sunday school and the chapel was sold to a private buyer. Owner has addressed the most serious roof leaks and is assessing potential for conversion to residential use.

Contact: Francis Kelly 0117 975 0725

		一		١.
			ш,	
	V. B. Vin			

SITE NAME:

SITE NAME

Two hut circles 400m WSW of Furhouse, Advent

DESIGNATION:	Scheduled Monument (No. CO888)	CONDITION:	Generally unsatisfactory
			with major localised problems
PRINCIPAL VULNERABILITY:	Extensive vehicle damage/erosion	TREND:	Declining
OWNERSHIP:	Private	CONTACT:	Phil McMahon 0117 975 0699

Co-axial field system, hut circle settlements, cairnfield and land boundaries on Carne Down, Altarnun

DESIGNATION:	Scheduled Monument (No. 15037)	CONDITION:	Generally unsatisfactory
			with major localised problems
PRINCIPAL VULNERABILITY:	Moderate stock erosion	TREND:	Declining
OWNERSHIP:	Private	CONTACT:	Phil McMahon 0117 975 0699

PRIORITY (FOR BUILDINGS)

- Immediate risk of further rapid deterioration or loss of fabric; no solution agreed.
- Immediate risk of further rapid deterioration or loss of fabric; solution agreed but not yet implemented.
- C Slow decay; no solution agreed.
- D Slow decay; solution agreed but not yet implemented.
- Under repair or in fair to good repair, but no user identified; or under threat of vacancy with no obvious new user (applicable only to buildings capable of beneficial use).
- Repair scheme in progress Repair scheme in progress and (where applicable) end use or user identified; functionally redundant buildings with new use agreed but not yet implemented.

NOTE:

If the priority category has changed since the 2009 register, the previous category is given in brackets.

ABBREVIATIONS

Conservation Area CA LB/LBs Conservation Area Listed Building/s National Park Registered Park and Garden Scheduled Monument/s Unitary Authority World Heritage Site NIP RPG SM/SMs UA WHS

ITE NAME:	Cross on Halvana Moor, Altarnun		
DESIGNATION:	Scheduled Monument (No. CO535)	CONDITION:	Extensive significant problems
			i.e. under plough, collapse
RINCIPAL VULNERABILITY:	Forestry	TREND:	Unknown
DWNERSHIP:	Government or Agency	CONTACT:	Phil McMahon 0117 975 0699
ITE NAME:	Deserted medieval settlement and field system and post-medieval farmho		
designation:	Scheduled Monument (No. 15272)	CONDITION:	Generally unsatisfactory with major localised problems
PRINCIPAL VULNERABILITY:	Scrub / tree growth	TREND:	Improving
DWNERSHIP:	Private	CONTACT:	Phil McMahon 0117 975 0699
TE NAME:	Nine Stones stone circle 1.03km NNW of	f Bowhayland Farm	,Altarnun
DESIGNATION:	Scheduled Monument (No. 15194)	CONDITION:	Generally unsatisfactory with major localised problems
RINCIPAL VULNERABILITY:	Extensive stock erosion	TREND:	Stable
DWNERSHIP:	Private	CONTACT:	Phil McMahon 0117 975 0699
		CONTROL.	
ITE NAME:	Platform cairn with rim bank and central con the summit of Carne Down, Altarnun	airn, and a seconda	ary cairn,
DESIGNATION:	Scheduled Monument (No. 15036)	CONDITION:	Generally unsatisfactory with major localised problems
RINCIPAL VULNERABILITY:	Moderate stock erosion	TREND:	Declining
			-
	Private Prehistoric coaxial field system, incorporat linear boundaries and medieval settlement		
OWNERSHIP: ITE NAME: DESIGNATION:	Prehistoric coaxial field system, incorporat	ed and adjacent hu	ut circles, stone setting, eburland Farm, Altarnun Generally unsatisfactory
ite name: Designation:	Prehistoric coaxial field system, incorporat linear boundaries and medieval settlement Scheduled Monument (No. 15230)	eed and adjacent hu on Fox Tor and Tr CONDITION:	ut circles, stone setting, eburland Farm, Altarnun Generally unsatisfactory with major localised problems
ITE NAME: DESIGNATION: RINCIPAL VULNERABILITY:	Prehistoric coaxial field system, incorporat linear boundaries and medieval settlement Scheduled Monument (No. 15230) Scrub / tree growth	ted and adjacent hu on Fox Tor and Tr CONDITION: TREND:	ut circles, stone setting, eburland Farm, Altarnun Generally unsatisfactory with major localised problems Declining
ITE NAME:	Prehistoric coaxial field system, incorporat linear boundaries and medieval settlement Scheduled Monument (No. 15230)	eed and adjacent hu on Fox Tor and Tr CONDITION:	ut circles, stone setting, eburland Farm, Altarnun Generally unsatisfactory with major localised problems
IITE NAME: DESIGNATION: PRINCIPAL VULNERABILITY:	Prehistoric coaxial field system, incorporat linear boundaries and medieval settlement Scheduled Monument (No. 15230) Scrub / tree growth	ced and adjacent hu on Fox Tor and Tr CONDITION: TREND: CONTACT:	at circles, stone setting, eburland Farm, Altarnun Generally unsatisfactory with major localised problems Declining Phil McMahon 0117 975 0699 ith adjacent medieval regular field system
ITE NAME: DESIGNATION: RINCIPAL VULNERABILITY: DWNERSHIP: ITE NAME:	Prehistoric coaxial field system, incorporat linear boundaries and medieval settlement Scheduled Monument (No. 15230) Scrub / tree growth Private Prehistoric irregular field system and hut of	ced and adjacent hu on Fox Tor and Tr CONDITION: TREND: CONTACT:	at circles, stone setting, eburland Farm, Altarnun Generally unsatisfactory with major localised problems Declining Phil McMahon 0117 975 0699 ith adjacent medieval regular field system
ITE NAME: DESIGNATION: RINCIPAL VULNERABILITY: DWNERSHIP: ITE NAME: DESIGNATION:	Prehistoric coaxial field system, incorporat linear boundaries and medieval settlement Scheduled Monument (No. 15230) Scrub / tree growth Private Prehistoric irregular field system and hut cand deserted settlement south east of Tres	ced and adjacent hu on Fox Tor and Tr CONDITION: TREND: CONTACT:	at circles, stone setting, eburland Farm, Altarnun Generally unsatisfactory with major localised problems Declining Phil McMahon 0117 975 0699 ith adjacent medieval regular field system un Generally unsatisfactory
ITE NAME: DESIGNATION: RINCIPAL VULNERABILITY: DESIGNATION: RINCIPAL VULNERABILITY:	Prehistoric coaxial field system, incorporat linear boundaries and medieval settlement Scheduled Monument (No. 15230) Scrub / tree growth Private Prehistoric irregular field system and hut cand deserted settlement south east of Tree Scheduled Monument (No. 15273)	ced and adjacent hu on Fox Tor and Tr CONDITION: TREND: CONTACT: circle settlement wisibbet Farm, Altarn	at circles, stone setting, eburland Farm, Altarnun Generally unsatisfactory with major localised problems Declining Phil McMahon 0117 975 0699 ith adjacent medieval regular field system un Generally unsatisfactory with major localised problems
ITE NAME: DESIGNATION: RINCIPAL VULNERABILITY: DWNERSHIP: DESIGNATION: RINCIPAL VULNERABILITY: DWNERSHIP:	Prehistoric coaxial field system, incorporat linear boundaries and medieval settlement Scheduled Monument (No. 15230) Scrub / tree growth Private Prehistoric irregular field system and hut cand deserted settlement south east of Tree Scheduled Monument (No. 15273) Scrub / tree growth	ced and adjacent hu on Fox Tor and Tr CONDITION: TREND: CONTACT: circle settlement wisibbet Farm, Altarn CONDITION: TREND: CONTACT:	at circles, stone setting, eburland Farm, Altarnun Generally unsatisfactory with major localised problems Declining Phil McMahon 0117 975 0699 ith adjacent medieval regular field system un Generally unsatisfactory with major localised problems Improving Phil McMahon 0117 975 0699
ITE NAME: DESIGNATION: RINCIPAL VULNERABILITY: DWNERSHIP: ITE NAME: DESIGNATION: DWNERSHIP: DWNERSHIP:	Prehistoric coaxial field system, incorporat linear boundaries and medieval settlement Scheduled Monument (No. 15230) Scrub / tree growth Private Prehistoric irregular field system and hut cand deserted settlement south east of Tree Scheduled Monument (No. 15273) Scrub / tree growth Private	ced and adjacent hu on Fox Tor and Tr CONDITION: TREND: CONTACT: circle settlement wisibbet Farm, Altarn CONDITION: TREND: CONTACT:	at circles, stone setting, eburland Farm, Altarnun Generally unsatisfactory with major localised problems Declining Phil McMahon 0117 975 0699 ith adjacent medieval regular field system un Generally unsatisfactory with major localised problems Improving Phil McMahon 0117 975 0699
ITE NAME: DESIGNATION: RINCIPAL VULNERABILITY: DESIGNATION: RINCIPAL VULNERABILITY: DESIGNATION: ITE NAME: DESIGNATION: ITE NAME:	Prehistoric coaxial field system, incorporat linear boundaries and medieval settlement Scheduled Monument (No. 15230) Scrub / tree growth Private Prehistoric irregular field system and hut cand deserted settlement south east of Trees Scheduled Monument (No. 15273) Scrub / tree growth Private Prehistoric stone alignment 1km SSE of Eagler	ced and adjacent hu on Fox Tor and Tr CONDITION: TREND: CONTACT: circle settlement wisibbet Farm, Altarn CONDITION: TREND: CONTACT:	at circles, stone setting, eburland Farm, Altarnun Generally unsatisfactory with major localised problems Declining Phil McMahon 0117 975 0699 ith adjacent medieval regular field system un Generally unsatisfactory with major localised problems Improving Phil McMahon 0117 975 0699 un Generally unsatisfactory
TE NAME: SESIGNATION: RINCIPAL VULNERABILITY: WINERSHIP: TE NAME: SESIGNATION: TE NAME: TE NAME: SESIGNATION: TE NAME: SESIGNATION: TE NAME: SESIGNATION:	Prehistoric coaxial field system, incorporat linear boundaries and medieval settlement Scheduled Monument (No. 15230) Scrub / tree growth Private Prehistoric irregular field system and hut cand deserted settlement south east of Trees Scheduled Monument (No. 15273) Scrub / tree growth Private Prehistoric stone alignment Ikm SSE of East Scheduled Monument (No. 15193)	ced and adjacent hu on Fox Tor and Trender Contact:	at circles, stone setting, eburland Farm, Altarnun Generally unsatisfactory with major localised problems Declining Phil McMahon 0117 975 0699 ith adjacent medieval regular field system un Generally unsatisfactory with major localised problems Improving Phil McMahon 0117 975 0699 un Generally unsatisfactory with major localised problems
DESIGNATION: PRINCIPAL VULNERABILITY: DWNERSHIP: DESIGNATION: PRINCIPAL VULNERABILITY: DWNERSHIP: DESIGNATION: DESIGNATION: DESIGNATION: DESIGNATION: DESIGNATION: DESIGNATION: DWNERSHIP:	Prehistoric coaxial field system, incorporat linear boundaries and medieval settlement Scheduled Monument (No. 15230) Scrub / tree growth Private Prehistoric irregular field system and hut cand deserted settlement south east of Trees Scheduled Monument (No. 15273) Scrub / tree growth Private Prehistoric stone alignment Ikm SSE of East Scheduled Monument (No. 15193) Moderate stock erosion	ced and adjacent hu on Fox Tor and Trend: CONDITION: TREND: CONTACT: circle settlement we sibbet Farm, Altarn CONDITION: TREND: CONTACT: stmoorgate, Altarn CONDITION: TREND: CONTACT:	at circles, stone setting, eburland Farm, Altarnun Generally unsatisfactory with major localised problems Declining Phil McMahon 0117 975 0699 ith adjacent medieval regular field system un Generally unsatisfactory with major localised problems Improving Phil McMahon 0117 975 0699 un Generally unsatisfactory with major localised problems Stable Phil McMahon 0117 975 0699
DESIGNATION: PRINCIPAL VULNERABILITY: DWNERSHIP:	Prehistoric coaxial field system, incorporat linear boundaries and medieval settlement Scheduled Monument (No. 15230) Scrub / tree growth Private Prehistoric irregular field system and hut cand deserted settlement south east of Trees Scheduled Monument (No. 15273) Scrub / tree growth Private Prehistoric stone alignment Ikm SSE of Ease Scheduled Monument (No. 15193) Moderate stock erosion Private Two adjacent prehistoric coaxial field systems	ced and adjacent hu on Fox Tor and Trend: CONDITION: TREND: CONTACT: circle settlement we sibbet Farm, Altarn CONDITION: TREND: CONTACT: stmoorgate, Altarn CONDITION: TREND: CONTACT:	at circles, stone setting, eburland Farm, Altarnun Generally unsatisfactory with major localised problems Declining Phil McMahon 0117 975 0699 ith adjacent medieval regular field system un Generally unsatisfactory with major localised problems Improving Phil McMahon 0117 975 0699 un Generally unsatisfactory with major localised problems Stable Phil McMahon 0117 975 0699
DESIGNATION: PRINCIPAL VULNERABILITY: DWNERSHIP: DESIGNATION: PRINCIPAL VULNERABILITY: DWNERSHIP: DESIGNATION: PRINCIPAL VULNERABILITY: DWNERSHIP: DESIGNATION: PRINCIPAL VULNERABILITY: DWNERSHIP:	Prehistoric coaxial field system, incorporat linear boundaries and medieval settlement Scheduled Monument (No. 15230) Scrub / tree growth Private Prehistoric irregular field system and hut cand deserted settlement south east of Trees Scheduled Monument (No. 15273) Scrub / tree growth Private Prehistoric stone alignment Ikm SSE of East Scheduled Monument (No. 15193) Moderate stock erosion Private Two adjacent prehistoric coaxial field systems stone hut circles, cairns and medieval fields	ced and adjacent humon Fox Tor and Transcent Condition: TREND: CONTACT: circle settlement wisibbet Farm, Altarn CONDITION: TREND: CONTACT: stmoorgate, Altarn CONDITION: TREND: CONTACT: ems incorporating is an East Moor and	at circles, stone setting, eburland Farm, Altarnun Generally unsatisfactory with major localised problems Declining Phil McMahon 0117 975 0699 ith adjacent medieval regular field system un Generally unsatisfactory with major localised problems Improving Phil McMahon 0117 975 0699 un Generally unsatisfactory with major localised problems Stable Phil McMahon 0117 975 0699 regular field systems, d Ridge, Altarnun Generally unsatisfactory

- PRIORITY (FOR BUILDINGS)

 A Immediate risk of further rapid deterioration or loss of fabric; no solution agreed.

 B Immediate risk of further rapid deterioration or loss of fabric; solution agreed but not yet implemented.
- C Slow decay; no solution agreed.
- D Slow decay; solution agreed but not yet implemented.
- E Under repair or in fair to good repair, but no user identified; or under threat of vacancy with no obvious new user (applicable only to buildings capable of beneficial use).
- F Repair scheme in progress and (where applicable) end use or user identified; functionally redundant buildings with new use agreed but not yet implemented.

NOTE: NOTE: If the priority category has changed since the 2009 register, the previous category is given in brackets.

ABBREVIATIONS CA LB/LBs NP RPG SM/SMs UA WHS

Conservation Area Listed Building/s National Park Registered Park and Garden Scheduled Monument/s Unitary Authority World Heritage Site

SITE NAME:	Hut circle group and enclosure north east	of Carwen, Blislan	d
DESIGNATION:	Scheduled Monument (No. CO917)	CONDITION:	Extensive significant problems i.e. under plough, collapse
PRINCIPAL VULNERABILITY:	Scrub / tree growth	TREND:	Declining
OWNERSHIP:	Private	CONTACT:	Phil McMahon 0117 975 0699
SITE NAME:	Castle Pencaire hillfort, two rounds and a field system, Tregonning Hill, Breage		
DESIGNATION:	Scheduled Monument (No. CO1073)	CONDITION:	Generally unsatisfactory with major localised problems
PRINCIPAL VULNERABILITY:	Scrub / tree growth	TREND:	Declining
OWNERSHIP:	Private	CONTACT:	Phil McMahon 0117 975 0699
SITE NAME:	Group of round barrows south east of Mid	dle Taphouse, Bro	adoak
DESIGNATION:	Scheduled Monument (No. CO441)	CONDITION:	Extensive significant problems i.e. under plough, collapse
PRINCIPAL VULNERABILITY:	Arable ploughing	TREND:	Declining
OWNERSHIP:	Private	CONTACT:	Phil McMahon 0117 975 0699
SITE NAME:	Group of round barrows south of Penadlake, Broadoak		
DESIGNATION:	Scheduled Monument (No. CO444)	CONDITION:	Generally satisfactory but with significant localised problems
PRINCIPAL VULNERABILITY:	Arable clipping	TREND:	Declining
OWNERSHIP:	Private	CONTACT:	Phil McMahon 0117 975 0699
SITE NAME:	Round barrow 310yds (280m) south of Kilmansag, Broadoak		
DESIGNATION:	Scheduled Monument (No. CO442)	CONDITION:	Generally satisfactory but with significant localised problems
PRINCIPAL VULNERABILITY:	Scrub / tree growth	TREND:	Declining
OWNERSHIP:	Private	CONTACT:	Phil McMahon 0117 975 0699
SITE NAME:	Round barrow south of Middle Taphouse, Broadoak		
DESIGNATION:	Scheduled Monument (No. CO443)	CONDITION:	Generally satisfactory but with significant localised problems
PRINCIPAL VULNERABILITY:	Extensive stock erosion	TREND:	Declining
OWNERSHIP:	Private	CONTACT:	Phil McMahon 0117 975 0699
SITE NAME:	Round barrows west of West Taphouse, Bro	oadoak	
DESIGNATION:	Scheduled Monument (No. CO422)	CONDITION:	Generally satisfactory but with significant localised problems
PRINCIPAL VULNERABILITY:	Arable clipping	TREND:	Declining
OWNERSHIP:	Private	CONTACT:	Phil McMahon 0117 975 0699
SITE NAME:	Two round barrows NW of Middle Taphous	se, Broadoak	
DESIGNATION:	Scheduled Monument (No. CO421)	CONDITION:	Extensive significant problems i.e. under plough, collapse
PRINCIPAL VULNERABILITY:	Arable ploughing	TREND:	Declining
THINCIPAL VOLINEIVABILITY.	7 tt doile prod811118		2 00

- A Immediate risk of further rapid deterioration or loss of fabric; no solution agreed.

 B Immediate risk of further rapid deterioration or loss of fabric; solution agreed but not yet implemented.
- C Slow decay; no solution agreed.
- D Slow decay; solution agreed but not yet implemented.
- E Under repair or in fair to good repair, but no user identified; or under threat of vacancy with no obvious new user (applicable only to buildings capable of beneficial use).
- F Repair scheme in progress and (where applicable) end use or user identified; functionally redundant buildings with new use agreed but not yet implemented.

CA LB/LBs NP RPG SM/SMs UA WHS

SITE NAME:	Okeltor 19th century arsenic, copper and ti	n mine, Calstock	
DESIGNATION:	Scheduled Monument (No. 15549)	CONDITION:	Generally satisfactory but with significant localised problems
PRINCIPAL VULNERABILITY:	Permitted development	TREND:	Unknown
OWNERSHIP:	Private	CONTACT:	Phil McMahon 0117 975 0699
SITE NAME:	Tamar Canal, Gunnislake, Calstock		
DESIGNATION:	Scheduled Monument (No. CO984)	CONDITION:	Generally satisfactory but with significant localised problems
PRINCIPAL VULNERABILITY:	Scrub / tree growth	TREND:	Improving
OWNERSHIP:	Private	CONTACT:	Phil McMahon 0117 975 0699
SITE NAME:	Carvannel cliff castle, Camborne		
DESIGNATION:	Scheduled Monument (No. CO519)	CONDITION:	Generally unsatisfactory with major localised problems
PRINCIPAL VULNERABILITY:	Coastal erosion	TREND:	Declining
OWNERSHIP:	Private	CONTACT:	Phil McMahon 0117 975 0699
SITE NAME:	Group of round barrows north of Grey Mare Lodge, Cardinham		
DESIGNATION:	Scheduled Monument (No. CO445)	CONDITION:	Generally satisfactory but with significant localised problems
PRINCIPAL VULNERABILITY:	Arable clipping	TREND:	Declining
OWNERSHIP:	Private	CONTACT:	Phil McMahon 0117 975 0699
SITE NAME:	St Bellarmin's Chapel, Cardinham		
DESIGNATION:	Scheduled Monument (No. CO453)	CONDITION:	Generally satisfactory but with significant localised problems
PRINCIPAL VULNERABILITY:	Plant growth	TREND:	Declining
OWNERSHIP:	Private	CONTACT:	Phil McMahon 0117 975 0699
SITE NAME:	Trezance Holy Well and chapel enclosure, Ca	ardinham	
DESIGNATION:	Scheduled Monument (No. 31826)	CONDITION:	Generally satisfactory but with significant localised problems
PRINCIPAL VULNERABILITY:	Scrub / tree growth	TREND:	Declining
OWNERSHIP:	Private	CONTACT:	Phil McMahon 0117 975 0699
SITE NAME:	Carn Brea Castle, Carn Brea		
DECICNIATION	Scheduled Monument (No. CO79)	CONDITION	Generally unsatisfactory
DESIGNATION:		CONDITION:	with major localised problems
PRINCIPAL VULNERABILITY:	Scrub / tree growth	TREND:	Stable Phil McMahon 0117 975 0699
OWNERSHIP:	Local Authority	CONTACT:	Phil McMahon 0117 975 0699
SITE NAME:	Great Wheal Busy engine house and mine b	uildings, Chacewa	iter
DESIGNATION:	Scheduled Monument (No. CO938)	CONDITION:	Generally unsatisfactory with major localised problems
PRINCIPAL VULNERABILITY:	Deterioration – in need of management	TREND:	Declining
OWNERSHIP:	Private	CONTACT:	Phil McMahon 0117 975 0699

- A Immediate risk of further rapid deterioration or loss of fabric; no solution agreed.

 B Immediate risk of further rapid deterioration or loss of fabric; solution agreed but not yet implemented.
- C Slow decay; no solution agreed.
- D Slow decay; solution agreed but not yet implemented.
- E Under repair or in fair to good repair, but no user identified; or under threat of vacancy with no obvious new user (applicable only to buildings capable of beneficial use).
- F Repair scheme in progress and (where applicable) end use or user identified; functionally redundant buildings with new use agreed but not yet implemented.

Conservation Area Listed Building/s National Park Registered Park and Garden Scheduled Monument/s Unitary Authority World Heritage Site CA LB/LBs NP RPG SM/SMs UA WHS

SITE NAME:	Melangoose camp, Colan		
DESIGNATION:	Scheduled Monument (No. CO431)	CONDITION:	Generally unsatisfactory with major localised problems
PRINCIPAL VULNERABILITY:	Scrub / tree growth	TREND:	Declining
OWNERSHIP:	Private	CONTACT:	Phil McMahon 0117 975 0699
SITE NAME:	Round 300yds (270m) WSW of High Cross,	Constantine	
DESIGNATION:	Scheduled Monument (No. CO788)	CONDITION:	Extensive significant problems i.e. under plough, collapse
PRINCIPAL VULNERABILITY:	Arable ploughing	TREND:	Declining
DWNERSHIP:	Private	CONTACT:	Phil McMahon 0117 975 0699
SITE NAME:	Killibury Castle later Prehistoric hillfort, Eglo	oshayle	
DESIGNATION:	Scheduled Monument (No. 15011)	CONDITION:	Extensive significant problems i.e. under plough, collapse
PRINCIPAL VULNERABILITY:	Deterioration – in need of management	TREND:	Declining
OWNERSHIP:	Private	CONTACT:	Phil McMahon 0117 975 0699
SITE NAME:	Tregeare camp, Egloskerry		
DESIGNATION:	Scheduled Monument (No. CO87)	CONDITION:	Generally unsatisfactory with major localised problems
PRINCIPAL VULNERABILITY:	Scrub / tree growth	TREND:	Declining
OWNERSHIP:	Private	CONTACT:	Phil McMahon 0117 975 0699
SITE NAME:	Jewish and Congregationalist cemeteries at F	Ponsharden, Falm	outh
DESIGNATION:	Scheduled Monument (No. 15581)	CONDITION:	Generally unsatisfactory with major localised problems
PRINCIPAL VULNERABILITY:	Deterioration – in need of management	TREND:	Declining
OWNERSHIP:	Private	CONTACT:	Phil McMahon 0117 975 0699
SITE NAME:	Cliff castle west of Gunwalloe Church, Gunv	valloe	
DESIGNATION:	Scheduled Monument (No. CO781)	CONDITION:	Generally satisfactory but with significant localised problems
PRINCIPAL VULNERABILITY:	Coastal erosion	TREND:	Declining
DWNERSHIP:	Private	CONTACT:	Phil McMahon 0117 975 0699
SITE NAME:	Rectangular camp south west of Trevarnon F	Round, Gwinear-0	Gwithian
DESIGNATION:	Scheduled Monument (No. CO417)	CONDITION:	Generally unsatisfactory with major localised problems
PRINCIPAL VULNERABILITY:	Arable ploughing	TREND:	Declining
OWNERSHIP:	Private	CONTACT:	Phil McMahon 0117 975 0699
SITE NAME:	Round near Lower Nanterrow, Gwinear-Gw	ithian	
DESIGNATION:	Scheduled Monument (No. CO985)	CONDITION:	Extensive significant problems i.e. under plough, collapse
PRINCIPAL VULNERABILITY:	Arable ploughing	TREND:	Declining
OWNERSHIP:	Private	CONTACT:	Phil McMahon 0117 975 0699

- A Immediate risk of further rapid deterioration or loss of fabric; no solution agreed.

 B Immediate risk of further rapid deterioration or loss of fabric; solution agreed but not yet implemented.
- C Slow decay; no solution agreed.
- D Slow decay; solution agreed but not yet implemented.
- E Under repair or in fair to good repair, but no user identified; or under threat of vacancy with no obvious new user (applicable only to buildings capable of beneficial use).

SITE NAME:	Trevarnon Round, Gwithian, Gwinear-Gwith	hian	
DESIGNATION:	Scheduled Monument (No. CO131)	CONDITION:	Extensive significant problems
	Aughternation		i.e. under plough, collapse
PRINCIPAL VULNERABILITY:	Arable ploughing Private	TREND:	Declining Phil McMahon 0117 975 0699
DWNERSHIP:	rrivate	CONTACT:	FIII PICPIANON UTT7 773 0677
ITE NAME:	Castle Kayle (earthwork), Phillack, Hayle		
DESIGNATION:	Scheduled Monument (No. CO117)	CONDITION:	Extensive significant problems i.e. under plough, collapse
PRINCIPAL VULNERABILITY:	Permitted development	TREND:	Declining
DWNERSHIP:	Private	CONTACT:	Phil McMahon 0117 975 0699
ITE NAME:	'Headon Barrow' near Headon Cross, Jacol	bstow	
DESIGNATION:	Scheduled Monument (No. CO944)	CONDITION:	Generally unsatisfactory with major localised problems
PRINCIPAL VULNERABILITY:	Scrub / tree growth	TREND:	Declining
OWNERSHIP:	Private	CONTACT:	Phil McMahon 0117 975 0699
SITE NAME:	Round 200m north west of Penventinnie, Kenwyn		
DESIGNATION:	Scheduled Monument (No. 29614)	CONDITION:	Generally unsatisfactory
	Extensive animal burrowing	TOTAL ID	with major localised problems Declining
PRINCIPAL VULNERABILITY: DWNERSHIP:	Private	TREND: CONTACT:	Phil McMahon 0117 975 0699
SITE NAME:	Camp north east of Northcott Park Quarry, Kilkhampton		
DESIGNATION:	Scheduled Monument (No. CO571)	CONDITION:	Generally unsatisfactory with major localised problems
PRINCIPAL VULNERABILITY:	Plant growth	TREND:	Declining
DWNERSHIP:	Local Authority	CONTACT:	Phil McMahon 0117 975 0699
ITE NAME:	Group of four round barrows east of Bottaborough, Kilkhampton		
DESIGNATION:	Scheduled Monument (No. CO469)	CONDITION:	Generally satisfactory but with significant localised problems
PRINCIPAL VULNERABILITY:	Arable ploughing	TREND:	Stable
DWNERSHIP:	Private	CONTACT:	Phil McMahon 0117 975 0699
SITE NAME:	Five bowl barrows 480m and 510m north of	of Hendra Farm, L	adock
DESIGNATION:	Scheduled Monument (No. 32906)	CONDITION:	Generally satisfactory but with significant localised problems
PRINCIPAL VULNERABILITY:	Scrub / tree growth	TREND:	Stable
DWNERSHIP:	Private	CONTACT:	Phil McMahon 0117 975 0699
SITE NAME:	Round and annexe 720m WSW of Tregear,	Ladock	
DESIGNATION:	Scheduled Monument (No. 32950)	CONDITION:	Generally unsatisfactory with major localised problems
PRINCIPAL VULNERABILITY:	Arable ploughing	TREND:	Declining
OWNERSHIP:	Private	CONTACT:	Phil McMahon 0117 975 0699

- A Immediate risk of further rapid deterioration or loss of fabric; no solution agreed.

 Immediate risk of further rapid deterioration or loss of fabric; solution agreed but not yet implemented.
- C Slow decay; no solution agreed.
- D Slow decay; solution agreed but not yet implemented.
- E Under repair or in fair to good repair, but no user identified; or under threat of vacancy with no obvious new user (applicable only to buildings capable of beneficial use).

CA LB/LBs NP RPG SM/SMs UA WHS

DESIGNATION:	Neolithic settlement and hut circle on Helr	man Tor, Lanlivery	
SESSIW MICH.	Scheduled Monument (No. CO991)	CONDITION:	Generally unsatisfactory with major localised problems
PRINCIPAL VULNERABILITY:	Scrub / tree growth	TREND:	Stable
OWNERSHIP:	Private	CONTACT:	Phil McMahon 0117 975 0699
SITE NAME:	Giants Hedge, Lerryn to Lanreath, Lanreath	1	
DESIGNATION:	Scheduled Monument (No. CO104)	CONDITION:	Generally satisfactory but with significant localised problems
PRINCIPAL VULNERABILITY:	Other	TREND:	Declining
DWNERSHIP:	Private	CONTACT:	Phil McMahon 0117 975 0699
SITE NAME:	Mabel Barrow, Lansallos		
DESIGNATION:	Scheduled Monument (No. CO106)	CONDITION:	Extensive significant problems i.e. under plough, collapse
PRINCIPAL VULNERABILITY:	Arable ploughing	TREND:	Declining
OWNERSHIP:	Private	CONTACT:	Phil McMahon 0117 975 0699
SITE NAME:	St Saviour's Chapel, Polruan, Lanteglos		
DESIGNATION:	Scheduled Monument (No. 31862)	CONDITION:	Generally satisfactory but with significant localised problems
PRINCIPAL VULNERABILITY:	Other	TREND:	Declining
OWNERSHIP:	Private	CONTACT:	Phil McMahon 0117 975 0699
SITE NAME:	Earlier Prehistoric hillfort, two cairns, media hut circles and transhumance huts on Stow		
DESIGNATION:	Scheduled Monument (No. 15071)	CONDITION:	Generally satisfactory but with significant localised problems
PRINCIPAL VULNERABILITY:	Plant growth	TREND:	Declining
OWNERSHIP:	Private	CONTACT:	Phil McMahon 0117 975 0699
SITE NAME:	Early medieval transhumance hut 740m wes	st of Blackcoombe	e Farm, Linkinhorne
DESIGNATION:	Scheduled Monument (No. 15162)	CONDITION:	Generally unsatisfactory with major localised problems
	Plant growth	TREND:	Declining
PRINCIPAL VULNERABILITY:		111421421	
	Private	CONTACT:	Phil McMahon 0117 975 0699
OWNERSHIP:	Private Medieval and post-medieval tin and copper and lower northern slopes of Caradon Hill	CONTACT:	
OWNERSHIP: SITE NAME:	Medieval and post-medieval tin and copper	CONTACT:	eval field system on the middle Generally satisfactory
OWNERSHIP: SITE NAME: DESIGNATION:	Medieval and post-medieval tin and copper and lower northern slopes of Caradon Hill	CONTACT: mines with medie Linkinhorne	eval field system on the middle Generally satisfactory
OWNERSHIP: SITE NAME: DESIGNATION: PRINCIPAL VULNERABILITY:	Medieval and post-medieval tin and copper and lower northern slopes of Caradon Hill Scheduled Monument (No. 15585)	mines with medie, Linkinhorne	eval field system on the middle Generally satisfactory but with significant localised problems
OWNERSHIP: SITE NAME: DESIGNATION: PRINCIPAL VULNERABILITY: OWNERSHIP:	Medieval and post-medieval tin and copper and lower northern slopes of Caradon Hill Scheduled Monument (No. 15585)	mines with medie, Linkinhorne CONDITION: TREND: CONTACT:	eval field system on the middle Generally satisfactory but with significant localised problems Declining Phil McMahon 0117 975 0699 te field systems,
OWNERSHIP: SITE NAME: DESIGNATION: PRINCIPAL VULNERABILITY: OWNERSHIP: SITE NAME:	Medieval and post-medieval tin and copper and lower northern slopes of Caradon Hill Scheduled Monument (No. 15585) Plant growth Private Neolithic long cairn, Prehistoric regular and	mines with medie, Linkinhorne CONDITION: TREND: CONTACT:	eval field system on the middle Generally satisfactory but with significant localised problems Declining Phil McMahon 0117 975 0699 te field systems,
PRINCIPAL VULNERABILITY: OWNERSHIP: SITE NAME: DESIGNATION: PRINCIPAL VULNERABILITY: OWNERSHIP: DESIGNATION: PRINCIPAL VULNERABILITY:	Medieval and post-medieval tin and copper and lower northern slopes of Caradon Hill Scheduled Monument (No. 15585) Plant growth Private Neolithic long cairn, Prehistoric regular and linear boundaries and medieval enclosure 6	mines with medie, Linkinhorne CONDITION: TREND: CONTACT: d irregular aggrega: 25m west of Black	Generally satisfactory but with significant localised problems Declining Phil McMahon 0117 975 0699 te field systems, scoombe Farm, Linkinhorne Generally unsatisfactory

- A Immediate risk of further rapid deterioration or loss of fabric; no solution agreed.

 B Immediate risk of further rapid deterioration or loss of fabric; solution agreed but not yet implemented.
- C Slow decay; no solution agreed.
- D Slow decay; solution agreed but not yet implemented.
- E Under repair or in fair to good repair, but no user identified; or under threat of vacancy with no obvious new user (applicable only to buildings capable of beneficial use).
- F Repair scheme in progress and (where applicable) end use or user identified; functionally redundant buildings with new use agreed but not yet implemented.

Conservation Area Listed Building/s National Park Registered Park and Garden Scheduled Monument/s Unitary Authority World Heritage Site CA LB/LBs NP RPG SM/SMs UA WHS

SITE NAME:	Prehistoric enclosure with adjacent stone hut circle 780m NNE of Minions, Linkinhorne			
DESIGNATION:	Scheduled Monument (No. 15082)	CONDITION:	Generally satisfactory but with significant localised problems	
PRINCIPAL VULNERABILITY:	Plant growth	TREND:	Improving	
OWNERSHIP:	Private	CONTACT:	Phil McMahon 0117 975 0699	
SITE NAME:	Prehistoric enclosure with three adjacent	hut circles 700m N	INE of Minions, Linkinhorne	
DESIGNATION:	Scheduled Monument (No. 15081)	CONDITION:	Generally satisfactory but with significant localised problems	
PRINCIPAL VULNERABILITY:	Plant growth	TREND:	Improving	
DWNERSHIP:	Private	CONTACT:	Phil McMahon 0117 975 0699	
SITE NAME:	Prehistoric funerary cist 1.275km north w	est of Wardbrook	Farm, Linkinhorne	
DESIGNATION:	Scheduled Monument (No. 15175)	CONDITION:	Generally unsatisfactory with major localised problems	
PRINCIPAL VULNERABILITY:	Flooding	TREND:	Declining	
OWNERSHIP:	Private	CONTACT:	Phil McMahon 0117 975 0699	
SITE NAME:	Prehistoric linear boundaries, cairn and en	closure 1.225km n	orth west of Wardbrook Farm, Linkinhori	
DESIGNATION:	Scheduled Monument (No. 15135)	CONDITION:	Generally satisfactory but with significant localised problems	
PRINCIPAL VULNERABILITY:	Moderate stock erosion	TREND:	Declining	
	D ' (Phil McMahon 0117 975 0699	
	Private Prehistoric linear boundary and field syste north west of Wardbrook Farm, Linkinhor			
SITE NAME:	Prehistoric linear boundary and field syste	m, medieval enclos	ure and tin miners' caches 1.06km Generally satisfactory	
dite name: Designation:	Prehistoric linear boundary and field syste north west of Wardbrook Farm, Linkinhor Scheduled Monument (No. 15134)	m, medieval enclos ne CONDITION:	ure and tin miners' caches 1.06km Generally satisfactory but with significant localised problems	
DESIGNATION: PRINCIPAL VULNERABILITY:	Prehistoric linear boundary and field syste north west of Wardbrook Farm, Linkinhor Scheduled Monument (No. 15134) Scrub / tree growth	m, medieval enclos ne CONDITION: TREND:	ure and tin miners' caches 1.06km Generally satisfactory but with significant localised problems Declining	
OWNERSHIP: SITE NAME: DESIGNATION: PRINCIPAL VULNERABILITY: OWNERSHIP:	Prehistoric linear boundary and field syste north west of Wardbrook Farm, Linkinhor Scheduled Monument (No. 15134)	m, medieval enclos ne CONDITION:	ure and tin miners' caches 1.06km Generally satisfactory but with significant localised problems	
SITE NAME: DESIGNATION: PRINCIPAL VULNERABILITY:	Prehistoric linear boundary and field syste north west of Wardbrook Farm, Linkinhor Scheduled Monument (No. 15134) Scrub / tree growth	m, medieval enclos ne CONDITION: TREND: CONTACT:	Generally satisfactory but with significant localised problems Declining Phil McMahon 0117 975 0699	
DESIGNATION: PRINCIPAL VULNERABILITY: DWNERSHIP:	Prehistoric linear boundary and field syste north west of Wardbrook Farm, Linkinhor Scheduled Monument (No. 15134) Scrub / tree growth Private Prehistoric round cairn on Caradon Hill, 3 Scheduled Monument (No. 15582)	m, medieval enclos ne CONDITION: TREND: CONTACT:	Generally satisfactory but with significant localised problems Declining Phil McMahon 0117 975 0699	
DESIGNATION: PRINCIPAL VULNERABILITY: DWNIERSHIP: ITE NAME: DESIGNATION:	Prehistoric linear boundary and field syste north west of Wardbrook Farm, Linkinhor Scheduled Monument (No. 15134) Scrub / tree growth Private Prehistoric round cairn on Caradon Hill, 3	m, medieval enclos rne CONDITION: TREND: CONTACT:	ure and tin miners' caches 1.06km Generally satisfactory but with significant localised problems Declining Phil McMahon 0117 975 0699 mer House, Linkinhorne Generally satisfactory but with significant localised problems Declining	
DESIGNATION: PRINCIPAL VULNERABILITY: DWNERSHIP: SITE NAME: DESIGNATION: PRINCIPAL VULNERABILITY:	Prehistoric linear boundary and field syste north west of Wardbrook Farm, Linkinhor Scheduled Monument (No. 15134) Scrub / tree growth Private Prehistoric round cairn on Caradon Hill, 3 Scheduled Monument (No. 15582)	m, medieval enclosine CONDITION: TREND: CONTACT: 10m west of Heatl	ure and tin miners' caches 1.06km Generally satisfactory but with significant localised problems Declining Phil McMahon 0117 975 0699 mer House, Linkinhorne Generally satisfactory but with significant localised problems	
DESIGNATION: PRINCIPAL VULNERABILITY: OWNERSHIP:	Prehistoric linear boundary and field syste north west of Wardbrook Farm, Linkinhor Scheduled Monument (No. 15134) Scrub / tree growth Private Prehistoric round cairn on Caradon Hill, 3 Scheduled Monument (No. 15582) Plant growth	m, medieval enclosine CONDITION: TREND: CONTACT: CONDITION: TREND: CONTACT: TREND: TREND	Generally satisfactory but with significant localised problems Declining Phil McMahon 0117 975 0699 mer House, Linkinhorne Generally satisfactory but with significant localised problems Declining Phil McMahon 0117 975 0699 medieval tin miners' cache	
DESIGNATION: PRINCIPAL VULNERABILITY: DWNERSHIP: SITE NAME: DESIGNATION: PRINCIPAL VULNERABILITY: DWNERSHIP:	Prehistoric linear boundary and field syste north west of Wardbrook Farm, Linkinhor Scheduled Monument (No. 15134) Scrub / tree growth Private Prehistoric round cairn on Caradon Hill, 3 Scheduled Monument (No. 15582) Plant growth Private Prehistoric unenclosed hut circle settleme and medieval shelter 1.285km north west Scheduled Monument (No. 15130)	m, medieval enclosine CONDITION: TREND: CONTACT: CONDITION: TREND: CONTACT: TREND: TREND	Generally satisfactory but with significant localised problems Declining Phil McMahon 0117 975 0699 mer House, Linkinhorne Generally satisfactory but with significant localised problems Declining Phil McMahon 0117 975 0699 medieval tin miners' cache	
ITE NAME: DESIGNATION: RINCIPAL VULNERABILITY: DWNERSHIP: ITE NAME: DESIGNATION: ITE NAME: DWNERSHIP: ITE NAME: DESIGNATION:	Prehistoric linear boundary and field syste north west of Wardbrook Farm, Linkinhor Scheduled Monument (No. 15134) Scrub / tree growth Private Prehistoric round cairn on Caradon Hill, 3 Scheduled Monument (No. 15582) Plant growth Private Prehistoric unenclosed hut circle settleme and medieval shelter 1.285km north west Scheduled Monument (No. 15130) Plant growth	m, medieval enclosine CONDITION: TREND: CONTACT: CONDITION: TREND: CONTACT: TREND: CONTACT: and incorporating a of Wardbrook Fari	Generally satisfactory but with significant localised problems Declining Phil McMahon 0117 975 0699 Ther House, Linkinhorne Generally satisfactory but with significant localised problems Declining Phil McMahon 0117 975 0699 The medieval tin miners' cache m, Linkinhorne Generally satisfactory but with minor localised problems Stable	
DESIGNATION: PRINCIPAL VULNERABILITY: DWNERSHIP: DESIGNATION: PRINCIPAL VULNERABILITY: DWNERSHIP: DESIGNATION: PRINCIPAL VULNERABILITY: DESIGNATION:	Prehistoric linear boundary and field syste north west of Wardbrook Farm, Linkinhor Scheduled Monument (No. 15134) Scrub / tree growth Private Prehistoric round cairn on Caradon Hill, 3 Scheduled Monument (No. 15582) Plant growth Private Prehistoric unenclosed hut circle settleme and medieval shelter 1.285km north west Scheduled Monument (No. 15130)	m, medieval enclosine CONDITION: TREND: CONTACT: CONDITION: TREND: CONTACT: nt incorporating a of Wardbrook Fari	Generally satisfactory but with significant localised problems Declining Phil McMahon 0117 975 0699 Ther House, Linkinhorne Generally satisfactory but with significant localised problems Declining Phil McMahon 0117 975 0699 The medieval tin miners' cache m, Linkinhorne Generally satisfactory but with minor localised problems	
DESIGNATION: PRINCIPAL VULNERABILITY: OWNERSHIP: DESIGNATION: PRINCIPAL VULNERABILITY: OWNERSHIP:	Prehistoric linear boundary and field syste north west of Wardbrook Farm, Linkinhor Scheduled Monument (No. 15134) Scrub / tree growth Private Prehistoric round cairn on Caradon Hill, 3 Scheduled Monument (No. 15582) Plant growth Private Prehistoric unenclosed hut circle settleme and medieval shelter 1.285km north west Scheduled Monument (No. 15130) Plant growth	m, medieval enclosine CONDITION: TREND: CONTACT: CONDITION: TREND: CONTACT: Int incorporating a of Wardbrook Fari	Generally satisfactory but with significant localised problems Declining Phil McMahon 0117 975 0699 Ther House, Linkinhorne Generally satisfactory but with significant localised problems Declining Phil McMahon 0117 975 0699 The McMahon 0117 975 0699 The McMahon 0117 975 0699	
DESIGNATION: PRINCIPAL VULNERABILITY: DWNERSHIP: DESIGNATION: PRINCIPAL VULNERABILITY: DWNERSHIP: DESIGNATION: PRINCIPAL VULNERABILITY: DWNERSHIP: DESIGNATION: PRINCIPAL VULNERABILITY: DWNERSHIP: DWNERSHIP:	Prehistoric linear boundary and field syste north west of Wardbrook Farm, Linkinhor Scheduled Monument (No. 15134) Scrub / tree growth Private Prehistoric round cairn on Caradon Hill, 3 Scheduled Monument (No. 15582) Plant growth Private Prehistoric unenclosed hut circle settleme and medieval shelter 1.285km north west Scheduled Monument (No. 15130) Plant growth Private	m, medieval enclosine CONDITION: TREND: CONTACT: CONDITION: TREND: CONTACT: Int incorporating a of Wardbrook Fari	Generally satisfactory but with significant localised problems Declining Phil McMahon 0117 975 0699 Ther House, Linkinhorne Generally satisfactory but with significant localised problems Declining Phil McMahon 0117 975 0699 The McMahon 0117 975 0699 The McMahon 0117 975 0699	
DESIGNATION: PRINCIPAL VULNERABILITY: OWNERSHIP: DESIGNATION: PRINCIPAL VULNERABILITY: OWNERSHIP: DESIGNATION: PRINCIPAL VULNERABILITY: OWNERSHIP: DESIGNATION:	Prehistoric linear boundary and field syste north west of Wardbrook Farm, Linkinhor Scheduled Monument (No. 15134) Scrub / tree growth Private Prehistoric round cairn on Caradon Hill, 3 Scheduled Monument (No. 15582) Plant growth Private Prehistoric unenclosed hut circle settleme and medieval shelter 1.285km north west Scheduled Monument (No. 15130) Plant growth Private Round cairn 580m north west of Wardbrook and the settleme and medieval shelter 1.285km north west Scheduled Monument (No. 15130)	m, medieval enclosine CONDITION: TREND: CONTACT: CONDITION: TREND: CONTACT: Int incorporating a of Wardbrook Farm CONDITION: TREND: CONTACT:	Generally satisfactory but with significant localised problems Declining Phil McMahon 0117 975 0699 Ther House, Linkinhorne Generally satisfactory but with significant localised problems Declining Phil McMahon 0117 975 0699 The Generally satisfactory but with miners' cache m, Linkinhorne Generally satisfactory but with minor localised problems Stable Phil McMahon 0117 975 0699 The Generally satisfactory	

- A Immediate risk of further rapid deterioration or loss of fabric; no solution agreed.

 B Immediate risk of further rapid deterioration or loss of fabric; solution agreed but not yet implemented.
- C Slow decay; no solution agreed.
- D Slow decay; solution agreed but not yet implemented.
- E Under repair or in fair to good repair, but no user identified; or under threat of vacancy with no obvious new user (applicable only to buildings capable of beneficial use).
- F Repair scheme in progress and (where applicable) end use or user identified; functionally redundant buildings with new use agreed but not yet implemented.

Conservation Area Listed Building/s National Park Registered Park and Garden Scheduled Monument/s Unitary Authority World Heritage Site CA LB/LBs NP RPG SM/SMs UA WHS

Plant growth TREND: Stable Private CONTACT: Phil McMahon 0117 975 0699 Stephanic Stone hut circle 812m north west of Wardbrook Farm, Linkinhorne Designation: Scheduled Monument (No. 15092) CONDITION: Generally satisfactory but with significant localised problem but with significant localised problems on the private Contact: Phil McMahon 0117 975 0699 Two adjacent transhumance huts on Caradon Hill, 450m north of East Caradon Farm, Linkinhorn Designation: Scheduled Monument (No. 15163) CONDITION: Generally unsatisfactory with major localised problems Private Contact: Phil McMahon 0117 975 0699 Trend transhumance huts on Caradon Hill, 450m north of East Caradon Farm, Linkinhorn of Generally unsatisfactory with major localised problems Private Contact: Phil McMahon 0117 975 0699 Trend transhumance huts of Lower Chellew Farm, Ludgvan Round 450yds (405m) north west of Lower Chellew Farm, Ludgvan Besignation: Scheduled Monument (No. CO777) Condition: Extensive significant problems i.e. under plough, collapse Private Contact: Phil McMahon 0117 975 0699 Trend Chellew Farm, Ludgvan Arable ploughing Trend Contact: Phil McMahon 0117 975 0699 Trend Chellew Farm, Ludgvan Ancient village and fields at Boswarva Carn, Madron Scheduled Monument (No. CO411) Condition: Generally unsatisfactory with major localised problems Designation: Scheduled Monument (No. CO411) Condition: Generally unsatisfactory with major localised problems Designation: Scheduled Monument (No. CO411) Condition: Generally unsatisfactory With major localised problems Designation: Scheduled Monument (No. CO411) Condition: Generally satisfactory With major localised problems Designation: Scheduled Monument (No. CO448) Condition: Generally satisfactory	Round cairn 775m north west of Wardbro	ok Farm, Linkinho	rne
Plant growth Private Contract: Phil Michann of 17,975,0699 Round cairn with central cist on Bearah Common, 1,106km north of Wardbrook Farm, Linkinhorn assessation. Scheduled Monument (No. 15157) Contract: Phil Michann of 17,975,0699 Record Advanced Private Scheduled Monument (No. 15157) Contract: Phil Michann of 17,975,0699 Record Advanced Private Stone hut circle 812m north west of Wardbrook Farm, Linkinhorne Scheduled Monument (No. 15092) Record Advanced Private Scheduled Monument (No. 15092) Record Advanced Private Two adjacent transhumance huts on Caradon Hill, 450m north of East Caradon Farm, Linkinhorne Scheduled Monument (No. 15163) Record Advanced Private Two adjacent transhumance huts on Caradon Hill, 450m north of East Caradon Farm, Linkinhorne Scheduled Monument (No. 15163) Record Advanced Private Record	Scheduled Monument (No. 15087)	CONDITION:	· · · · · · · · · · · · · · · · · · ·
Round calm with central cist on Bearah Common, I.106km north of Wardbrook Farm, Linkinhors Scheduled Monument (No. 15157) CERCITION SCHEDULE Philips Statisfactory but with significant localised proble shows the private common. Plant growth IRMA Stable COMMON Philips Stable Private COMMON Philips Stable COMMON Philips Philips Philips Philips Philips Philips Stable COMMON Philips	Plant growth	TREND:	
Scheduled Monument (No. 15157) CONDITION Generally satisfactory but with significant localised problem Private Scone hut circle 812m north west of Wardbrook Farm, Linkinhorne Scheduled Monument (No. 15092) CONDITION Scheduled Monument (No. 15092) CONDITION Private Scheduled Monument (No. 15092) CONDITION But significant localised problem but with significant localised problem but with significant localised problem Private CONTACT: Phil McMahon 0117 975 0699 TWO adjacent transhumance huts on Caradon Hill, 450m north of East Caradon Farm, Linkinhorn Buschausen Scheduled Monument (No. 15163) CONDITION Generally unsatisfactory but with significant localised problems Scheduled Monument (No. 15163) CONDITION Generally unsatisfactory with major localised problems Bright August Contract: Phil McMahon 0117 975 0699 THE NAME ROUND 450yds (405m) north west of Lower Chellew Farm, Ludgvan CONTACT: Phil McMahon 0117 975 0699 THE NAME ROUND 450yds (405m) north west of Lower Chellew Farm, Ludgvan CONTACT: Phil McMahon 0117 975 0699 THE NAME Arable ploughing TIPELD CONTACT: Phil McMahon 0117 975 0699 THE NAME Ancient village and fields at Boswarva Carn, Madron Scheduled Monument (No. CO411) CONDITION CONDITION CONDITION CONDITION Generally unsatisfactory with major localised problems i.e. under plough, collapse Declining Private CONTACT: Phil McMahon 0117 975 0699 THE NAME Ancient village and fields at Boswarva Carn, Madron Scheduled Monument (No. CO411) CONDITION CONDITION With major localised problems CONTACT: Phil McMahon 0117 975 0699 THE NAME Barrow 800yds (730m) WNW of Boswens Farm. Madron Scheduled Monument (No. CO48) CONDITION CONDITION Generally unsatisfactory but with significant localised problems CONTACT: Phil McMahon 0117 975 0699 THE NAME CONDITION CONDITI		CONTACT:	Phil McMahon 0117 975 0699
Dut with significant localised problems to Stable Private Private Control Phil McMahon 0117 975 0699 MILLIAMSE. Stone hut circle 812m north west of Wardbrook Farm, Linkinhorne Description. Scheduled Monument (No. 15092) Condon Generally satisfactory but with significant localised problems Control. Phil McMahon 0117 975 0699 MILLIAMSE. Two adjacent transhumance huts on Caradon Hill, 450m north of East Caradon Farm, Linkinhorne Control. Two adjacent transhumance huts on Caradon Hill, 450m north of East Caradon Farm, Linkinhorne Caradon Hill, 450m north of East Caradon Farm, Madron Caradon Hill, 450m north of East Caradon Farm, Madron Caradon Hill, 450m north of East Caradon Farm, Madron Caradon Hill, 450m north of East Caradon Farm, Madron Caradon Hill, 450m north Farm, Linkinhorne Caradon Hill, 450m north of East Caradon Farm, Madron Caradon Hill, 45	Round cairn with central cist on Bearah C	ommon, I.106km	north of Wardbrook Farm, Linkinhorne
Plant growth Private Stone hut circle 812m north west of Wardbrook Farm, Linkinhorne Scheduled Monument (No. 15092) Scheduled Monument (No. 15163) Schedul	Scheduled Monument (No. 15157)	CONDITION:	Generally satisfactory but with significant localised problems
Stone hut circle 812m north west of Wardbrook Farm, Linkinhorne Schoduled Monument (No. 15092) CONDITION Scheduled Monument (No. 15092) SCHODURGE STENAME Private Two adjacent transhumance huts on Caradon Hill, 450m north of East Caradon Farm, Linkinhorne Scheduled Monument (No. 15163) CONDITION SCHEDURGE Private Private Round 450yds (405m) north west of Lower Chellew Farm, Ludgvan Scheduled Monument (No. CO777) Scheduled Monument (No. CO777) Scheduled Monument (No. CO777) CONDITION Scheduled Monument (No. CO778) CONDIT	Plant growth	TREND:	-
Scheduled Monument (No. 15092) Scheduled Monument (No. 15092) Scheduled Monument (No. 15092) Scheduled Monument (No. 15092) Scheduled Monument (No. 15163) Scheduled Monument (No. 15163)	Private	CONTACT:	Phil McMahon 0117 975 0699
Dut with significant localised problems private Plant growth Private Two adjacent transhumance huts on Caradon Hill, 450m north of East Caradon Farm, Linkinhorn Contact: Phil McMahon 0117 975 0699 The NAME: Two adjacent transhumance huts on Caradon Hill, 450m north of East Caradon Farm, Linkinhorn Caradon Hill, 450m north of East Caradon Farm, Linkinhorn Caradon Hill, 450m north of East Caradon Farm, Linkinhorn Caradon Hill, 450m north of East Caradon Farm, Linkinhorn Caradon Hill, 450m north of East Caradon Farm, Linkinhorn Caradon Hill, 450m north of East Caradon Farm, Linkinhorn Caradon Hill, 450m north of East Caradon Farm, Linkinhorn Caradon Hill, 450m north of East Caradon Farm, Linkinhorn Caradon Hill, 450m north of East Caradon Farm, Linkinhorn Caradon Hill, 450m north of East Caradon Farm, Linkinhorn Caradon Hill, 450m north of East Caradon Farm, Linkinhorn Caradon Hill, 450m north of East Caradon Farm, Linkinhorn Caradon Hill, 450m north of East Caradon Farm, Linkinhorn Caradon Hill, 450m north Mill, 450m north of East Caradon Farm, Linkinhorn Caradon Hill, 450m north of East Caradon Farm, Linkinhorn Caradon Hill, 450m north of East Caradon Farm, Linkinhorn Caradon Hill, 450m north of East Caradon Farm, Linkinhorn Caradon Farm, Linkinhor	Stone hut circle 812m north west of Ward	lbrook Farm, Linkii	nhorne
Plant growth TREAD: Declining CONTROLE Phil McMahon 0117 975 0699 STENAME: Two adjacent transhumance huts on Caradon Hill, 450m north of East Caradon Farm, Linkinhorn observation: Scheduled Monument (No. 15163) CONDITION: Generally unsatisfactory with major localised problems with major localised problems ownership. Private CONTACT: Phil McMahon 0117 975 0699 STENAME: Round 450yds (405m) north west of Lower Chellew Farm, Ludgvan Scheduled Monument (No. CO777) CONDITION: Extensive significant problems i.e. under plough, collapse Private CONTACT: Phil McMahon 0117 975 0699 Scheduled Monument (No. CO777) CONDITION: Extensive significant problems i.e. under plough, collapse Private CONTACT: Phil McMahon 0117 975 0699 STENAME: Ancient village and fields at Boswarva Carn, Madron Scheduled Monument (No. CO411) CONDITION: Generally unsatisfactory with major localised problems Private CONTACT: Phil McMahon 0117 975 0699 SCHENAME: Ancient village and fields at Boswarva Carn, Madron Scheduled Monument (No. CO411) CONDITION: Generally unsatisfactory with major localised problems Private CONTACT: Phil McMahon 0117 975 0699 STENAME: Barrow 800yds (730m) WNW of Boswens Farm, Madron Scheduled Monument (No. CO748) CONDITION: Generally satisfactory but with significant localised problems Declining Private CONTACT: Phil McMahon 0117 975 0699 SCHENAME: Chun Downs prehistoric landscape complex, incorporating Chun Cromlech, Chun Castle, and barrow 200yds (180m) south west of Chun Farm, Madron DESCNATION: Scheduled Monument (No. CO1088) Scheduled Monument (No. CO1088) Scheduled Monument (No. CO1088) CONDITION: Generally unsatisfactory with major localised problems DescNATION: Scheduled Monument (No. CO1088) CONDITION: Generally unsatisfactory with major localised problems DESCNATION: Scheduled Monument (No. CO1088) CONDITION: Generally unsatisfactory with major localised problems	Scheduled Monument (No. 15092)	CONDITION:	
Two adjacent transhumance huts on Caradon Hill, 450m north of East Caradon Farm, Linkinhorn Designations: Scheduled Monument (No. 15163) conditions: Generally unsatisfactory with major localised problems Declining Development: Private contract: Phill McMahon 0117 975 0699 Private contract: Phill McMahon 0117 975 0699 Representative transhumance huts on Caradon Hill, 450m north of East Caradon Farm, Linkinhorn Designations: Declining Declining Development: Declining Development: Private contract: Phill McMahon 0117 975 0699 Representative transhumance Designations: Scheduled Monument (No. CO777) conditions: Extensive significant problems i.e. under plough, collapse Declining Development: Development Development Development: Development Development Development: Development Deve	Plant growth	TREND:	-
Scheduled Monument (No. 15163) CONDITION Generally unsatisfactory with major localised problems Plant growth Private Round 450yds (405m) north west of Lower Chellew Farm, Ludgvan DESIGNATION Scheduled Monument (No. CO777) CONDITION Extensive significant problems i.e. under plough, collapse Private Arable ploughing TREND: Declining Private CONTACT: Phil McMahon 0117 975 0699 Private Arable ploughing TREND: Declining Private Ancient village and fields at Boswarva Carn, Madron DESIGNATION Scheduled Monument (No. CO411) CONDITION Generally unsatisfactory with major localised problems Private Declining DOWNERSHIP Private Barrow 800yds (730m) WNW of Boswens Farm, Madron Scheduled Monument (No. CO748) CONDITION Generally satisfactory but with significant localised problems purchased to the private CONDITION Generally satisfactory but with significant localised problems private Chun Downs prehistoric landscape complex, incorporating Chun Cromlech, Chun Castle, and barrow 200yds (180m) south west of Chun Farm, Madron Scheduled Monument (No. CO1088) CONDITION CONDITION Generally unsatisfactory with major localised problems Contact: Phil McMahon 0117 975 0699		CONTACT:	
With major localised problems Plant growth Private Plant growth Private Private Private Private Round 450yds (405m) north west of Lower Chellew Farm, Ludgvan Sesignation Sesignation Scheduled Monument (No. CO777) CONDITION Extensive significant problems i.e. under plough, collapse Private Phil McMahon 0117 975 0699 STE NAME: Ancient village and fields at Boswarva Carn, Madron Sesignation Scheduled Monument (No. CO411) CONDITION Generally unsatisfactory with major localised problems Private Pri	Two adjacent transhumance huts on Carac	lon Hill, 450m nor	th of East Caradon Farm, Linkinhorne
Plant growth TREND: Declining Devinership Private Round 450yds (405m) north west of Lower Chellew Farm, Ludgvan Scheduled Monument (No. CO777) Scheduled Monument (No. CO777) CONDITION: Extensive significant problems i.e. under plough, collapse Declining Declinin	Scheduled Monument (No. 15163)	CONDITION:	
Private CONTACT: Phil McMahon 0117 975 0699 ROUND 450yds (405m) north west of Lower Chellew Farm, Ludgvan Scheduled Monument (No. CO777) CONDITION: Extensive significant problems i.e. under plough, collapse PRINCIPAL VULNERABILITY: Arable ploughing TREND: Declining Devinershile: Ancient village and fields at Boswarva Carn, Madron Scheduled Monument (No. CO411) CONDITION: Generally unsatisfactory with major localised problems PRINCIPAL VULNERABILITY: Scrub / tree growth TREND: Declining Devinershile: Private CONTACT: Phil McMahon 0117 975 0699 STEINAME: Barrow 800yds (730m) WNW of Boswens Farm, Madron Designation: Scheduled Monument (No. CO748) CONDITION: Generally satisfactory but with significant localised problems PRINCIPAL VULNERABILITY: Moderate visitor erosion TREND: Declining Devinershile: Private CONTACT: Phil McMahon 0117 975 0699 STEINAME: Chun Downs prehistoric landscape complex, incorporating Chun Cromlech, Chun Castle, and barrow 200yds (180m) south west of Chun Farm, Madron Designation: Scheduled Monument (No. CO1088) CONDITION: Generally unsatisfactory with major localised problems PRINCIPAL VULNERABILITY: Office growth TREND: Declining Designation: Scheduled Monument (No. CO1088) CONDITION: Generally unsatisfactory with major localised problems Designation: Scheduled Monument (No. CO1088) CONDITION: Generally unsatisfactory with major localised problems	Plant growth	TREND:	
Scheduled Monument (No. CO777) CONDITION: Extensive significant problems i.e. under plough, collapse i.e. under p			
Scheduled Monument (No. CO777) CONDITION: Extensive significant problems i.e. under plough, collapse PRINCIPAL VULNERABILITY: Arable ploughing Private CONTACT: Phil McMahon 0117 975 0699 STE NAME: Ancient village and fields at Boswarva Carn, Madron Scheduled Monument (No. CO411) CONDITION: Scheduled Monument (No. CO411) CONDITION: Generally unsatisfactory with major localised problems PRINCIPAL VULNERABILITY: Scrub / tree growth TREND: Declining OWNERSHIP: Private Barrow 800yds (730m) WNW of Boswens Farm, Madron DESIGNATION: Scheduled Monument (No. CO748) CONDITION: Generally satisfactory but with significant localised problems Designation: Scheduled Monument (No. CO748) CONDITION: Generally satisfactory but with significant localised problems Declining OWNERSHIP: Private CONTACT: Phil McMahon 0117 975 0699 CONTACT: CONTACT: Phil McMahon 0117 975 0699 CONTACT: CONTACT: CONTACT: Phil McMahon 0117 975 0699 CONTACT: CONTA	Round 450yds (405m) north west of Lowe	er Chellew Farm, L	udgvan
i.e. under plough, collapse PRINCIPAL VULNERABILITY: Arable ploughing TREND: Declining Devining Devining Devining Devining Declining Designation Scheduled Monument (No. CO411) Designation Scheduled Monument (No. CO411) Declining Devining Declining Declining Declining Declining Declining Declining Declining Declining Devining Devining Devining Declining Devining Devining Devining Declining Declining Devining Declining	, , ,		
Private CONTACT: Phil McMahon 0117 975 0699 STEENAME: Ancient village and fields at Boswarva Carn, Madron DESIGNATION: Scheduled Monument (No. CO411) CONDITION: Generally unsatisfactory with major localised problems PRINCIPAL VULNERABILITY: Scrub / tree growth TREND: Declining Devinership: Private CONTACT: Phil McMahon 0117 975 0699 STEENAME: Barrow 800yds (730m) WNW of Boswens Farm, Madron DESIGNATION: Scheduled Monument (No. CO748) CONDITION: Generally satisfactory but with significant localised problems PRINCIPAL VULNERABILITY: Moderate visitor erosion TREND: Declining DOWNERSHIP: Private CONTACT: Phil McMahon 0117 975 0699 STEENAME: Chun Downs prehistoric landscape complex, incorporating Chun Cromlech, Chun Castle, and barrow 200yds (180m) south west of Chun Farm, Madron DESIGNATION: Scheduled Monument (No. CO1088) CONDITION: Generally unsatisfactory with major localised problems PRINCIPAL VULNERABILITY: Scrub / tree growth TREND: Declining		CONDITION.	i.e. under plough, collapse
Ancient village and fields at Boswarva Carn, Madron DESIGNATION: Scheduled Monument (No. CO411) Scheduled Monument (No. CO411) CONDITION: Generally unsatisfactory with major localised problems Declining Devinership: Private CONTACT: Phil McMahon 0117 975 0699 Barrow 800yds (730m) WNW of Boswens Farm, Madron DESIGNATION: Scheduled Monument (No. CO748) CONDITION: Generally satisfactory but with significant localised problems PRINCIPAL VULNERABILITY: Moderate visitor erosion TREND: Declining Devinership: Private Chun Downs prehistoric landscape complex, incorporating Chun Cromlech, Chun Castle, and barrow 200yds (180m) south west of Chun Farm, Madron DESIGNATION: Scheduled Monument (No. CO1088) CONDITION: Generally unsatisfactory with major localised problems PRINCIPAL VULNERABILITY: Scheduled Monument (No. CO1088) CONDITION: Generally unsatisfactory with major localised problems PRINCIPAL VULNERABILITY: Scrub / tree growth TREND: Declining	·	TREND:	0
Scheduled Monument (No. CO411) Scheduled Monument (No. CO411) CONDITION: Generally unsatisfactory with major localised problems PRINCIPAL VULNERABILITY: Scrub / tree growth TREND: Declining CONTACT: Phil McMahon 0117 975 0699 STE NAME: Barrow 800yds (730m) WNW of Boswens Farm, Madron Scheduled Monument (No. CO748) CONDITION: Generally satisfactory but with significant localised problems PRINCIPAL VULNERABILITY: Moderate visitor erosion TREND: Declining Devinership: Private Contact: Phil McMahon 0117 975 0699 STE NAME: Chun Downs prehistoric landscape complex, incorporating Chun Cromlech, Chun Castle, and barrow 200yds (180m) south west of Chun Farm, Madron DESIGNATION: Scheduled Monument (No. CO1088) CONDITION: Generally unsatisfactory with major localised problems PRINCIPAL VULNERABILITY: Scrub / tree growth TREND: Declining	Private	CONTACT:	Phil McMahon 0117 975 0699
with major localised problems PRINCIPAL VULNERABILITY: Scrub / tree growth TREND: Declining CONTACT: Phil McMahon 0117 975 0699 Barrow 800yds (730m) WNW of Boswens Farm, Madron DESIGNATION: Scheduled Monument (No. CO748) CONDITION: Generally satisfactory but with significant localised problems PRINCIPAL VULNERABILITY: Moderate visitor erosion TREND: Declining Devinershile: Chun Downs prehistoric landscape complex, incorporating Chun Cromlech, Chun Castle, and barrow 200yds (180m) south west of Chun Farm, Madron DESIGNATION: Scheduled Monument (No. CO1088) CONDITION: Generally unsatisfactory with major localised problems PRINCIPAL VULNERABILITY: Scrub / tree growth TREND: Declining	Ancient village and fields at Boswarva Cari	n, Madron	
Barrow 800yds (730m) WNW of Boswens Farm, Madron Scheduled Monument (No. CO748) CONDITION: Generally satisfactory but with significant localised problet with significant localised problet contact: Moderate visitor erosion TREND: Declining Devinership: Private Chun Downs prehistoric landscape complex, incorporating Chun Cromlech, Chun Castle, and barrow 200yds (180m) south west of Chun Farm, Madron CESIGNATION: Scheduled Monument (No. CO1088) CONDITION: Generally unsatisfactory with major localised problems PRINCIPAL VULNERABILITY: Scrub / tree growth TREND: Declining	Scheduled Monument (No. CO411)	CONDITION:	· · · · · · · · · · · · · · · · · · ·
Barrow 800yds (730m) WNW of Boswens Farm, Madron Scheduled Monument (No. CO748) CONDITION: Generally satisfactory but with significant localised proble principal vulnerability: Moderate visitor erosion TREND: Declining Devining Private Contact: Phil McMahon 0117 975 0699 Chun Downs prehistoric landscape complex, incorporating Chun Cromlech, Chun Castle, and barrow 200yds (180m) south west of Chun Farm, Madron Designation: Scheduled Monument (No. CO1088) Condition: Generally unsatisfactory with major localised problems Perincipal vulnerability: Scrub / tree growth TREND: Declining	Scrub / tree growth	TREND:	
DESIGNATION: Scheduled Monument (No. CO748) CONDITION: Generally satisfactory but with significant localised proble PRINCIPAL VULNERABILITY: Moderate visitor erosion TREND: Declining Private Contact: Phil McMahon 0117 975 0699 Chun Downs prehistoric landscape complex, incorporating Chun Cromlech, Chun Castle, and barrow 200yds (180m) south west of Chun Farm, Madron DESIGNATION: Scheduled Monument (No. CO1088) CONDITION: Generally unsatisfactory with major localised problems PRINCIPAL VULNERABILITY: Scrub / tree growth TREND: Declining	Private	CONTACT:	Phil McMahon 0117 975 0699
but with significant localised probleterincipal vulnerability: Moderate visitor erosion TREND: Declining Private Contact: Phil McMahon 0117 975 0699 Chun Downs prehistoric landscape complex, incorporating Chun Cromlech, Chun Castle, and barrow 200yds (180m) south west of Chun Farm, Madron DESIGNATION: Scheduled Monument (No. CO1088) CONDITION: Generally unsatisfactory with major localised problems PRINCIPAL VULNERABILITY: Scrub / tree growth TREND: Declining	Barrow 800yds (730m) WNW of Boswens	Farm, Madron	
PRINCIPAL VULNERABILITY: Moderate visitor erosion TREND: Declining OWNERSHIP: Private CONTACT: Phil McMahon 0117 975 0699 SITE NAME: Chun Downs prehistoric landscape complex, incorporating Chun Cromlech, Chun Castle, and barrow 200yds (180m) south west of Chun Farm, Madron DESIGNATION: Scheduled Monument (No. CO1088) CONDITION: Generally unsatisfactory with major localised problems PRINCIPAL VULNERABILITY: Scrub / tree growth TREND: Declining	Scheduled Monument (No. CO748)	CONDITION:	Generally satisfactory but with significant localised problems
Private Contact: Phil McMahon 0117 975 0699 Chun Downs prehistoric landscape complex, incorporating Chun Cromlech, Chun Castle, and barrow 200yds (180m) south west of Chun Farm, Madron Condition: Scheduled Monument (No. CO1088) Condition: Generally unsatisfactory with major localised problems Constructive Phil McMahon 0117 975 0699 Condition: Designation: Declining	Moderate visitor erosion	TREND:	
Chun Castle, and barrow 200yds (180m) south west of Chun Farm, Madron DESIGNATION: Scheduled Monument (No. CO1088) CONDITION: Generally unsatisfactory with major localised problems PRINCIPAL VULNERABILITY: Scrub / tree growth TREND: Declining	Private		9
Chun Castle, and barrow 200yds (180m) south west of Chun Farm, Madron DESIGNATION: Scheduled Monument (No. CO1088) CONDITION: Generally unsatisfactory with major localised problems PRINCIPAL VULNERABILITY: Scrub / tree growth TREND: Declining	Chun Downs prehistoric landscape comple	ex incorporating (Chun Cromlech
with major localised problems PRINCIPAL VULNERABILITY: Scrub / tree growth TREND: Declining			
PRINCIPAL VULNERABILITY: Scrub / tree growth TREND: Declining	Scheduled Monument (No. CO1088)	CONDITION:	· · · · · · · · · · · · · · · · · · ·
DWNERSHIP Private CONTACT: Phil McMahon 0117 975 0499	Scrub / tree growth	TREND:	
CONTACT. THILLICITY 7/3 00/7	D ' '		DI 1 NA NA I 01 I 7 07F 0700
DWNERSHIP:		Scheduled Monument (No. 15087) Plant growth Private Round cairn with central cist on Bearah C Scheduled Monument (No. 15157) Plant growth Private Stone hut circle 812m north west of Ward Scheduled Monument (No. 15092) Plant growth Private Two adjacent transhumance huts on Carac Scheduled Monument (No. 15163) Plant growth Private Round 450yds (405m) north west of Lowe Scheduled Monument (No. CO777) Arable ploughing Private Ancient village and fields at Boswarva Carac Scheduled Monument (No. CO411) Scrub / tree growth Private Barrow 800yds (730m) WNW of Boswens Scheduled Monument (No. CO748) Moderate visitor erosion Private Chun Downs prehistoric landscape comple Chun Castle, and barrow 200yds (180m) s Scheduled Monument (No. CO1088)	Plant growth Private Round cairn with central cist on Bearah Common, I.106km of Scheduled Monument (No. 15157) Plant growth Private Stone hut circle 812m north west of Wardbrook Farm, Linkin Scheduled Monument (No. 15092) Plant growth Private CONTACT: Trend: Stone hut circle 812m north west of Wardbrook Farm, Linkin Scheduled Monument (No. 15092) Plant growth Private Trend: Two adjacent transhumance huts on Caradon Hill, 450m nore Scheduled Monument (No. 15163) Plant growth Private CONTACT: Round 450yds (405m) north west of Lower Chellew Farm, Lestendard Contact: Round 450yds (405m) north west of Lower Chellew Farm, Lestendard Contact: Arable ploughing Private Ancient village and fields at Boswarva Carn, Madron Scheduled Monument (No. CO411) Scrub / tree growth Private CONTACT: Barrow 800yds (730m) WNW of Boswens Farm, Madron Scheduled Monument (No. CO748) CONDITION: Moderate visitor erosion Private Contact: Chun Downs prehistoric landscape complex, incorporating Chun Castle, and barrow 200yds (180m) south west of Chur Scheduled Monument (No. CO1088) CONDITION:

- A Immediate risk of further rapid deterioration or loss of fabric; no solution agreed.

 Immediate risk of further rapid deterioration or loss of fabric; solution agreed but not yet implemented.
- C Slow decay; no solution agreed.
- D Slow decay; solution agreed but not yet implemented.
- E Under repair or in fair to good repair, but no user identified; or under threat of vacancy with no obvious new user (applicable only to buildings capable of beneficial use).
- F Repair scheme in progress and (where applicable) end use or user identified; functionally redundant buildings with new use agreed but not yet implemented.

SITE NAME:	Courtyard house 200yds (180m) NNE of Try	Farm, Madron			
DESIGNATION:	Scheduled Monument (No. CO657)	CONDITION:	Generally satisfactory but with significant localised problems		
PRINCIPAL VULNERABILITY:	Scrub / tree growth	TREND:	Stable		
OWNERSHIP:	Private	CONTACT:	Phil McMahon 0117 975 0699		
SITE NAME:	Courtyard house 300yds (270m) north west of Middle Carnaquidden, Madron				
DESIGNATION:	Scheduled Monument (No. CO659)	CONDITION:	Generally unsatisfactory with major localised problems		
PRINCIPAL VULNERABILITY:	Scrub / tree growth	TREND:	Declining		
OWNERSHIP:	Private	CONTACT:	Phil McMahon 0117 975 0699		
SITE NAME:	Courtyard houses north east of Newmill, Madron				
DESIGNATION:	Scheduled Monument (No. CO662)	CONDITION:	Generally unsatisfactory with major localised problems		
PRINCIPAL VULNERABILITY:	Scrub / tree growth	TREND:	Declining		
OWNERSHIP:	Private	CONTACT:	Phil McMahon 0117 975 0699		
SITE NAME:	Hut circles with associated field system 400yds (360m) south west of Little Higher Bosullow, Madron				
DESIGNATION:	Scheduled Monument (No. CO730)	CONDITION:	Generally unsatisfactory with major localised problems		
PRINCIPAL VULNERABILITY:	Scrub / tree growth	TREND:	Declining		
OWNERSHIP:	Private	CONTACT:	Phil McMahon 0117 975 0699		
SITE NAME:	Round 300yds (270m) north east of Newmill, Madron				
DESIGNATION:	Scheduled Monument (No. CO663)	CONDITION:	Generally unsatisfactory with major localised problems		
PRINCIPAL VULNERABILITY:	Scrub / tree growth	TREND:	Declining		
OWNERSHIP:	Private	CONTACT:	Phil McMahon 0117 975 0699		
SITE NAME:	Round barrow 530yds (480m) north west of Nancothan Cottages, Madron				
DESIGNATION:	Scheduled Monument (No. CO724)	CONDITION:	Extensive significant problems i.e. under plough, collapse		
PRINCIPAL VULNERABILITY:	Arable ploughing	TREND:	Declining		
OWNERSHIP:	Private	CONTACT:	Phil McMahon 0117 975 0699		
SITE NAME:	Settlement 450yds (400m) north west of Middle Carnaquidden, Madron				
DESIGNATION:	Scheduled Monument (No. CO658)	CONDITION:	Generally unsatisfactory with major localised problems		
PRINCIPAL VULNERABILITY:	Scrub / tree growth	TREND:	Stable		
OWNERSHIP:	Private	CONTACT:	Phil McMahon 0117 975 0699		
SITE NAME:	Cawsand Fort, Maker-with-Rame				
DESIGNATION:	Scheduled Monument (No. 29617)	CONDITION:	Generally satisfactory but with significant localised problems		
PRINCIPAL VULNERABILITY:	Development requiring planning permission	TREND:	Declining		
CLAR IEDGI IID	Private	CONTACT:	Phil McMahon 0117 975 0699		
OWNERSHIP:	Tittate				

- A Immediate risk of further rapid deterioration or loss of fabric; no solution agreed.

 B Immediate risk of further rapid deterioration or loss of fabric; solution agreed but not yet implemented.
- C Slow decay; no solution agreed.
- D Slow decay; solution agreed but not yet implemented.
- E Under repair or in fair to good repair, but no user identified; or under threat of vacancy with no obvious new user (applicable only to buildings capable of beneficial use).

Conservation Area Listed Building/s National Park Registered Park and Garden Scheduled Monument/s Unitary Authority World Heritage Site CA LB/LBs NP RPG SM/SMs UA WHS

SITE NAME:	Earthwork redoubts Nos 1, 2 and 3, Maker-with-Rame				
DESIGNATION:	Scheduled Monument (No. CO832)	CONDITION:	Generally satisfactory but with significant localised problems		
PRINCIPAL VULNERABILITY:	Development requiring planning permission	TREND:	Declining		
OWNERSHIP:	Private	CONTACT:	Phil McMahon 0117 975 0699		
SITE NAME:	Incomplete Palmerstonian fort 650yds (600m)	west of Forde	r, Maker-with-Rame		
DESIGNATION:	Scheduled Monument (No. CO979)	CONDITION:	Generally satisfactory but with significant localised problems		
PRINCIPAL VULNERABILITY:	Localised/limited stock erosion	TREND:	Declining		
DWNERSHIP:	Private	CONTACT:	Phil McMahon 0117 975 0699		
SITE NAME:	Mount Edgcumbe round barrow, Maker-with-Rame				
DESIGNATION:	Scheduled Monument (No. CO314)	CONDITION:	Generally unsatisfactory with major localised problems		
PRINCIPAL VULNERABILITY:	Extensive stock erosion	TREND:	Declining		
OWNERSHIP:	Local Authority	CONTACT:	Phil McMahon 0117 975 0699		
SITE NAME:	Round barrow 500yds (460m) west of Trevassack, Mawgan-in-Meneage				
DESIGNATION:	Scheduled Monument (No. CO324)	CONDITION:	Generally unsatisfactory		
			with major localised problems		
PRINCIPAL VULNERABILITY:	Permitted development	TREND:	Declining		
OWNERSHIP:	Private	CONTACT:	Phil McMahon 0117 975 0699		
SITE NAME:	Hillfort at Blacketon Farm, Menheniot				
DESIGNATION:	Scheduled Monument (No. CO1038)	CONDITION:	Generally satisfactory but with significant localised problems		
PRINCIPAL VULNERABILITY:	Other	TREND:	Declining		
OWNERSHIP:	Private	CONTACT:	Phil McMahon 0117 975 0699		
SITE NAME:	Inswork Chapel, Millbrook				
DESIGNATION:	Scheduled Monument (No. CO623)	CONDITION:	Generally satisfactory but with significant localised problems		
PRINCIPAL VULNERABILITY:	Development requiring planning permission	TREND:	Declining		
OWNERSHIP:	Private	CONTACT:	Phil McMahon 0117 975 0699		
SITE NAME:	Croftoe British village, Morvah				
DESIGNATION:	Scheduled Monument (No. CO54)	CONDITION:	Generally unsatisfactory with major localised problems		
PRINCIPAL VULNERABILITY:	Scrub / tree growth	TREND:	Declining		
OWNERSHIP:	Private	CONTACT:	Phil McMahon 0117 975 0699		
SITE NAME:	Round barrow on Bin Down, Morval				
DESIGNATION:	Scheduled Monument (No. CO231)	CONDITION:	Generally satisfactory but with significant localised problems		
	0.1		-		
PRINCIPAL VULNERABILITY:	Other	TREND:	Declining		
PRINCIPAL VULNERABILITY: OWNERSHIP:	Other Private	TREND: CONTACT:	Phil McMahon 0117 975 0699		

- A Immediate risk of further rapid deterioration or loss of fabric; no solution agreed.

 B Immediate risk of further rapid deterioration or loss of fabric; solution agreed but not yet implemented.
- C Slow decay; no solution agreed.
- D Slow decay; solution agreed but not yet implemented.
- E Under repair or in fair to good repair, but no user identified; or under threat of vacancy with no obvious new user (applicable only to buildings capable of beneficial use).
- F Repair scheme in progress and (where applicable) end use or user identified; functionally redundant buildings with new use agreed but not yet implemented.

CA LB/LBs NP RPG SM/SMs UA WHS

Scheduled Monument (No. CORR) Extensive visitor erosion Extensive visitor erosion Finance Improving construct Foreign (No. Interest Construct) Extensive visitor erosion Finance Improving construct Finance Interest (No. IST19) Extensive No. Improving construct Finance Interest (No. IST19) Extensive No. Improving construct Finance Interest (No. IST19) Extensive No. Improving construct Finance Improving Improving Improving construct Finance Improving Improving Improving Construct Finance Improving Improving Improving Improving Construct Finance Improving Improving Improving Improving Interest Incalised problems Finance Improving Improving Improving Interest Incalised problems Finance Improving Improving Interest Incalised problems Finance Improving Improving Interest Incalised problems Finance Improving Interest Incalised problems Finance Improving Interest Incalised problems Finance Improving Improving Interest Incalised problems Finance Impr	SITE NAME:	Trevelgue promontory camp and two barrows, Newquay				
Extensive visitor erosion status improving contracts. Improving contract	DESIGNATION:	Scheduled Monument (No. CO88)	CONDITION:	· · · · · · · · · · · · · · · · · · ·		
Hut circle settlement 975m north east of Trewortha Farm, North Hill Scheduled Monument (No. 15119) Scheduled Monument (No. 15119) Scheduled Monument (No. 15119) Scheduled Monument (No. 15119) Scheduled Monument (No. 15102) Scheduled Monument (No. 15112) Scheduled Monument (No. 15104) Scheduled Monument (No. 1	PRINCIPAL VULNERABILITY:	Extensive visitor erosion	TREND:			
Scheduled Monument (No. 15119) Scheduled Monument (No. 15119) Scheduled Monument (No. 15119) Scheduled Monument (No. 15102) Bedining Constitution (Scheduled Monument (No. 15102) Scheduled Monument (No. 15112) Scheduled Monument (No. 15113) Scheduled Monument (No. 15113) Scheduled Monument (No. 15156) Scheduled Monument (No. 15104) Schedul	DWNERSHIP:	Local Authority	CONTACT:	Phil McMahon 0117 975 0699		
with major localised problems Schol / tree growth TIEND Phil McMahon 0117 975 0699	SITE NAME:	Hut circle settlement 975m north east of Trewortha Farm, North Hill				
Private Scrub / tree growth TIBBIO Declining CONTROLL Phil McMahon 0117 975 0699 Private CONTROLL Phil McMahon 0117 975 0699 Private Private CONTROLL Phil McMahon 0117 975 0699 Preservation Scheduled Monument (No. 15102) CONTROLL Phil McMahon 0117 975 0699 Preservation Scheduled Monument (No. 15102) CONTROLL Phil McMahon 0117 975 0699 Prehistoric irregular aggregate field system with incorporated stone hut circle 1.125km south west of East Castick Farm, North Hill CASCANATION Scheduled Monument (No. 15112) CONTROLL Phil McMahon 0117 975 0699 Prehistoric irregular aggregate field system with incorporated stone hut circle 1.125km south west of East Castick Farm, North Hill CASCANATION Scheduled Monument (No. 15112) CONTROLL Phil McMahon 0117 975 0699 Private CONTROLL Phil Tibero Declining CONTROLL Phil McMahon 0117 975 0699 Private Round cairn 1.175km WSW of East Castick Farm, North Hill CASCANATION Scheduled Monument (No. 15156) CONTROLL Phil McMahon 0117 975 0699 Private CONTROLL Phil Tibero Declining CONTROLL Phil McMahon 0117 975 0699 Private CONTROLL Phil Tibero Declining CONTROLL Phil McMahon 0117 975 0699 Private	DESIGNATION:	Scheduled Monument (No. 15119)	CONDITION:	,		
Platform cairn 667m ENE of Trewortha Farm, North Hill DESIGNATION: Scheduled Monument (No. 15102) Scheduled Monument (No. 15102) Declining Declining Declining Declining Private Private Declining Private Prehistoric irregular aggregate field system with incorporated stone hut circle 1.125km south west of East Castick Farm, North Hill DESIGNATION: Scheduled Monument (No. 15112) CONDITION: Scheduled Monument (No. 15113) CONDITION: Scheduled Monument (No. 15156) CONDITION: Scheduled Monument (No. 15104) CONDITION: Scheduled Monument (No. 15100) CONDITION: With significant localised problems Private CONDITION: Phil McMahon 0117 975 0699 CONDITION: With significant localised problems Declining CONDITION: Phil McMahon 0117 975 0699 CONDITION: C	PRINCIPAL VULNERABILITY:	Scrub / tree growth	TREND:			
Scheduled Monument (No. 15102) Scheduled Monument (No. 15102) Scheduled Monument (No. 15102) Scheduled Monument (No. 15102) Scheduled Monument (No. 15112) Scheduled Monument (No. 15156) Scheduled Monument (No. 15104) Scheduled Monument (No. 15104)	OWNERSHIP:	Private	CONTACT:	Phil McMahon 0117 975 0699		
with major localised problems Perhate Private	SITE NAME:	Platform cairn 667m ENE of Trewortha Fa	rm, North Hill			
Prehistoric irregular aggregate field system with incorporated stone hut circle I.125km south west of East Castick Farm, North Hill DESCHAFION Scheduled Monument (No. 15112) CONDITION Generally satisfactory but with significant localised problems Private CONTACE Phil McMahon 0117 975 0699 Generally satisfactory but with significant localised problems Private CONTACE Phil McMahon 0117 975 0699 Generally satisfactory but with significant localised problems Declining Private CONTACE Phil McMahon 0117 975 0699 Generally unsatisfactory with major localised problems Declining CONTACE Phil McMahon 0117 975 0699 Generally unsatisfactory with major localised problems Declining CONTACE Phil McMahon 0117 975 0699 Generally unsatisfactory with major localised problems Deschafion Scheduled Monument (No. 15104) CONTACE Round cairn 617m ENE of Trewortha Farm, North Hill DESCHAFION SCHEDIAN MANERABILITY SCHUB / tree growth FIRENDE ROUND cairn 750m ENE of Trewortha Farm, North Hill DESCHAFION SCHEDIAN MANERABILITY SCHUB / tree growth FIRENDE Round cairn 750m ENE of Trewortha Farm, North Hill SCHEDIAN MANERABILITY SCHUB / tree growth FIRENDE ROUND cairn 750m ENE of Trewortha Farm, North Hill SCHUB / tree growth FIRENDE ROUND cairn 750m ENE of Trewortha Farm, North Hill SCHUB / tree growth FIRENDE ROUND cairn 800m WSW of Tolcarne Farm, North Hill SCHUB / tree growth FIRENDE Generally unsatisfactory but with significant localised problems Declining Declining OWNERSHE Private ROUND cairn 800m WSW of Tolcarne Farm, North Hill SCHUB / tree growth FIRENDE Generally unsatisfactory with major localised problems Declining Generally unsatisfactory with major localised problems Declining OWNERSHE FIRENDE CONTACE Phil McMahon 0117 975 0699	DESIGNATION:	Scheduled Monument (No. 15102)	CONDITION:			
Private Contact: Phil McMahon 0117 975 0699 Prehistoric irregular aggregate field system with incorporated stone hut circle 1.125km south west of East Castick Farm, North Hill DESIGNATION: Scheduled Monument (No. 15112) condition: Generally satisfactory but with significant localised problems Private contact: Phil McMahon 0117 975 0699 STET NAME Round cairn 1.175km WSW of East Castick Farm, North Hill DESIGNATION: Scheduled Monument (No. 15156) condition: Generally unsatisfactory with major localised problems Declining Private contact: Phil McMahon 0117 975 0699 STET NAME Round cairn 617m ENE of Trewortha Farm, North Hill DESIGNATION: Scheduled Monument (No. 15104) condition: Generally unsatisfactory with major localised problems DESIGNATION: Scheduled Monument (No. 15104) condition: Generally unsatisfactory with major localised problems DESIGNATION: Scheduled Monument (No. 15104) condition: Generally unsatisfactory with major localised problems DESIGNATION: Scheduled Monument (No. 15104) condition: Generally unsatisfactory with major localised problems DESIGNATION: Scheduled Monument (No. 15100) condition: Generally satisfactory but with significant localised problems DESIGNATION: Scheduled Monument (No. 15100) condition: Generally satisfactory but with significant localised problems Private contact: Phil McMahon 0117 975 0699 ROUNDINGSHIP: Scheduled Monument (No. 15100) condition: Generally unsatisfactory but with significant localised problems PRINCED VALUERINABILITY: Scrub / tree growth TREND: Declining OWNERSHIP: Private contact: Phil McMahon 0117 975 0699	PRINCIPAL VI II NEPARII ITY	Scrub / tree growth	TPENID:			
I.125km south west of East Castick Farm, North Hill DESIGNATION Scheduled Monument (No. 15112) CONDITION: Generally satisfactory but with significant localised problems PRINCIPIL VULNERABLETY: Scrub / tree growth TREND: Declining Designation With major localised problems PRINCIPIL VULNERABLETY: Scrub / tree growth TREND: Designation Scheduled Monument (No. 15156) CONDITION: Generally unsatisfactory with major localised problems PRINCIPIL VULNERABLETY: Designation Scrub / tree growth TREND: Declining Devining Private Round cairn 617m ENE of Trewortha Farm, North Hill DESIGNATION Scheduled Monument (No. 15104) Scheduled Monument (No. 15104) CONDITION: Generally unsatisfactory with major localised problems PRINCIPIL VULNERABLETY: Declining Devining OWNERSHIP: Private Round cairn 750m ENE of Trewortha Farm, North Hill DESIGNATION Scheduled Monument (No. 15100) CONTRACT: Phil McMahon 0117 975 0699 STE NAME: Round cairn 750m ENE of Trewortha Farm, North Hill DESIGNATION: Scheduled Monument (No. 15100) CONDITION: Declining OWNERSHIP: Private Round cairn 750m ENE of Trewortha Farm, North Hill DESIGNATION: DESIGNATION: DECLINING Scheduled Monument (No. 15100) CONDITION: Declining OWNERSHIP: Private Round cairn 800m WSW of Tolcarne Farm, North Hill DESIGNATION: Designing OWNERSHIP: Private Round cairn 800m WSW of Tolcarne Farm, North Hill DESIGNATION: Declining OWNERSHIP: Private Round cairn 800m WSW of Tolcarne Farm, North Hill DESIGNATION: Declining OWNERSHIP: Private Round cairn 800m WSW of Tolcarne Farm, North Hill DESIGNATION: Declining OWNERSHIP: Designation: Declining OWNERSHIP: Declining OWNE				9		
Declining Description Descript		1.125km south west of East Castick Farm, North Hill				
Private CONTACT: Phil McMahon 0117 975 0699 ROUNDERSHIP: Round cairn 1.175km WSW of East Castick Farm, North Hill DESIGNATION: Scheduled Monument (No. 15156) CONDITION: Generally unsatisfactory with major localised problems PRINCIPAL VULNERABUTY: Scrub / tree growth TREND: Declining OWNERSHIP: Private CONTACT: Phil McMahon 0117 975 0699 ROUNDERSHIP: Round cairn 617m ENE of Trewortha Farm, North Hill DESIGNATION: Scheduled Monument (No. 15104) CONDITION: Generally unsatisfactory with major localised problems PRINCIPAL VULNERABUTY: Scrub / tree growth TREND: Declining OWNERSHIP: Private CONTACT: Phil McMahon 0117 975 0699 RITE NAME: Round cairn 750m ENE of Trewortha Farm, North Hill DESIGNATION: Scheduled Monument (No. 15100) CONDITION: Generally satisfactory but with significant localised problems PRINCIPAL VULNERABUTY: Scrub / tree growth TREND: Declining OWNERSHIP: Private CONTACT: Phil McMahon 0117 975 0699 STEE NAME: Round cairn 800m WSW of Tolcarne Farm, North Hill DESIGNATION: Scheduled Monument (No. 15203) CONDITION: Generally unsatisfactory with major localised problems Scheduled Monument (No. 15203) CONDITION: Generally unsatisfactory with major localised problems PRINCIPAL VULNERABUTY: OCCUPATION: Generally unsatisfactory with major localised problems PRINCIPAL VULNERABUTY: Scrub / tree growth TREND: Declining	DESIGNATION:	Scheduled Monument (No. 15112)	CONDITION:	Generally satisfactory but with significant localised problems		
Round cairn 1.175km WSW of East Castick Farm, North Hill DESIGNATION: Scheduled Monument (No. 15156) CONDITION: Generally unsatisfactory with major localised problems PRINCIPAL VULNERABILITY: SCRUB / tree growth ROUND CAIR CAIR CAIR CAIR CAIR CAIR CAIR CAIR	PRINCIPAL VULNERABILITY:	Scrub / tree growth	TREND:	Declining		
DESIGNATION: Scheduled Monument (No. 15156) CONDITION: Generally unsatisfactory with major localised problems PRINCIPAL WULNERABILITY: Scrub / tree growth TREND: Declining OWNERSHIP: Private CONTACT: Phil McMahon 0117 975 0699 SITE NAME: Round cairn 617m ENE of Trewortha Farm, North Hill DESIGNATION: Scheduled Monument (No. 15104) CONDITION: Generally unsatisfactory with major localised problems PRINCIPAL WULNERABILITY: Scrub / tree growth TREND: Declining OWNERSHIP: Private CONTACT: Phil McMahon 0117 975 0699 SITE NAME: Round cairn 750m ENE of Trewortha Farm, North Hill DESIGNATION: Scheduled Monument (No. 15100) CONDITION: Generally satisfactory but with significant localised problems PRINCIPAL WULNERABILITY: Scrub / tree growth TREND: Declining OWNERSHIP: Private CONTACT: Phil McMahon 0117 975 0699 SITE NAME: Round cairn 800m WSW of Tolcarne Farm, North Hill DESIGNATION: Scheduled Monument (No. 15203) CONDITION: Generally unsatisfactory with major localised problems PRINCIPAL WULNERABILITY: Scrub / tree growth TREND: Declining OWNERSHIP: Private CONTACT: Phil McMahon 0117 975 0699	OWNERSHIP:	Private	CONTACT:	Phil McMahon 0117 975 0699		
With major localised problems PRINCIPAL VULNERABILITY: Scrub / tree growth TREND: Declining OWNERSHIP: Private CONTACT: Phil McMahon 0117 975 0699 SITE NAME: Round cairn 617m ENE of Trewortha Farm, North Hill DESIGNATION: Scheduled Monument (No. 15104) CONDITION: Generally unsatisfactory with major localised problems PRINCIPAL VULNERABILITY: Scrub / tree growth TREND: Declining OWNERSHIP: Private CONTACT: Phil McMahon 0117 975 0699 SITE NAME: Round cairn 750m ENE of Trewortha Farm, North Hill DESIGNATION: Scheduled Monument (No. 15100) CONDITION: Generally satisfactory but with significant localised problems PRINCIPAL VULNERABILITY: Scrub / tree growth TREND: Declining OWNERSHIP: Private CONTACT: Phil McMahon 0117 975 0699 SITE NAME: Round cairn 800m WSW of Tolcarne Farm, North Hill DESIGNATION: Scheduled Monument (No. 15203) CONDITION: Generally unsatisfactory with major localised problems PRINCIPAL VULNERABILITY: Scrub / tree growth TREND: Declining DESIGNATION: Scheduled Monument (No. 15203) CONDITION: Generally unsatisfactory with major localised problems PRINCIPAL VULNERABILITY: Scrub / tree growth TREND: Declining DESIGNATION: Scheduled Monument (No. 15203) CONDITION: Generally unsatisfactory with major localised problems PRINCIPAL VULNERABILITY: Scrub / tree growth TREND: Declining	SITE NAME:	Round cairn 1.175km WSW of East Castion	ck Farm, North Hill	I		
PRINCIPAL VULNERABILITY: Scrub / tree growth Private Round cairn 617m ENE of Trewortha Farm, North Hill DESIGNATION: Scheduled Monument (No. 15104) Scheduled Monument (No. 15104) Declining OWNERSHIP: Private Scrub / tree growth TREND: Declining OWNERSHIP: Private Round cairn 750m ENE of Trewortha Farm, North Hill DESIGNATION: Scheduled Monument (No. 15100) STE NAME: Round cairn 750m ENE of Trewortha Farm, North Hill DESIGNATION: Scheduled Monument (No. 15100) Declining OWNERSHIP: Private Round cairn 800m WSW of Tolcarne Farm, North Hill DESIGNATION: Scheduled Monument (No. 15203) CONDITION: Generally unsatisfactory but with significant localised problems PRINCIPAL VULNERABILITY: Declining OWNERSHIP: Round cairn 800m WSW of Tolcarne Farm, North Hill DESIGNATION: Scheduled Monument (No. 15203) CONDITION: Generally unsatisfactory with major localised problems PRINCIPAL VULNERABILITY: Scrub / tree growth TREND: Declining Declining	DESIGNATION:	Scheduled Monument (No. 15156)	CONDITION:	, ,		
Round cairn 617m ENE of Trewortha Farm, North Hill DESIGNATION: Scheduled Monument (No. 15104) CONDITION: Scheduled Monument (No. 15104) CONDITION: Scrub / tree growth TREND: Declining OWNERSHIP: Private Round cairn 750m ENE of Trewortha Farm, North Hill DESIGNATION: Scheduled Monument (No. 15100) CONDITION: Generally unsatisfactory with major localised problems Private Round cairn 750m ENE of Trewortha Farm, North Hill DESIGNATION: Scheduled Monument (No. 15100) CONDITION: Generally satisfactory but with significant localised problems PRINCIPAL VULNERABILITY: Scrub / tree growth TREND: Declining Private Round cairn 800m WSW of Tolcarne Farm, North Hill DESIGNATION: Scheduled Monument (No. 15203) CONDITION: Generally unsatisfactory with major localised problems PRINCIPAL VULNERABILITY: Scheduled Monument (No. 15203) CONDITION: Generally unsatisfactory with major localised problems PRINCIPAL VULNERABILITY: Scrub / tree growth TREND: Declining	DDINICIDAL VI II NIEDADII ITV.	Scrub / tree growth	TRENID:			
Scheduled Monument (No. 15104) CONDITION: Generally unsatisfactory with major localised problems PRINCIPAL VULNERABILITY: Scrub / tree growth TREND: Declining CONTACT: Phil McMahon 0117 975 0699 SITE NAME: Round cairn 750m ENE of Trewortha Farm, North Hill DESIGNATION: Scheduled Monument (No. 15100) CONDITION: Generally satisfactory but with significant localised problems PRINCIPAL VULNERABILITY: Scrub / tree growth TREND: Declining Devinate Round cairn 800m WSW of Tolcarne Farm, North Hill DESIGNATION: Scheduled Monument (No. 15203) CONDITION: Generally unsatisfactory with major localised problems PRINCIPAL VULNERABILITY: Scrub / tree growth TREND: Declining Designation: Generally unsatisfactory with major localised problems PRINCIPAL VULNERABILITY: Scrub / tree growth TREND: Declining						
DESIGNATION: Scheduled Monument (No. 15104) CONDITION: Generally unsatisfactory with major localised problems PRINCIPAL VULNERABILITY: Scrub / tree growth TREND: Declining CONTACT: Phil McMahon 0117 975 0699 SITE NAME: Round cairn 750m ENE of Trewortha Farm, North Hill DESIGNATION: Scheduled Monument (No. 15100) CONDITION: Generally satisfactory but with significant localised problems PRINCIPAL VULNERABILITY: Scrub / tree growth TREND: Declining OWNERSHIP: Private Round cairn 800m WSW of Tolcarne Farm, North Hill DESIGNATION: Scheduled Monument (No. 15203) CONDITION: Generally unsatisfactory with major localised problems PRINCIPAL VULNERABILITY: Scrub / tree growth TREND: Declining Declining		D 1 1 17 ENE 17				
with major localised problems PRINCIPAL VULNERABILITY: Scrub / tree growth TREND: Declining OWNERSHIP: Private CONTACT: Phil McMahon 0117 975 0699 Round cairn 750m ENE of Trewortha Farm, North Hill DESIGNATION: Scheduled Monument (No. 15100) CONDITION: Generally satisfactory but with significant localised problems PRINCIPAL VULNERABILITY: Scrub / tree growth TREND: Declining OWNERSHIP: Private CONTACT: Phil McMahon 0117 975 0699 SITE NAME: Round cairn 800m WSW of Tolcarne Farm, North Hill DESIGNATION: Scheduled Monument (No. 15203) CONDITION: Generally unsatisfactory with major localised problems PRINCIPAL VULNERABILITY: Scrub / tree growth TREND: Declining			•			
Round cairn 750m ENE of Trewortha Farm, North Hill DESIGNATION: Scheduled Monument (No. 15100) Scheduled Monument (No. 15100) CONDITION: Generally satisfactory but with significant localised problems PRINCIPAL VULNERABILITY: Scrub / tree growth TREND: Declining OWNERSHIP: Private Round cairn 800m WSW of Tolcarne Farm, North Hill DESIGNATION: Scheduled Monument (No. 15203) CONDITION: Generally unsatisfactory with major localised problems PRINCIPAL VULNERABILITY: Scrub / tree growth TREND: Declining	DESIGNATION:	Scheduled Monument (No. 15104)	CONDITION:	·		
Round cairn 750m ENE of Trewortha Farm, North Hill DESIGNATION: Scheduled Monument (No. 15100) CONDITION: Generally satisfactory but with significant localised problems PRINCIPAL VULNERABILITY: Scrub / tree growth TREND: Declining OWNERSHIP: Private CONTACT: Phil McMahon 0117 975 0699 SITE NAME: Round cairn 800m WSW of Tolcarne Farm, North Hill DESIGNATION: Scheduled Monument (No. 15203) CONDITION: Generally unsatisfactory with major localised problems PRINCIPAL VULNERABILITY: Scrub / tree growth TREND: Declining	PRINCIPAL VULNERABILITY:	Scrub / tree growth	TREND:	9		
Scheduled Monument (No. 15100) CONDITION: Generally satisfactory but with significant localised problems PRINCIPAL VULNERABILITY: Scrub / tree growth TREND: Declining Development (No. 15100) Round cairn 800m WSW of Tolcarne Farm, North Hill DESIGNATION: Scheduled Monument (No. 15203) CONDITION: Generally unsatisfactory with major localised problems PRINCIPAL VULNERABILITY: Scrub / tree growth TREND: Declining	OWNERSHIP:	Private	CONTACT:	Phil McMahon 0117 975 0699		
but with significant localised problems PRINCIPAL VULNERABILITY: Scrub / tree growth TREND: Declining Declining Declining Declining OWNERSHIP: Private Round cairn 800m WSW of Tolcarne Farm, North Hill DESIGNATION: Scheduled Monument (No. 15203) CONDITION: Generally unsatisfactory with major localised problems PRINCIPAL VULNERABILITY: Scrub / tree growth TREND: Declining	SITE NAME:	Round cairn 750m ENE of Trewortha Farm, North Hill				
PRINCIPAL VULNERABILITY: Scrub / tree growth TREND: Declining OWNERSHIP: Private CONTACT: Phil McMahon 0117 975 0699 SITE NAME: Round cairn 800m WSW of Tolcarne Farm, North Hill DESIGNATION: Scheduled Monument (No. 15203) CONDITION: Generally unsatisfactory with major localised problems PRINCIPAL VULNERABILITY: Scrub / tree growth TREND: Declining	DESIGNATION:	Scheduled Monument (No. 15100)	CONDITION:	, ,		
Private CONTACT: Phil McMahon 0117 975 0699 Round cairn 800m WSW of Tolcarne Farm, North Hill DESIGNATION: Scheduled Monument (No. 15203) CONDITION: Generally unsatisfactory with major localised problems PRINCIPAL VULNERABILITY: Scrub / tree growth TREND: Declining	PRINCIPAL VULNERABILITY:	Scrub / tree growth	TREND:			
DESIGNATION: Scheduled Monument (No. 15203) CONDITION: Generally unsatisfactory with major localised problems PRINCIPAL VULNERABILITY: Scrub / tree growth TREND: Declining	OWNERSHIP:	-	CONTACT:	Phil McMahon 0117 975 0699		
with major localised problems PRINCIPAL VULNERABILITY: Scrub / tree growth TREND: Declining	SITE NAME:	Round cairn 800m WSW of Tolcarne Farm, North Hill				
PRINCIPAL VULNERABILITY: Scrub / tree growth TREND: Declining	DESIGNATION:	Scheduled Monument (No. 15203)	CONDITION:	·		
-	PRINCIPAL VULNERABILITY:	Scrub / tree growth	TREND:			
		-				

- A Immediate risk of further rapid deterioration or loss of fabric; no solution agreed.

 Immediate risk of further rapid deterioration or loss of fabric; solution agreed but not yet implemented.
- C Slow decay; no solution agreed.
- D Slow decay; solution agreed but not yet implemented.
- E Under repair or in fair to good repair, but no user identified; or under threat of vacancy with no obvious new user (applicable only to buildings capable of beneficial use).
- F Repair scheme in progress and (where applicable) end use or user identified; functionally redundant buildings with new use agreed but not yet implemented.

SITE NAME:	Round cairn 910m WSW of Tolcarne Farm	n, North Hill	
DESIGNATION:	Scheduled Monument (No. 15204)	CONDITION:	Generally unsatisfactory with major localised problems
PRINCIPAL VULNERABILITY:	Scrub / tree growth	TREND:	Declining
DWNERSHIP:	Private	CONTACT:	Phil McMahon 0117 975 0699
SITE NAME:	Round cairn with central cist 1.05km east	of Trewortha Farm	ı, North Hill
DESIGNATION:	Scheduled Monument (No. 15099)	CONDITION:	Generally satisfactory but with significant localised problems
PRINCIPAL VULNERABILITY:	Scrub / tree growth	TREND:	Declining
DWNERSHIP:	Private	CONTACT:	Phil McMahon 0117 975 0699
SITE NAME:	Round cairn with central cist 1km ENE of	Trewortha Farm, N	North Hill
DESIGNATION:	Scheduled Monument (No. 15097)	CONDITION:	Generally satisfactory but with significant localised problems
PRINCIPAL VULNERABILITY:	Scrub / tree growth	TREND:	Declining
OWNERSHIP:	Private	CONTACT:	Phil McMahon 0117 975 0699
SITE NAME:	Round cairn with central cist 970m ENE c	of Trewortha Farm,	North Hill
DESIGNATION:	Scheduled Monument (No. 15098)	CONDITION:	Generally satisfactory
SESIGI V (IIOI V.	Seriodation Frontierre (146, 13676)	CONDITION.	but with significant localised problems
PRINCIPAL VULNERABILITY:	Scrub / tree growth	TREND:	Declining
DWNERSHIP:	Private	CONTACT:	Phil McMahon 0117 975 0699
SITE NAME:	Round cairn with double orthostatic kerb	and cist 497m sou	
SITE NAME: DESIGNATION:	Round cairn with double orthostatic kerb Scheduled Monument (No. 15110)	and cist 497m sou	th east of Trewortha Farm, North Hill Generally satisfactory
	Scheduled Monument (No. 15110)		th east of Trewortha Farm, North Hill
DESIGNATION:		CONDITION:	th east of Trewortha Farm, North Hill Generally satisfactory but with significant localised problems
DESIGNATION: PRINCIPAL VULNERABILITY:	Scheduled Monument (No. 15110) Scrub / tree growth	CONDITION: TREND: CONTACT:	th east of Trewortha Farm, North Hill Generally satisfactory but with significant localised problems Declining Phil McMahon 0117 975 0699
DESIGNATION: PRINCIPAL VULNERABILITY: DWNERSHIP:	Scheduled Monument (No. 15110) Scrub / tree growth Private	CONDITION: TREND: CONTACT:	th east of Trewortha Farm, North Hill Generally satisfactory but with significant localised problems Declining Phil McMahon 0117 975 0699 Hill Generally satisfactory
DESIGNATION: PRINCIPAL VULNERABILITY: DWNERSHIP: SITE NAME:	Scheduled Monument (No. 15110) Scrub / tree growth Private Stone hut circle 1.225km WSW of East Ca	CONDITION: TREND: CONTACT: astick Farm, North	th east of Trewortha Farm, North Hill Generally satisfactory but with significant localised problems Declining Phil McMahon 0117 975 0699 Hill Generally satisfactory
DESIGNATION: PRINCIPAL VULNERABILITY: DWNIERSHIP: SITE NAME: DESIGNATION:	Scheduled Monument (No. 15110) Scrub / tree growth Private Stone hut circle 1.225km WSW of East Ca	CONDITION: TREND: CONTACT: astick Farm, North CONDITION:	th east of Trewortha Farm, North Hill Generally satisfactory but with significant localised problems Declining Phil McMahon 0117 975 0699 Hill Generally satisfactory but with significant localised problems
DESIGNATION: PRINCIPAL VULNERABILITY: DWNERSHIP: SITE NAME: DESIGNATION: PRINCIPAL VULNERABILITY:	Scheduled Monument (No. 15110) Scrub / tree growth Private Stone hut circle 1.225km WSW of East Ca Scheduled Monument (No. 15154) Scrub / tree growth	CONDITION: TREND: CONTACT: astick Farm, North CONDITION: TREND: CONTACT:	th east of Trewortha Farm, North Hill Generally satisfactory but with significant localised problems Declining Phill McMahon 0117 975 0699 Hill Generally satisfactory but with significant localised problems Declining Phill McMahon 0117 975 0699
DESIGNATION: PRINCIPAL VULNERABILITY: DWNERSHIP: DESIGNATION: PRINCIPAL VULNERABILITY: DWNERSHIP: DWNERSHIP:	Scheduled Monument (No. 15110) Scrub / tree growth Private Stone hut circle 1.225km WSW of East Ca Scheduled Monument (No. 15154) Scrub / tree growth Private Stone hut circle 1.34km south west of East	CONDITION: TREND: CONTACT: astick Farm, North CONDITION: TREND: CONTACT:	th east of Trewortha Farm, North Hill Generally satisfactory but with significant localised problems Declining Phil McMahon 0117 975 0699 Hill Generally satisfactory but with significant localised problems Declining Phil McMahon 0117 975 0699 orth Hill
DESIGNATION: PRINCIPAL VULNERABILITY: DWNERSHIP: DESIGNATION: PRINCIPAL VULNERABILITY: DWNERSHIP: DESIGNATION: SITE NAME: DESIGNATION:	Scheduled Monument (No. 15110) Scrub / tree growth Private Stone hut circle 1.225km WSW of East Ca Scheduled Monument (No. 15154) Scrub / tree growth Private Stone hut circle 1.34km south west of East Scheduled Monument (No. 15116)	CONDITION: TREND: CONTACT: astick Farm, North CONDITION: TREND: CONTACT: St Castick Farm, No	th east of Trewortha Farm, North Hill Generally satisfactory but with significant localised problems Declining Phil McMahon 0117 975 0699 Hill Generally satisfactory but with significant localised problems Declining Phil McMahon 0117 975 0699 orth Hill Generally unsatisfactory with major localised problems
DESIGNATION: PRINCIPAL VULNERABILITY: DWNERSHIP: DESIGNATION: PRINCIPAL VULNERABILITY: DWNERSHIP: DESIGNATION: PRINCIPAL VULNERABILITY:	Scheduled Monument (No. 15110) Scrub / tree growth Private Stone hut circle 1.225km WSW of East Case Scheduled Monument (No. 15154) Scrub / tree growth Private Stone hut circle 1.34km south west of East Scheduled Monument (No. 15116) Scrub / tree growth	CONDITION: TREND: CONTACT: astick Farm, North CONDITION: TREND: CONTACT: St Castick Farm, No CONDITION: TREND:	th east of Trewortha Farm, North Hill Generally satisfactory but with significant localised problems Declining Phill McMahon 0117 975 0699 Hill Generally satisfactory but with significant localised problems Declining Phill McMahon 0117 975 0699 orth Hill Generally unsatisfactory with major localised problems Declining
DESIGNATION: PRINCIPAL VULNERABILITY: DWNERSHIP: DESIGNATION: PRINCIPAL VULNERABILITY: DWNERSHIP: DESIGNATION: SITE NAME: DESIGNATION:	Scheduled Monument (No. 15110) Scrub / tree growth Private Stone hut circle 1.225km WSW of East Ca Scheduled Monument (No. 15154) Scrub / tree growth Private Stone hut circle 1.34km south west of East Scheduled Monument (No. 15116)	CONDITION: TREND: CONTACT: astick Farm, North CONDITION: TREND: CONTACT: St Castick Farm, No	th east of Trewortha Farm, North Hill Generally satisfactory but with significant localised problems Declining Phil McMahon 0117 975 0699 Hill Generally satisfactory but with significant localised problems Declining Phil McMahon 0117 975 0699 orth Hill Generally unsatisfactory with major localised problems
DESIGNATION: PRINCIPAL VULNERABILITY: DWNERSHIP: DESIGNATION: PRINCIPAL VULNERABILITY: DWNERSHIP: DESIGNATION: PRINCIPAL VULNERABILITY:	Scheduled Monument (No. 15110) Scrub / tree growth Private Stone hut circle 1.225km WSW of East Case Scheduled Monument (No. 15154) Scrub / tree growth Private Stone hut circle 1.34km south west of East Scheduled Monument (No. 15116) Scrub / tree growth	CONDITION: TREND: CONTACT: astick Farm, North CONDITION: TREND: CONTACT: St Castick Farm, No CONDITION: TREND: CONTACT:	th east of Trewortha Farm, North Hill Generally satisfactory but with significant localised problems Declining Phill McMahon 0117 975 0699 Hill Generally satisfactory but with significant localised problems Declining Phil McMahon 0117 975 0699 orth Hill Generally unsatisfactory with major localised problems Declining Phil McMahon 0117 975 0699
DESIGNATION: PRINCIPAL VULNERABILITY: DWNERSHIP: DESIGNATION: PRINCIPAL VULNERABILITY: DWNERSHIP: DESIGNATION: PRINCIPAL VULNERABILITY: DWNERSHIP: DESIGNATION: PRINCIPAL VULNERABILITY: DWNERSHIP:	Scheduled Monument (No. 15110) Scrub / tree growth Private Stone hut circle 1.225km WSW of East Cascard Control (No. 15154) Scrub / tree growth Private Stone hut circle 1.34km south west of East Scheduled Monument (No. 15116) Scrub / tree growth Private	CONDITION: TREND: CONTACT: astick Farm, North CONDITION: TREND: CONTACT: St Castick Farm, No CONDITION: TREND: CONTACT:	th east of Trewortha Farm, North Hill Generally satisfactory but with significant localised problems Declining Phill McMahon 0117 975 0699 Hill Generally satisfactory but with significant localised problems Declining Phil McMahon 0117 975 0699 orth Hill Generally unsatisfactory with major localised problems Declining Phil McMahon 0117 975 0699
DESIGNATION: PRINCIPAL VULNERABILITY: DWNERSHIP: DESIGNATION: PRINCIPAL VULNERABILITY: DWNERSHIP: DESIGNATION: PRINCIPAL VULNERABILITY: DWNERSHIP: DESIGNATION: PRINCIPAL VULNERABILITY: DWNERSHIP: DWNERSHIP:	Scheduled Monument (No. 15110) Scrub / tree growth Private Stone hut circle 1.225km WSW of East Case Scheduled Monument (No. 15154) Scrub / tree growth Private Stone hut circle 1.34km south west of East Scheduled Monument (No. 15116) Scrub / tree growth Private Stone hut circle 1.35km south west of East Scheduled Monument (No. 15116)	CONDITION: TREND: CONTACT: astick Farm, North CONDITION: TREND: CONTACT: St Castick Farm, No CONDITION: TREND: CONTACT:	th east of Trewortha Farm, North Hill Generally satisfactory but with significant localised problems Declining Phil McMahon 0117 975 0699 Hill Generally satisfactory but with significant localised problems Declining Phil McMahon 0117 975 0699 orth Hill Generally unsatisfactory with major localised problems Declining Phil McMahon 0117 975 0699 orth Hill Generally unsatisfactory with major localised problems Declining Phil McMahon 0117 975 0699

- A Immediate risk of further rapid deterioration or loss of fabric; no solution agreed.

 B Immediate risk of further rapid deterioration or loss of fabric; solution agreed but not yet implemented.
- C Slow decay; no solution agreed.
- D Slow decay; solution agreed but not yet implemented.
- E Under repair or in fair to good repair, but no user identified; or under threat of vacancy with no obvious new user (applicable only to buildings capable of beneficial use).
- F Repair scheme in progress and (where applicable) end use or user identified; functionally redundant buildings with new use agreed but not yet implemented.

SITE NAME:	Stone hut circle 1.365km south west of Ea	ast Castick Farm, N	lorth Hill
DESIGNATION:	Scheduled Monument (No. 15114)	CONDITION:	Generally unsatisfactory with major localised problems
PRINCIPAL VULNERABILITY:	Scrub / tree growth	TREND:	Declining
OWNERSHIP:	Private	CONTACT:	Phil McMahon 0117 975 0699
SITE NAME:	Stone hut circle 1.37km south west of Eas	st Castick Farm, No	orth Hill
DESIGNATION:	Scheduled Monument (No. 15117)	CONDITION:	Generally unsatisfactory with major localised problems
PRINCIPAL VULNERABILITY:	Scrub / tree growth	TREND:	Declining
OWNERSHIP:	Private	CONTACT:	Phil McMahon 0117 975 0699
SITE NAME:	Stone hut circle 758m north east of Trewo	ortha Farm, North	Hill
DESIGNATION:	Scheduled Monument (No. 15219)	CONDITION:	Generally unsatisfactory with major localised problems
PRINCIPAL VULNERABILITY:	Scrub / tree growth	TREND:	Declining
OWNERSHIP:	Private	CONTACT:	Phil McMahon 0117 975 0699
TITE NIAME.	Stone hut circle with concentric annexe I	4km south west o	f Fast Castick Farm North Hill
SITE NAME:			,
DESIGNATION:	Scheduled Monument (No. 15115)	CONDITION:	Generally unsatisfactory
DDINICIDAL VI JUNIED A DU 1774	Scrub / tree growth	TDENE	with major localised problems Declining
RINCIPAL VULNERABILITY: WNERSHIP:	Private	TREND: CONTACT:	Phil McMahon 0117 975 0699
ITE NAME:	Three adjoining Prehistoric linear boundar 687m south west of Nodmans Bowda Far		
DESIGNATION:	Scheduled Monument (No. 15144)	CONDITION:	Generally unsatisfactory with major localised problems
PRINCIPAL VULNERABILITY:	Scrub / tree growth	TREND:	Declining
OWNERSHIP:	Private	CONTACT:	Phil McMahon 0117 975 0699
SITE NAME:	Three round cairns 578m ENE of Trewort	ha Farm, North Hi	II
DESIGNATION:	Scheduled Monument (No. 15106)	CONDITION:	Generally unsatisfactory
			with major localised problems
PRINCIPAL VULNERABILITY:	Scrub / tree growth	TREND:	Declining
OWNERSHIP:	Private	CONTACT:	Phil McMahon 0117 975 0699
ITE NAME:	Three stone hut circles 1.055km ENE of T	rewortha Farm, No	orth Hill
DESIGNATION:	Scheduled Monument (No. 15217)	CONDITION:	Generally unsatisfactory with major localised problems
PRINCIPAL VULNERABILITY:	Scrub / tree growth	TREND:	Declining
DWNERSHIP:	Private	CONTACT:	Phil McMahon 0117 975 0699
SITE NAME:	Three stone hut circles 1.06km north east	t of Trewortha Farr	n, North Hill
DESIGNATION:	Scheduled Monument (No. 15120)	CONDITION:	Generally unsatisfactory with major localised problems
PRINCIPAL VULNERABILITY:	Scrub / tree growth	TREND:	Declining
	Private	CONTRACT	Phil McMahon 0117 975 0699
OWNERSHIP:	rrivate	CONTACT:	FIIII 1 1CI 1al 1011 01 17 373 0633

- A Immediate risk of further rapid deterioration or loss of fabric; no solution agreed.

 B Immediate risk of further rapid deterioration or loss of fabric; solution agreed but not yet implemented.
- C Slow decay; no solution agreed.
- D Slow decay; solution agreed but not yet implemented.
- E Under repair or in fair to good repair, but no user identified; or under threat of vacancy with no obvious new user (applicable only to buildings capable of beneficial use).
- F Repair scheme in progress and (where applicable) end use or user identified; functionally redundant buildings with new use agreed but not yet implemented.

CA LB/LBs NP RPG SM/SMs UA WHS

SITE NAME:	Two round cairns 557m ENE of Treworths	a Farm, North Hill	
DESIGNATION:	Scheduled Monument (No. 15107)	CONDITION:	Generally unsatisfactory with major localised problems
PRINCIPAL VULNERABILITY:	Scrub / tree growth	TREND:	Declining
OWNERSHIP:	Private	CONTACT:	Phil McMahon 0117 975 0699
SITE NAME:	Two stone hut circles 1.035km ENE of Tre	ewortha Farm, Nor	th Hill
DESIGNATION:	Scheduled Monument (No. 15218)	CONDITION:	Generally unsatisfactory with major localised problems
PRINCIPAL VULNERABILITY:	Scrub / tree growth	TREND:	Declining
OWNERSHIP:	Private	CONTACT:	Phil McMahon 0117 975 0699
SITE NAME:	Two stone hut circles and adjacent Prehist 575m west of West Berriow Farm, North		I
DESIGNATION:	Scheduled Monument (No. 15143)	CONDITION:	Generally unsatisfactory with major localised problems
PRINCIPAL VULNERABILITY:	Scrub / tree growth	TREND:	Declining
OWNERSHIP:	Private	CONTACT:	Phil McMahon 0117 975 0699
SITE NAME:	Unenclosed hut circle settlement and adja 800m SSE of Trewortha Farm, North Hill	cent Prehistoric lin	ear boundary
DESIGNATION:	Scheduled Monument (No. 15133)	CONDITION:	Generally unsatisfactory with major localised problems
			Б ::
PRINCIPAL VULNERABILITY:	Scrub / tree growth	TREND:	Declining
PRINCIPAL VULNERABILITY: OWNERSHIP:	Scrub / tree growth Private	TREND: CONTACT:	Declining Phil McMahon 0117 975 0699
		CONTACT:	Phil McMahon 0117 975 0699
OWNERSHIP:	Private	CONTACT:	Phil McMahon 0117 975 0699
OWNERSHIP: SITE NAME: DESIGNATION:	Private Unenclosed hut circle settlement incorpor	contact:	Phil McMahon 0117 975 0699 875m ENE of Trewortha Farm, North Hil Generally satisfactory but with significant localised problems Declining
OWNERSHIP: SITE NAME:	Private Unenclosed hut circle settlement incorpore Scheduled Monument (No. 15108)	contact: rating a small cairn condition:	Phil McMahon 0117 975 0699 875m ENE of Trewortha Farm, North Hil Generally satisfactory but with significant localised problems
OWNERSHIP: SITE NAME: DESIGNATION: PRINCIPAL VULNERABILITY: OWNERSHIP:	Private Unenclosed hut circle settlement incorpor Scheduled Monument (No. 15108) Scrub / tree growth	CONTACT: rating a small cairn CONDITION: TREND: CONTACT: acent enclosure an	Phil McMahon 0117 975 0699 875m ENE of Trewortha Farm, North Hil Generally satisfactory but with significant localised problems Declining Phil McMahon 0117 975 0699
OWNERSHIP: SITE NAME: DESIGNATION: PRINCIPAL VULNERABILITY: OWNERSHIP: SITE NAME:	Private Unenclosed hut circle settlement incorpor Scheduled Monument (No. 15108) Scrub / tree growth Private Unenclosed hut circle settlement with adja	CONTACT: rating a small cairn CONDITION: TREND: CONTACT: acent enclosure an	Phil McMahon 0117 975 0699 875m ENE of Trewortha Farm, North Hil Generally satisfactory but with significant localised problems Declining Phil McMahon 0117 975 0699
DWNERSHIP: DESIGNATION: PRINCIPAL VULNERABILITY: DWNERSHIP: SITE NAME: DESIGNATION:	Unenclosed hut circle settlement incorpor Scheduled Monument (No. 15108) Scrub / tree growth Private Unenclosed hut circle settlement with adji 1.41km south west of East Castick Farm, N	CONTACT: rating a small cairn CONDITION: TREND: CONTACT: acent enclosure an North Hill	Phil McMahon 0117 975 0699 875m ENE of Trewortha Farm, North Hil Generally satisfactory but with significant localised problems Declining Phil McMahon 0117 975 0699 d linear boundary Generally unsatisfactory with major localised problems Declining
OWNERSHIP: SITE NAME: DESIGNATION: PRINCIPAL VULNERABILITY: OWNERSHIP: DESIGNATION: PRINCIPAL VULNERABILITY:	Unenclosed hut circle settlement incorport Scheduled Monument (No. 15108) Scrub / tree growth Private Unenclosed hut circle settlement with adj 1.41km south west of East Castick Farm, N Scheduled Monument (No. 15118)	CONTACT: rating a small cairn CONDITION: TREND: CONTACT: acent enclosure and North Hill CONDITION:	Phil McMahon 0117 975 0699 875m ENE of Trewortha Farm, North Hil Generally satisfactory but with significant localised problems Declining Phil McMahon 0117 975 0699 d linear boundary Generally unsatisfactory with major localised problems
OWNERSHIP: SITE NAME: DESIGNATION: PRINCIPAL VULNERABILITY: OWNERSHIP: DESIGNATION: PRINCIPAL VULNERABILITY: OWNERSHIP:	Unenclosed hut circle settlement incorport Scheduled Monument (No. 15108) Scrub / tree growth Private Unenclosed hut circle settlement with adjult.41km south west of East Castick Farm, No. 15118) Scheduled Monument (No. 15118)	CONTACT: rating a small cairn CONDITION: TREND: CONTACT: acent enclosure an North Hill CONDITION: TREND: CONTACT:	Phil McMahon 0117 975 0699 875m ENE of Trewortha Farm, North Hil Generally satisfactory but with significant localised problems Declining Phil McMahon 0117 975 0699 d linear boundary Generally unsatisfactory with major localised problems Declining Phil McMahon 0117 975 0699
OWNERSHIP: SITE NAME: DESIGNATION: PRINCIPAL VULNERABILITY: OWNERSHIP: DESIGNATION: PRINCIPAL VULNERABILITY: OWNERSHIP: SITE NAME:	Unenclosed hut circle settlement incorpored Scheduled Monument (No. 15108) Scrub / tree growth Private Unenclosed hut circle settlement with adjultalkm south west of East Castick Farm, No. 15118) Scheduled Monument (No. 15118) Scrub / tree growth Private Unenclosed hut circle settlement with incomplete in the settlement with the settlement with the settlement with the sett	CONTACT: rating a small cairn CONDITION: TREND: CONTACT: acent enclosure an North Hill CONDITION: TREND: CONTACT:	Phil McMahon 0117 975 0699 875m ENE of Trewortha Farm, North Hil Generally satisfactory but with significant localised problems Declining Phil McMahon 0117 975 0699 d linear boundary Generally unsatisfactory with major localised problems Declining Phil McMahon 0117 975 0699
OWNERSHIP: DESIGNATION: PRINCIPAL VULNERABILITY: OWNERSHIP: DESIGNATION: PRINCIPAL VULNERABILITY: OWNERSHIP: DESIGNATION: DESIGNATION:	Unenclosed hut circle settlement incorpored Scheduled Monument (No. 15108) Scrub / tree growth Private Unenclosed hut circle settlement with adjultalkm south west of East Castick Farm, North Scheduled Monument (No. 15118) Scrub / tree growth Private Unenclosed hut circle settlement with incorporate west of Wardbrook Farm, North History (No. 15118)	CONTACT: rating a small cairn CONDITION: TREND: CONTACT: acent enclosure and North Hill CONDITION: TREND: CONTACT: contact: orporated enclosure	Phil McMahon 0117 975 0699 875m ENE of Trewortha Farm, North Hil Generally satisfactory but with significant localised problems Declining Phil McMahon 0117 975 0699 d linear boundary Generally unsatisfactory with major localised problems Declining Phil McMahon 0117 975 0699 Te 1.5km Generally unsatisfactory with major localised problems Declining Declining
DWNERSHIP: DESIGNATION: PRINCIPAL VULNERABILITY: DWNERSHIP: DESIGNATION: PRINCIPAL VULNERABILITY: DWNERSHIP: DESIGNATION: PRINCIPAL VULNERABILITY: DESIGNATION:	Unenclosed hut circle settlement incorpored Scheduled Monument (No. 15108) Scrub / tree growth Private Unenclosed hut circle settlement with adjul.41km south west of East Castick Farm, Nous Scheduled Monument (No. 15118) Scrub / tree growth Private Unenclosed hut circle settlement with inconorth west of Wardbrook Farm, North His Scheduled Monument (No. 15132)	CONTACT: rating a small cairn CONDITION: TREND: CONTACT: acent enclosure an North Hill CONDITION: TREND: CONTACT: orporated enclosure ill CONDITION:	Phil McMahon 0117 975 0699 875m ENE of Trewortha Farm, North Hil Generally satisfactory but with significant localised problems Declining Phil McMahon 0117 975 0699 d linear boundary Generally unsatisfactory with major localised problems Declining Phil McMahon 0117 975 0699 re 1.5km Generally unsatisfactory with major localised problems
OWNERSHIP: SITE NAME: DESIGNATION: PRINCIPAL VULNERABILITY: OWNERSHIP: DESIGNATION: PRINCIPAL VULNERABILITY: OWNERSHIP: DESIGNATION: PRINCIPAL VULNERABILITY: OWNERSHIP: DESIGNATION: PRINCIPAL VULNERABILITY: OWNERSHIP:	Unenclosed hut circle settlement incorpored Scheduled Monument (No. 15108) Scrub / tree growth Private Unenclosed hut circle settlement with adjul.41km south west of East Castick Farm, North Private Scheduled Monument (No. 15118) Scrub / tree growth Private Unenclosed hut circle settlement with inconorth west of Wardbrook Farm, North Hill Scheduled Monument (No. 15132) Scrub / tree growth	CONTACT: rating a small cairn CONDITION: TREND: CONTACT: acent enclosure an North Hill CONDITION: TREND: CONTACT: orporated enclosure ill CONDITION: TREND: CONDITION: TREND: CONTACT:	Phil McMahon 0117 975 0699 875m ENE of Trewortha Farm, North Hil Generally satisfactory but with significant localised problems Declining Phil McMahon 0117 975 0699 d linear boundary Generally unsatisfactory with major localised problems Declining Phil McMahon 0117 975 0699 Te 1.5km Generally unsatisfactory with major localised problems Declining Declining
OWNERSHIP: SITE NAME: DESIGNATION: PRINCIPAL VULNERABILITY: OWNERSHIP: DESIGNATION: PRINCIPAL VULNERABILITY: OWNERSHIP: DESIGNATION: PRINCIPAL VULNERABILITY: OWNERSHIP: DESIGNATION: PRINCIPAL VULNERABILITY: OWNERSHIP:	Unenclosed hut circle settlement incorpored Scheduled Monument (No. 15108) Scrub / tree growth Private Unenclosed hut circle settlement with adjul.41km south west of East Castick Farm, Nous Scheduled Monument (No. 15118) Scrub / tree growth Private Unenclosed hut circle settlement with inconorth west of Wardbrook Farm, North Hill Scheduled Monument (No. 15132) Scrub / tree growth Private	CONTACT: rating a small cairn CONDITION: TREND: CONTACT: acent enclosure an North Hill CONDITION: TREND: CONTACT: orporated enclosure ill CONDITION: TREND: CONDITION: TREND: CONTACT:	Phil McMahon 0117 975 0699 875m ENE of Trewortha Farm, North Hil Generally satisfactory but with significant localised problems Declining Phil McMahon 0117 975 0699 d linear boundary Generally unsatisfactory with major localised problems Declining Phil McMahon 0117 975 0699 Te 1.5km Generally unsatisfactory with major localised problems Declining Declining
OWNERSHIP: SITE NAME: DESIGNATION: PRINCIPAL VULNERABILITY:	Unenclosed hut circle settlement incorpored Scheduled Monument (No. 15108) Scrub / tree growth Private Unenclosed hut circle settlement with adjultable of Last Castick Farm, Nous Scheduled Monument (No. 15118) Scrub / tree growth Private Unenclosed hut circle settlement with inconorth west of Wardbrook Farm, North Hill Scheduled Monument (No. 15132) Scrub / tree growth Private Three barrows 550m ENE of Cansford, O	CONTACT: rating a small cairn CONDITION: TREND: CONTACT: acent enclosure an North Hill CONDITION: TREND: CONTACT: orporated enclosure ill CONDITION: TREND: CONTACT:	Phil McMahon 0117 975 0699 875m ENE of Trewortha Farm, North Hil Generally satisfactory but with significant localised problems Declining Phil McMahon 0117 975 0699 d linear boundary Generally unsatisfactory with major localised problems Declining Phil McMahon 0117 975 0699 re 1.5km Generally unsatisfactory with major localised problems Declining Phil McMahon 0117 975 0699 Generally unsatisfactory with major localised problems Declining Phil McMahon 0117 975 0699

- A Immediate risk of further rapid deterioration or loss of fabric; no solution agreed.

 B Immediate risk of further rapid deterioration or loss of fabric; solution agreed but not yet implemented.
- C Slow decay; no solution agreed.
- D Slow decay; solution agreed but not yet implemented.
- E Under repair or in fair to good repair, but no user identified; or under threat of vacancy with no obvious new user (applicable only to buildings capable of beneficial use).
- F Repair scheme in progress and (where applicable) end use or user identified; functionally redundant buildings with new use agreed but not yet implemented.

NOTE: NOTE: If the priority category has changed since the 2009 register, the previous category is given in brackets.

ABBREVIATIONS

SITE NAME:	Roundago, hut circle and field system on Castallack Carn, Paul				
DESIGNATION:	Scheduled Monument (No. CO807)	CONDITION:	Generally satisfactory but with significant localised problems		
PRINCIPAL VULNERABILITY:	Scrub / tree growth	TREND:	Stable		
OWNERSHIP:	Private	CONTACT:	Phil McMahon 0117 975 0699		
SITE NAME:	Bake Rings later prehistoric-Roman round	with attached enc	losure and outwork, Pelynt		
DESIGNATION:	Scheduled Monument (No. 15008)	CONDITION:	Extensive significant problems i.e. under plough, collapse		
PRINCIPAL VULNERABILITY:	Arable ploughing	TREND:	Declining		
OWNERSHIP:	Private	CONTACT:	Phil McMahon 0117 975 0699		
SITE NAME:	Group of three round barrows north of H	endra, Pelynt			
DESIGNATION:	Scheduled Monument (No. CO559)	CONDITION:	Generally satisfactory but with significant localised problems		
PRINCIPAL VULNERABILITY:	Arable ploughing	TREND:	Declining		
OWNERSHIP:	Private	CONTACT:	Phil McMahon 0117 975 0699		
SITE NAME:	Hall Rings, Pelynt				
DESIGNATION:	Scheduled Monument (No. CO105)	CONDITION:	Extensive significant problems i.e. under plough, collapse		
PRINCIPAL VULNERABILITY:	Arable ploughing	TREND:	Declining		
OWNERSHIP:	Private	CONTACT:	Phil McMahon 0117 975 0699		
SITE NAME:	Ten barrows south of Wilton Mill, Pelynt				
DESIGNATION:	Scheduled Monument (No. CO409)	CONDITION:	Generally unsatisfactory with major localised problems		
PRINCIPAL VULNERABILITY:	Arable ploughing	TREND:	Declining		
OWNERSHIP:	Private	CONTACT:	Phil McMahon 0117 975 0699		
SITE NAME:	Clapper Bridge, Quethiock				
DESIGNATION:	Scheduled Monument (No. CO368)	CONDITION:	Generally satisfactory but with significant localised problems		
PRINCIPAL VULNERABILITY:	Extensive vehicle damage/erosion	TREND:	Declining		
OWNERSHIP:	Local Authority	CONTACT:	Phil McMahon 0117 975 0699		
SITE NAME:	D-Day landing craft maintenance site, 170n	n north of Saltash	Pier, Saltash		
DESIGNATION:	Scheduled Monument (No. 15557)	CONDITION:	Generally satisfactory but with significant localised problems		
PRINCIPAL VULNERABILITY:	Moderate visitor erosion	TREND:	Declining		
OWNERSHIP:	Local Authority	CONTACT:	Phil McMahon 0117 975 0699		
SITE NAME:	Caer Bran, Sancreed				
DESIGNATION:	Scheduled Monument (No. CO98)	CONDITION:	Generally unsatisfactory with major localised problems		
PRINCIPAL VULNERABILITY:	Scrub / tree growth	TREND:	Improving		
OWNERSHIP:	Private	CONTACT:	Phil McMahon 0117 975 0699		

- A Immediate risk of further rapid deterioration or loss of fabric; no solution agreed.

 B Immediate risk of further rapid deterioration or loss of fabric; solution agreed but not yet implemented.
- C Slow decay; no solution agreed.
- D Slow decay; solution agreed but not yet implemented.
- E Under repair or in fair to good repair, but no user identified; or under threat of vacancy with no obvious new user (applicable only to buildings capable of beneficial use).

with major localised problems PRINCIPAL VULNERABILITY: Scrub / tree growth TREND: Declining OWNERSHIP: Private CONTACT: Phil McMahon 0117 975 0699 SITE NAME: Goldherring British village, Sancreed
With major localised problems PRINCIPAL VULNERABILITY: Scrub / tree growth TREND: Declining OWNERSHIP: Private CONTACT: Phil McMahon 0117 975 0699 SITE NAME: Goldherring British village, Sancreed DESIGNATION: Scheduled Monument (No. CO263) CONDITION: Extensive significant problems i.e. under plough, collapse PRINCIPAL VULNERABILITY: Scrub / tree growth TREND: Declining
PRINCIPAL VULNERABILITY: Scrub / tree growth TREND: Declining CONTACT: Phil McMahon 0117 975 0699 SITE NAME: Goldherring British village, Sancreed DESIGNATION: Scheduled Monument (No. CO263) CONDITION: Extensive significant problems i.e. under plough, collapse PRINCIPAL VULNERABILITY: Scrub / tree growth TREND: Declining
Private CONTACT: Phil McMahon 0117 975 0699 Goldherring British village, Sancreed DESIGNATION: Scheduled Monument (No. CO263) CONDITION: Extensive significant problems i.e. under plough, collapse PRINCIPAL VULNERABILITY: Scrub / tree growth TREND: Declining
DESIGNATION: Scheduled Monument (No. CO263) CONDITION: Extensive significant problems i.e. under plough, collapse PRINCIPAL VULNERABILITY: Scrub / tree growth TREND: Declining
DESIGNATION: Scheduled Monument (No. CO263) CONDITION: Extensive significant problems i.e. under plough, collapse PRINCIPAL VULNERABILITY: Scrub / tree growth TREND: Declining
i.e. under plough, collapse PRINCIPAL VULNERABILITY: Scrub / tree growth TREND: Declining
D' 1
OWNERSHIP: Private CONTACT: Phil McMahon 0117 975 0699
Hut circle north of Botrea, Sancreed
DESIGNATION: Scheduled Monument (No. CO365) CONDITION: Generally unsatisfactory with major localised problems
PRINCIPAL VULNERABILITY: Scrub / tree growth TREND: Stable
OWNERSHIP: Private CONTACT: Phil McMahon 0117 975 0699
Hut circles and field system on north west edge of Boswens Common, Sancreed
DESIGNATION: Scheduled Monument (No. CO1091) condition: Generally satisfactory but with significant localised pro
PRINCIPAL VULNERABILITY: Scrub / tree growth TREND: Stable
OWNERSHIP: Private CONTACT: Phil McMahon 0117 975 0699
SITE NAME: Bolster Bank, St Agnes
DESIGNATION: Scheduled Monument (No. 29669) CONDITION: Generally satisfactory but with minor localised proble
PRINCIPAL VULNERABILITY: Arable clipping trend: Stable
OWNERSHIP: Private CONTACT: Phil McMahon 0117 975 0699
Wheal Kitty 20th century tin processing works, St Agnes
DESIGNATION: Scheduled Monument (No. 35823) CONDITION: Generally unsatisfactory with major localised problems
PRINCIPAL VULNERABILITY: Deterioration – in need of management TREND: Declining
OWNERSHIP: Private CONTACT: Phil McMahon 0117 975 0699
SITE NAME: Promontory fort and Civil War battery, Little Dennis Head, St Anthony-in-Meneage
DESIGNATION: Scheduled Monument (No. CO437) condition: Generally unsatisfactory with major localised problems
PRINCIPAL VULNERABILITY: Scrub / tree growth TREND: Declining
ownership: Private contact: Phil McMahon 0117 975 0699
SITE NAME: Black Head promontory fort, St Austell Bay
Black Head promontory fort, St Austell Bay DESIGNATION: Scheduled Monument (No. CO520) CONDITION: Generally unsatisfactory with major localised problems
designation: Scheduled Monument (No. CO520) condition: Generally unsatisfactory

- A Immediate risk of further rapid deterioration or loss of fabric; no solution agreed.

 B Immediate risk of further rapid deterioration or loss of fabric; solution agreed but not yet implemented.
- C Slow decay; no solution agreed.
- D Slow decay; solution agreed but not yet implemented.
- E Under repair or in fair to good repair, but no user identified; or under threat of vacancy with no obvious new user (applicable only to buildings capable of beneficial use).
- F Repair scheme in progress and (where applicable) end use or user identified; functionally redundant buildings with new use agreed but not yet implemented.

CA LB/LBs NP RPG SM/SMs UA WHS

SITE NAME:	Deserted Village of Garrow, St Breward		
DESIGNATION:	Scheduled Monument (No. 36059)	CONDITION:	Generally unsatisfactory with major localised problems
PRINCIPAL VULNERABILITY:	Scrub / tree growth	TREND:	Improving
OWNERSHIP:	Private	CONTACT:	Phil McMahon 0117 975 0699
SITE NAME:	Camp 900yds (820m) south east of St Bur	yan village, St Bury	ran
DESIGNATION:	Scheduled Monument (No. CO373)	CONDITION:	Extensive significant problems i.e. under plough, collapse
PRINCIPAL VULNERABILITY:	Arable ploughing	TREND:	Declining
OWNERSHIP:	Private	CONTACT:	Phil McMahon 0117 975 0699
SITE NAME:	Round barrow 200yds (180m) north of the	e Merry Maidens, S	St Buryan
DESIGNATION:	Scheduled Monument (No. CO669)	CONDITION:	Generally unsatisfactory with major localised problems
PRINCIPAL VULNERABILITY:	Scrub / tree growth	TREND:	Declining
OWNERSHIP:	Private	CONTACT:	Phil McMahon 0117 975 0699
SITE NAME:	Earlier Prehistoric hillfort, adjacent round cairn with incorporated shelter, and tor cairn on Tregarrick Tor, St Cleer		
DESIGNATION:	Scheduled Monument (No. 15088)	CONDITION:	Generally satisfactory but with significant localised problems
PRINCIPAL VULNERABILITY:	Plant growth	TREND:	Improving
OWNERSHIP:	Private	CONTACT:	Phil McMahon 0117 975 0699
SITE NAME:	Embanked platform cairn with central mou	ınd 375m north w	est of Trewalla Farm, St Cleer
site name: Designation:	Embanked platform cairn with central mou	and 375m north w	Generally satisfactory
designation:	Scheduled Monument (No. 15063)	CONDITION:	Generally satisfactory but with minor localised problems
DESIGNATION: PRINCIPAL VULNERABILITY:	Scheduled Monument (No. 15063) Scrub / tree growth	CONDITION:	Generally satisfactory but with minor localised problems Declining
DESIGNATION: PRINCIPAL VULNERABILITY:	Scheduled Monument (No. 15063)	CONDITION:	Generally satisfactory but with minor localised problems
DESIGNATION: PRINCIPAL VULNERABILITY: OWNERSHIP:	Scheduled Monument (No. 15063) Scrub / tree growth	CONDITION: TREND: CONTACT:	Generally satisfactory but with minor localised problems Declining Phil McMahon 0117 975 0699
DESIGNATION: PRINCIPAL VULNERABILITY: OWNERSHIP: SITE NAME:	Scheduled Monument (No. 15063) Scrub / tree growth Private Kerbed platform cairn with kerbed central Scheduled Monument (No. 15054)	CONDITION: TREND: CONTACT:	Generally satisfactory but with minor localised problems Declining Phil McMahon 0117 975 0699
DESIGNATION: PRINCIPAL VULNERABILITY: OWNERSHIP: SITE NAME: DESIGNATION:	Scheduled Monument (No. 15063) Scrub / tree growth Private Kerbed platform cairn with kerbed central Scheduled Monument (No. 15054) Vandalism	CONDITION: TREND: CONTACT: mound and outer	Generally satisfactory but with minor localised problems Declining Phil McMahon 0117 975 0699 bank 600m east of Trewalla Farm, St Clee Generally satisfactory but with significant localised problems Stable
DESIGNATION: PRINCIPAL VULNERABILITY: DWNERSHIP: SITE NAME: DESIGNATION: PRINCIPAL VULNERABILITY:	Scheduled Monument (No. 15063) Scrub / tree growth Private Kerbed platform cairn with kerbed central Scheduled Monument (No. 15054)	CONDITION: TREND: CONTACT: mound and outer CONDITION:	Generally satisfactory but with minor localised problems Declining Phil McMahon 0117 975 0699 bank 600m east of Trewalla Farm, St Clee Generally satisfactory but with significant localised problems
	Scheduled Monument (No. 15063) Scrub / tree growth Private Kerbed platform cairn with kerbed central Scheduled Monument (No. 15054) Vandalism	CONDITION: TREND: CONTACT: mound and outer CONDITION: TREND: CONTACT:	Generally satisfactory but with minor localised problems Declining Phil McMahon 0117 975 0699 bank 600m east of Trewalla Farm, St Clee Generally satisfactory but with significant localised problems Stable Phil McMahon 0117 975 0699
DESIGNATION: PRINCIPAL VULNERABILITY: OWNERSHIP: SITE NAME: DESIGNATION: PRINCIPAL VULNERABILITY: OWNERSHIP: SITE NAME:	Scheduled Monument (No. 15063) Scrub / tree growth Private Kerbed platform cairn with kerbed central Scheduled Monument (No. 15054) Vandalism Private	CONDITION: TREND: CONTACT: mound and outer CONDITION: TREND: CONTACT:	Generally satisfactory but with minor localised problems Declining Phil McMahon 0117 975 0699 bank 600m east of Trewalla Farm, St Clee Generally satisfactory but with significant localised problems Stable Phil McMahon 0117 975 0699
DESIGNATION: PRINCIPAL VULNERABILITY: OWNERSHIP: SITE NAME: DESIGNATION: PRINCIPAL VULNERABILITY: OWNERSHIP: SITE NAME: DESIGNATION:	Scheduled Monument (No. 15063) Scrub / tree growth Private Kerbed platform cairn with kerbed central Scheduled Monument (No. 15054) Vandalism Private Platform cairn with central mound 760m E	CONDITION: TREND: CONTACT: mound and outer CONDITION: TREND: CONTACT:	Generally satisfactory but with minor localised problems Declining Phil McMahon 0117 975 0699 bank 600m east of Trewalla Farm, St Clee Generally satisfactory but with significant localised problems Stable Phil McMahon 0117 975 0699 arm, St Cleer Generally satisfactory
DESIGNATION: PRINCIPAL VULNERABILITY: DWNERSHIP: DESIGNATION: PRINCIPAL VULNERABILITY: DWNERSHIP: DESIGNATION: PRINCIPAL VULNERABILITY: DESIGNATION:	Scheduled Monument (No. 15063) Scrub / tree growth Private Kerbed platform cairn with kerbed central Scheduled Monument (No. 15054) Vandalism Private Platform cairn with central mound 760m E Scheduled Monument (No. 15059)	CONDITION: TREND: CONTACT: mound and outer CONDITION: TREND: CONTACT: ESE of Lambadla Fa	Generally satisfactory but with minor localised problems Declining Phil McMahon 0117 975 0699 bank 600m east of Trewalla Farm, St Clee Generally satisfactory but with significant localised problems Stable Phil McMahon 0117 975 0699 rm, St Cleer Generally satisfactory but with significant localised problems
DESIGNATION: PRINCIPAL VULNERABILITY: OWNERSHIP: SITE NAME: DESIGNATION: PRINCIPAL VULNERABILITY: OWNERSHIP:	Scheduled Monument (No. 15063) Scrub / tree growth Private Kerbed platform cairn with kerbed central Scheduled Monument (No. 15054) Vandalism Private Platform cairn with central mound 760m E Scheduled Monument (No. 15059) Plant growth	CONDITION: TREND: CONTACT: mound and outer CONDITION: TREND: CONTACT: ESE of Lambadla Fa CONDITION: TREND: CONTACT:	Generally satisfactory but with minor localised problems Declining Phil McMahon 0117 975 0699 bank 600m east of Trewalla Farm, St Clee Generally satisfactory but with significant localised problems Stable Phil McMahon 0117 975 0699 rm, St Cleer Generally satisfactory but with significant localised problems Stable Phil McMahon 0117 975 0699
DESIGNATION: PRINCIPAL VULNERABILITY: OWNERSHIP: SITE NAME: DESIGNATION: PRINCIPAL VULNERABILITY: OWNERSHIP: DESIGNATION: PRINCIPAL VULNERABILITY: OWNERSHIP: SITE NAME: OWNERSHIP:	Scheduled Monument (No. 15063) Scrub / tree growth Private Kerbed platform cairn with kerbed central Scheduled Monument (No. 15054) Vandalism Private Platform cairn with central mound 760m E Scheduled Monument (No. 15059) Plant growth Private	CONDITION: TREND: CONTACT: mound and outer CONDITION: TREND: CONTACT: ESE of Lambadla Fa CONDITION: TREND: CONTACT:	Generally satisfactory but with minor localised problems Declining Phil McMahon 0117 975 0699 bank 600m east of Trewalla Farm, St Clee Generally satisfactory but with significant localised problems Stable Phil McMahon 0117 975 0699 rm, St Cleer Generally satisfactory but with significant localised problems Stable Phil McMahon 0117 975 0699
DESIGNATION: PRINCIPAL VULNERABILITY: OWNERSHIP: DESIGNATION: PRINCIPAL VULNERABILITY: OWNERSHIP: DESIGNATION: PRINCIPAL VULNERABILITY: OWNERSHIP: OWNERSHIP:	Scheduled Monument (No. 15063) Scrub / tree growth Private Kerbed platform cairn with kerbed central Scheduled Monument (No. 15054) Vandalism Private Platform cairn with central mound 760m E Scheduled Monument (No. 15059) Plant growth Private Platform cairn with central mound 900m E	CONDITION: TREND: CONTACT: mound and outer CONDITION: TREND: CONTACT: ESE of Lambadla Fa CONDITION: TREND: CONTACT:	Generally satisfactory but with minor localised problems Declining Phil McMahon 0117 975 0699 bank 600m east of Trewalla Farm, St Clee Generally satisfactory but with significant localised problems Stable Phil McMahon 0117 975 0699 rm, St Cleer Generally satisfactory but with significant localised problems Stable Phil McMahon 0117 975 0699 rm, St Cleer Generally satisfactory but with significant localised problems Stable Phil McMahon 0117 975 0699

- A Immediate risk of further rapid deterioration or loss of fabric; no solution agreed.

 Immediate risk of further rapid deterioration or loss of fabric; solution agreed but not yet implemented.
- C Slow decay; no solution agreed.
- D Slow decay; solution agreed but not yet implemented.
- E Under repair or in fair to good repair, but no user identified; or under threat of vacancy with no obvious new user (applicable only to buildings capable of beneficial use).
- F Repair scheme in progress and (where applicable) end use or user identified; functionally redundant buildings with new use agreed but not yet implemented.

SITE NAME:	Prehistoric cist, cairns and cairnfield on no 570m north west of Smallacoombe Tor, St		
DESIGNATION:	Scheduled Monument (No. 15539)	CONDITION:	Generally satisfactory but with significant localised problems
PRINCIPAL VULNERABILITY:	Plant growth	TREND:	Stable
OWNERSHIP:	Private	CONTACT:	Phil McMahon 0117 975 0699
SITE NAME:	Prehistoric enclosure 325m west of Trewa	lla Farm, St Cleer	
DESIGNATION:	Scheduled Monument (No. 15090)	CONDITION:	Generally unsatisfactory with major localised problems
PRINCIPAL VULNERABILITY:	Plant growth	TREND:	Declining
OWNERSHIP:	Private	CONTACT:	Phil McMahon 0117 975 0699
SITE NAME:	Prehistoric enclosure and field system, two 350m south east of Sparretts Farm, St Cle		arts of a medieval field system
DESIGNATION:	Scheduled Monument (No. 15077)	CONDITION:	Generally unsatisfactory with major localised problems
PRINCIPAL VULNERABILITY:	Plant growth	TREND:	Declining
OWNERSHIP:	Private	CONTACT:	Phil McMahon 0117 975 0699
SITE NAME:	Prehistoric enclosure containing a stone hut circle and parts of a medieval field system, 500m south east of Sparretts Farm, St Cleer		
DESIGNATION:	Scheduled Monument (No. 15072)	CONDITION:	Generally satisfactory but with significant localised problems
PRINCIPAL VULNERABILITY:	Plant growth	TREND:	Stable
OWNERSHIP:	Private	CONTACT:	Phil McMahon 0117 975 0699
SITE NAME:	Prehistoric irregular aggregate field system 375m SSE of Sparretts Farm, St Cleer	with incorporated	d stone hut circles
DESIGNATION:	Scheduled Monument (No. 15122)	CONDITION:	Generally unsatisfactory with major localised problems
PRINCIPAL VULNERABILITY:	Plant growth	TREND:	Improving
OWNERSHIP:	Private	CONTACT:	Phil McMahon 0117 975 0699
SITE NAME:	Prehistoric irregular and regular aggregate field systems with incorporated stone hut circles 750m ENE of Siblyback Farm, St Cleer		incorporated stone hut circles
DESIGNATION:	Scheduled Monument (No. 15243)	CONDITION:	Generally unsatisfactory with major localised problems
PRINCIPAL VULNERABILITY:	Plant growth	TREND:	Declining
OWNERSHIP:	Private	CONTACT:	Phil McMahon 0117 975 0699
SITE NAME:	Prehistoric irregular and regular aggregate cairnfield and kerbed boulder 750m ESE o		
DESIGNATION:	Scheduled Monument (No. 15083)	CONDITION:	Generally unsatisfactory with major localised problems
PRINCIPAL VULNERABILITY:	Plant growth	TREND:	Improving
OWNERSHIP:	Private	CONTACT:	Phil McMahon 0117 975 0699

- A Immediate risk of further rapid deterioration or loss of fabric; no solution agreed.

 B Immediate risk of further rapid deterioration or loss of fabric; solution agreed but not yet implemented.
- C Slow decay; no solution agreed.
- D Slow decay; solution agreed but not yet implemented.
- E Under repair or in fair to good repair, but no user identified; or under threat of vacancy with no obvious new user (applicable only to buildings capable of beneficial use).
- F Repair scheme in progress and (where applicable) end use or user identified; functionally redundant buildings with new use agreed but not yet implemented.

CA LB/LBs NP RPG SM/SMs UA WHS

SITE NAME:	Prehistoric regular aggregate field system and an adjacent enclosure 550m WSW of		
DESIGNATION:	Scheduled Monument (No. 15095)	CONDITION:	Generally satisfactory but with significant localised problems
PRINCIPAL VULNERABILITY:	Plant growth	TREND:	Declining
OWNERSHIP:	Private	CONTACT:	Phil McMahon 0117 975 0699
SITE NAME:	Prehistoric to medieval settlements, field s with post-medieval boundary and railway		
DESIGNATION:	Scheduled Monument (No. 15538)	CONDITION:	Generally unsatisfactory with major localised problems
PRINCIPAL VULNERABILITY:	Forestry	TREND:	Improving
OWNERSHIP:	Private	CONTACT:	Phil McMahon 0117 975 0699
SITE NAME:	Prehistoric to post-medieval field systems, at Smallacoombe Parks and north eastern		
DESIGNATION:	Scheduled Monument (No. 15540)	CONDITION:	Generally satisfactory but with significant localised problems
PRINCIPAL VULNERABILITY:	Forestry	TREND:	Stable
OWNERSHIP:	Private	CONTACT:	Phil McMahon 0117 975 0699
SITE NAME:	Round cairn 450m east of Sparretts Farm,	St Cleer	
DESIGNATION:	Scheduled Monument (No. 15076)	CONDITION:	Generally unsatisfactory with major localised problems
PRINCIPAL VULNERABILITY:	Plant growth	TREND:	Improving
OWNERSHIP:	Private	CONTACT:	Phil McMahon 0117 975 0699
SITE NAME:	Round cairn 472m SSW of Caradon Hill s	ummit, St Cleer	
DESIGNATION:	Scheduled Monument (No. 15046)	CONDITION:	Generally unsatisfactory with major localised problems
PRINCIPAL VULNERABILITY:	Moderate vehicle damage/erosion	TREND:	Declining
OWNERSHIP:	Private	CONTACT:	Phil McMahon 0117 975 0699
SITE NAME:	Round cairn 480m SSW of Caradon Hill s	ummit, St Cleer	
DESIGNATION:	Scheduled Monument (No. 15047)	CONDITION:	Generally unsatisfactory with major localised problems
PRINCIPAL VULNERABILITY:	Vandalism	TREND:	Stable
OWNERSHIP:	Private	CONTACT:	Phil McMahon 0117 975 0699
SITE NAME:	Round cairn 525m east of Trewalla Farm, S	St Cleer	
DESIGNATION:	Scheduled Monument (No. 15174)	CONDITION:	Generally satisfactory but with significant localised problems
PRINCIPAL VULNERABILITY:	Plant growth	TREND:	Declining
OWNERSHIP:	Private	CONTACT:	Phil McMahon 0117 975 0699
SITE NAME:	Round cairn 527m SSW of Caradon Hill s	ummit, St Cleer	
DESIGNATION:	Scheduled Monument (No. 15048)	CONDITION:	Generally satisfactory but with minor localised problems
PRINCIPAL VULNERABILITY:	Plant growth	TREND:	Declining
			Phil McMahon 0117 975 0699

- A Immediate risk of further rapid deterioration or loss of fabric; no solution agreed.

 B Immediate risk of further rapid deterioration or loss of fabric; solution agreed but not yet implemented.
- C Slow decay; no solution agreed.
- D Slow decay; solution agreed but not yet implemented.
- E Under repair or in fair to good repair, but no user identified; or under threat of vacancy with no obvious new user (applicable only to buildings capable of beneficial use).
- F Repair scheme in progress and (where applicable) end use or user identified; functionally redundant buildings with new use agreed but not yet implemented.

SITE NAME:	Round cairn 557m SSW of Caradon Hill s	ummit, St Cleer	
DESIGNATION:	Scheduled Monument (No. 15049)	CONDITION:	Generally satisfactory but with significant localised problems
PRINCIPAL VULNERABILITY:	Moderate vehicle damage/erosion	TREND:	Declining
OWNERSHIP:	Private	CONTACT:	Phil McMahon 0117 975 0699
SITE NAME:	Round cairn 725m ESE of Trewalla Farm, S	t Cleer	
designation:	Scheduled Monument (No. 15169)	CONDITION:	Generally satisfactory but with significant localised problems
PRINCIPAL VULNERABILITY:	Plant growth	TREND:	Declining
OWNERSHIP:	Private	CONTACT:	Phil McMahon 0117 975 0699
SITE NAME:	Round cairn 740m SSW of Caradon Hill s	ummit, St Cleer	
DESIGNATION:	Scheduled Monument (No. 15052)	CONDITION:	Generally satisfactory but with minor localised problems
PRINCIPAL VULNERABILITY:	Plant growth	TREND:	Declining
OWNERSHIP:	Private	CONTACT:	Phil McMahon 0117 975 0699
SITE NAME:	Round cairn 800m ESE of Lambadla Farm,	St Cleer	
DESIGNATION:	Scheduled Monument (No. 15060)	CONDITION:	Generally satisfactory but with significant localised problems
PRINCIPAL VULNERABILITY:	Plant growth	TREND:	Improving
OWNERSHIP:	Private	CONTACT:	Phil McMahon 0117 975 0699
SITE NAME:	Round cairn 812m ESE of Trewalla Farm, S	it Cleer	
DESIGNATION:	Scheduled Monument (No. 15168)	CONDITION:	Generally satisfactory but with significant localised problems
PRINCIPAL VULNERABILITY:	Plant growth	TREND:	Declining
OWNERSHIP:	Private	CONTACT:	Phil McMahon 0117 975 0699
SITE NAME:	Round cairn 840m south east of Trewalla	Farm, St Cleer	
DESIGNATION:	Scheduled Monument (No. 15170)	CONDITION:	Generally satisfactory but with significant localised problems
PRINCIPAL VULNERABILITY:	Plant growth	TREND:	Declining
OWNERSHIP:	Private	CONTACT:	Phil McMahon 0117 975 0699
SITE NAME:	Round cairn and shelters 812m SSW of C	aradon Hill summit	t, St Cleer
DESIGNATION:	Scheduled Monument (No. 15051)	CONDITION:	Generally satisfactory but with significant localised problems
PRINCIPAL VULNERABILITY:	Public utilities	TREND:	Declining
OWNERSHIP:	Private	CONTACT:	Phil McMahon 0117 975 0699
SITE NAME:	Round cairn with peripheral berm 402m S	SSW of Caradon H	ill summit, St Cleer
DESIGNATION:	Scheduled Monument (No. 15045)	CONDITION:	Generally satisfactory but with significant localised problems
			but with significant localised problems
PRINCIPAL VULNERABILITY:	Moderate vehicle damage/erosion	TREND:	Declining

- A Immediate risk of further rapid deterioration or loss of fabric; no solution agreed.

 B Immediate risk of further rapid deterioration or loss of fabric; solution agreed but not yet implemented.
- C Slow decay; no solution agreed.
- D Slow decay; solution agreed but not yet implemented.
- E Under repair or in fair to good repair, but no user identified; or under threat of vacancy with no obvious new user (applicable only to buildings capable of beneficial use).
- F Repair scheme in progress and (where applicable) end use or user identified; functionally redundant buildings with new use agreed but not yet implemented.

SITE NAME:	South Caradon 19th century copper mine	St Cleer	
DESIGNATION:	Scheduled Monument (No. 15556)	CONDITION:	Generally unsatisfactory with major localised problems
PRINCIPAL VULNERABILITY:	Collapse	TREND:	Declining
OWNERSHIP:	Private	CONTACT:	Phil McMahon 0117 975 0699
SITE NAME:	Stone hut circle 425m south east of Sparre	etts Farm, St Cleer	
DESIGNATION:	Scheduled Monument (No. 15074)	CONDITION:	Generally satisfactory but with minor localised problems
PRINCIPAL VULNERABILITY:	Plant growth	TREND:	Improving
DWNERSHIP:	Private	CONTACT:	Phil McMahon 0117 975 0699
SITE NAME:	Stone hut circle 685m south east of Trewa	lla Farm, St Cleer	
DESIGNATION:	Scheduled Monument (No. 15165)	CONDITION:	Generally satisfactory but with significant localised problems
PRINCIPAL VULNERABILITY:	Plant growth	TREND:	Stable
OWNERSHIP:	Private	CONTACT:	Phil McMahon 0117 975 0699
SITE NAME:	Stone hut circle 750m ESE of Trewalla Farr	n, St Cleer	
DESIGNATION:	Scheduled Monument (No. 15166)	CONDITION:	Generally satisfactory but with significant localised problems
PRINCIPAL VULNERABILITY:	Plant growth	TREND:	Declining
OWNERSHIP:	Private	CONTACT:	Phil McMahon 0117 975 0699
SITE NAME:	Stone hut circle 800m ESE of Trewalla Farm	n, St Cleer	
DESIGNATION:	Scheduled Monument (No. 15167)	CONDITION:	Generally satisfactory but with significant localised problems
PRINCIPAL VULNERABILITY:	Plant growth	TREND:	Declining
OWNERSHIP:	Private	CONTACT:	Phil McMahon 0117 975 0699
SITE NAME:	Stone hut circle centred 460m ESE of Spar	retts Farm, St Cle	er
DESIGNATION:	Scheduled Monument (No. 15073)	CONDITION:	Generally satisfactory but with minor localised problems
PRINCIPAL VULNERABILITY:	Plant growth	TREND:	Improving
DWNERSHIP:	Private	CONTACT:	Phil McMahon 0117 975 0699
SITE NAME:	The Tinners' Dyke 160yds (150m) in length south of Hendergrove Wood, St Cleer		
DESIGNATION:	Scheduled Monument (No. CO605)	CONDITION:	Generally satisfactory but with significant localised problems
PRINCIPAL VULNERABILITY:	Arable ploughing	TREND:	Declining
	Private	CONTACT:	Phil McMahon 0117 975 0699
JVVINERSHIF:			
	Tor cairn with adjacent sub-rectangular hu	t 650m SSW of Ca	aradon Hill summit, St Cleer
SITE NAME:	•		
SITE NAME:	Tor cairn with adjacent sub-rectangular hu Scheduled Monument (No. 15050)	t 650m SSW of Ca	Generally satisfactory
SITE NAME: DESIGNATION:	Scheduled Monument (No. 15050)	CONDITION:	Generally satisfactory but with minor localised problems
OWNERSHIP: SITE NAME: DESIGNATION: PRINCIPAL VULNERABILITY: OWNERSHIP:	•		Generally satisfactory

- A Immediate risk of further rapid deterioration or loss of fabric; no solution agreed.

 Immediate risk of further rapid deterioration or loss of fabric; solution agreed but not yet implemented.
- C Slow decay; no solution agreed.
- D Slow decay; solution agreed but not yet implemented.
- E Under repair or in fair to good repair, but no user identified; or under threat of vacancy with no obvious new user (applicable only to buildings capable of beneficial use).
- F Repair scheme in progress and (where applicable) end use or user identified; functionally redundant buildings with new use agreed but not yet implemented.

SITE NAME:	Two adjacent stone hut circles 265m WN	W of Trewalla Farn	n, St Cleer
DESIGNATION:	Scheduled Monument (No. 15091)	CONDITION:	Generally unsatisfactory with major localised problems
PRINCIPAL VULNERABILITY:	Plant growth	TREND:	Declining
OWNERSHIP:	Private	CONTACT:	Phil McMahon 0117 975 0699
SITE NAME:	Two adjacent stone hut circles 290m west	of Trewalla Farm,	St Cleer
DESIGNATION:	Scheduled Monument (No. 15093)	CONDITION:	Generally unsatisfactory with major localised problems
PRINCIPAL VULNERABILITY:	Plant growth	TREND:	Declining
OWNERSHIP:	Private	CONTACT:	Phil McMahon 0117 975 0699
SITE NAME:	Two cairns 550m and 587m ENE of Trewa	lla Farm and two a	djacent small clearance cairns, St Cleer
DESIGNATION:	Scheduled Monument (No. 15055)	CONDITION:	Generally satisfactory but with significant localised problems
PRINCIPAL VULNERABILITY:	Vandalism	TREND:	Declining
OWNERSHIP:	Private	CONTACT:	Phil McMahon 0117 975 0699
SITE NAME:	Two platform cairns 750m and 785m east	of Sparretts Farm,	St Cleer
DESIGNATION:	Scheduled Monument (No. 15061)	CONDITION:	Generally satisfactory but with significant localised problems
PRINCIPAL VULNERABILITY:	Moderate vehicle damage/erosion	TREND:	Improving
OWNERSHIP:	Private	CONTACT:	Phil McMahon 0117 975 0699
SITE NAME:	Two round cairns 455m and 475m north v	west of Trewalla Fa	rm, St Cleer
DESIGNATION:	Scheduled Monument (No. 15062)	CONDITION:	Generally satisfactory but with minor localised problems
PRINCIPAL VULNERABILITY:	Scrub / tree growth	TREND:	Declining
OWNERSHIP:	Private	CONTACT:	Phil McMahon 0117 975 0699
SITE NAME:	Two stone hut circles and an adjoining Prehistoric boundary wall 470m east of Trewalla Farm, St Cle		
DESIGNATION:	Scheduled Monument (No. 15173)	CONDITION:	Generally unsatisfactory with major localised problems
PRINCIPAL VULNERABILITY:	Plant growth	TREND:	Declining
OWNERSHIP:	Private	CONTACT:	Phil McMahon 0117 975 0699
SITE NAME:	Round 340m north west of Tresawle Farm	ı, St Columb Major	
DESIGNATION:	Scheduled Monument (No. 32969)	CONDITION:	Extensive significant problems i.e. under plough, collapse
PRINCIPAL VULNERABILITY:	Arable ploughing	TREND:	Declining
OWNERSHIP:	Private	CONTACT:	Phil McMahon 0117 975 0699
SITE NAME:	Bury camp, St Dominick		
DESIGNATION:	Scheduled Monument (No. CO522)	CONDITION:	Generally satisfactory but with significant localised problems
PRINCIPAL VULNERABILITY:	Localised/limited stock erosion	TREND:	Declining
OWNERSHIP:	Private	CONTACT:	Phil McMahon 0117 975 0699

- A Immediate risk of further rapid deterioration or loss of fabric; no solution agreed.

 Immediate risk of further rapid deterioration or loss of fabric; solution agreed but not yet implemented.
- C Slow decay; no solution agreed.
- D Slow decay; solution agreed but not yet implemented.
- E Under repair or in fair to good repair, but no user identified; or under threat of vacancy with no obvious new user (applicable only to buildings capable of beneficial use).
- F Repair scheme in progress and (where applicable) end use or user identified; functionally redundant buildings with new use agreed but not yet implemented.

SITE NAME:	Warren's Barrow, St Erme		
DESIGNATION:	Scheduled Monument (No. 29681)	CONDITION:	Generally satisfactory but with significant localised problems
PRINCIPAL VULNERABILITY:	Scrub / tree growth	TREND:	Improving
OWNERSHIP:	Private	CONTACT:	Phil McMahon 0117 975 0699
SITE NAME:	Enclosures east of Gurlyn, St Erth		
DESIGNATION:	Scheduled Monument (No. CO1052)	CONDITION:	Extensive significant problems i.e. under plough, collapse
PRINCIPAL VULNERABILITY:	Arable ploughing	TREND:	Declining
OWNERSHIP:	Private	CONTACT:	Phil McMahon 0117 975 0699
SITE NAME:	Promontory fort north of village, St Gennys		
DESIGNATION:	Scheduled Monument (No. CO637)	CONDITION:	Generally unsatisfactory with major localised problems
PRINCIPAL VULNERABILITY:	Scrub / tree growth	TREND:	Declining
OWNERSHIP:	Private	CONTACT:	Phil McMahon 0117 975 0699
SITE NAME:	Gunpowder storage complex at Kennall Vale,	St Gluvias	
DESIGNATION:	Scheduled Monument (No. 15544)	CONDITION:	Generally unsatisfactory with major localised problems
PRINCIPAL VULNERABILITY:	Deterioration – in need of management	TREND:	Declining
OWNERSHIP:	Private	CONTACT:	Phil McMahon 0117 975 0699
SITE NAME:	Gunpowder works at Kennall Vale, St Gluvias		
DESIGNATION:	Scheduled Monument (No. 15541)	CONDITION:	Generally satisfactory but with significant localised problems
PRINCIPAL VULNERABILITY:	Scrub / tree growth	TREND:	Declining
OWNERSHIP:	Private	CONTACT:	Phil McMahon 0117 975 0699
SITE NAME:	Camp 500yds (460m) west of Trenance, St Isse	еу	
DESIGNATION:	Scheduled Monument (No. CO845)	CONDITION:	Generally satisfactory but with significant localised problems
PRINCIPAL VULNERABILITY:	Permitted development	TREND:	Declining
OWNERSHIP:	Private	CONTACT:	Phil McMahon 0117 975 0699
SITE NAME:	Tokenbury camp, St Ive		
DESIGNATION:	Scheduled Monument (No. CO419)	CONDITION:	Generally unsatisfactory with major localised problems
PRINCIPAL VULNERABILITY:	Extensive animal burrowing	TREND:	Declining
OWNERSHIP:	Private	CONTACT:	Phil McMahon 0117 975 0699
SITE NAME:	Hut circles, Higher Bussow, St Ives		
DESIGNATION:	Scheduled Monument (No. CO118)	CONDITION:	Generally unsatisfactory with major localised problems
PRINCIPAL VULNERABILITY:	Scrub / tree growth	TREND:	Declining
OWNERSHIP:	Private	CONTACT:	Phil McMahon 0117 975 0699

- A Immediate risk of further rapid deterioration or loss of fabric; no solution agreed.

 B Immediate risk of further rapid deterioration or loss of fabric; solution agreed but not yet implemented.
- C Slow decay; no solution agreed.
- D Slow decay; solution agreed but not yet implemented.
- E Under repair or in fair to good repair, but no user identified; or under threat of vacancy with no obvious new user (applicable only to buildings capable of beneficial use).

SITE NAME:	Whitesand Bay (or Tregonhawke) battery,	St John	
DESIGNATION:	Scheduled Monument (No. CO978)	CONDITION:	Generally unsatisfactory
			with major localised problems
PRINCIPAL VULNERABILITY:	Permitted development	TREND:	Declining
DWNERSHIP:	Private	CONTACT:	Phil McMahon 0117 975 0699
TE NAME:	Chambered barrow 100yds (90m) east of	Kerrow Farm, St Ju	ıst
DESIGNATION:	Scheduled Monument (No. CO786)	CONDITION:	Generally unsatisfactory
	` ,		with major localised problems
PRINCIPAL VULNERABILITY:	Scrub / tree growth	TREND:	Declining
OWNERSHIP:	Private	CONTACT:	Phil McMahon 0117 975 0699
ITE NAME:	Hut circles 50yds (45m) west of Carnyort	h Farm, St Just	
DESIGNATION:	Scheduled Monument (No. CO734)	CONDITION:	Generally unsatisfactory
	, ,		with major localised problems
PRINCIPAL VULNERABILITY:	Scrub / tree growth	TREND:	Declining
OWNERSHIP:	Private	CONTACT:	Phil McMahon 0117 975 0699
ITE NAME:	Round barrow 550yds (500m) north of Ch	nycarne, St Just	
DESIGNATION:	Scheduled Monument (No. CO872)	CONDITION:	Extensive significant problems
	,		i.e. under plough, collapse
RINCIPAL VULNERABILITY:	Arable ploughing	TREND:	Unknown
WNERSHIP:	Private	CONTACT:	Phil McMahon 0117 975 0699
ITE NAME:	Standing stone 200yds (180m) west of Chy	ycarne, St Just	
DESIGNATION:	Scheduled Monument (No. CO856)	CONDITION:	Unknown
PRINCIPAL VULNERABILITY:	Arable ploughing	TREND:	Unknown
DWNERSHIP:	Private	CONTACT:	Phil McMahon 0117 975 0699
ITE NAME:	Two barrows on Carn Bean 300yds (270m) NNE of Higher I	Botallack, St Just
DESIGNATION:	Scheduled Monument (No. CO737)	CONDITION	Generally unsatisfactory
	(. 15. 55 / 5.)	20.13.11.074	with major localised problems
PRINCIPAL VULNERABILITY:	Scrub / tree growth	TREND:	Stable
WNERSHIP:	Private	CONTACT:	Phil McMahon 0117 975 0699
ITE NAME:	Two barrows on Woon Gumpus Common	700yds (640m) N	NW of Boslow Farm, St Just
DESIGNIATION	Scheduled Monument (No. CO749)	CONDITION	Generally unsatisfactory
DESIGNATION:	Scrieduled Fioridinent (No. CO747)	CONDITION:	with major localised problems
RINCIPAL VULNERABILITY:	Scrub / tree growth	TREND:	Stable Stable
MINCIPAL VOLNERABILITY: DWNERSHIP:	Private	CONTACT:	Phil McMahon 0117 975 0699
THE GITTI	/ 1440	CONTACT.	161 1611011 0117 773 0077
TITE NAME:	Chapel enclosure 150yds (140m) south of	Trelease Farm, St I	Keverne
DESIGNATION:	Scheduled Monument (No. CO693)	CONDITION:	Extensive significant problems i.e. under plough, collapse
PRINCIPAL VULNERABILITY:	Other	TREND:	Declining
OWNERSHIP:	Private	CONTACT:	Phil McMahon 0117 975 0699

- A Immediate risk of further rapid deterioration or loss of fabric; no solution agreed.

 B Immediate risk of further rapid deterioration or loss of fabric; solution agreed but not yet implemented.
- C Slow decay; no solution agreed.
- D Slow decay; solution agreed but not yet implemented.
- E Under repair or in fair to good repair, but no user identified; or under threat of vacancy with no obvious new user (applicable only to buildings capable of beneficial use).
- F Repair scheme in progress and (where applicable) end use or user identified; functionally redundant buildings with new use agreed but not yet implemented.

ITE NAME:	Round barrow east of Trelan Plantation, St	Keverne	
DESIGNATION:	Scheduled Monument (No. CO569)	CONDITION:	Generally unsatisfactory with major localised problems
RINCIPAL VULNERABILITY:	Extensive stock erosion	TREND:	Declining
OWNERSHIP:	Private	CONTACT:	Phil McMahon 0117 975 0699
ITE NAME:	Cliff castle at Winecove Point, St Merryn		
designation:	Scheduled Monument (No. CO844)	CONDITION:	Generally satisfactory but with significant localised problems
RINCIPAL VULNERABILITY:	Coastal erosion	TREND:	Declining
DWNERSHIP:	Private	CONTACT:	Phil McMahon 0117 975 0699
ITE NAME:	Hut circle village 330yds (300m) west of W	/est Northwood F	arm, St Neot
designation:	Scheduled Monument (No. CO956)	CONDITION:	Generally unsatisfactory with major localised problems
RINCIPAL VULNERABILITY:	Scrub / tree growth	TREND:	Improving
DWNERSHIP:	Private	CONTACT:	Phil McMahon 0117 975 0699
ITE NAME:	Medieval homestead and fields on Redhill [Downs, St Neot	
DESIGNATION:	Scheduled Monument (No. CO401)	CONDITION:	Generally unsatisfactory with major localised problems
RINCIPAL VULNERABILITY:	Plant growth	TREND:	Declining
OWNERSHIP: ITE NAME:	Private Prehistoric field systems, enclosure, hut cirlonghouse and field system on Higher Lang		
	Prehistoric field systems, enclosure, hut cir	cles and rounds, w	rith adjacent medieval settlement, t Generally unsatisfactory
ITE NAME: DESIGNATION:	Prehistoric field systems, enclosure, hut circlonghouse and field system on Higher Lang Scheduled Monument (No. 15259)	cles and rounds, w don Farm, St Neo CONDITION:	rith adjacent medieval settlement, t Generally unsatisfactory with major localised problems
ITE NAME: DESIGNATION: RINCIPAL VULNERABILITY:	Prehistoric field systems, enclosure, hut cir longhouse and field system on Higher Lang Scheduled Monument (No. 15259) Scrub / tree growth	cles and rounds, we goon Farm, St Neo CONDITION: TREND:	Generally unsatisfactory with major localised problems Declining
ITE NAME: DESIGNATION:	Prehistoric field systems, enclosure, hut circlonghouse and field system on Higher Lang Scheduled Monument (No. 15259)	cles and rounds, w don Farm, St Neo CONDITION:	rith adjacent medieval settlement, t Generally unsatisfactory with major localised problems
ITE NAME: DESIGNATION: RINCIPAL VULNERABILITY:	Prehistoric field systems, enclosure, hut cir longhouse and field system on Higher Lang Scheduled Monument (No. 15259) Scrub / tree growth	cles and rounds, we don Farm, St Neo CONDITION: TREND: CONTACT:	Generally unsatisfactory with major localised problems Declining Phil McMahon 0117 975 0699 val settlement, field systems,
ITE NAME: DESIGNATION: RINCIPAL VULNERABILITY: DWNERSHIP: ITE NAME:	Prehistoric field systems, enclosure, hut circlonghouse and field system on Higher Lange Scheduled Monument (No. 15259) Scrub / tree growth Private Prehistoric settlements and field system with sy	cles and rounds, we don Farm, St Neo CONDITION: TREND: CONTACT:	Generally unsatisfactory with major localised problems Declining Phil McMahon 0117 975 0699 val settlement, field systems, , St Neot Generally unsatisfactory
ITE NAME: DESIGNATION: RINCIPAL VULNERABILITY: DWNERSHIP: ITE NAME: DESIGNATION:	Prehistoric field systems, enclosure, hut circlonghouse and field system on Higher Lang Scheduled Monument (No. 15259) Scrub / tree growth Private Prehistoric settlements and field system with boundaries and tin streamworks on the Broscheduled Monument (No. 15267)	cles and rounds, we don Farm, St Neo CONDITION: TREND: CONTACT: ith adjacent medie own Gelly Downs CONDITION:	Generally unsatisfactory with major localised problems Declining Phil McMahon 0117 975 0699 val settlement, field systems, St Neot Generally unsatisfactory with major localised problems
ITE NAME: DESIGNATION: RINCIPAL VULNERABILITY: DWNERSHIP: ITE NAME: DESIGNATION: RINCIPAL VULNERABILITY:	Prehistoric field systems, enclosure, hut circlonghouse and field system on Higher Lange Scheduled Monument (No. 15259) Scrub / tree growth Private Prehistoric settlements and field system with boundaries and tin streamworks on the Break Scheduled Monument (No. 15267) Scrub / tree growth	cles and rounds, we don Farm, St Neo CONDITION: TREND: CONTACT: ith adjacent medie own Gelly Downs CONDITION: TREND:	Generally unsatisfactory with major localised problems Declining Phil McMahon 0117 975 0699 val settlement, field systems, , St Neot Generally unsatisfactory with major localised problems Declining
ITE NAME: DESIGNATION: RINCIPAL VULNERABILITY: DWNERSHIP: ITE NAME: DESIGNATION:	Prehistoric field systems, enclosure, hut circlonghouse and field system on Higher Lang Scheduled Monument (No. 15259) Scrub / tree growth Private Prehistoric settlements and field system with boundaries and tin streamworks on the Broscheduled Monument (No. 15267)	cles and rounds, we don Farm, St Neo CONDITION: TREND: CONTACT: ith adjacent medie own Gelly Downs CONDITION:	Generally unsatisfactory with major localised problems Declining Phil McMahon 0117 975 0699 val settlement, field systems, St Neot Generally unsatisfactory with major localised problems
ITE NAME: DESIGNATION: RINCIPAL VULNERABILITY: DWNERSHIP: ITE NAME: DESIGNATION: RINCIPAL VULNERABILITY:	Prehistoric field systems, enclosure, hut circlonghouse and field system on Higher Lange Scheduled Monument (No. 15259) Scrub / tree growth Private Prehistoric settlements and field system with boundaries and tin streamworks on the Break Scheduled Monument (No. 15267) Scrub / tree growth	cles and rounds, we don Farm, St Neo CONDITION: TREND: CONTACT: ith adjacent medie own Gelly Downs CONDITION: TREND: CONTACT:	Generally unsatisfactory with major localised problems Declining Phil McMahon 0117 975 0699 val settlement, field systems, , St Neot Generally unsatisfactory with major localised problems Declining
ITE NAME: DESIGNATION: RINCIPAL VULNERABILITY: DWNERSHIP: DESIGNATION: RINCIPAL VULNERABILITY: DWNERSHIP:	Prehistoric field systems, enclosure, hut circlonghouse and field system on Higher Lange Scheduled Monument (No. 15259) Scrub / tree growth Private Prehistoric settlements and field system with boundaries and tin streamworks on the Break Scheduled Monument (No. 15267) Scrub / tree growth Private Round barrow on Goonzion Down, St New Scheduled Monument (No. CO672)	cles and rounds, we don Farm, St Neo CONDITION: TREND: CONTACT: ith adjacent medie own Gelly Downs CONDITION: TREND: CONTACT:	Generally unsatisfactory with major localised problems Declining Phil McMahon 0117 975 0699 val settlement, field systems, , St Neot Generally unsatisfactory with major localised problems Declining
ITE NAME: DESIGNATION: RINCIPAL VULNERABILITY: DWNERSHIP: ITE NAME: DESIGNATION: DWNERSHIP: DWNERSHIP:	Prehistoric field systems, enclosure, hut circlonghouse and field system on Higher Lange Scheduled Monument (No. 15259) Scrub / tree growth Private Prehistoric settlements and field system with boundaries and tin streamworks on the Break Scheduled Monument (No. 15267) Scrub / tree growth Private Round barrow on Goonzion Down, St New Scheduled Monument (No. CO672) Plant growth	cles and rounds, we don Farm, St Neo CONDITION: TREND: CONTACT: ith adjacent medie own Gelly Downs CONDITION: TREND: CONTACT:	Generally unsatisfactory with major localised problems Declining Phil McMahon 0117 975 0699 val settlement, field systems, St Neot Generally unsatisfactory with major localised problems Declining Phil McMahon 0117 975 0699 Generally satisfactory with major localised problems Declining Phil McMahon 0117 975 0699
ITE NAME: DESIGNATION: RINCIPAL VULNERABILITY: DWNERSHIP: DESIGNATION: RINCIPAL VULNERABILITY: DWNERSHIP: ITE NAME: DESIGNATION: DESIGNATION:	Prehistoric field systems, enclosure, hut circlonghouse and field system on Higher Lange Scheduled Monument (No. 15259) Scrub / tree growth Private Prehistoric settlements and field system with boundaries and tin streamworks on the Break Scheduled Monument (No. 15267) Scrub / tree growth Private Round barrow on Goonzion Down, St New Scheduled Monument (No. CO672)	cles and rounds, we don Farm, St Neo CONDITION: TREND: CONTACT: ith adjacent medie own Gelly Downs CONDITION: TREND: CONTACT:	Generally unsatisfactory with major localised problems Declining Phil McMahon 0117 975 0699 val settlement, field systems, St Neot Generally unsatisfactory with major localised problems Declining Phil McMahon 0117 975 0699 Generally satisfactory but with minor localised problems
ITE NAME: DESIGNATION: RINCIPAL VULNERABILITY: DWNERSHIP: ITE NAME: DESIGNATION: ITE NAME: DESIGNATION: ITE NAME: DESIGNATION: RINCIPAL VULNERABILITY: DESIGNATION:	Prehistoric field systems, enclosure, hut circlonghouse and field system on Higher Lange Scheduled Monument (No. 15259) Scrub / tree growth Private Prehistoric settlements and field system with boundaries and tin streamworks on the Break Scheduled Monument (No. 15267) Scrub / tree growth Private Round barrow on Goonzion Down, St New Scheduled Monument (No. CO672) Plant growth	cles and rounds, we don Farm, St Neo CONDITION: TREND: CONTACT: ith adjacent medie own Gelly Downs CONDITION: TREND: CONTACT: ot CONDITION: TREND: CONTACT:	Generally unsatisfactory with major localised problems Declining Phil McMahon 0117 975 0699 val settlement, field systems, St Neot Generally unsatisfactory with major localised problems Declining Phil McMahon 0117 975 0699 Generally satisfactory but with minor localised problems Declining Phil McMahon 0117 975 0699
ITE NAME: DESIGNATION: RINCIPAL VULNERABILITY: DWNERSHIP: ITE NAME: DESIGNATION: ITE NAME: DESIGNATION: ITE NAME: DESIGNATION: DESIGNATION: DESIGNATION: DESIGNATION: DESIGNATION:	Prehistoric field systems, enclosure, hut cirlonghouse and field system on Higher Lange Scheduled Monument (No. 15259) Scrub / tree growth Private Prehistoric settlements and field system with boundaries and tin streamworks on the Break Scheduled Monument (No. 15267) Scrub / tree growth Private Round barrow on Goonzion Down, St New Scheduled Monument (No. CO672) Plant growth Local Authority	cles and rounds, we don Farm, St Neo CONDITION: TREND: CONTACT: ith adjacent medie own Gelly Downs CONDITION: TREND: CONTACT: ot CONDITION: TREND: CONTACT:	Generally unsatisfactory with major localised problems Declining Phil McMahon 0117 975 0699 val settlement, field systems, St Neot Generally unsatisfactory with major localised problems Declining Phil McMahon 0117 975 0699 Generally satisfactory but with minor localised problems Declining Phil McMahon 0117 975 0699 t Neot Generally satisfactory
ITE NAME: DESIGNATION: RINCIPAL VULNERABILITY: DWNERSHIP: ITE NAME: DESIGNATION: ITE NAME: DESIGNATION: RINCIPAL VULNERABILITY: DWNERSHIP: DESIGNATION: RINCIPAL VULNERABILITY: DWNERSHIP: ITE NAME:	Prehistoric field systems, enclosure, hut cirlonghouse and field system on Higher Lang Scheduled Monument (No. 15259) Scrub / tree growth Private Prehistoric settlements and field system with boundaries and tin streamworks on the Britannian Scheduled Monument (No. 15267) Scrub / tree growth Private Round barrow on Goonzion Down, St New Scheduled Monument (No. CO672) Plant growth Local Authority Round cairn 1.062km south west of Higher	cles and rounds, we don Farm, St Neo CONDITION: TREND: CONTACT: ith adjacent medie own Gelly Downs CONDITION: TREND: CONTACT: ot CONDITION: TREND: CONTACT:	Generally unsatisfactory with major localised problems Declining Phil McMahon 0117 975 0699 val settlement, field systems, St Neot Generally unsatisfactory with major localised problems Declining Phil McMahon 0117 975 0699 Generally satisfactory but with minor localised problems Declining Phil McMahon 0117 975 0699

- A Immediate risk of further rapid deterioration or loss of fabric; no solution agreed.

 B Immediate risk of further rapid deterioration or loss of fabric; solution agreed but not yet implemented.
- C Slow decay; no solution agreed.
- D Slow decay; solution agreed but not yet implemented.
- E Under repair or in fair to good repair, but no user identified; or under threat of vacancy with no obvious new user (applicable only to buildings capable of beneficial use).
- F Repair scheme in progress and (where applicable) end use or user identified; functionally redundant buildings with new use agreed but not yet implemented.

ABBREVIATIONS

SITE NAME:	Round cairn 1.17km south west of Higher La	ngdon Farm, St	Neot
DESIGNATION:	Scheduled Monument (No. 15261)	CONDITION:	Generally satisfactory but with minor localised problems
PRINCIPAL VULNERABILITY:	Other	TREND:	Unknown
OWNERSHIP:	Private	CONTACT:	Phil McMahon 0117 975 0699
SITE NAME:	Wayside cross and cross base in St Stephen's	churchyard, 6m	south of the church, St Stephen-in-Brann
DESIGNATION:	Scheduled Monument (No. 31838)	CONDITION:	Generally unsatisfactory with major localised problems
PRINCIPAL VULNERABILITY:	Scrub / tree growth	TREND:	Declining
OWNERSHIP:	Private	CONTACT:	Phil McMahon 0117 975 0699
SITE NAME:	Bofarnel Downs round barrows, St Winnow		
DESIGNATION:	Scheduled Monument (No. CO446)	CONDITION:	Generally satisfactory but with significant localised problems
PRINCIPAL VULNERABILITY:	Extensive stock erosion	TREND:	Declining
OWNERSHIP:	Private	CONTACT:	Phil McMahon 0117 975 0699
SITE NAME:	Respryn Bridge, St Winnow		
DESIGNATION:	Scheduled Monument (No. CO63)	CONDITION:	Generally satisfactory but with significant localised problems
PRINCIPAL VULNERABILITY:	Limited/ localised vehicle damage/erosion	TREND:	Declining
OWNERSHIP:	Local Authority	CONTACT:	Phil McMahon 0117 975 0699
SITE NAME:	Two round barrows north east of Fairy Cros	s, St Winnow	
DESIGNATION:	Scheduled Monument (No. CO448)	CONDITION:	Generally unsatisfactory with major localised problems
PRINCIPAL VULNERABILITY:	Arable ploughing	TREND:	Declining
OWNERSHIP:	Private	CONTACT:	Phil McMahon 0117 975 0699
SITE NAME:	Condolden Barrow, Tintagel		
DESIGNATION:	Scheduled Monument (No. CO299)	CONDITION:	Generally satisfactory but with significant localised problems
PRINCIPAL VULNERABILITY:	Localised/limited stock erosion	TREND:	Declining
OWNERSHIP:	Private	CONTACT:	Phil McMahon 0117 975 0699
SITE NAME:	The Ballast Pond, Torpoint		
DESIGNATION:	Scheduled Monument (No. CO1085)	CONDITION:	Generally satisfactory but with significant localised problems
PRINCIPAL VULNERABILITY:	Coastal erosion	TREND:	Unknown
OWNERSHIP:	Private	CONTACT:	Phil McMahon 0117 975 0699
SITE NAME:	Ancient village south of Carburrow Tor, Warl	eggan	
DESIGNATION:	Scheduled Monument (No. CO394)	CONDITION:	Generally satisfactory but with significant localised problems
PRINCIPAL VULNERABILITY:	Plant growth	TREND:	Stable
OWNERSHIP:	Private Private	CONTACT:	Phil McMahon 0117 975 0699
OTTALION III.	·····	CONTACT.	1 161 1611011 01117 773 0077

- A Immediate risk of further rapid deterioration or loss of fabric; no solution agreed.

 B Immediate risk of further rapid deterioration or loss of fabric; solution agreed but not yet implemented.
- C Slow decay; no solution agreed.
- D Slow decay; solution agreed but not yet implemented.
- E Under repair or in fair to good repair, but no user identified; or under threat of vacancy with no obvious new user (applicable only to buildings capable of beneficial use).
- F Repair scheme in progress and (where applicable) end use or user identified; functionally redundant buildings with new use agreed but not yet implemented.

CA LB/LBs NP RPG SM/SMs UA WHS

SITE NAME:	Treen Common barrows, Zennor		
DESIGNATION:	Scheduled Monument (No. CO333)	CONDITION:	Generally satisfactory
			but with significant localised problems
PRINCIPAL VULNERABILITY:	Plant growth	TREND:	Declining
OWNERSHIP:	Private	CONTACT:	Phil McMahon 0117 975 0699
	SITE NAME: Carclew, Mylor	with an CI down in 19	ormal terraced and water gardens, together 8 landscape park.The main house burnt 34 and the site is now in divided ownership.
	DESIGNATION: Registered Park and Garden Grade II, also CA, 5 LBs	areas of wo	ntial development in the park belts, substantial podland have been cleared and many individua ees have been lost.
	condition: Extensive significant problems		
	VULNERABILITY: Medium		
	TREND: Declining	0	
	OWNERSHIP: Private, multiple owners	Contact: Ki	m Auston 0117 975 0696
SITE NAME:	Blisland		
DESIGNATION:	Conservation Area	CONDITION:	At risk
VULNERABILITY:	Unknown	TREND:	Deteriorating
CONTACT:	Alyson Cooper (LA) 01872 224242		
SITE NAME:	Bodmin		
DESIGNATION:	Conservation Area	CONDITION:	At risk
VULNERABILITY:	Unknown	TREND:	Deteriorating
CONTACT:	Alyson Cooper (LA) 01872 224242		
SITE NAME:	Boscastle, Forrabury and Minster		
DESIGNATION:	Conservation Area	CONDITION:	At risk
VULNERABILITY:	Unknown	TREND:	Deteriorating
CONTACT:	Alyson Cooper (LA) 01872 224242		
SITE NAME:	Bude, Bude-Stratton		
DESIGNATION:	Conservation Area	CONDITION:	At risk
VULNERABILITY:	Unknown	TREND:	Deteriorating
CONTACT:	Alyson Cooper (LA) 01872 224242		
SITE NAME:	Kilkhampton		
DESIGNATION:	Conservation Area	CONDITION:	At risk
VULNERABILITY:	Unknown	TREND:	Deteriorating
CONTACT:	Alyson Cooper (LA) 01872 224242		J
SITE NAME:	Little Petherick, St Issey		
DESIGNATION:	Conservation Area	CONDITION:	At risk
VULNERABILITY:	Unknown	TREND:	Deteriorating
CONTACT:	Alyson Cooper (LA) 01872 224242		Ŭ
SITE NAME:	Old Cemetery, Bodmin		
DESIGNATION:	Conservation Area	CONDITION:	At risk
VULNERABILITY:	Unknown	TREND:	Deteriorating

- A Immediate risk of further rapid deterioration or loss of fabric; no solution agreed.

 B Immediate risk of further rapid deterioration or loss of fabric; solution agreed but not yet implemented.
- C Slow decay; no solution agreed.
- D Slow decay; solution agreed but not yet implemented.
- E Under repair or in fair to good repair, but no user identified; or under threat of vacancy with no obvious new user (applicable only to buildings capable of beneficial use).
- F Repair scheme in progress and (where applicable) end use or user identified; functionally redundant buildings with new use agreed but not yet implemented.

NOTE: NOTE: If the priority category has changed since the 2009 register, the previous category is given in brackets.

CA LB/LBs NP RPG SM/SMs UA WHS

ABBREVIATIONS Conservation Area Listed Building/s National Park Registered Park and Garden Scheduled Monument/s Unitary Authority World Heritage Site

SITE NAME:	Stratton, Bude-Stratton		
DESIGNATION:	Conservation Area	CONDITION:	At risk
VULNERABILITY:	Unknown	TREND:	Deteriorating
CONTACT:	Alyson Cooper (LA) 01872 224242		
SITE NAME:	Wadebridge		
DESIGNATION:	Conservation Area	CONDITION:	At risk
VULNERABILITY:	Unknown	TREND:	Deteriorating
CONTACT:	Alyson Cooper (LA) 01872 224242		
SITE NAME:	Week St Mary		
DESIGNATION:	Conservation Area	CONDITION:	At risk
VULNERABILITY:	Unknown	TREND:	Deteriorating
CONTACT:	Alyson Cooper (LA) 01872 224242		

DEVON DARTMOOR (NP)

SITE NAME: Higher Sigford, Sweet's Sigford, Ilsington, Teignbridge DESIGNATION: Listed Building Grade II* CONDITION: Poor occupancy: Vacant D(D) PRIORITY: Private OWNERSHIP:

A rare example of a longhouse in a farmstead context which has been used for agricultural storage in more recent years. Some internal and external stabilisation works have been carried out though further works are needed. Conditional consents for re-occupation of the house have been granted. The property is currently for sale.

Contact: Francis Kelly 0117 975 0725

SITE NAME:	Medieval farmstead 340m south east of C	old East Cross, Ash	burton
DESIGNATION:	Scheduled Monument (No. 34424)	CONDITION:	Generally satisfactory
BESIGI V (IIOI V.	Scheduled Floridifient (FG. 3 F12 I)	CONDITION.	but with significant localised problems
PRINCIPAL VULNERABILITY:	Plant growth	TREND:	Declining
OWNERSHIP:	Private	CONTACT:	Phil McMahon 0117 975 0699
SITE NAME:	Taw River tin blowing mill, 840m south of	Tawcroft, Belstone	
DESIGNATION:	Scheduled Monument (No. 28751)	CONDITION:	Generally satisfactory
			but with minor localised problems
PRINCIPAL VULNERABILITY:	Plant growth	TREND:	Declining
OWNERSHIP:	Private	CONTACT:	Phil McMahon 0117 975 0699
SITE NAME:	Enclosure, two stone hut circles and an ali 780m north west of Little Links Tor, Bride		stones
			stones Generally satisfactory
	780m north west of Little Links Tor, Bride	stowe	
designation:	780m north west of Little Links Tor, Bride	stowe	Generally satisfactory
DESIGNATION: PRINCIPAL VULNERABILITY:	780m north west of Little Links Tor, Bride Scheduled Monument (No. 22333)	stowe CONDITION:	Generally satisfactory but with significant localised problems
SITE NAME: DESIGNATION: PRINCIPAL VULNERABILITY: OWNERSHIP:	780m north west of Little Links Tor, Bride Scheduled Monument (No. 22333) Plant growth	CONDITION: TREND:	Generally satisfactory but with significant localised problems Declining
DESIGNATION: PRINCIPAL VULNERABILITY:	780m north west of Little Links Tor, Bride Scheduled Monument (No. 22333) Plant growth	CONDITION: TREND: CONTACT:	Generally satisfactory but with significant localised problems Declining Phil McMahon 0117 975 0699
DESIGNATION: PRINCIPAL VULNERABILITY: OWNERSHIP:	780m north west of Little Links Tor, Bride Scheduled Monument (No. 22333) Plant growth Private Hut circles and a length of enclosure wall,	CONDITION: TREND: CONTACT:	Generally satisfactory but with significant localised problems Declining Phil McMahon 0117 975 0699
DESIGNATION: PRINCIPAL VULNERABILITY: OWNERSHIP: SITE NAME:	780m north west of Little Links Tor, Bride Scheduled Monument (No. 22333) Plant growth Private Hut circles and a length of enclosure wall, 600m east of Nodden Gate, Bridestowe	CONDITION: TREND: CONTACT: forming part of a s	Generally satisfactory but with significant localised problems Declining Phil McMahon 0117 975 0699 stone hut circle settlement
DESIGNATION: PRINCIPAL VULNERABILITY: OWNERSHIP: SITE NAME:	780m north west of Little Links Tor, Bride Scheduled Monument (No. 22333) Plant growth Private Hut circles and a length of enclosure wall, 600m east of Nodden Gate, Bridestowe	CONDITION: TREND: CONTACT: forming part of a s	Generally satisfactory but with significant localised problems Declining Phil McMahon 0117 975 0699 stone hut circle settlement Generally satisfactory

PRIORITY (FOR BUILDINGS)

- A Immediate risk of further rapid deterioration or loss of fabric; no solution agreed.

 B Immediate risk of further rapid deterioration or loss of fabric; solution agreed but not yet implemented.
- C Slow decay; no solution agreed.
- D Slow decay; solution agreed but not yet implemented.
- E Under repair or in fair to good repair, but no user identified; or under threat of vacancy with no obvious new user (applicable only to buildings capable of beneficial use).
- F Repair scheme in progress and (where applicable) end use or user identified; functionally redundant buildings with new use agreed but not yet implemented.

NOTE: If the priority category has changed since the 2009 register, the previous category is given in brackets.

CA LB/LBs NP RPG SM/SMs UA WHS

ABBREVIATIONS Conservation Area Listed Building/s National Park Registered Park and Garden Scheduled Monument/s Unitary Authority World Heritage Site

SITE NAME:	Hut circles and fields on Buckland Commo	on, Buckland in the	Moor
DESIGNATION:	Scheduled Monument (No. DV511)	CONDITION:	Generally unsatisfactory with major localised problems
PRINCIPAL VULNERABILITY:	Plant growth	TREND:	Declining
OWNERSHIP:	Private	CONTACT:	Phil McMahon 0117 975 0699
SITE NAME:	Lizwell Bridge, Buckland in the Moor		
DESIGNATION:	Scheduled Monument (No. DV614)	CONDITION:	Generally unsatisfactory with major localised problems
PRINCIPAL VULNERABILITY:	Extensive natural erosion	TREND:	Declining
OWNERSHIP:	Private	CONTACT:	Phil McMahon 0117 975 0699
SITE NAME:	Hut circles west of Higher Shapley, Chagfo	rd	
DESIGNATION:	Scheduled Monument (No. DV983)	CONDITION:	Generally satisfactory but with significant localised problems
PRINCIPAL VULNERABILITY:	Plant growth	TREND:	Declining
OWNERSHIP:	Private	CONTACT:	Phil McMahon 0117 975 0699
SITE NAME:	Agglomerated enclosure on the west side	of the Erme Valley	below Stalldown, Cornwood
designation:	Scheduled Monument (No. 10515)	CONDITION:	Generally unsatisfactory
			with major localised problems
PRINCIPAL VULNERABILITY:	Plant growth	TREND:	Declining
OWNERSHIP:	Private	CONTACT:	Phil McMahon 0117 975 0699
SITE NAME:	Blowing house north of Yealm Steps, Corn	wood	
DESIGNATION:	Scheduled Monument (No. DV900)	CONDITION:	Generally satisfactory but with significant localised problems
PRINCIPAL VULNERABILITY:	Plant growth	TREND:	Declining
OWNERSHIP:	Private	CONTACT:	Phil McMahon 0117 975 0699
SITE NAME:	Enclosure on the west side of the Erme va	ılley below Stalldov	wn, Cornwood
DESIGNATION:	Scheduled Monument (No. 10516)	CONDITION:	Generally satisfactory but with significant localised problems
PRINCIPAL VULNERABILITY:	Plant growth	TREND:	Declining
OWNERSHIP:	Private	CONTACT:	Phil McMahon 0117 975 0699
SITE NAME:	Medieval settlement on Ford Waste, Corn	wood	
DESIGNATION:	Scheduled Monument (No. DV898)	CONDITION:	Generally satisfactory but with minor localised problems
PRINCIPAL VULNERABILITY:	Scrub / tree growth	TREND:	Declining
OWNERSHIP:	Private	CONTACT:	Phil McMahon 0117 975 0699
SITE NAME:	The southern of three enclosures north o	f Ford Waste, Corr	nwood
DESIGNATION:	Scheduled Monument (No. 10765)	CONDITION:	Generally satisfactory
			but with minor localised problems
PRINCIPAL VULNERABILITY:	Plant growth	TREND:	but with minor localised problems Declining

- A Immediate risk of further rapid deterioration or loss of fabric; no solution agreed.

 B Immediate risk of further rapid deterioration or loss of fabric; solution agreed but not yet implemented.
- C Slow decay; no solution agreed.
- D Slow decay; solution agreed but not yet implemented.
- E Under repair or in fair to good repair, but no user identified; or under threat of vacancy with no obvious new user (applicable only to buildings capable of beneficial use).
- F Repair scheme in progress and (where applicable) end use or user identified; functionally redundant buildings with new use agreed but not yet implemented.

SITE NAME:	Three unenclosed stone hut circles on the	e west side of the B	Erme Valley, north of Lower Piles, Cornwo
DESIGNATION:	Scheduled Monument (No. 10517)	CONDITION:	Generally unsatisfactory with major localised problems
PRINCIPAL VULNERABILITY:	Plant growth	TREND:	Declining
DWNERSHIP:	Private	CONTACT:	Phil McMahon 0117 975 0699
SITE NAME:	Two hut circles on the south east slope of	f Stalldown, Cornw	ood
DESIGNATION:	Scheduled Monument (No. 10514)	CONDITION:	Generally satisfactory but with significant localised problems
PRINCIPAL VULNERABILITY:	Plant growth	TREND:	Declining
OWNERSHIP:	Private	CONTACT:	Phil McMahon 0117 975 0699
SITE NAME:	Unenclosed stone hut settlement north ea	ast of Yadsworthy, (Cornwood
DESIGNATION:	Scheduled Monument (No. 10518)	CONDITION:	Generally unsatisfactory
	,		with major localised problems
PRINCIPAL VULNERABILITY:	Plant growth	TREND:	Declining
OWNERSHIP:	Private	CONTACT:	Phil McMahon 0117 975 0699
SITE NAME:	A double stone hut circle and enclosure 2	80m south of Dea	dlake Foot, Dartmoor Forest
DESIGNATION:	Scheduled Monument (No. 20395)	CONDITION:	Generally satisfactory
	(. 10. 20070)	20110111	but with significant localised problems
PRINCIPAL VULNERABILITY:	Plant growth	TREND:	Declining
DWNERSHIP:	Private	CONTACT:	Phil McMahon 0117 975 0699
DESIGNATION:	Camp 325yds (300m) south east of Archel Scheduled Monument (No. DV919)	rton, Dartmoor Fo	rest Generally unsatisfactory with major localised problems
PRINCIPAL VULNERABILITY:	Forestry	TREND:	Declining
OWNERSHIP:	Private	CONTACT:	Phil McMahon 0117 975 0699
SITE NAME:	Hut circle and field system north west of	Saddle Bridge, Dar	tmoor Forest
DESIGNATION:	Scheduled Monument (No. DV795)	CONDITION:	Generally unsatisfactory with major localised problems
PRINCIPAL VULNERABILITY:	Plant growth	TREND:	Stable
OWNERSHIP:	Private	CONTACT:	Phil McMahon 0117 975 0699
SITE NAME:	Two irregular aggregate field systems with boundary stones and historic fields on Rid		
DESIGNATION:	Scheduled Monument (No. 28733)	CONDITION:	Generally satisfactory but with significant localised problems
PRINCIPAL VULNERABILITY:	Plant growth	TREND:	Declining
OWNERSHIP:	Private	CONTACT:	Phil McMahon 0117 975 0699
SITE NAME:	Enclosure and hut circles east of Huntingd	lon Ford, Dean Pri	or
DESIGNATION:	Scheduled Monument (No. DV466)	CONDITION:	Generally satisfactory but with significant localised problems
PRINCIPAL VULNERABILITY:	Plant growth	TREND:	Declining
OWNERSHIP:	Private	CONTACT:	Phil McMahon 0117 975 0699

- A Immediate risk of further rapid deterioration or loss of fabric; no solution agreed.

 B Immediate risk of further rapid deterioration or loss of fabric; solution agreed but not yet implemented.
- C Slow decay; no solution agreed.
- D Slow decay; solution agreed but not yet implemented.
- E Under repair or in fair to good repair, but no user identified; or under threat of vacancy with no obvious new user (applicable only to buildings capable of beneficial use).
- F Repair scheme in progress and (where applicable) end use or user identified; functionally redundant buildings with new use agreed but not yet implemented.

	Hut circles and two enclosures on Dean N	100r, near River Av	on, Dean Prior
DESIGNATION:	Scheduled Monument (No. DV282)	CONDITION:	Generally satisfactory but with significant localised problems
PRINCIPAL VULNERABILITY:	Plant growth	TREND:	Declining
OWNERSHIP:	Private	CONTACT:	Phil McMahon 0117 975 0699
SITE NAME:	Prestonbury Castle (hillfort), Drewsteignto	on	
DESIGNATION:	Scheduled Monument (No. DV151)	CONDITION:	Generally satisfactory but with significant localised problems
PRINCIPAL VULNERABILITY:	Moderate animal burrowing	TREND:	Declining
OWNERSHIP:	Private	CONTACT:	Phil McMahon 0117 975 0699
SITE NAME:	Farway Castle earthwork enclosure, Farwa	ay	
DESIGNATION:	Scheduled Monument (No. 24851)	CONDITION:	Extensive significant problems i.e. under plough, collapse
PRINCIPAL VULNERABILITY:	Arable clipping	TREND:	Declining
OWNERSHIP:	Other	CONTACT:	Phil McMahon 0117 975 0699
SITE NAME:	Chambered cairn 430m south of Buttern,	Gidleigh	
DESIGNATION:	Scheduled Monument (No. 34481)	CONDITION:	Generally unsatisfactory with major localised problems
PRINCIPAL VULNERABILITY:	Plant growth	TREND:	Declining
OWNERSHIP:	Private	CONTACT:	Phil McMahon 0117 975 0699
SITE NAME:	Chambered cairn 830m south of Buttern,	Gidleigh	
DESIGNATION:	Scheduled Monument (No. 34480)	CONDITION:	Generally satisfactory but with significant localised problems
PRINCIPAL VULNERABILITY:	Plant growth	TREND:	Declining
OWNERSHIP:	Private	CONTACT:	Phil McMahon 0117 975 0699
SITE NAME:	Coaxial field system, associated and later r	remains at Throwle	igh Common and Kennon Hill, Gidleigh
DESIGNATION:	Scheduled Monument (No. 28694)	CONDITION:	Generally unsatisfactory with major localised problems
PRINCIPAL VULNERABILITY:	Plant growth	TREND:	Declining
OWNERSHIP:	Private	CONTACT:	Phil McMahon 0117 975 0699
SITE NAME:	Part of a coaxial field system, prehistoric s	ettlements and cai	rns on Buttern Hill, Gidleigh
DESIGNATION:	Scheduled Monument (No. 34479)	CONDITION:	Generally satisfactory but with significant localised problems
PRINCIPAL VULNERABILITY:	Plant growth	TREND:	Declining
OWNERSHIP:	Private	CONTACT:	Phil McMahon 0117 975 0699
SITE NAME:	Stone hut circle 380m north west of Nort	th Creaber, Gidleigh	n
	Stone hut circle 380m north west of Nort Scheduled Monument (No. 34484)	ch Creaber, Gidleight	Generally satisfactory
SITE NAME: DESIGNATION: PRINCIPAL VULNERABILITY:			

- A Immediate risk of further rapid deterioration or loss of fabric; no solution agreed.

 B Immediate risk of further rapid deterioration or loss of fabric; solution agreed but not yet implemented.
- C Slow decay; no solution agreed.
- D Slow decay; solution agreed but not yet implemented.
- E Under repair or in fair to good repair, but no user identified; or under threat of vacancy with no obvious new user (applicable only to buildings capable of beneficial use).
- F Repair scheme in progress and (where applicable) end use or user identified; functionally redundant buildings with new use agreed but not yet implemented.

ITE NAME:	Stone hut circle and field system 580m no forming part of a coaxial field system on E		
DESIGNATION:	Scheduled Monument (No. 34483)	CONDITION:	Generally satisfactory
			but with significant localised problems
PRINCIPAL VULNERABILITY:	Plant growth	TREND:	Declining
OWNERSHIP:	Private	CONTACT:	Phil McMahon 0117 975 0699
SITE NAME:	Two stone hut circles and field system, 59 forming part of a coaxial field system on E		
DESIGNATION:	Scheduled Monument (No. 34482)	CONDITION:	Generally unsatisfactory with major localised problems
PRINCIPAL VULNERABILITY:	Plant growth	TREND:	Declining
OWNERSHIP:	Private	CONTACT:	Phil McMahon 0117 975 0699
ITE NAME:	Agglomerated enclosure with hut circles,	south of Lower Pile	es, Harford
DESIGNATION:	Scheduled Monument (No. 10522)	CONDITION:	Generally unsatisfactory with major localised problems
PRINCIPAL VULNERABILITY:	Plant growth	TREND:	Declining
OWNERSHIP:	Private Private	CONTACT:	Phil McMahon 0117 975 0699
OVVINERSHIP:	rrivate	CONTACT:	THIIT ICI IAHOH OTTI 773 0077
SITE NAME:	Blowing house at junction of Hook Lake a	nd River Erme, Ha	rford
DESIGNATION:	Scheduled Monument (No. DV805)	CONDITION:	Generally satisfactory but with significant localised problems
PRINCIPAL VULNERABILITY:	Plant growth	TREND:	Declining
OWNERSHIP:	Private	CONTACT:	Phil McMahon 0117 975 0699
SITE NAME:	Blowing house north of Dry Lake, Harford	d	
DESIGNATION:	Scheduled Monument (No. DV811)	CONDITION:	Generally unsatisfactory
525161 (7 11161 11	centedated international (inter 2 venin)	constitution.	with major localised problems
PRINCIPAL VULNERABILITY:	Plant growth	TREND:	Stable
OWNERSHIP:	Private	CONTACT:	Phil McMahon 0117 975 0699
SITE NAME:	Cairn in north east corner of Lower Piles	, Harford	
designation:	Scheduled Monument (No. 10526)	CONDITION:	Generally satisfactory
			but with significant localised problems
PRINCIPAL VULNERABILITY:	Plant growth	TREND:	Declining
OWNERSHIP:	Private	CONTACT:	Phil McMahon 0117 975 0699
SITE NAME:	Cairn to the west of Tristis Rock, Burford	Down, Harford	
DESIGNATION:	Scheduled Monument (No. 10528)	CONDITION:	Generally satisfactory but with significant localised problems
PRINCIPAL VULNERABILITY:	Plant growth	TREND:	Declining
OWNERSHIP:	Private	CONTACT:	Phil McMahon 0117 975 0699
SITE NAME:	Enclosure and hut circles at Piles Corner,	Harford	
DESIGNATION:	Scheduled Monument (No. 10530)	CONDITION:	Generally unsatisfactory with major localised problems
PRINCIPAL VULNERABILITY:	Plant growth	TREND:	Declining
NINCIPAL VULINERADILITE	Private		Phil McMahon 0117 975 0699
OWNERSHIP:		CONTACT:	

- A Immediate risk of further rapid deterioration or loss of fabric; no solution agreed.

 B Immediate risk of further rapid deterioration or loss of fabric; solution agreed but not yet implemented.
- C Slow decay; no solution agreed.
- D Slow decay; solution agreed but not yet implemented.
- E Under repair or in fair to good repair, but no user identified; or under threat of vacancy with no obvious new user (applicable only to buildings capable of beneficial use).
- F Repair scheme in progress and (where applicable) end use or user identified; functionally redundant buildings with new use agreed but not yet implemented.

NOTE:
If the priority category
has changed since the 2009
register, the previous category
is given in brackets.

SITE NAME:	Enclosure with hut circles east of Addicon	nbe, Harford	
DESIGNATION:	Scheduled Monument (No. 10556)	CONDITION:	Generally satisfactory but with significant localised problems
PRINCIPAL VULNERABILITY:	Plant growth	TREND:	Declining
OWNERSHIP:	Private	CONTACT:	Phil McMahon 0117 975 0699
SITE NAME:	Enclosure with hut circles east of Addicon	nbe, Harford	
DESIGNATION:	Scheduled Monument (No. 10617)	CONDITION:	Generally unsatisfactory with major localised problems
PRINCIPAL VULNERABILITY:	Plant growth	TREND:	Declining
OWNERSHIP:	Private	CONTACT:	Phil McMahon 0117 975 0699
SITE NAME:	Enclosure with hut circles in Higher Piles	newtake, Harford	
DESIGNATION:	Scheduled Monument (No. 10531)	CONDITION:	Generally unsatisfactory with major localised problems
PRINCIPAL VULNERABILITY:	Plant growth	TREND:	Declining
OWNERSHIP:	Private	CONTACT:	Phil McMahon 0117 975 0699
SITE NAME:	Enclosure with hut circles to the north ea	st of Piles Copse, I	Harford
designation:	Scheduled Monument (No. 10529)	CONDITION:	Generally satisfactory but with significant localised problems
PRINCIPAL VULNERABILITY:	Plant growth	TREND:	Declining
OWNERSHIP:	Private	CONTACT:	Phil McMahon 0117 975 0699
SITE NAME:	Hut circles and enclosure to south of Left	Lake, Harford	
DESIGNATION:	Scheduled Monument (No. DV812)	CONDITION:	Generally satisfactory but with significant localised problems
PRINCIPAL VULNERABILITY:	Plant growth	TREND:	Declining
OWNERSHIP:	Private	CONTACT:	Phil McMahon 0117 975 0699
SITE NAME:	Hut circles in Erme Pound east of River E	rme, Harford	
DESIGNATION:	Scheduled Monument (No. DV804)	CONDITION:	Generally unsatisfactory with major localised problems
PRINCIPAL VULNERABILITY:	Plant growth	TREND:	Declining
OWNERSHIP:	Private	CONTACT:	Phil McMahon 0117 975 0699
SITE NAME:	Stone row, cairn and enclosures near Hoo	k Lane, Erme Valley	, Harford
DESIGNATION:	Scheduled Monument (No. DV319)	CONDITION:	Generally unsatisfactory with major localised problems
PRINCIPAL VULNERABILITY:	Plant growth	TREND:	Declining
OWNERSHIP:	Private	CONTACT:	Phil McMahon 0117 975 0699
SITE NAME:	Unenclosed stone hut settlement on the e	east side of the Ern	ne Valley, north Harford Moor, Harford
DESIGNATION:	Scheduled Monument (No. 10519)	CONDITION:	Generally satisfactory but with significant localised problems
PRINCIPAL VULNERABILITY:	Plant growth	TREND:	Declining
OWNERSHIP:	Private	CONTACT:	Phil McMahon 0117 975 0699

- A Immediate risk of further rapid deterioration or loss of fabric; no solution agreed.

 B Immediate risk of further rapid deterioration or loss of fabric; solution agreed but not yet implemented.
- C Slow decay; no solution agreed.
- D Slow decay; solution agreed but not yet implemented.
- E Under repair or in fair to good repair, but no user identified; or under threat of vacancy with no obvious new user (applicable only to buildings capable of beneficial use).
- F Repair scheme in progress and (where applicable) end use or user identified; functionally redundant buildings with new use agreed but not yet implemented.

SITE NAME:	Unenclosed stone hut settlement with end	closures north of P	iles Copse, Harford
DESIGNATION:	Scheduled Monument (No. 10521)	CONDITION:	Generally unsatisfactory with major localised problems
PRINCIPAL VULNERABILITY:	Plant growth	TREND:	Declining
DWNERSHIP:	Private	CONTACT:	Phil McMahon 0117 975 0699
ITE NAME:	Eight cairns forming part of a cairn cemetor immediately west of Horn's Cross, Holne	ery on Holne Ridge	e and a stone alignment
DESIGNATION:	Scheduled Monument (No. 28770)	CONDITION:	Generally satisfactory but with significant localised problems
PRINCIPAL VULNERABILITY:	Plant growth	TREND:	Declining
DWNERSHIP:	Government or Agency	CONTACT:	Phil McMahon 0117 975 0699
ITE NAME:	Enclosed prehistoric settlement and round	d cairn 880m south	west of Venford Reservoir dam, Holne
DESIGNATION:	Scheduled Monument (No. 22373)	CONDITION:	Generally satisfactory but with significant localised problems
PRINCIPAL VULNERABILITY:	Plant growth	TREND:	Declining
DWNERSHIP:	Utility	CONTACT:	Phil McMahon 0117 975 0699
	S unity	CONTACT.	
TITE NAME:	Enclosed prehistoric settlement and three	round cairns 870n	n south east of Horn's Cross, Holne
DESIGNATION:	Scheduled Monument (No. 22374)	CONDITION:	Generally unsatisfactory with major localised problems
PRINCIPAL VULNERABILITY:	Plant growth	TREND:	Declining
DWNERSHIP:	Utility		
SVVINEIGI III .	Cuncy	CONTACT:	Phil McMahon 0117 975 0699
SITE NAME:	Four cairns 310m south of Horn's Cross f		
	,		
ITE NAME: DESIGNATION:	Four cairns 310m south of Horn's Cross f	orming part of a ca	nirn cemetery on Holne Ridge, Holne Generally satisfactory
SITE NAME:	Four cairns 310m south of Horn's Cross f Scheduled Monument (No. 28769)	orming part of a ca	irn cemetery on Holne Ridge, Holne Generally satisfactory but with significant localised problems
DESIGNATION: PRINCIPAL VULNERABILITY: DWNERSHIP:	Four cairns 310m south of Horn's Cross f Scheduled Monument (No. 28769)	condition: TREND: CONTACT:	Generally satisfactory but with significant localised problems Declining Phil McMahon 0117 975 0699
DESIGNATION: PRINCIPAL VULNERABILITY: DWNERSHIP: SITE NAME:	Four cairns 310m south of Horn's Cross f Scheduled Monument (No. 28769) Plant growth Local Authority	condition: TREND: CONTACT:	dirn cemetery on Holne Ridge, Holne Generally satisfactory but with significant localised problems Declining Phil McMahon 0117 975 0699 Holne Generally satisfactory
DESIGNATION: PRINCIPAL VULNERABILITY: DWNERSHIP: HTE NAME: DESIGNATION:	Four cairns 310m south of Horn's Cross of Scheduled Monument (No. 28769) Plant growth Local Authority Four cairns on Holne Lee 1140m north we Scheduled Monument (No. 28764)	CONDITION: TREND: CONTACT: Pest of Greatcombe	dirn cemetery on Holne Ridge, Holne Generally satisfactory but with significant localised problems Declining Phil McMahon 0117 975 0699 A, Holne Generally satisfactory but with significant localised problems
ITE NAME: DESIGNATION: RINCIPAL VULNERABILITY: DWNERSHIP: ITE NAME: DESIGNATION: RINCIPAL VULNERABILITY:	Four cairns 310m south of Horn's Cross for Scheduled Monument (No. 28769) Plant growth Local Authority Four cairns on Holne Lee 1140m north was sometimes and sometimes are sometimes.	condition: TREND: CONTACT: rest of Greatcombe	dirn cemetery on Holne Ridge, Holne Generally satisfactory but with significant localised problems Declining Phil McMahon 0117 975 0699 Holne Generally satisfactory
SITE NAME: DESIGNATION: PRINCIPAL VULNERABILITY:	Four cairns 310m south of Horn's Cross of Scheduled Monument (No. 28769) Plant growth Local Authority Four cairns on Holne Lee 1140m north w Scheduled Monument (No. 28764) Plant growth	CONDITION: TREND: CONTACT: Pest of Greatcombe CONDITION: TREND:	dirn cemetery on Holne Ridge, Holne Generally satisfactory but with significant localised problems Declining Phil McMahon 0117 975 0699 Holne Generally satisfactory but with significant localised problems Declining
DESIGNATION: PRINCIPAL VULNERABILITY: DWNERSHIP: DESIGNATION: PRINCIPAL VULNERABILITY: DWNERSHIP: DWNERSHIP:	Four cairns 310m south of Horn's Cross of Scheduled Monument (No. 28769) Plant growth Local Authority Four cairns on Holne Lee 1140m north w Scheduled Monument (No. 28764) Plant growth Local Authority	CONDITION: TREND: CONTACT: Pest of Greatcombe CONDITION: TREND:	dirn cemetery on Holne Ridge, Holne Generally satisfactory but with significant localised problems Declining Phil McMahon 0117 975 0699 Holne Generally satisfactory but with significant localised problems Declining
ITE NAME: DESIGNATION: RINCIPAL VULNERABILITY: DWNERSHIP: ITE NAME: DESIGNATION: DWNERSHIP: ITE NAME: DWNERSHIP: ITE NAME: DESIGNATION:	Four cairns 310m south of Horn's Cross of Scheduled Monument (No. 28769) Plant growth Local Authority Four cairns on Holne Lee 1140m north w Scheduled Monument (No. 28764) Plant growth Local Authority Holne Chase Castle, Holne	CONDITION: TREND: CONTACT: Pest of Greatcombe CONDITION: TREND: CONTACT:	Generally satisfactory but with significant localised problems Declining Phil McMahon 0117 975 0699 Holne Generally satisfactory but with significant localised problems Declining Phil McMahon 0117 975 0699 Generally satisfactory
ITE NAME: DESIGNATION: RINCIPAL VULNERABILITY: DWNERSHIP: ITE NAME: DESIGNATION: RINCIPAL VULNERABILITY: DWNERSHIP: ITE NAME: DESIGNATION:	Four cairns 310m south of Horn's Cross of Scheduled Monument (No. 28769) Plant growth Local Authority Four cairns on Holne Lee 1140m north w Scheduled Monument (No. 28764) Plant growth Local Authority Holne Chase Castle, Holne Scheduled Monument (No. DV251)	CONDITION: TREND: CONTACT: Pest of Greatcombe CONDITION: TREND: CONTACT:	Generally satisfactory but with significant localised problems Declining Phil McMahon 0117 975 0699 A, Holne Generally satisfactory but with significant localised problems Declining Phil McMahon 0117 975 0699 Generally satisfactory but with significant localised problems Declining Phil McMahon 0117 975 0699
ITE NAME: DESIGNATION: RINCIPAL VULNERABILITY: DWNERSHIP: ITE NAME: DESIGNATION: RINCIPAL VULNERABILITY: DWNERSHIP: ITE NAME: DESIGNATION:	Four cairns 310m south of Horn's Cross of Scheduled Monument (No. 28769) Plant growth Local Authority Four cairns on Holne Lee 1140m north we Scheduled Monument (No. 28764) Plant growth Local Authority Holne Chase Castle, Holne Scheduled Monument (No. DV251) Plant growth Private	CONDITION: TREND: CONTACT: Pest of Greatcombe CONDITION: TREND: CONTACT: CONDITION: TREND: CONDITION: TREND: CONTACT:	Generally satisfactory but with significant localised problems Declining Phil McMahon 0117 975 0699 Holne Generally satisfactory but with significant localised problems Declining Phil McMahon 0117 975 0699 Generally satisfactory but with significant localised problems Declining Phil McMahon 0117 975 0699
DESIGNATION: PRINCIPAL VULNERABILITY: DWNERSHIP: DESIGNATION: PRINCIPAL VULNERABILITY: DWNERSHIP:	Four cairns 310m south of Horn's Cross of Scheduled Monument (No. 28769) Plant growth Local Authority Four cairns on Holne Lee 1140m north w Scheduled Monument (No. 28764) Plant growth Local Authority Holne Chase Castle, Holne Scheduled Monument (No. DV251) Plant growth	CONDITION: TREND: CONTACT: Pest of Greatcombe CONDITION: TREND: CONTACT: CONDITION: TREND: CONTACT:	Generally satisfactory but with significant localised problems Declining Phil McMahon 0117 975 0699 Holne Generally satisfactory but with significant localised problems Declining Phil McMahon 0117 975 0699 Generally satisfactory but with significant localised problems Declining Phil McMahon 0117 975 0699
DESIGNATION: PRINCIPAL VULNERABILITY: DWNERSHIP: DESIGNATION: PRINCIPAL VULNERABILITY: DWNERSHIP: DESIGNATION: PRINCIPAL VULNERABILITY: DWNERSHIP: DESIGNATION: PRINCIPAL VULNERABILITY: DWNERSHIP:	Four cairns 310m south of Horn's Cross of Scheduled Monument (No. 28769) Plant growth Local Authority Four cairns on Holne Lee 1140m north w Scheduled Monument (No. 28764) Plant growth Local Authority Holne Chase Castle, Holne Scheduled Monument (No. DV251) Plant growth Private Medieval farmstead and field system, post-	CONDITION: TREND: CONTACT: Pest of Greatcombe CONDITION: TREND: CONTACT: CONDITION: TREND: CONTACT:	Generally satisfactory but with significant localised problems Declining Phil McMahon 0117 975 0699 Holne Generally satisfactory but with significant localised problems Declining Phil McMahon 0117 975 0699 Generally satisfactory but with significant localised problems Declining Phil McMahon 0117 975 0699
DESIGNATION: PRINCIPAL VULNERABILITY: DESIGNATION: PRINCIPAL VULNERABILITY: DESIGNATION: DESIGNATION: PRINCIPAL VULNERABILITY: DESIGNATION: PRINCIPAL VULNERABILITY: DESIGNATION: PRINCIPAL VULNERABILITY: DWNERSHIP:	Four cairns 310m south of Horn's Cross of Scheduled Monument (No. 28769) Plant growth Local Authority Four cairns on Holne Lee 1140m north we Scheduled Monument (No. 28764) Plant growth Local Authority Holne Chase Castle, Holne Scheduled Monument (No. DV251) Plant growth Private Medieval farmstead and field system, postand cairns north and west of Gibby Coom	condition: TREND: CONTACT: rest of Greatcombe CONDITION: TREND: CONTACT: CONDITION: TREND: CONTACT: contact: contact: contact:	Generally satisfactory but with significant localised problems Declining Phil McMahon 0117 975 0699 A, Holne Generally satisfactory but with significant localised problems Declining Phil McMahon 0117 975 0699 Generally satisfactory but with significant localised problems Declining Phil McMahon 0117 975 0699 Generally satisfactory but with significant localised problems Stable Phil McMahon 0117 975 0699 prehistoric settlements Generally satisfactory

- A Immediate risk of further rapid deterioration or loss of fabric; no solution agreed.

 B Immediate risk of further rapid deterioration or loss of fabric; solution agreed but not yet implemented.
- C Slow decay; no solution agreed.
- D Slow decay; solution agreed but not yet implemented.
- E Under repair or in fair to good repair, but no user identified; or under threat of vacancy with no obvious new user (applicable only to buildings capable of beneficial use).
- F Repair scheme in progress and (where applicable) end use or user identified; functionally redundant buildings with new use agreed but not yet implemented.

	Part of the Dartmeet coaxial field system west and north west of Venford Reservoir		ogical remains on Holne Moor
DESIGNATION:	Scheduled Monument (No. 22368)	CONDITION:	Generally unsatisfactory
			with major localised problems
PRINCIPAL VULNERABILITY:	Plant growth	TREND:	Declining
OWNERSHIP:	Local Authority	CONTACT:	Phil McMahon 0117 975 0699
SITE NAME:	Partially enclosed stone hut circle settlem	ent 350m south we	est of Horn's Cross, Holne
DESIGNATION:	Scheduled Monument (No. 28771)	CONDITION:	Generally satisfactory but with significant localised problems
PRINCIPAL VULNERABILITY:	Plant growth	TREND:	Declining
OWNERSHIP:	Local Authority	CONTACT:	Phil McMahon 0117 975 0699
SITE NAME:	Partially enclosed stone hut circle settlem	ent 420m north we	est and 440m west of Horn's Cross, Holn
DESIGNATION:	Scheduled Monument (No. 28772)	CONDITION:	Generally satisfactory but with significant localised problems
PRINCIPAL VULNERABILITY:	Plant growth	TREND:	Declining
OWNERSHIP:	Local Authority	CONTACT:	Phil McMahon 0117 975 0699
	·		
SITE NAME:	Partially enclosed stone hut circle settlem	ent 560m west of I	Horn's Cross, Holne
DESIGNATION:	Scheduled Monument (No. 28773)	CONDITION:	Generally unsatisfactory with major localised problems
PRINCIPAL VULNERABILITY:	Plant growth	TREND:	Declining
OWNERSHIP: SITE NAME:	Local Authority Prehistoric fields and settlements north ea	CONTACT: ast of Venford Rese	Phil McMahon 0117 975 0699
SITE NAME:	·	ast of Venford Rese	rvoir Generally satisfactory
designation:	Prehistoric fields and settlements north ending forming part of the Dartmeet coaxial field	ast of Venford Rese I system, Holne	rvoir
SITE NAME: DESIGNATION: PRINCIPAL VULNERABILITY:	Prehistoric fields and settlements north ear forming part of the Dartmeet coaxial field Scheduled Monument (No. 22369)	ast of Venford Rese I system, Holne CONDITION:	rvoir Generally satisfactory but with significant localised problems
DESIGNATION: PRINCIPAL VULNERABILITY: OWNERSHIP:	Prehistoric fields and settlements north erforming part of the Dartmeet coaxial field Scheduled Monument (No. 22369) Plant growth Local Authority Prehistoric fields, settlements and cairn so forming part of the Dartmeet coaxial field	ast of Venford Rese I system, Holne CONDITION: TREND: CONTACT:	Generally satisfactory but with significant localised problems Declining Phil McMahon 0117 975 0699 Reservoir
DESIGNATION: PRINCIPAL VULNERABILITY: OWNERSHIP: SITE NAME:	Prehistoric fields and settlements north exforming part of the Dartmeet coaxial field Scheduled Monument (No. 22369) Plant growth Local Authority Prehistoric fields, settlements and cairn soforming part of the Dartmeet coaxial field Scheduled Monument (No. 22370)	ast of Venford Rese I system, Holne CONDITION: TREND: CONTACT:	Generally satisfactory but with significant localised problems Declining Phil McMahon 0117 975 0699 Reservoir Generally satisfactory but with significant localised problems
DESIGNATION: PRINCIPAL VULNERABILITY: DWINERSHIP: SITE NAME: DESIGNATION:	Prehistoric fields and settlements north exforming part of the Dartmeet coaxial field Scheduled Monument (No. 22369) Plant growth Local Authority Prehistoric fields, settlements and cairn soforming part of the Dartmeet coaxial field Scheduled Monument (No. 22370) Plant growth	ast of Venford Rese I system, Holne CONDITION: TREND: CONTACT: buth east of Venford I system, Holne	Generally satisfactory but with significant localised problems Declining Phil McMahon 0117 975 0699 Reservoir Generally satisfactory but with significant localised problems Declining
DESIGNATION: PRINCIPAL VULNERABILITY: DWNERSHIP: DESIGNATION: PRINCIPAL VULNERABILITY:	Prehistoric fields and settlements north exforming part of the Dartmeet coaxial field Scheduled Monument (No. 22369) Plant growth Local Authority Prehistoric fields, settlements and cairn soforming part of the Dartmeet coaxial field Scheduled Monument (No. 22370)	ast of Venford Rese I system, Holne CONDITION: TREND: CONTACT: outh east of Venford I system, Holne CONDITION:	Generally satisfactory but with significant localised problems Declining Phil McMahon 0117 975 0699 Reservoir Generally satisfactory but with significant localised problems
DESIGNATION: PRINCIPAL VULNERABILITY: DWNERSHIP: DESIGNATION: PRINCIPAL VULNERABILITY: DWNERSHIP:	Prehistoric fields and settlements north exforming part of the Dartmeet coaxial field Scheduled Monument (No. 22369) Plant growth Local Authority Prehistoric fields, settlements and cairn soforming part of the Dartmeet coaxial field Scheduled Monument (No. 22370) Plant growth	ast of Venford Resel system, Holne CONDITION: TREND: CONTACT: Outh east of Venford I system, Holne CONDITION: TREND:	Generally satisfactory but with significant localised problems Declining Phil McMahon 0117 975 0699 Reservoir Generally satisfactory but with significant localised problems Declining
DESIGNATION: PRINCIPAL VULNERABILITY: DOWNERSHIP: DESIGNATION: PRINCIPAL VULNERABILITY: DOWNERSHIP: DESIGNATION:	Prehistoric fields and settlements north exforming part of the Dartmeet coaxial field Scheduled Monument (No. 22369) Plant growth Local Authority Prehistoric fields, settlements and cairn soforming part of the Dartmeet coaxial field Scheduled Monument (No. 22370) Plant growth Local Authority	ast of Venford Resel system, Holne CONDITION: TREND: CONTACT: Outh east of Venford I system, Holne CONDITION: TREND:	Generally satisfactory but with significant localised problems Declining Phil McMahon 0117 975 0699 Reservoir Generally satisfactory but with significant localised problems Declining
DESIGNATION: PRINCIPAL VULNERABILITY: DWNERSHIP: DESIGNATION: PRINCIPAL VULNERABILITY: DWNERSHIP: DESIGNATION: DESIGNATION:	Prehistoric fields and settlements north exforming part of the Dartmeet coaxial field Scheduled Monument (No. 22369) Plant growth Local Authority Prehistoric fields, settlements and cairn soforming part of the Dartmeet coaxial field Scheduled Monument (No. 22370) Plant growth Local Authority Ringleshutes tinwork, Holne	ast of Venford Resel system, Holne CONDITION: TREND: CONTACT: Outh east of Venford I system, Holne CONDITION: TREND: CONTACT:	Generally satisfactory but with significant localised problems Declining Phil McMahon 0117 975 0699 Reservoir Generally satisfactory but with significant localised problems Declining Phil McMahon 0117 975 0699 Generally satisfactory
DESIGNATION: PRINCIPAL VULNERABILITY: DWNERSHIP: DESIGNATION: PRINCIPAL VULNERABILITY: DWNERSHIP: SITE NAME: DESIGNATION: PRINCIPAL VULNERABILITY: DESIGNATION:	Prehistoric fields and settlements north exforming part of the Dartmeet coaxial field. Scheduled Monument (No. 22369) Plant growth Local Authority Prehistoric fields, settlements and cairn soforming part of the Dartmeet coaxial field. Scheduled Monument (No. 22370) Plant growth Local Authority Ringleshutes tinwork, Holne Scheduled Monument (No. 24091)	ast of Venford Resel system, Holne CONDITION: TREND: CONTACT: Outh east of Venford I system, Holne CONDITION: TREND: CONTACT:	Generally satisfactory but with significant localised problems Declining Phil McMahon 0117 975 0699 Reservoir Generally satisfactory but with significant localised problems Declining Phil McMahon 0117 975 0699 Generally satisfactory but with significant localised problems
DESIGNATION: PRINCIPAL VULNERABILITY: OWNERSHIP: DESIGNATION: PRINCIPAL VULNERABILITY: OWNERSHIP: SITE NAME: DESIGNATION: PRINCIPAL VULNERABILITY: OWNERSHIP: DESIGNATION: OWNERSHIP:	Prehistoric fields and settlements north exforming part of the Dartmeet coaxial field. Scheduled Monument (No. 22369) Plant growth Local Authority Prehistoric fields, settlements and cairn so forming part of the Dartmeet coaxial field. Scheduled Monument (No. 22370) Plant growth Local Authority Ringleshutes tinwork, Holne Scheduled Monument (No. 24091) Scrub / tree growth	ast of Venford Resel system, Holne CONDITION: TREND: CONTACT: Outh east of Venford I system, Holne CONDITION: TREND: CONTACT: TREND: CONDITION: TREND: CONDITION:	Generally satisfactory but with significant localised problems Declining Phil McMahon 0117 975 0699 Reservoir Generally satisfactory but with significant localised problems Declining Phil McMahon 0117 975 0699 Generally satisfactory but with significant localised problems Declining Phil McMahon 0117 975 0699
DESIGNATION: PRINCIPAL VULNERABILITY: DWNERSHIP: DESIGNATION: PRINCIPAL VULNERABILITY: DWNERSHIP: DESIGNATION: PRINCIPAL VULNERABILITY: DWNERSHIP: DESIGNATION: PRINCIPAL VULNERABILITY: DWNERSHIP:	Prehistoric fields and settlements north exforming part of the Dartmeet coaxial field. Scheduled Monument (No. 22369) Plant growth Local Authority Prehistoric fields, settlements and cairn so forming part of the Dartmeet coaxial field. Scheduled Monument (No. 22370) Plant growth Local Authority Ringleshutes tinwork, Holne Scheduled Monument (No. 24091) Scrub / tree growth Local Authority	ast of Venford Resel system, Holne CONDITION: TREND: CONTACT: Outh east of Venford I system, Holne CONDITION: TREND: CONTACT: TREND: CONDITION: TREND: CONDITION:	Generally satisfactory but with significant localised problems Declining Phil McMahon 0117 975 0699 Reservoir Generally satisfactory but with significant localised problems Declining Phil McMahon 0117 975 0699 Generally satisfactory but with significant localised problems Declining Phil McMahon 0117 975 0699
	Prehistoric fields and settlements north exforming part of the Dartmeet coaxial field. Scheduled Monument (No. 22369) Plant growth Local Authority Prehistoric fields, settlements and cairn soforming part of the Dartmeet coaxial field. Scheduled Monument (No. 22370) Plant growth Local Authority Ringleshutes tinwork, Holne Scheduled Monument (No. 24091) Scrub / tree growth Local Authority Stone hut circle and length of boundary was a set of the Dartmeet coaxial field.	ast of Venford Resell system, Holne CONDITION: TREND: CONTACT: Outh east of Venford I system, Holne CONDITION: TREND: CONTACT: CONDITION: TREND: CONTACT:	Generally satisfactory but with significant localised problems Declining Phil McMahon 0117 975 0699 Reservoir Generally satisfactory but with significant localised problems Declining Phil McMahon 0117 975 0699 Generally satisfactory but with significant localised problems Declining Phil McMahon 0117 975 0699 west of Venford Reservoir dam, Holne Generally unsatisfactory

- A Immediate risk of further rapid deterioration or loss of fabric; no solution agreed.

 B Immediate risk of further rapid deterioration or loss of fabric; solution agreed but not yet implemented.
- C Slow decay; no solution agreed.
- D Slow decay; solution agreed but not yet implemented.
- E Under repair or in fair to good repair, but no user identified; or under threat of vacancy with no obvious new user (applicable only to buildings capable of beneficial use).
- F Repair scheme in progress and (where applicable) end use or user identified; functionally redundant buildings with new use agreed but not yet implemented.

NOTE: NOTE: If the priority category has changed since the 2009 register, the previous category is given in brackets.

SITE NAME:	Three stone hut circles 780m SSW of Venfo	ord Reservoir dam	n, Holne
DESIGNATION:	Scheduled Monument (No. 22371)	CONDITION:	Generally satisfactory but with significant localised problems
PRINCIPAL VULNERABILITY:	Plant growth	TREND:	Declining
OWNERSHIP:	Utility	CONTACT:	Phil McMahon 0117 975 0699
SITE NAME:	Cairn 240m north of Crownley Parks, Ilsing	gton	
DESIGNATION:	Scheduled Monument (No. 34423)	CONDITION:	Generally satisfactory
JESIGINATION.	scheduled Floridificht (140. 3 F123)	CONDITION.	but with significant localised problems
PRINCIPAL VULNERABILITY:	Scrub / tree growth	TREND:	Declining
DWNERSHIP:	Private	CONTACT:	Phil McMahon 0117 975 0699
ITE NAME:	Hut circles east of the Saddle Tor, Ilsington		
DESIGNATION:	Scheduled Monument (No. DV929)	CONDITION:	Generally satisfactory
	,		but with significant localised problems
RINCIPAL VULNERABILITY:	Plant growth	TREND:	Declining
OWNERSHIP:	Private	CONTACT:	Phil McMahon 0117 975 0699
	Davind wanth cast of Ualvall Tau llainston		
SITE NAME:	Pound north east of Holwell Tor, Ilsington		
DESIGNATION:	Scheduled Monument (No. DV451)	CONDITION:	Generally unsatisfactory
			with major localised problems
RINCIPAL VULNERABILITY:	Plant growth	TREND:	Declining
DWNERSHIP:	Local Authority	CONTACT:	Phil McMahon 0117 975 0699
SITE NAME:	Settlement on Smallacombe Rocks, Ilsington	n	
DESIGNATION:	Scheduled Monument (No. DV452)	CONDITION:	Generally satisfactory
			but with significant localised problems
PRINCIPAL VULNERABILITY:	Plant growth	TREND:	Declining
DWNERSHIP:	Government or Agency	CONTACT:	Phil McMahon 0117 975 0699
ITE NAME:	Settlement west of Holwell Tor, Ilsington		
DESIGNATION:	Scheduled Monument (No. DV450)	CONDITION:	Generally unsatisfactory
			with major localised problems
RINCIPAL VULNERABILITY:	Plant growth	TREND:	Declining
WNERSHIP:	Local Authority	CONTACT:	Phil McMahon 0117 975 0699
SITE NAME:	Two ring cairns 330m south east of Coldha	rbour Cross, Lode	diswell
	Two ring cairns 330m south east of Coldha Scheduled Monument (No. 24852)	rbour Cross, Lode	Generally unsatisfactory
DESIGNATION:	Scheduled Monument (No. 24852)	CONDITION:	Generally unsatisfactory with major localised problems
DESIGNATION: PRINCIPAL VULNERABILITY:	Scheduled Monument (No. 24852) Dumping	CONDITION: TREND:	Generally unsatisfactory with major localised problems Declining
DESIGNATION: PRINCIPAL VULNERABILITY:	Scheduled Monument (No. 24852)	CONDITION:	Generally unsatisfactory with major localised problems
DESIGNATION: PRINCIPAL VULNERABILITY: OWNERSHIP: SITE NAME:	Scheduled Monument (No. 24852) Dumping	CONDITION: TREND: CONTACT:	Generally unsatisfactory with major localised problems Declining Phil McMahon 0117 975 0699
DESIGNATION: PRINCIPAL VULNERABILITY: DWNERSHIP:	Scheduled Monument (No. 24852) Dumping Private Stone hut circle 530m ESE of Nodden Gate	CONDITION: TREND: CONTACT:	Generally unsatisfactory with major localised problems Declining Phil McMahon 0117 975 0699 ord Generally satisfactory
DESIGNATION: PRINCIPAL VULNERABILITY: DWNERSHIP: ITE NAME:	Scheduled Monument (No. 24852) Dumping Private Stone hut circle 530m ESE of Nodden Gate forming an outlying part of a stone hut circle	CONDITION: TREND: CONTACT: e settlement, Lydfo	Generally unsatisfactory with major localised problems Declining Phil McMahon 0117 975 0699

- A Immediate risk of further rapid deterioration or loss of fabric; no solution agreed.

 Immediate risk of further rapid deterioration or loss of fabric; solution agreed but not yet implemented.
- C Slow decay; no solution agreed.
- D Slow decay; solution agreed but not yet implemented.
- E Under repair or in fair to good repair, but no user identified; or under threat of vacancy with no obvious new user (applicable only to buildings capable of beneficial use).
- F Repair scheme in progress and (where applicable) end use or user identified; functionally redundant buildings with new use agreed but not yet implemented.

SITE NAME:	Stone hut circle 610m ESE of Nodden Gat forming an outlying part of a stone hut circ		ord
DESIGNATION:	Scheduled Monument (No. 24074)	CONDITION:	Generally satisfactory but with significant localised problems
PRINCIPAL VULNERABILITY:	Plant growth	TREND:	Declining
DWNERSHIP:	Private	CONTACT:	Phil McMahon 0117 975 0699
ITE NAME:	Site of deserted village and field system at	Challacombe, Man	aton
DESIGNATION:	Scheduled Monument (No. DV518)	CONDITION:	Generally satisfactory
			but with significant localised problems
RINCIPAL VULNERABILITY:	Plant growth	TREND:	Declining
DWNERSHIP:	Private	CONTACT:	Phil McMahon 0117 975 0699
ITE NAME:	Three hut circles at north end of Vogwell	Down, Manaton	
designation:	Scheduled Monument (No. DV757)	CONDITION:	Generally unsatisfactory
	F		with major localised problems
PRINCIPAL VULNERABILITY:	Extensive stock erosion	TREND:	Declining
DWNERSHIP:	Private	CONTACT:	Phil McMahon 0117 975 0699
SITE NAME:	Four round barrows on Wigford Down, M	eavy	
DESIGNATION:	Scheduled Monument (No. DV435)	CONDITION:	Generally satisfactory but with significant localised problems
PRINCIPAL VULNERABILITY:	Plant growth	TREND:	Declining
DWNERSHIP:	Private	CONTACT:	Phil McMahon 0117 975 0699
ITE NAME:	Greenwell Girt socket stone 600m SSW c	of Lovaton hamlet,	Meavy
DESIGNATION:	Scheduled Monument (No. 24814)	CONDITION:	Unknown
RINCIPAL VULNERABILITY:	Other	TREND:	Unknown
DWNERSHIP:	Private	CONTACT:	Phil McMahon 0117 975 0699
SITE NAME:	Hut circle on Wigford Down, Meavy		
DESIGNATION:	Scheduled Monument (No. DV564)	CONDITION:	Generally satisfactory
			but with significant localised problems
RINCIPAL VULNERABILITY:	Plant growth	TREND:	
	Plant growth Private	TREND: CONTACT:	but with significant localised problems Declining Phil McMahon 0117 975 0699
DWNERSHIP:	-	CONTACT:	Declining
OWNERSHIP: ITE NAME:	Private	CONTACT:	Declining Phil McMahon 0117 975 0699 Generally unsatisfactory
OWNERSHIP: ITE NAME: DESIGNATION:	Private Hut circles south east of Brisworthy, Meav Scheduled Monument (No. DV432)	CONTACT:	Declining Phil McMahon 0117 975 0699 Generally unsatisfactory with major localised problems
OWNERSHIP: ITE NAME: DESIGNATION: RINCIPAL VULNERABILITY:	Private Hut circles south east of Brisworthy, Meav Scheduled Monument (No. DV432) Plant growth	y Condition:	Declining Phil McMahon 0117 975 0699 Generally unsatisfactory with major localised problems Declining
OWNERSHIP: ITE NAME: DESIGNATION: RINCIPAL VULNERABILITY:	Private Hut circles south east of Brisworthy, Meav Scheduled Monument (No. DV432)	CONTACT: y CONDITION: TREND:	Declining Phil McMahon 0117 975 0699 Generally unsatisfactory with major localised problems
PRINCIPAL VULNERABILITY: DWNERSHIP: SITE NAME: DESIGNATION: PRINCIPAL VULNERABILITY: DWNERSHIP:	Private Hut circles south east of Brisworthy, Meav Scheduled Monument (No. DV432) Plant growth	CONTACT: Y CONDITION: TREND: CONTACT:	Declining Phil McMahon 0117 975 0699 Generally unsatisfactory with major localised problems Declining Phil McMahon 0117 975 0699
OWNERSHIP: ITE NAME: DESIGNATION: RINCIPAL VULNERABILITY: DWNERSHIP:	Private Hut circles south east of Brisworthy, Meav Scheduled Monument (No. DV432) Plant growth Private	CONTACT: Y CONDITION: TREND: CONTACT:	Declining Phil McMahon 0117 975 0699 Generally unsatisfactory with major localised problems Declining Phil McMahon 0117 975 0699 of Dewerstone Cottage, Meavy Generally unsatisfactory
OWNERSHIP: ITE NAME: DESIGNATION: RINCIPAL VULNERABILITY: DWNERSHIP: ITE NAME:	Private Hut circles south east of Brisworthy, Meav Scheduled Monument (No. DV432) Plant growth Private Prehistoric enclosures on Dewerstone Hill	CONTACT: y CONDITION: TREND: CONTACT: I, 500m south east	Declining Phil McMahon 0117 975 0699 Generally unsatisfactory with major localised problems Declining Phil McMahon 0117 975 0699 of Dewerstone Cottage, Meavy

- A Immediate risk of further rapid deterioration or loss of fabric; no solution agreed.

 B Immediate risk of further rapid deterioration or loss of fabric; solution agreed but not yet implemented.
- C Slow decay; no solution agreed.
- D Slow decay; solution agreed but not yet implemented.
- E Under repair or in fair to good repair, but no user identified; or under threat of vacancy with no obvious new user (applicable only to buildings capable of beneficial use).
- F Repair scheme in progress and (where applicable) end use or user identified; functionally redundant buildings with new use agreed but not yet implemented.

SITE NAME:	Round barrow north of Cadworthy Wood, Mea	vy	
DESIGNATION:	Scheduled Monument (No. DV565)	CONDITION:	Generally satisfactory but with significant localised problems
PRINCIPAL VULNERABILITY:	Plant growth	TREND:	Declining
OWNERSHIP:	Private	CONTACT:	Phil McMahon 0117 975 0699
SITE NAME:	Settlement on Wigford Down south of Durance	e, Meavy	
DESIGNATION:	Scheduled Monument (No. DV436)	CONDITION:	Generally satisfactory but with significant localised problems
PRINCIPAL VULNERABILITY:	Plant growth	TREND:	Declining
OWNERSHIP:	Private	CONTACT:	Phil McMahon 0117 975 0699
SITE NAME:	Settlement on Wigford Down, Meavy		
DESIGNATION:	Scheduled Monument (No. DV563)	CONDITION:	Generally satisfactory but with significant localised problems
PRINCIPAL VULNERABILITY:	Plant growth	TREND:	Declining
OWNERSHIP:	Private	CONTACT:	Phil McMahon 0117 975 0699
SITE NAME:	Three hut circles north west of Cadworthy, Me	avy	
DESIGNATION:	Scheduled Monument (No. DV566)	CONDITION:	Generally unsatisfactory with major localised problems
PRINCIPAL VULNERABILITY:	Plant growth	TREND:	Declining
OWNERSHIP:	Private	CONTACT:	Phil McMahon 0117 975 0699
SITE NAME:	Three hut circles on south part of Wigford Dov	vn, Meavy	
DESIGNATION:	Scheduled Monument (No. DV562)	CONDITION:	Generally satisfactory but with significant localised problems
PRINCIPAL VULNERABILITY:	Plant growth	TREND:	Declining
OWNERSHIP:	Private	CONTACT:	Phil McMahon 0117 975 0699
SITE NAME:	Two hut circles south of Catstor Down, Meavy		
DESIGNATION:	Scheduled Monument (No. DV561)	CONDITION:	Generally satisfactory but with significant localised problems
PRINCIPAL VULNERABILITY:	Plant growth	TREND:	Declining
OWNERSHIP:	Private	CONTACT:	Phil McMahon 0117 975 0699
SITE NAME:	Enclosure south west of Hingston Rocks, More	conhampstead	I
DESIGNATION:	Scheduled Monument (No. DV330)	CONDITION:	Generally unsatisfactory with major localised problems
PRINCIPAL VULNERABILITY:	Scrub / tree growth	TREND:	Declining
OWNERSHIP:	Private	CONTACT:	Phil McMahon 0117 975 0699
SITE NAME:	Wooston Castle, Moretonhampstead		
DESIGNATION:	Scheduled Monument (No. DV265)	CONDITION:	Generally satisfactory but with significant localised problems
PRINCIPAL VULNERABILITY:	Scrub / tree growth	TREND:	Declining
OWNERSHIP:	Private	CONTACT:	Phil McMahon 0117 975 0699

- A Immediate risk of further rapid deterioration or loss of fabric; no solution agreed.

 B Immediate risk of further rapid deterioration or loss of fabric; solution agreed but not yet implemented.
- C Slow decay; no solution agreed.
- D Slow decay; solution agreed but not yet implemented.
- E Under repair or in fair to good repair, but no user identified; or under threat of vacancy with no obvious new user (applicable only to buildings capable of beneficial use).
- F Repair scheme in progress and (where applicable) end use or user identified; functionally redundant buildings with new use agreed but not yet implemented.

SITE NAME:	Four hut circles north of Bush Down, Nor	rth Bovey	
DESIGNATION:	Scheduled Monument (No. DV971)	CONDITION:	Generally satisfactory but with significant localised problems
PRINCIPAL VULNERABILITY:	Plant growth	TREND:	Declining
OWNERSHIP:	Private	CONTACT:	Phil McMahon 0117 975 0699
SITE NAME:	Prehistoric settlement and field system 240	0m east of Challac	ombe Cross, North Bovey
DESIGNATION:	Scheduled Monument (No. 22376)	CONDITION:	Generally satisfactory but with minor localised problems
PRINCIPAL VULNERABILITY:	Plant growth	TREND:	Declining
OWNERSHIP:	Private	CONTACT:	Phil McMahon 0117 975 0699
SITE NAME:	Two hut circles north west of Bush Down,	, North Bovey	
DESIGNATION:	Scheduled Monument (No. DV970)	CONDITION:	Generally unsatisfactory with major localised problems
PRINCIPAL VULNERABILITY:	Plant growth	TREND:	Declining
OWNERSHIP:	Private	CONTACT:	Phil McMahon 0117 975 0699
SITE NAME:	Cairnfield 460m south east of Cox Tor, Pet	ter Tavy	
DESIGNATION:	Scheduled Monument (No. 22365)	CONDITION:	Generally satisfactory but with significant localised problems
PRINCIPAL VULNERABILITY:	Plant growth	TREND:	Declining
OWNERSHIP:	Private	CONTACT:	Phil McMahon 0117 975 0699
SITE NAME:	Cairnfield and two stone hut circles 490m	and 550m south v	vest of Cox Tor, Peter Tavy
DESIGNATION:	Scheduled Monument (No. 22364)	CONDITION:	Generally satisfactory but with significant localised problems
PRINCIPAL VULNERABILITY:	Plant growth	TREND:	Declining
OWNERSHIP:	Private	CONTACT:	Phil McMahon 0117 975 0699
	Coaxial field system and prehistoric settlement 410m west of Cox Tor, Peter Tavy		
SITE NAME:	Coaxial field system and prehistoric settler	ment 410m west o	f Cox Tor, Peter Tavy
	Coaxial field system and prehistoric settler Scheduled Monument (No. 22361)	ment 410m west o	f Cox Tor, Peter Tavy Generally satisfactory but with significant localised problems
designation:	· · ·		Generally satisfactory
DESIGNATION: PRINCIPAL VULNERABILITY:	Scheduled Monument (No. 22361)	CONDITION:	Generally satisfactory but with significant localised problems
SITE NAME: DESIGNATION: PRINCIPAL VULNERABILITY: OWNERSHIP: SITE NAME:	Scheduled Monument (No. 22361) Plant growth	CONDITION: TREND: CONTACT: axial field system	Generally satisfactory but with significant localised problems Declining Phil McMahon 0117 975 0699
DESIGNATION: PRINCIPAL VULNERABILITY: OWNERSHIP: SITE NAME:	Scheduled Monument (No. 22361) Plant growth Private Eluvial tin streamworks and prehistoric coa	CONDITION: TREND: CONTACT: axial field system	Generally satisfactory but with significant localised problems Declining Phil McMahon 0117 975 0699
DESIGNATION: PRINCIPAL VULNERABILITY: DWNERSHIP: SITE NAME: DESIGNATION:	Scheduled Monument (No. 22361) Plant growth Private Eluvial tin streamworks and prehistoric coatogether with other archaeological remains	CONDITION: TREND: CONTACT: axial field system as on Whitchurch C	Generally satisfactory but with significant localised problems Declining Phil McMahon 0117 975 0699 Common, Peter Tavy Generally satisfactory but with significant localised problems Unknown
DESIGNATION: PRINCIPAL VULNERABILITY: DWNERSHIP: SITE NAME: DESIGNATION:	Scheduled Monument (No. 22361) Plant growth Private Eluvial tin streamworks and prehistoric coatogether with other archaeological remains Scheduled Monument (No. 22234)	CONDITION: TREND: CONTACT: Daxial field system as on Whitchurch C	Generally satisfactory but with significant localised problems Declining Phil McMahon 0117 975 0699 Common, Peter Tavy Generally satisfactory but with significant localised problems
DESIGNATION: PRINCIPAL VULNERABILITY: OWNERSHIP:	Scheduled Monument (No. 22361) Plant growth Private Eluvial tin streamworks and prehistoric coatogether with other archaeological remains Scheduled Monument (No. 22234) Plant growth	CONDITION: TREND: CONTACT: Daxial field system is on Whitchurch C CONDITION: TREND: CONTACT:	Generally satisfactory but with significant localised problems Declining Phil McMahon 0117 975 0699 Common, Peter Tavy Generally satisfactory but with significant localised problems Unknown
DESIGNATION: PRINCIPAL VULNERABILITY: OWNERSHIP: SITE NAME: DESIGNATION: PRINCIPAL VULNERABILITY: OWNERSHIP:	Scheduled Monument (No. 22361) Plant growth Private Eluvial tin streamworks and prehistoric coatogether with other archaeological remains Scheduled Monument (No. 22234) Plant growth Private	CONDITION: TREND: CONTACT: Daxial field system is on Whitchurch C CONDITION: TREND: CONTACT:	Generally satisfactory but with significant localised problems Declining Phil McMahon 0117 975 0699 Common, Peter Tavy Generally satisfactory but with significant localised problems Unknown
DESIGNATION: PRINCIPAL VULNERABILITY: OWNERSHIP: SITE NAME: DESIGNATION: PRINCIPAL VULNERABILITY: OWNERSHIP:	Scheduled Monument (No. 22361) Plant growth Private Eluvial tin streamworks and prehistoric coatogether with other archaeological remains Scheduled Monument (No. 22234) Plant growth Private Enclosed settlement 420m south of Doeto	condition: TREND: contact: axial field system is on Whitchurch C condition: TREND: contact:	Generally satisfactory but with significant localised problems Declining Phil McMahon 0117 975 0699 Common, Peter Tavy Generally satisfactory but with significant localised problems Unknown Phil McMahon 0117 975 0699 Generally satisfactory

- A Immediate risk of further rapid deterioration or loss of fabric; no solution agreed.

 Immediate risk of further rapid deterioration or loss of fabric; solution agreed but not yet implemented.
- C Slow decay; no solution agreed.
- D Slow decay; solution agreed but not yet implemented.
- E Under repair or in fair to good repair, but no user identified; or under threat of vacancy with no obvious new user (applicable only to buildings capable of beneficial use).
- F Repair scheme in progress and (where applicable) end use or user identified; functionally redundant buildings with new use agreed but not yet implemented.

SITE NAME:	Prehistoric settlement 610m south west o	of Cox Tor, Peter Ta	vy
DESIGNATION:	Scheduled Monument (No. 22362)	CONDITION:	Generally satisfactory
			but with significant localised problems
PRINCIPAL VULNERABILITY:	Plant growth	TREND:	Declining
OWNERSHIP:	Private	CONTACT:	Phil McMahon 0117 975 0699
SITE NAME:	Stone hut circle and a short length of bou circle settlement on the north east slope of		
DESIGNATION:	Scheduled Monument (No. 20397)	CONDITION:	Generally satisfactory but with significant localised problems
PRINCIPAL VULNERABILITY:	Plant growth	TREND:	Declining
OWNERSHIP:	Private	CONTACT:	Phil McMahon 0117 975 0699
TITE NAME:	Stone hut circle and field-plots 100m east	of Ger Tor, Peter T	avy
DESIGNATION:	Scheduled Monument (No. 22245)	CONDITION:	Generally unsatisfactory with major localised problems
PRINCIPAL VULNERABILITY:	Plant growth	TREND:	Declining
OWNERSHIP:	Government or Agency	CONTACT:	Phil McMahon 0117 975 0699
SITE NAME:	Two stone hut circles 450m SSE of Ger To	or, Peter Tavy	
DESIGNATION:	Scheduled Monument (No. 22316)	CONDITION:	Generally satisfactory but with significant localised problems
RINCIPAL VULNERABILITY:	Plant growth	TREND:	Declining
OWNERSHIP:	Government or Agency	CONTACT:	Phil McMahon 0117 975 0699
OWNERSHIP: SITE NAME:	A stone alignment, kerbed cairn, prehistor a vermin trap and animal runs 720m south	ic settlement, four	pillow mounds,
SITE NAME:	A stone alignment, kerbed cairn, prehistor	ic settlement, four	pillow mounds,
dite name: Designation:	A stone alignment, kerbed cairn, prehistor a vermin trap and animal runs 720m south	ic settlement, four n west of Great Tro	pillow mounds, wlesworthy Tor, Shaugh Prior Generally satisfactory
SITE NAME: DESIGNATION: PRINCIPAL VULNERABILITY:	A stone alignment, kerbed cairn, prehistor a vermin trap and animal runs 720m south Scheduled Monument (No. 24229)	ic settlement, four n west of Great Tro CONDITION:	pillow mounds, wlesworthy Tor, Shaugh Prior Generally satisfactory but with significant localised problems
DESIGNATION: PRINCIPAL VULNERABILITY: OWNERSHIP:	A stone alignment, kerbed cairn, prehistor a vermin trap and animal runs 720m south Scheduled Monument (No. 24229) Plant growth	ic settlement, four n west of Great Tro CONDITION: TREND: CONTACT:	pillow mounds, wlesworthy Tor, Shaugh Prior Generally satisfactory but with significant localised problems Declining Phil McMahon 0117 975 0699
DESIGNATION: PRINCIPAL VULNERABILITY: DWNERSHIP: SITE NAME:	A stone alignment, kerbed cairn, prehistor a vermin trap and animal runs 720m south Scheduled Monument (No. 24229) Plant growth Private	ic settlement, four n west of Great Tro CONDITION: TREND: CONTACT:	pillow mounds, wlesworthy Tor, Shaugh Prior Generally satisfactory but with significant localised problems Declining Phil McMahon 0117 975 0699 vorthy Clam, Shaugh Prior Generally satisfactory
DESIGNATION: PRINCIPAL VULNERABILITY: DWNERSHIP: SITE NAME: DESIGNATION:	A stone alignment, kerbed cairn, prehistor a vermin trap and animal runs 720m south Scheduled Monument (No. 24229) Plant growth Private Agglomerated enclosure with hut circles s Scheduled Monument (No. 10693)	ic settlement, four newest of Great Tro CONDITION: TREND: CONTACT: outh west of Ditsv	pillow mounds, wlesworthy Tor, Shaugh Prior Generally satisfactory but with significant localised problems Declining Phil McMahon 0117 975 0699 vorthy Clam, Shaugh Prior Generally satisfactory but with significant localised problems
DESIGNATION: PRINCIPAL VULNERABILITY: DWNERSHIP: SITE NAME: DESIGNATION: PRINCIPAL VULNERABILITY:	A stone alignment, kerbed cairn, prehistor a vermin trap and animal runs 720m south Scheduled Monument (No. 24229) Plant growth Private Agglomerated enclosure with hut circles s	ic settlement, four newst of Great Tro CONDITION: TREND: CONTACT: couth west of Ditsy CONDITION:	pillow mounds, wlesworthy Tor, Shaugh Prior Generally satisfactory but with significant localised problems Declining Phil McMahon 0117 975 0699 vorthy Clam, Shaugh Prior Generally satisfactory
DESIGNATION: PRINCIPAL VULNERABILITY: OWNERSHIP: DESIGNATION: PRINCIPAL VULNERABILITY: OWNERSHIP:	A stone alignment, kerbed cairn, prehistor a vermin trap and animal runs 720m south Scheduled Monument (No. 24229) Plant growth Private Agglomerated enclosure with hut circles s Scheduled Monument (No. 10693) Plant growth	ic settlement, four newst of Great Tro CONDITION: TREND: CONTACT: CONDITION: TREND: CONTACT: Wo vermin traps an	pillow mounds, wlesworthy Tor, Shaugh Prior Generally satisfactory but with significant localised problems Declining Phil McMahon 0117 975 0699 vorthy Clam, Shaugh Prior Generally satisfactory but with significant localised problems Declining Phil McMahon 0117 975 0699
DESIGNATION: PRINCIPAL VULNERABILITY: DWNIERSHIP: DESIGNATION: PRINCIPAL VULNERABILITY: DWNIERSHIP: DWNIERSHIP:	A stone alignment, kerbed cairn, prehistor a vermin trap and animal runs 720m south Scheduled Monument (No. 24229) Plant growth Private Agglomerated enclosure with hut circles s Scheduled Monument (No. 10693) Plant growth Private An enclosed settlement, length of reave, tv	ic settlement, four newst of Great Tro CONDITION: TREND: CONTACT: CONDITION: TREND: CONTACT: Wo vermin traps an	pillow mounds, wlesworthy Tor, Shaugh Prior Generally satisfactory but with significant localised problems Declining Phil McMahon 0117 975 0699 vorthy Clam, Shaugh Prior Generally satisfactory but with significant localised problems Declining Phil McMahon 0117 975 0699
DESIGNATION: PRINCIPAL VULNERABILITY: DWNERSHIP: DESIGNATION: PRINCIPAL VULNERABILITY: DWNERSHIP: SITE NAME: DESIGNATION:	A stone alignment, kerbed cairn, prehistor a vermin trap and animal runs 720m south Scheduled Monument (No. 24229) Plant growth Private Agglomerated enclosure with hut circles s Scheduled Monument (No. 10693) Plant growth Private An enclosed settlement, length of reave, tv 770m east of Trowlesworthy Warren House	ic settlement, four newest of Great Tro CONDITION: TREND: CONTACT: CONDITION: TREND: CONDITION: TREND: CONTACT: wo vermin traps and se, Shaugh Prior	pillow mounds, wlesworthy Tor, Shaugh Prior Generally satisfactory but with significant localised problems Declining Phil McMahon 0117 975 0699 vorthy Clam, Shaugh Prior Generally satisfactory but with significant localised problems Declining Phil McMahon 0117 975 0699 d a pillow mound Generally satisfactory
DESIGNATION: PRINCIPAL VULNERABILITY: DWNERSHIP: DESIGNATION: PRINCIPAL VULNERABILITY: DWNERSHIP: DESIGNATION: PRINCIPAL VULNERABILITY:	A stone alignment, kerbed cairn, prehistor a vermin trap and animal runs 720m south Scheduled Monument (No. 24229) Plant growth Private Agglomerated enclosure with hut circles s Scheduled Monument (No. 10693) Plant growth Private An enclosed settlement, length of reave, tv 770m east of Trowlesworthy Warren House Scheduled Monument (No. 28654)	ic settlement, four west of Great Tro CONDITION: TREND: CONTACT: Outh west of Ditsw CONDITION: TREND: CONTACT: wo vermin traps an se, Shaugh Prior CONDITION:	pillow mounds, wlesworthy Tor, Shaugh Prior Generally satisfactory but with significant localised problems Declining Phil McMahon 0117 975 0699 vorthy Clam, Shaugh Prior Generally satisfactory but with significant localised problems Declining Phil McMahon 0117 975 0699 d a pillow mound Generally satisfactory but with significant localised problems
DESIGNATION: PRINCIPAL VULNERABILITY: OWNERSHIP: DESIGNATION: PRINCIPAL VULNERABILITY: OWNERSHIP: DESIGNATION: PRINCIPAL VULNERABILITY: OWNERSHIP: DESIGNATION: PRINCIPAL VULNERABILITY: OWNERSHIP:	A stone alignment, kerbed cairn, prehistor a vermin trap and animal runs 720m south Scheduled Monument (No. 24229) Plant growth Private Agglomerated enclosure with hut circles s Scheduled Monument (No. 10693) Plant growth Private An enclosed settlement, length of reave, tv 770m east of Trowlesworthy Warren House Scheduled Monument (No. 28654) Plant growth	ic settlement, four west of Great Tro CONDITION: TREND: CONTACT: Outh west of Ditsw CONDITION: TREND: CONTACT: wo vermin traps an se, Shaugh Prior CONDITION: TREND: CONTACT:	pillow mounds, wlesworthy Tor, Shaugh Prior Generally satisfactory but with significant localised problems Declining Phil McMahon 0117 975 0699 worthy Clam, Shaugh Prior Generally satisfactory but with significant localised problems Declining Phil McMahon 0117 975 0699 d a pillow mound Generally satisfactory but with significant localised problems Declining Phil McMahon 0117 975 0699
DESIGNATION: PRINCIPAL VULNERABILITY: DWNERSHIP: DESIGNATION: PRINCIPAL VULNERABILITY: DWNERSHIP: DESIGNATION: PRINCIPAL VULNERABILITY: DWNERSHIP: DESIGNATION: PRINCIPAL VULNERABILITY: DWNERSHIP:	A stone alignment, kerbed cairn, prehistor a vermin trap and animal runs 720m south Scheduled Monument (No. 24229) Plant growth Private Agglomerated enclosure with hut circles s Scheduled Monument (No. 10693) Plant growth Private An enclosed settlement, length of reave, tv 770m east of Trowlesworthy Warren House Scheduled Monument (No. 28654) Plant growth Private	ic settlement, four west of Great Tro CONDITION: TREND: CONTACT: Outh west of Ditsw CONDITION: TREND: CONTACT: wo vermin traps an se, Shaugh Prior CONDITION: TREND: CONTACT:	pillow mounds, wlesworthy Tor, Shaugh Prior Generally satisfactory but with significant localised problems Declining Phil McMahon 0117 975 0699 vorthy Clam, Shaugh Prior Generally satisfactory but with significant localised problems Declining Phil McMahon 0117 975 0699 d a pillow mound Generally satisfactory but with significant localised problems Declining Phil McMahon 0117 975 0699 of Trowlesworthy Warren House, Shaugh Generally satisfactory
	A stone alignment, kerbed cairn, prehistor a vermin trap and animal runs 720m south Scheduled Monument (No. 24229) Plant growth Private Agglomerated enclosure with hut circles s Scheduled Monument (No. 10693) Plant growth Private An enclosed settlement, length of reave, tv 770m east of Trowlesworthy Warren House Scheduled Monument (No. 28654) Plant growth Private An unenclosed stone hut circle settlement	ic settlement, four newst of Great Tro CONDITION: TREND: CONTACT: CONDITION: TREND: CONTACT: WO vermin traps and se, Shaugh Prior CONDITION: TREND: CONTACT: t 760m north east	pillow mounds, wlesworthy Tor, Shaugh Prior Generally satisfactory but with significant localised problems Declining Phil McMahon 0117 975 0699 vorthy Clam, Shaugh Prior Generally satisfactory but with significant localised problems Declining Phil McMahon 0117 975 0699 d a pillow mound Generally satisfactory but with significant localised problems Declining Phil McMahon 0117 975 0699 of Trowlesworthy Warren House, Shaugh

- A Immediate risk of further rapid deterioration or loss of fabric; no solution agreed.

 B Immediate risk of further rapid deterioration or loss of fabric; solution agreed but not yet implemented.
- C Slow decay; no solution agreed.
- D Slow decay; solution agreed but not yet implemented.
- E Under repair or in fair to good repair, but no user identified; or under threat of vacancy with no obvious new user (applicable only to buildings capable of beneficial use).
- F Repair scheme in progress and (where applicable) end use or user identified; functionally redundant buildings with new use agreed but not yet implemented.

NOTE: NOTE: If the priority category has changed since the 2009 register, the previous category is given in brackets.

ABBREVIATIONS

SITE NAME:	Barrow near Shaugh Cross, Shaugh Prior		
DESIGNATION:	Scheduled Monument (No. DV275)	CONDITION:	Generally unsatisfactory with major localised problems
PRINCIPAL VULNERABILITY:	Plant growth	TREND:	Declining
OWNERSHIP:	Private	CONTACT:	Phil McMahon 0117 975 0699
SITE NAME:	Cairn south of Mill Corner, Shaugh Prior		
SITE I WILL			
DESIGNATION:	Scheduled Monument (No. 10679)	CONDITION:	Generally satisfactory but with significant localised problems
PRINCIPAL VULNERABILITY:	Plant growth	TREND:	Declining
OWNERSHIP:	Private	CONTACT:	Phil McMahon 0117 975 0699
SITE NAME:	Cairn with a cist east of Willings Walls Rea	ve, Shaugh Prior	
DESIGNATION:	Scheduled Monument (No. 10649)	CONDITION:	Generally satisfactory
	,		but with significant localised problems
PRINCIPAL VULNERABILITY:	Plant growth	TREND:	Declining
OWNERSHIP:	Private	CONTACT:	Phil McMahon 0117 975 0699
SITE NAME:	Cairn with a cist, one of several on the wes	stern edge of Lee	Moor, Shaugh Prior
designation:	Scheduled Monument (No. 10641)	CONDITION:	Generally satisfactory but with minor localised problems
PRINCIPAL VULNERABILITY:	Plant growth	TREND:	Declining
OWNERSHIP:	Private	CONTACT:	Phil McMahon 0117 975 0699
SITE NAME:	Cross Dyke reave, Shaugh Prior		
DESIGNATION:	Scheduled Monument (No. 10611)	CONDITION:	Generally satisfactory but with significant localised problems
PRINCIPAL VULNERABILITY:	Plant growth	TREND:	Declining
OWNERSHIP:	Private	CONTACT:	Phil McMahon 0117 975 0699
SITE NAME:	Double stone alignment with a terminal sto	one setting south	of Great Trowlesworthy Tor, Shaugh Prior
DESIGNATION:	Scheduled Monument (No. 10664)	CONDITION:	Generally satisfactory but with significant localised problems
PRINCIPAL VULNERABILITY:	Moderate stock erosion	TREND:	Declining
OWNERSHIP:	Private Private	CONTACT:	Phil McMahon 0117 975 0699
SITE NAME:	Eight pillow mounds and a vermin trap on forming part of Trowlesworthy Warren, Sha		e of Little Trowlesworthy Tor
DESIGNATION:	Scheduled Monument (No. 28798)	CONDITION:	Generally satisfactory but with significant localised problems
PRINCIPAL VULNERABILITY:	Plant growth	TREND:	Declining
OWNERSHIP:	Private	CONTACT:	Phil McMahon 0117 975 0699
SITE NAME:	Enclosed stone hut circle settlement and th	nree round cairns	on Giant's Hill, Shaugh Prior
DESIGNATION:	Scheduled Monument (No. 24190)	CONDITION:	Generally satisfactory but with significant localised problems
PRINCIPAL VULNERABILITY:	Plant growth	TREND:	Declining
OWNERSHIP:	Private	CONTACT:	Phil McMahon 0117 975 0699

- A Immediate risk of further rapid deterioration or loss of fabric; no solution agreed.

 Immediate risk of further rapid deterioration or loss of fabric; solution agreed but not yet implemented.
- C Slow decay; no solution agreed.
- D Slow decay; solution agreed but not yet implemented.
- E Under repair or in fair to good repair, but no user identified; or under threat of vacancy with no obvious new user (applicable only to buildings capable of beneficial use).
- F Repair scheme in progress and (where applicable) end use or user identified; functionally redundant buildings with new use agreed but not yet implemented.

Scheduled Monument (No. 10687) Plant growth Private Convict Hut circles west of Saddlesborough, Shaugh Prior Scheduled Monument (No. DV431) Convict Plant growth Hut circles west of Saddlesborough, Shaugh Prior Scheduled Monument (No. DV431) Convict Plant growth Private Responsibility Responsibility Responsibility Responsibility Private Private	Enclosure with hut circles west of Plym St	eps, Shaugh Prior	
Pant growth rises Declining Consister. Phil McMahon 0117 975 0699 THE NAME. Hut circles west of Saddlesborough, Shaugh Prior Scheduled Monument (No. DV431) CONDIAN Generally unsatisfactory with major localised problems between the private control. Phil McMahon 0117 975 0699 THE NAME. Pant growth THEND Declining Private Private CONTROL Phil McMahon 0117 975 0699 THE NAME Medieval farmstead and field system, length of Willings Walls Review, four round cairns, a ring cairn and pillow mounds at Willings Walls Warren, Shaugh Prior Scheduled Monument (No. 24231) CONDIAN Generally unsatisfactory with major localised problems Declining Phil McMahon 0117 975 0699 THE NAME Multi-period remains at Hentor Warren, Shaugh Prior Scheduled Monument (No. 24231) CONDIAN Generally satisfactory with major localised problems Declining Phil McMahon 0117 975 0699 THE NAME Multi-period remains at Hentor Warren, Shaugh Prior Scheduled Monument (No. 24230) CONDIAN Generally satisfactory but with minor localised problems Declining Phil McMahon 0117 975 0699 THE NAME One of a number of cairns with cists south of Shavercombe Brook, Shaugh Prior DECINION Scheduled Monument (No. 10653) CONDIAN Generally satisfactory but with significant localised problems Declining Phil McMahon 0117 975 0699 THE NAME One of a number of cairns with cists south of Shavercombe Brook, Shaugh Prior DECINION Scheduled Monument (No. 10654) CONDIAN Generally satisfactory but with significant localised problems Declining Phil McMahon 0117 975 0699 THE NAME One of three stone hut circles 500m SSE of Legis Tor, Shaugh Prior Declining Phil McMahon 0117 975 0699 THE NAME One of three stone hut circles 500m SSE of Legis Tor, Shaugh Prior Declining Phil McMahon 0117 975 0699 THE NAME One of three stone hut circles 500m SSE of Legis Tor, Shaugh Prior Senioration. Scheduled Monument (No. 10832) CONDIAN Generally satisfactory but with significant localised problems Declining Phil McMahon 0117 975 0699 THE NAME One of three stone hut circles 500m SSE of Legi	Scheduled Monument (No. 10687)	CONDITION:	·
Private coverage Private coverage Hut circles west of Saddlesborough, Shaugh Prior Scheduled Monument (No. DV431) covornow Scheduled Monument (No. DV431) covornow Scheduled Monument (No. DV431) covornow Memory White coverage Private coverage Private coverage Medieval farmstead and field system, length of Willings Walls Reave, four round calms, a ring calm and pillow mounds at Willings Walls Warren, Shaugh Prior Scheduled Monument (No. 24231) coverage Private coverage Phil McMahon 0117 975 0699 Mil NAME Multi-period remains at Hentor Warren, Shaugh Prior Scheduled Monument (No. 24230) coverage Phil McMahon 0117 975 0699 Mil NAME Multi-period remains at Hentor Warren, Shaugh Prior Scheduled Monument (No. 24230) covornow Scheduled Monument (No. 24230) covornow Scheduled Monument (No. 24230) period by with minor localised problems Declining Phil McMahon 0117 975 0699 Mil NAME Mil Scheduled Monument (No. 1053) covornow Scheduled Monument (No. 10554) covorn	Plant growth	TREND:	
Scheduled Monument (No. DV431) CONDITION Scheduled Monument (No. DV431) CONDITION Scheduled Monument (No. DV431) TREAD Declaring Phil major localised problems Phil McMahon 0117 975 0699 THE MARKET		CONTACT:	9
Scheduled Monument (No. DV431) cosonnos Generally unsatisfactory with major localised problems encountered in the provide costance of the provide cost	Hut circles west of Saddlesharough Shaug	th Prior	
with major localised problems Declining Declining Three Declining		111101	
Medieval farmstead and field system, length of Willings Walls Reave, four round cairns, a ring cairn and pillow mounds at Willings Walls Warren, Shaugh Prior Scheduled Monument (No. 24231) Scheduled Monument (No. 24231) CONDINION Scheduled Monument (No. 24231) CONDINION READ Declining Private CONDINION Scheduled Monument (No. 24230) CONDINION Private CONDINION Private CONDINION CONDINION Generally satisfactory but with minor localised problems Private CONDINION Scheduled Monument (No. 10653) CONDINION Scheduled Monument (No. 10654) CONDINION Scheduled Monument (No. 10832) CONDINION Scheduled Mon	Scheduled Monument (No. DV431)	CONDITION:	
Medieval farmstead and field system, length of Willings Walls Reave, four round cairns, a ring cairn and pillow mounds at Willings Walls Warren, Shaugh Prior Scheduled Monument (No. 24231) CONDINION Scheduled Monument (No. 24231) CONDINION With major localised problems Private Private Multi-period remains at Hentor Warren, Shaugh Prior CONDINION Scheduled Monument (No. 24230) CONDINION Scheduled Monument (No. 24230) CONDINION Scheduled Monument (No. 24230) CONDINION Private CONDINION Private One of a number of cairns with cists south of Shavercombe Brook, Shaugh Prior CONDINION Scheduled Monument (No. 10653) CONDINION Scheduled Monument (No. 10654) CONDINION Private One of a number of cairns with cists south of Shavercombe Brook, Shaugh Prior CONDINION COND	Plant growth	TREND:	8
a ring cairn and pillow mounds at Willings Walls Warren, Shaugh Prior Scheduled Monument (No. 24231) CONDITION: Scheduled Monument (No. 24231) CONDITION: Plant growth Private Multi-period remains at Hentor Warren, Shaugh Prior DESCRIPTION: Scheduled Monument (No. 24230) CONDITION: Generally satisfactory but with minor localised problems Private Private One of a number of cairns with cists south of Shavercombe Brook, Shaugh Prior DESCRIPTION: Scheduled Monument (No. 10653) CONDITION: Generally satisfactory but with significant localised problems Private One of a number of cairns with cists south of Shavercombe Brook, Shaugh Prior DESCRIPTION: Scheduled Monument (No. 10653) CONDITION: Generally satisfactory but with significant localised problems Private One of a number of cairns with cists south of Shavercombe Brook, Shaugh Prior DESCRIPTION: Scheduled Monument (No. 10654) CONDITION: DESCRIPTION: Scheduled Monument (No. 10654) CONDITION: Scheduled Monument (No. 10654) CONDITION: CONDITION: Scheduled Monument (No. 10654) CONDITION: CO	Private	CONTACT:	Phil McMahon 0117 975 0699
WITH TRAND. Declining Private Private CONTACT: Phil McMahon 0117 975 0699 WILLIAM TERNO. Declining Private Private CONTACT: Phil McMahon 0117 975 0699 WILLIAM TERNO. Declining Generally satisfactory but with minor localised problems Declining Private Declining Private CONTACT: Phil McMahon 0117 975 0699 WILLIAM TERNO. Declining Declining Private CONTACT: Phil McMahon 0117 975 0699 WILLIAM TERNO. Declining Declining TERNO. Declining Declining TERNO. Declining			
Plant growth TREND Declining Private CONTACT: Phil McMahon 0117 975 0699 TREND CONTACT: Phil McMahon 0117 975 0699 TREND DESIGNATION: Scheduled Monument (No. 24230) CONDITION Generally satisfactory but with minor localised problems but with minor localised problems Private Does of a number of cairns with cists south of Shawercombe Brook, Shaugh Prior Scheduled Monument (No. 10653) CONDITION Generally satisfactory but with significant localised problems Private Does of a number of cairns with cists south of Shawercombe Brook, Shaugh Prior Scheduled Monument (No. 10653) CONDITION Generally satisfactory but with significant localised problems Private CONTACT: Phil McMahon 0117 975 0699 TREND Declining Private CONTACT: Phil McMahon 0117 975 0699 TREND Declining	Scheduled Monument (No. 24231)	CONDITION:	
Multi-period remains at Hentor Warren, Shaugh Prior Scheduled Monument (No. 24230) Scheduled Monument (No. 10653) Scheduled Monument (No. 10654) Scheduled Monument (No. 10832) Scheduled	Plant growth	TREND:	
Scheduled Monument (No. 24230) Scheduled Monument (No. 24230) SCHEDING STERNATION Plant growth Private One of a number of cairns with cists south of Shavercombe Brook, Shaugh Prior SCHEDING SCHEDUL SCHEDUL STERNATION SCHEDUL SCHEDUL SCHEDUL STERNATION SCHEDUL SC			8
Dut with minor localised problems PRINCIPAL VULNERABLITY: Plant growth TREND: Declining DWN-REGINE Private CONTACT: Phil McMahon 0117 975 0699 STEINAME: One of a number of cairns with cists south of Shavercombe Brook, Shaugh Prior DESIGNATION: Scheduled Monument (No. 10653) CONDITION: Generally satisfactory but with significant localised problems PRIVATE CONTACT: Phil McMahon 0117 975 0699 STEINAME: One of a number of cairns with cists south of Shavercombe Brook, Shaugh Prior DESIGNATION: Scheduled Monument (No. 10654) CONDITION: Generally satisfactory but with minor localised problems PRINCIPAL VULNERABLITY: Plant growth TREND: Declining DWN-REGINE Private CONTACT: Phil McMahon 0117 975 0699 STEINAME: One of three stone hut circles 500m SSE of Legis Tor, Shaugh Prior DESIGNATION: Scheduled Monument (No. 10832) CONDITION: Generally satisfactory but with significant localised problems DESIGNATION: Scheduled Monument (No. 10832) CONDITION: Generally satisfactory but with significant localised problems PRINCIPAL VULNERABLITY: Plant growth TREND: Declining DWN-REGINE Private CONTACT: Phil McMahon 0117 975 0699 STEINAME: Plant growth TREND: Declining DWN-REGINE Private CONTACT: Phil McMahon 0117 975 0699 STEINAME: Plant growth TREND: Declining DWN-REGINE Private CONTACT: Phil McMahon 0117 975 0699 STEINAME: Private CONTACT: Phil McMahon 0117 975 0699	Multi-period remains at Hentor Warren, S	haugh Prior	
Plant growth TREND: Declining Private CONTACT: Phil McMahon 0117 975 0699 Private Private Private CONTACT: Phil McMahon 0117 975 0699 Private Private Private CONTACT: Phil McMahon 0117 975 0699 Private Priva	Scheduled Monument (No. 24230)	CONDITION:	· · · · · · · · · · · · · · · · · · ·
One of a number of cairns with cists south of Shavercombe Brook, Shaugh Prior Scheduled Monument (No. 10653) CONDITION: Generally satisfactory but with significant localised problems Private One of a number of cairns with cists south of Shavercombe Brook, Shaugh Prior Designation: Plant growth TREND: One of a number of cairns with cists south of Shavercombe Brook, Shaugh Prior One of a number of cairns with cists south of Shavercombe Brook, Shaugh Prior Oscidation: Scheduled Monument (No. 10654) Scheduled Monument (No. 10654) One of three stone hut circles 500m SSE of Legis Tor, Shaugh Prior Oscidation: Scheduled Monument (No. 10832) One of three stone hut circles 500m SSE of Legis Tor, Shaugh Prior Oscidation: Scheduled Monument (No. 10832) One of three stone hut circles 500m SSE of Legis Tor, Shaugh Prior Oscidation: Scheduled Monument (No. 10832) One of three stone hut circles 500m SSE of Legis Tor, Shaugh Prior Oscidation: Scheduled Monument (No. 10832) One of three stone hut circles 500m SSE of Legis Tor, Shaugh Prior Oscidation: Scheduled Monument (No. 10832) One of three stone hut circles 500m SSE of Legis Tor, Shaugh Prior Oscidation: Scheduled Monument (No. 10832) One of three stone hut circles 500m SSE of Legis Tor, Shaugh Prior Oscidation: Scheduled Monument (No. 10832) One of three stone hut circles 500m SSE of Legis Tor, Shaugh Prior Oscidation: Scheduled Monument (No. 10832) One of three stone hut circles 500m SSE of Legis Tor, Shaugh Prior Oscidation: Generally satisfactory but with significant localised problems One of three stone hut circles 500m SSE of Cegis Trowlesworthy Tor, forming part of Trowlesworthy Warren, Shaugh Prior Oscidation: One of three stone hut circles 500m SSE of Legis Tor, Shaugh Prior Oscidation: One of three stone hut circles 500m SSE of Legis Tor, Shaugh Prior One of three stone hut circles 500m SSE of Legis Tor, Shaugh Prior Oscidation: One of three stone hut circles 500m SSE of Legis Tor, Shaugh Prior One of three stone	Plant growth	TREND:	·
DESIGNATION: Scheduled Monument (No. 10653) Scheduled Monument (No. 10653) CONDTION: Generally satisfactory but with significant localised problems PRINCIPAL VULNERABILITY: Plant growth TREND: Declining CONTACT: Phil McMahon 0117 975 0699 STE NAME One of a number of cairns with cists south of Shavercombe Brook, Shaugh Prior DESIGNATION: Scheduled Monument (No. 10654) CONDTION: Generally satisfactory but with minor localised problems PRINCIPAL VULNERABILITY: Plant growth TREND: Declining DOWNERSHIP: Private One of three stone hut circles 500m SSE of Legis Tor, Shaugh Prior DESIGNATION: Scheduled Monument (No. 10832) CONDTION: Generally satisfactory but with significant localised problems PRINCIPAL VULNERABILITY: Plant growth TREND: Declining Private Private Private Private One of three stone hut circles 500m SSE of Legis Tor, Shaugh Prior Generally satisfactory but with significant localised problems PRINCIPAL VULNERABILITY: Plant growth TREND: Declining OWNERSHIP: Private Private CONTACT: Phil McMahon 0117 975 0699 STE NAME Private CONTACT: Phil McMahon 0117 975 0699 STE NAME Private CONTACT: Phil McMahon 0117 975 0699 STE NAME Private CONTACT: Phil McMahon 0117 975 0699 STE NAME Private CONTACT: Phil McMahon 0117 975 0699 STE NAME Private CONTACT: Phil McMahon 0117 975 0699 STE NAME Private CONTACT: Phil McMahon 0117 975 0699 STE NAME Private Private CONTACT: Phil McMahon 0117 975 0699 STE NAME Private Private CONTACT: Phil McMahon 0117 975 0699 STE NAME Private Private CONTACT: Phil McMahon 0117 975 0699 STE NAME Private Private CONTACT: Phil McMahon 0117 975 0699 STE NAME Private Private CONTACT: Phil McMahon 0117 975 0699 STE NAME Private Private CONTACT: Phil McMahon 0117 975 0699 STE NAME Private CONTACT: Phil McMahon 0117 975 0699 STE NAME Private CONTACT: Phil McMahon 0117 975 0699 STE NAME Private CONTACT: Phil McMahon 0117 975 0699 STE NAME Private CONTACT: Phil McMahon 0117 975 0699 STE NAME Private			8
Dut with significant localised problems Private One of a number of cairns with cists south of Shavercombe Brook, Shaugh Prior Designation: Scheduled Monument (No. 10654) Designation: Scheduled Monument (No. 10834) Designation: Scheduled Monument (No. 10832) Designation: Scheduled Monument (No. 24251) Designation: Scheduled Monument (No. 24251) Designation: Scheduled Monument (No. 24251) Designation: Designation: Designation: Declining Declining	One of a number of cairns with cists sout	h of Shavercombe	Brook, Shaugh Prior
Private Private Phil McMahon 0117 975 0699 STE NAME: One of a number of cairns with cists south of Shavercombe Brook, Shaugh Prior DESIGNATION: Scheduled Monument (No. 10654) STE NAME: One of three stone hut circles 500m SSE of Legis Tor, Shaugh Prior DESIGNATION: Scheduled Monument (No. 10832) STE NAME: One of three stone hut circles 500m SSE of Legis Tor, Shaugh Prior DESIGNATION: Scheduled Monument (No. 10832) STE NAME: One of three stone hut circles 500m SSE of Legis Tor, Shaugh Prior DESIGNATION: Scheduled Monument (No. 10832) STE NAME: One of three stone hut circles 500m SSE of Legis Tor, Shaugh Prior DESIGNATION: Generally satisfactory but with significant localised problems PRINCIPAL VULNERABILITY: Plant growth TREND: Declining DEVINERABILITY: Private Private Private Private Private Private CONTACT: Phil McMahon 0117 975 0699 DESIGNATION: Generally satisfactory But with significant localised problems Private CONTACT: Phil McMahon 0117 975 0699 DESIGNATION: Generally satisfactory But with significant localised problems DESIGNATION: Scheduled Monument (No. 24251) CONDITION: Generally satisfactory But with significant localised problems PRINCIPAL VULNERABILITY: Plant growth TREND: Declining	Scheduled Monument (No. 10653)	CONDITION:	·
One of a number of cairns with cists south of Shavercombe Brook, Shaugh Prior DESIGNATION: Scheduled Monument (No. 10654) Plant growth Private One of three stone hut circles 500m SSE of Legis Tor, Shaugh Prior DESIGNATION: Scheduled Monument (No. 10832) Designation: Scheduled Monument (No. 10832) Designation: Plant growth TREND: DESIGNATION: Scheduled Monument (No. 10832) Designation: Plant growth TREND: Designation: Scheduled Monument (No. 10832) Designation: Designation: Scheduled Monument (No. 10832) Designation: Designation: Designation: Scheduled Monument (No. 10832) Designation: Designat	Diant grouth		-
One of a number of cairns with cists south of Shavercombe Brook, Shaugh Prior Scheduled Monument (No. 10654) CONDITION: Generally satisfactory but with minor localised problems Plant growth Private One of three stone hut circles 500m SSE of Legis Tor, Shaugh Prior One of three stone hut circles 500m SSE of Legis Tor, Shaugh Prior Scheduled Monument (No. 10832) CONDITION: Generally satisfactory but with significant localised problems Private One of three stone hut circles 500m SSE of Legis Tor, Shaugh Prior One of three stone hut circles 500m SSE of Legis Tor, Shaugh Prior One of three stone hut circles 500m SSE of Legis Tor, Shaugh Prior One of three stone hut circles 500m SSE of Legis Tor, Shaugh Prior One of three stone hut circles 500m SSE of Legis Tor, Shaugh Prior One of three stone hut circles 500m SSE of Legis Tor, Shaugh Prior One of three stone hut circles 500m SSE of Legis Tor, Shaugh Prior One of three stone hut circles 500m SSE of Legis Tor, Shaugh Prior One of three stone hut circles 500m SSE of Legis Tor, Shaugh Prior One of three stone hut circles 500m SSE of Legis Tor, Shaugh Prior One of three stone hut circles 500m SSE of Legis Tor, Shaugh Prior One of three stone hut circles 500m SSE of Legis Tor, Shaugh Prior One of three stone hut circles 500m SSE of Legis Tor, Shaugh Prior One of three stone hut circles 500m SSE of Legis Tor, Shaugh Prior One of three stone hut circles 500m SSE of Legis Tor, Shaugh Prior One of three stone hut circles 500m SSE of Legis Tor, Shaugh Prior One of three stone hut circles 500m SSE of Legis Tor, Shaugh Prior One of three stone hut circles 500m SSE of Legis Tor, Shaugh Prior One of three stone hut circles 500m SSE of Legis Tor, Shaugh Prior One of three stone hut circles 500m SSE of Legis Tor, Shaugh Prior One of three stone hut circles 500m SSE of Legis Tor, Shaugh Prior One of three stone hut circles 500m SSE of Legis Tor, Shaugh Prior One of three stone hut circles 500m SSE of Legis Tor, Shaugh Prior One of three stone hut ci			8
Scheduled Monument (No. 10654) Scheduled Monument (No. 10654) CONDITION: Generally satisfactory but with minor localised problems PRINCIPAL VULNERABILITY: Plant growth TREND: Declining One of three stone hut circles 500m SSE of Legis Tor, Shaugh Prior DESIGNATION: Scheduled Monument (No. 10832) CONDITION: Generally satisfactory but with significant localised problems PRINCIPAL VULNERABILITY: Plant growth TREND: Declining Declining Private CONTACT: Phil McMahon 0117 975 0699 Private CONTACT: Phil McMahon 0117 975 0699 Private Pillow mound 100m south east of Great Trowlesworthy Tor, forming part of Trowlesworthy Warren, Shaugh Prior DESIGNATION: Scheduled Monument (No. 24251) CONDITION: Generally satisfactory but with significant localised problems PRINCIPAL VULNERABILITY: Declining Private Plant growth TREND: Declining CONDITION: Generally satisfactory but with significant localised problems PRINCIPAL VULNERABILITY: Plant growth TREND: Declining	rrivate	CONTACT:	THILL ICH INDITION OF THE PROPERTY OF THE PROP
But with minor localised problems PRINCIPAL VULNERABILITY: Plant growth One of three stone hut circles 500m SSE of Legis Tor, Shaugh Prior DESIGNATION: Scheduled Monument (No. 10832) Private CONDITION: Generally satisfactory but with significant localised problems PRINCIPAL VULNERABILITY: Plant growth Private CONTACT: Phil McMahon 0117 975 0699 DESIGNATION: CONDITION: Generally satisfactory but with significant localised problems Pownership: Private CONTACT: Phil McMahon 0117 975 0699 DESIGNATION: CONDITION: Generally satisfactory but with significant localised problems Private Philow mound 100m south east of Great Trowlesworthy Tor, forming part of Trowlesworthy Warren, Shaugh Prior DESIGNATION: CONDITION: Generally satisfactory but with significant localised problems Private Philow mound 100m south east of Great Trowlesworthy Tor, forming part of Trowlesworthy Warren, Shaugh Prior DESIGNATION: Plant growth Trend: Declining	One of a number of cairns with cists sout	h of Shavercombe	Brook, Shaugh Prior
One of three stone hut circles 500m SSE of Legis Tor, Shaugh Prior Scheduled Monument (No. 10832) Scheduled Monument (No. 10832) Principal Vulnerability: Plant growth Private Private Pillow mound 100m south east of Great Trowlesworthy Tor, forming part of Trowlesworthy Warren, Shaugh Prior Scheduled Monument (No. 24251) Scheduled Monument (No. 24251) CONDITION: Generally satisfactory but with significant localised problems Private CONTACT: Phil McMahon 0117 975 0699 CONDITION: Generally satisfactory but with significant localised problems Principal Vulnerability: Plant growth TREND: Declining	Scheduled Monument (No. 10654)	CONDITION:	·
One of three stone hut circles 500m SSE of Legis Tor, Shaugh Prior Scheduled Monument (No. 10832) CONDITION: Generally satisfactory but with significant localised problems PRINCIPAL VULNERABILITY: Plant growth TREND: Declining CONTACT: Phill McMahon 0117 975 0699 Private Pillow mound 100m south east of Great Trowlesworthy Tor, forming part of Trowlesworthy Warren, Shaugh Prior DESIGNATION: Scheduled Monument (No. 24251) CONDITION: Generally satisfactory but with significant localised problems PRINCIPAL VULNERABILITY: Plant growth TREND: Declining	Plant growth	TREND:	Declining
Scheduled Monument (No. 10832) CONDITION: Generally satisfactory but with significant localised problems PRINCIPAL VULNERABILITY: Plant growth TREND: Declining Declining Private CONTACT: Phil McMahon 0117 975 0699 Private Pillow mound 100m south east of Great Trowlesworthy Tor, forming part of Trowlesworthy Warren, Shaugh Prior DESIGNATION: Scheduled Monument (No. 24251) CONDITION: Generally satisfactory but with significant localised problems PRINCIPAL VULNERABILITY: Plant growth TREND: Declining	Private	CONTACT:	Phil McMahon 0117 975 0699
but with significant localised problems PRINCIPAL VULNERABILITY: Plant growth TREND: Declining Declining Private CONTACT: Phil McMahon 0117 975 0699 BITE NAME: Pillow mound 100m south east of Great Trowlesworthy Tor, forming part of Trowlesworthy Warren, Shaugh Prior DESIGNATION: Scheduled Monument (No. 24251) CONDITION: Generally satisfactory but with significant localised problems PRINCIPAL VULNERABILITY: Plant growth TREND: Declining	One of three stone hut circles 500m SSE	of Legis Tor, Shaugh	Prior
PRINCIPAL VULNERABILITY: Plant growth TREND: Declining OWNERSHIP: Private CONTACT: Phil McMahon 0117 975 0699 Private Private CONTACT: Phil McMahon 0117 975 0699 PRIVATE NAME: CONTACT: Phil McMahon 0117 975 0699 PRIVATE NAME: PRIVATE NAME: CONTACT: Phil McMahon 0117 975 0699 PRIVATE NAME: Phil McMa	Scheduled Monument (No. 10832)	CONDITION:	
Private CONTACT: Phil McMahon 0117 975 0699 Private CONTACT: Phil	Plant growth	TREND:	
forming part of Trowlesworthy Warren, Shaugh Prior DESIGNATION: Scheduled Monument (No. 24251) CONDITION: Generally satisfactory but with significant localised problems PRINCIPAL VULNERABILITY: Plant growth TREND: Declining			8
forming part of Trowlesworthy Warren, Shaugh Prior DESIGNATION: Scheduled Monument (No. 24251) CONDITION: Generally satisfactory but with significant localised problems PRINCIPAL VULNERABILITY: Plant growth TREND: Declining			
but with significant localised problems PRINCIPAL VULNERABILITY: Plant growth TREND: Declining			
PRINCIPAL VULNERABILITY: Plant growth trend: Declining	Scheduled Monument (No. 24251)	CONDITION:	
	Plant growth	TREND:	-
	-	CONTACT:	Phil McMahon 0117 975 0699
		Scheduled Monument (No. 10687) Plant growth Private Hut circles west of Saddlesborough, Shaug Scheduled Monument (No. DV431) Plant growth Private Medieval farmstead and field system, lengt a ring cairn and pillow mounds at Willings Scheduled Monument (No. 24231) Plant growth Private Multi-period remains at Hentor Warren, S Scheduled Monument (No. 24230) Plant growth Private One of a number of cairns with cists sout Scheduled Monument (No. 10653) Plant growth Private One of a number of cairns with cists sout Scheduled Monument (No. 10654) Plant growth Private One of three stone hut circles 500m SSE Scheduled Monument (No. 10832) Plant growth Private Pillow mound 100m south east of Great T forming part of Trowlesworthy Warren, Sh Scheduled Monument (No. 24251) Plant growth	Plant growth Private Hut circles west of Saddlesborough, Shaugh Prior Scheduled Monument (No. DV431) Plant growth Private Medieval farmstead and field system, length of Willings Walls a ring cairn and pillow mounds at Willings Walls Warren, Shaust aring cairn and pillow mounds at Willings Walls Warren, Shaust Private Contact: Multi-period remains at Hentor Warren, Shaugh Prior Scheduled Monument (No. 24231) Condition: Multi-period remains at Hentor Warren, Shaugh Prior Scheduled Monument (No. 24230) Condition: One of a number of cairns with cists south of Shavercombe Scheduled Monument (No. 10653) Plant growth Private Contact: One of a number of cairns with cists south of Shavercombe Scheduled Monument (No. 10654) Condition: One of three stone hut circles 500m SSE of Legis Tor, Shaugh Scheduled Monument (No. 10832) Condition: Plant growth Private Contact: One of three stone hut circles 500m SSE of Legis Tor, Shaugh Scheduled Monument (No. 10832) Condition: Plant growth Private Contact: Pillow mound 100m south east of Great Trowlesworthy Tor, forming part of Trowlesworthy Warren, Shaugh Prior Scheduled Monument (No. 24251) Condition: Plant growth Private Contact: Pillow mound 100m south east of Great Trowlesworthy Tor, forming part of Trowlesworthy Warren, Shaugh Prior Scheduled Monument (No. 24251)

- A Immediate risk of further rapid deterioration or loss of fabric; no solution agreed.

 B Immediate risk of further rapid deterioration or loss of fabric; solution agreed but not yet implemented.
- C Slow decay; no solution agreed.
- D Slow decay; solution agreed but not yet implemented.
- E Under repair or in fair to good repair, but no user identified; or under threat of vacancy with no obvious new user (applicable only to buildings capable of beneficial use).
- F Repair scheme in progress and (where applicable) end use or user identified; functionally redundant buildings with new use agreed but not yet implemented.

SITE NAME:	Pillow mound 160m south west of Great T forming part of Trowlesworthy Warren, Sh	,	
DESIGNATION:	Scheduled Monument (No. 24250)	CONDITION:	Generally unsatisfactory with major localised problems
PRINCIPAL VULNERABILITY:	Plant growth	TREND:	Declining
OWNERSHIP:	Private	CONTACT:	Phil McMahon 0117 975 0699
SITE NAME:	Pillow mound 270m south east of Ditswor forming part of Hentor Warren, Shaugh Pr	,	3
DESIGNATION:	Scheduled Monument (No. 24078)	CONDITION:	Generally unsatisfactory with major localised problems
PRINCIPAL VULNERABILITY:	Plant growth	TREND:	Declining
OWNERSHIP:	Private	CONTACT:	Phil McMahon 0117 975 0699
SITE NAME:	Pillow mound 530m ENE of Trowlesworth forming part of Trowlesworthy Warren, Sh		
DESIGNATION:	Scheduled Monument (No. 24213)	CONDITION:	Generally satisfactory but with significant localised problems
PRINCIPAL VULNERABILITY:	Plant growth	TREND:	Declining
OWNERSHIP:	Private	CONTACT:	Phil McMahon 0117 975 0699
SITE NAME:	Pillow mound 610m SSW of Ditsworthy V	Varren House form	ning part of Willings Walls Warren, Shaugh Pr
DESIGNATION:	Scheduled Monument (No. 24221)	CONDITION:	Generally unsatisfactory with major localised problems
	Plant grouth		D 1: :
PRINCIPAL VULNERABILITY:	Plant growth	TREND:	Declining
PRINCIPAL VULNERABILITY: OWNERSHIP:	Private	trend: contact:	Phil McMahon 0117 975 0699
	-	CONTACT:	Phil McMahon 0117 975 0699
OWNERSHIP:	Private	CONTACT:	Phil McMahon 0117 975 0699
OWNERSHIP: SITE NAME: DESIGNATION:	Private Pillow mound 620m ESE of Legis Tor form	CONTACT:	Phil McMahon 0117 975 0699 Walls Warren, Shaugh Prior Generally satisfactory
OWNERSHIP: SITE NAME: DESIGNATION: PRINCIPAL VULNERABILITY:	Private Pillow mound 620m ESE of Legis Tor form Scheduled Monument (No. 24223)	CONTACT: ing part of Willings CONDITION:	Phil McMahon 0117 975 0699 Walls Warren, Shaugh Prior Generally satisfactory but with significant localised problems
OWNERSHIP: SITE NAME:	Private Pillow mound 620m ESE of Legis Tor form Scheduled Monument (No. 24223) Plant growth	CONTACT: ing part of Willings CONDITION: TREND: CONTACT:	Phil McMahon 0117 975 0699 Walls Warren, Shaugh Prior Generally satisfactory but with significant localised problems Declining Phil McMahon 0117 975 0699
OWNERSHIP: SITE NAME: DESIGNATION: PRINCIPAL VULNERABILITY: OWNERSHIP: SITE NAME:	Private Pillow mound 620m ESE of Legis Tor form Scheduled Monument (No. 24223) Plant growth Private	CONTACT: ing part of Willings CONDITION: TREND: CONTACT:	Phil McMahon 0117 975 0699 Walls Warren, Shaugh Prior Generally satisfactory but with significant localised problems Declining Phil McMahon 0117 975 0699 s Walls Warren, Shaugh Prior Generally satisfactory
OWNERSHIP: DESIGNATION: PRINCIPAL VULNERABILITY: DWNERSHIP: DITE NAME: DESIGNATION:	Private Pillow mound 620m ESE of Legis Tor form Scheduled Monument (No. 24223) Plant growth Private Pillow mound 630m east of Legis Tor form	CONTACT: ing part of Willings CONDITION: TREND: CONTACT:	Phil McMahon 0117 975 0699 Walls Warren, Shaugh Prior Generally satisfactory but with significant localised problems Declining Phil McMahon 0117 975 0699 s Walls Warren, Shaugh Prior
OWNERSHIP: SITE NAME: DESIGNATION: PRINCIPAL VULNERABILITY: OWNERSHIP:	Private Pillow mound 620m ESE of Legis Tor form Scheduled Monument (No. 24223) Plant growth Private Pillow mound 630m east of Legis Tor form Scheduled Monument (No. 24224)	CONTACT: ing part of Willings CONDITION: TREND: CONTACT: ning part of Willings CONDITION:	Phil McMahon 0117 975 0699 Walls Warren, Shaugh Prior Generally satisfactory but with significant localised problems Declining Phil McMahon 0117 975 0699 s Walls Warren, Shaugh Prior Generally satisfactory but with significant localised problems
OWNERSHIP: SITE NAME: DESIGNATION: PRINCIPAL VULNERABILITY: OWNERSHIP: SITE NAME: DESIGNATION: PRINCIPAL VULNERABILITY:	Private Pillow mound 620m ESE of Legis Tor form Scheduled Monument (No. 24223) Plant growth Private Pillow mound 630m east of Legis Tor form Scheduled Monument (No. 24224) Plant growth	CONTACT: ing part of Willings CONDITION: TREND: CONTACT: TREND: CONTACT: TREND: CONTACT:	Phil McMahon 0117 975 0699 Walls Warren, Shaugh Prior Generally satisfactory but with significant localised problems Declining Phil McMahon 0117 975 0699 S Walls Warren, Shaugh Prior Generally satisfactory but with significant localised problems Declining
DWNERSHIP: DESIGNATION: PRINCIPAL VULNERABILITY: DWNERSHIP: DESIGNATION: PRINCIPAL VULNERABILITY: DWNERSHIP: DWNERSHIP: SITE NAME: DWNERSHIP:	Private Pillow mound 620m ESE of Legis Tor form Scheduled Monument (No. 24223) Plant growth Private Pillow mound 630m east of Legis Tor form Scheduled Monument (No. 24224) Plant growth Private Pillow mound 760m ENE of Trowlesworth	CONTACT: ing part of Willings CONDITION: TREND: CONTACT: TREND: CONTACT: TREND: CONTACT:	Phil McMahon 0117 975 0699 Walls Warren, Shaugh Prior Generally satisfactory but with significant localised problems Declining Phil McMahon 0117 975 0699 S Walls Warren, Shaugh Prior Generally satisfactory but with significant localised problems Declining
DWNERSHIP: DESIGNATION: PRINCIPAL VULNERABILITY: DWNERSHIP: DESIGNATION: PRINCIPAL VULNERABILITY: DWNERSHIP: DESIGNATION: DWNERSHIP: DESIGNATION:	Private Pillow mound 620m ESE of Legis Tor form Scheduled Monument (No. 24223) Plant growth Private Pillow mound 630m east of Legis Tor form Scheduled Monument (No. 24224) Plant growth Private Pillow mound 760m ENE of Trowlesworth forming part of Trowlesworthy Warren, Sh	CONTACT: ing part of Willings CONDITION: TREND: CONTACT: TREND: CONTACT: TREND: CONTACT: y Warren House, augh Prior	Phil McMahon 0117 975 0699 Walls Warren, Shaugh Prior Generally satisfactory but with significant localised problems Declining Phil McMahon 0117 975 0699 S Walls Warren, Shaugh Prior Generally satisfactory but with significant localised problems Declining Phil McMahon 0117 975 0699 Generally unsatisfactory
DWNERSHIP: DESIGNATION: PRINCIPAL VULNERABILITY: DWNERSHIP: DESIGNATION: PRINCIPAL VULNERABILITY: DWNERSHIP: DESIGNATION: PRINCIPAL VULNERABILITY:	Private Pillow mound 620m ESE of Legis Tor form Scheduled Monument (No. 24223) Plant growth Private Pillow mound 630m east of Legis Tor form Scheduled Monument (No. 24224) Plant growth Private Pillow mound 760m ENE of Trowlesworth forming part of Trowlesworthy Warren, Sh Scheduled Monument (No. 24235)	CONTACT: ing part of Willings CONDITION: TREND: CONTACT: ing part of Willings CONDITION: TREND: CONTACT: y Warren House, augh Prior CONDITION:	Phil McMahon 0117 975 0699 Walls Warren, Shaugh Prior Generally satisfactory but with significant localised problems Declining Phil McMahon 0117 975 0699 S Walls Warren, Shaugh Prior Generally satisfactory but with significant localised problems Declining Phil McMahon 0117 975 0699 Generally unsatisfactory with major localised problems
OWNERSHIP: DESIGNATION: PRINCIPAL VULNERABILITY: OWNERSHIP: DESIGNATION: PRINCIPAL VULNERABILITY: OWNERSHIP:	Private Pillow mound 620m ESE of Legis Tor form Scheduled Monument (No. 24223) Plant growth Private Pillow mound 630m east of Legis Tor form Scheduled Monument (No. 24224) Plant growth Private Pillow mound 760m ENE of Trowlesworth forming part of Trowlesworthy Warren, Sh Scheduled Monument (No. 24235) Plant growth	CONTACT: ing part of Willings CONDITION: TREND: CONTACT: ing part of Willings CONDITION: TREND: CONTACT: y Warren House, augh Prior CONDITION: TREND: CONTACT:	Phil McMahon 0117 975 0699 Walls Warren, Shaugh Prior Generally satisfactory but with significant localised problems Declining Phil McMahon 0117 975 0699 S Walls Warren, Shaugh Prior Generally satisfactory but with significant localised problems Declining Phil McMahon 0117 975 0699 Generally unsatisfactory with major localised problems Declining Phil McMahon 0117 975 0699
OWNERSHIP: DESIGNATION: PRINCIPAL VULNERABILITY: OWNERSHIP: DESIGNATION: PRINCIPAL VULNERABILITY: OWNERSHIP: DESIGNATION: PRINCIPAL VULNERABILITY: OWNERSHIP: DESIGNATION:	Private Pillow mound 620m ESE of Legis Tor form Scheduled Monument (No. 24223) Plant growth Private Pillow mound 630m east of Legis Tor form Scheduled Monument (No. 24224) Plant growth Private Pillow mound 760m ENE of Trowlesworth forming part of Trowlesworthy Warren, Sh Scheduled Monument (No. 24235) Plant growth Private	CONTACT: ing part of Willings CONDITION: TREND: CONTACT: ing part of Willings CONDITION: TREND: CONTACT: y Warren House, augh Prior CONDITION: TREND: CONTACT:	Phil McMahon 0117 975 0699 Walls Warren, Shaugh Prior Generally satisfactory but with significant localised problems Declining Phil McMahon 0117 975 0699 S Walls Warren, Shaugh Prior Generally satisfactory but with significant localised problems Declining Phil McMahon 0117 975 0699 Generally unsatisfactory with major localised problems Declining Phil McMahon 0117 975 0699
DWNERSHIP: DESIGNATION: PRINCIPAL VULNERABILITY: DWNERSHIP: DESIGNATION: PRINCIPAL VULNERABILITY: DWNERSHIP: DESIGNATION: PRINCIPAL VULNERABILITY: DWNERSHIP: DESIGNATION: PRINCIPAL VULNERABILITY: DWNERSHIP: DWNERSHIP:	Private Pillow mound 620m ESE of Legis Tor form Scheduled Monument (No. 24223) Plant growth Private Pillow mound 630m east of Legis Tor form Scheduled Monument (No. 24224) Plant growth Private Pillow mound 760m ENE of Trowlesworth forming part of Trowlesworthy Warren, Sh Scheduled Monument (No. 24235) Plant growth Private Pillow mound 790m NNE of Blackaton Cr	CONTACT: ing part of Willings CONDITION: TREND: CONTACT: ing part of Willings CONDITION: TREND: CONTACT: y Warren House, augh Prior CONDITION: TREND: CONTACT:	Phil McMahon 0117 975 0699 Walls Warren, Shaugh Prior Generally satisfactory but with significant localised problems Declining Phil McMahon 0117 975 0699 SWalls Warren, Shaugh Prior Generally satisfactory but with significant localised problems Declining Phil McMahon 0117 975 0699 Generally unsatisfactory with major localised problems Declining Phil McMahon 0117 975 0699 Trowlesworthy Warren, Shaugh Prior Generally unsatisfactory

- A Immediate risk of further rapid deterioration or loss of fabric; no solution agreed.

 B Immediate risk of further rapid deterioration or loss of fabric; solution agreed but not yet implemented.
- C Slow decay; no solution agreed.
- D Slow decay; solution agreed but not yet implemented.
- E Under repair or in fair to good repair, but no user identified; or under threat of vacancy with no obvious new user (applicable only to buildings capable of beneficial use).
- F Repair scheme in progress and (where applicable) end use or user identified; functionally redundant buildings with new use agreed but not yet implemented.

NOTE: NOTE: If the priority category has changed since the 2009 register, the previous category is given in brackets.

ABBREVIATIONS

SITE NAME:	Pillow mound 840m north east of Trowles forming part of Trowlesworthy Warren, Sh	,	ouse,
DESIGNATION:	Scheduled Monument (No. 24242)	CONDITION:	Generally satisfactory but with minor localised problems
PRINCIPAL VULNERABILITY:	Plant growth	TREND:	Declining
OWNERSHIP:	Private	CONTACT:	Phil McMahon 0117 975 0699
SITE NAME:	Pillow mound 860m NNW of Blackaton C	Cross, forming part	of Trowlesworthy Warren, Shaugh Prior
DESIGNATION:	Scheduled Monument (No. 24249)	CONDITION:	Generally unsatisfactory with major localised problems
PRINCIPAL VULNERABILITY:	Plant growth	TREND:	Declining
DWNERSHIP:	Private	CONTACT:	Phil McMahon 0117 975 0699
SITE NAME:	Pillow mound 860m SSE of Trowlesworthy forming part of Trowlesworthy Warren, Sh		
DESIGNATION:	Scheduled Monument (No. 24246)	CONDITION:	Generally unsatisfactory with major localised problems
PRINCIPAL VULNERABILITY:	Plant growth	TREND:	Declining
OWNERSHIP:	Private	CONTACT:	Phil McMahon 0117 975 0699
SITE NAME:	Pillow mound and animal run 830m north forming part of Trowlesworthy Warren, Sh		rthy Warren House,
DESIGNATION:	Scheduled Monument (No. 24241)	CONDITION:	Generally satisfactory but with significant localised problems
PRINCIPAL VULNERABILITY:	Plant growth	TREND:	Declining
OWNERSHIP:	Private	CONTACT:	Phil McMahon 0117 975 0699
SITE NAME:	Pound and hut circles north of Hawk's Tor	; Shaugh Prior	
DESIGNATION:	Scheduled Monument (No. DV422)	CONDITION:	Generally unsatisfactory with major localised problems
PRINCIPAL VULNERABILITY:	Plant growth	TREND:	Declining
OWNERSHIP:	Private	CONTACT:	Phil McMahon 0117 975 0699
SITE NAME:	Pounds and hut circles north of Saddlesbo	orough, Shaugh Prio	r
DESIGNATION:	Scheduled Monument (No. DV428)	CONDITION:	Generally unsatisfactory with major localised problems
PRINCIPAL VULNERABILITY:	Plant growth	TREND:	Declining
OWNERSHIP:	Private	CONTACT:	Phil McMahon 0117 975 0699
SITE NAME:	Rectangular building 420m north west of	Hen Tor, forming an	outlying part of Hentor Farm, Shaugh Pr
DESIGNATION:	Scheduled Monument (No. 24222)	CONDITION:	Generally satisfactory but with significant localised problems
PRINCIPAL VULNERABILITY:	Plant growth	TREND:	Declining
OWNERSHIP:	Private	CONTACT:	Phil McMahon 0117 975 0699
SITE NAME:	Round barrow north west of Saddlesboro	ugh, Shaugh Prior	
DESIGNATION:	Scheduled Monument (No. DV430)	CONDITION:	Generally satisfactory but with significant localised problems
PRINCIPAL VULNERABILITY:	Plant growth	TREND:	Declining
OWNERSHIP:	Private	CONTACT:	Phil McMahon 0117 975 0699

- A Immediate risk of further rapid deterioration or loss of fabric; no solution agreed.

 B Immediate risk of further rapid deterioration or loss of fabric; solution agreed but not yet implemented.
- C Slow decay; no solution agreed.
- D Slow decay; solution agreed but not yet implemented.
- E Under repair or in fair to good repair, but no user identified; or under threat of vacancy with no obvious new user (applicable only to buildings capable of beneficial use).
- F Repair scheme in progress and (where applicable) end use or user identified; functionally redundant buildings with new use agreed but not yet implemented.

NOTE: NOTE: If the priority category has changed since the 2009 register, the previous category is given in brackets.

ABBREVIATIONS

SITE NAME:	Round cairn on Lee Moor 950m south ea	st of Great Trowles	worthy Tor, Shaugh Prior
DESIGNATION:	Scheduled Monument (No. 28793)	CONDITION:	Generally satisfactory but with minor localised problems
PRINCIPAL VULNERABILITY:	Plant growth	TREND:	Declining
DWNERSHIP:	Private	CONTACT:	Phil McMahon 0117 975 0699
SITE NAME:	Stone hut circle north east of Hentor Bro	ook, Shaugh Prior	
DESIGNATION:	Scheduled Monument (No. 10659)	CONDITION:	Generally satisfactory but with significant localised problems
PRINCIPAL VULNERABILITY:	Plant growth	TREND:	Declining
OWNERSHIP:	Private	CONTACT:	Phil McMahon 0117 975 0699
SITE NAME:	Stone hut circle north of Hentor Brook, S	Shaugh Prior	
DESIGNATION:	Scheduled Monument (No. 10660)	CONDITION:	Generally satisfactory but with significant localised problems
PRINCIPAL VULNERABILITY:	Plant growth	TREND:	Declining
OWNERSHIP:	Private	CONTACT:	Phil McMahon 0117 975 0699
SITE NAME:	Stone hut circle settlement 600m ENE of	Great Trowleswort	thy Tor, Shaugh Prior
DESIGNATION:	Scheduled Monument (No. 24119)	CONDITION:	Generally satisfactory but with significant localised problems
PRINCIPAL VULNERABILITY:	Plant growth	TREND:	Declining
DWNERSHIP:	Private	CONTACT:	Phil McMahon 0117 975 0699
SITE NAME:	Stone row north west of Saddlesborough,	Shaugh Prior	
DESIGNATION:	Scheduled Monument (No. DV429)	CONDITION:	Generally satisfactory but with significant localised problems
PRINCIPAL VULNERABILITY:	Plant growth	TREND:	Declining
OWNERSHIP:	Private	CONTACT:	Phil McMahon 0117 975 0699
SITE NAME:	Three pillow mounds and a linear gully 20 forming part of Trowlesworthy Warren, Sh		Trowlesworthy Tor
DESIGNATION:	Scheduled Monument (No. 24118)	CONDITION:	Generally satisfactory but with significant localised problems
PRINCIPAL VULNERABILITY:	Plant growth	TREND:	Declining
OWNERSHIP:	Private	CONTACT:	Phil McMahon 0117 975 0699
SITE NAME:	Two pillow mounds 640m ENE of Trowles forming part of Trowlesworthy Warren, Sh		ouse
DESIGNATION:	Scheduled Monument (No. 28653)	CONDITION:	Generally satisfactory but with significant localised problems
PRINCIPAL VULNERABILITY:	Plant growth	TREND:	Declining
OWNERSHIP:	Private	CONTACT:	Phil McMahon 0117 975 0699
SITE NAME:	Two pillow mounds and a small area of tir of Ditsworthy Warren House forming par		
DESIGNATION:	Scheduled Monument (No. 24218)	CONDITION:	Generally satisfactory but with significant localised problems
PRINCIPAL VULNERABILITY:	Plant growth	TREND:	Declining
OWNERSHIP:	Private	CONTACT:	Phil McMahon 0117 975 0699

- A Immediate risk of further rapid deterioration or loss of fabric; no solution agreed.

 B Immediate risk of further rapid deterioration or loss of fabric; solution agreed but not yet implemented.
- C Slow decay; no solution agreed.
- D Slow decay; solution agreed but not yet implemented.
- E Under repair or in fair to good repair, but no user identified; or under threat of vacancy with no obvious new user (applicable only to buildings capable of beneficial use).
- F Repair scheme in progress and (where applicable) end use or user identified; functionally redundant buildings with new use agreed but not yet implemented.

NOTE: NOTE: If the priority category has changed since the 2009 register, the previous category is given in brackets.

ABBREVIATIONS

SITE NAME:	Two pillow mounds and a small area of tir 770m north of Blackaton Cross, forming p		
DESIGNATION:	Scheduled Monument (No. 24248)	CONDITION:	Generally satisfactory but with significant localised problems
PRINCIPAL VULNERABILITY:	Plant growth	TREND:	Declining
OWNERSHIP:	Private	CONTACT:	Phil McMahon 0117 975 0699
SITE NAME:	Two round cairns 600m ENE of Great Tro	wlesworthy Tor, Sha	augh Prior
DESIGNATION:	Scheduled Monument (No. 10638)	CONDITION:	Generally satisfactory but with minor localised problems
PRINCIPAL VULNERABILITY:	Plant growth	TREND:	Declining
DWNERSHIP:	Private	CONTACT:	Phil McMahon 0117 975 0699
SITE NAME:	Two stone hut circles and an enclosure 68	80m ENE of Trowle	sworthy Warren House, Shaugh Prior
DESIGNATION:	Scheduled Monument (No. 24239)	CONDITION:	Generally satisfactory but with significant localised problems
PRINCIPAL VULNERABILITY:	Plant growth	TREND:	Declining
OWNERSHIP:	Private	CONTACT:	Phil McMahon 0117 975 0699
SITE NAME:	Two stone hut circles north of Spanish La	ke, Lee Moor, Shauş	gh Prior
DESIGNATION:	Scheduled Monument (No. 10695)	CONDITION:	Generally satisfactory but with significant localised problems
PRINCIPAL VULNERABILITY:	Plant growth	TREND:	Declining
OWNERSHIP:	Private	CONTACT:	Phil McMahon 0117 975 0699
SITE NAME:	Unenclosed stone hut circle settlement or	n the western edge	of Lee Moor, Shaugh Prior
DESIGNATION:	Scheduled Monument (No. 10692)	CONDITION:	Generally satisfactory but with minor localised problems
PRINCIPAL VULNERABILITY:	Plant growth	TREND:	Declining
OWNERSHIP:	Private	CONTACT:	Phil McMahon 0117 975 0699
SITE NAME:	Vermin trap 350m south west of Great Tr forming part of Trowlesworthy Warren, Sh		
DESIGNATION:	Scheduled Monument (No. 22378)	CONDITION:	Generally unsatisfactory with major localised problems
PRINCIPAL VULNERABILITY:	Plant growth	TREND:	Declining
OWNERSHIP:	Private	CONTACT:	Phil McMahon 0117 975 0699
SITE NAME:	Vermin trap 520m SSW of Trowlesworthy forming part of Trowlesworthy Warren, Sha		
DESIGNATION:	Scheduled Monument (No. 24217)	CONDITION:	Generally satisfactory but with significant localised problems
PRINCIPAL VULNERABILITY:	Plant growth	TREND:	Declining
OWNERSHIP:	Private	CONTACT:	Phil McMahon 0117 975 0699
SITE NAME:	Vermin trap 700m ENE of Trowlesworthy V	Varren House, form	ning part of Trowlesworthy Warren, Shaugh
DESIGNATION:	Scheduled Monument (No. 24236)	CONDITION:	Generally unsatisfactory with major localised problems
			With major localised problems
PRINCIPAL VULNERABILITY:	Plant growth	TREND:	Declining

- A Immediate risk of further rapid deterioration or loss of fabric; no solution agreed.

 B Immediate risk of further rapid deterioration or loss of fabric; solution agreed but not yet implemented.
- C Slow decay; no solution agreed.
- D Slow decay; solution agreed but not yet implemented.
- E Under repair or in fair to good repair, but no user identified; or under threat of vacancy with no obvious new user (applicable only to buildings capable of beneficial use).
- F Repair scheme in progress and (where applicable) end use or user identified; functionally redundant buildings with new use agreed but not yet implemented.

Vermin trap 730m ENE of Trowlesworthy Warren House, forming part of Trowlesworthy Warren, Shaugh Prior			
DESIGNATION:	Scheduled Monument (No. 24237)	CONDITION:	Generally satisfactory
			but with significant localised problems
PRINCIPAL VULNERABILITY:	Plant growth	TREND:	Declining
OWNERSHIP:	Private	CONTACT:	Phil McMahon 0117 975 0699
SITE NAME:	Vermin trap 800m south east of Trowlesworthy Warren, Sha		se
DESIGNATION:	Scheduled Monument (No. 24215)	CONDITION:	Generally unsatisfactory with major localised problems
PRINCIPAL VULNERABILITY:	Plant growth	TREND:	Declining
OWNERSHIP:	Private	CONTACT:	Phil McMahon 0117 975 0699
ITE NAME:	Agglomerated enclosure with hut circles a	nd later farmstead	at Whittenknowles Rocks, Sheepstor
DESIGNATION:	Scheduled Monument (No. 10710)	CONDITION:	Generally unsatisfactory with major localised problems
PRINCIPAL VULNERABILITY:	Plant growth	TREND:	Declining
OWNERSHIP:	Private	CONTACT:	Phil McMahon 0117 975 0699
SITE NAME:	Brisworthy stone circle, Sheepstor		
DESIGNATION:	Scheduled Monument (No. 10594)	CONDITION:	Generally satisfactory
525.51 V 11101 V.	scheduled Floridificite (140, 10371)	CONDITION:	but with significant localised problems
PRINCIPAL VULNERABILITY:	Plant growth	TREND:	Declining
OWNERSHIP:	Private	CONTACT:	Phil McMahon 0117 975 0699
SITE NAME:	Cairn east of Scout Hut, Sheepstor		
DESIGNATION:	Scheduled Monument (No. 10713)	CONDITION:	Generally satisfactory
			but with significant localised problems
PRINCIPAL VULNERABILITY:	Plant growth	TREND:	Stable
OWNERSHIP:	Private	CONTACT:	Phil McMahon 0117 975 0699
SITE NAME:	Cairn south west of Lower Hartor Tor, Sheepstor		
DESIGNATION:	Scheduled Monument (No. 10680)	CONDITION:	Generally satisfactory
			but with significant localised problems
PRINCIPAL VULNERABILITY:	Plant growth	TREND:	Stable
OWNERSHIP:	Private	CONTACT:	Phil McMahon 0117 975 0699
SITE NAME:	Cairn with a cist north of Drizzlecombe stone alignments, Sheepstor		
DESIGNATION:	Scheduled Monument (No. 10715)	CONDITION:	Generally satisfactory but with significant localised problems
PRINCIPAL VULNERABILITY:	Plant growth	TREND:	Declining
OWNERSHIP:	Private	CONTACT:	Phil McMahon 0117 975 0699
	Cairn with cist north of Gutter Tor, Sheeps	stor	
SITE NAME:			Canavally unacticfactory
	Scheduled Monument (No. 10581)	CONDITION:	Generally unsatisfactory
	Scheduled Monument (No. 10581)	CONDITION:	Generally unsatisfactory with major localised problems
SITE NAME: DESIGNATION: PRINCIPAL YULNERABILITY:	Scheduled Monument (No. 10581) Plant growth	CONDITION: TREND:	with major localised problems Declining

- A Immediate risk of further rapid deterioration or loss of fabric; no solution agreed.

 B Immediate risk of further rapid deterioration or loss of fabric; solution agreed but not yet implemented.
- C Slow decay; no solution agreed.
- D Slow decay; solution agreed but not yet implemented.
- E Under repair or in fair to good repair, but no user identified; or under threat of vacancy with no obvious new user (applicable only to buildings capable of beneficial use).
- F Repair scheme in progress and (where applicable) end use or user identified; functionally redundant buildings with new use agreed but not yet implemented.

CA LB/LBs NP RPG SM/SMs UA WHS

ABBREVIATIONS Conservation Area Listed Building/s National Park Registered Park and Garden Scheduled Monument/s Unitary Authority World Heritage Site

SITE NAME:	Enclosed stone hut settlement south west of Gutter Tor, Sheepstor			
designation:	Scheduled Monument (No. 10597)	CONDITION:	Generally satisfactory but with significant localised problems	
PRINCIPAL VULNERABILITY:	Plant growth	TREND:	Declining	
OWNERSHIP:	Private	CONTACT:	Phil McMahon 0117 975 0699	
SITE NAME:	Enclosure north west of Gutter Tor, Sheep	ostor		
DESIGNATION:	Scheduled Monument (No. 10630)	CONDITION:	Generally satisfactory but with significant localised problems	
PRINCIPAL VULNERABILITY:	Plant growth	TREND:	Declining	
OWNERSHIP:	Private	CONTACT:	Phil McMahon 0117 975 0699	
SITE NAME:	Enclosure with hut circles on Eastern Tor,	Sheepstor		
DESIGNATION:	Scheduled Monument (No. 10712)	CONDITION:	Generally unsatisfactory with major localised problems	
PRINCIPAL VULNERABILITY:	Plant growth	TREND:	Declining	
OWNERSHIP:	Private	CONTACT:	Phil McMahon 0117 975 0699	
SITE NAME:	Enclosure with hut circles on Gutter Tor, Sheepstor			
DESIGNATION:	Scheduled Monument (No. 10595)	CONDITION:	Generally satisfactory but with significant localised problems	
PRINCIPAL VULNERABILITY:	Plant growth	TREND:	Declining	
OWNERSHIP:	Private	CONTACT:	Phil McMahon 0117 975 0699	
SITE NAME:	Enclosure with hut circles south east of Ea	astern Tor, Sheepsto	or	
DESIGNATION:	Scheduled Monument (No. 10711)	CONDITION:	Generally unsatisfactory with major localised problems	
PRINCIPAL VULNERABILITY:	Plant growth	TREND:	Declining	
OWNERSHIP:	Private	CONTACT:	Phil McMahon 0117 975 0699	
SITE NAME:	Part of Eylesbarrow Reave, Sheepstor			
DESIGNATION:	Scheduled Monument (No. 10626)	CONDITION:	Generally satisfactory but with significant localised problems	
PRINCIPAL VULNERABILITY:	Plant growth	TREND:	Declining	
OWNERSHIP:	Private	CONTACT:	Phil McMahon 0117 975 0699	
SITE NAME:	Part of Eylesbarrow watershed reave, Shee	epstor		
DESIGNATION:	Scheduled Monument (No. 10741)	CONDITION:	Generally satisfactory but with significant localised problems	
PRINCIPAL VULNERABILITY:	Plant growth	TREND:	Declining	
OWNERSHIP:	Private	CONTACT:	Phil McMahon 0117 975 0699	
SITE NAME:	Pillow mound 180m west of Legis Tor form	ming part of Legisto	or Warren, Sheepstor	
DESIGNATION:	Scheduled Monument (No. 24128)	CONDITION:	Generally unsatisfactory with major localised problems	
PRINCIPAL VULNERABILITY:	Plant growth	TREND:	Stable	
OWNERSHIP:	Private	CONTACT:	Phil McMahon 0117 975 0699	

- A Immediate risk of further rapid deterioration or loss of fabric; no solution agreed.

 B Immediate risk of further rapid deterioration or loss of fabric; solution agreed but not yet implemented.
- C Slow decay; no solution agreed.
- D Slow decay; solution agreed but not yet implemented.
- E Under repair or in fair to good repair, but no user identified; or under threat of vacancy with no obvious new user (applicable only to buildings capable of beneficial use).

	Pillow mound 220m south west of Legis To	or forming part of	Legistor Warren, Sheepstor		
DESIGNATION:	Scheduled Monument (No. 24127)	CONDITION:	Generally unsatisfactory with major localised problems		
PRINCIPAL VULNERABILITY:	Plant growth	TREND:	Stable		
OWNERSHIP:	Private	CONTACT:	Phil McMahon 0117 975 0699		
SITE NAME:	Pillow mound 40m east of Legis Tor forming part of Legistor Warren, Sheepstor				
DESIGNATION:	Scheduled Monument (No. 24129)	CONDITION:	Generally satisfactory but with significant localised problems		
PRINCIPAL VULNERABILITY:	Plant growth	TREND:	Declining		
OWNERSHIP:	Private	CONTACT:	Phil McMahon 0117 975 0699		
SITE NAME:	Prehistoric enclosed settlement 950m nor	th east of Ditswor	thy Warren House, Sheepstor		
designation:	Scheduled Monument (No. 34470)	CONDITION:	Generally satisfactory but with significant localised problems		
PRINCIPAL VULNERABILITY:	Plant growth	TREND:	Declining		
OWNERSHIP:	Private	CONTACT:	Phil McMahon 0117 975 0699		
SITE NAME:	Prehistoric settlement, three round cairns	and a post-mediev	al rabbit warren at Legis Tor, Sheepstor		
DESIGNATION:	Scheduled Monument (No. 22289)	CONDITION:	Generally unsatisfactory with major localised problems		
PRINCIPAL VULNERABILITY:	Plant growth	TREND:	Declining		
OWNERSHIP:	Private	CONTACT:	Phil McMahon 0117 975 0699		
SITE NAME:	Round cairn east of Whittenknowles Rock	cs, 960m ENE of Gu	utter Tor, Sheepstor		
DESIGNATION:	Scheduled Monument (No. 34464)	CONDITION:	Generally satisfactory but with significant localised problems		
	Plant growth	TREND:	Declining		
PRINCIPAL VULNERABILITY: OWNERSHIP:	Plant growth Private	TREND: CONTACT:	•		
PRINCIPAL VULNERABILITY:		contact:	Declining Phil McMahon 0117 975 0699		
PRINCIPAL VULNERABILITY: OWNERSHIP: SITE NAME:	Private Three stone alignments, 15 cairns, a cist, a	contact:	Declining Phil McMahon 0117 975 0699		
PRINCIPAL VULNERABILITY: OWNERSHIP: SITE NAME: DESIGNATION:	Private Three stone alignments, 15 cairns, a cist, a and a small clapper bridge at Drizzle Com Scheduled Monument (No. 24104) Plant growth	partially enclosed sbe, Sheepstor	Declining Phil McMahon 0117 975 0699 stone hut circle settlement Generally satisfactory but with significant localised problems Declining		
PRINCIPAL VULNERABILITY: OWNERSHIP: SITE NAME: DESIGNATION: PRINCIPAL VULNERABILITY:	Private Three stone alignments, 15 cairns, a cist, a and a small clapper bridge at Drizzle Com Scheduled Monument (No. 24104)	partially enclosed sbe, Sheepstor	Declining Phil McMahon 0117 975 0699 stone hut circle settlement Generally satisfactory but with significant localised problems		
PRINCIPAL VULNERABILITY: OWNERSHIP: SITE NAME: DESIGNATION: PRINCIPAL VULNERABILITY: OWNERSHIP:	Private Three stone alignments, 15 cairns, a cist, a and a small clapper bridge at Drizzle Com Scheduled Monument (No. 24104) Plant growth	partially enclosed sbe, Sheepstor CONDITION: TREND: CONTACT:	Declining Phil McMahon 0117 975 0699 stone hut circle settlement Generally satisfactory but with significant localised problems Declining Phil McMahon 0117 975 0699		
PRINCIPAL VULNERABILITY: OWNERSHIP: SITE NAME: DESIGNATION: PRINCIPAL VULNERABILITY: OWNERSHIP: SITE NAME:	Private Three stone alignments, 15 cairns, a cist, a and a small clapper bridge at Drizzle Com Scheduled Monument (No. 24104) Plant growth Private	partially enclosed sbe, Sheepstor CONDITION: TREND: CONTACT:	Declining Phil McMahon 0117 975 0699 stone hut circle settlement Generally satisfactory but with significant localised problems Declining Phil McMahon 0117 975 0699		
PRINCIPAL VULNERABILITY: OWNERSHIP: SITE NAME: DESIGNATION: PRINCIPAL VULNERABILITY: OWNERSHIP: SITE NAME: DESIGNATION:	Three stone alignments, 15 cairns, a cist, a and a small clapper bridge at Drizzle Com Scheduled Monument (No. 24104) Plant growth Private Two enclosures and a length of the Eylesber Scheduled Monument (No. 10742) Plant growth	partially enclosed sbe, Sheepstor CONDITION: TREND: CONTACT: arrow watershed r	Declining Phil McMahon 0117 975 0699 stone hut circle settlement Generally satisfactory but with significant localised problems Declining Phil McMahon 0117 975 0699 eave 800m WSW of Eylesbarrow, Sheepst Generally satisfactory but with significant localised problems Declining		
PRINCIPAL VULNERABILITY: OWNERSHIP: SITE NAME: DESIGNATION: SITE NAME: DESIGNATION: PRINCIPAL VULNERABILITY:	Three stone alignments, 15 cairns, a cist, a and a small clapper bridge at Drizzle Com Scheduled Monument (No. 24104) Plant growth Private Two enclosures and a length of the Eylesber Scheduled Monument (No. 10742)	partially enclosed sibe, Sheepstor CONDITION: TREND: CONTACT: arrow watershed r	Declining Phil McMahon 0117 975 0699 stone hut circle settlement Generally satisfactory but with significant localised problems Declining Phil McMahon 0117 975 0699 eave 800m WSW of Eylesbarrow, Sheepsi Generally satisfactory but with significant localised problems		
PRINCIPAL VULNERABILITY: OWNERSHIP: SITE NAME: DESIGNATION: PRINCIPAL VULNERABILITY: OWNERSHIP: DESIGNATION: PRINCIPAL VULNERABILITY: OWNERSHIP: OWNERSHIP:	Three stone alignments, 15 cairns, a cist, a and a small clapper bridge at Drizzle Com Scheduled Monument (No. 24104) Plant growth Private Two enclosures and a length of the Eylesber Scheduled Monument (No. 10742) Plant growth	contact: partially enclosed : be, Sheepstor Condition: TREND: CONDITION: TREND: CONDITION: TREND: CONTACT:	Declining Phil McMahon 0117 975 0699 stone hut circle settlement Generally satisfactory but with significant localised problems Declining Phil McMahon 0117 975 0699 eave 800m WSW of Eylesbarrow, Sheeps: Generally satisfactory but with significant localised problems Declining Phil McMahon 0117 975 0699		
PRINCIPAL VULNERABILITY: OWNERSHIP: SITE NAME: DESIGNATION: PRINCIPAL VULNERABILITY: OWNERSHIP: DESIGNATION: PRINCIPAL VULNERABILITY: OWNERSHIP: SITE NAME: OWNERSHIP:	Three stone alignments, 15 cairns, a cist, a and a small clapper bridge at Drizzle Com Scheduled Monument (No. 24104) Plant growth Private Two enclosures and a length of the Eylesber Scheduled Monument (No. 10742) Plant growth Private	contact: partially enclosed : be, Sheepstor Condition: TREND: CONDITION: TREND: CONDITION: TREND: CONTACT:	Declining Phil McMahon 0117 975 0699 stone hut circle settlement Generally satisfactory but with significant localised problems Declining Phil McMahon 0117 975 0699 eave 800m WSW of Eylesbarrow, Sheeps Generally satisfactory but with significant localised problems Declining Phil McMahon 0117 975 0699		
PRINCIPAL VULNERABILITY: OWNERSHIP:	Private Three stone alignments, 15 cairns, a cist, a and a small clapper bridge at Drizzle Com Scheduled Monument (No. 24104) Plant growth Private Two enclosures and a length of the Eylesber Scheduled Monument (No. 10742) Plant growth Private Unenclosed stone hut settlement south w	partially enclosed sibe, Sheepstor CONDITION: TREND: CONTACT: arrow watershed r CONDITION: TREND: CONTACT:	Declining Phil McMahon 0117 975 0699 stone hut circle settlement Generally satisfactory but with significant localised problems Declining Phil McMahon 0117 975 0699 eave 800m WSW of Eylesbarrow, Sheepsi Generally satisfactory but with significant localised problems Declining Phil McMahon 0117 975 0699 Sheepstor Generally satisfactory		

- A Immediate risk of further rapid deterioration or loss of fabric; no solution agreed.

 Immediate risk of further rapid deterioration or loss of fabric; solution agreed but not yet implemented.
- C Slow decay; no solution agreed.
- D Slow decay; solution agreed but not yet implemented.
- E Under repair or in fair to good repair, but no user identified; or under threat of vacancy with no obvious new user (applicable only to buildings capable of beneficial use).
- F Repair scheme in progress and (where applicable) end use or user identified; functionally redundant buildings with new use agreed but not yet implemented.

SITE NAME:	Vermin trap immediately south west of Legis Tor forming part of Legistor Warren, Sheepstor				
DESIGNATION:	Scheduled Monument (No. 24130)	CONDITION:	Generally satisfactory but with significant localised problems		
PRINCIPAL VULNERABILITY:	Plant growth	TREND:	Declining		
OWNERSHIP:	Private	CONTACT:	Phil McMahon 0117 975 0699		
SITE NAME:	Cairn near Ball Gate, Corringdon Ball, South Brent				
DESIGNATION:	Scheduled Monument (No. 10571)	CONDITION:	Generally unsatisfactory with major localised problems		
PRINCIPAL VULNERABILITY:	Scrub / tree growth	TREND:	Declining		
DWNERSHIP:	Private	CONTACT:	Phil McMahon 0117 975 0699		
ITE NAME:	Cist with a retaining kerb north west of Corringdon Ball, South Brent				
DESIGNATION:	Scheduled Monument (No. 10780)	CONDITION:	Generally satisfactory but with significant localised problems		
PRINCIPAL VULNERABILITY:	Plant growth	TREND:	Declining		
OWNERSHIP:	Private	CONTACT:	Phil McMahon 0117 975 0699		
SITE NAME:	Enclosure and hut circle north of Old Hill, South Brent				
DESIGNATION:	Scheduled Monument (No. DV1013)	CONDITION:	Generally unsatisfactory with major localised problems		
PRINCIPAL VULNERABILITY:	Plant growth	TREND:	Stable		
OWNERSHIP:	Private	CONTACT:	Phil McMahon 0117 975 0699		
SITE NAME:	Enclosure with hut circles and rectangular	pens, south of Bala	a Brook, South Brent		
DESIGNATION:	Scheduled Monument (No. 10578)	CONDITION:	Generally unsatisfactory with major localised problems		
PRINCIPAL VULNERABILITY:	Plant growth	TREND:	Declining		
OWNERSHIP:	Private	CONTACT:	Phil McMahon 0117 975 0699		
SITE NAME:	Enclosure with hut circles north of Bala Brook intake, South Brent				
DESIGNATION:	Scheduled Monument (No. 10579)	CONDITION:	Generally unsatisfactory with major localised problems		
PRINCIPAL VULNERABILITY:	Plant growth	TREND:	Declining		
OWNERSHIP:	Private	CONTACT:	Phil McMahon 0117 975 0699		
ITE NAME:	Enclosure with hut circles north of Bala Br	ook intake, South	Brent		
DESIGNATION:	Scheduled Monument (No. 10623)	CONDITION:	Generally satisfactory but with significant localised problems		
PRINCIPAL VULNERABILITY:	Plant growth	TREND:	Declining		
OWNERSHIP:	Private	CONTACT:	Phil McMahon 0117 975 0699		
SITE NAME:	Enclosures and hut circles at Petre's Pits B	ottom, South Bren	t		
DESIGNATION:	Scheduled Monument (No. DV1015)	CONDITION:	Generally satisfactory but with significant localised problems		
PRINCIPAL VULNERABILITY:	Plant growth	TREND:	Declining		
PRINCIPAL VULNERABILITY: OWNERSHIP:	Plant growth Private	TREND: CONTACT:			

- A Immediate risk of further rapid deterioration or loss of fabric; no solution agreed.

 B Immediate risk of further rapid deterioration or loss of fabric; solution agreed but not yet implemented.
- C Slow decay; no solution agreed.
- D Slow decay; solution agreed but not yet implemented.
- E Under repair or in fair to good repair, but no user identified; or under threat of vacancy with no obvious new user (applicable only to buildings capable of beneficial use).

SITE NAME:	Hut circle and fields, Bishop's Mead, South	Brent	
DESIGNATION:	Scheduled Monument (No. DV467)	CONDITION:	Generally satisfactory but with significant localised problems
PRINCIPAL VULNERABILITY:	Plant growth	TREND:	Declining
OWNERSHIP:	Private	CONTACT:	Phil McMahon 0117 975 0699
SITE NAME:	Hut enclosure north of Old Hill, South Bre	ent	
DESIGNATION:	Scheduled Monument (No. DV1014)	CONDITION:	Generally satisfactory but with significant localised problems
PRINCIPAL VULNERABILITY:	Plant growth	TREND:	Declining
OWNERSHIP:	Private	CONTACT:	Phil McMahon 0117 975 0699
SITE NAME:	One of several stone hut circles north of Corringdon Ball, South Brent		
DESIGNATION:	Scheduled Monument (No. 10854)	CONDITION:	Generally satisfactory but with significant localised problems
PRINCIPAL VULNERABILITY:	Plant growth	TREND:	Declining
OWNERSHIP:	Private	CONTACT:	Phil McMahon 0117 975 0699
SITE NAME:	Riders Rings (The Rings), South Brent		
DESIGNATION:	Scheduled Monument (No. DV374)	CONDITION:	Generally satisfactory but with significant localised problems
PRINCIPAL VULNERABILITY:	Plant growth	TREND:	Declining
OWNERSHIP:	Private	CONTACT:	Phil McMahon 0117 975 0699
SITE NAME:	Stone alignment north of Glasscombe Upp	er Plantation, Sout	th Brent
DESIGNATION:	Scheduled Monument (No. 10570)	CONDITION:	Generally satisfactory but with significant localised problems
PRINCIPAL VULNERABILITY:	Scrub / tree growth	TREND:	Declining
OWNERSHIP:	Private	CONTACT:	Phil McMahon 0117 975 0699
SITE NAME:	The northern of three stone hut circles so	outh west of Corri	ngdon Leat, Corringdon Ball, South Brent
DESIGNATION:	Scheduled Monument (No. 10864)	CONDITION:	Generally satisfactory but with significant localised problems
PRINCIPAL VULNERABILITY:	No known threat	TREND:	Improving
OWNERSHIP:	Private	CONTACT:	Phil McMahon 0117 975 0699
SITE NAME:	Three enclosed hut groups, Black Tor, Shipl	ey Bridge, South B	rent
DESIGNATION:	Scheduled Monument (No. DV384)	CONDITION:	Generally satisfactory but with significant localised problems
PRINCIPAL VULNERABILITY:	Plant growth	TREND:	Declining
OWNERSHIP:	Private	CONTACT:	Phil McMahon 0117 975 0699
SITE NAME:	Two conjoined huts between two enclosur	res north of Bala B	rook intake, South Brent
DESIGNATION:	Scheduled Monument (No. 10622)	CONDITION:	Generally unsatisfactory with major localised problems
PRINCIPAL VULNERABILITY:	Plant growth	TREND:	Declining
THE TOTAL TOLETER WHEN THE			
OWNERSHIP:	Private	CONTACT:	Phil McMahon 0117 975 0699

- A Immediate risk of further rapid deterioration or loss of fabric; no solution agreed.

 B Immediate risk of further rapid deterioration or loss of fabric; solution agreed but not yet implemented.
- C Slow decay; no solution agreed.
- D Slow decay; solution agreed but not yet implemented.
- E Under repair or in fair to good repair, but no user identified; or under threat of vacancy with no obvious new user (applicable only to buildings capable of beneficial use).

SITE NAME:	Two hut circles on the right bank of Red I	Brook, South Brent			
DESIGNATION:	Scheduled Monument (No. 10577)	CONDITION:	Generally unsatisfactory with major localised problems		
PRINCIPAL VULNERABILITY:	Plant growth	TREND:	Declining		
OWNERSHIP:	Private	CONTACT:	Phil McMahon 0117 975 0699		
SITE NAME:	A prehistoric settlement complex, length of reave, tin streamwork and stamping mill on the western slopes of Cosdon Hill, South Tawton				
DESIGNATION:	Scheduled Monument (No. 28800)	CONDITION:	Generally satisfactory but with significant localised problems		
PRINCIPAL VULNERABILITY:	Plant growth	TREND:	Declining		
OWNERSHIP:	Private	CONTACT:	Phil McMahon 0117 975 0699		
SITE NAME:	A warren, two stone hut circle settlement	cs, cairnfields and ca	airns at Ivy Tor, ESE of Belstone, South Taw		
DESIGNATION:	Scheduled Monument (No. 28727)	CONDITION:	Generally satisfactory but with significant localised problems		
PRINCIPAL VULNERABILITY:	Plant growth	TREND:	Stable		
OWNERSHIP:	Private	CONTACT:	Phil McMahon 0117 975 0699		
SITE NAME:	Agglomerate enclosure and 15 stone hut	circles 560m west	of Cawsand Beacon, South Tawton		
DESIGNATION:	Scheduled Monument (No. 24141)	CONDITION:	Generally satisfactory		
SESSE WITCH	Salesdad Fiorial Total (140, 21111)	CONDITION.	but with significant localised problems		
PRINCIPAL VULNERABILITY:	Plant growth	TREND:	Declining		
OWNERSHIP:	Private	CONTACT:	Phil McMahon 0117 975 0699		
SITE NAME:	Agglomerate enclosure and ten stone hut	circles 500m west	of Cawsand Beacon, South Tawton		
DESIGNATION:	Scheduled Monument (No. 24140)	CONDITION:	Generally satisfactory		
			but with significant localised problems		
PRINCIPAL VULNERABILITY:	Plant growth	TREND:	Declining		
OWNERSHIP:	Private	CONTACT:	Phil McMahon 0117 975 0699		
SITE NAME:	An agglomerated enclosed settlement 480	m west of Stoneyh	nurst, South Tawton		
DESIGNATION:	Scheduled Monument (No. 28705)	CONDITION:	Generally satisfactory		
			but with significant localised problems		
PRINCIPAL VULNERABILITY:	Plant growth	TREND:	Declining		
DWNERSHIP:	Private	CONTACT:	Phil McMahon 0117 975 0699		
SITE NAME:	Cairn cemetery and earthwork bank 340r	n south west of Bla	ackaton Brook Ford, South Tawton		
DESIGNATION:	Scheduled Monument (No. 28700)	CONDITION:	Generally satisfactory but with significant localised problems		
PRINCIPAL VULNERABILITY:	Plant growth	TREND:	Declining		
OWNERSHIP:	Private	CONTACT:	Phil McMahon 0117 975 0699		
SITE NAME:	Cairnfield 760m west of Stoneyhurst, Sour	th Tawton			
DESIGNATION:	Scheduled Monument (No. 28707)	CONDITION:	Generally satisfactory but with significant localised problems		
PRINCIPAL VULNERABILITY:	Plant growth	TREND:	Declining		
OWNERSHIP:	Private	CONTACT:	Phil McMahon 0117 975 0699		

- A Immediate risk of further rapid deterioration or loss of fabric; no solution agreed.

 B Immediate risk of further rapid deterioration or loss of fabric; solution agreed but not yet implemented.
- C Slow decay; no solution agreed.
- D Slow decay; solution agreed but not yet implemented.
- E Under repair or in fair to good repair, but no user identified; or under threat of vacancy with no obvious new user (applicable only to buildings capable of beneficial use).
- F Repair scheme in progress and (where applicable) end use or user identified; functionally redundant buildings with new use agreed but not yet implemented.

SITE NAME:	Cairnfield 790m north west of Stoneyhurst, South Tawton				
DESIGNATION:	Scheduled Monument (No. 28704)	CONDITION:	Generally satisfactory but with significant localised problems		
PRINCIPAL VULNERABILITY:	Plant growth	TREND:	Declining		
OWNERSHIP:	Private	CONTACT:	Phil McMahon 0117 975 0699		
SITE NAME:	Partially enclosed stone hut circle settlement 650m south east of Tawcroft, South Tawton				
DESIGNATION:	Scheduled Monument (No. 28799)	CONDITION:	Generally satisfactory but with significant localised problems		
PRINCIPAL VULNERABILITY:	Plant growth	TREND:	Declining		
OWNERSHIP:	Private	CONTACT:	Phil McMahon 0117 975 0699		
SITE NAME:	Round cairn 570m west of Stoneyhurst, So	outh Tawton			
DESIGNATION:	Scheduled Monument (No. 28706)	CONDITION:	Generally satisfactory but with significant localised problems		
PRINCIPAL VULNERABILITY:	Plant growth	TREND:	Declining		
OWNERSHIP:	Private	CONTACT:	Phil McMahon 0117 975 0699		
SITE NAME:	Two hut circles east of Foxes Holt, South Tawton				
DESIGNATION:	Scheduled Monument (No. DV776)	CONDITION:	Generally unsatisfactory with major localised problems		
PRINCIPAL VULNERABILITY:	Plant growth	TREND:	Declining		
OWNERSHIP:	Private	CONTACT:	Phil McMahon 0117 975 0699		
SITE NAME:	Stone hut circle 140m north west of Higher Shilstone, Throwleigh				
DESIGNATION:	Scheduled Monument (No. 28716)	CONDITION:	Generally satisfactory but with significant localised problems		
PRINCIPAL VULNERABILITY:	Plant growth	TREND:	Declining		
OWNERSHIP:	Private	CONTACT:	Phil McMahon 0117 975 0699		
SITE NAME:	Chambered cairn in Cuckoo Ball newtake, Ugborough				
DESIGNATION:	Scheduled Monument (No. 10548)	CONDITION:	Generally satisfactory but with significant localised problems		
PRINCIPAL VULNERABILITY:	Plant growth	TREND:	Declining		
OWNERSHIP:	Private	CONTACT:	Phil McMahon 0117 975 0699		
SITE NAME:	Enclosure with hut circles north of Scad B	Brook, Ugborough			
DESIGNATION:	Scheduled Monument (No. 10553)	CONDITION:	Generally unsatisfactory with major localised problems		
PRINCIPAL VULNERABILITY:	Plant growth	TREND:	Declining		
OWNERSHIP:	Private	CONTACT:	Phil McMahon 0117 975 0699		
SITE NAME:	Long cairn east of Butterdon Hill, Ugboro	ugh			
DESIGNATION:	Scheduled Monument (No. 10547)	CONDITION:	Generally satisfactory but with significant localised problems		
PRINCIPAL VULNERABILITY:	Plant growth	TREND:	Declining		
OWNERSHIP:	Private	CONTACT:	Phil McMahon 0117 975 0699		

- A Immediate risk of further rapid deterioration or loss of fabric; no solution agreed.

 B Immediate risk of further rapid deterioration or loss of fabric; solution agreed but not yet implemented.
- C Slow decay; no solution agreed.
- D Slow decay; solution agreed but not yet implemented.
- E Under repair or in fair to good repair, but no user identified; or under threat of vacancy with no obvious new user (applicable only to buildings capable of beneficial use).
- F Repair scheme in progress and (where applicable) end use or user identified; functionally redundant buildings with new use agreed but not yet implemented.

ITE NAME:	Multiple stone alignment and associated cairns west of Glasscombe Upper Plantation, Ugborough			
DESIGNATION:	Scheduled Monument (No. 10569)	CONDITION:	Generally unsatisfactory with major localised problems	
RINCIPAL VULNERABILITY:	Plant growth	TREND:	Declining	
OWNERSHIP:	Private	CONTACT:	Phil McMahon 0117 975 0699	
TE NAME:	One of a number of cairns at Black Pool, I	Ugborough		
designation:	Scheduled Monument (No. 10545)	CONDITION:	Generally unsatisfactory with major localised problems	
RINCIPAL VULNERABILITY:	Plant growth	TREND:	Declining	
WNERSHIP:	Private	CONTACT:	Phil McMahon 0117 975 0699	
TE NAME:	One of a number of cairns at Black Pool, I	Ugborough		
esignation:	Scheduled Monument (No. 10608)	CONDITION:	Generally unsatisfactory with major localised problems	
RINCIPAL VULNERABILITY:	Plant growth	TREND:	Declining	
DWNERSHIP:	Private	CONTACT:	Phil McMahon 0117 975 0699	
TE NAME:	Stone alignment and cairn south east of W	/estern Beacon, Ugl	porough	
designation:	Scheduled Monument (No. 10550)	CONDITION:	Generally satisfactory but with significant localised problems	
RINCIPAL VULNERABILITY:	Plant growth	TREND:	Declining	
RINCIPAL VULNERABILITY:			8	
N 4 / 150 CL UD				
DWNERSHIP:	Private	CONTACT:	Phil McMahon 0117 975 0699	
OWNERSHIP: IITE NAME:	A length of the Great Western Reave, a prothree cairns and two field systems on Wal	rehistoric settlemer	nt,	
ITE NAME:	A length of the Great Western Reave, a pi	rehistoric settlemer	nt,	
TE NAME: ESIGNATION:	A length of the Great Western Reave, a pr three cairns and two field systems on Wal	rehistoric settlemer khampton Commo	nt, n, Walkhampton Generally satisfactory	
ITE NAME: DESIGNATION: RINCIPAL VULNERABILITY:	A length of the Great Western Reave, a prothree cairns and two field systems on Wall Scheduled Monument (No. 34425)	rehistoric settlemer khampton Commo CONDITION:	nt, n, Walkhampton Generally satisfactory but with significant localised problems	
ITE NAME: DESIGNATION: RINCIPAL VULNERABILITY: DWNERSHIP:	A length of the Great Western Reave, a prothree cairns and two field systems on Wall Scheduled Monument (No. 34425) Plant growth	rehistoric settlemer khampton Commo CONDITION: TREND: CONTACT:	nt, n, Walkhampton Generally satisfactory but with significant localised problems Declining Phil McMahon 0117 975 0699	
ITE NAME: DESIGNATION: RINCIPAL VULNERABILITY: WWNERSHIP: ITE NAME:	A length of the Great Western Reave, a prothree cairns and two field systems on Wall Scheduled Monument (No. 34425) Plant growth Utility	rehistoric settlemer khampton Commo CONDITION: TREND: CONTACT:	nt, n, Walkhampton Generally satisfactory but with significant localised problems Declining Phil McMahon 0117 975 0699 WSW of Raddick Hill summit, Walkhamp	
ITE NAME: DESIGNATION: RINCIPAL VULNERABILITY: DWNERSHIP: ITE NAME: DESIGNATION:	A length of the Great Western Reave, a process three cairns and two field systems on Walk Scheduled Monument (No. 34425) Plant growth Utility An agglomerate enclosure and seven ston Scheduled Monument (No. 22293)	rehistoric settlemer khampton Commo CONDITION: TREND: CONTACT: e hut circles 460m CONDITION:	nt, n, Walkhampton Generally satisfactory but with significant localised problems Declining Phil McMahon 0117 975 0699 WSW of Raddick Hill summit, Walkhamp Generally unsatisfactory with major localised problems	
TE NAME: ESIGNATION: RINCIPAL VULNERABILITY: WNERSHIP: TE NAME: ESIGNATION:	A length of the Great Western Reave, a pricharge cairns and two field systems on Wall Scheduled Monument (No. 34425) Plant growth Utility An agglomerate enclosure and seven ston Scheduled Monument (No. 22293) Plant growth	rehistoric settlemer khampton Commo CONDITION: TREND: CONTACT: e hut circles 460m CONDITION: TREND:	nt, n, Walkhampton Generally satisfactory but with significant localised problems Declining Phil McMahon 0117 975 0699 WSW of Raddick Hill summit, Walkhamp Generally unsatisfactory with major localised problems Declining	
ITE NAME: DESIGNATION: RINCIPAL VULNERABILITY: DESIGNATION: RINCIPAL VULNERABILITY:	A length of the Great Western Reave, a process three cairns and two field systems on Walk Scheduled Monument (No. 34425) Plant growth Utility An agglomerate enclosure and seven ston Scheduled Monument (No. 22293)	rehistoric settlemer khampton Commo CONDITION: TREND: CONTACT: e hut circles 460m CONDITION:	nt, n, Walkhampton Generally satisfactory but with significant localised problems Declining Phil McMahon 0117 975 0699 WSW of Raddick Hill summit, Walkhamp Generally unsatisfactory with major localised problems	
	A length of the Great Western Reave, a pricharge cairns and two field systems on Wall Scheduled Monument (No. 34425) Plant growth Utility An agglomerate enclosure and seven ston Scheduled Monument (No. 22293) Plant growth	rehistoric settlemer khampton Commo Condition: TREND: CONTACT: e hut circles 460m CONDITION: TREND: CONTACT:	ot, n, Walkhampton Generally satisfactory but with significant localised problems Declining Phil McMahon 0117 975 0699 WSW of Raddick Hill summit, Walkhamp Generally unsatisfactory with major localised problems Declining Phil McMahon 0117 975 0699	
ITE NAME: DESIGNATION: RINCIPAL VULNERABILITY: DESIGNATION: RINCIPAL VULNERABILITY: DESIGNATION: RINCIPAL VULNERABILITY: DESIGNATION: STE NAME:	A length of the Great Western Reave, a pricharge cairns and two field systems on Wall Scheduled Monument (No. 34425) Plant growth Utility An agglomerate enclosure and seven ston Scheduled Monument (No. 22293) Plant growth Utility An enclosed stone hut circle settlement a 540m south east of Down Tor, Walkhampt Scheduled Monument (No. 24080)	rehistoric settlemer khampton Commo Condition: TREND: CONTACT: e hut circles 460m CONDITION: TREND: CONTACT:	ot, n, Walkhampton Generally satisfactory but with significant localised problems Declining Phil McMahon 0117 975 0699 WSW of Raddick Hill summit, Walkhamp Generally unsatisfactory with major localised problems Declining Phil McMahon 0117 975 0699	
ITE NAME: DESIGNATION: RINCIPAL VULNERABILITY: DWNERSHIP: ITE NAME: DESIGNATION: SWNERSHIP: ITE NAME: DESIGNATION: DESIGNATION:	A length of the Great Western Reave, a prichard three cairns and two field systems on Wall Scheduled Monument (No. 34425) Plant growth Utility An agglomerate enclosure and seven ston Scheduled Monument (No. 22293) Plant growth Utility An enclosed stone hut circle settlement a 540m south east of Down Tor, Walkhampt	rehistoric settlemer khampton Commo Condition: TREND: CONTACT: e hut circles 460m CONDITION: TREND: CONTACT: and later tin working con	ot, n, Walkhampton Generally satisfactory but with significant localised problems Declining Phil McMahon 0117 975 0699 WSW of Raddick Hill summit, Walkhamp Generally unsatisfactory with major localised problems Declining Phil McMahon 0117 975 0699 g earthworks, Generally satisfactory	
TE NAME: ESIGNATION: RINCIPAL VULNERABILITY: WNERSHIP: TE NAME: ESIGNATION: WNERSHIP: TE NAME: ESIGNATION: RINCIPAL VULNERABILITY: RINCIPAL VULNERABILITY:	A length of the Great Western Reave, a pricharge cairns and two field systems on Wall Scheduled Monument (No. 34425) Plant growth Utility An agglomerate enclosure and seven ston Scheduled Monument (No. 22293) Plant growth Utility An enclosed stone hut circle settlement a 540m south east of Down Tor, Walkhampt Scheduled Monument (No. 24080)	rehistoric settlemer khampton Commo Condition: TREND: CONTACT: e hut circles 460m CONDITION: TREND: CONTACT: contact: contact: contact: contact:	ort, n, Walkhampton Generally satisfactory but with significant localised problems Declining Phil McMahon 0117 975 0699 WSW of Raddick Hill summit, Walkhamp Generally unsatisfactory with major localised problems Declining Phil McMahon 0117 975 0699 g earthworks, Generally satisfactory but with significant localised problems	
ITE NAME: DESIGNATION: RINCIPAL VULNERABILITY: DWNERSHIP: ITE NAME: DESIGNATION: RINCIPAL VULNERABILITY: DWNERSHIP:	A length of the Great Western Reave, a pricharge cairns and two field systems on Wall Scheduled Monument (No. 34425) Plant growth Utility An agglomerate enclosure and seven stone Scheduled Monument (No. 22293) Plant growth Utility An enclosed stone hut circle settlement a 540m south east of Down Tor, Walkhampte Scheduled Monument (No. 24080) Plant growth	rehistoric settlemer khampton Commo Condition: TREND: CONTACT: e hut circles 460m CONDITION: TREND: CONTACT: and later tin working con CONDITION: TREND: CONTACT:	ort, n, Walkhampton Generally satisfactory but with significant localised problems Declining Phil McMahon 0117 975 0699 WSW of Raddick Hill summit, Walkhamp Generally unsatisfactory with major localised problems Declining Phil McMahon 0117 975 0699 g earthworks, Generally satisfactory but with significant localised problems Declining Phil McMahon 0117 975 0699	
TE NAME: SESIGNATION: RINCIPAL VULNERABILITY: WINDERSHIP: TE NAME: SESIGNATION: TE NAME: TE NAME: TE NAME: TE NAME:	A length of the Great Western Reave, a pricharge cairns and two field systems on Wall Scheduled Monument (No. 34425) Plant growth Utility An agglomerate enclosure and seven stone Scheduled Monument (No. 22293) Plant growth Utility An enclosed stone hut circle settlement a 540m south east of Down Tor, Walkhampte Scheduled Monument (No. 24080) Plant growth Utility	rehistoric settlemer khampton Commo Condition: TREND: CONTACT: e hut circles 460m CONDITION: TREND: CONTACT: and later tin working con CONDITION: TREND: CONTACT:	ort, n, Walkhampton Generally satisfactory but with significant localised problems Declining Phil McMahon 0117 975 0699 WSW of Raddick Hill summit, Walkhamp Generally unsatisfactory with major localised problems Declining Phil McMahon 0117 975 0699 g earthworks, Generally satisfactory but with significant localised problems Declining Phil McMahon 0117 975 0699 Cross Gate, Walkhampton Generally unsatisfactory	
ITE NAME: DESIGNATION: RINCIPAL VULNERABILITY: DWNERSHIP: ITE NAME: DESIGNATION: ITE NAME: DESIGNATION: RINCIPAL VULNERABILITY: DWNERSHIP: DESIGNATION: RINCIPAL VULNERABILITY: DWNERSHIP:	A length of the Great Western Reave, a pricharge cairns and two field systems on Wall Scheduled Monument (No. 34425) Plant growth Utility An agglomerate enclosure and seven stone Scheduled Monument (No. 22293) Plant growth Utility An enclosed stone hut circle settlement a 540m south east of Down Tor, Walkhampte Scheduled Monument (No. 24080) Plant growth Utility An enclosure containing one stone hut circle stone hut circle settlement a 540m south east of Down Tor, Walkhampte Scheduled Monument (No. 24080)	rehistoric settlemer khampton Commo Condition: TREND: CONTACT: e hut circles 460m CONDITION: TREND: CONTACT: and later tin working con CONDITION: TREND: CONTACT:	ot, n, Walkhampton Generally satisfactory but with significant localised problems Declining Phil McMahon 0117 975 0699 WSW of Raddick Hill summit, Walkhamp Generally unsatisfactory with major localised problems Declining Phil McMahon 0117 975 0699 g earthworks, Generally satisfactory but with significant localised problems Declining Phil McMahon 0117 975 0699 Cross Gate, Walkhampton	

- A Immediate risk of further rapid deterioration or loss of fabric; no solution agreed.

 B Immediate risk of further rapid deterioration or loss of fabric; solution agreed but not yet implemented.
- C Slow decay; no solution agreed.
- D Slow decay; solution agreed but not yet implemented.
- E Under repair or in fair to good repair, but no user identified; or under threat of vacancy with no obvious new user (applicable only to buildings capable of beneficial use).
- F Repair scheme in progress and (where applicable) end use or user identified; functionally redundant buildings with new use agreed but not yet implemented.

SITE NAME:	An enclosure, attached stone hut circle an	d length of reave I	80m NNE of Leather Tor, Walkhampton
DESIGNATION:	Scheduled Monument (No. 20295)	CONDITION:	Generally satisfactory but with significant localised problems
PRINCIPAL VULNERABILITY:	Plant growth	TREND:	Declining
DWNERSHIP:	Utility	CONTACT:	Phil McMahon 0117 975 0699
SITE NAME:	An enclosure, six stone hut circles, a lengt 170m north east of Leather Tor, Walkhamp		eral prospecting pits
DESIGNATION:	Scheduled Monument (No. 20294)	CONDITION:	Generally satisfactory but with significant localised problems
PRINCIPAL VULNERABILITY:	Plant growth	TREND:	Declining
OWNERSHIP:	Utility	CONTACT:	Phil McMahon 0117 975 0699
SITE NAME:	An unenclosed stone hut circle settlement a length of reave and an enclosure on the		
DESIGNATION:	Scheduled Monument (No. 22265)	CONDITION:	Generally unsatisfactory
			with major localised problems
PRINCIPAL VULNERABILITY:	Plant growth	TREND:	Declining
OWNERSHIP:	Utility	CONTACT:	Phil McMahon 0117 975 0699
SITE NAME:	Cairn 550m south west of Raddick Hill su	mmit forming part	of a cairnfield, Walkhampton
DESIGNATION:	Scheduled Monument (No. 22309)	CONDITION:	Generally unsatisfactory with major localised problems
PRINCIPAL VULNERABILITY:	Plant growth	TREND:	Declining
OWNERSHIP:	Utility	CONTACT:	Phil McMahon 0117 975 0699
OWNERSHIP: SITE NAME:	Cairn 560m south west of Raddick Hill sur Scheduled Monument (No. 22308)		of a cairnfield, Walkhampton Generally unsatisfactory
OWNERSHIP: SITE NAME: DESIGNATION:	Cairn 560m south west of Raddick Hill sur Scheduled Monument (No. 22308)	mmit forming part	of a cairnfield, Walkhampton Generally unsatisfactory with major localised problems
OWNERSHIP: SITE NAME: DESIGNATION: PRINCIPAL VULNERABILITY:	Cairn 560m south west of Raddick Hill sur Scheduled Monument (No. 22308)	mmit forming part CONDITION: TREND:	of a cairnfield, Walkhampton Generally unsatisfactory with major localised problems Declining
OWNERSHIP: SITE NAME: DESIGNATION: PRINCIPAL VULNERABILITY:	Cairn 560m south west of Raddick Hill sur Scheduled Monument (No. 22308)	mmit forming part	of a cairnfield, Walkhampton Generally unsatisfactory with major localised problems
OWNERSHIP: SITE NAME: DESIGNATION: PRINCIPAL VULNERABILITY: OWNERSHIP:	Cairn 560m south west of Raddick Hill sur Scheduled Monument (No. 22308)	mmit forming part CONDITION: TREND: CONTACT:	of a cairnfield, Walkhampton Generally unsatisfactory with major localised problems Declining Phil McMahon 0117 975 0699
DWNERSHIP: DESIGNATION: PRINCIPAL VULNERABILITY: DWNERSHIP: SITE NAME:	Cairn 560m south west of Raddick Hill sur Scheduled Monument (No. 22308) Plant growth Utility Eight stone hut circles and two enclosures	mmit forming part CONDITION: TREND: CONTACT:	of a cairnfield, Walkhampton Generally unsatisfactory with major localised problems Declining Phil McMahon 0117 975 0699 unenclosed settlement Generally satisfactory
DWNERSHIP: DESIGNATION: PRINCIPAL VULNERABILITY: DWNERSHIP: SITE NAME: DESIGNATION:	Cairn 560m south west of Raddick Hill sur Scheduled Monument (No. 22308) Plant growth Utility Eight stone hut circles and two enclosures 580m south of Leeden Tor, Walkhampton	mmit forming part CONDITION: TREND: CONTACT: S forming part of an	of a cairnfield, Walkhampton Generally unsatisfactory with major localised problems Declining Phil McMahon 0117 975 0699 unenclosed settlement
DWNERSHIP: DESIGNATION: PRINCIPAL VULNERABILITY: DWNERSHIP: DESIGNATION: PRINCIPAL VULNERABILITY:	Cairn 560m south west of Raddick Hill sur Scheduled Monument (No. 22308) Plant growth Utility Eight stone hut circles and two enclosures 580m south of Leeden Tor, Walkhampton Scheduled Monument (No. 22263)	mmit forming part CONDITION: TREND: CONTACT: S forming part of ar CONDITION:	of a cairnfield, Walkhampton Generally unsatisfactory with major localised problems Declining Phil McMahon 0117 975 0699 n unenclosed settlement Generally satisfactory but with significant localised problems
	Cairn 560m south west of Raddick Hill sur Scheduled Monument (No. 22308) Plant growth Utility Eight stone hut circles and two enclosures 580m south of Leeden Tor, Walkhampton Scheduled Monument (No. 22263) Plant growth	mmit forming part CONDITION: TREND: CONTACT: S forming part of ar CONDITION: TREND: CONTACT:	of a cairnfield, Walkhampton Generally unsatisfactory with major localised problems Declining Phil McMahon 0117 975 0699 n unenclosed settlement Generally satisfactory but with significant localised problems Declining Phil McMahon 0117 975 0699 system forming part of an unenclosed
DWNERSHIP: DESIGNATION: PRINCIPAL VULNERABILITY: DWNERSHIP: DESIGNATION: PRINCIPAL VULNERABILITY: DWNERSHIP: DWNERSHIP: SITE NAME:	Cairn 560m south west of Raddick Hill sur Scheduled Monument (No. 22308) Plant growth Utility Eight stone hut circles and two enclosures 580m south of Leeden Tor, Walkhampton Scheduled Monument (No. 22263) Plant growth Utility Eleven stone hut circles, a length of bound	mmit forming part CONDITION: TREND: CONTACT: S forming part of ar CONDITION: TREND: CONTACT:	of a cairnfield, Walkhampton Generally unsatisfactory with major localised problems Declining Phil McMahon 0117 975 0699 n unenclosed settlement Generally satisfactory but with significant localised problems Declining Phil McMahon 0117 975 0699
OWNERSHIP: DESIGNATION: PRINCIPAL VULNERABILITY: OWNERSHIP: DESIGNATION: PRINCIPAL VULNERABILITY: OWNERSHIP: DESIGNATION: DESIGNATION:	Cairn 560m south west of Raddick Hill sur Scheduled Monument (No. 22308) Plant growth Utility Eight stone hut circles and two enclosures 580m south of Leeden Tor, Walkhampton Scheduled Monument (No. 22263) Plant growth Utility Eleven stone hut circles, a length of bound settlement on the north east slope of Shar	mmit forming part CONDITION: TREND: CONTACT: S forming part of ar CONDITION: TREND: CONTACT:	of a cairnfield, Walkhampton Generally unsatisfactory with major localised problems Declining Phil McMahon 0117 975 0699 n unenclosed settlement Generally satisfactory but with significant localised problems Declining Phil McMahon 0117 975 0699 system forming part of an unenclosed in Generally unsatisfactory
DWNERSHIP: DESIGNATION: PRINCIPAL VULNERABILITY: DWNERSHIP: DESIGNATION: PRINCIPAL VULNERABILITY: DWNERSHIP: DESIGNATION: PRINCIPAL VULNERABILITY:	Cairn 560m south west of Raddick Hill sur Scheduled Monument (No. 22308) Plant growth Utility Eight stone hut circles and two enclosures 580m south of Leeden Tor, Walkhampton Scheduled Monument (No. 22263) Plant growth Utility Eleven stone hut circles, a length of bound settlement on the north east slope of Shar	mmit forming part CONDITION: TREND: CONTACT: S forming part of ar CONDITION: TREND: CONTACT: Lary wall and a field rpitor, Walkhampto	of a cairnfield, Walkhampton Generally unsatisfactory with major localised problems Declining Phil McMahon 0117 975 0699 n unenclosed settlement Generally satisfactory but with significant localised problems Declining Phil McMahon 0117 975 0699 system forming part of an unenclosed n Generally unsatisfactory with major localised problems
OWNERSHIP: SITE NAME: DESIGNATION: PRINCIPAL VULNERABILITY: OWNERSHIP: DESIGNATION: PRINCIPAL VULNERABILITY: OWNERSHIP: DESIGNATION: PRINCIPAL VULNERABILITY: OWNERSHIP: DESIGNATION: PRINCIPAL VULNERABILITY: OWNERSHIP:	Cairn 560m south west of Raddick Hill sur Scheduled Monument (No. 22308) Plant growth Utility Eight stone hut circles and two enclosures 580m south of Leeden Tor, Walkhampton Scheduled Monument (No. 22263) Plant growth Utility Eleven stone hut circles, a length of bound settlement on the north east slope of Share Scheduled Monument (No. 22272) Plant growth	mmit forming part CONDITION: TREND: CONTACT: Soforming part of an CONDITION: TREND: CONTACT: lary wall and a field rpitor, Walkhampto CONDITION: TREND: CONTACT:	of a cairnfield, Walkhampton Generally unsatisfactory with major localised problems Declining Phil McMahon 0117 975 0699 n unenclosed settlement Generally satisfactory but with significant localised problems Declining Phil McMahon 0117 975 0699 system forming part of an unenclosed n Generally unsatisfactory with major localised problems Declining Phil McMahon 0117 975 0699
OWNERSHIP: SITE NAME: DESIGNATION: PRINCIPAL VULNERABILITY: OWNERSHIP: DESIGNATION: PRINCIPAL VULNERABILITY: OWNERSHIP: DESIGNATION: PRINCIPAL VULNERABILITY: OWNERSHIP: DESIGNATION: PRINCIPAL VULNERABILITY: OWNERSHIP:	Cairn 560m south west of Raddick Hill sur Scheduled Monument (No. 22308) Plant growth Utility Eight stone hut circles and two enclosures 580m south of Leeden Tor, Walkhampton Scheduled Monument (No. 22263) Plant growth Utility Eleven stone hut circles, a length of bound settlement on the north east slope of Share Scheduled Monument (No. 22272) Plant growth Utility	mmit forming part CONDITION: TREND: CONTACT: Soforming part of an CONDITION: TREND: CONTACT: lary wall and a field rpitor, Walkhampto CONDITION: TREND: CONTACT:	of a cairnfield, Walkhampton Generally unsatisfactory with major localised problems Declining Phil McMahon 0117 975 0699 n unenclosed settlement Generally satisfactory but with significant localised problems Declining Phil McMahon 0117 975 0699 system forming part of an unenclosed n Generally unsatisfactory with major localised problems Declining Phil McMahon 0117 975 0699
OWNERSHIP: SITE NAME: DESIGNATION: PRINCIPAL VULNERABILITY: OWNERSHIP: DESIGNATION: PRINCIPAL VULNERABILITY: OWNERSHIP:	Cairn 560m south west of Raddick Hill sur Scheduled Monument (No. 22308) Plant growth Utility Eight stone hut circles and two enclosures 580m south of Leeden Tor, Walkhampton Scheduled Monument (No. 22263) Plant growth Utility Eleven stone hut circles, a length of bound settlement on the north east slope of Shar Scheduled Monument (No. 22272) Plant growth Utility Enclosed settlement 380m south west of I	mmit forming part CONDITION: TREND: CONTACT: S forming part of ar CONDITION: TREND: CONTACT: lary wall and a field rpitor, Walkhampto CONDITION: TREND: CONTACT: Raddick Hill summi	of a cairnfield, Walkhampton Generally unsatisfactory with major localised problems Declining Phil McMahon 0117 975 0699 n unenclosed settlement Generally satisfactory but with significant localised problems Declining Phil McMahon 0117 975 0699 system forming part of an unenclosed n Generally unsatisfactory with major localised problems Declining Phil McMahon 0117 975 0699 t, Walkhampton Generally satisfactory

- A Immediate risk of further rapid deterioration or loss of fabric; no solution agreed.

 B Immediate risk of further rapid deterioration or loss of fabric; solution agreed but not yet implemented.
- C Slow decay; no solution agreed.
- D Slow decay; solution agreed but not yet implemented.
- E Under repair or in fair to good repair, but no user identified; or under threat of vacancy with no obvious new user (applicable only to buildings capable of beneficial use).
- F Repair scheme in progress and (where applicable) end use or user identified; functionally redundant buildings with new use agreed but not yet implemented.

NOTE: NOTE: If the priority category has changed since the 2009 register, the previous category is given in brackets.

SITE NAME:	Enclosed settlement 400m west of Raddic	k Hill summit, Walk	hampton	
DESIGNATION:	Scheduled Monument (No. 22294)	CONDITION:	Generally unsatisfactory	
			with major localised problems	
PRINCIPAL VULNERABILITY:	Plant growth	TREND:	Declining	
OWNERSHIP:	Utility	CONTACT:	Phil McMahon 0117 975 0699	
SITE NAME:	Enclosure and stone hut circle 320m nort forming part of a stone hut circle settlement			
DESIGNATION:	Scheduled Monument (No. 22271)	CONDITION:	Generally unsatisfactory with major localised problems	
PRINCIPAL VULNERABILITY:	Plant growth	TREND:	Declining	
OWNERSHIP:	Utility	CONTACT:	Phil McMahon 0117 975 0699	
SITE NAME:	Enclosure and stone hut circle 700m west of Sharpitor, Walkhampton			
		·	·	
DESIGNATION:	Scheduled Monument (No. 34426)	CONDITION:	Generally satisfactory	
	Plant grouth		but with significant localised problems	
PRINCIPAL VULNERABILITY:	Plant growth	TREND:	Declining	
OWNERSHIP:	Private	CONTACT:	Phil McMahon 0117 975 0699	
SITE NAME:	Four stone hut circles and an enclosure 100m north east of Sharpitor summit, Walkhampton			
DESIGNATION:	Scheduled Monument (No. 22279)	CONDITION:	Generally satisfactory	
			but with minor localised problems	
PRINCIPAL VULNERABILITY:	Plant growth	TREND:	Declining	
	-			
OWNERSHIP:	Utility	CONTACT:	Phil McMahon 0117 975 0699	
	Utility Medieval settlement on Peek Hill, 240m ar			
SITE NAME:	Medieval settlement on Peek Hill, 240m ar	nd 280m north east	of Lowery Tor, Walkhampton	
SITE NAME:	·		of Lowery Tor, Walkhampton Generally satisfactory	
site name: Designation:	Medieval settlement on Peek Hill, 240m and Scheduled Monument (No. 24089)	nd 280m north east	of Lowery Tor, Walkhampton Generally satisfactory but with significant localised problems	
SITE NAME: DESIGNATION: PRINCIPAL VULNERABILITY:	Medieval settlement on Peek Hill, 240m ar	nd 280m north east	of Lowery Tor, Walkhampton Generally satisfactory	
SITE NAME: DESIGNATION: PRINCIPAL VULNERABILITY: OWNERSHIP:	Medieval settlement on Peek Hill, 240m ar Scheduled Monument (No. 24089)	condition: TREND: CONTACT:	Generally satisfactory but with significant localised problems Declining Phil McMahon 0117 975 0699	
DESIGNATION: PRINCIPAL VULNERABILITY: DWNERSHIP: SITE NAME:	Medieval settlement on Peek Hill, 240m ar Scheduled Monument (No. 24089) Plant growth Utility Prehistoric coaxial field system and cairns.	condition: TREND: CONTACT:	Generally satisfactory but with significant localised problems Declining Phil McMahon 0117 975 0699 ure and part of RAF Sharpitor, Generally satisfactory	
DESIGNATION: PRINCIPAL VULNERABILITY: OWNERSHIP: SITE NAME: DESIGNATION:	Medieval settlement on Peek Hill, 240m ar Scheduled Monument (No. 24089) Plant growth Utility Prehistoric coaxial field system and cairns, situated on and around Peek Hill, Walkham Scheduled Monument (No. 24090)	condition: TREND: CONTACT: an historic enclose inpton	Generally satisfactory but with significant localised problems Declining Phil McMahon 0117 975 0699 The and part of RAF Sharpitor, Generally satisfactory but with significant localised problems	
DESIGNATION: PRINCIPAL VULNERABILITY: OWNERSHIP: DESIGNATION: PRINCIPAL VULNERABILITY:	Medieval settlement on Peek Hill, 240m and Scheduled Monument (No. 24089) Plant growth Utility Prehistoric coaxial field system and cairns, situated on and around Peek Hill, Walkham	condition: TREND: CONTACT: an historic enclosu	Generally satisfactory but with significant localised problems Declining Phil McMahon 0117 975 0699 ure and part of RAF Sharpitor, Generally satisfactory	
SITE NAME: DESIGNATION: PRINCIPAL VULNERABILITY: OWNERSHIP: SITE NAME: DESIGNATION: PRINCIPAL VULNERABILITY: OWNERSHIP:	Medieval settlement on Peek Hill, 240m ar Scheduled Monument (No. 24089) Plant growth Utility Prehistoric coaxial field system and cairns situated on and around Peek Hill, Walkham Scheduled Monument (No. 24090) Plant growth	condition: TREND: CONDITION: TREND: CONDITION: TREND: CONTACT:	Generally satisfactory but with significant localised problems Declining Phil McMahon 0117 975 0699 The and part of RAF Sharpitor, Generally satisfactory but with significant localised problems Declining	
DESIGNATION: PRINCIPAL VULNERABILITY: OWNERSHIP: SITE NAME: DESIGNATION: PRINCIPAL VULNERABILITY: OWNERSHIP:	Medieval settlement on Peek Hill, 240m and Scheduled Monument (No. 24089) Plant growth Utility Prehistoric coaxial field system and cairns situated on and around Peek Hill, Walkham Scheduled Monument (No. 24090) Plant growth Utility Round cairn 340m ESE of Norsworthy Britanian Scheduled Monument (No. 24090)	condition: TREND: CONTACT: an historic enclose opton CONDITION: TREND: CONTACT:	Generally satisfactory but with significant localised problems Declining Phil McMahon 0117 975 0699 The and part of RAF Sharpitor, Generally satisfactory but with significant localised problems Declining Phil McMahon 0117 975 0699	
DESIGNATION: PRINCIPAL VULNERABILITY: OWNERSHIP: SITE NAME: DESIGNATION: PRINCIPAL VULNERABILITY: OWNERSHIP:	Medieval settlement on Peek Hill, 240m ar Scheduled Monument (No. 24089) Plant growth Utility Prehistoric coaxial field system and cairns situated on and around Peek Hill, Walkham Scheduled Monument (No. 24090) Plant growth Utility Round cairn 340m ESE of Norsworthy British Scheduled Monument (No. 22395)	condition: TREND: CONDITION: TREND: CONDITION: TREND: CONTACT:	Generally satisfactory but with significant localised problems Declining Phil McMahon 0117 975 0699 The and part of RAF Sharpitor, Generally satisfactory but with significant localised problems Declining Phil McMahon 0117 975 0699 Generally unsatisfactory with major localised problems	
SITE NAME: DESIGNATION: PRINCIPAL VULNERABILITY: OWNERSHIP: DESIGNATION: PRINCIPAL VULNERABILITY: OWNERSHIP: SITE NAME: DESIGNATION: DESIGNATION:	Medieval settlement on Peek Hill, 240m and Scheduled Monument (No. 24089) Plant growth Utility Prehistoric coaxial field system and cairns situated on and around Peek Hill, Walkham Scheduled Monument (No. 24090) Plant growth Utility Round cairn 340m ESE of Norsworthy Brit Scheduled Monument (No. 22395) Plant growth	condition: TREND: CONTACT: an historic enclose opton CONDITION: TREND: CONTACT:	Generally satisfactory but with significant localised problems Declining Phil McMahon 0117 975 0699 The and part of RAF Sharpitor, Generally satisfactory but with significant localised problems Declining Phil McMahon 0117 975 0699 Generally unsatisfactory with major localised problems Declining	
DESIGNATION: PRINCIPAL VULNERABILITY: OWNERSHIP: DESIGNATION: PRINCIPAL VULNERABILITY: OWNERSHIP: SITE NAME: DESIGNATION: PRINCIPAL VULNERABILITY: DESIGNATION:	Medieval settlement on Peek Hill, 240m ar Scheduled Monument (No. 24089) Plant growth Utility Prehistoric coaxial field system and cairns situated on and around Peek Hill, Walkham Scheduled Monument (No. 24090) Plant growth Utility Round cairn 340m ESE of Norsworthy British Scheduled Monument (No. 22395)	condition: TREND: CONTACT: an historic enclosumpton CONDITION: TREND: CONTACT: contact: idge, Walkhampton CONDITION:	Generally satisfactory but with significant localised problems Declining Phil McMahon 0117 975 0699 The and part of RAF Sharpitor, Generally satisfactory but with significant localised problems Declining Phil McMahon 0117 975 0699 Generally unsatisfactory with major localised problems	
SITE NAME: DESIGNATION: PRINCIPAL VULNERABILITY: OWNERSHIP: DESIGNATION: PRINCIPAL VULNERABILITY: OWNERSHIP: DESIGNATION: PRINCIPAL VULNERABILITY: OWNERSHIP: DESIGNATION: PRINCIPAL VULNERABILITY: OWNERSHIP:	Medieval settlement on Peek Hill, 240m and Scheduled Monument (No. 24089) Plant growth Utility Prehistoric coaxial field system and cairns situated on and around Peek Hill, Walkham Scheduled Monument (No. 24090) Plant growth Utility Round cairn 340m ESE of Norsworthy Brit Scheduled Monument (No. 22395) Plant growth	condition: TREND: CONTACT: , an historic enclose npton CONDITION: TREND: CONTACT: idge, Walkhampton CONDITION: TREND: CONDITION: TREND: CONTACT:	Generally satisfactory but with significant localised problems Declining Phil McMahon 0117 975 0699 The and part of RAF Sharpitor, Generally satisfactory but with significant localised problems Declining Phil McMahon 0117 975 0699 Generally unsatisfactory with major localised problems Declining Phil McMahon 0117 975 0699	
DESIGNATION: PRINCIPAL VULNERABILITY: OWNERSHIP: DESIGNATION: PRINCIPAL VULNERABILITY: OWNERSHIP: DESIGNATION: PRINCIPAL VULNERABILITY: OWNERSHIP: DESIGNATION: PRINCIPAL VULNERABILITY: OWNERSHIP: SITE NAME:	Medieval settlement on Peek Hill, 240m and Scheduled Monument (No. 24089) Plant growth Utility Prehistoric coaxial field system and cairns situated on and around Peek Hill, Walkham Scheduled Monument (No. 24090) Plant growth Utility Round cairn 340m ESE of Norsworthy Brit Scheduled Monument (No. 22395) Plant growth Utility	condition: TREND: CONTACT: , an historic enclose npton CONDITION: TREND: CONTACT: idge, Walkhampton CONDITION: TREND: CONDITION: TREND: CONTACT:	Generally satisfactory but with significant localised problems Declining Phil McMahon 0117 975 0699 Generally satisfactory but with significant localised problems Declining Phil McMahon 0117 975 0699 Generally satisfactory but with significant localised problems Declining Phil McMahon 0117 975 0699 Generally unsatisfactory with major localised problems Declining Phil McMahon 0117 975 0699 Generally satisfactory	
SITE NAME: DESIGNATION: PRINCIPAL VULNERABILITY: OWNERSHIP: DESIGNATION: PRINCIPAL VULNERABILITY: OWNERSHIP: DESIGNATION: PRINCIPAL VULNERABILITY: OWNERSHIP: SITE NAME: DESIGNATION: SITE NAME: DESIGNATION: DESIGNATION:	Medieval settlement on Peek Hill, 240m and Scheduled Monument (No. 24089) Plant growth Utility Prehistoric coaxial field system and cairns situated on and around Peek Hill, Walkham Scheduled Monument (No. 24090) Plant growth Utility Round cairn 340m ESE of Norsworthy Brit Scheduled Monument (No. 22395) Plant growth Utility Round cairn 650m WSW of Raddick Hill standard Scheduled Monument (No. 22291)	condition: TREND: CONTACT: , an historic enclosumpton CONDITION: TREND: CONTACT: idge, Walkhampton CONDITION: TREND: CONTACT: summit, Walkhampt CONDITION:	Generally satisfactory but with significant localised problems Declining Phil McMahon 0117 975 0699 The and part of RAF Sharpitor, Generally satisfactory but with significant localised problems Declining Phil McMahon 0117 975 0699 Generally unsatisfactory with major localised problems Declining Phil McMahon 0117 975 0699 On Generally satisfactory but with significant localised problems	
OWNERSHIP: SITE NAME: DESIGNATION: PRINCIPAL VULNERABILITY: OWNERSHIP: OWNERSHIP: OWNERSHIP:	Medieval settlement on Peek Hill, 240m and Scheduled Monument (No. 24089) Plant growth Utility Prehistoric coaxial field system and cairns situated on and around Peek Hill, Walkham Scheduled Monument (No. 24090) Plant growth Utility Round cairn 340m ESE of Norsworthy Brit Scheduled Monument (No. 22395) Plant growth Utility Round cairn 650m WSW of Raddick Hill standard (No. 22395)	condition: TREND: CONTACT: , an historic enclose option CONDITION: TREND: CONTACT: idge, Walkhampton CONDITION: TREND: CONTACT: summit, Walkhampt	Generally satisfactory but with significant localised problems Declining Phil McMahon 0117 975 0699 Generally satisfactory but with significant localised problems Declining Phil McMahon 0117 975 0699 Generally satisfactory but with significant localised problems Declining Phil McMahon 0117 975 0699 Generally unsatisfactory with major localised problems Declining Phil McMahon 0117 975 0699 Generally satisfactory	

- A Immediate risk of further rapid deterioration or loss of fabric; no solution agreed.

 B Immediate risk of further rapid deterioration or loss of fabric; solution agreed but not yet implemented.
- C Slow decay; no solution agreed.
- D Slow decay; solution agreed but not yet implemented.
- E Under repair or in fair to good repair, but no user identified; or under threat of vacancy with no obvious new user (applicable only to buildings capable of beneficial use).
- F Repair scheme in progress and (where applicable) end use or user identified; functionally redundant buildings with new use agreed but not yet implemented.

SITE NAME:	Routrundle Pound, Walkhampton		
DESIGNATION:	Scheduled Monument (No. DV325)	CONDITION:	Generally satisfactory but with significant localised problems
PRINCIPAL VULNERABILITY:	Plant growth	TREND:	Declining
OWNERSHIP:	Private	CONTACT:	Phil McMahon 0117 975 0699
SITE NAME:	Stone alignment, two round cairns and a le	ength of Walkhamp	ton Common
3.2.0	reave lying in a valley between Sharpitor a		
DESIGNATION:	Scheduled Monument (No. 22270)	CONDITION:	Generally satisfactory
			but with significant localised problems
PRINCIPAL VULNERABILITY:	Plant growth	TREND:	Declining
OWNERSHIP:	Utility	CONTACT:	Phil McMahon 0117 975 0699
SITE NAME:	Stone hut circle 155m east of Sharpitor, W	/alkhampton	
DESIGNATION:	Scheduled Monument (No. 22281)	CONDITION:	Generally satisfactory
	Concodice (10.12.201)	CONDITION.	but with significant localised problems
PRINCIPAL VULNERABILITY:	Plant growth	TREND:	Declining
OWNERSHIP:	Utility	CONTACT:	Phil McMahon 0117 975 0699
SITE NAME:	Stone hut circle 240m south of Down Tor,	,Walkhampton	
DESIGNATION:	Scheduled Monument (No. 24086)	CONDITION:	Generally satisfactory
			but with significant localised problems
PRINCIPAL VULNERABILITY:	Plant growth	TREND:	Declining
OWNERSHIP:	Utility	CONTACT:	Phil McMahon 0117 975 0699
SITE NAME:	Stone hut circle 315m north east of Sharp	oitor forming part o	of a stone hut circle settlement, Walkhame
DESIGNATION:	Scheduled Monument (No. 22276)	CONDITION:	Generally satisfactory
			but with significant localised problems
PRINCIPAL VULNERABILITY:	Plant growth	TREND:	Declining
OWNERSHIP:	Utility	CONTACT:	Phil McMahon 0117 975 0699
SITE NAME:	Stone hut circle 350m north east of Sharp	oitor forming part o	of a stone hut circle settlement,Walkhamp
DESIGNATION:	Scheduled Monument (No. 22277)	CONDITION:	Generally unsatisfactory
			with major localised problems
PRINCIPAL VULNERABILITY:	Plant growth	TREND:	Declining
OWNERSHIP:	Utility	CONTACT:	Phil McMahon 0117 975 0699
SITE NAME:	Stone hut circle 370m north east of Sharp	oitor forming part o	of a stone hut circle settlement,Walkhamp
DESIGNATION:	Scheduled Monument (No. 22278)	CONDITION:	Generally unsatisfactory with major localised problems
PRINCIPAL VULNERABILITY:	Plant growth	TREND:	Declining
OWNERSHIP:	Utility	CONTACT:	Phil McMahon 0117 975 0699
SITE NAME:	Stone hut circle settlement 250m east of 0	Cuckoo Rock,Wall	khampton
DESIGNATION:	Scheduled Monument (No. 34469)	CONDITION:	Generally satisfactory
	,		but with significant localised problems
PRINCIPAL VULNERABILITY:	Plant growth	TREND:	Declining
OWNERSHIP:	Utility	CONTACT:	Phil McMahon 0117 975 0699

- A Immediate risk of further rapid deterioration or loss of fabric; no solution agreed.

 B Immediate risk of further rapid deterioration or loss of fabric; solution agreed but not yet implemented.
- C Slow decay; no solution agreed.
- D Slow decay; solution agreed but not yet implemented.
- E Under repair or in fair to good repair, but no user identified; or under threat of vacancy with no obvious new user (applicable only to buildings capable of beneficial use).
- F Repair scheme in progress and (where applicable) end use or user identified; functionally redundant buildings with new use agreed but not yet implemented.

SITE NAME:	Stone hut circle settlement, irregular aggregate field system, two long houses and a medieval and post-medieval field system 700m SSW of Black Tor, Walkhampton				
DESIGNATION:	Scheduled Monument (No. 22288)	CONDITION:	Generally satisfactory but with significant localised problems		
DDINICIDAL VI II NIEDADII ITV	Plant growth	TREND:	Declining		
PRINCIPAL VULNERABILITY: OWNERSHIP:	Utility	CONTACT:	Phil McMahon 0117 975 0699		
OVVINERSHIP:	Cullty	CONTACT:	THILL ICH INDITION OF TO THE PARTY OF THE PA		
SITE NAME:	Tinworks and other archaeological remains in the Meavy valley at Stanlake, Black Tor, Hart Tor and Cramber Tor, Walkhampton				
DESIGNATION:	Scheduled Monument (No. 24106)	CONDITION:	Generally satisfactory but with significant localised problems		
PRINCIPAL VULNERABILITY:	Plant growth	TREND:	Declining		
OWNERSHIP:	Utility	CONTACT:	Phil McMahon 0117 975 0699		
SITE NAME:	Twelve cairns, a lynchet and a boundary ba 440m south west of Raddick Hill summit, \		a cairnfield		
designation:	Scheduled Monument (No. 22292)	CONDITION:	Generally satisfactory but with significant localised problems		
PRINCIPAL VULNERABILITY:	Plant growth	TREND:	Declining		
OWNERSHIP:	Utility	CONTACT:	Phil McMahon 0117 975 0699		
SITE NAME:	Two cairns and a boundary bank forming path 440m south west of Raddick Hill summit,				
DESIGNATION:	Scheduled Monument (No. 22295)	CONDITION:	Generally unsatisfactory with major localised problems		
PRINCIPAL VULNERABILITY:	Scrub / tree growth	TREND:	Declining		
OWNERSHIP:	Utility	CONTACT:	Phil McMahon 0117 975 0699		
SITE NAME:	Two stone hut circles 570m south west of	Down Tor, Walkha	mpton		
DESIGNATION:	Scheduled Monument (No. 24111)	CONDITION:	Generally unsatisfactory with major localised problems		
PRINCIPAL VULNERABILITY:	Plant growth	TREND:	Declining		
OWNERSHIP:	Utility	CONTACT:	Phil McMahon 0117 975 0699		
SITE NAME:	Two stone hut circles, a reave, round cairn	and shelter south	east of Sharpitor, Walkhampton		
DESIGNATION:	Scheduled Monument (No. 22282)	CONDITION:	Generally satisfactory		
		CO. IDITION.	but with significant localised problems		
PRINCIPAL VULNERABILITY:	Plant growth	TREND:	Declining		
OWNERSHIP:	Utility	CONTACT:	Phil McMahon 0117 975 0699		
	Unenclosed stone hut circle settlement 37	70m south west of	Routrundle, Walkhampton		
SITE NAME:		CONDITION:	Generally satisfactory		
	Scheduled Monument (No. 28781)				
DESIGNATION:	Scheduled Monument (No. 28781)		but with significant localised problems		
DESIGNATION: PRINCIPAL VULNERABILITY:	Plant growth	TREND:	Declining		
DESIGNATION: PRINCIPAL VULNERABILITY:			-		
DESIGNATION:	Plant growth	TREND:	Declining		
DESIGNATION: PRINCIPAL VULNERABILITY: OWNERSHIP:	Plant growth Private	TREND:	Declining		
DESIGNATION: PRINCIPAL VULNERABILITY: OWNERSHIP: SITE NAME:	Plant growth Private Hembury Castle, West Buckfastleigh	TREND: CONTACT:	Declining Phil McMahon 0117 975 0699 Generally satisfactory		

- A Immediate risk of further rapid deterioration or loss of fabric; no solution agreed.

 B Immediate risk of further rapid deterioration or loss of fabric; solution agreed but not yet implemented.
- C Slow decay; no solution agreed.
- D Slow decay; solution agreed but not yet implemented.
- E Under repair or in fair to good repair, but no user identified; or under threat of vacancy with no obvious new user (applicable only to buildings capable of beneficial use).
- F Repair scheme in progress and (where applicable) end use or user identified; functionally redundant buildings with new use agreed but not yet implemented.

NOTE: NOTE: If the priority category has changed since the 2009 register, the previous category is given in brackets.

ABBREVIATIONS

SITE NAME:	Enclosure and stone hut circle 770m south	h of Cox Tor, White	church		
DESIGNATION:	Scheduled Monument (No. 22366)	CONDITION:	Generally satisfactory but with significant localised problems		
PRINCIPAL VULNERABILITY:	Plant growth	TREND:	Declining		
OWNERSHIP:	Private	CONTACT:	Phil McMahon 0117 975 0699		
SITE NAME:	Deserted medieval settlement at Blackaton, 340m and 400m north east of Lower Blackaton, Widecombe-in-the-Moor				
DESIGNATION:	Scheduled Monument (No. 36025)	CONDITION:	Generally satisfactory but with significant localised problems		
PRINCIPAL VULNERABILITY:	Plant growth	TREND:	Improving		
OWNERSHIP:	Private	CONTACT:	Phil McMahon 0117 975 0699		
SITE NAME:	Enclosure and fields north of Yar Tor, Wide	ecombe-in-the-Moc	or		
DESIGNATION:	Scheduled Monument (No. DV533)	CONDITION:	Generally satisfactory but with significant localised problems		
PRINCIPAL VULNERABILITY:	Plant growth	TREND:	Declining		
OWNERSHIP:	Private	CONTACT:	Phil McMahon 0117 975 0699		
SITE NAME:	Foale's Arrishes, huts and fields, Blackslade	Down, Widecomb	e-in-the-Moor		
DESIGNATION:	Scheduled Monument (No. DV262)	CONDITION:	Generally satisfactory		
JESIGNATION:	Scriedaled Floridifient (No. DV202)	CONDITION:	but with significant localised problems		
PRINCIPAL VULNERABILITY:	Plant growth	TREND:	Stable		
OWNERSHIP:	Private	CONTACT:	Phil McMahon 0117 975 0699		
SITE NAME:	Hut 700yds (640m) north west of Sharp T	or, Widecombe-in-1	the-Moor		
DESIGNATION:	Scheduled Monument (No. DV337)	CONDITION:	Generally satisfactory		
			but with significant localised problems		
PRINCIPAL VULNERABILITY:	Plant growth	TREND:	Declining		
OWNERSHIP:	Private	CONTACT:	Phil McMahon 0117 975 0699		
SITE NAME:	Hut circles east of Pritton, Widecombe-in-	-the-Moor			
DESIGNATION:	Scheduled Monument (No. DV855)	CONDITION:	Generally unsatisfactory		
			with major localised problems		
PRINCIPAL VULNERABILITY:	Plant growth	TREND:	Declining		
OWNERSHIP:	Private	CONTACT:	Phil McMahon 0117 975 0699		
SITE NAME:	Hut circles east of Southway, Widecombe-	in-the-Moor			
DESIGNATION:	Scheduled Monument (No. DV858)	CONDITION:	Generally unsatisfactory with major localised problems		
PRINCIPAL VULNERABILITY:	Plant growth	TREND:	Declining		
OWNERSHIP:	Private	CONTACT:	Phil McMahon 0117 975 0699		
SITE NAME:	Hut circles on Bonehill Down, Widecomb	e-in-the-Moor			
DESIGNATION:	Scheduled Monument (No. DV856)	CONDITION:	Generally satisfactory but with significant localised problems		
PRINCIPAL VULNERABILITY:	Plant growth	TREND:	Stable		
OWNERSHIP:	Private	CONTACT:	Phil McMahon 0117 975 0699		

- A Immediate risk of further rapid deterioration or loss of fabric; no solution agreed.

 Immediate risk of further rapid deterioration or loss of fabric; solution agreed but not yet implemented.
- C Slow decay; no solution agreed.
- D Slow decay; solution agreed but not yet implemented.
- E Under repair or in fair to good repair, but no user identified; or under threat of vacancy with no obvious new user (applicable only to buildings capable of beneficial use).
- F Repair scheme in progress and (where applicable) end use or user identified; functionally redundant buildings with new use agreed but not yet implemented.

SITE NAME:	Hut circles on Hedge Down,Widecombe-i	n-the-Moor	
DESIGNATION:	Scheduled Monument (No. DV857)	CONDITION:	Generally unsatisfactory with major localised problems
PRINCIPAL VULNERABILITY:	Plant growth	TREND:	Declining
OWNERSHIP:	Private	CONTACT:	Phil McMahon 0117 975 0699
SITE NAME:	Hut circles south east of Yar Tor, Widecoml	pe-in-the-Moor	
DESIGNATION:	Scheduled Monument (No. DV532)	CONDITION:	Generally unsatisfactory with major localised problems
PRINCIPAL VULNERABILITY:	Plant growth	TREND:	Declining
OWNERSHIP:	Private	CONTACT:	Phil McMahon 0117 975 0699
SITE NAME:	Pound at Newbridge, Widecombe-in-the-M	oor	
DESIGNATION:	Scheduled Monument (No. DV149)	CONDITION:	Generally satisfactory
			but with minor localised problems
PRINCIPAL VULNERABILITY:	Plant growth	TREND:	Stable
OWNERSHIP:	Private	CONTACT:	Phil McMahon 0117 975 0699
SITE NAME:	Two cairns on Cator Common,Widecomb	e-in-the-Moor	
DESIGNATION:	Scheduled Monument (No. DV1007)	CONDITION:	Generally satisfactory but with significant localised problems
PRINCIPAL VULNERABILITY:	Plant growth	TREND:	Declining
OWNERSHIP:	Private	CONTACT:	Phil McMahon 0117 975 0699
SITE NAME:	Yar Tor stone row and adjacent cist, Widec	ombe-in-the-Moor	r
DESIGNATION:	Scheduled Monument (No. DV529)	CONDITION:	Generally unsatisfactory with major localised problems
		TREND:	Declining
PRINCIPAL VULNERABILITY:	Plant growth		
PRINCIPAL VULNERABILITY: OWNERSHIP:	Plant growth Private	CONTACT:	Phil McMahon 0117 975 0699
		CONTACT:	Phil McMahon 0117 975 0699
OWNERSHIP:	Private	CONTACT: CONDITION:	Phil McMahon 0117 975 0699 Very bad
OWNERSHIP: SITE NAME:	Private Horrabridge		

EAST DEVON



SITE NAME: Poltimore House, Poltimore

DESIGNATION: Listed Building Grade II* CONDITION: Very bad OCCUPANCY: Vacant A (A) PRIORITY: OWNERSHIP: Trust

C16 country house with later additions. Acquired by a trust with funding from English Heritage and the Local Planning Authority in 1997. Urgent works carried out in 1998 to make the building wind/weathertight. Emergency roof cover erected 2006. A feasibility study was undertaken with grant from Architectural Heritage Fund and English Heritage. EH grant offered 2008 for investigation and emergency repairs.

Contact: Business Manager 0117 975 0700



Tithe barn and stable block SITE NAME: at Bishop's Court, Clyst St Mary, Sowton

DESIGNATION: Listed Building Grade I condition: Very bad

occupancy: Vacant C(C)OWNERSHIP: Private Large mid C14 barn with arch-braced base-cruck roof of seven bays, and long early C16 range of stables. Currently unused and with a temporary corrugated roof. Owners are undertaking a feasibility study into potential uses, grant-aided by English Heritage.

Contact: Simon Ramsden 0117 975 0676

PRIORITY (FOR BUILDINGS)

- A Immediate risk of further rapid deterioration or loss of fabric; no solution agreed.
- Immediate risk of further rapid deterioration or loss of fabric; solution agreed but not yet implemented.
- C Slow decay; no solution agreed.
- D Slow decay; solution agreed but not yet implemented.
- E Under repair or in fair to good repair, but no user identified; or under threat of vacancy with no obvious new user (applicable only to buildings capable of beneficial use).
- F Repair scheme in progress Repair scheme in progress and (where applicable) end use or user identified; functionally redundant buildings with new use agreed but not yet implemented.

NOTE: If the priority category has changed since the 2009 register, the previous category is given in brackets.

CA LB/LBs NP RPG SM/SMs UA WHS

ABBREVIATIONS Conservation Area Conservation Area Listed Building/s National Park Registered Park and Garden Scheduled Monument/s Unitary Authority World Heritage Site

SITE NAME:	Hembury Fort, Awliscombe		
DESIGNATION:	Scheduled Monument (No. 29660)	CONDITION:	Generally unsatisfactory with major localised problems
PRINCIPAL VULNERABILITY:	Plant growth	TREND:	Declining
OWNERSHIP:	Private	CONTACT:	Phil McMahon 0117 975 0699
SITE NAME:	Newenham Abbey, Axminster		
DESIGNATION:	Scheduled Monument (No. 24843)	CONDITION:	Extensive significant problems i.e. under plough, collapse
PRINCIPAL VULNERABILITY:	Deterioration – in need of management	TREND:	Declining
OWNERSHIP:	Private	CONTACT:	Phil McMahon 0117 975 0699
SITE NAME:	Hawkesdown Camp and associated outwork	,Axmouth	
DESIGNATION:	Scheduled Monument (No. 29640)	CONDITION:	Generally satisfactory but with significant localised problems
PRINCIPAL VULNERABILITY:	Forestry	TREND:	Stable
OWNERSHIP:	Private	CONTACT:	Phil McMahon 0117 975 0699
SITE NAME:	Bowl barrow 400m north east of Common	Farm, Aylesbeare	
DESIGNATION:	Scheduled Monument (No. 29635)	CONDITION:	Extensive significant problems i.e. under plough, collapse
PRINCIPAL VULNERABILITY:	Other	TREND:	Declining
OWNERSHIP:	Private	CONTACT:	Phil McMahon 0117 975 0699
SITE NAME:	Bowl barrow 210m north east of Starved O	ak Cross, Bramp	ford Speke
DESIGNATION:	Scheduled Monument (No. 15018)	CONDITION:	Extensive significant problems i.e. under plough, collapse
PRINCIPAL VULNERABILITY:	Arable ploughing	TREND:	Declining
OWNERSHIP:	Private	CONTACT:	Phil McMahon 0117 975 0699
SITE NAME:	Bowl barrow 320m north east of Starved O	ak Cross, Bramp	ford Speke
DESIGNATION:	Scheduled Monument (No. 15017)	CONDITION:	Extensive significant problems i.e. under plough, collapse
PRINCIPAL VULNERABILITY:	Arable ploughing	TREND:	Declining
OWNERSHIP:	Private	CONTACT:	Phil McMahon 0117 975 0699
SITE NAME:	Bowl barrow in Long Plantation, 610m north	east of Starved	Oak Cross, Brampford Speke
DESIGNATION:	Scheduled Monument (No. 15020)	CONDITION:	Extensive significant problems i.e. under plough, collapse
PRINCIPAL VULNERABILITY:	Extensive animal burrowing	TREND:	Declining
OWNERSHIP:	Private	CONTACT:	Phil McMahon 0117 975 0699
SITE NAME:	Bowl barrow in Long Plantation, 680m north	east of Starved	Oak Cross, Brampford Speke
DESIGNATION:	Scheduled Monument (No. 15019)	CONDITION:	Extensive significant problems i.e. under plough, collapse
PRINCIPAL VULNERABILITY:	Extensive animal burrowing	TREND:	Declining
OWNERSHIP:	Private	CONTACT:	Phil McMahon 0117 975 0699
OTT LEIGHT.		CONTACT.	1 101 1011 01117 773 0077

- A Immediate risk of further rapid deterioration or loss of fabric; no solution agreed.

 B Immediate risk of further rapid deterioration or loss of fabric; solution agreed but not yet implemented.
- C Slow decay; no solution agreed.
- D Slow decay; solution agreed but not yet implemented.
- E Under repair or in fair to good repair, but no user identified; or under threat of vacancy with no obvious new user (applicable only to buildings capable of beneficial use).

	Cross ridge dyke extending north and sou	ith of The Three Ho	orse Shoes Inn, Branscombe		
DESIGNATION:	Scheduled Monument (No. 29636)	CONDITION:	Extensive significant problems i.e. under plough, collapse		
PRINCIPAL VULNERABILITY:	Arable ploughing	TREND:	Declining		
OWNERSHIP:	Private	CONTACT:	Phil McMahon 0117 975 0699		
SITE NAME:	Prehistoric field system on the cliffs above	Littlecombe Shoot	:, Branscombe		
DESIGNATION:	Scheduled Monument (No. 33049)	CONDITION:	Generally satisfactory but with minor localised problems		
PRINCIPAL VULNERABILITY:	Coastal erosion	TREND:	Declining		
OWNERSHIP:	Private	CONTACT:	Phil McMahon 0117 975 0699		
SITE NAME:	Bowl barrow 100m south west of the B3174, forming part of a dispersed barrow group on Farway Hill, Farway				
DESIGNATION:	Scheduled Monument (No. 24959)	CONDITION:	Generally unsatisfactory with major localised problems		
PRINCIPAL VULNERABILITY:	Scrub / tree growth	TREND:	Declining		
OWNERSHIP:	Private	CONTACT:	Phil McMahon 0117 975 0699		
SITE NAME:	Bowl barrow 230m north west of Farway forming part of a dispersed barrow group		way		
DESIGNATION:	Scheduled Monument (No. 24966)	CONDITION:	Generally unsatisfactory with major localised problems		
PRINCIPAL VULNERABILITY:	Arable clipping	TREND:	Declining		
OWNERSHIP:	Private	CONTACT:	Phil McMahon 0117 975 0699		
SITE NAME:	Bowl barrow 340m north west of Farway				
	forming part of a dispersed barrow group	on Farway Hill, Far	way		
DESIGNATION:	Scheduled Monument (No. 24968)	CONDITION:	Generally unsatisfactory with major localised problems		
PRINCIPAL VULNERABILITY:	Arable ploughing	TREND:	Declining		
OWNERSHIP:	Private	CONTACT:	Phil McMahon 0117 975 0699		
SITE NAME:	Bowl barrow 60m south west of the B317 forming part of a dispersed barrow group	, , , , , , , , , , , , , , , , , , ,	way		
DEGLENIATION	Scheduled Monument (No. 24960)	CONDITION:	Generally unsatisfactory		
DESIGNATION:			with major localised problems		
	Scrub / tree growth	TREND:	Declining		
PRINCIPAL VULNERABILITY:	Scrub / tree growth Private	TREND: CONTACT:			
PRINCIPAL VULNERABILITY: OWNERSHIP:	-	CONTACT:	Declining		
PRINCIPAL VULNERABILITY: OWNERSHIP: SITE NAME:	Private	CONTACT:	Declining		
PRINCIPAL VULNERABILITY: OWNERSHIP: SITE NAME: DESIGNATION:	Private Round barrow cemetery on Broad Down,	CONTACT:	Declining Phil McMahon 0117 975 0699 Extensive significant problems		
PRINCIPAL VULNERABILITY: OWNERSHIP: SITE NAME: DESIGNATION: PRINCIPAL VULNERABILITY:	Round barrow cemetery on Broad Down, Scheduled Monument (No. 29634)	Farway CONDITION:	Declining Phil McMahon 0117 975 0699 Extensive significant problems i.e. under plough, collapse		
PRINCIPAL VULNERABILITY: OWNERSHIP: SITE NAME: DESIGNATION: PRINCIPAL VULNERABILITY: OWNERSHIP:	Round barrow cemetery on Broad Down, Scheduled Monument (No. 29634) Arable ploughing	CONTACT: Farway CONDITION: TREND: CONTACT:	Declining Phil McMahon 0117 975 0699 Extensive significant problems i.e. under plough, collapse Declining Phil McMahon 0117 975 0699		
PRINCIPAL VULNERABILITY: OWNERSHIP: SITE NAME: DESIGNATION: PRINCIPAL VULNERABILITY: OWNERSHIP: SITE NAME:	Round barrow cemetery on Broad Down, Scheduled Monument (No. 29634) Arable ploughing Other Three bowl barrows to the south west of	CONTACT: Farway CONDITION: TREND: CONTACT:	Declining Phil McMahon 0117 975 0699 Extensive significant problems i.e. under plough, collapse Declining Phil McMahon 0117 975 0699 way Extensive significant		
PRINCIPAL VULNERABILITY: OWNERSHIP: SITE NAME: DESIGNATION: PRINCIPAL VULNERABILITY: OWNERSHIP: SITE NAME: DESIGNATION:	Round barrow cemetery on Broad Down, Scheduled Monument (No. 29634) Arable ploughing Other Three bowl barrows to the south west of forming part of a round barrow cemetery Scheduled Monument (No. 24962)	CONTACT: Farway CONDITION: TREND: CONTACT: the B3174, on Farway Hill, Far	Declining Phil McMahon 0117 975 0699 Extensive significant problems i.e. under plough, collapse Declining Phil McMahon 0117 975 0699 way Extensive significant problems i.e. under plough, collapse		
DESIGNATION: PRINCIPAL VULNERABILITY: OWNERSHIP: SITE NAME: DESIGNATION: PRINCIPAL VULNERABILITY: OWNERSHIP: DESIGNATION: PRINCIPAL VULNERABILITY: OWNERSHIP: OWNERSHIP:	Round barrow cemetery on Broad Down, Scheduled Monument (No. 29634) Arable ploughing Other Three bowl barrows to the south west of forming part of a round barrow cemetery	CONTACT: Farway CONDITION: TREND: CONTACT: the B3174, on Farway Hill, Far CONDITION:	Declining Phil McMahon 0117 975 0699 Extensive significant problems i.e. under plough, collapse Declining Phil McMahon 0117 975 0699 way Extensive significant		

- PRIORITY (FOR BUILDINGS)

 A Immediate risk of further rapid deterioration or loss of fabric; no solution agreed.

 B Immediate risk of further rapid deterioration or loss of fabric; solution agreed but not yet implemented.
- C Slow decay; no solution agreed.
- D Slow decay; solution agreed but not yet implemented.
- E Under repair or in fair to good repair, but no user identified; or under threat of vacancy with no obvious new user (applicable only to buildings capable of beneficial use).
- F Repair scheme in progress and (where applicable) end use or user identified; functionally redundant buildings with new use agreed but not yet implemented.

NOTE: NOTE: If the priority category has changed since the 2009 register, the previous category is given in brackets.

ABBREVI. CA LB/LBs NP RPG SM/SMs UA WHS Conservation Area Listed Building/s National Park Registered Park and Garden Scheduled Monument/s Unitary Authority World Heritage Site

SITE NAME:	Two bowl barrows on the parish boundary to the south west of the B3174, forming part of a dispersed barrow group on Farway Hill, Farway			
DESIGNATION:	Scheduled Monument (No. 24958)	CONDITION:	Generally unsatisfactory with major localised problems	
PRINCIPAL VULNERABILITY:	Scrub / tree growth	TREND:	Declining	
DWNERSHIP:	Private Private	CONTACT:	Phil McMahon 0117 975 0699	
GITE NAME:	A bowl barrow 370m WNW of Ring-in-th forming part of a round barrow cemetery		Gittisham	
DESIGNATION:	Scheduled Monument (No. 27404)	CONDITION:	Generally unsatisfactory with major localised problems	
PRINCIPAL VULNERABILITY:	Plant growth	TREND:	Declining	
OWNERSHIP:	Private	CONTACT:	Phil McMahon 0117 975 0699	
SITE NAME:	A bowl barrow 500m WNW of Ring-in-th forming part of a round barrow cemetery		Gittisham	
DESIGNATION:	Scheduled Monument (No. 27405)	CONDITION:	Extensive significant problems i.e. under plough, collapse	
PRINCIPAL VULNERABILITY:	Plant growth	TREND:	Declining	
OWNERSHIP:	Private	CONTACT:	Phil McMahon 0117 975 0699	
TITE NIAME,	Dumpdon Camp Luppitt			
SITE NAME:	Dumpdon Camp, Luppitt		C	
DESIGNATION:	Scheduled Monument (No. 29661)	CONDITION:	Generally satisfactory but with significant localised problems	
PRINCIPAL VULNERABILITY:	Plant growth	TREND:	Declining	
OWNERSHIP:	Private	CONTACT:	Phil McMahon 0117 975 0699	
SITE NAME:	Three bowl barrows on Lympstone Com	mon, 500m west of	Fryingpans, Lympstone	
site name: Designation:	Three bowl barrows on Lympstone Communication Scheduled Monument (No. 33032)	mon, 500m west of	Fryingpans, Lympstone Generally satisfactory but with minor localised problems	
	• •		Generally satisfactory	
designation:	Scheduled Monument (No. 33032)	CONDITION:	Generally satisfactory but with minor localised problems	
DESIGNATION: PRINCIPAL VULNERABILITY:	Scheduled Monument (No. 33032) Localised/limited animal burrowing	CONDITION: TREND:	Generally satisfactory but with minor localised problems Declining	
DESIGNATION: PRINCIPAL VULNERABILITY: DWNERSHIP: SITE NAME:	Scheduled Monument (No. 33032) Localised/limited animal burrowing Private Membury Castle, Membury	CONDITION: TREND: CONTACT:	Generally satisfactory but with minor localised problems Declining Phil McMahon 0117 975 0699	
DESIGNATION: PRINCIPAL VULNERABILITY: DWNERSHIP:	Scheduled Monument (No. 33032) Localised/limited animal burrowing Private	CONDITION: TREND:	Generally satisfactory but with minor localised problems Declining Phil McMahon 0117 975 0699 Extensive significant problems	
DESIGNATION: PRINCIPAL VULNERABILITY: DWNERSHIP: SITE NAME:	Scheduled Monument (No. 33032) Localised/limited animal burrowing Private Membury Castle, Membury Scheduled Monument (No. 29645)	CONDITION: TREND: CONTACT:	Generally satisfactory but with minor localised problems Declining Phil McMahon 0117 975 0699 Extensive significant problems i.e. under plough, collapse	
DESIGNATION: PRINCIPAL VULNERABILITY: DWNERSHIP: SITE NAME: DESIGNATION: PRINCIPAL VULNERABILITY:	Scheduled Monument (No. 33032) Localised/limited animal burrowing Private Membury Castle, Membury	CONDITION: TREND: CONTACT: CONDITION:	Generally satisfactory but with minor localised problems Declining Phil McMahon 0117 975 0699 Extensive significant problems	
DESIGNATION: PRINCIPAL VULNERABILITY: DWNERSHIP: SITE NAME: DESIGNATION:	Scheduled Monument (No. 33032) Localised/limited animal burrowing Private Membury Castle, Membury Scheduled Monument (No. 29645) Plant growth	CONDITION: TREND: CONTACT: CONDITION: TREND:	Generally satisfactory but with minor localised problems Declining Phil McMahon 0117 975 0699 Extensive significant problems i.e. under plough, collapse Declining	
DESIGNATION: PRINCIPAL VULNERABILITY: DWNERSHIP: SITE NAME: DESIGNATION: PRINCIPAL VULNERABILITY: DWNERSHIP:	Scheduled Monument (No. 33032) Localised/limited animal burrowing Private Membury Castle, Membury Scheduled Monument (No. 29645) Plant growth Private	CONDITION: TREND: CONTACT: CONDITION: TREND:	Generally satisfactory but with minor localised problems Declining Phil McMahon 0117 975 0699 Extensive significant problems i.e. under plough, collapse Declining	
DESIGNATION: PRINCIPAL VULNERABILITY: DWNERSHIP: SITE NAME: DESIGNATION: PRINCIPAL VULNERABILITY: DWNERSHIP: SITE NAME:	Scheduled Monument (No. 33032) Localised/limited animal burrowing Private Membury Castle, Membury Scheduled Monument (No. 29645) Plant growth Private Musbury Castle, Musbury Scheduled Monument (No. 29659)	CONDITION: TREND: CONDITION: TREND: CONTACT:	Generally satisfactory but with minor localised problems Declining Phil McMahon 0117 975 0699 Extensive significant problems i.e. under plough, collapse Declining Phil McMahon 0117 975 0699 Generally unsatisfactory with major localised problems	
DESIGNATION: PRINCIPAL VULNERABILITY: DWNERSHIP: SITE NAME: DESIGNATION: PRINCIPAL VULNERABILITY: DWNERSHIP: SITE NAME:	Scheduled Monument (No. 33032) Localised/limited animal burrowing Private Membury Castle, Membury Scheduled Monument (No. 29645) Plant growth Private Musbury Castle, Musbury Scheduled Monument (No. 29659) Plant growth	CONDITION: TREND: CONDITION: TREND: CONTACT:	Generally satisfactory but with minor localised problems Declining Phil McMahon 0117 975 0699 Extensive significant problems i.e. under plough, collapse Declining Phil McMahon 0117 975 0699 Generally unsatisfactory with major localised problems Declining	
DESIGNATION: PRINCIPAL VULNERABILITY: DWNERSHIP: DESIGNATION: PRINCIPAL VULNERABILITY: DWNERSHIP: DWNERSHIP: DESIGNATION:	Scheduled Monument (No. 33032) Localised/limited animal burrowing Private Membury Castle, Membury Scheduled Monument (No. 29645) Plant growth Private Musbury Castle, Musbury Scheduled Monument (No. 29659)	CONDITION: TREND: CONTACT: CONDITION: TREND: CONTACT:	Generally satisfactory but with minor localised problems Declining Phil McMahon 0117 975 0699 Extensive significant problems i.e. under plough, collapse Declining Phil McMahon 0117 975 0699 Generally unsatisfactory with major localised problems	
DESIGNATION: PRINCIPAL VULNERABILITY: DWNERSHIP: DESIGNATION: PRINCIPAL VULNERABILITY: DWNERSHIP: DESIGNATION: PRINCIPAL VULNERABILITY: DESIGNATION:	Scheduled Monument (No. 33032) Localised/limited animal burrowing Private Membury Castle, Membury Scheduled Monument (No. 29645) Plant growth Private Musbury Castle, Musbury Scheduled Monument (No. 29659) Plant growth	CONDITION: TREND: CONTACT: CONDITION: TREND: CONDITION: TREND: CONTACT: CONTACT:	Generally satisfactory but with minor localised problems Declining Phil McMahon 0117 975 0699 Extensive significant problems i.e. under plough, collapse Declining Phil McMahon 0117 975 0699 Generally unsatisfactory with major localised problems Declining Phil McMahon 0117 975 0699	
DESIGNATION: PRINCIPAL VULNERABILITY: DWNERSHIP: DESIGNATION: PRINCIPAL VULNERABILITY: DWNERSHIP: DESIGNATION: PRINCIPAL VULNERABILITY: DESIGNATION: PRINCIPAL VULNERABILITY: DWNERSHIP:	Scheduled Monument (No. 33032) Localised/limited animal burrowing Private Membury Castle, Membury Scheduled Monument (No. 29645) Plant growth Private Musbury Castle, Musbury Scheduled Monument (No. 29659) Plant growth Private Cursus, long mortuary enclosure, ring dite	CONDITION: TREND: CONTACT: CONDITION: TREND: CONDITION: TREND: CONTACT: CONTACT:	Generally satisfactory but with minor localised problems Declining Phil McMahon 0117 975 0699 Extensive significant problems i.e. under plough, collapse Declining Phil McMahon 0117 975 0699 Generally unsatisfactory with major localised problems Declining Phil McMahon 0117 975 0699	
DESIGNATION: PRINCIPAL VULNERABILITY: DWNERSHIP: DESIGNATION: PRINCIPAL VULNERABILITY: DWNERSHIP: DESIGNATION: PRINCIPAL VULNERABILITY: DWNERSHIP: DESIGNATION: PRINCIPAL VULNERABILITY: DWNERSHIP:	Scheduled Monument (No. 33032) Localised/limited animal burrowing Private Membury Castle, Membury Scheduled Monument (No. 29645) Plant growth Private Musbury Castle, Musbury Scheduled Monument (No. 29659) Plant growth Private Cursus, long mortuary enclosure, ring dita 700m east of Netherexe Barton, Nether Islands	CONDITION: TREND: CONTACT: CONDITION: TREND: CONTACT: CONDITION: TREND: CONTACT: CONTACT:	Generally satisfactory but with minor localised problems Declining Phil McMahon 0117 975 0699 Extensive significant problems i.e. under plough, collapse Declining Phil McMahon 0117 975 0699 Generally unsatisfactory with major localised problems Declining Phil McMahon 0117 975 0699 ated cropmarks Extensive significant problems	

- A Immediate risk of further rapid deterioration or loss of fabric; no solution agreed.

 B Immediate risk of further rapid deterioration or loss of fabric; solution agreed but not yet implemented.
- C Slow decay; no solution agreed.
- D Slow decay; solution agreed but not yet implemented.
- E Under repair or in fair to good repair, but no user identified; or under threat of vacancy with no obvious new user (applicable only to buildings capable of beneficial use).
- F Repair scheme in progress and (where applicable) end use or user identified; functionally redundant buildings with new use agreed but not yet implemented.

NOTE: NOTE: If the priority category has changed since the 2009 register, the previous category is given in brackets.

SITE NAME:	Two bowl barrows north of Green Lane, 4	430m and 330m we	est of Rewe Cross, Nether Exe
DESIGNATION:	Scheduled Monument (No. 29676)	CONDITION:	Extensive significant problems i.e. under plough, collapse
PRINCIPAL VULNERABILITY:	Arable ploughing	TREND:	Declining
OWNERSHIP:	Private	CONTACT:	Phil McMahon 0117 975 0699
SITE NAME:	Round barrow cemetery on Venn Ottery Newton Poppleford and Harpford	Hill, 660m south ea	st of Happy Valley,
DESIGNATION:	Scheduled Monument (No. 29632)	CONDITION:	Extensive significant problems i.e. under plough, collapse
PRINCIPAL VULNERABILITY:	Plant growth	TREND:	Declining
OWNERSHIP:	Private	CONTACT:	Phil McMahon 0117 975 0699
SITE NAME:	High Peak camp, Sidmouth, Otterton		
DESIGNATION:	Scheduled Monument (No. DV55)	CONDITION:	Generally unsatisfactory with major localised problems
PRINCIPAL VULNERABILITY:	Coastal erosion	TREND:	Declining
OWNERSHIP:	Private	CONTACT:	Phil McMahon 0117 975 0699
SITE NAME:	Sidbury Castle, Sidmouth		
DESIGNATION:	Scheduled Monument (No. 29658)	CONDITION:	Generally unsatisfactory with major localised problems
PRINCIPAL VULNERABILITY:	Forestry	TREND:	Declining Declining
OWNERSHIP:	Private	CONTACT:	Phil McMahon 0117 975 0699
SITE NAME:	Two bowl barrows to the north west of R		rm,
	forming part of a dispersed barrow group	on Farway Hill, Sid	mouth
designation:	Scheduled Monument (No. 24957)	on Farway Hill, Sid	mouth Extensive significant problems i.e. under plough, collapse
DESIGNATION: PRINCIPAL VULNERABILITY:		•	Extensive significant problems
	Scheduled Monument (No. 24957)	CONDITION:	Extensive significant problems i.e. under plough, collapse
PRINCIPAL VULNERABILITY:	Scheduled Monument (No. 24957) Other	CONDITION:	Extensive significant problems i.e. under plough, collapse Declining
PRINCIPAL VULNERABILITY: OWNERSHIP:	Scheduled Monument (No. 24957) Other Private	CONDITION:	Extensive significant problems i.e. under plough, collapse Declining
PRINCIPAL VULNERABILITY: OWNERSHIP: SITE NAME:	Scheduled Monument (No. 24957) Other Private Stockland Great Castle, Stockland	CONDITION: TREND: CONTACT:	Extensive significant problems i.e. under plough, collapse Declining Phil McMahon 0117 975 0699
PRINCIPAL VULNERABILITY: OWNERSHIP: SITE NAME: DESIGNATION: PRINCIPAL VULNERABILITY:	Scheduled Monument (No. 24957) Other Private Stockland Great Castle, Stockland Scheduled Monument (No. 29646)	CONDITION: TREND: CONTACT: CONDITION:	Extensive significant problems i.e. under plough, collapse Declining Phil McMahon 0117 975 0699 Extensive significant problems i.e. under plough, collapse
PRINCIPAL VULNERABILITY: OWNERSHIP: SITE NAME: DESIGNATION:	Scheduled Monument (No. 24957) Other Private Stockland Great Castle, Stockland Scheduled Monument (No. 29646) Arable ploughing	CONDITION: TREND: CONTACT: CONDITION: TREND: CONTACT:	Extensive significant problems i.e. under plough, collapse Declining Phil McMahon 0117 975 0699 Extensive significant problems i.e. under plough, collapse Declining
PRINCIPAL VULNERABILITY: OWNERSHIP: SITE NAME: DESIGNATION: PRINCIPAL VULNERABILITY: OWNERSHIP:	Scheduled Monument (No. 24957) Other Private Stockland Great Castle, Stockland Scheduled Monument (No. 29646) Arable ploughing Private	CONDITION: TREND: CONTACT: CONDITION: TREND: CONTACT:	Extensive significant problems i.e. under plough, collapse Declining Phil McMahon 0117 975 0699 Extensive significant problems i.e. under plough, collapse Declining
PRINCIPAL VULNERABILITY: OWNERSHIP: SITE NAME: DESIGNATION: PRINCIPAL VULNERABILITY: OWNERSHIP: SITE NAME:	Scheduled Monument (No. 24957) Other Private Stockland Great Castle, Stockland Scheduled Monument (No. 29646) Arable ploughing Private Bowl barrow 470m east of Fortescue, Sto	CONDITION: TREND: CONTACT: CONDITION: TREND: CONTACT:	Extensive significant problems i.e. under plough, collapse Declining Phil McMahon 0117 975 0699 Extensive significant problems i.e. under plough, collapse Declining Phil McMahon 0117 975 0699 Extensive significant problems
PRINCIPAL VULNERABILITY: OWNERSHIP: SITE NAME: DESIGNATION: OWNERSHIP: SITE NAME: DESIGNATION:	Scheduled Monument (No. 24957) Other Private Stockland Great Castle, Stockland Scheduled Monument (No. 29646) Arable ploughing Private Bowl barrow 470m east of Fortescue, Sto Scheduled Monument (No. 29675)	CONDITION: TREND: CONTACT: CONDITION: TREND: CONTACT: ke Canon CONDITION:	Extensive significant problems i.e. under plough, collapse Declining Phil McMahon 0117 975 0699 Extensive significant problems i.e. under plough, collapse Declining Phil McMahon 0117 975 0699 Extensive significant problems i.e. under plough, collapse
PRINCIPAL VULNERABILITY: OWNERSHIP: SITE NAME: DESIGNATION: PRINCIPAL VULNERABILITY: OWNERSHIP: DESIGNATION: PRINCIPAL VULNERABILITY: PRINCIPAL VULNERABILITY:	Scheduled Monument (No. 24957) Other Private Stockland Great Castle, Stockland Scheduled Monument (No. 29646) Arable ploughing Private Bowl barrow 470m east of Fortescue, Sto Scheduled Monument (No. 29675) Arable ploughing	CONDITION: TREND: CONTACT: CONDITION: TREND: CONTACT: ke Canon CONDITION: TREND: CONTACT:	Extensive significant problems i.e. under plough, collapse Declining Phil McMahon 0117 975 0699 Extensive significant problems i.e. under plough, collapse Declining Phil McMahon 0117 975 0699 Extensive significant problems i.e. under plough, collapse Declining Phil McMahon 0117 975 0699
PRINCIPAL VULNERABILITY: OWNERSHIP: SITE NAME: DESIGNATION: PRINCIPAL VULNERABILITY: OWNERSHIP: DESIGNATION: PRINCIPAL VULNERABILITY: OWNERSHIP: OWNERSHIP:	Scheduled Monument (No. 24957) Other Private Stockland Great Castle, Stockland Scheduled Monument (No. 29646) Arable ploughing Private Bowl barrow 470m east of Fortescue, Sto Scheduled Monument (No. 29675) Arable ploughing Private	CONDITION: TREND: CONTACT: CONDITION: TREND: CONTACT: ke Canon CONDITION: TREND: CONTACT:	Extensive significant problems i.e. under plough, collapse Declining Phil McMahon 0117 975 0699 Extensive significant problems i.e. under plough, collapse Declining Phil McMahon 0117 975 0699 Extensive significant problems i.e. under plough, collapse Declining Phil McMahon 0117 975 0699 Extensive significant problems
PRINCIPAL VULNERABILITY: OWNERSHIP: SITE NAME: DESIGNATION: PRINCIPAL VULNERABILITY: OWNERSHIP: DESIGNATION: PRINCIPAL VULNERABILITY: OWNERSHIP: SITE NAME: OWNERSHIP:	Scheduled Monument (No. 24957) Other Private Stockland Great Castle, Stockland Scheduled Monument (No. 29646) Arable ploughing Private Bowl barrow 470m east of Fortescue, Sto Scheduled Monument (No. 29675) Arable ploughing Private Roman villa 300yds (270m) SSW of Holco	CONDITION: TREND: CONTACT: CONDITION: TREND: CONTACT: ke Canon CONDITION: TREND: CONTACT:	Extensive significant problems i.e. under plough, collapse Declining Phil McMahon 0117 975 0699 Extensive significant problems i.e. under plough, collapse Declining Phil McMahon 0117 975 0699 Extensive significant problems i.e. under plough, collapse Declining Phil McMahon 0117 975 0699

- A Immediate risk of further rapid deterioration or loss of fabric; no solution agreed.

 B Immediate risk of further rapid deterioration or loss of fabric; solution agreed but not yet implemented.
- C Slow decay; no solution agreed.
- D Slow decay; solution agreed but not yet implemented.
- E Under repair or in fair to good repair, but no user identified; or under threat of vacancy with no obvious new user (applicable only to buildings capable of beneficial use).
- F Repair scheme in progress and (where applicable) end use or user identified; functionally redundant buildings with new use agreed but not yet implemented.

NOTE:

NOTE:
If the priority category
has changed since the 2009
register, the previous category
is given in brackets.

ABBREVIATIONS

SITE NAME:	Bowl barrow 220m WSW of Starved Oak	Cross, Upton Pyno	e
DESIGNATION:	Scheduled Monument (No. 15024)	CONDITION:	Extensive significant problems i.e. under plough, collapse
PRINCIPAL VULNERABILITY:	Arable ploughing	TREND:	Declining Declining
OWNERSHIP:	Private	CONTACT:	Phil McMahon 0117 975 0699
ITE NAME:	Bowl barrow 280m NNE of Starved Oak	Cross, Upton Pyne	
DESIGNATION:	Scheduled Monument (No. 15021)	CONDITION:	Extensive significant problems i.e. under plough, collapse
PRINCIPAL VULNERABILITY:	Arable ploughing	TREND:	Declining
DWNERSHIP:	Private	CONTACT:	Phil McMahon 0117 975 0699
ITE NAME:	Bowl barrow 300m SSE of Stevenstone Farm, Upton Pyne		
DESIGNATION:	Scheduled Monument (No. 15016)	CONDITION:	Extensive significant problems i.e. under plough, collapse
PRINCIPAL VULNERABILITY:	Arable ploughing	TREND:	Declining
DWNERSHIP:	Private	CONTACT:	Phil McMahon 0117 975 0699
TITE NAME:	Bowl barrow 350m NNE of Starved Oak	Cross, Upton Pyne	
DESIGNATION:	Scheduled Monument (No. 15022)	CONDITION:	Extensive significant problems i.e. under plough, collapse
PRINCIPAL VULNERABILITY:	Arable ploughing	TREND:	Declining
DWNERSHIP:	Private	CONTACT:	Phil McMahon 0117 975 0699
SITE NAME:	Bowl barrow 400m WSW of Starved Oak	Cross, Upton Pyn	9
DESIGNATION:	Scheduled Monument (No. 15025)	CONDITION:	Extensive significant problems i.e. under plough, collapse
PRINCIPAL VULNERABILITY:	Arable ploughing	TREND:	Declining
DWNERSHIP:	Private	CONTACT:	Phil McMahon 0117 975 0699
ITE NAME:	Bowl barrow 450m SSE of Stevenstone Fa	rm, Upton Pyne	
DESIGNATION:	Scheduled Monument (No. 15023)	CONDITION:	Extensive significant problems i.e. under plough, collapse
PRINCIPAL VULNERABILITY:	Arable ploughing	TREND:	Declining
)WNERSHIP:	Private	CONTACT:	Phil McMahon 0117 975 0699
ITE NAME:	Bowl barrow 500m west of Starved Oak	Cross, Upton Pyne	
DESIGNATION:	Scheduled Monument (No. 15026)	CONDITION:	Extensive significant problems i.e. under plough, collapse
PRINCIPAL VULNERABILITY:	Arable ploughing	TREND:	Declining
DWNERSHIP:	Private	CONTACT:	Phil McMahon 0117 975 0699
SITE NAME:	Bowl barrow 600m west of Starved Oak	Cross, Upton Pyne	
DESIGNATION:	Scheduled Monument (No. 15027)	CONDITION:	Extensive significant problems i.e. under plough, collapse
PRINCIPAL VULNERABILITY:	Arable ploughing	TREND:	Declining
OWNERSHIP:	Private	CONTACT:	Phil McMahon 0117 975 0699

- A Immediate risk of further rapid deterioration or loss of fabric; no solution agreed.

 B Immediate risk of further rapid deterioration or loss of fabric; solution agreed but not yet implemented.
- C Slow decay; no solution agreed.
- D Slow decay; solution agreed but not yet implemented.
- E Under repair or in fair to good repair, but no user identified; or under threat of vacancy with no obvious new user (applicable only to buildings capable of beneficial use).

SITE NAME:	Earthwork enclosure 330yds (300m) south	west of Three Ho	orse Shoes Inn, Upton Pyne
DESIGNATION:	Scheduled Monument (No. DV954)	CONDITION:	Extensive significant problems i.e. under plough, collapse
PRINCIPAL VULNERABILITY:	Other	TREND:	Declining
OWNERSHIP:	Private	CONTACT:	Phil McMahon 0117 975 0699
	T	F I I-4	D
SITE NAME:	Two bowl barrows, 350m south of Stevens	tone Farm, Opton	·
DESIGNATION:	Scheduled Monument (No. 15014)	CONDITION:	Extensive significant problems i.e. under plough, collapse
PRINCIPAL VULNERABILITY:	Arable ploughing	TREND:	Declining
OWNERSHIP:	Private	CONTACT:	Phil McMahon 0117 975 0699
SITE NAME:	Castle Hill, Widworthy		
DESIGNATION:	Scheduled Monument (No. 29633)	CONDITION:	Generally satisfactory but with significant localised problems
PRINCIPAL VULNERABILITY:	Scrub / tree growth	TREND:	Declining
OWNERSHIP:	Private	CONTACT:	Phil McMahon 0117 975 0699
EXETER			
SITE NAME:	Alphin Brook, Exeter		
DESIGNATION:	Conservation Area	CONDITION:	Optimal
VULNERABILITY:	Low	TREND:	Expected to deteriorate significantly
CONTACT:	Katharine Metcalfe (LA) 01392 265227		
SITE NAME:	Belmont, Exeter		
DESIGNATION:	Conservation Area	CONDITION:	Very bad
VULNERABILITY:	Low	TREND:	No significant change expected
CONTACT:	Katharine Metcalfe (LA) 01392 265227		
SITE NAME:	Princes Square, Exeter		
DESIGNATION:	Conservation Area	CONDITION:	Very bad
VULNERABILITY:	Low	TREND:	No significant change expected
CONTACT:	Katharine Metcalfe (LA) 01392 265227		
SITE NAME:	St David's, Exeter		
DESIGNATION:	Conservation Area	CONDITION:	Very bad
VULNERABILITY:	Low	TREND:	Expected to deteriorate
CONTACT:	Katharine Metcalfe (LA) 01392 265227		
SITE NAME:	St Sidwells, Exeter		
DESIGNATION:	Conservation Area	CONDITION:	Very bad
VULNERABILITY:	Low	TREND:	No significant change expected
CONTACT:	Katharine Metcalfe (LA) 01392 265227		5 0
EXMOOR (NP)			
SITE NAME:	Doone's Houses, Brendon		
DESIGNATION:	Scheduled Monument (No. DV51)	CONDITION:	Extensive significant problems
	Di di		i.e. under plough, collapse
PRINCIPAL VULNERABILITY:	Plant growth	TREND:	Declining Phil McMahon 0117 975 0699
OWNERSHIP:	Private	CONTACT:	PRII IVICIVIANON III I / 9/5 (1699

- A Immediate risk of further rapid deterioration or loss of fabric; no solution agreed.

 Immediate risk of further rapid deterioration or loss of fabric; solution agreed but not yet implemented.
- C Slow decay; no solution agreed.
- D Slow decay; solution agreed but not yet implemented.
- E Under repair or in fair to good repair, but no user identified; or under threat of vacancy with no obvious new user (applicable only to buildings capable of beneficial use).
- F Repair scheme in progress and (where applicable) end use or user identified; functionally redundant buildings with new use agreed but not yet implemented.

NOTE: NOTE: If the priority category has changed since the 2009 register, the previous category is given in brackets.

ABBREVIATIONS

SITE NAME:	Two round barrows on Cheriton Ridge, Br	rendon		
DESIGNATION:	Scheduled Monument (No. DV715)	CONDITION:	Extensive significant problems i.e. under plough, collapse	
PRINCIPAL VULNERABILITY:	Plant growth	TREND:	Declining	
DWNERSHIP:	Private	CONTACT:	Phil McMahon 0117 975 0699	
SITE NAME:	Five barrows and an enclosure on Challaco	ombe Common, C	nallacombe	
DESIGNATION:	Scheduled Monument (No. DV913)	CONDITION:	Extensive significant problems i.e. under plough, collapse	
PRINCIPAL VULNERABILITY:	Plant growth	TREND:	Declining	
OWNERSHIP:	Private	CONTACT:	Phil McMahon 0117 975 0699	
SITE NAME:	Round barrow on East Anstey Common, E	Round barrow on East Anstey Common, East Anstey		
DESIGNATION:	Scheduled Monument (No. DV647)	CONDITION:	Extensive significant problems i.e. under plough, collapse	
PRINCIPAL VULNERABILITY:	Plant growth	TREND:	Declining	
OWNERSHIP:	Private	CONTACT:	Phil McMahon 0117 975 0699	
SITE NAME:	Earthwork defences of Countisbury Castle	e promontory fort,	Lynton and Lynmouth	
DESIGNATION:	Scheduled Monument (No. 33056)	CONDITION:	Generally satisfactory but with significant localised problems	
PRINCIPAL VULNERABILITY:	Plant growth	TREND:	Declining	
OWNERSHIP:	Private	CONTACT:	Phil McMahon 0117 975 0699	
SITE NAME:	Roborough Castle, Lynton and Lynmouth			
DESIGNATION:	Scheduled Monument (No. DV242)	CONDITION:	Generally satisfactory but with significant localised problems	
PRINCIPAL VULNERABILITY:	Localised/limited natural erosion	TREND:	Declining	
OWNERSHIP:	Private	CONTACT:	Phil McMahon 0117 975 0699	
SITE NAME:	Round barrow south east of Down Linhay,	, Lynton and Lynmo	outh	
DESIGNATION:	Scheduled Monument (No. DV520)	CONDITION:	Extensive significant problems i.e. under plough, collapse	
PRINCIPAL VULNERABILITY:	Other	TREND:	Declining	
OWNERSHIP:	Private	CONTACT:	Phil McMahon 0117 975 0699	
SITE NAME:	Two round barrows and cairn cemetery, lk	kerton Ridge, Lynt	on and Lynmouth	
DESIGNATION:	Scheduled Monument (No. DV636)	CONDITION:	Extensive significant problems i.e. under plough, collapse	
PRINCIPAL VULNERABILITY:	Plant growth	TREND:	Declining	
OWNERSHIP:	Private	CONTACT:	Phil McMahon 0117 975 0699	
SITE NAME:	Two round barrows near Warcombe Wate	r, Lynton and Lynn	nouth	
DESIGNATION:	Scheduled Monument (No. DV716)	CONDITION:	Extensive significant problems i.e. under plough, collapse	
	Extensive stock erosion	TREND:	Declining	
PRINCIPAL VULNERABILITY:	EXECUSIVE SLOCK CLOSION	TINLIND.	Decin in ig	

- A Immediate risk of further rapid deterioration or loss of fabric; no solution agreed.

 B Immediate risk of further rapid deterioration or loss of fabric; solution agreed but not yet implemented.
- C Slow decay; no solution agreed.
- D Slow decay; solution agreed but not yet implemented.
- E Under repair or in fair to good repair, but no user identified; or under threat of vacancy with no obvious new user (applicable only to buildings capable of beneficial use).
- F Repair scheme in progress and (where applicable) end use or user identified; functionally redundant buildings with new use agreed but not yet implemented.

NOTE:
If the priority category
has changed since the 2009
register, the previous category
is given in brackets.

ABBREVIATIONS

designation: Schedu	n Castle, South Down, Martinhoe		
	ıled Monument (No. DV471)	CONDITION:	Generally unsatisfactory
			with major localised problems
PRINCIPAL VULNERABILITY: Plant gr	rowth	TREND:	Declining
ownership: Private		CONTACT:	Phil McMahon 0117 975 0699
SITE NAME: Voley C	Castle, Parracombe		
designation: Schedu	ıled Monument (No. DV50)	CONDITION:	Generally satisfactory
			but with significant localised problems
principal vulnerability: Plant gr	rowth	TREND:	Declining
ownership: Private		CONTACT:	Phil McMahon 0117 975 0699
SITE NAME: Trentis	hoe barrows, round cairns, Trentisho	e	
designation: Schedu	ıled Monument (No. DV608)	CONDITION:	Generally satisfactory
DESIGNATION. SCITCOL	ica i ionament (i vo. D v ooo)	CONDITION.	but with significant localised problems
PRINCIPAL VULNERABILITY: Plant gr	rowth	TREND:	Declining
ownership: Private		CONTACT:	Phil McMahon 0117 975 0699
		001177,011	
SITE NAME: Two ro	ound barrows on West Anstey Comm	on, West Anstey	
	ound barrows on West Anstey Commuled Monument (No. DV648)	condition:	Extensive significant problems
	,	,	Extensive significant problems i.e. under plough, collapse
	valled Monument (No. DV648)	,	

MID DEVON



The Walronds, SITE NAME: 6 Fore Street, Cullompton

DESIGNATION: Listed Building Grade I, CA condition: Poor OCCUPANCY: Vacant B (B) PRIORITY: OWNERSHIP: Trust

A large early C17 mansion in the centre of Cullompton. The owner, Cullompton Walronds Preservation Trust, has obtained Stage I Heritage Lottery Fund funding and grant aid for project development has been provided by English Heritage and the Local Authority. Emergency repairs have also been undertaken and further grant applications are being made for the full repair of the building.

Contact: Jenny Chesher 0117 975 0686

SITE NAME:	Bowl barrow 220m south west of Hamps	on Cottage, Bow	
DESIGNATION:	Scheduled Monument (No. 28635)	CONDITION:	Extensive significant problems
			i.e. under plough, collapse
PRINCIPAL VULNERABILITY:	Arable ploughing	TREND:	Declining
OWNERSHIP:	Private	CONTACT:	Phil McMahon 0117 975 0699
SITE NAME:	Bowl barrow 80m south west of Hampso	n Cottage, Bow	
DESIGNATION:	Scheduled Monument (No. 28637)	CONDITION:	Extensive significant problems
			i.e. under plough, collapse
PRINCIPAL VULNERABILITY:	Arable ploughing	TREND:	Declining
OWNERSHIP:	Private	CONTACT:	Phil McMahon 0117 975 0699
SITE NAME:	Ring ditch 150m north of Natson Farm, B	ow	
DESIGNATION:	Scheduled Monument (No. 28639)	CONDITION:	Extensive significant problems
			i.e. under plough, collapse
PRINCIPAL VULNERABILITY:	Arable ploughing	TREND:	Declining
OWNERSHIP:	Private	CONTACT:	Phil McMahon 0117 975 0699

PRIORITY (FOR BUILDINGS)

- A Immediate risk of further rapid deterioration or loss of fabric; no solution agreed.

 B Immediate risk of further rapid deterioration or loss of fabric; solution agreed but not yet implemented.
- C Slow decay; no solution agreed.
- D Slow decay; solution agreed but not yet implemented.
- E Under repair or in fair to good repair, but no user identified; or under threat of vacancy with no obvious new user (applicable only to buildings capable of beneficial use).
- F Repair scheme in progress and (where applicable) end use or user identified; functionally redundant buildings with new use agreed but not yet implemented.

NOTE:

If the priority category has changed since the 2009 register, the previous category is given in brackets.

ABBREVIATIONS

SITE NAME:	Two bowl barrows 180m south west of Ha	ampson Cottage, B	ow
DESIGNATION:	Scheduled Monument (No. 28636)	CONDITION:	Unknown
PRINCIPAL VULNERABILITY:	Arable ploughing	TREND:	Unknown
OWNERSHIP:	Private	CONTACT:	Phil McMahon 0117 975 0699
ITE NAME:	Two bowl barrows 250m north of Natson	Farm, Bow	
DESIGNATION:	Scheduled Monument (No. 28638)	CONDITION:	Extensive significant problems i.e. under plough, collapse
PRINCIPAL VULNERABILITY:	Arable ploughing	TREND:	Declining
DWNERSHIP:	Private	CONTACT:	Phil McMahon 0117 975 0699
SITE NAME:	Canonsleigh Abbey, Burlescombe		
DESIGNATION:	Scheduled Monument (No. DV296)	CONDITION:	Generally unsatisfactory with major localised problems
PRINCIPAL VULNERABILITY:	Other	TREND:	Unknown
OWNERSHIP:	Private	CONTACT:	Phil McMahon 0117 975 0699
SITE NAME:	Copplestone Cross, Crediton Hamlets		
DESIGNATION:	Scheduled Monument (No. 27329)	CONDITION:	Generally satisfactory but with significant localised problems
PRINCIPAL VULNERABILITY:	Other	TREND:	Stable
DWNERSHIP:	Local Authority	CONTACT:	Phil McMahon 0117 975 0699
SITE NAME:	Posbury camp, Castle Down, Crediton Han	nlets	
DESIGNATION:	Scheduled Monument (No. DV278)	CONDITION:	Generally satisfactory but with significant localised problems
PRINCIPAL VULNERABILITY:	Plant growth	TREND:	Declining
DWNERSHIP:	Private	CONTACT:	Phil McMahon 0117 975 0699
SITE NAME:	Romano-British villa, Downes, near Credito	on, Crediton Haml	ets
DESIGNATION:	Scheduled Monument (No. DV1032)	CONDITION:	Extensive significant problems i.e. under plough, collapse
PRINCIPAL VULNERABILITY:	Other	TREND:	Declining
DWNERSHIP:	Private	CONTACT:	Phil McMahon 0117 975 0699
ITE NAME:	Two Roman forts and two Roman camps a	t St Andrew's Hill,	Cullompton
DESIGNATION:	Scheduled Monument (No. 34260)	CONDITION:	Extensive significant problems i.e. under plough, collapse
PRINCIPAL VULNERABILITY:	Arable ploughing	TREND:	Declining
OWNERSHIP:	Private	CONTACT:	Phil McMahon 0117 975 0699
SITE NAME:	Three bowl barrows 250m south east of G	Sibbet Moor Cross	s, Templeton
DESIGNATION:	Scheduled Monument (No. 32232)	CONDITION:	Extensive significant problems i.e. under plough, collapse
PRINCIPAL VULNERABILITY:	Other	TREND:	Declining
THE TOLITICAL TOLITICAL CONTENTS			
OWNERSHIP:	Private	CONTACT:	Phil McMahon 0117 975 0699

- A Immediate risk of further rapid deterioration or loss of fabric; no solution agreed.


 B Immediate risk of further rapid deterioration or loss of fabric; solution agreed but not yet implemented.
- C Slow decay; no solution agreed.
- D Slow decay; solution agreed but not yet implemented.
- F Repair scheme in progress and (where applicable) end use or user identified; functionally redundant buildings with new use agreed but not yet implemented. E Under repair or in fair to good repair, but no user identified; or under threat of vacancy with no obvious new user (applicable only to buildings capable of beneficial use).

SITE NAME:	Three bowl barrows 620m south east of F	ordy Bridge,Thorv	erton
DESIGNATION:	Scheduled Monument (No. 32231)	CONDITION:	Extensive significant problems
			i.e. under plough, collapse
PRINCIPAL VULNERABILITY:	Arable ploughing	TREND:	Declining
OWNERSHIP:	Private	CONTACT:	Phil McMahon 0117 975 0699
SITE NAME:	Bowl barrow 260m north west of Putson	Cross, Tiverton	
DESIGNATION:	Scheduled Monument (No. 32229)	CONDITION:	Extensive significant problems i.e. under plough, collapse
PRINCIPAL VULNERABILITY:	Arable ploughing	TREND:	Declining
OWNERSHIP:	Private	CONTACT:	Phil McMahon 0117 975 0699
SITE NAME:	Roman Fort, Bolham Hill, Tiverton		
DESIGNATION:	Scheduled Monument (No. 10502)	CONDITION:	Unknown
PRINCIPAL VULNERABILITY:	Other	TREND:	Declining
OWNERSHIP:	Private	CONTACT:	Phil McMahon 0117 975 0699
SITE NAME:	Eggesford Castle, 640m north east of Egge	sford House,Wem	bworthy
DESIGNATION:	Scheduled Monument (No. 30311)	CONDITION:	Extensive significant problems i.e. under plough, collapse
PRINCIPAL VULNERABILITY:	Plant growth	TREND:	Declining
OWNERSHIP:	Private	CONTACT:	Phil McMahon 0117 975 0699
SITE NAME:	Bowl barrow 130m north east of Burston	Cross, Zeal Monac	horum
DESIGNATION:	Scheduled Monument (No. 28611)	CONDITION:	Extensive significant problems i.e. under plough, collapse
PRINCIPAL VULNERABILITY:	Other	TREND:	Declining
OWNERSHIP:	Private	CONTACT:	Phil McMahon 0117 975 0699
SITE NAME:	Bickleigh		
DESIGNATION:	Conservation Area	CONDITION:	Very bad
	Conservation Area Medium	CONDITION: TREND:	,
VULNERABILITY:			Very bad Expected to deteriorate
vulnerability: contact:	Medium		,
VULNERABILITY: CONTACT: SITE NAME:	Medium Sue Warren (LA) 01884 234264		,
VULNERABILITY: CONTACT: SITE NAME: DESIGNATION:	Medium Sue Warren (LA) 01884 234264 Bradninch, Cullompton	TREND:	Expected to deteriorate Poor
VULNERABILITY: CONTACT: SITE NAME: DESIGNATION: VULNERABILITY:	Medium Sue Warren (LA) 01884 234264 Bradninch, Cullompton Conservation Area	TREND: CONDITION:	Expected to deteriorate
VULNERABILITY: CONTACT: SITE NAME: DESIGNATION: VULNERABILITY: CONTACT:	Medium Sue Warren (LA) 01884 234264 Bradninch, Cullompton Conservation Area Low	TREND: CONDITION:	Expected to deteriorate Poor
VULNERABILITY: CONTACT: SITE NAME: DESIGNATION: VULNERABILITY: CONTACT: SITE NAME:	Medium Sue Warren (LA) 01884 234264 Bradninch, Cullompton Conservation Area Low Sue Warren (LA) 01884 234264	TREND: CONDITION:	Expected to deteriorate Poor
VULNERABILITY: CONTACT: SITE NAME: DESIGNATION: VULNERABILITY: CONTACT: SITE NAME: DESIGNATION:	Medium Sue Warren (LA) 01884 234264 Bradninch, Cullompton Conservation Area Low Sue Warren (LA) 01884 234264 Cullompton	TREND: CONDITION: TREND:	Poor Expected to deteriorate
VULNERABILITY: CONTACT: SITE NAME: DESIGNATION: VULNERABILITY: CONTACT: SITE NAME: DESIGNATION: VULNERABILITY: VULNERABILITY:	Medium Sue Warren (LA) 01884 234264 Bradninch, Cullompton Conservation Area Low Sue Warren (LA) 01884 234264 Cullompton Conservation Area	CONDITION: CONDITION: CONDITION:	Poor Expected to deteriorate Very bad
VULNERABILITY: CONTACT: SITE NAME: DESIGNATION: VULNERABILITY: CONTACT: SITE NAME: DESIGNATION: VULNERABILITY: CONTACT:	Medium Sue Warren (LA) 01884 234264 Bradninch, Cullompton Conservation Area Low Sue Warren (LA) 01884 234264 Cullompton Conservation Area Low	CONDITION: CONDITION: CONDITION:	Poor Expected to deteriorate Very bad
VULNERABILITY: CONTACT: SITE NAME: DESIGNATION: VULNERABILITY: CONTACT: SITE NAME: DESIGNATION: VULNERABILITY: CONTACT: SITE NAME:	Medium Sue Warren (LA) 01884 234264 Bradninch, Cullompton Conservation Area Low Sue Warren (LA) 01884 234264 Cullompton Conservation Area Low Sue Warren (LA) 01884 234264	CONDITION: CONDITION: CONDITION:	Poor Expected to deteriorate Very bad
DESIGNATION: VULNERABILITY: CONTACT: SITE NAME: UNINERABILITY: VULNERABILITY: VULNERABILITY: VULNERABILITY:	Medium Sue Warren (LA) 01884 234264 Bradninch, Cullompton Conservation Area Low Sue Warren (LA) 01884 234264 Cullompton Conservation Area Low Sue Warren (LA) 01884 234264 Tiverton	CONDITION: TREND: CONDITION: TREND:	Poor Expected to deteriorate Very bad Expected to show some improvement

- A Immediate risk of further rapid deterioration or loss of fabric; no solution agreed.

 B Immediate risk of further rapid deterioration or loss of fabric; solution agreed but not yet implemented.
- C Slow decay; no solution agreed.
- D Slow decay; solution agreed but not yet implemented.
- E Under repair or in fair to good repair, but no user identified; or under threat of vacancy with no obvious new user (applicable only to buildings capable of beneficial use).
- F Repair scheme in progress and (where applicable) end use or user identified; functionally redundant buildings with new use agreed but not yet implemented.

NORTH DEVON



SITE NAME: Hall House, Bishops Tawton

DESIGNATION: Listed Building Grade II* condition: Poor

Vacant C (C) PRIORITY: OWNERSHIP: Trust

Built circa 1846-50 by Philip Hardwick, with a rear range by RD Gould. The house lies within an estate containing several other listed structures within the vicinity. The main range is generally fair, but the rear range is in very poor condition.

Contact: Francis Kelly 0117 975 0725



SITE NAME:

Broomham Farmhouse, SITE NAME: Kings Nympton

DESIGNATION: Listed Building Grade II* condition: Poor OCCUPANCY: Vacant C(C)PRIORITY:

Early C16 Longhouse with later additions. The roof has been re-thatched with English Heritage grant aid. Further structural work still required.

Contact: Francis Kelly 0117 975 0725

Two bowl barrows 170m west and 200m south west of Berry Down Cross, forming part of a round barrow cemetery on Berry Down, Berrynarbor

DESIGNATION:	Scheduled Monument (No. 34250)	CONDITION:	Extensive significant problems i.e. under plough, collapse
PRINCIPAL VULNERABILITY:	Arable ploughing	TREND:	Declining
OWNERSHIP:	Private	CONTACT:	Phil McMahon 0117 975 0699

SITE NAME:	Round barrow cemetery 210m south west of Hillcrest, Centery Lane, Bittadon		
DESIGNATION:	Scheduled Monument (No. 34252)	CONDITION:	Extensive significant problems
			i.e. under plough, collapse
PRINCIPAL VULNERABILITY:	Arable ploughing	TREND:	Declining
OWNERSHIP:	Private	CONTACT:	Phil McMahon 0117 975 0699

SITE NAME:	Four bowl barrows on Burrington Moor ly	ring 210m south we	est of Burrington Moor Cross, Burrington
DESIGNATION:	Scheduled Monument (No. 28615)	CONDITION:	Extensive significant problems
			i.e. under plough, collapse
PRINCIPAL VULNERABILITY:	Other	TREND:	Declining
OWNERSHIP:	Private	CONTACT:	Phil McMahon 0117 975 0699

SITE NAME:	Bowl barrow 280m north east of Beacon Moor	Cross, formin	g part of a round barrow cemetery, Chulmleigh
DESIGNATION:	Scheduled Monument (No. 28612)	CONDITION:	Extensive significant problems
			i.e. under plough, collapse
PRINCIPAL VULNERABILITY:	Arable ploughing	TREND:	Declining
OWNERSHIP:	Private	CONTACT:	Phil McMahon 0117 975 0699

SITE NAME:	Bowl barrow 330m east of Beacon Moor Cross,	, forming part	of a round barrow cemetery, Chulmleigh
DESIGNATION:	Scheduled Monument (No. 28613)	CONDITION:	Extensive significant problems
			i.e. under plough, collapse
PRINCIPAL VULNERABILITY:	Arable ploughing	TREND:	Declining
OWNERSHIP:	Private	CONTACT:	Phil McMahon 0117 975 0699

SITE NAME:	Camp in East Kidland Wood, Knowstone		
DESIGNATION:	Scheduled Monument (No. DV473)	CONDITION:	Unknown
PRINCIPAL VULNERABILITY:	Plant growth	TREND:	Declining
OWNERSHIP:	Private	CONTACT:	Phil McMahon 0117 975 0699

PRIORITY (FOR BUILDINGS)

- A Immediate risk of further rapid deterioration or loss of fabric; no solution agreed.
- B Immediate risk of further rapid deterioration or loss of fabric; solution agreed but not yet implemented.
- C Slow decay; no solution agreed.
- D Slow decay; solution agreed but not yet implemented.
- E Under repair or in fair to good repair, but no user identified; or under threat of vacancy with no obvious new user (applicable only to buildings capable of beneficial use).
- F Repair scheme in progress Repair scheme in progress and (where applicable) end use or user identified; functionally redundant buildings with new use agreed but not yet implemented.

NOTE: If the priority category has changed since the 2009 register, the previous category is given in brackets.

ABBREVIATIONS CA LB/LBs NP

SITE NAME:	Saucer barrow 100m south west of Knowstone Moor Cross, Knowstone			
DESIGNATION:	Scheduled Monument (No. 32220)	CONDITION:	Extensive significant problems i.e. under plough, collapse	
PRINCIPAL VULNERABILITY:	Moderate animal burrowing	TREND:	Declining	
OWNERSHIP:	Private	CONTACT:	Phil McMahon 0117 975 0699	
SITE NAME:	Castle Roborough, Loxhore			
DESIGNATION:	Scheduled Monument (No. DV514)	CONDITION:	Extensive significant problems i.e. under plough, collapse	
PRINCIPAL VULNERABILITY:	Plant growth	TREND:	Declining	
OWNERSHIP:	Private	CONTACT:	Phil McMahon 0117 975 0699	
SITE NAME:	Bowl barrow 320m east of New Moor Cr	oss, Molland		
DESIGNATION:	Scheduled Monument (No. 32234)	CONDITION:	Generally satisfactory but with significant localised problems	
PRINCIPAL VULNERABILITY:	Plant growth	TREND:	Declining	
OWNERSHIP:	Private	CONTACT:	Phil McMahon 0117 975 0699	
SITE NAME:	Hillfort 400m north west of Woodhouse,	Queen's Nympton		
DESIGNATION:	Scheduled Monument (No. 28623)	CONDITION:	Extensive significant problems i.e. under plough, collapse	
PRINCIPAL VULNERABILITY:	Arable ploughing	TREND:	Declining	
OWNERSHIP:	Private	CONTACT:	Phil McMahon 0117 975 0699	
SITE NAME:	Two bowl barrows 100m east of Catkill C	ross, Rose Ash		
DESIGNATION:	Scheduled Monument (No. 28604)	CONDITION:	Generally satisfactory but with significant localised problems	
PRINCIPAL VULNERABILITY:	Moderate animal burrowing	TREND:	Declining	
OWNERSHIP:	Private	CONTACT:	Phil McMahon 0117 975 0699	
SITE NAME:	Camp south of Birch Ham Wood, Stoke Ri	ivers		
DESIGNATION:	Scheduled Monument (No. DV458)	CONDITION:	Generally satisfactory but with minor localised problems	
PRINCIPAL VULNERABILITY:	Other	TREND:	Declining	
OWNERSHIP:	Private	CONTACT:	Phil McMahon 0117 975 0699	
SITE NAME:	Bowl barrow 300m north west of Witheridge Moor Cross (west), Witheridge			
DESIGNATION:	Scheduled Monument (No. 32211)	CONDITION:	Extensive significant problems i.e. under plough, collapse	
PRINCIPAL VULNERABILITY:	Plant growth	TREND:	Declining	
OWNERSHIP:	Private	CONTACT:	Phil McMahon 0117 975 0699	
SITE NAME:	Bowl barrow 610m south east of Elworthy	Cross, Witheridge	2	
DESIGNATION:	Scheduled Monument (No. 32210)	CONDITION:	Extensive significant problems i.e. under plough, collapse	
PRINCIPAL VULNERABILITY:	Plant growth	TREND:	Declining	

- A Immediate risk of further rapid deterioration or loss of fabric; no solution agreed.

 B Immediate risk of further rapid deterioration or loss of fabric; solution agreed but not yet implemented.
- C Slow decay; no solution agreed.
- D Slow decay; solution agreed but not yet implemented.
- E Under repair or in fair to good repair, but no user identified; or under threat of vacancy with no obvious new user (applicable only to buildings capable of beneficial use).
- F Repair scheme in progress and (where applicable) end use or user identified; functionally redundant buildings with new use agreed but not yet implemented.

SITE NAME:	Ilfracombe		
DESIGNATION:	Conservation Area	CONDITION:	Poor
VULNERABILITY:	Medium	TREND:	Expected to deteriorate
CONTACT:	James Bate (LA) 01271 388352		

SOUTH HAMS



Warleigh House, Tamerton Foliot, Bickleigh

DESIGNATION: Listed Building Grade II*

CONDITION: Poor
OCCUPANCY: Vacant
PRIORITY: B (B)
OWNERSHIP: Company

Medieval site. The present C16 house incorporates late medieval roof structures and was remodelled in the mid C18 and again, importantly, by John Foulston of Plymouth from 1825-31.

Contact: Francis Kelly 0117 975 0725



SITE NAME: Yarde Farmhouse, Malborough

DESIGNATION: Listed Building Grade I

CONDITION: Fair

OCCUPANCY: Part occupied

PRIORITY: F (F)

OWNERSHIP: Private

Late C16 manor house. Repairs previously grant-aided by English Heritage. Work to stabilise, repair and rehabilitate this sub-medieval house is largely complete. The early C18 chamber block is now wind and weathertight and repairs and upgrading have begun inside. The greatest area of uncertainty is now confined to the important painted hangings whose conservation and future display are being negotiated.

Contact: Francis Kelly 0117 975 0725



SITE NAME: Pridhamsleigh Farmhouse,
Ashburton,
Staverton

DESIGNATION: Listed Building Grade II*

CONDITION: Very bad OCCUPANCY: Vacant PRIORITY: A (A)
OWNERSHIP: Private

C16 and C17 Farmhouse. Subdivided into Pridhamsleigh Manor and Pridhamsleigh Farmhouse. Farmhouse only is at risk. North side of the Farmhouse has planning approval for conversion to two cottages. Part of the Farmhouse has suffered collapse. At risk from exposure and neglect. An Urgent Works Notice has been served.

Contact: Francis Kelly 0117 975 0725



SITE NAME: 39 The High Street, Totnes

DESIGNATION: Listed Building Grade II*, CA

condition: Poor

occupancy: Part occupied

PRIORITY: C (C)

OWNERSHIP: Private

Contact: Francis Kelly 0117 975 0725





Garden wall, steps and gatepiers south of Langdon Court Hotel, Langdon, Wembury

DESIGNATION: Listed Building Grade II*, RPG II

CONDITION: Very bad
OCCUPANCY: Not applicable

PRIORITY: C (C)

OWNERSHIP: Private

Late C17 to early C18 formal terraced garden, the layout little altered since the early C18. Terraces extend south from the house on rising ground, with central axial path and connecting steps. Enclosed by walls to the east, south and west. The northern (larger) terrace has C17 gate piers and gates in the east and west walls and a central pool.

Contact: Francis Kelly 0117 975 0725



SITE NAME: Pair of garden houses south of Langdon Court Hotel, Langdon, Wembury

DESIGNATION: Listed Building Grade II*, RPG II

condition: Very bad occupancy: Not applicable

PRIORITY: C (C)

Early C18 gazebos standing at the junction of the northern and southern terraces in the late C17 to early C18 formal terraced garden to the south of the house. The walls, steps and gate piers of the terraced garden are also at risk. Roofless. Negotiations are underway to restore them as annexes of the hotel.

Contact: Francis Kelly 0117 975 0725

PRIORITY (FOR BUILDINGS)

- A Immediate risk of further rapid deterioration or loss of fabric; no solution agreed.
- B Immediate risk of further rapid deterioration or loss of fabric; solution agreed but not yet implemented.
- C Slow decay; no solution agreed.
- D Slow decay; solution agreed but not yet implemented.
- E Under repair or in fair to good repair, but no user identified; or under threat of vacancy with no obvious new user (applicable only to buildings capable of beneficial use).
- Repair scheme in progress and (where applicable) end use or user identified; functionally redundant buildings with new use agreed but not yet implemented.

NOTE:

If the priority category has changed since the 2009 register, the previous category is given in brackets.

ABBREVIATIONS CA Conservation Area

CA LB/LBs NP RPG SM/SMs UA WHS

SITE NAME:	Hilltop enclosure known as Maristow Can	np, 240m east of M	iddle Park House, Bickleigh
DESIGNATION:	Scheduled Monument (No. 33770)	CONDITION:	Generally unsatisfactory
			with major localised problems
PRINCIPAL VULNERABILITY:	Forestry	TREND:	Declining
OWNERSHIP:	Private	CONTACT:	Phil McMahon 0117 975 0699
SITE NAME:	Long barrow and two bowl barrows, 200n	n south east of Cha	apelcombe, Bigbury
DESIGNATION:	Scheduled Monument (No. 33748)	CONDITION:	Generally satisfactory
525,6, 4, 11,0,11.	00.100a100 1 10.1a1110110 (1 10.1357 10)	20115111611	but with significant localised problems
PRINCIPAL VULNERABILITY:	Arable clipping	TREND:	Improving
OWNERSHIP:	Private	CONTACT:	Phil McMahon 0117 975 0699
SITE NAME:	Iron Age hillfort known as Wasteberry Ca 800m north west of Lyneham House, Brix		park and post-medieval warren,
DESIGNATION:	Scheduled Monument (No. 33794)	CONDITION:	Generally unsatisfactory
	Callana		with major localised problems
PRINCIPAL VULNERABILITY:	Collapse	TREND:	Declining Phil McMahan 0117 975 0699
OWNERSHIP:	Private	CONTACT:	Phil McMahon 0117 975 0699
SITE NAME:	Bowl barrow 530m south east of Duncom forming an outlying part of a barrow ceme		
DESIGNATION:	Scheduled Monument (No. 33777)	CONDITION:	Extensive significant problems
			i.e. under plough, collapse
	Amble pleughing		D :::
PRINCIPAL VULNERABILITY:	Arable ploughing	TREND:	Declining
PRINCIPAL VULNERABILITY: OWNERSHIP:	Private	TREND: CONTACT:	Declining Phil McMahon 0117 975 0699
		CONTACT:	Phil McMahon 0117 975 0699
OWNERSHIP: SITE NAME:	Private	CONTACT:	Phil McMahon 0117 975 0699
OWNERSHIP: SITE NAME: DESIGNATION:	Private Three bowl barrows 310m west of Home	CONTACT: Farm, forming part	Phil McMahon 0117 975 0699 of a round barrow cemetery, Charleton Extensive significant problems
OWNERSHIP:	Three bowl barrows 310m west of Home Scheduled Monument (No. 33776)	CONTACT: Farm, forming part CONDITION:	Phil McMahon 0117 975 0699 of a round barrow cemetery, Charleton Extensive significant problems i.e. under plough, collapse
OWNERSHIP: SITE NAME: DESIGNATION: PRINCIPAL VULNERABILITY:	Private Three bowl barrows 310m west of Home Scheduled Monument (No. 33776) Arable ploughing	CONTACT: Farm, forming part CONDITION: TREND: CONTACT: uncombe Court,	Phil McMahon 0117 975 0699 c of a round barrow cemetery, Charleton Extensive significant problems i.e. under plough, collapse Declining
OWNERSHIP: SITE NAME: DESIGNATION: PRINCIPAL VULNERABILITY: OWNERSHIP: SITE NAME:	Private Three bowl barrows 310m west of Home Scheduled Monument (No. 33776) Arable ploughing Private Two bowl barrows 440m south east of Du	CONTACT: Farm, forming part CONDITION: TREND: CONTACT: uncombe Court,	Phil McMahon 0117 975 0699 c of a round barrow cemetery, Charleton Extensive significant problems i.e. under plough, collapse Declining Phil McMahon 0117 975 0699 Extensive significant problems
OWNERSHIP: SITE NAME: DESIGNATION: PRINCIPAL VULNERABILITY: OWNERSHIP: SITE NAME: DESIGNATION:	Private Three bowl barrows 310m west of Home Scheduled Monument (No. 33776) Arable ploughing Private Two bowl barrows 440m south east of Duforming part of a round barrow cemetery, Scheduled Monument (No. 33779)	CONTACT: Farm, forming part CONDITION: TREND: CONTACT: uncombe Court, Charleton	Phil McMahon 0117 975 0699 c of a round barrow cemetery, Charleton Extensive significant problems i.e. under plough, collapse Declining Phil McMahon 0117 975 0699 Extensive significant problems i.e. under plough, collapse
OWNERSHIP: SITE NAME: DESIGNATION: PRINCIPAL VULNERABILITY: OWNERSHIP: DESIGNATION: PRINCIPAL VULNERABILITY:	Private Three bowl barrows 310m west of Home Scheduled Monument (No. 33776) Arable ploughing Private Two bowl barrows 440m south east of Duforming part of a round barrow cemetery,	CONTACT: Farm, forming part CONDITION: TREND: CONTACT: uncombe Court, Charleton CONDITION:	Phil McMahon 0117 975 0699 c of a round barrow cemetery, Charleton Extensive significant problems i.e. under plough, collapse Declining Phil McMahon 0117 975 0699 Extensive significant problems
OWNERSHIP: SITE NAME: DESIGNATION: PRINCIPAL VULNERABILITY: OWNERSHIP:	Private Three bowl barrows 310m west of Home Scheduled Monument (No. 33776) Arable ploughing Private Two bowl barrows 440m south east of Duforming part of a round barrow cemetery, Scheduled Monument (No. 33779) Arable ploughing	CONTACT: Farm, forming part CONDITION: TREND: CONTACT: Incombe Court, Charleton CONDITION: TREND: CONTACT:	Phil McMahon 0117 975 0699 c of a round barrow cemetery, Charleton Extensive significant problems i.e. under plough, collapse Declining Phil McMahon 0117 975 0699 Extensive significant problems i.e. under plough, collapse Declining Phil McMahon 0117 975 0699
OWNERSHIP: DESIGNATION: PRINCIPAL VULNERABILITY: OWNERSHIP: DESIGNATION: PRINCIPAL VULNERABILITY: OWNERSHIP: DESIGNATION:	Private Three bowl barrows 310m west of Home Scheduled Monument (No. 33776) Arable ploughing Private Two bowl barrows 440m south east of Duforming part of a round barrow cemetery, Scheduled Monument (No. 33779) Arable ploughing Private Cholwich Town Cross: a wayside cross between the company of the c	CONTACT: Farm, forming part CONDITION: TREND: CONTACT: Uncombe Court, Charleton CONDITION: TREND: CONTACT:	Phil McMahon 0117 975 0699 Tof a round barrow cemetery, Charleton Extensive significant problems i.e. under plough, collapse Declining Phil McMahon 0117 975 0699 Extensive significant problems i.e. under plough, collapse Declining Phil McMahon 0117 975 0699 The and Tolchmoor Gate, Cornwood
OWNERSHIP: SITE NAME: DESIGNATION: PRINCIPAL VULNERABILITY: OWNERSHIP: DESIGNATION: PRINCIPAL VULNERABILITY: OWNERSHIP: SITE NAME: DESIGNATION: DESIGNATION:	Three bowl barrows 310m west of Home Scheduled Monument (No. 33776) Arable ploughing Private Two bowl barrows 440m south east of Duforming part of a round barrow cemetery, Scheduled Monument (No. 33779) Arable ploughing Private Cholwich Town Cross: a wayside cross between the company of	CONTACT: Farm, forming part CONDITION: TREND: CONTACT: Uncombe Court, Charleton CONDITION: TREND: CONTACT:	Phil McMahon 0117 975 0699 Tof a round barrow cemetery, Charleton Extensive significant problems i.e. under plough, collapse Declining Phil McMahon 0117 975 0699 Extensive significant problems i.e. under plough, collapse Declining Phil McMahon 0117 975 0699 Extensive significant problems i.e. under plough, collapse Declining Phil McMahon 0117 975 0699 Extensive significant problems
OWNERSHIP: SITE NAME: DESIGNATION: PRINCIPAL VULNERABILITY: OWNERSHIP: DESIGNATION: PRINCIPAL VULNERABILITY: OWNERSHIP:	Three bowl barrows 310m west of Home Scheduled Monument (No. 33776) Arable ploughing Private Two bowl barrows 440m south east of Duforming part of a round barrow cemetery, Scheduled Monument (No. 33779) Arable ploughing Private Cholwich Town Cross: a wayside cross better the Scheduled Monument (No. 24816) Other	CONTACT: Farm, forming part CONDITION: TREND: CONTACT: Uncombe Court, Charleton CONDITION: TREND: CONTACT:	Phil McMahon 0117 975 0699 c of a round barrow cemetery, Charleton Extensive significant problems i.e. under plough, collapse Declining Phil McMahon 0117 975 0699 Extensive significant problems i.e. under plough, collapse Declining Phil McMahon 0117 975 0699 e and Tolchmoor Gate, Cornwood Generally unsatisfactory with major localised problems Declining
OWNERSHIP: SITE NAME: DESIGNATION: PRINCIPAL VULNERABILITY: OWNERSHIP: DESIGNATION: PRINCIPAL VULNERABILITY: OWNERSHIP: SITE NAME: DESIGNATION: PRINCIPAL VULNERABILITY: DESIGNATION:	Three bowl barrows 310m west of Home Scheduled Monument (No. 33776) Arable ploughing Private Two bowl barrows 440m south east of Duforming part of a round barrow cemetery, Scheduled Monument (No. 33779) Arable ploughing Private Cholwich Town Cross: a wayside cross between the company of	CONTACT: Farm, forming part CONDITION: TREND: CONTACT: Uncombe Court, Charleton CONDITION: TREND: CONTACT:	Phil McMahon 0117 975 0699 Tof a round barrow cemetery, Charleton Extensive significant problems i.e. under plough, collapse Declining Phil McMahon 0117 975 0699 Extensive significant problems i.e. under plough, collapse Declining Phil McMahon 0117 975 0699 Extensive significant problems i.e. under plough, collapse Declining Phil McMahon 0117 975 0699 Extensive significant problems
OWNERSHIP: SITE NAME: DESIGNATION: PRINCIPAL VULNERABILITY: OWNERSHIP: DESIGNATION: PRINCIPAL VULNERABILITY: OWNERSHIP: SITE NAME: DESIGNATION: DESIGNATION:	Three bowl barrows 310m west of Home Scheduled Monument (No. 33776) Arable ploughing Private Two bowl barrows 440m south east of Duforming part of a round barrow cemetery, Scheduled Monument (No. 33779) Arable ploughing Private Cholwich Town Cross: a wayside cross better the Scheduled Monument (No. 24816) Other	CONTACT: Farm, forming part CONDITION: TREND: CONTACT: Uncombe Court, Charleton CONDITION: TREND: CONTACT: Eween Quick Bridge CONDITION: TREND: CONDITION: TREND: CONTACT:	Phil McMahon 0117 975 0699 c of a round barrow cemetery, Charleton Extensive significant problems i.e. under plough, collapse Declining Phil McMahon 0117 975 0699 Extensive significant problems i.e. under plough, collapse Declining Phil McMahon 0117 975 0699 e and Tolchmoor Gate, Cornwood Generally unsatisfactory with major localised problems Declining
OWNERSHIP: SITE NAME: DESIGNATION: PRINCIPAL VULNERABILITY: OWNERSHIP: DESIGNATION: PRINCIPAL VULNERABILITY: OWNERSHIP: SITE NAME: DESIGNATION: PRINCIPAL VULNERABILITY: OWNERSHIP: SITE NAME: SITE NAME:	Three bowl barrows 310m west of Home Scheduled Monument (No. 33776) Arable ploughing Private Two bowl barrows 440m south east of Duforming part of a round barrow cemetery, Scheduled Monument (No. 33779) Arable ploughing Private Cholwich Town Cross: a wayside cross between Scheduled Monument (No. 24816) Other Private	CONTACT: Farm, forming part CONDITION: TREND: CONTACT: Uncombe Court, Charleton CONDITION: TREND: CONTACT: Eween Quick Bridge CONDITION: TREND: CONDITION: TREND: CONTACT:	Phil McMahon 0117 975 0699 Tof a round barrow cemetery, Charleton Extensive significant problems i.e. under plough, collapse Declining Phil McMahon 0117 975 0699 Extensive significant problems i.e. under plough, collapse Declining Phil McMahon 0117 975 0699 Eand Tolchmoor Gate, Cornwood Generally unsatisfactory with major localised problems Declining Phil McMahon 0117 975 0699 Generally unsatisfactory
OWNERSHIP: SITE NAME: DESIGNATION: PRINCIPAL VULNERABILITY: OWNERSHIP: DESIGNATION: PRINCIPAL VULNERABILITY: OWNERSHIP: SITE NAME: DESIGNATION: PRINCIPAL VULNERABILITY: OWNERSHIP: OWNERSHIP:	Private Three bowl barrows 310m west of Home Scheduled Monument (No. 33776) Arable ploughing Private Two bowl barrows 440m south east of Duforming part of a round barrow cemetery, Scheduled Monument (No. 33779) Arable ploughing Private Cholwich Town Cross: a wayside cross bed Scheduled Monument (No. 24816) Other Private Two round barrows on Ridding Down, Company of Company Company (No. 24816)	CONTACT: Farm, forming part CONDITION: TREND: CONTACT: Uncombe Court, Charleton CONDITION: TREND: CONTACT: Eween Quick Bridge CONDITION: TREND: CONTACT:	Phil McMahon 0117 975 0699 Tof a round barrow cemetery, Charleton Extensive significant problems i.e. under plough, collapse Declining Phil McMahon 0117 975 0699 Extensive significant problems i.e. under plough, collapse Declining Phil McMahon 0117 975 0699 The and Tolchmoor Gate, Cornwood Generally unsatisfactory with major localised problems Declining Phil McMahon 0117 975 0699

- A Immediate risk of further rapid deterioration or loss of fabric; no solution agreed.

 B Immediate risk of further rapid deterioration or loss of fabric; solution agreed but not yet implemented.
- C Slow decay; no solution agreed.
- D Slow decay; solution agreed but not yet implemented.
- E Under repair or in fair to good repair, but no user identified; or under threat of vacancy with no obvious new user (applicable only to buildings capable of beneficial use).
- F Repair scheme in progress and (where applicable) end use or user identified; functionally redundant buildings with new use agreed but not yet implemented.

SITE NAME:	Deer park north and north west of Darti	ngton Hall, Dartingt	ton
DESIGNATION:	Scheduled Monument (No. 33785)	CONDITION:	Generally satisfactory but with significant localised problems
PRINCIPAL VULNERABILITY:	Other	TREND:	Stable
OWNERSHIP:	Private	CONTACT:	Phil McMahon 0117 975 0699
SITE NAME:	Hilltop enclosure and woodbanks in Chac	egrove Wood, 540n	n north west of Dartington Hall, Dartingto
DESIGNATION:	Scheduled Monument (No. 33786)	CONDITION:	Generally satisfactory but with significant localised problems
PRINCIPAL VULNERABILITY:	Collapse	TREND:	Declining
OWNERSHIP:	Private	CONTACT:	Phil McMahon 0117 975 0699
SITE NAME:	Hilltop enclosures in North Wood, 780m	NNW of Old Parso	onage Farm, Dartington
DESIGNATION:	Scheduled Monument (No. 33787)	CONDITION:	Extensive significant problems i.e. under plough, collapse
PRINCIPAL VULNERABILITY:	Forestry	TREND:	Declining
OWNERSHIP:	Private	CONTACT:	Phil McMahon 0117 975 0699
SITE NAME:	Hillfort and two bowl barrows at Halwell	Camp, Halwell and	Moreleigh
DESIGNATION:	Scheduled Monument (No. 33745)	CONDITION:	Generally unsatisfactory with major localised problems
PRINCIPAL VULNERABILITY:	Dumping	TREND:	Improving
OWNERSHIP:	Private	CONTACT:	Phil McMahon 0117 975 0699
SITE NAME:	Stanborough Camp Iron Age hillfort and b	owl barrow, Halwe	II and Moreleigh
DESIGNATION:	Scheduled Monument (No. 33746)	CONDITION:	Generally satisfactory but with significant localised problems
PRINCIPAL VULNERABILITY:	Scrub / tree growth	TREND:	Declining
OWNERSHIP:	Private	CONTACT:	Phil McMahon 0117 975 0699
SITE NAME:	Medieval churchyard cross, 6m south east	of the porch of St.	Andrew's Church, Harberton
DESIGNATION:	Scheduled Monument (No. 33742)	CONDITION:	Generally satisfactory but with significant localised problems
PRINCIPAL VULNERABILITY:	Collapse	TREND:	Declining
OWNERSHIP:	Private	CONTACT:	Phil McMahon 0117 975 0699
SITE NAME:	Bowl barrow 470m south of Borough Farm, Holbeton		
DESIGNATION:	Scheduled Monument (No. 33753)	CONDITION:	Extensive significant problems i.e. under plough, collapse
PRINCIPAL VULNERABILITY:	Arable ploughing	TREND:	Declining
OWNERSHIP:	Private	CONTACT:	Phil McMahon 0117 975 0699
SITE NAME:	Three bowl barrows 140m west of Borou	gh Farm, Holbeton	
DESIGNATION:	Scheduled Monument (No. 33754)	CONDITION:	Extensive significant problems i.e. under plough, collapse
	Arable ploughing	TREND:	Declining
PRINCIPAL VULNERABILITY:	Alable ploughing	IIILIND.	-
PRINCIPAL VULNERABILITY: OWNERSHIP:	Private Private	CONTACT:	Phil McMahon 0117 975 0699

- A Immediate risk of further rapid deterioration or loss of fabric; no solution agreed.

 B Immediate risk of further rapid deterioration or loss of fabric; solution agreed but not yet implemented.
- C Slow decay; no solution agreed.
- D Slow decay; solution agreed but not yet implemented.
- E Under repair or in fair to good repair, but no user identified; or under threat of vacancy with no obvious new user (applicable only to buildings capable of beneficial use).
- F Repair scheme in progress and (where applicable) end use or user identified; functionally redundant buildings with new use agreed but not yet implemented.

SITE NAME:	D-Day landing craft maintenance site on the R Dart immediately to the south of Lower Nose		ear
designation:	Scheduled Monument (No. 33059)	CONDITION:	Generally unsatisfactory with major localised problems
PRINCIPAL VULNERABILITY:	Development requiring planning permission	TREND:	Declining
DWNERSHIP:	Private	CONTACT:	Phil McMahon 0117 975 0699
ITE NAME:	Gomerock Tower, Kingswear		
DESIGNATION:	Scheduled Monument (No. DV185)	CONDITION:	Generally satisfactory but with significant localised problems
PRINCIPAL VULNERABILITY:	Other	TREND:	Declining
OWNERSHIP:	Private	CONTACT:	Phil McMahon 0117 975 0699
ITE NAME:	Coaxial field system, hut circles and medieval	farm buildings a	at Starehole Bottom, Malborough
DESIGNATION:	Scheduled Monument (No. 34887)	CONDITION:	Generally satisfactory but with significant localised problems
PRINCIPAL VULNERABILITY:	Arable ploughing	TREND:	Declining
OWNERSHIP:	Private	CONTACT:	Phil McMahon 0117 975 0699
ITE NAME:	Field systems, hut circles and four beacons, 51	0m south of M	iddle Soar, Malborough
DESIGNATION:	Scheduled Monument (No. 34884)	CONDITION:	Generally satisfactory but with significant localised problems
PRINCIPAL VULNERABILITY:	Plant growth	TREND:	Stable
WNERSHIP:	Private	CONTACT:	Phil McMahon 0117 975 0699
SITE NAME:	Hilltop enclosure 380m east of Middle Soar, M	1alborough	
DESIGNATION:	Scheduled Monument (No. 33781)	CONDITION:	Extensive significant problems i.e. under plough, collapse
PRINCIPAL VULNERABILITY:	Arable ploughing	TREND:	Declining
DWNERSHIP:	Private	CONTACT:	Phil McMahon 0117 975 0699
SITE NAME:	Medieval farmstead, boundary work and earth	work enclosure	es 350m south east of Middle Soar, Malboro
DESIGNATION:	Scheduled Monument (No. 34885)	CONDITION:	Generally satisfactory but with significant localised problems
PRINCIPAL VULNERABILITY:	Arable ploughing	TREND:	Stable
DWNERSHIP:	Private	CONTACT:	Phil McMahon 0117 975 0699
ITE NAME:	Medieval settlement, site of quadrangular castl between Ilton Farm and Ilton Castle Farm, Ma		rden
DESIGNATION:	Scheduled Monument (No. 33788)	CONDITION:	Generally satisfactory but with minor localised problems
RINCIPAL VULNERABILITY:	Development requiring planning permission	TREND:	Unknown
WNERSHIP:	Private	CONTACT:	Phil McMahon 0117 975 0699
	Two hut circles and associated field systems a	nd enclosure at	t Mousehill Brake, Malborough
ITE NAME:			Canadally actisfactory
	Scheduled Monument (No. 34883)	CONDITION:	Generally satisfactory but with significant localised problems
ITE NAME: DESIGNATION: RINCIPAL VULNERABILITY:	Scheduled Monument (No. 34883) Plant growth	CONDITION: TREND:	

- A Immediate risk of further rapid deterioration or loss of fabric; no solution agreed.

 B Immediate risk of further rapid deterioration or loss of fabric; solution agreed but not yet implemented.
- C Slow decay; no solution agreed.
- D Slow decay; solution agreed but not yet implemented.
- E Under repair or in fair to good repair, but no user identified; or under threat of vacancy with no obvious new user (applicable only to buildings capable of beneficial use).
- F Repair scheme in progress and (where applicable) end use or user identified; functionally redundant buildings with new use agreed but not yet implemented.

растичного Scheduled Monument (No. 33/98) containors Generally unstatifactory with major localised problems (изменения) provided (польтительного предоставлять представлять предоставлять предоставля	SITE NAME:	Two bowl barrows at Beacon Hill, I20m se	outh of The Beacor	n, Marldon
PRINCER AN ASSESSMENT PROVIDED Private	DESIGNATION:	Scheduled Monument (No. 33798)	CONDITION:	·
Private Controls Two prehistoric hilltop enclosures, a ditch system and four bowl barrows, 300m north of Barton Pines Inn, Marldon Scheduled Monument (No. 33796)	PRINCIPAL VULNERABILITY:	Digging	TREND:	,
Scheduled Monument. (No. 33796) coxomon. Extensive significant problems iounder plough, collapse Declining Private Declining Private Declining Private Declining Declining Declining Private Declining Declini	OWNERSHIP:		CONTACT:	Phil McMahon 0117 975 0699
ie. under plough, collapse Private Declining TERDS Declining Decli	SITE NAME:		system and four b	owl barrows,
Arable ploughing TRAND Declining Private CONTACT Phil McMahon 0117 975 0699 Iron Age promontory fort known as Oldaport Camp, Modbury Scheduled Monument (No. 33759) CONDITION Generally satisfactory but, with significant localised problems provided in the contract phil McMahon 0117 975 0699 Alls NAME: Fort Charles, Salcombe Scheduled Monument (No. 33799) CONDITION Extensive significant problems i.e. under plough, collapse provided in the contract phil McMahon 0117 975 0699 Alls NAME: Fort Charles, Salcombe Scheduled Monument (No. 33799) CONDITION Extensive significant problems i.e. under plough, collapse provided in the contract phil McMahon 0117 975 0699 Alls NAME: Contract Phil McMahon 0117 975 0699 Alls NAME: Barrow cemetery on western slope of Crownhill Down, Shaugh Prior CONTRACT Phil McMahon 0117 975 0699 Alls NAME: Barrow cemetery on western slope of Crownhill Down, Shaugh Prior CONTRACT Phil McMahon 0117 975 0699 Alls NAME: Barrow cemetery on western slope of Crownhill Down, Shaugh Prior CONTRACT Phil McMahon 0117 975 0699 Alls NAME: Barrow cemetery on western slope of Crownhill Down, Shaugh Prior CONTRACT Phil McMahon 0117 975 0699 Alls NAME: Barrow cemetery on western slope of Crownhill Down, Shaugh Prior CONTRACT Phil McMahon 0117 975 0699 Alls NAME: Barrow cemetery on western slope of Crownhill Down, Shaugh Prior CONTRACT Phil McMahon 0117 975 0699 Alls NAME: Barrow cemetery on western slope of Crownhill Down, Shaugh Prior CONTRACT Phil McMahon 0117 975 0699 Alls NAME: Barrow cemetery on western slope of Crownhill Down, Shaugh Prior CONTRACT Phil McMahon 0117 975 0699 Alls NAME: Barrow cemetery on western slope of Crownhill Down, Shaugh Prior CONTRACT Phil McMahon 0117 975 0699 Alls NAME: Barrow cemetery on western slope of Crownhill Down, Shaugh Prior CONTRACT Phil McMahon 0117 975 0699 Alls NAME: Barrow cemetery on western slope of Crownhill Down, Shaugh Prior CONTRACT Phil McMahon 0117 975 0699 Alls NAME: Barrow cemetery on western slope of Crownhill Down, Shaugh Prior	designation:	Scheduled Monument (No. 33796)	CONDITION:	Extensive significant problems
DOWNERSHIP Private Iron Age promontory fort known as Oldaport Camp, Modbury DESCANATION Scheduled Monument (No. 33759) CONDITION Scheduled Monument (No. 33759) CONDITION Declining CONTROL Phil McMahon 0117 975 0699 Declining DESCANATION Private CONTROL Phil McMahon 0117 975 0699 DESCANATION Scheduled Monument (No. 33799) CONDITION Scheduled Monument (No. 33799) CONDITION Scheduled Monument (No. 33799) CONDITION Scheduled Monument (No. 33799) DESCANATION Scheduled Monument (No. 00117 975 0699 DESCANATION Scheduled Monument (No. 00110 975 0699 DESCANATION Scheduled Monument (No. 00110 975 0699 DESCANATION Scheduled Monument (No. 00110 975 0699) DESCANATION DESCANATION Scheduled Monument (No. 001760) DESCANATION DECLINING				i.e. under plough, collapse
Iron Age promontory fort known as Oldaport Camp, Modbury Scheduled Monument (No. 33759) CONDITION Scheduled Monument (No. 33759) CONDITION Declining OWNERSHIP Private Fort Charles, Salcombe Scheduled Monument (No. 33799) CONDITION Scheduled Monument (No. 33799) CONDITION Extensive significant problems i.e. under plough, collapse Declining OWNERSHIP Private CONTACT: Phil McMahon 0117 975 0699 Barrow Cemetery on western slope of Crownhill Down, Shaugh Prior CONTACT: Barrow Cemetery on western slope of Crownhill Down, Shaugh Prior CONTACT: CONTACT: Barrow Cemetery on western slope of Crownhill Down, Shaugh Prior CONTACT: CONTACT: Brill McMahon 0117 975 0699 CONTACT: Phil McMahon 0117 975 0699 CONTACT: CONTACT: Phil McMahon 0117 975 0699 CONTACT: CONTACT: Phil McMahon 0117 975 0699 CONTACT: CONTACT: Phil McMahon 0117 975 0699 CONTACT: CO	PRINCIPAL VULNERABILITY:	Arable ploughing	TREND:	Declining
Scheduled Monument (No. 33759) Scheduled Monument (No. 33759) Scheduled Monument (No. 33759) Scheduled Monument (No. 33759) Scheduled Monument (No. 33769) Scheduled Monument (No. 33799) Scheduled Monument (No. DV1027) Scheduled Monument (No. 24226) Scheduled Monument (No. 33761) Scheduled Monument (No. DV760) Scheduled Monum	OWNERSHIP:	Private	CONTACT:	Phil McMahon 0117 975 0699
Dut with significant localised problems Private CONTACT: Phil McMahon 0117 975 0699 For Charles, Salcombe For Charles, Salcombe Scheduled Monument (No. 33799) CONDITION: Extensive significant problems i.e., under plough, collapse Declining Private CONTACT: Phil McMahon 0117 975 0699 FIRENDRA VALINERABLITY: Coastal erosion TRAND: Declining Private CONTACT: Phil McMahon 0117 975 0699 FIRENDRA VALINERABLITY: Constal erosion TRAND: Declining FIRENDRA VALINERABLITY: Descandation Scheduled Monument (No. DV1027) FIRENDRA VALINERABLITY: Descandation Scheduled Monument (No. 24226) FIRENDRA VALINERABLITY: Extensive stock erosion TRAND: Declining FIRENDRA VALINERABLITY: Descandation Scheduled Monument (No. 33761) FIRENDRA VALINERABLITY: Private FIRENDRA VALINERABLITY: Private FIRENDRA VALINERABLITY: Plant growth FIRENDRA VALINERABLITY: Plant g	TITE NAME:	Iron Age promontory fort known as Olda	port Camp, Modbu	ıry
Declining Private Fort Charles, Salcombe Designations Scheduled Monument (No. 33799) Declining Designations Scheduled Monument (No. 33799) Declining Designations Scheduled Monument (No. 33799) Declining Decli	DESIGNATION:	Scheduled Monument (No. 33759)	CONDITION:	
Private CONTACT: Phil McMahon 0117 975 0699 FOR Charles, Salcombe Scheduled Monument (No. 33799) CONSTITUNE SCHEDULED MONIMARY COASTAL PROJUCT PRIVATE COASTAL PROJUCT Private COATACT: Phil McMahon 0117 975 0699 STEINAME Barrow cemetery on western slope of Crownhill Down, Shaugh Prior DESIGNATION: Scheduled Monument (No. DV1027) COASTAINS Scheduled Monument (No. DV1027) COASTAINS SCRUB / tree growth TREND Declining OWNERSHIP Private COATACT: Phil McMahon 0117 975 0699 STEINAME Hentor Warren boundary stone standing 200m south east of Hen Tor, Shaugh Prior DESIGNATION: Scheduled Monument (No. 24226) COASTAINS Declining OWNERSHIP Private COATACT: Phil McMahon 0117 975 0699 STEINAME Hentor Warren boundary stone standing 200m south east of Hen Tor, Shaugh Prior BESIGNATION: Scheduled Monument (No. 24226) COASTAINS Declining OWNERSHIP Private COATACT: Phil McMahon 0117 975 0699 STEINAME Iron Age cliff castle known as Bolt Tail Camp, South Huish DESIGNATION: Scheduled Monument (No. 33761) COASTAINS COASTAINS Generally unsatisfactory with major localised problems PRIVATE Private COATACT: Phil McMahon 0117 975 0699 STEINAME Hut circle 1000yds (915m) east of Coleland Bridge, Sparkwell DESIGNATION Scheduled Monument (No. DV760) COADTION: Generally satisfactory but with significant localised problems Declining Generally satisfactory but with significant localised problems Declining Generally satisfactory but with significant localised problems Declining COATACT: Phil McMahon 0117 975 0699	PRINCIPAL VULNERABII ITY:	Localised/limited stock erosion	TREND:	
Scheduled Monument (No. 33799) CONDITION: Extensive significant problems i.e. under plough, collapse PRINCIPAL YULNERABILITY: Coastal erosion TREND: Declining CONTACT: Phil McMahon 0117 975 0699 Barrow cemetery on western slope of Crownhill Down, Shaugh Prior Scheduled Monument (No. DV1027) CONDITION: Generally satisfactory but with significant localised problems PRINCIPAL YULNERABILITY: Scrub / tree growth TREND: Declining OWNERSHIP: Private CONTACT: Phil McMahon 0117 975 0699 STE NAME: Hentor Warren boundary stone standing 200m south east of Hen Tor, Shaugh Prior DESIGNATION: Scheduled Monument (No. 24226) CONDITION: Generally satisfactory but with minor localised problems PRINCIPAL YULNERABILITY: Extensive stock erosion TREND: Declining OWNERSHIP: Private Iron Age cliff castle known as Bolt Tail Camp, South Huish DESIGNATION: Scheduled Monument (No. 33761) CONDITION: Generally unsatisfactory with major localised problems PRINCIPAL YULNERABILITY: Plant growth TREND: Declining OWNERSHIP: Private Hut circle 1000yds (915m) east of Coleland Bridge, Sparkwell DESIGNATION: Scheduled Monument (No. DV760) EVEN DESIGNATION: Generally satisfactory but with significant localised problems DESIGNATION: DEClining PRINCIPAL YULNERABILITY: Plant growth TREND: Declining				9
i.e. under plough, collapse Declining Downership Private Coastal erosion Private Contact: Phil McMahon 0117 975 0699 STEINAME: Barrow cemetery on western slope of Crownhill Down, Shaugh Prior Designation: Scheduled Monument (No. DV1027) Condition: Scheduled Monument (No. 24226) Condition: Scheduled Monument (No. 24226) Condition: Scheduled Monument (No. 24226) Condition: Scheduled Monument (No. DV1027) Contact: Phil McMahon 0117 975 0699 TREND: Declining Downership: Private Iron Age cliff castle known as Bolt Tail Camp, South Huish Contact: Phil McMahon 0117 975 0699 TREND: Declining Private Iron Age cliff castle known as Bolt Tail Camp, South Huish Contact: Phil McMahon 0117 975 0699 TREND: Declining Private Univership: Plant growth Trend: Declining Private Contact: Phil McMahon 0117 975 0699 TREND: Declining Downership: Private Finance Univership: Private Finance F	SITE NAME:	Fort Charles, Salcombe		
i.e. under plough, collapse PRINCIPAL VULNERABILITY: Coastal erosion TREND: Declining OWNERSHIP Private CONTACT: Phil McMahon 0117 975 0699 STIE NAME: Barrow cemetery on western slope of Crownhill Down, Shaugh Prior DESIGNATION: Scheduled Monument (No. DV1027) CONDITION: Generally satisfactory but with significant localised problems PRINCIPAL VULNERABILITY: Scrub / tree growth TREND: Declining OWNERSHIP Private CONTACT: Phil McMahon 0117 975 0699 STIE NAME: Hentor Warren boundary stone standing 200m south east of Hen Tor, Shaugh Prior DESIGNATION: Scheduled Monument (No. 24226) CONDITION: Generally satisfactory but with minor localised problems PRINCIPAL VULNERABILITY: Extensive stock erosion TREND: Declining OWNERSHIP Private CONTACT: Phil McMahon 0117 975 0699 STIE NAME: Iron Age cliff castle known as Bolt Tail Camp, South Huish DESIGNATION: Scheduled Monument (No. 33761) CONDITION: Generally unsatisfactory with major localised problems PRINCIPAL VULNERABILITY: Plant growth TREND: Declining OWNERSHIP Private CONTACT: Phil McMahon 0117 975 0699 STIE NAME: Hut circle 1000yds (915m) east of Coleland Bridge, Sparkwell DESIGNATION: Scheduled Monument (No. DV760) CONDITION: Generally satisfactory but with significant localised problems PRINCIPAL VULNERABILITY: OR Phil McMahon 0117 975 0699 STIE NAME: Hut circle 1000yds (915m) east of Coleland Bridge, Sparkwell DESIGNATION: Scheduled Monument (No. DV760) CONDITION: Generally satisfactory but with significant localised problems PRINCIPAL VULNERABILITY: Plant growth TREND: Declining DESIGNATION: Scheduled Monument (No. DV760) CONDITION: Generally satisfactory but with significant localised problems PRINCIPAL VULNERABILITY: Plant growth TREND: Declining	DESIGNATION:	Scheduled Monument (No. 33799)	CONDITION:	Extensive significant problems
PRINCIPAL VULNERABILITY: Coastal erosion TREND Declining OWNJERSHIP Private CONTACT: Phil McMahon 0117 975 0699 STEENAME: Barrow cemetery on western slope of Crownhill Down, Shaugh Prior DESIGNATION: Scheduled Monument (No. DV1027) CONDITION: Generally satisfactory but with significant localised problems OWNJERSHIP Private CONTACT: Phil McMahon 0117 975 0699 STEENAME: Hentor Warren boundary stone standing 200m south east of Hen Tor, Shaugh Prior DESIGNATION: Scheduled Monument (No. 24226) CONDITION: Generally satisfactory but with minor localised problems PRINCIPAL VULNERABILITY: Extensive stock erosion TREND: Declining OWNJERSHIP Private CONTACT: Phil McMahon 0117 975 0699 STEENAME: Iron Age cliff castle known as Bolt Tail Camp, South Huish DESIGNATION: Scheduled Monument (No. 33761) CONDITION: Generally unsatisfactory with major localised problems PRINCIPAL VULNERABILITY: Plant growth TREND: Declining OWNJERSHIP Private CONTACT: Phil McMahon 0117 975 0699 STEENAME: Hut circle 1000yds (915m) east of Coleland Bridge, Sparkwell DESIGNATION: Scheduled Monument (No. DV760) CONDITION: Generally satisfactory but with significant localised problems Scheduled Monument (No. DV760) CONDITION: Generally satisfactory but with significant localised problems PRINCIPAL VULNERABILITY: Phil McMahon 0117 975 0699		33.133.33	CONDITION.	
Private CONTACT: Phil McMahon 0117 975 0699 Barrow cemetery on western slope of Crownhill Down, Shaugh Prior Scheduled Monument (No. DV1027) CONDITION Generally satisfactory but with significant localised problems Declining Private CONTACT: Phil McMahon 0117 975 0699 BITE NAME: Hentor Warren boundary stone standing 200m south east of Hen Tor, Shaugh Prior Scheduled Monument (No. 24226) CONDITION Generally satisfactory but with minor localised problems PRINCIPAL VULNERABILITY: Extensive stock erosion TREND: Declining Deventership: Private CONTACT: Phil McMahon 0117 975 0699 BITE NAME: Iron Age cliff castle known as Bolt Tail Camp, South Huish DESCONATION: Scheduled Monument (No. 33761) CONDITION Generally unsatisfactory with major localised problems PRINCIPAL VULNERABILITY: Plant growth TREND: Declining Deventership: Private CONTACT: Phil McMahon 0117 975 0699 BITE NAME: Hut circle 1000yds (915m) east of Coleland Bridge, Sparkwell Scheduled Monument (No. DV760) CONDITION Generally satisfactory but with significant localised problems Scheduled Monument (No. DV760) CONDITION Generally satisfactory but with significant localised problems PRINCIPAL VULNERABILITY: Phil McMahon 0117 975 0699	PRINCIPAL VULNERABILITY:	Coastal erosion	TREND:	
Scheduled Monument (No. DV1027) CONDITION: Generally satisfactory but with significant localised problems Principal volunterability: Scrub / tree growth TREND: Declining Declining Private CONTACT: Phil McMahon 0117 975 0699 BITE NAME: Hentor Warren boundary stone standing 200m south east of Hen Tor, Shaugh Prior DESIGNATION: Scheduled Monument (No. 24226) CONDITION: Generally satisfactory but with minor localised problems PRINCIPAL VOLNERABILITY: Extensive stock erosion TREND: Declining DOWNERSHIP: Private CONTACT: Phil McMahon 0117 975 0699 BITE NAME: Iron Age cliff castle known as Bolt Tail Camp, South Huish DESIGNATION: Scheduled Monument (No. 33761) CONDITION: Generally unsatisfactory with major localised problems PRINCIPAL VOLNERABILITY: Plant growth TREND: Declining DOWNERSHIP: Private CONTACT: Phil McMahon 0117 975 0699 BITE NAME: Hut circle 1000yds (915m) east of Coleland Bridge, Sparkwell DESIGNATION: Scheduled Monument (No. DV760) CONDITION: Generally satisfactory but with significant localised problems PRINCIPAL VOLNERABILITY: Plant growth TREND: Declining DESIGNATION: Scheduled Monument (No. DV760) CONDITION: Generally satisfactory but with significant localised problems PRINCIPAL VOLNERABILITY: Plant growth TREND: Declining PRINCIPAL VOLNERABILITY: Plant growth TREND: Declining	DWNERSHIP:	Private	CONTACT:	9
But with significant localised problems PRINCIPAL VULNERABILITY: Scrub / tree growth TREND: Declining OWNERSHIP: Private CONTACT: Phil McMahon 0117 975 0699 SITE NAME: Hentor Warren boundary stone standing 200m south east of Hen Tor, Shaugh Prior DESIGNATION: Scheduled Monument (No. 24226) CONDITION: Generally satisfactory but with minor localised problems PRINCIPAL VULNERABILITY: Extensive stock erosion TREND: Declining OWNERSHIP: Private CONTACT: Phil McMahon 0117 975 0699 SITE NAME: Iron Age cliff castle known as Bolt Tail Camp, South Huish DESIGNATION: Scheduled Monument (No. 33761) CONDITION: Generally unsatisfactory with major localised problems PRINCIPAL VULNERABILITY: Plant growth TREND: Declining OWNERSHIP: Private CONTACT: Phil McMahon 0117 975 0699 SITE NAME: Hut circle 1000yds (915m) east of Coleland Bridge, Sparkwell DESIGNATION: Scheduled Monument (No. DV760) CONDITION: Generally satisfactory but with significant localised problems PRINCIPAL VULNERABILITY: Plant growth TREND: Declining DESIGNATION: Scheduled Monument (No. DV760) CONDITION: Generally satisfactory but with significant localised problems PRINCIPAL VULNERABILITY: Plant growth TREND: Declining	SITE NAME:	Barrow cemetery on western slope of Cro	ownhill Down, Sha	ugh Prior
PRINCIPAL VULNERABILITY: Scrub / tree growth TREND: Declining OWNERSHIP. Private CONTACT: Phil McMahon 0117 975 0699 STE NAME: Hentor Warren boundary stone standing 200m south east of Hen Tor, Shaugh Prior DESIGNATION: Scheduled Monument (No. 24226) CONDITION: Generally satisfactory but with minor localised problems PRINCIPAL VULNERABILITY: Extensive stock erosion TREND: Declining OWNERSHIP: Private CONTACT: Phil McMahon 0117 975 0699 STE NAME: Iron Age cliff castle known as Bolt Tail Camp, South Huish DESIGNATION: Scheduled Monument (No. 33761) CONDITION: Generally unsatisfactory with major localised problems PRINCIPAL VULNERABILITY: Plant growth TREND: Declining OWNERSHIP: Private CONTACT: Phil McMahon 0117 975 0699 STE NAME: Hut circle 1000yds (915m) east of Coleland Bridge, Sparkwell DESIGNATION: Scheduled Monument (No. DV760) CONDITION: Generally satisfactory but with significant localised problems PRINCIPAL VULNERABILITY: Plant growth TREND: Declining Declining	DESIGNATION:	Scheduled Monument (No. DV1027)	CONDITION:	· · · · · · · · · · · · · · · · · · ·
Hentor Warren boundary stone standing 200m south east of Hen Tor, Shaugh Prior DESIGNATION: Scheduled Monument (No. 24226) CONDITION: Generally satisfactory but with minor localised problems PRINCIPAL VULNERABILITY: Extensive stock erosion TREND: Declining OWNIERSHIP: Private CONTACT: Phil McMahon 0117 975 0699 SITE NAME: Iron Age cliff castle known as Bolt Tail Camp, South Huish DESIGNATION: Scheduled Monument (No. 33761) CONDITION: Generally unsatisfactory with major localised problems PRINCIPAL VULNERABILITY: Plant growth TREND: Declining OWNIERSHIP: Private CONTACT: Phil McMahon 0117 975 0699 SITE NAME: Hut circle 1000yds (915m) east of Coleland Bridge, Sparkwell DESIGNATION: Scheduled Monument (No. DV760) CONDITION: Generally satisfactory but with significant localised problems PRINCIPAL VULNERABILITY: Plant growth TREND: Declining	PRINCIPAL VULNERABILITY:	Scrub / tree growth	TREND:	
DESIGNATION: Scheduled Monument (No. 24226) CONDITION: Generally satisfactory but with minor localised problems Declining OWNERSHIP: Private Iron Age cliff castle known as Bolt Tail Camp, South Huish DESIGNATION: Scheduled Monument (No. 33761) CONDITION: Generally unsatisfactory with major localised problems PRINCIPAL VULNERABILITY: Plant growth TREND: Declining OWNERSHIP: Private CONTACT: Phil McMahon 0117 975 0699 SITE NAME: Hut circle 1000yds (915m) east of Coleland Bridge, Sparkwell DESIGNATION: Scheduled Monument (No. DV760) CONDITION: Generally satisfactory but with significant localised problems PRINCIPAL VULNERABILITY: Plant growth TREND: Declining Declining Private DESIGNATION: Scheduled Monument (No. DV760) CONDITION: Generally satisfactory but with significant localised problems PRINCIPAL VULNERABILITY: Plant growth TREND: Declining	OWNERSHIP:	Private	CONTACT:	Phil McMahon 0117 975 0699
but with minor localised problems PRINCIPAL VULNERABILITY: Extensive stock erosion TREND: Declining OWNERSHIP: Private CONTACT: Phil McMahon 0117 975 0699 Iron Age cliff castle known as Bolt Tail Camp, South Huish DESIGNATION: Scheduled Monument (No. 33761) CONDITION: Generally unsatisfactory with major localised problems PRINCIPAL VULNERABILITY: Plant growth TREND: Declining OWNERSHIP: Private CONTACT: Phil McMahon 0117 975 0699 SITE NAME: Hut circle 1000yds (915m) east of Coleland Bridge, Sparkwell DESIGNATION: Scheduled Monument (No. DV760) CONDITION: Generally satisfactory but with significant localised problems PRINCIPAL VULNERABILITY: Plant growth TREND: Declining	SITE NAME:	Hentor Warren boundary stone standing 2	200m south east of	f Hen Tor, Shaugh Prior
OWNERSHIP: Private CONTACT: Phil McMahon 0117 975 0699 SITE NAME: Iron Age cliff castle known as Bolt Tail Camp, South Huish DESIGNATION: Scheduled Monument (No. 33761) CONDITION: Generally unsatisfactory with major localised problems PRINCIPAL VULNERABILITY: Plant growth TREND: Declining OWNERSHIP: Private CONTACT: Phil McMahon 0117 975 0699 SITE NAME: Hut circle 1000yds (915m) east of Coleland Bridge, Sparkwell DESIGNATION: Scheduled Monument (No. DV760) CONDITION: Generally satisfactory but with significant localised problems PRINCIPAL VULNERABILITY: Plant growth TREND: Declining	DESIGNATION:	Scheduled Monument (No. 24226)	CONDITION:	
Iron Age cliff castle known as Bolt Tail Camp, South Huish DESIGNATION: Scheduled Monument (No. 33761) CONDITION: Generally unsatisfactory with major localised problems PRINCIPAL VULNERABILITY: Plant growth TREND: Declining OWNERSHIP: Private CONTACT: Phil McMahon 0117 975 0699 SITE NAME: Hut circle 1000yds (915m) east of Coleland Bridge, Sparkwell DESIGNATION: Scheduled Monument (No. DV760) CONDITION: Generally satisfactory but with significant localised problems PRINCIPAL VULNERABILITY: Plant growth TREND: Declining	PRINCIPAL VULNERABILITY:	Extensive stock erosion	TREND:	Declining
DESIGNATION: Scheduled Monument (No. 33761) CONDITION: Generally unsatisfactory with major localised problems PRINCIPAL VULNERABILITY: Plant growth TREND: Declining CONTACT: Phil McMahon 0117 975 0699 DESIGNATION: Scheduled Monument (No. DV760) CONDITION: Generally unsatisfactory with major localised problems PRINCIPAL VULNERABILITY: Plant growth TREND: Declining TREND: Declining	OWNERSHIP:	Private	CONTACT:	Phil McMahon 0117 975 0699
with major localised problems Plant growth TREND: Declining Private CONTACT: Phil McMahon 0117 975 0699 Hut circle 1000yds (915m) east of Coleland Bridge, Sparkwell DESIGNATION: Scheduled Monument (No. DV760) CONDITION: Generally satisfactory but with significant localised problems PRINCIPAL VULNERABILITY: Plant growth TREND: Declining	SITE NAME:	Iron Age cliff castle known as Bolt Tail Can	np, South Huish	
PRINCIPAL VULNERABILITY: Plant growth TREND: Declining OWNERSHIP: Private CONTACT: Phil McMahon 0117 975 0699 SITE NAME: Hut circle 1000yds (915m) east of Coleland Bridge, Sparkwell DESIGNATION: Scheduled Monument (No. DV760) CONDITION: Generally satisfactory but with significant localised problems PRINCIPAL VULNERABILITY: Plant growth TREND: Declining	DESIGNATION:	Scheduled Monument (No. 33761)	CONDITION:	,
OWNERSHIP: Private CONTACT: Phil McMahon 0117 975 0699 SITE NAME: Hut circle 1000yds (915m) east of Coleland Bridge, Sparkwell DESIGNATION: Scheduled Monument (No. DV760) CONDITION: Generally satisfactory but with significant localised problems PRINCIPAL VULNERABILITY: Plant growth TREND: Declining	PRINCIPAL VULNERABILITY:	Plant growth	TREND:	,
DESIGNATION: Scheduled Monument (No. DV760) CONDITION: Generally satisfactory but with significant localised problems PRINCIPAL VULNERABILITY: Plant growth TREND: Declining	OWNERSHIP:		CONTACT:	Phil McMahon 0117 975 0699
but with significant localised problems PRINCIPAL VULNERABILITY: Plant growth TREND: Declining	SITE NAME:	Hut circle 1000yds (915m) east of Colelan	nd Bridge, Sparkwe	II
PRINCIPAL VULNERABILITY: Plant growth TREND: Declining	DESIGNATION:	Scheduled Monument (No. DV760)	CONDITION:	· · · · · · · · · · · · · · · · · · ·
	PRINCIPAL VULNERABILITY:	Plant growth	TREND:	-
				_

- A Immediate risk of further rapid deterioration or loss of fabric; no solution agreed.


 B Immediate risk of further rapid deterioration or loss of fabric; solution agreed but not yet implemented.
- C Slow decay; no solution agreed.
- D Slow decay; solution agreed but not yet implemented.
- E Under repair or in fair to good repair, but no user identified; or under threat of vacancy with no obvious new user (applicable only to buildings capable of beneficial use).
- F Repair scheme in progress and (where applicable) end use or user identified; functionally redundant buildings with new use agreed but not yet implemented.

	and a 19th century lead mine, ore works and	smelt mill at Bo	oringdon Park, Sparkwell
DESIGNATION:	Scheduled Monument (No. 33780)	CONDITION:	Extensive significant problems i.e. under plough, collapse
PRINCIPAL VULNERABILITY:	Collapse	TREND:	Declining
OWNERSHIP:	Government or Agency	CONTACT:	Phil McMahon 0117 975 0699
	, , , , , , , , , , , , , , , , , , ,		
SITE NAME:	Woodbury Camp, Stoke Fleming		
DESIGNATION:	Scheduled Monument (No. 33769)	CONDITION:	Extensive significant problems i.e. under plough, collapse
PRINCIPAL VULNERABILITY:	Arable ploughing	TREND:	Stable
OWNERSHIP:	Private	CONTACT:	Phil McMahon 0117 975 0699
SITE NAME:	Hillfort known as Slapton Castle, Stokenham		
DESIGNATION:	Scheduled Monument (No. 33744)	CONDITION:	Extensive significant problems
JESIGNATION:		CONDITION:	i.e. under plough, collapse
PRINCIPAL VULNERABILITY:	Arable ploughing	TREND:	Declining
OWNERSHIP:	Private	CONTACT:	Phil McMahon 0117 975 0699
SITE NAME:	Roman settlement site at Bantham Ham, Thur	estone	
DESIGNATION:	Scheduled Monument (No. 33760)	CONDITION:	Generally satisfactory
			but with significant localised problems
PRINCIPAL VULNERABILITY:	Moderate visitor erosion	TREND:	Declining
OWNERSHIP:	Private	CONTACT:	Phil McMahon 0117 975 0699
SITE NAME:	Hilltop enclosure at Yellowberries Copse, 430	m west of High	er Turtley, Ugborough
DESIGNATION:	Scheduled Monument (No. 33763)		
	ocheduled i londinent (140. 55765)	CONDITION:	Generally satisfactory
	Scrieduled Fioridifiert (No. 33763)	CONDITION:	Generally satisfactory but with significant localised problems
PRINCIPAL VULNERABILITY:	Other	CONDITION: TREND:	but with significant localised problems Declining
			but with significant localised problems
OWNERSHIP:	Other	TREND:	but with significant localised problems Declining
OWNERSHIP: SITE NAME:	Other Private	TREND:	but with significant localised problems Declining Phil McMahon 0117 975 0699 Generally satisfactory
OWNERSHIP: SITE NAME: DESIGNATION:	Other Private Fort Bovisand, Wembury Scheduled Monument (No. DV719)	TREND: CONTACT: CONDITION:	but with significant localised problems Declining Phil McMahon 0117 975 0699 Generally satisfactory but with significant localised problems
OWNERSHIP: SITE NAME: DESIGNATION: PRINCIPAL VULNERABILITY:	Other Private Fort Bovisand, Wembury	TREND: CONTACT:	but with significant localised problems Declining Phil McMahon 0117 975 0699 Generally satisfactory
OWNERSHIP: SITE NAME: DESIGNATION: PRINCIPAL VULNERABILITY: OWNERSHIP:	Other Private Fort Bovisand, Wembury Scheduled Monument (No. DV719) Development requiring planning permission	TREND: CONTACT: CONDITION: TREND:	but with significant localised problems Declining Phil McMahon 0117 975 0699 Generally satisfactory but with significant localised problems Unknown
OWNERSHIP: SITE NAME: DESIGNATION: PRINCIPAL VULNERABILITY: OWNERSHIP: SITE NAME:	Other Private Fort Bovisand, Wembury Scheduled Monument (No. DV719) Development requiring planning permission Government or Agency	TREND: CONTACT: CONDITION: TREND:	but with significant localised problems Declining Phil McMahon 0117 975 0699 Generally satisfactory but with significant localised problems Unknown Phil McMahon 0117 975 0699 Generally satisfactory
OWNERSHIP: DESIGNATION: PRINCIPAL VULNERABILITY: OWNERSHIP: DITE NAME: DESIGNATION:	Other Private Fort Bovisand, Wembury Scheduled Monument (No. DV719) Development requiring planning permission Government or Agency Watch House battery and ditch, Wembury Scheduled Monument (No. DV720)	TREND: CONTACT: CONDITION: TREND: CONTACT:	but with significant localised problems Declining Phil McMahon 0117 975 0699 Generally satisfactory but with significant localised problems Unknown Phil McMahon 0117 975 0699 Generally satisfactory but with significant localised problems
DWNERSHIP: DESIGNATION: PRINCIPAL VULNERABILITY: DWNERSHIP: DESIGNATION: PRINCIPAL VULNERABILITY:	Other Private Fort Bovisand, Wembury Scheduled Monument (No. DV719) Development requiring planning permission Government or Agency Watch House battery and ditch, Wembury Scheduled Monument (No. DV720) Subsidence	TREND: CONTACT: CONDITION: TREND: CONDITION: TREND:	but with significant localised problems Declining Phil McMahon 0117 975 0699 Generally satisfactory but with significant localised problems Unknown Phil McMahon 0117 975 0699 Generally satisfactory but with significant localised problems Improving
DWNERSHIP: DESIGNATION: PRINCIPAL VULNERABILITY: DWNERSHIP: DESIGNATION: PRINCIPAL VULNERABILITY:	Other Private Fort Bovisand, Wembury Scheduled Monument (No. DV719) Development requiring planning permission Government or Agency Watch House battery and ditch, Wembury Scheduled Monument (No. DV720)	TREND: CONTACT: CONDITION: TREND: CONTACT:	but with significant localised problems Declining Phil McMahon 0117 975 0699 Generally satisfactory but with significant localised problems Unknown Phil McMahon 0117 975 0699 Generally satisfactory but with significant localised problems
PRINCIPAL VULNERABILITY: OWNERSHIP: SITE NAME: DESIGNATION: PRINCIPAL VULNERABILITY: OWNERSHIP: DESIGNATION: PRINCIPAL VULNERABILITY: OWNERSHIP: SITE NAME: DESIGNATION: SITE NAME: SITE NAME:	Other Private Fort Bovisand, Wembury Scheduled Monument (No. DV719) Development requiring planning permission Government or Agency Watch House battery and ditch, Wembury Scheduled Monument (No. DV720) Subsidence	TREND: CONTACT: CONDITION: TREND: CONTACT: TREND: CONTACT:	but with significant localised problems Declining Phil McMahon 0117 975 0699 Generally satisfactory but with significant localised problems Unknown Phil McMahon 0117 975 0699 Generally satisfactory but with significant localised problems Improving Phil McMahon 0117 975 0699
DWNERSHIP: DESIGNATION: PRINCIPAL VULNERABILITY: DWNERSHIP: DESIGNATION: PRINCIPAL VULNERABILITY: DWNERSHIP: DWNERSHIP: SITE NAME: DWNERSHIP:	Other Private Fort Bovisand, Wembury Scheduled Monument (No. DV719) Development requiring planning permission Government or Agency Watch House battery and ditch, Wembury Scheduled Monument (No. DV720) Subsidence Government or Agency	TREND: CONTACT: CONDITION: TREND: CONTACT: TREND: CONTACT:	but with significant localised problems Declining Phil McMahon 0117 975 0699 Generally satisfactory but with significant localised problems Unknown Phil McMahon 0117 975 0699 Generally satisfactory but with significant localised problems Improving Phil McMahon 0117 975 0699
DWNERSHIP: DESIGNATION: PRINCIPAL VULNERABILITY: DWNERSHIP: DESIGNATION: PRINCIPAL VULNERABILITY: DWNERSHIP:	Other Private Fort Bovisand, Wembury Scheduled Monument (No. DV719) Development requiring planning permission Government or Agency Watch House battery and ditch, Wembury Scheduled Monument (No. DV720) Subsidence Government or Agency World War II Heavy Anti-aircraft gunsite, 100r	TREND: CONTACT: CONDITION: TREND: CONTACT: TREND: CONTACT: TREND: CONTACT:	but with significant localised problems Declining Phil McMahon 0117 975 0699 Generally satisfactory but with significant localised problems Unknown Phil McMahon 0117 975 0699 Generally satisfactory but with significant localised problems Improving Phil McMahon 0117 975 0699 es Cottages, Wembury Generally satisfactory

- A Immediate risk of further rapid deterioration or loss of fabric; no solution agreed.

 B Immediate risk of further rapid deterioration or loss of fabric; solution agreed but not yet implemented.
- C Slow decay; no solution agreed.
- D Slow decay; solution agreed but not yet implemented.
- E Under repair or in fair to good repair, but no user identified; or under threat of vacancy with no obvious new user (applicable only to buildings capable of beneficial use).
- F Repair scheme in progress and (where applicable) end use or user identified; functionally redundant buildings with new use agreed but not yet implemented.

TEIGNBRIDGE



The Belvedere, SITE NAME: Powderham

DESIGNATION: Listed Building Grade II*, RPG II* condition: Poor

occupancy: Not applicable

C (D) PRIORITY: OWNERSHIP: Private Gothick Belvedere, 1771-1774, situated 600 metres north west of Powderham Castle on the north east fringe of Powderham Old Plantation within the C18 park. Damaged by fire after the war and now a roofless shell. English Heritage grant aid has been offered towards repairs and a first phase of repairs has been completed. Further works are still necessary.

Contact: Francis Kelly 0117 975 0725

SITE NAME:	Earthwork (possibly civil war) on Bovey H	leath, Bovey Tracey	
DESIGNATION:	Scheduled Monument (No. DV997)	CONDITION:	Generally satisfactory but with significant localised problems
PRINCIPAL VULNERABILITY:	Extensive vehicle damage/erosion	TREND:	Declining
OWNERSHIP:	Local Authority	CONTACT:	Phil McMahon 0117 975 0699
SITE NAME:	Bishop's Palace, Chudleigh		
DESIGNATION:	Scheduled Monument (No. 24838)	CONDITION:	Generally satisfactory but with significant localised problems
PRINCIPAL VULNERABILITY:	Scrub / tree growth	TREND:	Declining
OWNERSHIP:	Private	CONTACT:	Phil McMahon 0117 975 0699
SITE NAME:	Cow Cave, Chudleigh Rocks, Chudleigh		
DESIGNATION:	Scheduled Monument (No. 10720)	CONDITION:	Generally satisfactory but with significant localised problems
PRINCIPAL VULNERABILITY:	Vandalism	TREND:	Declining
OWNERSHIP:	Private	CONTACT:	Phil McMahon 0117 975 0699
SITE NAME:	Milber Down camp, Coffinswell		
DESIGNATION:	Scheduled Monument (No. DVII5)	CONDITION:	Generally satisfactory but with significant localised problems
PRINCIPAL VULNERABILITY:	Arable ploughing	TREND:	Declining
OWNERSHIP:	Private	CONTACT:	Phil McMahon 0117 975 0699
SITE NAME:	Cotley Castle, Dunsford		
DESIGNATION:	Scheduled Monument (No. DV250)	CONDITION:	Extensive significant problems i.e. under plough, collapse
PRINCIPAL VULNERABILITY:	Forestry	TREND:	Declining
OWNERSHIP:	Private	CONTACT:	Phil McMahon 0117 975 0699
SITE NAME:	Earthwork enclosure south of Blackall's Co	opse, Exminster	
DESIGNATION:	Scheduled Monument (No. DV952)	CONDITION:	Generally unsatisfactory with major localised problems
PRINCIPAL VULNERABILITY:	Arable clipping	TREND:	Declining
OWNERSHIP:	Private	CONTACT:	Phil McMahon 0117 975 0699
SITE NAME:	Linear round barrow cemetery at Castle F	Park, Alphington, Ex	minster
DESIGNATION:	Scheduled Monument (No. 10625)	CONDITION:	Extensive significant problems i.e. under plough, collapse
PRINCIPAL VULNERABILITY:	Arable ploughing	TREND:	Declining
OWNERSHIP:	Private	CONTACT:	Phil McMahon 0117 975 0699

PRIORITY (FOR BUILDINGS)

- A Immediate risk of further rapid deterioration or loss of fabric; no solution agreed.

 Immediate risk of further rapid deterioration or loss of fabric; solution agreed but not yet implemented.
- C Slow decay; no solution agreed.
- D Slow decay; solution agreed but not yet implemented.
- E Under repair or in fair to good repair, but no user identified; or under threat of vacancy with no obvious new user (applicable only to buildings capable of beneficial use).
- F Repair scheme in progress and (where applicable) end use or user identified; functionally redundant buildings with new use agreed but not yet implemented.

NOTE:

If the priority category has changed since the 2009 register, the previous category is given in brackets.

ABBREVIATIONS

SITE NAME:	Kingskerswell Manor House, Kingskerswell		
DESIGNATION:	Scheduled Monument (No. 34450)	CONDITION:	Extensive significant problems
			i.e. under plough, collapse
PRINCIPAL VULNERABILITY:	Collapse	TREND:	Improving
OWNERSHIP:	Private	CONTACT:	Phil McMahon 0117 975 0699
SITE NAME:	Castle Dyke, Newton Abbot		
SITE NAME: DESIGNATION:	Castle Dyke, Newton Abbot Scheduled Monument (No. DV313)	CONDITION:	Generally unsatisfactory
	, .	CONDITION:	Generally unsatisfactory with major localised problems
	, .	CONDITION:	,



Oxton House, SITE NAME: Kenton

DESIGNATION: Registered Park and Garden Grade II,

also 7 LBs

Extensive significant problems CONDITION:

VUI NERABILITY: Medium Declining

Private, multiple owners OWNERSHIP:

In the mid C19 the picturesque grounds comprised lawns, parterres, shrubberies, parkland and a lake. In the C20 the property was firstly a school and then divided into apartments. The pleasure grounds are neglected and much of the park is ploughed up, with considerable loss of parkland planting.

Contact: Kim Auston 0117 975 0696

SITE NAME: Mamhead Park, Mamhead

DESIGNATION: Registered Park and Garden Grade II*,

also 16 LBs

CONDITION: Extensive significant problems

VULNERABILITY: Medium TREND:

Private, multiple owners OWNERSHIP:

Mamhead contains the remnants of a 'Capability' Brown park overlooking the Exe estuary. Extensive loss of parkland trees, inappropriate land management and subdivision with new boundaries. Recent pressure for residential development. Historic mixed plantations now largely converted to conifer.

Contact: Kim Auston 0117 975 0696

Stover Park, Teigngrace SITE NAME:

DESIGNATION: Registered Park and Garden Grade II,

also 7 LBs

Generally satisfactory CONDITION:


but with significant localised problems

VULNERABILITY: High Stable TREND:

Mixed, multiple owners OWNERSHIP:

Formerly a seat of the dukes of Somerset. Late C18 gardens, pleasure grounds and park. Now in divided ownership. Large area of park now run by county council as country park, the remainder a school with ongoing expansion of school facilities. Much altered setting with pressure for hotel, retail, residential and industrial development associated with A38 trunk road.

Contact: Kim Auston 0117 975 0696



Richmond Dock, SITE NAME: Appledore

DESIGNATION: Listed Building Grade II*

condition: Fair OCCUPANCY: Vacant

C(C)OWNERSHIP: Company

Dry dock, 1856. It is said to be the largest dry dock in the Bristol Channel at the time it was built. Now vacant and in fair to poor condition, the dock has not seen significant maintenance in recent years. Its condition is being monitored. Redevelopment proposals under consideration for adjacent site will entail its repair.

Contact: Francis Kelly 0117 975 0725

PRIORITY (FOR BUILDINGS)

- Immediate risk of further rapid deterioration or loss of fabric; no solution agreed.
- Immediate risk of further rapid deterioration or loss of fabric; solution agreed but not yet implemented.
- C Slow decay; no solution agreed.
- D Slow decay; solution agreed but not yet implemented.
- Under repair or in fair to good repair, but no user identified; or under threat of vacancy with no obvious new user (applicable only to buildings capable of beneficial use).
- Repair scheme in progress Repair scheme in progress and (where applicable) end use or user identified; functionally redundant buildings with new use agreed but not yet implemented.

NOTE: If the priority category has changed since the 2009 register, the previous category is given in brackets.

ABBREVIATIONS

CA LB/LBs Conservation Area Conservation Area Listed Building/s National Park Registered Park and Garden Scheduled Monument/s Unitary Authority World Heritage Site NIP RPG SM/SMs UA WHS



Winsford Hospital, SITE NAME: Halwill Junction, Halwill

Trust

DESIGNATION: Listed Building Grade II*

condition: Fair occupancy: Part occupied

PRIORITY: C(C) Winsford centre built as a cottage hospital in 1899, designed by Charles Voysey and founded by a local landowner. The NHS closed the hospital in 1998 when it was bought by the Winsford Trust. Since then, it has been run as a day centre and community resource. The future of the building is threatened by the urgent need for major repairs. English Heritage grant has been given towards a condition survey.

Contact: Francis Kelly 0117 975 0725

SITE NAME:	Iron Age enclosure and Roman marching o	amp. Alverdiscott	
SILE INALIE.		p,,, uver discott	
DESIGNATION:	Scheduled Monument (No. DV1035)	CONDITION:	Extensive significant problems
			i.e. under plough, collapse
PRINCIPAL VULNERABILITY:	Other	TREND:	Declining
OWNERSHIP:	Private	CONTACT:	Phil McMahon 0117 975 0699
SITE NAME:	Bowl barrow 250m north east of Oak Co	ttage, forming part	of a round barrow cemetery, Ashwater
DESIGNATION:	Scheduled Monument (No. 34268)	CONDITION:	Extensive significant problems
			i.e. under plough, collapse
PRINCIPAL VULNERABILITY:	Arable ploughing	TREND:	Declining
OWNERSHIP:	Private	CONTACT:	Phil McMahon 0117 975 0699
SITE NAME:	Bowl barrow 540m south east of Sandymo	oor Cross, forming	part of a round barrow cemetery, Ashwate
DESIGNATION:	Scheduled Monument (No. 34269)	CONDITION:	Extensive significant problems
	,		i.e. under plough, collapse
PRINCIPAL VULNERABILITY:	Other	TREND:	Declining
OWNERSHIP:	Private	CONTACT:	Phil McMahon 0117 975 0699
SITE NAME:	Bowl barrow 770m south east of Sandymo	oor Cross, forming	part of a round barrow cemetery, Ashwat
DESIGNATION:	Scheduled Monument (No. 34270)	CONDITION:	Extensive significant problems
DESIGN WHOM.	3chedaled 1 lonament (1 to: 3 127 0)	CONDITION.	i.e. under plough, collapse
PRINCIPAL VULNERABILITY:	Other	TREND:	Declining
OWNERSHIP:	Private	CONTACT:	Phil McMahon 0117 975 0699
		2011111211	
SITE NAME:	Bowl barrow 420m north west of Dural C	Cross, Bradworthy	
DESIGNATION:	Scheduled Monument (No. 32200)	CONDITION:	Extensive significant problems
			i.e. under plough, collapse
PRINCIPAL VULNERABILITY:	Other	TREND:	Declining
OWNERSHIP:	Private	CONTACT:	Phil McMahon 0117 975 0699
SITE NAME:	Thorn Barrow 520m south east of Coop, i	in Highermoor Pla	ntations, Broadwoodwidger
DESIGNATION:	Scheduled Monument (No. 32224)	CONDITION:	Generally satisfactory but with significant localised problems
PRINCIPAL VULNERABILITY:	Extensive animal burrowing	TREND:	Declining
OWNERSHIP:	Government or Agency	CONTACT:	Phil McMahon 0117 975 0699
SITE NAME:	Bowl barrow 130m north of Wrangworthy forming part of a round barrow cemetery,		
DESIGNATION:	Scheduled Monument (No. 32199)	CONDITION:	Extensive significant problems i.e. under plough, collapse
PRINCIPAL VULNERABILITY:	Other	TREND:	Declining
OWNERSHIP:	Private	CONTACT:	Phil McMahon 0117 975 0699

PRIORITY (FOR BUILDINGS)

- A Immediate risk of further rapid deterioration or loss of fabric; no solution agreed.

 Immediate risk of further rapid deterioration or loss of fabric; solution agreed but not yet implemented.
- C Slow decay; no solution agreed.
- D Slow decay; solution agreed but not yet implemented.
- E Under repair or in fair to good repair, but no user identified; or under threat of vacancy with no obvious new user (applicable only to buildings capable of beneficial use).
- F Repair scheme in progress and (where applicable) end use or user identified; functionally redundant buildings with new use agreed but not yet implemented.

NOTE: If the priority category has changed since the 2009 register, the previous category is given in brackets.

SITE NAME:	Three bowl barrows 250m west of Bower	r, Bulkworthy	
designation:	Scheduled Monument (No. 30347)	CONDITION:	Extensive significant problems i.e. under plough, collapse
PRINCIPAL VULNERABILITY:	Arable ploughing	TREND:	Declining
OWNERSHIP:	Private	CONTACT:	Phil McMahon 0117 975 0699
SITE NAME:	Two bowl barrows 690m and 760m south west of Leworthy, Clawton		
DESIGNATION:	Scheduled Monument (No. 30336)	CONDITION:	Generally unsatisfactory with major localised problems
PRINCIPAL VULNERABILITY:	Scrub / tree growth	TREND:	Declining
OWNERSHIP:	Private	CONTACT:	Phil McMahon 0117 975 0699
SITE NAME:	Three bowl barrows 160m north west of forming part of a round barrow cemetery.		
DESIGNATION:	Scheduled Monument (No. 30343)	CONDITION:	Extensive significant problems i.e. under plough, collapse
PRINCIPAL VULNERABILITY:	Other	TREND:	Declining
OWNERSHIP:	Private	CONTACT:	Phil McMahon 0117 975 0699
SITE NAME:	Two bowl barrows 600m and 750m west forming part of a round barrow cemetery.		ross
DESIGNATION:	Scheduled Monument (No. 30344)	CONDITION:	Extensive significant problems i.e. under plough, collapse
PRINCIPAL VULNERABILITY:	Other	TREND:	Declining
OWNERSHIP:	Private	CONTACT:	Phil McMahon 0117 975 0699
SITE NAME:	Two bowl barrows one immediately north forming part of a round barrow cemetery.		uth of Commonmoor Cottage
DESIGNATION:	Scheduled Monument (No. 30345)	CONDITION:	Extensive significant problems i.e. under plough, collapse
PRINCIPAL VULNERABILITY:	Other	TREND:	Declining
OWNERSHIP:	Private	CONTACT:	Phil McMahon 0117 975 0699
SITE NAME:	Round barrow on Darracott Moor, Great	Torrington	
DESIGNATION:	Scheduled Monument (No. 13604)	CONDITION:	Unknown
PRINCIPAL VULNERABILITY:	Other	TREND:	Unknown
OWNERSHIP:	Private	CONTACT:	Phil McMahon 0117 975 0699
SITE NAME:	Round barrow on south east of Darracott	t Moor, Great Torri	ngton
DESIGNATION:	Scheduled Monument (No. 13603)	CONDITION:	Unknown
PRINCIPAL VULNERABILITY:	Other	TREND:	Unknown
OWNERSHIP:	Private	CONTACT:	Phil McMahon 0117 975 0699
	Round barrow to the east of Darracott M	loor, crossed by the	e B3232, Great Torrington
SITE NAME:			
SITE NAME: DESIGNATION:		CONDITION:	Unknown
	Scheduled Monument (No. 13601) Other	CONDITION: TREND:	Unknown Unknown

- A Immediate risk of further rapid deterioration or loss of fabric; no solution agreed.

 B Immediate risk of further rapid deterioration or loss of fabric; solution agreed but not yet implemented.
- C Slow decay; no solution agreed.
- D Slow decay; solution agreed but not yet implemented.
- E Under repair or in fair to good repair, but no user identified; or under threat of vacancy with no obvious new user (applicable only to buildings capable of beneficial use).

SITE NAME:	Bowl barrow 220m east of Rectory Farm,	Halwill	
DESIGNATION:	Scheduled Monument (No. 30324)	CONDITION:	Extensive significant problems
DINICIDAL VILLATED A DUTTO	Other	TREND:	i.e. under plough, collapse Declining
RINCIPAL VULNERABILITY:	Private		Phil McMahon 0117 975 0699
DWNERSHIP:	Tilvate	CONTACT:	THILL ICH ICH OTT 773 U077
SITE NAME:	Bowl barrow 300m south east of Gorvin,	Hartland	
DESIGNATION:	Scheduled Monument (No. 32202)	CONDITION:	Extensive significant problems i.e. under plough, collapse
PRINCIPAL VULNERABILITY:	Other	TREND:	Declining
OWNERSHIP:	Private	CONTACT:	Phil McMahon 0117 975 0699
SITE NAME:	Bowl barrow 520m west of Higher Welsfo	ord, Hartland	
DESIGNATION:	Scheduled Monument (No. 32236)	CONDITION:	Extensive significant problems i.e. under plough, collapse
PRINCIPAL VULNERABILITY:	Other	TREND:	Declining
OWNERSHIP:	Private	CONTACT:	Phil McMahon 0117 975 0699
SITE NAME:	Bowl barrow 580m north west of Gorvin,	Hartland	
DESIGNATION:	Scheduled Monument (No. 32206)	CONDITION:	Extensive significant problems i.e. under plough, collapse
PRINCIPAL VULNERABILITY:	Other	TREND:	Declining
OWNERSHIP:	Private	CONTACT:	Phil McMahon 0117 975 0699
SITE NAME:	Embury Beacon camp, Hartland		
DESIGNATION:	Scheduled Monument (No. DV169)	CONDITION:	Generally satisfactory but with minor localised problems
PRINCIPAL VULNERABILITY:	Coastal erosion	TREND:	Declining
OWNERSHIP:	Private	CONTACT:	Phil McMahon 0117 975 0699
SITE NAME:	Round barrow cemetery 920m south wes	t of Higher Welsfoi	rd, Hartland
DESIGNATION:	Scheduled Monument (No. 32238)	CONDITION:	Generally unsatisfactory with major localised problems
PRINCIPAL VULNERABILITY:	Arable ploughing	TREND:	Declining
OWNERSHIP:	Private	CONTACT:	Phil McMahon 0117 975 0699
SITE NAME:	Two bowl barrows 400m north west of Gorvin, Hartland		
DESIGNATION:	Scheduled Monument (No. 32204)	CONDITION:	Extensive significant problems i.e. under plough, collapse
	Other	TREND:	Declining
PRINCIPAL VULNERARII ITY:	Ciner		~
	Private	CONTACT:	Phil McMahon 0117 975 0699
		CONTACT:	Phil McMahon 0117 975 0699
PRINCIPAL VULNERABILITY: OWNERSHIP: SITE NAME:			
OWNERSHIP: SITE NAME:	Private		
OWNERSHIP:	Private Bowl barrow on Ugworthy Moor 510m so	outh of West Ugwo	rthy House, Holsworthy Hamlets Extensive significant problems

- A Immediate risk of further rapid deterioration or loss of fabric; no solution agreed.

 B Immediate risk of further rapid deterioration or loss of fabric; solution agreed but not yet implemented.
- C Slow decay; no solution agreed.
- D Slow decay; solution agreed but not yet implemented.
- E Under repair or in fair to good repair, but no user identified; or under threat of vacancy with no obvious new user (applicable only to buildings capable of beneficial use).
- F Repair scheme in progress and (where applicable) end use or user identified; functionally redundant buildings with new use agreed but not yet implemented.

SITE NAME:	Two bowl barrows south of Haycroft, Hur	ntshaw	
DESIGNATION:	Scheduled Monument (No. 10501)	CONDITION:	Extensive significant problems i.e. under plough, collapse
PRINCIPAL VULNERABILITY:	Other	TREND:	Declining
OWNERSHIP:	Private	CONTACT:	Phil McMahon 0117 975 0699
SITE NAME:	Bowl barrow 60m west of St James's Chui	rch, Luffincott	
DESIGNATION:	Scheduled Monument (No. 34275)	CONDITION:	Extensive significant problems i.e. under plough, collapse
PRINCIPAL VULNERABILITY:	Arable ploughing	TREND:	Declining
OWNERSHIP:	Private	CONTACT:	Phil McMahon 0117 975 0699
SITE NAME:	Moated site at Grange Farm, Merton		
DESIGNATION:	Scheduled Monument (No. 30317)	CONDITION:	Extensive significant problems
			i.e. under plough, collapse
PRINCIPAL VULNERABILITY:	Other	TREND:	Declining
OWNERSHIP:	Private	CONTACT:	Phil McMahon 0117 975 0699
SITE NAME:	Cross ridge dyke on Godborough Castle	earthwork north w	rest of Turner's Wood, Northam
DESIGNATION:	Scheduled Monument (No. DV927)	CONDITION:	Unknown
PRINCIPAL VULNERABILITY:	Scrub / tree growth	TREND:	Stable
DWNERSHIP:	Other	CONTACT:	Phil McMahon 0117 975 0699
SITE NAME:	Bowl barrow 685m NNE of Moorfield, Per	ters Marland	
DESIGNATION:	Scheduled Monument (No. 30323)	CONDITION:	Extensive significant problems i.e. under plough, collapse
PRINCIPAL VULNERABILITY:	Other	TREND:	Declining
OWNERSHIP:	Private	CONTACT:	Phil McMahon 0117 975 0699
SITE NAME:	Bowl barrow in Heathermoor Plantation,	50m north east of	Petrockstow Station, Petrockstow
designation:	Scheduled Monument (No. 30313)	CONDITION:	Generally unsatisfactory with major localised problems
PRINCIPAL VULNERABILITY:	Forestry	TREND:	Declining
OWNERSHIP:	Private	CONTACT:	Phil McMahon 0117 975 0699
SITE NAME:	Cairn 20m east of Tibbett's Lookout, Lund	ly	
DESIGNATION:	Scheduled Monument (No. 27634)	CONDITION:	Generally unsatisfactory with major localised problems
PRINCIPAL VULNERABILITY:	Plant growth	TREND:	Declining Declining
OWNERSHIP:	Private	CONTACT:	Phil McMahon 0117 975 0699
SITE NAME:	Chapel remains, cemetery and prehistoric	settlement on Bea	con Hill, Lundy
DESIGNATION:	Scheduled Monument (No. 30351)	CONDITION:	Extensive significant problems i.e. under plough, collapse
PRINCIPAL VULNERABILITY:	Extensive animal burrowing	TREND:	Declining
OWNERSHIP:	Private Private	CONTACT:	Phil McMahon 0117 975 0699
O (210) III .		CONTACT.	1 161 1611 0117 773 0077

- A Immediate risk of further rapid deterioration or loss of fabric; no solution agreed.

 B Immediate risk of further rapid deterioration or loss of fabric; solution agreed but not yet implemented.
- C Slow decay; no solution agreed.
- D Slow decay; solution agreed but not yet implemented.
- E Under repair or in fair to good repair, but no user identified; or under threat of vacancy with no obvious new user (applicable only to buildings capable of beneficial use).
- F Repair scheme in progress and (where applicable) end use or user identified; functionally redundant buildings with new use agreed but not yet implemented.

SITE NAME:	Granite quarry on East Sidelands, Lundy			
DESIGNATION:	Scheduled Monument (No. 30352)	CONDITION:	Generally unsatisfactory	
			with major localised problems	
PRINCIPAL VULNERABILITY:	Collapse	TREND:	Declining	
OWNERSHIP:	Private	CONTACT:	Phil McMahon 0117 975 0699	
SITE NAME:	Hut circle and small enclosure 270m north west of The Old Lighthouse, Lundy			
DESIGNATION:	Scheduled Monument (No. 27633)	CONDITION:	Extensive significant problems	
			i.e. under plough, collapse	
PRINCIPAL VULNERABILITY:	Plant growth	TREND:	Declining	
DWNERSHIP:	Private	CONTACT:	Phil McMahon 0117 975 0699	
ITE NAME:	Long house and enclosure 160m north of	Widow's Tenement	, Lundy	
DESIGNATION:	Scheduled Monument (No. 27639)	CONDITION:	Extensive significant problems	
	,		i.e. under plough, collapse	
PRINCIPAL VULNERABILITY:	Plant growth	TREND:	Declining	
OWNERSHIP:	Private	CONTACT:	Phil McMahon 0117 975 0699	
SITE NAME:	Quarry infirmary and surgery, 220m north	west of Quarterw	vall Cottages, Lundy	
DESIGNATION:	Scheduled Monument (No. 30353)	CONDITION:	Generally satisfactory	
	,		but with significant localised problems	
PRINCIPAL VULNERABILITY:	Collapse	TREND:	Declining	
OWNERSHIP:	Private	CONTACT:	Phil McMahon 0117 975 0699	
SITE NAME:	Ruined cottages and well 190m north wes	t of Quarterwall C	ottages, Lundy	
DESIGNATION:	Scheduled Monument (No. 30354)	CONDITION:	Generally unsatisfactory	
			with major localised problems	
PRINCIPAL VULNERABILITY:	Plant growth	TREND:	Declining	
OWNERSHIP:	Private	CONTACT:	Phil McMahon 0117 975 0699	
SITE NAME:	Standing stone 100m north east of The O	ld Lighthouse, Lund	у	
DESIGNIATIONI	Scheduled Monument (No. 27621)	CONDITION:	Generally unsatisfactory	
DESIGNATION:	Scrieduled Floridifiett (140. 27021)	CONDITION:	with major localised problems	
PRINCIPAL VULNERABILITY:	Extensive stock erosion	TREND:	Declining	
OWNERSHIP:	Private	CONTACT:	Phil McMahon 0117 975 0699	
SITE NAME:	The Widow's Tenement medieval settleme	nt and prehistoric	settlement sites, Lundy	
DESIGNATION:	Scheduled Monument (No. 30357)	CONDITION:	Generally satisfactory	
			but with significant localised problems	
PRINCIPAL VULNERABILITY:	Plant growth	TREND:	Stable	
	Private		Phil McMahon 0117 975 0699	

WEST DEVON



SITE NAME: Kelly House, Kelly

C18 house. Serious maintenance issues. Roof in need of renewal, rear medieval wing partly propped.

DESIGNATION: Listed Building Grade I condition: Poor occupancy: Part occupied

C (C) PRIORITY: OWNERSHIP: Private

Contact: Francis Kelly 0117 975 0725

PRIORITY (FOR BUILDINGS)

- A Immediate risk of further rapid deterioration or loss of fabric; no solution agreed.

 Immediate risk of further rapid deterioration or loss of fabric; solution agreed but not yet implemented.
- C Slow decay; no solution agreed.
- D Slow decay; solution agreed but not yet implemented.
- E Under repair or in fair to good repair, but no user identified; or under threat of vacancy with no obvious new user (applicable only to buildings capable of beneficial use).
- F Repair scheme in progress and (where applicable) end use or user identified; functionally redundant buildings with new use agreed but not yet implemented.

NOTE: If the priority category has changed since the 2009 register, the previous category is given in brackets.

ABBREVIATIONS

CA LB/LBs NP RPG SM/SMs UA WHS



SITE NAME: Stable block north of Kelly House,

Celly

DESIGNATION: Listed Building Grade II*

CONDITION: Very bad occupancy: Part occupied

PRIORITY: A (A)

OWNERSHIP: Private

Contact: Francis Kelly 0117 975 0725

Stables, 1740. Partly used, part collapsed.



SITE NAME: Lower Sessland Farm including cob walls adjoining to north west and south west, Sessland Lane, South Tawton

DESIGNATION: Listed Building Grade II*

CONDITION: Very bad


OCCUPANCY: Part occupied

PRIORITY: A (A)

OWNERSHIP: Private

Late medieval thatched farmhouse with later additions including C17 hall bay and parlour wing. Further C17 addition to north west has been used as a separate cottage and is now vacant and in very poor condition with severe water penetration and decay of thatch and roof timbers. Temporary protection was erected in 2006 following an Urgent Works Notice, but further repairs are necessary.

Contact: Francis Kelly 0117 975 0725



SITE NAME: Church of Our Lady and St Mary Magdalene, Callington Road, Tavistock

DESIGNATION: Listed Building Grade II*, CA

CONDITION: Poor
OCCUPANCY: Occupied
PRIORITY: B (B)

OWNERSHIP: Religious organisation

Built 1825-67 by Henry Clutton for the Duke of Bedford. Some structural problems of uncertain significance are being analysed. Very poor condition due to maintenance problems. English Heritage has grant-aided feasibility study.

Contact: Francis Kelly 0117 975 0725

SITE NAME:	Round barrow cemetery and beacon at H	eathfield, 650m wes	st of Moorlands, Brentor
DESIGNATION:	Scheduled Monument (No. 34284)	CONDITION:	Generally unsatisfactory
			with major localised problems
PRINCIPAL VULNERABILITY:	Plant growth	TREND:	Declining
OWNERSHIP:	Private	CONTACT:	Phil McMahon 0117 975 0699
SITE NAME:	Motte with two baileys and a multivallate	hillfort at Burley W	ood, Bridestowe
DESIGNATION:	Scheduled Monument (No. 30350)	CONDITION:	Generally satisfactory
	, , ,		but with significant localised problems
PRINCIPAL VULNERABILITY:	Plant growth	TREND:	Stable
OWNERSHIP:	Private	CONTACT:	Phil McMahon 0117 975 0699
SITE NAME:	Iron Age defended settlement in Dunterue	e Wood, 570m sout	h of Castle Head, Dunterton
DESIGNATION:	Scheduled Monument (No. 35251)	CONDITION:	Generally satisfactory
			but with significant localised problems
PRINCIPAL VULNERABILITY:	Scrub / tree growth	TREND:	Stable
	8 8 8 8 8 8 8 8 8 8 8 8 8 8 8 8 8 8 8 8	IIILIND.	01010
OWNERSHIP:	Private	CONTACT:	Phil McMahon 0117 975 0699
OWNERSHIP: SITE NAME:		CONTACT:	
	Private	CONTACT:	
SITE NAME:	Private Bowl barrow 620m north of Higher Ewor	contact:	Phil McMahon 0117 975 0699
SITE NAME:	Private Bowl barrow 620m north of Higher Ewor	contact:	Phil McMahon 0117 975 0699 Generally unsatisfactory

PRIORITY (FOR BUILDINGS)

- A Immediate risk of further rapid deterioration or loss of fabric; no solution agreed.
- B Immediate risk of further rapid deterioration or loss of fabric; solution agreed but not yet implemented.
- C Slow decay; no solution agreed.
- D Slow decay; solution agreed but not yet implemented.
- E Under repair or in fair to good repair, but no user identified; or under threat of vacancy with no obvious new user (applicable only to buildings capable of beneficial use).
- F Repair scheme in progress and (where applicable) end use or user identified; functionally redundant buildings with new use agreed but not yet implemented.
- NOTE: If the priority category has changed since the 2009 register, the previous category is given in brackets.

ABBREVIATIONS

CA Con: LB/LBs Liste NP Nati-RPG Regis SM/SMs Sche UA Unit-WHS Wor

with major localised problems Deterioration — in need of management mous Declining Declining Connect Phill McMahon 0117 975 0699 THE NAME ROMAN Forts, marching camps and associated monuments, North Tawton Scheduled Monument (No. 10384) CONDITION Generally satisfactory but with significant localised problems Declining Name Private Connect Phill McMahon 0117 975 0699 THE NAME Scheduled Monument (No. 34278) CONDITION Declining Connect Phill McMahon 0117 975 0699 THE NAME CONDITION OF THE NAME CONDITION DECLINING DECLINION DECLINIO	SITE NAME:	Gawton arsenic mine and flue, Gulworthy		
Deterioration — in need of management convoice. Phil McMahon 0117 975 0699 Ministrate Private convoice Phil McMahon 0117 975 0699 Ministrate Roman forts, marching camps and associated monuments, North Tawton Scheduled Monument (No. 10384) convoice. Generally satisfactory but with significant localised problems on the significant localised problems on the significant localised problems. Declining Private convoice. Phil McMahon 0117 975 0699 Ministrate Roman Friedrich Roman	DESIGNATION:	Scheduled Monument (No. DV 1024)	CONDITION:	·
Private Convoca. Phil McMahon 0117 975 0699 THE NAME. Roman forts, marching camps and associated monuments, North Tawton Scheduled Monument (No. 10384) connoca. Generally satisfactory but with significant localised problems because of the private control of the private con	PRINCIPAL VULNERABILITY:	Deterioration – in need of management	TREND:	
Scheduled Monument (No. 10384) CONDINON Generally satisfactory but with significant localised problems control Private Private CONTROL Phil McMahon 0117 975 0699 Generally satisfactory but with significant localised problems control Phil McMahon 0117 975 0699 GENERAL WARRESHIP Guide post at Place Cross, Okehampton Hamlets Scheduled Monument (No. 34278) CONDINON Scheduled Monument (No. 34278) CONDINON Scheduled Monument (No. 34278) CONDINON Extensive significant problems i.e. under plough, collapse lieu under plough, collapse lieu under plough lieu under plough lieu lieu lieu lieu lieu lieu lieu lieu	OWNERSHIP:	-	CONTACT:	
Scheduled Monument (No. 10384) CONDINON Generally satisfactory but with significant localised problems control Private Private CONTROL Phil McMahon 0117 975 0699 Generally satisfactory but with significant localised problems control Phil McMahon 0117 975 0699 GENERAL WARRESHIP Guide post at Place Cross, Okehampton Hamlets Scheduled Monument (No. 34278) CONDINON Scheduled Monument (No. 34278) CONDINON Scheduled Monument (No. 34278) CONDINON Extensive significant problems i.e. under plough, collapse lieu under plough, collapse lieu under plough lieu under plough lieu lieu lieu lieu lieu lieu lieu lieu	SITE NAME:	Roman forts, marching camps and associated	I monuments, No	orth Tawton
but with significant localised problems previous Declining Declining Private Contract. Phil McMahon 0117 975 0699 Whether Contract. Contract. Phil McMahon 0117 975 0699 Whether Contract. Laura Batham (LA) 01822 813549 Whether Contract. Contract. Very bad (Unknown)	DECICALATION	Schodulad Manument (No. 10384)	CONDITION	Conorally catisfactory
CONTROCT: Phil McMahon 0117 975 0699 FIRE NAME: Guide post at Place Cross, Okehampton Hamlets Scheduled Monument (No. 34278) CONDITION Scheduled Monument (No. 34278) CONDITION CONDI	DESIGNATION:	, ,	CONDITION:	but with significant localised problems
Guide post at Place Cross, Okehampton Hamlets Scheduled Monument (No. 34278) Condition: Scheduled Monument (No. 34278) Condition: Condition: Condition: Condition: Condition: Condition: Condition: Private Condition: Phil McMahon 0117 975 0699 REPROVED VALINEARIEST Other TREND Declining Private Condition: Phil McMahon 0117 975 0699 REPROVED Condition: Phil McMahon 0117 975 0699 REPROVED Condition: Conservation Area Condition: Conservation Area Condition: Conservation Area Condition: Poor TREND Expected to deteriorate Reproved to deteriorate Condition: Conservation Area Condition: Conservation Area Condition: Reproved to deteriorate Reproved to deteriorate Condition: Conservation Area Condition: Conservation Area Condition: Repected to deteriorate Expected to deteriorate Condition: Conservation Area Condition: Conservation Area Condition: Report Report Report Conservation Area Condition: Con	PRINCIPAL VULNERABILITY:		TREND:	
Scheduled Monument (No. 34278) CONDITION Scheduled Monument (No. 34278) CONDITION Declining Declining CONTROL Phil McMahon 0117 975 0699 Declining CONTROL Declining Phil McMahon 0117 975 0699 Declining CONTROL Declining Phil McMahon 0117 975 0699 Declining Phil McMahon 0117 975 0699 Declining Declining Declining Phil McMahon 0117 975 0699 Declining Declining Declining Declining Phil McMahon 0117 975 0699 Declining Declining Declining Declining Declining Declining Declining Declining Declining Phil McMahon 0117 975 0699 Declining	OWNERSHIP:	Private	CONTACT:	Phil McMahon 011 / 9 / 5 0 6 9 9
i.e. under plough, collapse Private Other Private Declining Private Private Declining Contract: Phil McMahon 0117 975 0699 THE NAME: Bere Alston SESONATION: Conservation Area CONDITION: Poor AUMENBAUTY: High THEND: Description: Descripti	SITE NAME:	Guide post at Place Cross, Okehampton Hai	mlets	
Private Other TREND: Declining CONTROL: Phil McMahon 0117 975 0699 THE NAME: Bere Alston SERGIANTION: CONSERVATION Area CONDITION: Poor Expected to deteriorate THE NAME: Exbourne SERGIANTION: CONSERVATION Area CONDITION: Poor High TREND: Expected to deteriorate THE NAME: Exbourne SERGIANTION: CONSERVATION Area CONDITION: Poor High TREND: Expected to deteriorate THE NAME: Hatherleigh SERGIANTION: CONSERVATION Area CONDITION: Poor Expected to deteriorate THE NAME: Hatherleigh SERGIANTION: CONSERVATION Area CONDITION: Poor Expected to deteriorate SERGIANTION: CONSERVATION Area CONDITION: Very bad MULICARABILITY: High TREND: Expected to deteriorate SERGIANTION: CONSERVATION Area CONDITION: Very bad MULICARABILITY: High TREND: Very bad Unication Very bad Unication Very bad Unication Area CONDITION: Very bad Unication Very bad Unication Area CONDITION: Very bad Unication Very bad Unication Area CONDITION: Very bad Unication Area Unication Area CONDITION: Very bad Unication Area Unication Area CONDITION: Very bad Unication Area Unication Area CONDITION: Very bad Unication Unication Area U	DESIGNATION:	Scheduled Monument (No. 34278)	CONDITION:	· ·
Private Contract: Phil McMahon 0117 975 0699 THE NAME: Bere Alston Conservation Area Constitions: Poor RUNDERMARITY: High TRIND: Expected to deteriorate Exbourne SEGONATION: Conservation Area Constitions: Poor RUNDERMARITY: High TRIND: Expected to deteriorate CONSTITION: Poor RUNDERMARITY: High TRIND: Expected to deteriorate CONSTITION: Conservation Area Constitions: Poor RUNDERMARITY: High TRIND: Expected to deteriorate CONSTITION: Expected to deteriorate CONSTITION: Poor RUNDERMARITY: High TRIND: Expected to deteriorate CONSTITION: Conservation Area CONSTITION: Poor RUNDERMARITY: High TRIND: Expected to deteriorate CONSTITION: Conservation Area CONSTITION: Poor RUNDERMARITY: Medium TRIND: Expected to deteriorate CONSTITION: Conservation Area CONSTITION: Poor RUNDERMARITY: Medium TRIND: Expected to deteriorate CONSTITION: Conservation Area CONSTITION: Poor RUNDERMARITY: Medium TRIND: Expected to deteriorate CONSTITION: Conservation Area CONSTITION: Very bad RUNDERMARITY: High TRIND: Expected to deteriorate CONSTITION: Very bad RUNDERMARITY: High TRIND: Very bad CONSTITION: Very bad	PRINCIPAL VULNERABILITY:	Other	TREND:	
Bere Alston DESCRIPTION DESCR	OWNERSHIP:			_
CONDITION: Conservation Area CONDITION: Poor AULINEMABILITY: High TIREND: Expected to deteriorate Exbourne Exbourne Exbourne Expected to deteriorate CONDITION: Poor AULINEMABILITY: High TIREND: Expected to deteriorate CONDITION: Poor AULINEMABILITY: Medium TIREND: Expected to deteriorate CONDITION: Poor AULINEMABILITY: Medium TIREND: Expected to deteriorate CONDITION: Descovation Area AULINEMABILITY: Medium TIREND: Expected to deteriorate CONDITION: Descovation: Conservation Area AULINEMABILITY: Medium TIREND: Expected to deteriorate CONDITION: Very bad AULINEMABILITY: High TIREND: Expected to deteriorate CONTROLT Laura Batham (LA) 01822 813549 AULINEMABILITY: High TIREND: Expected to deteriorate CONTROLT Laura Batham (LA) 01822 813549 AULINEMABILITY: High TIREND: Expected to deteriorate CONTROLT Laura Batham (LA) 01822 813549 AULINEMABILITY: High TIREND: Very bad AULINEMABILITY: High TIREND: Unknown				
THE NAME: Exbourne Exbourne Expected to deteriorate Expected to dete	SITE NAME:	Bere Alston		
Exbourne Exbourne Conservation Area Conditions Poor Construct: Laura Batham (LA) 01822 813549 Expected to deteriorate Contruct: Laura Batham (LA) 01822 813549 Expected to deteriorate Contruct: Laura Batham (LA) 01822 813549 Expected to deteriorate Contruct: Poor Conservation Area Conditions Poor Contruct: Laura Batham (LA) 01822 813549 Expected to deteriorate Expected to deteriorate Contruct: Laura Batham (LA) 01822 813549 Expected to deteriorate Contruct: Laura Batham (LA) 01822 813549 Expected to deteriorate Contruct: Laura Batham (LA) 01822 813549 Expected to deteriorate Expected to deteriorate Contruct: Laura Batham (LA) 01822 813549 Expected to deteriorate Expected to deteriorate Expected to deteriorate Expected to deteriorate Laura Batham (LA) 01822 813549 Expected to deteriorate Expected to deteriorate Laura Batham (LA) 01822 813549 Expected to deteriorate Contruct: Laura Batham (LA) 01822 813549 Expected to deteriorate Contruct: Laura Batham (LA) 01822 813549 Expected to deteriorate Contruct: Laura Batham (LA) 01822 813549 Expected to deteriorate Contruct: Laura Batham (LA) 01822 813549 Expected to deteriorate Contruct: Laura Batham (LA) 01822 813549 Expected to deteriorate Contruct: Laura Batham (LA) 01822 813549 Expected to deteriorate Contruct: Laura Batham (LA) 01822 813549 Expected to deteriorate Contruct: Laura Batham (LA) 01822 813549 Expected to deteriorate Contruct: Laura Batham (LA) 01822 813549 Expected to deteriorate Contruct: Laura Batham (LA) 01822 813549 Expected to deteriorate Contruct: Laura Batham (LA) 01822 813549 Expected to deteriorate Contruct: Laura Batham (LA) 01822 813549 Expected to deteriorate Contruct: Laura Batham (LA) 01822 813549 Expected to deteriorate Contruction Contructi	DESIGNATION:	Conservation Area	CONDITION:	
Exbourne SESIGNATION: CONSERVATION Area CONDITION: High TREND: Expected to deteriorate SESIGNATION: CONDITION: Hatherleigh SESIGNATION: CONSERVATION Area CONDITION: High TREND: Expected to deteriorate SESIGNATION: CONSERVATION Area CONDITION: High TREND: Expected to deteriorate SESIGNATION: CONSERVATION SESIGNATION: CONSERVATION SESIGNATION: CONSERVATION Area CONDITION: DOOR SESIGNATION: CONSERVATION Area CONDITION: DESIGNATION: CONSERVATION CONSERVATION SESIGNATION: CONSERVATION CONSERVATION SESIGNATION: CONSERVATION	VULNERABILITY:		TREND:	Expected to deteriorate
Conservation Area Conservation Area Conservation Area Contract: Laura Batham (LA) 01822 813549 TREND: Expected to deteriorate Expected to deteriorate Contract: Laura Batham (LA) 01822 813549 TREND: Expected to deteriorate Contract: Laura Batham (LA) 01822 813549 TREND: Expected to deteriorate Expected to deteriorate Contract: Conservation Area Contract: Conservation Area Contract: Conservation Area Contract: Laura Batham (LA) 01822 813549 TREND: Expected to deteriorate Expected to deteriorate Contract: Contract: Laura Batham (LA) 01822 813549 TREND: Expected to deteriorate Expected to deteriorate Contract: Laura Batham (LA) 01822 813549 TREND: TREND: Expected to deteriorate Expected to deteriorate TREND: Expected to deteriorate Contract: Laura Batham (LA) 01822 813549 TREND: TREND: TREND: Very bad Laura Batham (LA) 01822 813549 Tavistock Conservation Area Contract: Laura Batham (LA) 01822 813549	CONTACT:	Laura Batham (LA) 01822 813549		
AULIERABILITY: High TREND: Expected to deteriorate CONTACT: Laura Batham (LA) 01822 813549 Hatherleigh SESIGNATION: Conservation Area CONDITION: Poor AULIERABILITY: High TREND: Expected to deteriorate CONTACT: Laura Batham (LA) 01822 813549 HOTH Tawton SESIGNATION: Conservation Area CONDITION: Poor AULIERABILITY: Medium TREND: Expected to deteriorate CONTACT: Laura Batham (LA) 01822 813549 HIGH TREND: Expected to deteriorate CONDITION: Poor AULIERABILITY: Medium TREND: Expected to deteriorate CONDITION: Conservation Area CONDITION: Very bad AULIERABILITY: High TREND: Expected to deteriorate CONTACT: Laura Batham (LA) 01822 813549 HIGH TREND: Very bad AULIERABILITY: Laura Batham (LA) 01822 813549 HIGH TREND: Very bad AULIERABILITY: High TREND: Very bad AULIERABILITY: High TREND: Very bad AULIERABILITY: High TREND: Unknown	SITE NAME:	Exbourne		
Laura Batham (LA) 01822 813549 JESGRANTION: Conservation Area CONDITION: Poor JULIERABILITY: High TREND: Expected to deteriorate JULIERABILITY: Medium TREND: Expected to deteriorate JULIERABILITY: Done TREND: Expected to deteriorate JULIERABILITY: High TREND: Expected to deteriorate JULIERABILITY: Expected to deteriorate JULIERABILITY: High TREND: Expected to deteriorate JULIERABILITY: High TREND: Very bad JULIERABILITY: Laura Batham (LA) 01822 813549 JULIERABILITY: High TREND: Very bad JULIERABILITY: Very bad JULIERABILITY: High TREND: Unknown	DESIGNATION:	Conservation Area	CONDITION:	Poor
Hatherleigh Conservation Area Condition: Poor MUNERABILITY: High TREND: Expected to deteriorate Laura Batham (LA) 01822 813549 TRENAME: North Tawton Conservation Area CONDITION: Poor Munerability: Medium Trend: Expected to deteriorate Conservation Area CONDITION: Poor Munerability: Medium Trend: Expected to deteriorate CONTACT: Laura Batham (LA) 01822 813549 TREND: Expected to deteriorate CONDITION: Very bad MUNERABILITY: High TREND: Expected to deteriorate Tavistock Tavistock Conservation Area CONDITION: Very bad MUNERABILITY: High TREND: Unknown	VULNERABILITY:	High	TREND:	Expected to deteriorate
Conservation Area Condition: Poor TREND: Expected to deteriorate Exp	CONTACT:	Laura Batham (LA) 01822 813549		
ALLINERABILITY: High TREND: Expected to deteriorate EXPORTACT: Laura Batham (LA) 01822 813549 INTENAME: North Tawton DESIGNATION: Conservation Area CONDITION: Poor AULINERABILITY: Medium TREND: Expected to deteriorate EXPORTACT: Laura Batham (LA) 01822 813549 INTENAME: Okehampton DESIGNATION: Conservation Area CONDITION: Very bad AULINERABILITY: High TREND: Expected to deteriorate EXPORTACT: Expected to deteriorate Tavistock INTENAME: Tavistock INTENAME: Tavistock OCONSERVATION: CONSERVATION: Very bad AULINERABILITY: High TREND: Unknown	SITE NAME:	Hatherleigh		
Laura Batham (LA) 01822 813549 ATTE NAME: North Tawton Conservation Area Condition: Medium Medium Trend: Laura Batham (LA) 01822 813549 AULINERABILITY: AREA CONDITION: Conservation Area CONDITION: Conservation Area CONDITION: Conservation Area CONDITION: Very bad TREND: Expected to deteriorate Conservation Area CONDITION: Conservation Area AULINERABILITY: High TREND: Tavistock Tavistock Conservation Area CONDITION: Very bad TREND: Conservation Area CONDITION: Very bad TREND: Unknown	DESIGNATION:	Conservation Area	CONDITION:	Poor
Laura Batham (LA) 01822 813549 ATTE NAME: North Tawton Conservation Area Condition: Medium Medium Trend: Laura Batham (LA) 01822 813549 AULINERABILITY: AREA CONDITION: Conservation Area CONDITION: Conservation Area CONDITION: Conservation Area CONDITION: Very bad TREND: Expected to deteriorate Conservation Area CONDITION: Conservation Area AULINERABILITY: High TREND: Tavistock Tavistock Conservation Area CONDITION: Very bad TREND: Conservation Area CONDITION: Very bad TREND: Unknown	VULNERABILITY:	High	TREND:	Expected to deteriorate
Conservation Area Condition: Poor Wedium TREND: Expected to deteriorate CONTACT: Laura Batham (LA) 01822 813549 Okehampton Conservation Area Condition: Very bad High TREND: Expected to deteriorate Expected to deteriorate Conservation: Very bad TREND: Expected to deteriorate Tavistock Tavistock Conservation Area Condition: Very bad Unknown	CONTACT:	Laura Batham (LA) 01822 813549		
Medium TREND: Expected to deteriorate Laura Batham (LA) 01822 813549 Medium TREND: Expected to deteriorate CONTACT: Laura Batham (LA) 01822 813549 MEDICAL PROPERTY: Laura Batham (LA) 01822 813549 MITE NAME: Tavistock Medium TREND: Expected to deteriorate CONDITION: Very bad Laura Batham (LA) 01822 813549 MITE NAME: Tavistock MESIGNATION: Conservation Area CONDITION: Very bad MULNERABILITY: High TREND: Unknown	SITE NAME:	North Tawton		
Medium TREND: Expected to deteriorate Laura Batham (LA) 01822 813549 Medium TREND: Expected to deteriorate CONTACT: Laura Batham (LA) 01822 813549 MEDICAL PROPERTY: CONSERVATION: CONSERVATION Area CONDITION: Very bad MULNERABILITY: High TREND: Expected to deteriorate CONTACT: Laura Batham (LA) 01822 813549 MITE NAME: Tavistock MESIGNATION: CONSERVATION Area CONDITION: Very bad MULNERABILITY: High TREND: Unknown	DESIGNATION:	Conservation Area	CONDITION:	Poor
CONTACT: Laura Batham (LA) 01822 813549 Designation: Conservation Area Condition: Very bad High TREND: Expected to deteriorate Laura Batham (LA) 01822 813549 Tavistock Designation: Conservation Area Condition: Very bad Tavistock Designation: Conservation Area Condition: Very bad Unknown	VULNERABILITY:			
DESIGNATION: Conservation Area CONDITION: Very bad AULINERABILITY: High TREND: Expected to deteriorate CONTACT: Laura Batham (LA) 01822 813549 Tavistock DESIGNATION: Conservation Area CONDITION: Very bad AULINERABILITY: High TREND: Unknown	CONTACT:			,
DESIGNATION: Conservation Area CONDITION: Very bad AULINERABILITY: High TREND: Expected to deteriorate CONTACT: Laura Batham (LA) 01822 813549 Tavistock DESIGNATION: Conservation Area CONDITION: Very bad AULINERABILITY: High TREND: Unknown	SITE NAME:	Okehampton		
High TREND: Expected to deteriorate Laura Batham (LA) 01822 813549 Tavistock DESIGNATION: Conservation Area CONDITION: Very bad AULIERABILITY: High TREND: Unknown		·	22117	Vany had
Laura Batham (LA) 01822 813549 Tavistock DESIGNATION: Conservation Area CONDITION: Very bad TULNERABILITY: High TREND: Unknown				•
DESIGNATION: Conservation Area condition: Very bad VULNERABILITY: High TREND: Unknown	VULNERABILITY:		I KEND:	Expected to deteriorate
DESIGNATION: Conservation Area condition: Very bad VULNERABILITY: High TREND: Unknown	SITE NAME:	Tavistock		
vulnerability: High trend: Unknown		Consequentian A		Vom Load
· ·	DESIGNATION:			,
CONTACT: Laura Batham (LA) 01822 813549	vulnerability: contact:	-	TREND:	UNKNOWN

- A Immediate risk of further rapid deterioration or loss of fabric; no solution agreed.

 B Immediate risk of further rapid deterioration or loss of fabric; solution agreed but not yet implemented.
- C Slow decay; no solution agreed.
- D Slow decay; solution agreed but not yet implemented.
- E Under repair or in fair to good repair, but no user identified; or under threat of vacancy with no obvious new user (applicable only to buildings capable of beneficial use).
- F Repair scheme in progress and (where applicable) end use or user identified; functionally redundant buildings with new use agreed but not yet implemented.

NOTE:
If the priority category
has changed since the 2009
register, the previous category
is given in brackets.

ABBREVIATIONS

ABBREVIATIONS
CA Conservation Area
LB/LBs Listed Building/s
NP National Park
RPG Registered Park and Garden
SM/SMS Scheduled Monument/s
UA Unitary Authority
WHS World Heritage Site

DORSET

HRISTCHLIRCH

CHRIST CHURCH			
SITE NAME:	Bowl barrow on East Parley Common 610m sou	uth west of Fi	r Grove Farm, Hurn
DESIGNATION:	Scheduled Monument (No. 29564)	CONDITION:	Extensive significant problems
			i.e. under plough, collapse
PRINCIPAL VULNERABILITY:	Extensive animal burrowing	TREND:	Declining
OWNERSHIP:	Private	CONTACT:	Shane Gould 0117 9750726
SITE NAME:	Two bowl barrows at Gibbet Firs, 950m south v	vest and 1080	m south west of Palmers Ford Works, Hurn
DESIGNATION:	Scheduled Monument (No. 29563)	CONDITION:	Generally unsatisfactory
			with major localised problems
PRINCIPAL VULNERABILITY:	Arable clipping	TREND:	with major localised problems Declining

EAST DORSET



Grotto 250 metres south west of St Giles House, Wimborne St Giles

DESIGNATION: Listed Building Grade II*, RPG II*

Very bad CONDITION: occupancy: Not applicable

C(C)PRIORITY: Private OWNERSHIP:

Grotto, circa 1751-53, located 250 metres to the south-east of the house, at the east end of a winding channel of water running westwards for 300 metres to the northern extremity of the lake (which lies 150 metres to the south of the house). One of several garden buildings situated in the C17 and C18 landscape.

Contact: Jenny Chesher 0117 975 0686



SITE NAME: St Giles House, Wimborne St Giles

DESIGNATION: Listed Building Grade I, RPG II* condition: Very bad

occupancy: Part occupied C(C)PRIORITY:

Private OWNERSHIP-

Country house. C17, C18 and C19, situated in a C17 and C18 park. Owner's family have lived in the Dower House since the Second World War when the main house was requisitioned and subsequently used as a school. House now largely unoccupied apart from one wing used as estate office. Discussions regarding future uses of the house and their funding are being resumed following inheritance by a new owner.

Contact: Jenny Chesher 0117 975 0686

Remains of medieval buildings, SITE NAME: Witchampton

DESIGNATION: Scheduled Monument

CONDITION: Poor

OCCUPANCY: Not applicable

C (C) PRIORITY: OWNERSHIP: Private

lie the ruins of a substantial domestic medieval building. It was used as an agricultural building in C19 but has since fallen into a state of disrepair. Scrub/vegetation clearance work has taken place in the past, but is now regenerating.

On the southern side of the village of Witchampton

Contact: Shane Gould 0117 975 0671

Length of deer park bank and ditch at Alderholt, A	Alderholt
--	-----------

DESIGNATION:	Scheduled Monument (No. DO812)	CONDITION:	Generally unsatisfactory
			with major localised problems
PRINCIPAL VULNERABILITY:	Extensive animal burrowing	TREND:	Declining
OWNERSHIP:	Private	CONTACT:	Shane Gould 0117 9750726

SITE NAME: Section of Roman Road 150m south of Park Farm Cottages, Colehill

DESIGNATION:	Scheduled Monument (No. 29586)	CONDITION:	Extensive significant problems
			i.e. under plough, collapse
PRINCIPAL VULNERABILITY:	Arable ploughing	TREND:	Unknown
OWNERSHIP:	Private	CONTACT:	Shane Gould 0117 9750726

PRIORITY (FOR BUILDINGS)

SITE NAME:

- A Immediate risk of further rapid deterioration or loss of fabric; no solution agreed.
- Immediate risk of further rapid deterioration or loss of fabric; solution agreed but not yet implemented.
- C Slow decay; no solution agreed.
- D Slow decay; solution agreed but not yet implemented.
- Under repair or in fair to good repair, but no user identified; or under threat of vacancy with no obvious new user (applicable only to buildings capable of beneficial use).
- F Repair scheme in progress Repair scheme in progress and (where applicable) end use or user identified; functionally redundant buildings with new use agreed but not yet implemented.

NOTE: If the priority category has changed since the 2009 register, the previous category is given in brackets.

ABBREVIATIONS

CA LB/LBs Conservation Area Conservation Area Listed Building/s National Park Registered Park and Garden Scheduled Monument/s Unitary Authority World Heritage Site NIP NP RPG SM/SMs UA WHS

SITE NAME:	Castle mound (or Castle Hill), Cranborne		
DESIGNATION:	Scheduled Monument (No. DO17)	CONDITION:	Generally unsatisfactory with major localised problems
PRINCIPAL VULNERABILITY:	Scrub / tree growth	TREND:	Declining
OWNERSHIP:	Private	CONTACT:	Shane Gould 0117 9750726
	D		
SITE NAME:	Barrows in and near St Giles Park, Edmonds	sham	
DESIGNATION:	Scheduled Monument (No. DO292)	CONDITION:	Generally unsatisfactory with major localised problems
PRINCIPAL VULNERABILITY:	Scrub / tree growth	TREND:	Declining
OWNERSHIP:	Private	CONTACT:	Shane Gould 0117 9750726
SITE NAME:	Bell barrow 500m north east of Beacon Far	m, Ferndown Tow	/n
DESIGNATION:	Scheduled Monument (No. 29552)	CONDITION:	Generally unsatisfactory
			with major localised problems
PRINCIPAL VULNERABILITY:	Extensive animal burrowing	TREND:	Declining
OWNERSHIP:	Private	CONTACT:	Shane Gould 0117 9750726
SITE NAME:	Bell barrow known as Belle Vue Barrow, and 250m north east of Hillamsland, Ferndown		
DESIGNATION:	Scheduled Monument (No. 29551)	CONDITION:	Generally unsatisfactory
			with major localised problems
PRINCIPAL VULNERABILITY:	Scrub / tree growth	TREND:	Unknown
OWNERSHIP:	Private	CONTACT:	Shane Gould 0117 9750726
SITE NAME:	Bowl barrow 250m west of Ferndown Uppe	er School, Ferndo	wn Town
DESIGNATION:	Scheduled Monument (No. 27477)	CONDITION:	Generally unsatisfactory
			with major localised problems
PRINCIPAL VULNERABILITY:	Deterioration – in need of management	TREND:	Declining C. LLOLLZ 0750734
OWNERSHIP:	Utility	CONTACT:	Shane Gould 0117 9750726
SITE NAME:	Barrow near Burtts Harley, Gussage All Sain	ts	
DESIGNATION:	Scheduled Monument (No. DO297)	CONDITION:	Extensive significant problems i.e. under plough, collapse
PRINCIPAL VULNERABILITY:	Arable ploughing	TREND:	Declining
OWNERSHIP:	Other	CONTACT:	Shane Gould 0117 9750726
SITE NAME:	Barrows at junction of parish boundaries, G	ussage All Saints	
DESIGNATION:	Scheduled Monument (No. DO301)	CONDITION:	Generally unsatisfactory with major localised problems
PRINCIPAL VULNERABILITY:	Arable clipping	TREND:	Declining Declining
OWNERSHIP:	Private	CONTACT:	Shane Gould 0117 9750726
SITE NAME:	Barrows in and near The Drive Plantation, G	Gussage All Saints	
DESIGNATION:	Scheduled Monument (No. DO298)	CONDITION:	Extensive significant problems
PRINICIPAL VI II NIEDARII ITV.	Arable ploughing	TRENID:	i.e. under plough, collapse
PRINCIPAL VULNERABILITY: OWNERSHIP:	Arable ploughing Other	TREND: CONTACT:	Declining Shane Gould 0117 9750726

- A Immediate risk of further rapid deterioration or loss of fabric; no solution agreed.

 Immediate risk of further rapid deterioration or loss of fabric; solution agreed but not yet implemented.
- C Slow decay; no solution agreed.
- D Slow decay; solution agreed but not yet implemented.
- E Under repair or in fair to good repair, but no user identified; or under threat of vacancy with no obvious new user (applicable only to buildings capable of beneficial use).
- F Repair scheme in progress and (where applicable) end use or user identified; functionally redundant buildings with new use agreed but not yet implemented.

SITE NAME:	Barrows on Wyke Down, Gussage All Saint	s	
DESIGNATION:	Scheduled Monument (No. DO299)	CONDITION:	Extensive significant problems
			i.e. under plough, collapse
PRINCIPAL VULNERABILITY:	Arable ploughing	TREND:	Declining
DWNERSHIP:	Other	CONTACT:	Shane Gould 0117 9750726
ITE NAME:	Part of Ackling Dyke (Roman road), includi	ng Roman road or	n Oakley Down, Gussage All Saints
DESIGNATION:	Scheduled Monument (No. DO311)	CONDITION:	Extensive significant problems i.e. under plough, collapse
PRINCIPAL VULNERABILITY:	Arable ploughing	TREND:	Declining
DWNERSHIP:	Other	CONTACT:	Shane Gould 0117 9750726
ITE NAME:	Barrow on Parsonage Hill, Gussage St Mich	ael	
DESIGNATION:	Scheduled Monument (No. DO293)	CONDITION:	Extensive significant problems i.e. under plough, collapse
PRINCIPAL VULNERABILITY:	Arable ploughing	TREND:	Declining
OWNERSHIP:	Other	CONTACT:	Shane Gould 0117 9750726
SITE NAME:	Earthworks on Gussage Down, Gussage St	Michael	
DESIGNATION:	Scheduled Monument (No. DO192)	CONDITION:	Extensive significant problems i.e. under plough, collapse
PRINCIPAL VULNERABILITY:	Arable ploughing	TREND:	Declining
DWNERSHIP:	Other	CONTACT:	Shane Gould 0117 9750726
SITE NAME:	Long mound 1500yds (1370m) east of High	ner Farm, Gussage	St Michael
DESIGNATION:	Scheduled Monument (No. DO294)	CONDITION:	Generally satisfactory but with significant localised problems
PRINCIPAL VULNERABILITY:	Arable ploughing	TREND:	Declining
DWNERSHIP:	Private	CONTACT:	Shane Gould 0117 9750726
SITE NAME:	Round barrows near Thickthorn Farm, Gus	sage St Michael	
DESIGNATION:	Scheduled Monument (No. DO356)	CONDITION:	Extensive significant problems i.e. under plough, collapse
PRINCIPAL VULNERABILITY:	Arable ploughing	TREND:	Declining
DWNERSHIP:	Private	CONTACT:	Shane Gould 0117 9750726
ITE NAME:	Two barrows near Ackling Dyke, Gussage S	t Michael	
DESIGNATION:	Scheduled Monument (No. DO296)	CONDITION:	Extensive significant problems i.e. under plough, collapse
PRINCIPAL VULNERABILITY:	Arable ploughing	TREND:	Declining
OWNERSHIP:	Other	CONTACT:	Shane Gould 0117 9750726
SITE NAME:	Two long barrows on Gussage Hill, Gussage	e St Michael	
DESIGNATION:	Scheduled Monument (No. DO7778)	CONDITION:	Generally satisfactory
			but with significant localised problems
	Arable clipping	TREND:	but with significant localised problems Declining
PRINCIPAL VULNERABILITY: OWNERSHIP:	Arable clipping Other	TREND: CONTACT:	but with significant localised problems Declining Shane Gould 0117 9750726

- A Immediate risk of further rapid deterioration or loss of fabric; no solution agreed.

 B Immediate risk of further rapid deterioration or loss of fabric; solution agreed but not yet implemented.
- C Slow decay; no solution agreed.
- D Slow decay; solution agreed but not yet implemented.
- E Under repair or in fair to good repair, but no user identified; or under threat of vacancy with no obvious new user (applicable only to buildings capable of beneficial use).

ITE NAME:	Two round barrows on Gussage Down, Gu	ıssage St Michael	
DESIGNATION:	Scheduled Monument (No. DO193)	CONDITION:	Extensive significant problems i.e. under plough, collapse
RINCIPAL VULNERABILITY:	Arable ploughing	TREND:	Declining
DWNERSHIP:	Private	CONTACT:	Shane Gould 0117 9750726
TE NAME:	Round barrow north west of High Lea Far	m, Hinton Martell	
designation:	Scheduled Monument (No. DO606)	CONDITION:	Extensive significant problems i.e. under plough, collapse
RINCIPAL VULNERABILITY:	Arable ploughing	TREND:	Declining
DWNERSHIP:	Other	CONTACT:	Shane Gould 0117 9750726
TE NAME:	Bowl barrow on Summerlug Hill 250m sou	th of Mannington	Farm, Holt
designation:	Scheduled Monument (No. 29596)	CONDITION:	Generally unsatisfactory with major localised problems
RINCIPAL VULNERABILITY:	Scrub / tree growth	TREND:	Declining
DWNERSHIP:	Private	CONTACT:	Shane Gould 0117 9750726
ITE NAME:	Bull Barrow on Holt Heath, Holt		
DESIGNATION:	Scheduled Monument (No. 29595)	CONDITION:	Generally unsatisfactory with major localised problems
RINCIPAL VULNERABILITY:	Scrub / tree growth	TREND:	Declining
	-		9
OWNERSHIP:	Private	CONTACT:	Shane Gould 0117 9750726
OWNERSHIP: ITE NAME:	Private Bowl barrow cemetery and a cross dyke o		
ITE NAME:	Bowl barrow cemetery and a cross dyke o	n Horton Commo	on 800m south of Bridge Farm, Hortor Generally unsatisfactory
ITE NAME: DESIGNATION:	Bowl barrow cemetery and a cross dyke o Scheduled Monument (No. 29597)	n Horton Commo	on 800m south of Bridge Farm, Hortor Generally unsatisfactory with major localised problems
ITE NAME: DESIGNATION: RINCIPAL VULNERABILITY:	Bowl barrow cemetery and a cross dyke o Scheduled Monument (No. 29597) Scrub / tree growth	CONDITION: TREND: CONTACT:	on 800m south of Bridge Farm, Horton Generally unsatisfactory with major localised problems Unknown Shane Gould 0117 9750726
ITE NAME: DESIGNATION: RINCIPAL VULNERABILITY: DWNERSHIP:	Bowl barrow cemetery and a cross dyke of Scheduled Monument (No. 29597) Scrub / tree growth Private	CONDITION: TREND: CONTACT:	on 800m south of Bridge Farm, Horton Generally unsatisfactory with major localised problems Unknown Shane Gould 0117 9750726
ITE NAME: DESIGNATION: RINCIPAL VULNERABILITY: DWNERSHIP: ITE NAME:	Bowl barrow cemetery and a cross dyke of Scheduled Monument (No. 29597) Scrub / tree growth Private Bowl barrow 250m north west of Veiny Ch	CONDITION: TREND: CONTACT:	on 800m south of Bridge Farm, Horton Generally unsatisfactory with major localised problems Unknown Shane Gould 0117 9750726 Crichel Extensive significant problems
ITE NAME: DESIGNATION: RINCIPAL VULNERABILITY: DWYNERSHIP: ITE NAME: DESIGNATION:	Bowl barrow cemetery and a cross dyke of Scheduled Monument (No. 29597) Scrub / tree growth Private Bowl barrow 250m north west of Veiny Characters of Scheduled Monument (No. 27468)	CONDITION: TREND: CONTACT: neese Pond, Long (on 800m south of Bridge Farm, Horton Generally unsatisfactory with major localised problems Unknown Shane Gould 0117 9750726 Crichel Extensive significant problems i.e. under plough, collapse
ITE NAME: DESIGNATION: RINCIPAL VULNERABILITY: DWNERSHIP: ITE NAME: DESIGNATION: RINCIPAL VULNERABILITY:	Bowl barrow cemetery and a cross dyke of Scheduled Monument (No. 29597) Scrub / tree growth Private Bowl barrow 250m north west of Veiny Characters of Scheduled Monument (No. 27468) Arable ploughing	CONDITION: TREND: CONTACT: CONDITION: TREND: CONTACT:	Generally unsatisfactory with major localised problems Unknown Shane Gould 0117 9750726 Crichel Extensive significant problems i.e. under plough, collapse Declining Shane Gould 0117 9750726
ITE NAME: DESIGNATION: RINCIPAL VULNERABILITY: DWNERSHIP: ITE NAME: DESIGNATION: RINCIPAL VULNERABILITY: DWNERSHIP:	Bowl barrow cemetery and a cross dyke of Scheduled Monument (No. 29597) Scrub / tree growth Private Bowl barrow 250m north west of Veiny Chascheduled Monument (No. 27468) Arable ploughing Other	CONDITION: TREND: CONTACT: CONDITION: TREND: CONTACT:	on 800m south of Bridge Farm, Horton Generally unsatisfactory with major localised problems Unknown Shane Gould 0117 9750726 Crichel Extensive significant problems i.e. under plough, collapse Declining Shane Gould 0117 9750726 heese Pond, Long Crichel Extensive significant problems
ITE NAME: DESIGNATION: RINCIPAL VULNERABILITY: DWNERSHIP: ITE NAME: DESIGNATION: RINCIPAL VULNERABILITY: DWNERSHIP: ITE NAME:	Bowl barrow cemetery and a cross dyke of Scheduled Monument (No. 29597) Scrub / tree growth Private Bowl barrow 250m north west of Veiny Character (No. 27468) Arable ploughing Other Disc barrow and a bowl barrow 640m source.	CONDITION: TREND: CONTACT: CONDITION: TREND: CONTACT: TREND: CONTACT:	on 800m south of Bridge Farm, Horton Generally unsatisfactory with major localised problems Unknown Shane Gould 0117 9750726 Crichel Extensive significant problems i.e. under plough, collapse Declining Shane Gould 0117 9750726 heese Pond, Long Crichel
ITE NAME: DESIGNATION: RINCIPAL VULNERABILITY: DWNERSHIP: ITE NAME: DESIGNATION: ITE NAME: DWNERSHIP: ITE NAME: DWNERSHIP: ITE NAME: DESIGNATION:	Bowl barrow cemetery and a cross dyke of Scheduled Monument (No. 29597) Scrub / tree growth Private Bowl barrow 250m north west of Veiny Charable ploughing Other Disc barrow and a bowl barrow 640m sour Scheduled Monument (No. 33555)	CONDITION: TREND: CONTACT: CONDITION: TREND: CONDITION: TREND: CONTACT: CONTACT:	on 800m south of Bridge Farm, Horton Generally unsatisfactory with major localised problems Unknown Shane Gould 0117 9750726 Crichel Extensive significant problems i.e. under plough, collapse Declining Shane Gould 0117 9750726 heese Pond, Long Crichel Extensive significant problems i.e. under plough, collapse
ITE NAME: DESIGNATION: RINCIPAL VULNERABILITY: DWNERSHIP: ITE NAME: DESIGNATION: ITE NAME: DWNERSHIP: ITE NAME: DESIGNATION: RINCIPAL VULNERABILITY: DESIGNATION:	Bowl barrow cemetery and a cross dyke of Scheduled Monument (No. 29597) Scrub / tree growth Private Bowl barrow 250m north west of Veiny Charable ploughing Other Disc barrow and a bowl barrow 640m sour Scheduled Monument (No. 33555) Arable ploughing	CONDITION: TREND: CONTACT: CONTACT: TREND: CONTACT: TREND: CONTACT: TREND: CONDITION: TREND: CONDITION: TREND: CONDITION:	on 800m south of Bridge Farm, Horton Generally unsatisfactory with major localised problems Unknown Shane Gould 0117 9750726 Crichel Extensive significant problems i.e. under plough, collapse Declining Shane Gould 0117 9750726 heese Pond, Long Crichel Extensive significant problems i.e. under plough, collapse Declining Shane Gould 0117 9750726
ITE NAME: DESIGNATION: RINCIPAL VULNERABILITY: DWNERSHIP: ITE NAME: DESIGNATION: RINCIPAL VULNERABILITY: DWNERSHIP: ITE NAME: DESIGNATION: RINCIPAL VULNERABILITY: DWNERSHIP:	Bowl barrow cemetery and a cross dyke of Scheduled Monument (No. 29597) Scrub / tree growth Private Bowl barrow 250m north west of Veiny Chascheduled Monument (No. 27468) Arable ploughing Other Disc barrow and a bowl barrow 640m sout Scheduled Monument (No. 33555) Arable ploughing Private	CONDITION: TREND: CONTACT: CONTACT: TREND: CONTACT: TREND: CONTACT: TREND: CONDITION: TREND: CONDITION: TREND: CONDITION:	on 800m south of Bridge Farm, Horton Generally unsatisfactory with major localised problems Unknown Shane Gould 0117 9750726 Crichel Extensive significant problems i.e. under plough, collapse Declining Shane Gould 0117 9750726 heese Pond, Long Crichel Extensive significant problems i.e. under plough, collapse Declining Shane Gould 0117 9750726 crichel Extensive significant problems i.e. under plough, collapse Declining Shane Gould 0117 9750726
ITE NAME: DESIGNATION: RINCIPAL VULNERABILITY: DWNERSHIP: ITE NAME: DESIGNATION: ITE NAME: DESIGNATION: RINCIPAL VULNERABILITY: DWNERSHIP: DWNERSHIP: DWNERSHIP: DWNERSHIP:	Bowl barrow cemetery and a cross dyke of Scheduled Monument (No. 29597) Scrub / tree growth Private Bowl barrow 250m north west of Veiny Chaste Scheduled Monument (No. 27468) Arable ploughing Other Disc barrow and a bowl barrow 640m sour Scheduled Monument (No. 33555) Arable ploughing Private Two bowl barrows 165m west of Veiny Chaste Scheduled Monument (No. 33555)	CONDITION: TREND: CONTACT: CONTACT: TREND: CONTACT: TREND: CONTACT: th west of Veiny C CONDITION: TREND: CONTACT:	on 800m south of Bridge Farm, Horton Generally unsatisfactory with major localised problems Unknown Shane Gould 0117 9750726 Crichel Extensive significant problems i.e. under plough, collapse Declining Shane Gould 0117 9750726 heese Pond, Long Crichel Extensive significant problems i.e. under plough, collapse Declining Shane Gould 0117 9750726

- A Immediate risk of further rapid deterioration or loss of fabric; no solution agreed.

 B Immediate risk of further rapid deterioration or loss of fabric; solution agreed but not yet implemented.
- C Slow decay; no solution agreed.
- D Slow decay; solution agreed but not yet implemented.
- E Under repair or in fair to good repair, but no user identified; or under threat of vacancy with no obvious new user (applicable only to buildings capable of beneficial use).
- F Repair scheme in progress and (where applicable) end use or user identified; functionally redundant buildings with new use agreed but not yet implemented.

SITE NAME:	Bradford Barrow, Pamphill		
DESIGNATION:	Scheduled Monument (No. DO103)	CONDITION:	Generally satisfactory but with significant localised problems
PRINCIPAL VULNERABILITY:	Scrub / tree growth	TREND:	Declining
OWNERSHIP:	Private	CONTACT:	Shane Gould 0117 9750726
SITE NAME:	A linear earthwork north east of West Wo	odyates Manor: pa	rt of the 'Bokerley Line', Pentridge
DESIGNATION:	Scheduled Monument (No. 25620)	CONDITION:	Extensive significant problems i.e. under plough, collapse
PRINCIPAL VULNERABILITY:	Arable ploughing	TREND:	Unknown
OWNERSHIP:	Private	CONTACT:	Shane Gould 0117 9750726
SITE NAME:	Barrow west of village, Pentridge		
DESIGNATION:	Scheduled Monument (No. DO305)	CONDITION:	Extensive significant problems i.e. under plough, collapse
PRINCIPAL VULNERABILITY:	Arable ploughing	TREND:	Declining
OWNERSHIP:	Other	CONTACT:	Shane Gould 0117 9750726
SITE NAME:	Barrows in Salisbury Plantation, Pentridge		
DESIGNATION:	Scheduled Monument (No. DO359)	CONDITION:	Generally unsatisfactory with major localised problems
PRINCIPAL VULNERABILITY:	Arable clipping	TREND:	Declining
OWNERSHIP:	Other	CONTACT:	Shane Gould 0117 9750726
SITE NAME:	Celtic fields on Pentridge Down, Pentridge		
DESIGNATION:	Scheduled Monument (No. DO307)	CONDITION:	Generally unsatisfactory with major localised problems
PRINCIPAL VULNERABILITY:	Arable clipping	TREND:	Declining
OWNERSHIP:	Other	CONTACT:	Shane Gould 0117 9750726
SITE NAME:	Long barrows and group of round barrows	on Bokerly Dowr	n, Pentridge
DESIGNATION:	Scheduled Monument (No. DO 144)	CONDITION:	Extensive significant problems i.e. under plough, collapse
PRINCIPAL VULNERABILITY:	Arable ploughing	TREND:	Declining
OWNERSHIP:	Other	CONTACT:	Shane Gould 0117 9750726
SITE NAME:	Part of Dorset Cursus, Pentridge		
	_		Established in 10
DECICNIATION!	Scheduled Monument (No. DO303)	CONDITION:	Extensive significant problems i.e. under plough, collapse
	A 11 1 1:		
PRINCIPAL VULNERABILITY:	Arable ploughing	TREND:	Declining
PRINCIPAL VULNERABILITY:	Arable ploughing Other	TREND: CONTACT:	Shane Gould 0117 9750726
PRINCIPAL VULNERABILITY: OWNERSHIP:			9
PRINCIPAL VULNERABILITY: OWNERSHIP: SITE NAME:	Other		Shane Gould 0117 9750726 Extensive significant problems
DESIGNATION: PRINCIPAL VULNERABILITY: OWNERSHIP: SITE NAME: DESIGNATION: PRINCIPAL VULNERABILITY:	Other Roman fort at Crab Farm, Shapwick	CONTACT:	Shane Gould 0117 9750726

- A Immediate risk of further rapid deterioration or loss of fabric; no solution agreed.

 B Immediate risk of further rapid deterioration or loss of fabric; solution agreed but not yet implemented.
- C Slow decay; no solution agreed.
- D Slow decay; solution agreed but not yet implemented.
- E Under repair or in fair to good repair, but no user identified; or under threat of vacancy with no obvious new user (applicable only to buildings capable of beneficial use).

SITE NAME:	Camp in Mistlebury Wood, Sixpenny Handle	еу	
DESIGNATION:	Scheduled Monument (No. DO668)	CONDITION:	Generally unsatisfactory with major localised problems
PRINCIPAL VULNERABILITY:	Extensive animal burrowing	TREND:	Declining
OWNERSHIP:	Other	CONTACT:	Shane Gould 0117 9750726
ITE NAME:	Enclosure south of Humby's Stock Coppice	e, Sixpenny Handle	у
DESIGNATION:	Scheduled Monument (No. DO785)	CONDITION:	Extensive significant problems i.e. under plough, collapse
PRINCIPAL VULNERABILITY:	Arable ploughing	TREND:	Declining
OWNERSHIP:	Other	CONTACT:	Shane Gould 0117 9750726
ITE NAME:	Three bowl barrows in Avon Heath Country of Matcham's House, St Leonards and St Ive		and one 700m north west
DESIGNATION:	Scheduled Monument (No. 29567)	CONDITION:	Generally unsatisfactory with major localised problems
PRINCIPAL VULNERABILITY:	Scrub / tree growth	TREND:	Declining
DWNERSHIP:	Local Authority	CONTACT:	Shane Gould 0117 9750726
SITE NAME:	Stephen's Castle, a bowl barrow 720m east	of Eastworth Far	m,Verwood
DESIGNATION:	Scheduled Monument (No. 35388)	CONDITION:	Generally unsatisfactory
	2.1.2.2.1.3.1.3.1.5.1.5 (. 1.5.3.3.3.6.6)	CO. LOTTION.	with major localised problems
PRINCIPAL VULNERABILITY:	Forestry	TREND:	Declining
DWNERSHIP:	Local Authority	CONTACT:	Shane Gould 0117 9750726
SITE NAME:	Mag's Barrow, West Parley		
DESIGNATION:	Scheduled Monument (No. 27480)	CONDITION:	Generally satisfactory but with significant localised problems
	Scrub / tree growth	TREND:	Stable
'KINCIPAL VULNERABILITY:			
	Private	CONTACT:	Shane Gould 0117 9750726
OWNERSHIP:	-	CONTACT:	
OWNERSHIP: SITE NAME:	Private	CONTACT:	
DWNERSHIP: SITE NAME: DESIGNATION:	Private Parley Barrow, a bowl barrow on the corne	contact: er of Ellesfield Dri	ve and Druid's Close, West Parley Generally unsatisfactory
DWNERSHIP: SITE NAME: DESIGNATION: PRINCIPAL VULNERABILITY:	Parley Barrow, a bowl barrow on the corner Scheduled Monument (No. 27478)	CONTACT: er of Ellesfield Dri CONDITION:	ve and Druid's Close, West Parley Generally unsatisfactory with major localised problems
OWNERSHIP: SITE NAME: DESIGNATION: PRINCIPAL VULNERABILITY: OWNERSHIP:	Private Parley Barrow, a bowl barrow on the corne Scheduled Monument (No. 27478) Extensive animal burrowing	CONTACT: er of Ellesfield Dri CONDITION: TREND: CONTACT:	we and Druid's Close, West Parley Generally unsatisfactory with major localised problems Declining Shane Gould 0117 9750726
OWNERSHIP: SITE NAME: DESIGNATION: PRINCIPAL VULNERABILITY: OWNERSHIP: SITE NAME:	Parley Barrow, a bowl barrow on the corner Scheduled Monument (No. 27478) Extensive animal burrowing Private	CONTACT: er of Ellesfield Dri CONDITION: TREND: CONTACT:	we and Druid's Close, West Parley Generally unsatisfactory with major localised problems Declining Shane Gould 0117 9750726 iles Extensive significant problems
DWNERSHIP: DESIGNATION: PRINCIPAL VULNERABILITY: DWNERSHIP: DITE NAME: DESIGNATION:	Parley Barrow, a bowl barrow on the corner Scheduled Monument (No. 27478) Extensive animal burrowing Private Barrow 30yds (27m) east of Dorset Cursus	CONTACT: er of Ellesfield Dri CONDITION: TREND: CONTACT:	we and Druid's Close, West Parley Generally unsatisfactory with major localised problems Declining Shane Gould 0117 9750726
OWNERSHIP: SITE NAME: DESIGNATION: PRINCIPAL VULNERABILITY: OWNERSHIP: SITE NAME: DESIGNATION: PRINCIPAL VULNERABILITY:	Parley Barrow, a bowl barrow on the corner Scheduled Monument (No. 27478) Extensive animal burrowing Private Barrow 30yds (27m) east of Dorset Cursus Scheduled Monument (No. DO304)	CONTACT: er of Ellesfield Dri CONDITION: TREND: CONTACT: s, Wimborne St G CONDITION:	we and Druid's Close, West Parley Generally unsatisfactory with major localised problems Declining Shane Gould 0117 9750726 iles Extensive significant problems i.e. under plough, collapse
PRINCIPAL VULNERABILITY: OWNERSHIP: SITE NAME: DESIGNATION: PRINCIPAL VULNERABILITY: OWNERSHIP: DESIGNATION: PRINCIPAL VULNERABILITY: OWNERSHIP: SITE NAME: OWNERSHIP:	Parley Barrow, a bowl barrow on the corner Scheduled Monument (No. 27478) Extensive animal burrowing Private Barrow 30yds (27m) east of Dorset Cursus Scheduled Monument (No. DO304) Arable ploughing	CONTACT: er of Ellesfield Dri CONDITION: TREND: CONTACT: s, Wimborne St G CONDITION: TREND: CONTACT:	we and Druid's Close, West Parley Generally unsatisfactory with major localised problems Declining Shane Gould 0117 9750726 iles Extensive significant problems i.e. under plough, collapse Declining
OWNERSHIP: SITE NAME: DESIGNATION: PRINCIPAL VULNERABILITY: OWNERSHIP: DESIGNATION: PRINCIPAL VULNERABILITY: OWNERSHIP:	Parley Barrow, a bowl barrow on the corner Scheduled Monument (No. 27478) Extensive animal burrowing Private Barrow 30yds (27m) east of Dorset Cursus Scheduled Monument (No. DO304) Arable ploughing Other	CONTACT: er of Ellesfield Dri CONDITION: TREND: CONTACT: s, Wimborne St G CONDITION: TREND: CONTACT:	we and Druid's Close, West Parley Generally unsatisfactory with major localised problems Declining Shane Gould 0117 9750726 Siles Extensive significant problems i.e. under plough, collapse Declining Shane Gould 0117 9750726 Generally unsatisfactory
OWNERSHIP: SITE NAME: DESIGNATION: PRINCIPAL VULNERABILITY: OWNERSHIP: DESIGNATION: PRINCIPAL VULNERABILITY: OWNERSHIP: SITE NAME:	Parley Barrow, a bowl barrow on the corner Scheduled Monument (No. 27478) Extensive animal burrowing Private Barrow 30yds (27m) east of Dorset Cursus Scheduled Monument (No. DO304) Arable ploughing Other Barrows near Dorset Cursus, Wimborne Scheduled Monument Cursus, Wimborne Curs	CONTACT: er of Ellesfield Dri CONDITION: TREND: CONTACT: s, Wimborne St G CONDITION: TREND: CONTACT:	Generally unsatisfactory with major localised problems Declining Shane Gould 0117 9750726 Extensive significant problems i.e. under plough, collapse Declining Shane Gould 0117 9750726

- A Immediate risk of further rapid deterioration or loss of fabric; no solution agreed.

 B Immediate risk of further rapid deterioration or loss of fabric; solution agreed but not yet implemented.
- C Slow decay; no solution agreed.
- D Slow decay; solution agreed but not yet implemented.
- E Under repair or in fair to good repair, but no user identified; or under threat of vacancy with no obvious new user (applicable only to buildings capable of beneficial use).
- F Repair scheme in progress and (where applicable) end use or user identified; functionally redundant buildings with new use agreed but not yet implemented.

SITE NAME:	Barrows north of St Giles Park, Wimborne	St Giles	
DESIGNATION:	Scheduled Monument (No. DO290)	CONDITION:	Generally satisfactory
			but with significant localised problems
PRINCIPAL VULNERABILITY:	Scrub / tree growth	TREND:	Declining
OWNERSHIP:	Private	CONTACT:	Shane Gould 0117 9750726
SITE NAME:	Camp at Nine Yews, Wimborne St Giles		
DESIGNATION:	Scheduled Monument (No. DO672)	CONDITION:	Extensive significant problems i.e. under plough, collapse
PRINCIPAL VULNERABILITY:	Arable ploughing	TREND:	Declining
OWNERSHIP:	Other	CONTACT:	Shane Gould 0117 9750726
SITE NAME:	Parts of Dorset Cursus on Bottlebush Dow	n,Wimborne St (Giles
DESIGNATION:	Scheduled Monument (No. DO310)	CONDITION:	Extensive significant problems i.e. under plough, collapse
PRINCIPAL VULNERABILITY:	Arable ploughing	TREND:	Declining
OWNERSHIP:	Other	CONTACT:	Shane Gould 0117 9750726
SITE NAME:	Round barrow cemetery and two associate associated with the Knowlton Circles, Wim		m west of Wimborne Lodge,
DESIGNATION:	Scheduled Monument (No. 35210)	CONDITION:	Extensive significant problems i.e. under plough, collapse
PRINCIPAL VULNERABILITY:	Arable ploughing	TREND:	Declining
OWNERSHIP:	Private	CONTACT:	Shane Gould 0117 9750726
SITE NAME:	Two round barrows south of Cranborne Fa	rm,Wimborne St	Giles
DESIGNATION:	Scheduled Monument (No. DO673)	CONDITION:	Generally unsatisfactory with major localised problems
PRINCIPAL VULNERABILITY:	Arable clipping	TREND:	Declining
OWNERSHIP:	Other	CONTACT:	Shane Gould 0117 9750726
SITE NAME:	Bowl barrow 250m north east of Monmout	:h's Ash Farm, Wo	odlands
DESIGNATION:	Scheduled Monument (No. 29565)	CONDITION:	Generally unsatisfactory with major localised problems
PRINCIPAL VULNERABILITY:	Mineral extraction / related subsidence	TREND:	Declining
OWNERSHIP:	Private	CONTACT:	Shane Gould 0117 9750726
TITE NIAME.	Group of henge monuments, an associated group of round barrows, a Saxon cemetery, and a Norman church at Knowlton, Woodlands		
DITE INAUTE:	a Saxon cemetery, and a Norman church at	Kilowitoli, vvood	
	a Saxon cemetery, and a Norman church at Scheduled Monument (No. 35209)	CONDITION:	Extensive significant problems i.e. under plough, collapse
designation:	,		Extensive significant problems
DESIGNATION: PRINCIPAL VULNERABILITY:	Scheduled Monument (No. 35209)	CONDITION:	Extensive significant problems i.e. under plough, collapse
SITE NAME: DESIGNATION: PRINCIPAL VULNERABILITY: OWNERSHIP: SITE NAME:	Scheduled Monument (No. 35209) Arable ploughing	CONDITION: TREND: CONTACT:	Extensive significant problems i.e. under plough, collapse Declining Shane Gould 0117 9750726
DESIGNATION: PRINCIPAL VULNERABILITY: DWNERSHIP: SITE NAME:	Scheduled Monument (No. 35209) Arable ploughing Private	CONDITION: TREND: CONTACT:	Extensive significant problems i.e. under plough, collapse Declining Shane Gould 0117 9750726
DESIGNATION: PRINCIPAL VULNERABILITY: OWNERSHIP:	Scheduled Monument (No. 35209) Arable ploughing Private Round barrow cemetery south of New Bar	CONDITION: TREND: CONTACT: n Farm, associated	Extensive significant problems i.e. under plough, collapse Declining Shane Gould 0117 9750726 d with the Knowlton Circles, Woodlands Extensive significant problems

- A Immediate risk of further rapid deterioration or loss of fabric; no solution agreed.

 B Immediate risk of further rapid deterioration or loss of fabric; solution agreed but not yet implemented.
- C Slow decay; no solution agreed.
- D Slow decay; solution agreed but not yet implemented.
- E Under repair or in fair to good repair, but no user identified; or under threat of vacancy with no obvious new user (applicable only to buildings capable of beneficial use).
- F Repair scheme in progress and (where applicable) end use or user identified; functionally redundant buildings with new use agreed but not yet implemented.

CA LB/LBs NP RPG SM/SMs UA WHS



St Giles' House, SITE NAME: Wimborne St Giles

DESIGNATION: Registered Park and Garden Grade II*,

also CA, 7 LBs , 12 SMs

CONDITION: Extensive significant problems

VULNERABILITY: Medium Declining

ownership: Private, single owner

Extensive C18 landscape park and pleasure grounds with follies, a grotto, a serpentine lake and a striking beech avenue. The main house and the shell grotto are at risk. The structural elements of the park design survive in moderate condition but the majority of the park is in arable cultivation.

Contact: Kim Auston 0117 975 0696

SITE NAME:	Brog Street/Sleight Lane, Corfe Mullen		
DESIGNATION:	Conservation Area	CONDITION:	At risk
VULNERABILITY:	Unknown	TREND:	Deteriorating
CONTACT:	Ray Bird (LA) 01202 886201		
SITE NAME:	Wimborne Minster		
DESIGNATION:	Conservation Area	CONDITION:	At risk
VULNERABILITY:	Unknown	TREND:	Deteriorating
CONTACT:	Ray Bird (LA) 01202 886201		

NORTH DORSET



Sturminster Newton Castle SITE NAME: Sturminster Newton

DESIGNATION: Scheduled Monument condition: Very bad

OCCUPANCY: Not applicable C (C) PRIORITY:

Private OWNERSHIP:

The ruins of C14 stone built manor house stand within Sturminster Newton Castle, a probable Iron Age promontory fort overlooking the River Stour. Upstanding remains in very precarious position and considerable amount of consolidation work is urgently required to avoid significant areas of collapse. EH architectural survey team has recorded the structure. EH is in discussion with owner over condition of monument.

Contact: Shane Gould 0117 975 0671



Barn and outbuilding range, SITE NAME: Tarrant Abbey Farm, Tarrant Crawford

DESIGNATION: Listed Building Grade II*, SM

Very bad occupancy: Not applicable

C(C)PRIORITY: Private OWNERSHIP:

C15 barn with C18 outbuildings and alterations. No longer in agricultural use. The northernmost two bays of the roof have now wholly collapsed, there is scaffolding supporting the structure and the fallen debris appear to have been cleared. The wall tops exposed by the collapse appear to have been capped within the recent past.

Contact: Shane Gould 0117 975 0671



SITE NAME: Manor Farm barn. Winterborne Clenston

DESIGNATION: Listed Building Grade I, SM

Very bad CONDITION:

occupancy: Not applicable C(C)Private

Huge late C16 tithe barn part used for storage. In a poor to fair condition. The hammer beam roof may have been reused from a monastic building at Milton Abbey. Partial roof collapse has resulted in English Heritage funding the erection of scaffolding as a temporary roof support.

Contact: Shane Gould 0117 975 0671

SITE NAME:	Linear boundary 870m south west of Spring Far	m, Ashmore	
DESIGNATION:	Scheduled Monument (No. 33567)	CONDITION:	Extensive significant problems
			i.e. under plough, collapse
PRINCIPAL VULNERABILITY:	Arable ploughing	TREND:	Declining
OWNERSHIP:	Private	CONTACT:	Shane Gould 0117 9750726

PRIORITY (FOR BUILDINGS)

- Immediate risk of further rapid deterioration or loss of fabric; no solution agreed.
- Immediate risk of further rapid deterioration or loss of fabric; solution agreed but not yet implemented.
- C Slow decay; no solution agreed.
- D Slow decay; solution agreed but not yet implemented.
- Under repair or in fair to good repair, but no user identified; or under threat of vacancy with no obvious new user (applicable only to buildings capable of beneficial use).
- Repair scheme in progress Repair scheme in progress and (where applicable) end use or user identified; functionally redundant buildings with new use agreed but not yet implemented.

NOTE:

If the priority category has changed since the 2009 register, the previous category is given in brackets.

ABBREVIATIONS

CA LB/LBs Conservation Area Conservation Area Listed Building/s National Park Registered Park and Garden Scheduled Monument/s Unitary Authority World Heritage Site NIP RPG SM/SMs UA WHS

SITE NAME:	Linear boundary and section of Roman road	, 550m south eas	st of Ashmore Farm, Ashmore
DESIGNATION:	Scheduled Monument (No. 33566)	CONDITION:	Extensive significant problems i.e. under plough, collapse
PRINCIPAL VULNERABILITY:	Arable ploughing	TREND:	Declining
OWNERSHIP:	Private	CONTACT:	Shane Gould 0117 9750726
SITE NAME:	St Leonard's Chapel, Blandford Forum		
DESIGNATION:	Scheduled Monument (No. DO152)	CONDITION:	Generally satisfactory but with significant localised problems
PRINCIPAL VULNERABILITY:	Deterioration – in need of management	TREND:	Declining
OWNERSHIP:	Private	CONTACT:	Shane Gould 0117 9750726
SITE NAME:	Field system in Old Park, Bryanston		
DESIGNATION:	Scheduled Monument (No. DO757)	CONDITION:	Extensive significant problems i.e. under plough, collapse
PRINCIPAL VULNERABILITY:	Arable ploughing	TREND:	Declining
OWNERSHIP:	Other	CONTACT:	Shane Gould 0117 9750726
SITE NAME:	Bowl barrow 1020m south east of Chariswo	orth Cottages, Cl	narlton Marshall
designation:	Scheduled Monument (No. 27387)	CONDITION:	Generally unsatisfactory with major localised problems
PRINCIPAL VULNERABILITY:	Arable clipping	TREND:	Declining
OWNERSHIP:	Other	CONTACT:	Shane Gould 0117 9750726
SITE NAME:	Bowl barrow 350m south of Gorcombe Fari	m, Charlton Mars	shall
DESIGNATION:	Scheduled Monument (No. 27389)	CONDITION:	Extensive significant problems i.e. under plough, collapse
PRINCIPAL VULNERABILITY:	Arable ploughing	TREND:	Declining
OWNERSHIP:	Other	CONTACT:	Shane Gould 0117 9750726
SITE NAME:	Bowl barrow 500m south west of Gorcomb	e Farm, Charltor	n Marshall
DESIGNATION:	Scheduled Monument (No. 27388)	CONDITION:	Extensive significant problems i.e. under plough, collapse
PRINCIPAL VULNERABILITY:	Arable ploughing	TREND:	Declining
OWNERSHIP:	Other	CONTACT:	Shane Gould 0117 9750726
SITE NAME:	Bowl barrow 650m south west of Gorcomb	e Farm, Charltor	n Marshall
DESIGNATION:	Scheduled Monument (No. 27390)	CONDITION:	Extensive significant problems
			i.e. under plough, collapse
PRINCIPAL VULNERABILITY:	Arable ploughing	TREND:	Declining
OWNERSHIP:	Other	CONTACT:	Shane Gould 0117 9750726
SITE NAME:	Long barrow 360m SSW of Chettle House,	Chettle	
DESIGNATION:	Scheduled Monument (No. 27367)	CONDITION:	Generally unsatisfactory with major localised problems
PRINCIPAL VULNERABILITY:	Arable clipping	TREND:	Declining
OWNERSHIP:	Other	CONTACT:	Shane Gould 0117 9750726

- A Immediate risk of further rapid deterioration or loss of fabric; no solution agreed.

 B Immediate risk of further rapid deterioration or loss of fabric; solution agreed but not yet implemented.
- C Slow decay; no solution agreed.
- D Slow decay; solution agreed but not yet implemented.
- E Under repair or in fair to good repair, but no user identified; or under threat of vacancy with no obvious new user (applicable only to buildings capable of beneficial use).
- F Repair scheme in progress and (where applicable) end use or user identified; functionally redundant buildings with new use agreed but not yet implemented.

Deterioration — in need of management TREND Declining CONTROL Shane Gould 0117 9750726 Bowlesien Private Bowl barrow known as Folly Barrow, Iwerne Minster BESCHARION Scheduled Monument (No. 33558) CONDITION Generally unsatisfactory with major localised problems Declining Declining Private CONTROL CONTROL Shane Gould 0117 9750726 BOWLDSTANDER BOWLDSTANDER PRIVATE BOWLDSTANDER PRIVATE CONTROL Shane Gould 0117 9750726 BOWLDSTANDER BOWLDSTANDER PRIVATE BOWLDSTANDER BOWLDSTANDER PRIVATE BOWLDSTANDER PRIVATE BOWLDSTANDER BOWLDSTANDER PRIVATE BOWLDSTANDER PRIVATE BOWLDSTANDER BOWLDSTANDER PRIVATE BOWLDSTANDER BOWLDSTANDER PRIVATE BOWLDSTANDER BOWLDS	SITE NAME:	Causewayed camp on Hambledon Hill, Child	Okeford	
местем сиделами по можения по рестранция предоставляющей протоком потем местем согласт выполняющей протоком потем	DESIGNATION:	Scheduled Monument (No. DO269)	CONDITION:	
Private Convice: Shane Gould 0117 9750726 Longbury long barrow 600m north west of Staughtergate Farm, Gillingham asserutation: Scheduled Monument (No. 27431) continue Bowl barrow known as Folly Barrow, Iwerne Minster Scheduled Monument (No. 33558) continue Scheduled Monument (No. 27398) continue Scheduled Monument (No. 27397) continue Scheduled Monument (No. 27398) continue Scheduled Monument (No. 27398) continue Scheduled Monument (No. 27399) continue Scheduled Monument (PRINCIPAL VULNERABILITY:	Arable ploughing	TREND:	, ,
Scheduled Monument (No. 27381) covarion Generally satisfactory but with significant localised problems Declaring Private Bowl barrow known as Folly Barrow, Iwerne Minster Scheduled Monument (No. 33558) covarion Scheduled Monument (No. 27398) covarion Extensive significant problems inc. under plough, collapse Bowl barrow 480m south east of West End Barn, Milborne St Andrew Scheduled Monument (No. 27398) covarion Scheduled Monument (No. 27398) covarion Scheduled Monument (No. 27398) covarion Scheduled Monument (No. 27397) covarion Extensive significant problems inc. under plough, collapse Bowl barrow 70m south east of West End Barn, Milborne St Andrew Scheduled Monument (No. 27397) covarion Scheduled Monument (No. 27397) covarion Scheduled Monument (No. 27398) covarion Scheduled Monument (No. 27384) covarion Scheduled Monument (No. 27384) covarion Scheduled Monument (No. 27399) covarion Scheduled Monument (No				0
Scheduled Monument (No. 27391) CONDITION Generally satisfactory but with significant localised problems Declining Private Deterioration – in need of management TANNED Declining Shane Gould 0117 9750726 Bowlesseler Private CONDITION Shane Gould 0117 9750726 Bowlesseler Private CONDITION Shane Gould 0117 9750726 Bowlesseler Private CONDITION Generally unsatisfactory with major localised problems with major localised problems on the private CONDITION Shane Gould 0117 9750726 Bowlesseler Private CONDITION Shane Gould 0117 9750726 Bowlesseler Private Bowlesseler CONDITION Scheduled Monument (No. 27398) CONDITION Extensive significant problems i.e. under plough, collapse Declining CONDITION CONDITION Scheduled Monument (No. 27397) THE NAME Bowlesseler Other CONDITION Extensive significant problems i.e. under plough, collapse Declining CONDITION Scheduled Monument (No. 27397) THE NAME Bowlesseler CONDITION Scheduled Monument (No. 27397) THE NAME Scheduled Monument (No. 27397) THE NAME Scheduled Monument (No. 27398) Scheduled Monument (No. 27398) THE NAME Stable Barrow 230m NNE of Frogmore Farm, Milborne St Andrew CONDITION Generally unsatisfactory with major localised problems i.e. under plough, collapse Declining CONDITION CONDITION Generally unsatisfactory with major localised problems i.e. under plough, collapse Declining CONDITION CONDITION Generally unsatisfactory with major localised problems CONDITION CONDITION Generally unsatisfactory with major localised problems CONDITION CONDITION Generally unsatisfactory with major localised problems i.e. under plough, collapse Declining CONDITION CO				
Deterioration — in need of management TREND Declining Shane Gould 0117 9750726 THE NAME: Bowl barrow known as Folly Barrow, Iwerne Minster EXECUTION Scheduled Monument (No. 33558) CONDITION: Generally unsatisfactory with major localised problems whiteheld the private of the provided problems o	ITE NAME:	Longbury long barrow 600m north west of S	Slaughtergate Far	rm, Gillingham
Bowl barrow known as Folly Barrow, Iwerne Minster Scheduled Monument (No. 33558) condition Scheduled Monument (No. 27398) condition Scheduled Monument (No. 27397) condition Scheduled Monument (No. 27384) condition Scheduled Monument (No. 27399) condition Scheduled Monument (N	DESIGNATION:	Scheduled Monument (No. 27431)	CONDITION:	Generally satisfactory but with significant localised problems
Bowl barrow known as Folly Barrow, Iwerne Minster Scheduled Monument (No. 33558) Scheduled Monument (No. 33558) Scheduled Monument (No. 33558) Scheduled Monument (No. Declining Declining Construct: Shane Gould 0117 9750726 STENAME Bowl barrow 480m south east of West End Barn, Milborne St Andrew Scheduled Monument (No. 27398) Scheduled Monument (No. 27397) STENAME Bowl barrow 70m south east of West End Barn, Milborne St Andrew Scheduled Monument (No. 27397) SCHANESE Bowl barrow 70m south east of West End Barn, Milborne St Andrew Scheduled Monument (No. 27397) SCHANESE Scheduled Monument (No. 27398) Scheduled Monument (No. 27398) STENAME Stable Barrow 230m NNE of Frogmore Farm, Milborne St Andrew Stable Barrow 230m NNE of Frogmore Farm, Milborne St Andrew Scheduled Monument (No. 27384) Scheduled Monument (No. 27389) Scheduled Monument (No. 27399) Scheduled Mon	PRINCIPAL VULNERABILITY:	Deterioration – in need of management	TREND:	Declining
Scheduled Monument (No. 33558) CONDITION Generally unsatisfactory with major localised problems Private Scrub / tree growth Private Bowl barrow 480m south east of West End Barn, Milborne St Andrew Scheduled Monument (No. 27398) CONDITION Scheduled Monument (No. 27398) CONDITION CONDITION CONDITION Extensive significant problems i.e. under plough, collapse Declining Other CONDITION CONDITION CONDITION Extensive significant problems i.e. under plough, collapse Declining CONDITION CONDITION CONDITION Extensive significant problems i.e. under plough, collapse Declining CONDITION Extensive significant problems i.e. under plough, collapse Declining CONDITION Extensive significant problems i.e. under plough, collapse Declining CONDITION Extensive significant problems i.e. under plough, collapse Declining CONDITION Extensive significant problems i.e. under plough, collapse Declining CONDITION Extensive significant problems i.e. under plough, collapse Declining CONDITION Extensive significant problems THEND CONDITION Extensive significant problems Declining THEND CONDITION Extensive significant problems Declining CONDITION Extensive significant problems Declining CONDITION Extensive significant problems Declining Extensive significant	OWNERSHIP:	Private	CONTACT:	Shane Gould 0117 9750726
with major localised problems Private Scrub / tree growth TREND: Declining Shane Gould 0117 9750726 TRENME: Bowl barrow 480m south east of West End Barn, Milborne St Andrew DESIGNATION: Scheduled Monument (No. 27398) CONDITION: Extensive significant problems i.e. under plough, collapse RENDELL'ALLASEABLITY: Arable ploughing TREND: Declining DEVENIENCE: Bowl barrow 70m south east of West End Barn, Milborne St Andrew DESIGNATION: Scheduled Monument (No. 27397) CONDITION: Extensive significant problems i.e. under plough, collapse DESIGNATION: Scheduled Monument (No. 27397) CONDITION: Extensive significant problems i.e. under plough, collapse DECLINING DECL	ITE NAME:	Bowl barrow known as Folly Barrow, Iwerne	Minster	
RENCEMANDLEMBRABLITY: Scrub / tree growth TREND: Declining DECRITICAL STRANGE Bowl barrow 480m south east of West End Barn, Milborne St Andrew DESIGNATION: Scheduled Monument (No. 27398) CONDITION: Extensive significant problems i.e. under plough, collapse Declining Deventship Other CONTACT: Shane Gould 0117 9750726 Arable ploughing TREND: Declining Deventship Other CONTACT: Shane Gould 0117 9750726 DESIGNATION: Scheduled Monument (No. 27397) CONDITION: Extensive significant problems i.e. under plough, collapse DESIGNATION: Scheduled Monument (No. 27397) CONDITION: Extensive significant problems i.e. under plough, collapse DECINING Declining TREND: Declining Declining Declining Declining Declining Declining Declining TREND: Declining Declini	DESIGNATION:	Scheduled Monument (No. 33558)	CONDITION:	,
Bowl barrow 480m south east of West End Barn, Milborne St Andrew Scheduled Monument (No. 27398) Scheduled Monument (No. 27397) Scheduled Monument (No. 27384) Scheduled Monument (No. 27384) Scheduled Monument (No. 27384) Scheduled Monument (No. 27384) Scheduled Monument (No. 27398) Scheduled Monument (No. 27399) Scheduled Monument (No. 2739	PRINCIPAL VULNERABILITY:	Scrub / tree growth	TREND:	
Scheduled Monument (No. 27398) CONDITION Extensive significant problems i.e. under plough, collapse RINCHIA VALNERABUTY: Arable ploughing Other CONTACT: Shane Gould 0117 9750726 TRENAME: Bowl barrow 70m south east of West End Barn, Milborne St Andrew Scheduled Monument (No. 27397) CONDITION Extensive significant problems i.e. under plough, collapse RINCHIA VALNERABUTY: Arable ploughing TREND: Declining Other CONTACT: Shane Gould 0117 9750726 TREND: Declining CONTACT: Shane Gould 0117 9750726 TREND: Stable Barrow 230m NNE of Frogmore Farm, Milborne St Andrew Scheduled Monument (No. 27384) CONDITION Generally unsatisfactory with major localised problems RINCHIA VALNERABUTY: Arable ploughing TREND: Declining CONTACT: Shane Gould 0117 9750726 Three bowl barrows 380m west of West End Barn, Milborne St Andrew RESCONTION: Extensive significant problems i.e. under plough, collapse RENDERABUTY: Arable ploughing TREND: Declining CONTACT: Shane Gould 0117 9750726 Three bowl barrows on Milborne Down 520m and 585m north east of obelisk on Weatherby Castle hillfort, Milborne St Andrew Exsconations Scheduled Monument (No. 33546) CONDITION: Extensive significant problems i.e. under plough, collapse		-		9
Scheduled Monument (No. 27398) CONDITION: Extensive significant problems i.e. under plough, collapse i.e. under plough i.e. under plough, collapse i.e. under plough, collapse i.e. under plough, collapse i.e. under plough, collapse i.e. under plough i.e. under plough, collapse i.e. under p				
i.e. under plough, collapse RINCIPAL VULNERABLITY: Arable ploughing TREND: Declining DOWNERSHIP: Other CONTACT: Shane Gould 0117 9750726 DESGRATION: Scheduled Monument (No. 27397) CONDITION: Extensive significant problems i.e. under plough, collapse RINCIPAL VULNERABLITY: Arable ploughing TREND: Declining DOWNERSHIP: Other CONTACT: Shane Gould 0117 9750726 DESGRATION: Stable Barrow 230m NNE of Frogmore Farm, Milborne St Andrew DESGRATION: Scheduled Monument (No. 27384) CONDITION: Generally unsatisfactory with major localised problems PRINCIPAL VULNERABLITY: Arable ploughing TREND: Declining DOWNERSHIP: Other CONTACT: Shane Gould 0117 9750726 DESGRATION: Scheduled Monument (No. 27384) CONDITION: Stane Gould 0117 9750726 DESGRATION: Scheduled Monument (No. 27399) CONTACT: Shane Gould 0117 9750726 DESGRATION: Scheduled Monument (No. 27399) CONDITION: Extensive significant problems i.e. under plough, collapse RINCIPAL VULNERABLITY: Arable ploughing TREND: Declining DOWNERSHIP: Other CONTACT: Shane Gould 0117 9750726 DESGRATION: Scheduled Monument (No. 27399) CONDITION: Extensive significant problems i.e. under plough, collapse RINCIPAL VULNERABLITY: Arable ploughing TREND: Declining DOWNERSHIP: Other CONTACT: Shane Gould 0117 9750726 DESGRATION: Scheduled Monument (No. 33546) CONDITION: Extensive significant problems i.e. under plough, collapse DESGRATION: Scheduled Monument (No. 33546) CONDITION: Extensive significant problems i.e. under plough, collapse DESGRATION: Scheduled Monument (No. 33546) CONDITION: Extensive significant problems i.e. under plough, collapse DESGRATION: Scheduled Monument (No. 33546) CONDITION: Extensive significant problems i.e. under plough, collapse DESGRATION: DEClining DECLINING DECLINING DECLINING DECLINING DECLINING DECLINING DECLINING DECLINING DECLINING DECLINING DECLINING DECLINING DECLINING DECLINING DECLINING DECLINING DECLINING DECLINING DECLINING DECLINING DECLINING DECLINING DECLINING DECLINING DECLINING DECLINING DECLINING DECLINING DECLIN	TITE NAME:	Bowl barrow 480m south east of West End I	Barn, Milborne S	t Andrew
Description of the contact: Shane Gould 0117 9750726 Shane Gould 0117 9750726 Contact: Shane Goul	DESIGNATION:	Scheduled Monument (No. 27398)	CONDITION:	· ·
Bowl barrow 70m south east of West End Barn, Milborne St Andrew Scheduled Monument (No. 27397) CONDITION: Extensive significant problems i.e. under plough, collapse RINCIPAL VULNERABILITY: Arable ploughing TREND: Declining SWINERSHIP: Other Stable Barrow 230m NNE of Frogmore Farm, Milborne St Andrew SESIGNATION: Scheduled Monument (No. 27384) CONDITION: Generally unsatisfactory with major localised problems RINCIPAL VULNERABILITY: Arable ploughing TREND: Declining SWINERSHIP: Other CONTACT: Shane Gould 0117 9750726 Three bowl barrows 380m west of West End Barn, Milborne St Andrew SESIGNATION: Scheduled Monument (No. 27399) CONDITION: Extensive significant problems i.e. under plough, collapse RINCIPAL VULNERABILITY: Arable ploughing TREND: Declining CONTACT: Shane Gould 0117 9750726 Three bowl barrows on Milborne Down 520m and 585m north east of obelisk on Weatherby Castle hillfort, Milborne St Andrew Scheduled Monument (No. 33546) CONDITION: Extensive significant problems i.e. under plough, collapse Declining Declining Three bowl barrows on Milborne Down 520m and 585m north east of obelisk on Weatherby Castle hillfort, Milborne St Andrew DESIGNATION: Scheduled Monument (No. 33546) CONDITION: Extensive significant problems i.e. under plough, collapse DESIGNATION: Scheduled Monument (No. 33546) CONDITION: Extensive significant problems i.e. under plough, collapse DESIGNATION: Scheduled Monument (No. 33546) CONDITION: Extensive significant problems i.e. under plough, collapse	PRINCIPAL VULNERABILITY:	Arable ploughing	TREND:	Declining
Scheduled Monument (No. 27397) CONDITION: Extensive significant problems i.e. under plough, collapse PRINCIPAL VULNERABILITY: Arable ploughing Declining OWNERSHIP: Other Stable Barrow 230m NNE of Frogmore Farm, Milborne St Andrew Scheduled Monument (No. 27384) Scheduled Monument (No. 27384) CONDITION: Generally unsatisfactory with major localised problems PRINCIPAL VULNERABILITY: Arable ploughing TREND: Declining OWNERSHIP: Other Three bowl barrows 380m west of West End Barn, Milborne St Andrew Scheduled Monument (No. 27399) CONTACT: Shane Gould 0117 9750726 Three bowl barrows 380m west of West End Barn, Milborne St Andrew Scheduled Monument (No. 27399) CONDITION: Extensive significant problems i.e. under plough, collapse PRINCIPAL VULNERABILITY: Arable ploughing TREND: Declining OWNERSHIP: Other Three bowl barrows on Milborne Down 520m and 585m north east of obelisk on Weatherby Castle hillfort, Milborne St Andrew Scheduled Monument (No. 33546) CONDITION: Extensive significant problems i.e. under plough, collapse Figure Principal VULNERABILITY: Scheduled Monument (No. 33546) CONDITION: Extensive significant problems i.e. under plough, collapse PRINCIPAL VULNERABILITY: Arable ploughing TREND: Declining	OWNERSHIP:	Other	CONTACT:	Shane Gould 0117 9750726
i.e. under plough, collapse PRINCIPAL VULNERABILITY: Arable ploughing TREND: Declining DOWNERSHIP: Other CONTACT: Shane Gould 0117 9750726 STE NAME: Stable Barrow 230m NNE of Frogmore Farm, Milborne St Andrew DESIGNATION: Scheduled Monument (No. 27384) CONDITION: Generally unsatisfactory with major localised problems PRINCIPAL VULNERABILITY: Arable ploughing TREND: Declining DOWNERSHIP: Other CONTACT: Shane Gould 0117 9750726 Three bowl barrows 380m west of West End Barn, Milborne St Andrew DESIGNATION: Scheduled Monument (No. 27399) CONDITION: Extensive significant problems i.e. under plough, collapse PRINCIPAL VULNERABILITY: Arable ploughing TREND: Declining DOWNERSHIP: Other CONTACT: Shane Gould 0117 9750726 Three bowl barrows on Milborne Down 520m and 585m north east of obelisk on Weatherby Castle hillfort, Milborne St Andrew DESIGNATION: Scheduled Monument (No. 33546) CONDITION: Extensive significant problems i.e. under plough, collapse PRINCIPAL VULNERABILITY: Arable ploughing TREND: Declining DESIGNATION: Scheduled Monument (No. 33546) CONDITION: Extensive significant problems i.e. under plough, collapse PRINCIPAL VULNERABILITY: Arable ploughing TREND: Declining	SITE NAME:	Bowl barrow 70m south east of West End B	arn, Milborne St	Andrew
Other Contact: Shane Gould 0117 9750726 Stable Barrow 230m NNE of Frogmore Farm, Milborne St Andrew DESIGNATION: Scheduled Monument (No. 27384) CONDITION: Generally unsatisfactory with major localised problems PRINCIPAL VULNERABILITY: Arable ploughing TREND: Declining Other CONTACT: Shane Gould 0117 9750726 Three bowl barrows 380m west of West End Barn, Milborne St Andrew DESIGNATION: Scheduled Monument (No. 27399) CONDITION: Extensive significant problems i.e. under plough, collapse PRINCIPAL VULNERABILITY: Arable ploughing TREND: Declining DOWNERSHIP: Other CONTACT: Shane Gould 0117 9750726 Three bowl barrows on Milborne Down 520m and 585m north east of obelisk on Weatherby Castle hillfort, Milborne St Andrew DESIGNATION: Scheduled Monument (No. 33546) CONDITION: Extensive significant problems i.e. under plough, collapse DESIGNATION: Scheduled Monument (No. 33546) CONDITION: Extensive significant problems i.e. under plough, collapse DESIGNATION: Scheduled Monument (No. 33546) CONDITION: Extensive significant problems i.e. under plough, collapse DESIGNATION: Scheduled Monument (No. 33546) CONDITION: Extensive significant problems i.e. under plough, collapse	DESIGNATION:	Scheduled Monument (No. 27397)	CONDITION:	
Stable Barrow 230m NNE of Frogmore Farm, Milborne St Andrew DESIGNATION: Scheduled Monument (No. 27384) CONDITION: Generally unsatisfactory with major localised problems PRINCIPAL VULNERABILITY: Arable ploughing TREND: Declining DOWNERSHIP: Other CONTACT: Shane Gould 0117 9750726 STE NAME: Three bowl barrows 380m west of West End Barn, Milborne St Andrew DESIGNATION: Scheduled Monument (No. 27399) CONDITION: Extensive significant problems i.e. under plough, collapse PRINCIPAL VULNERABILITY: Arable ploughing TREND: Declining DOWNERSHIP: Other CONTACT: Shane Gould 0117 9750726 Three bowl barrows on Milborne Down 520m and 585m north east of obelisk on Weatherby Castle hillfort, Milborne St Andrew DESIGNATION: Scheduled Monument (No. 33546) CONDITION: Extensive significant problems i.e. under plough, collapse PRINCIPAL VULNERABILITY: Arable ploughing TREND: Declining DESIGNATION: Scheduled Monument (No. 33546) CONDITION: Extensive significant problems i.e. under plough, collapse PRINCIPAL VULNERABILITY: Arable ploughing TREND: Declining	PRINCIPAL VULNERABILITY:	Arable ploughing	TREND:	Declining
Scheduled Monument (No. 27384) CONDITION: Generally unsatisfactory with major localised problems PRINCIPAL VULNERABILITY: Arable ploughing THEND: Declining CONTACT: Shane Gould 0117 9750726 Three bowl barrows 380m west of West End Barn, Milborne St Andrew DESIGNATION: Scheduled Monument (No. 27399) CONDITION: Extensive significant problems i.e. under plough, collapse PRINCIPAL VULNERABILITY: Arable ploughing THEND: Declining DOWNERSHIP: Other Three bowl barrows on Milborne Down 520m and 585m north east of obelisk on Weatherby Castle hillfort, Milborne St Andrew DESIGNATION: Scheduled Monument (No. 33546) Extensive significant problems i.e. under plough, collapse DESIGNATION: Scheduled Monument (No. 33546) TREND: Declining TREND: Declining	DWNERSHIP:	Other	CONTACT:	Shane Gould 0117 9750726
With major localised problems RINCIPAL VULNERABILITY: Arable ploughing TREND: Declining Downership: Other Contact: Shane Gould 0117 9750726 Three bowl barrows 380m west of West End Barn, Milborne St Andrew Designation: Scheduled Monument (No. 27399) Condition: Extensive significant problems i.e. under plough, collapse RINCIPAL VULNERABILITY: Arable ploughing TREND: Declining Designation: Three bowl barrows on Milborne Down 520m and 585m north east of obelisk on Weatherby Castle hillfort, Milborne St Andrew Designation: Scheduled Monument (No. 33546) Condition: Extensive significant problems i.e. under plough, collapse RINCIPAL VULNERABILITY: Arable ploughing TREND: Declining Declining TREND: Declining Declining	ITE NAME:	Stable Barrow 230m NNE of Frogmore Farm	n, Milborne St Ar	ndrew
Arable ploughing TREND: Declining OWNERSHIP: Other CONTACT: Shane Gould 0117 9750726 Three bowl barrows 380m west of West End Barn, Milborne St Andrew DESIGNATION: Scheduled Monument (No. 27399) CONDITION: Extensive significant problems i.e. under plough, collapse PRINCIPAL VULNERABILITY: Arable ploughing TREND: Declining DOWNERSHIP: Other CONTACT: Shane Gould 0117 9750726 Three bowl barrows on Milborne Down 520m and 585m north east of obelisk on Weatherby Castle hillfort, Milborne St Andrew DESIGNATION: Scheduled Monument (No. 33546) CONDITION: Extensive significant problems i.e. under plough, collapse PRINCIPAL VULNERABILITY: Arable ploughing TREND: Declining	DESIGNATION:	Scheduled Monument (No. 27384)	CONDITION:	,
Other Contact: Shane Gould 0117 9750726 Three bowl barrows 380m west of West End Barn, Milborne St Andrew DESIGNATION: Scheduled Monument (No. 27399) CONDITION: Extensive significant problems i.e. under plough, collapse PRINCIPAL VULNERABILITY: Arable ploughing TREND: Declining Declining Devented: Shane Gould 0117 9750726 Three bowl barrows on Milborne Down 520m and 585m north east of obelisk on Weatherby Castle hillfort, Milborne St Andrew DESIGNATION: Scheduled Monument (No. 33546) CONDITION: Extensive significant problems i.e. under plough, collapse PRINCIPAL VULNERABILITY: Arable ploughing TREND: Declining	PRINCIPAL VUI NERABILITY:	Arable ploughing	TREND:	
Scheduled Monument (No. 27399) CONDITION: Extensive significant problems i.e. under plough, collapse RINCIPAL VULNERABILITY: Arable ploughing TREND: Declining Other CONTACT: Shane Gould 0117 9750726 Three bowl barrows on Milborne Down 520m and 585m north east of obelisk on Weatherby Castle hillfort, Milborne St Andrew DESIGNATION: Scheduled Monument (No. 33546) CONDITION: Extensive significant problems i.e. under plough, collapse RINCIPAL VULNERABILITY: Arable ploughing TREND: Declining				O
Scheduled Monument (No. 27399) CONDITION: Extensive significant problems i.e. under plough, collapse RINCIPAL VULNERABILITY: Arable ploughing TREND: Declining Other CONTACT: Shane Gould 0117 9750726 Three bowl barrows on Milborne Down 520m and 585m north east of obelisk on Weatherby Castle hillfort, Milborne St Andrew DESIGNATION: Scheduled Monument (No. 33546) CONDITION: Extensive significant problems i.e. under plough, collapse RINCIPAL VULNERABILITY: Arable ploughing TREND: Declining	ITE NAME:	Three bowl barrows 380m west of West Eng	d Barn, Milborne	St Andrew
i.e. under plough, collapse PRINCIPAL VULNERABILITY: Arable ploughing TREND: Declining Other CONTACT: Shane Gould 0117 9750726 SITE NAME: Three bowl barrows on Milborne Down 520m and 585m north east of obelisk on Weatherby Castle hillfort, Milborne St Andrew DESIGNATION: Scheduled Monument (No. 33546) CONDITION: Extensive significant problems i.e. under plough, collapse PRINCIPAL VULNERABILITY: Arable ploughing TREND: Declining			,	
Other CONTACT: Shane Gould 0117 9750726 Three bowl barrows on Milborne Down 520m and 585m north east of obelisk on Weatherby Castle hillfort, Milborne St Andrew DESIGNATION: Scheduled Monument (No. 33546) CONDITION: Extensive significant problems i.e. under plough, collapse PRINCIPAL VULNERABILITY: Arable ploughing TREND: Declining	DESIGNATION:	Scheduled Monument (No. 2/399)	CONDITION:	0 ,
Three bowl barrows on Milborne Down 520m and 585m north east of obelisk on Weatherby Castle hillfort, Milborne St Andrew DESIGNATION: Scheduled Monument (No. 33546) CONDITION: Extensive significant problems i.e. under plough, collapse PRINCIPAL VULNERABILITY: Arable ploughing TREND: Declining	PRINCIPAL VULNERABILITY:	Arable ploughing	TREND:	0
of obelisk on Weatherby Castle hillfort, Milborne St Andrew Scheduled Monument (No. 33546) Scheduled Monument (No. 33546) CONDITION: Extensive significant problems i.e. under plough, collapse RINCIPAL VULNERABILITY: Arable ploughing TREND: Declining	OWNERSHIP:	Other	CONTACT:	Shane Gould 0117 9750726
i.e. under plough, collapse RINCIPAL VULNERABILITY: Arable ploughing TREND: Declining	TE NAME:			rth east
PRINCIPAL VULNERABILITY: Arable ploughing TREND: Declining	DESIGNATION:	Scheduled Monument (No. 33546)	CONDITION:	
1 0 0	PRINCIPAL VULNERABILITY:	Arable ploughing	TREND:	
				9

- A Immediate risk of further rapid deterioration or loss of fabric; no solution agreed.

 Immediate risk of further rapid deterioration or loss of fabric; solution agreed but not yet implemented.
- C Slow decay; no solution agreed.
- D Slow decay; solution agreed but not yet implemented.
- E Under repair or in fair to good repair, but no user identified; or under threat of vacancy with no obvious new user (applicable only to buildings capable of beneficial use).
- F Repair scheme in progress and (where applicable) end use or user identified; functionally redundant buildings with new use agreed but not yet implemented.

SITE NAME:	Two bowl barrows and two ring ditches 450	m north west of	Haywards Farm, Milborne St Andrew
DESIGNATION:	Scheduled Monument (No. 33547)	CONDITION:	Extensive significant problems i.e. under plough, collapse
PRINCIPAL VULNERABILITY:	Arable ploughing	TREND:	Declining
DWNERSHIP:	Private	CONTACT:	Shane Gould 0117 9750726
ITE NAME:	Weatherby Castle, an Iron Age hillfort 1020r	m north west of	Ashley Barn Farm, Milborne St Andrew
DESIGNATION:	Scheduled Monument (No. 33541)	CONDITION:	Generally unsatisfactory with major localised problems
PRINCIPAL VULNERABILITY:	Scrub / tree growth	TREND:	Declining
DWNERSHIP:	Private	CONTACT:	Shane Gould 0117 9750726
SITE NAME:	Enclosure south of Pimperne Down, Pimper	ne	
DESIGNATION:	Scheduled Monument (No. DO482)	CONDITION:	Extensive significant problems i.e. under plough, collapse
PRINCIPAL VULNERABILITY:	Arable ploughing	TREND:	Declining
OWNERSHIP:	Other	CONTACT:	Shane Gould 0117 9750726
SITE NAME:	Site of St John's Church, Shaftesbury		
DESIGNATION:	Scheduled Monument (No. DO840)	CONDITION:	Generally unsatisfactory with major localised problems
PRINCIPAL VULNERABILITY:	Deterioration – in need of management	TREND:	Declining
OWNERSHIP:	Local Authority	CONTACT:	Shane Gould 0117 9750726
SITE NAME:	Two bowl barrows west of Bonsley Commo	n, 900m NNE of	Turnworth House, Shillingstone
SITE NAME: DESIGNATION:	Two bowl barrows west of Bonsley Commo Scheduled Monument (No. 27354)	n, 900m NNE of	Turnworth House, Shillingstone Generally unsatisfactory with major localised problems
	,		Generally unsatisfactory with major localised problems Declining
designation:	Scheduled Monument (No. 27354)	CONDITION:	Generally unsatisfactory with major localised problems
DESIGNATION: PRINCIPAL VULNERABILITY:	Scheduled Monument (No. 27354) Arable clipping	CONDITION: TREND: CONTACT:	Generally unsatisfactory with major localised problems Declining
DESIGNATION: PRINCIPAL VULNERABILITY: DWNERSHIP:	Scheduled Monument (No. 27354) Arable clipping Other	CONDITION: TREND: CONTACT:	Generally unsatisfactory with major localised problems Declining Shane Gould 0117 9750726 Generally satisfactory
DESIGNATION: PRINCIPAL VULNERABILITY: DWNERSHIP: SITE NAME: DESIGNATION:	Scheduled Monument (No. 27354) Arable clipping Other Crawford Castle (or Spetisbury Rings), Speti	CONDITION: TREND: CONTACT:	Generally unsatisfactory with major localised problems Declining Shane Gould 0117 9750726 Generally satisfactory but with significant localised problems Declining
DESIGNATION: PRINCIPAL VULNERABILITY: DWNERSHIP: SITE NAME: DESIGNATION: PRINCIPAL VULNERABILITY:	Scheduled Monument (No. 27354) Arable clipping Other Crawford Castle (or Spetisbury Rings), Speti	CONDITION: TREND: CONTACT: Sbury CONDITION:	Generally unsatisfactory with major localised problems Declining Shane Gould 0117 9750726 Generally satisfactory but with significant localised problems
DESIGNATION: PRINCIPAL VULNERABILITY: DWNERSHIP: SITE NAME:	Scheduled Monument (No. 27354) Arable clipping Other Crawford Castle (or Spetisbury Rings), Spetis Scheduled Monument (No. DO99) Arable clipping	CONDITION: TREND: CONDITION: TREND: CONTACT:	Generally unsatisfactory with major localised problems Declining Shane Gould 0117 9750726 Generally satisfactory but with significant localised problems Declining
DESIGNATION: PRINCIPAL VULNERABILITY: DWNERSHIP: SITE NAME: DESIGNATION: PRINCIPAL VULNERABILITY: DWNERSHIP:	Scheduled Monument (No. 27354) Arable clipping Other Crawford Castle (or Spetisbury Rings), Speti Scheduled Monument (No. DO99) Arable clipping Other	CONDITION: TREND: CONDITION: TREND: CONTACT:	Generally unsatisfactory with major localised problems Declining Shane Gould 0117 9750726 Generally satisfactory but with significant localised problems Declining Shane Gould 0117 9750726 Generally satisfactory
DESIGNATION: PRINCIPAL VULNERABILITY: DWNERSHIP: DESIGNATION: PRINCIPAL VULNERABILITY: DWNERSHIP: DWNERSHIP:	Scheduled Monument (No. 27354) Arable clipping Other Crawford Castle (or Spetisbury Rings), Speti Scheduled Monument (No. DO99) Arable clipping Other Chapel west of Manor Farm, Stourton Caun	CONDITION: TREND: CONTACT: sbury CONDITION: TREND: CONTACT:	Generally unsatisfactory with major localised problems Declining Shane Gould 0117 9750726 Generally satisfactory but with significant localised problems Declining Shane Gould 0117 9750726 Generally satisfactory but with significant localised problems Declining
DESIGNATION: PRINCIPAL VULNERABILITY: DWNERSHIP: DESIGNATION: PRINCIPAL VULNERABILITY: DWNERSHIP: DESIGNATION: SITE NAME: DESIGNATION:	Scheduled Monument (No. 27354) Arable clipping Other Crawford Castle (or Spetisbury Rings), Speti Scheduled Monument (No. DO99) Arable clipping Other Chapel west of Manor Farm, Stourton Caun Scheduled Monument (No. DO476)	CONDITION: TREND: CONTACT: sbury CONDITION: TREND: CONTACT:	Generally unsatisfactory with major localised problems Declining Shane Gould 0117 9750726 Generally satisfactory but with significant localised problems Declining Shane Gould 0117 9750726 Generally satisfactory but with significant localised problems
DESIGNATION: PRINCIPAL VULNERABILITY: DWNERSHIP: DESIGNATION: PRINCIPAL VULNERABILITY: DWNERSHIP: DESIGNATION: PRINCIPAL VULNERABILITY: DESIGNATION:	Scheduled Monument (No. 27354) Arable clipping Other Crawford Castle (or Spetisbury Rings), Speti Scheduled Monument (No. DO99) Arable clipping Other Chapel west of Manor Farm, Stourton Caun Scheduled Monument (No. DO476) Deterioration — in need of management	CONDITION: TREND: CONTACT: Sbury CONDITION: TREND: CONTACT: dle CONDITION: TREND: CONTACT:	Generally unsatisfactory with major localised problems Declining Shane Gould 0117 9750726 Generally satisfactory but with significant localised problems Declining Shane Gould 0117 9750726 Generally satisfactory but with significant localised problems Declining Shane Gould 0117 9750726
DESIGNATION: PRINCIPAL VULNERABILITY: DWNERSHIP: DESIGNATION: PRINCIPAL VULNERABILITY: DWNERSHIP: DESIGNATION: PRINCIPAL VULNERABILITY: DESIGNATION: PRINCIPAL VULNERABILITY: DWNERSHIP:	Scheduled Monument (No. 27354) Arable clipping Other Crawford Castle (or Spetisbury Rings), Speti Scheduled Monument (No. DO99) Arable clipping Other Chapel west of Manor Farm, Stourton Caun Scheduled Monument (No. DO476) Deterioration — in need of management Private	CONDITION: TREND: CONTACT: Sbury CONDITION: TREND: CONTACT: dle CONDITION: TREND: CONTACT:	Generally unsatisfactory with major localised problems Declining Shane Gould 0117 9750726 Generally satisfactory but with significant localised problems Declining Shane Gould 0117 9750726 Generally satisfactory but with significant localised problems Declining Shane Gould 0117 9750726 Tem, Tarrant Gunville Generally satisfactory
DESIGNATION: PRINCIPAL VULNERABILITY: DWNERSHIP: DESIGNATION: PRINCIPAL VULNERABILITY: DWNERSHIP: DESIGNATION: PRINCIPAL VULNERABILITY: DWNERSHIP: DWNERSHIP: DWNERSHIP: DWNERSHIP:	Scheduled Monument (No. 27354) Arable clipping Other Crawford Castle (or Spetisbury Rings), Speti Scheduled Monument (No. DO99) Arable clipping Other Chapel west of Manor Farm, Stourton Caun Scheduled Monument (No. DO476) Deterioration — in need of management Private Slight univallate hillfort 850m north east of E	CONDITION: TREND: CONTACT: Sbury CONDITION: TREND: CONTACT: dle CONDITION: TREND: CONTACT: Susseys Stool Far	Generally unsatisfactory with major localised problems Declining Shane Gould 0117 9750726 Generally satisfactory but with significant localised problems Declining Shane Gould 0117 9750726 Generally satisfactory but with significant localised problems Declining Shane Gould 0117 9750726 Tm, Tarrant Gunville

- A Immediate risk of further rapid deterioration or loss of fabric; no solution agreed.

 B Immediate risk of further rapid deterioration or loss of fabric; solution agreed but not yet implemented.
- C Slow decay; no solution agreed.
- D Slow decay; solution agreed but not yet implemented.
- E Under repair or in fair to good repair, but no user identified; or under threat of vacancy with no obvious new user (applicable only to buildings capable of beneficial use).
- F Repair scheme in progress and (where applicable) end use or user identified; functionally redundant buildings with new use agreed but not yet implemented.

SITE NAME:	Bowl barrow 200m south east of Pimperne Long Barrow, Tarrant Hinton				
DESIGNATION:	Scheduled Monument (No. 27370)	CONDITION:	Generally unsatisfactory with major localised problems		
PRINCIPAL VULNERABILITY:	Arable clipping	TREND:	Declining		
OWNERSHIP:	Other	CONTACT:	Shane Gould 0117 9750726		
SITE NAME:	Prehistoric habitation site between north a	and south Hinton I	Downs,Tarrant Hinton		
DESIGNATION:	Scheduled Monument (No. DO481)	CONDITION:	Extensive significant problems i.e. under plough, collapse		
PRINCIPAL VULNERABILITY:	Arable ploughing	TREND:	Declining		
OWNERSHIP:	Other	CONTACT:	Shane Gould 0117 9750726		
SITE NAME:	Roman villa on Little Barton Hill,Tarrant H	linton			
DESIGNATION:	Scheduled Monument (No. DO748)	CONDITION:	Extensive significant problems i.e. under plough, collapse		
PRINCIPAL VULNERABILITY:	Arable ploughing	TREND:	Declining		
OWNERSHIP:	Other	CONTACT:	Shane Gould 0117 9750726		
SITE NAME:	Bowl barrow 350m south west of Buzbury	Rings, Tarrant Key	rneston		
DESIGNATION:	Scheduled Monument (No. 27362)	CONDITION:	Extensive significant problems i.e. under plough, collapse		
PRINCIPAL VULNERABILITY:	Arable ploughing	TREND:	Declining		
OWNERSHIP:	Other	CONTACT:	Shane Gould 0117 9750726		
SITE NAME:	Buzbury Rings, Tarrant Keyneston				
DESIGNATION:	Scheduled Monument (No. DO127)	CONDITION:	Extensive significant problems i.e. under plough, collapse		
PRINCIPAL VULNERABILITY:	Arable ploughing	TREND:	Declining		
OWNERSHIP:	Other	CONTACT:	Shane Gould 0117 9750726		
SITE NAME:	Roman enclosure on Keyneston Down,Tar	rant Keyneston			
DESIGNATION:	Scheduled Monument (No. DO834)	CONDITION:	Extensive significant problems i.e. under plough, collapse		
PRINCIPAL VULNERABILITY:	Arable ploughing	TREND:	Declining		
OWNERSHIP:	Other	CONTACT:	Shane Gould 0117 9750726		
SITE NAME:	Bowl barrow 600m south of Plantation Far	rm,Tarrant Launces	ston		
DESIGNATION:	Scheduled Monument (No. 27467)	CONDITION:	Generally unsatisfactory with major localised problems		
	Arable clipping	TREND:	Declining		
PRINCIPAL VULNERABILITY:	· · · -		9		
PRINCIPAL VULNERABILITY: OWNERSHIP:	Other	CONTACT:	Shane Gould 0117 9750726		
	Other Bowl barrow 700m south of Old Turnpike,				
OWNERSHIP:			n Generally unsatisfactory		
OWNERSHIP: SITE NAME:	Bowl barrow 700m south of Old Turnpike,	Tarrant Launcesto	n		

- A Immediate risk of further rapid deterioration or loss of fabric; no solution agreed.

 B Immediate risk of further rapid deterioration or loss of fabric; solution agreed but not yet implemented.
- C Slow decay; no solution agreed.
- D Slow decay; solution agreed but not yet implemented.
- E Under repair or in fair to good repair, but no user identified; or under threat of vacancy with no obvious new user (applicable only to buildings capable of beneficial use).
- F Repair scheme in progress and (where applicable) end use or user identified; functionally redundant buildings with new use agreed but not yet implemented.

CA LB/LBs NP RPG SM/SMs UA WHS

SITE NAME:	Bowl barrow on The Cliff 680m east of Luton Farm, Tarrant Rawston				
DESIGNATION:	Scheduled Monument (No. 27464)	CONDITION:	Extensive significant problems i.e. under plough, collapse		
PRINCIPAL VULNERABILITY:	Arable ploughing	TREND:	Declining		
OWNERSHIP:	Other	CONTACT:	Shane Gould 0117 9750726		
SITE NAME:	Bowl barrow on The Cliff 680m NNW of	Smith's Cottages, T	arrant Rawston		
DESIGNATION:	Scheduled Monument (No. 27463)	CONDITION:	Extensive significant problems i.e. under plough, collapse		
PRINCIPAL VULNERABILITY:	Arable ploughing	TREND:	Declining		
OWNERSHIP:	Other	CONTACT:	Shane Gould 0117 9750726		
ITE NAME:	Bowl barrow 850m ESE of Hill Farm, Tarra	ant Rushton			
DESIGNATION:	Scheduled Monument (No. 27459)	CONDITION:	Generally unsatisfactory with major localised problems		
PRINCIPAL VULNERABILITY:	Extensive animal burrowing	TREND:	Declining		
OWNERSHIP:	Private	CONTACT:	Shane Gould 0117 9750726		
SITE NAME:	Bowl barrow 150m north east of Dunbury	y,Winterborne Ho	ughton		
DESIGNATION:	Scheduled Monument (No. 27381)	CONDITION:	Generally unsatisfactory with major localised problems		
PRINCIPAL VULNERABILITY:	Scrub / tree growth	TREND:	Declining		
			61 6 110117.0750707		
OWNERSHIP:	Other	CONTACT:	Shane Gould 0117 9750726		
OWNERSHIP: SITE NAME:	Bowl barrow 800m north west of North				
SITE NAME:	Bowl barrow 800m north west of North	Barn Farm on Hou	ghton North Down,Winterborne Houg Generally unsatisfactory with major localised problems Declining		
SITE NAME: DESIGNATION:	Bowl barrow 800m north west of North I Scheduled Monument (No. 27357)	Barn Farm on Hou,	ghton North Down,Winterborne Houg Generally unsatisfactory with major localised problems		
DESIGNATION: PRINCIPAL VULNERABILITY:	Bowl barrow 800m north west of North I Scheduled Monument (No. 27357) Arable clipping	Barn Farm on Hou condition: trend: contact:	ghton North Down,Winterborne Houg Generally unsatisfactory with major localised problems Declining Shane Gould 0117 9750726		
DESIGNATION: PRINCIPAL VULNERABILITY: DWNERSHIP:	Bowl barrow 800m north west of North I Scheduled Monument (No. 27357) Arable clipping Other	Barn Farm on Hou condition: trend: contact:	ghton North Down, Winterborne Houg Generally unsatisfactory with major localised problems Declining Shane Gould 0117 9750726		
DESIGNATION: PRINCIPAL VULNERABILITY: DWNERSHIP: SITE NAME:	Bowl barrow 800m north west of North I Scheduled Monument (No. 27357) Arable clipping Other Bowl barrow 500m south of West Down	Barn Farm on Hou CONDITION: TREND: CONTACT:	ghton North Down, Winterborne Houg Generally unsatisfactory with major localised problems Declining Shane Gould 0117 9750726 Kingston Generally satisfactory but with significant localised problems Declining		
DESIGNATION: PRINCIPAL VULNERABILITY: DWNERSHIP: SITE NAME: DESIGNATION: PRINCIPAL VULNERABILITY:	Bowl barrow 800m north west of North I Scheduled Monument (No. 27357) Arable clipping Other Bowl barrow 500m south of West Down I Scheduled Monument (No. 27392)	Barn Farm on Hou CONDITION: TREND: CONTACT: Barn, Winterborne CONDITION:	ghton North Down, Winterborne Houg Generally unsatisfactory with major localised problems Declining Shane Gould 0117 9750726 Kingston Generally satisfactory but with significant localised problems		
DESIGNATION: PRINCIPAL VULNERABILITY: DWNERSHIP: SITE NAME: DESIGNATION:	Bowl barrow 800m north west of North I Scheduled Monument (No. 27357) Arable clipping Other Bowl barrow 500m south of West Down I Scheduled Monument (No. 27392) Arable ploughing	Barn Farm on Hou CONDITION: TREND: CONTACT: Barn, Winterborne CONDITION: TREND: CONTACT:	ghton North Down, Winterborne Houg Generally unsatisfactory with major localised problems Declining Shane Gould 0117 9750726 Kingston Generally satisfactory but with significant localised problems Declining Shane Gould 0117 9750726		
DESIGNATION: PRINCIPAL VULNERABILITY: DWNERSHIP: DESIGNATION: PRINCIPAL VULNERABILITY: DWNERSHIP:	Bowl barrow 800m north west of North I Scheduled Monument (No. 27357) Arable clipping Other Bowl barrow 500m south of West Down I Scheduled Monument (No. 27392) Arable ploughing Private	Barn Farm on Hou CONDITION: TREND: CONTACT: Barn, Winterborne CONDITION: TREND: CONTACT:	ghton North Down, Winterborne Houg Generally unsatisfactory with major localised problems Declining Shane Gould 0117 9750726 Kingston Generally satisfactory but with significant localised problems Declining Shane Gould 0117 9750726		
DESIGNATION: PRINCIPAL VULNERABILITY: DWNIERSHIP: DESIGNATION: PRINCIPAL VULNERABILITY: DWNIERSHIP: DWNIERSHIP:	Bowl barrow 800m north west of North II Scheduled Monument (No. 27357) Arable clipping Other Bowl barrow 500m south of West Down II Scheduled Monument (No. 27392) Arable ploughing Private Bowl barrow 900m north west of Pond D	Barn Farm on Hou, CONDITION: TREND: CONTACT: Barn, Winterborne CONDITION: TREND: CONTACT:	ghton North Down, Winterborne Houg Generally unsatisfactory with major localised problems Declining Shane Gould 0117 9750726 Kingston Generally satisfactory but with significant localised problems Declining Shane Gould 0117 9750726 Iterborne Stickland Generally unsatisfactory with major localised problems Declining		
DESIGNATION: PRINCIPAL VULNERABILITY: DESIGNATION: PRINCIPAL VULNERABILITY: DESIGNATION: SITE NAME: DESIGNATION: PRINCIPAL VULNERABILITY: DESIGNATION:	Bowl barrow 800m north west of North I Scheduled Monument (No. 27357) Arable clipping Other Bowl barrow 500m south of West Down I Scheduled Monument (No. 27392) Arable ploughing Private Bowl barrow 900m north west of Pond D Scheduled Monument (No. 27358)	Barn Farm on Hou, CONDITION: TREND: CONTACT: Barn, Winterborne CONDITION: TREND: CONTACT:	ghton North Down, Winterborne Houg Generally unsatisfactory with major localised problems Declining Shane Gould 0117 9750726 Kingston Generally satisfactory but with significant localised problems Declining Shane Gould 0117 9750726 Iterborne Stickland Generally unsatisfactory with major localised problems		
DESIGNATION: PRINCIPAL VULNERABILITY: DWNERSHIP: DESIGNATION: PRINCIPAL VULNERABILITY: DWNERSHIP: SITE NAME: DESIGNATION: SITE NAME: DESIGNATION:	Bowl barrow 800m north west of North II Scheduled Monument (No. 27357) Arable clipping Other Bowl barrow 500m south of West Down II Scheduled Monument (No. 27392) Arable ploughing Private Bowl barrow 900m north west of Pond D Scheduled Monument (No. 27358) Arable clipping	Barn Farm on Hou, CONDITION: TREND: CONTACT: Barn, Winterborne CONDITION: TREND: CONTACT: Own Buildings, Win CONDITION: TREND: CONTACT:	ghton North Down, Winterborne Houg Generally unsatisfactory with major localised problems Declining Shane Gould 0117 9750726 Kingston Generally satisfactory but with significant localised problems Declining Shane Gould 0117 9750726 Iterborne Stickland Generally unsatisfactory with major localised problems Declining Shane Gould 0117 9750726		
DESIGNATION: PRINCIPAL VULNERABILITY: DWNERSHIP: DESIGNATION: PRINCIPAL VULNERABILITY: DWNERSHIP: DESIGNATION: PRINCIPAL VULNERABILITY: DESIGNATION: PRINCIPAL VULNERABILITY: DWNERSHIP:	Bowl barrow 800m north west of North I Scheduled Monument (No. 27357) Arable clipping Other Bowl barrow 500m south of West Down I Scheduled Monument (No. 27392) Arable ploughing Private Bowl barrow 900m north west of Pond D Scheduled Monument (No. 27358) Arable clipping Other	Barn Farm on Hou, CONDITION: TREND: CONTACT: Barn, Winterborne CONDITION: TREND: CONTACT: Own Buildings, Win CONDITION: TREND: CONTACT:	ghton North Down, Winterborne Hough Generally unsatisfactory with major localised problems Declining Shane Gould 0117 9750726 Kingston Generally satisfactory but with significant localised problems Declining Shane Gould 0117 9750726 Aterborne Stickland Generally unsatisfactory with major localised problems Declining Shane Gould 0117 9750726 The Stickland Generally unsatisfactory with major localised problems Declining Shane Gould 0117 9750726		
DESIGNATION: PRINCIPAL VULNERABILITY: DWNERSHIP: DESIGNATION: PRINCIPAL VULNERABILITY: DWNERSHIP: DESIGNATION: PRINCIPAL VULNERABILITY: DWNERSHIP: DESIGNATION: PRINCIPAL VULNERABILITY: DWNERSHIP: DWNERSHIP:	Bowl barrow 800m north west of North I Scheduled Monument (No. 27357) Arable clipping Other Bowl barrow 500m south of West Down I Scheduled Monument (No. 27392) Arable ploughing Private Bowl barrow 900m north west of Pond D Scheduled Monument (No. 27358) Arable clipping Other Rowbarrow, 500m north west of Hedge E	Barn Farm on Hou CONDITION: TREND: CONTACT: Barn, Winterborne CONDITION: TREND: CONTACT: Own Buildings, Win CONDITION: TREND: CONTACT:	ghton North Down, Winterborne Hough Generally unsatisfactory with major localised problems Declining Shane Gould 0117 9750726 Kingston Generally satisfactory but with significant localised problems Declining Shane Gould 0117 9750726 Aterborne Stickland Generally unsatisfactory with major localised problems Declining Shane Gould 0117 9750726		

- A Immediate risk of further rapid deterioration or loss of fabric; no solution agreed.

 B Immediate risk of further rapid deterioration or loss of fabric; solution agreed but not yet implemented.
- C Slow decay; no solution agreed.
- D Slow decay; solution agreed but not yet implemented.
- E Under repair or in fair to good repair, but no user identified; or under threat of vacancy with no obvious new user (applicable only to buildings capable of beneficial use).
- F Repair scheme in progress and (where applicable) end use or user identified; functionally redundant buildings with new use agreed but not yet implemented.

SITE NAME:	Bowl barrow 120m south of the southern ea	xtent of Horse C	Close Plantation, Winterborne Whitech
DESIGNATION:	Scheduled Monument (No. 28363)	CONDITION:	Generally unsatisfactory
			with major localised problems
PRINCIPAL VULNERABILITY:	Arable clipping	TREND:	Declining
DWNERSHIP:	Private	CONTACT:	Shane Gould 0117 9750726
SITE NAME:	Bowl barrow 25m south of Whitechurch Hil	l Barn,Winterbo	rne Whitechurch
DESIGNATION:	Scheduled Monument (No. 27361)	CONDITION:	Extensive significant problems
	,		i.e. under plough, collapse
PRINCIPAL VULNERABILITY:	Arable ploughing	TREND:	Declining
DWNERSHIP:	Other	CONTACT:	Shane Gould 0117 9750726
SITE NAME: DESIGNATION:	Milling House, West Farm, Winterborne Whi Scheduled Monument (No. DO818)	CONDITION:	Generally unsatisfactory with major localised problems
PRINCIPAL VULNERABILITY:	Deterioration – in need of management	TREND:	Declining
DWNERSHIP:	Private	CONTACT:	Shane Gould 0117 9750726
SITE NAME:	Bowl barrow 550m north west of Bulbarrov	v Farm,Woolland	
DESIGNATION:	Scheduled Monument (No. 27355)	CONDITION:	Extensive significant problems
	A 11 1 1		i.e. under plough, collapse
PRINCIPAL VULNERABILITY:	Arable ploughing	TREND:	Declining Shane Gould 0117 9750726
	Other		

PURBECK



North Lodges, SITE NAME: Lulworth Castle, Coombe Keynes

DESIGNATION: Listed Building Grade II*, SM condition: Poor occupancy: Vacant E (E) PRIORITY: OWNERSHIP: Private

Gate lodges and gateway to Lulworth Castle, 1785. Repairs have been undertaken by the estate, but a longer term plan for the buildings needs to be conceived.

Contact: Isla Macneal 0117 975 0742

SITE NAME:	Bowl barrow in Throop Clump, 450m wes	t of Heatherdown,	Affpuddle
DESIGNATION:	Scheduled Monument (No. 35237)	CONDITION:	Extensive significant problems
			i.e. under plough, collapse
PRINCIPAL VULNERABILITY:	Forestry	TREND:	Declining
OWNERSHIP:	Government or Agency	CONTACT:	Shane Gould 0117 9750726
SITE NAME:	The Double Barrow, a bowl barrow in Kit 250m south east of Roger's Hill Cottages,		
DESIGNATION:	Scheduled Monument (No. 29054)	CONDITION:	Generally unsatisfactory
			with major localised problems
	Forestry	TREND:	Declining
PRINCIPAL VULNERABILITY:	,		
PRINCIPAL VULNERABILITY: OWNERSHIP:	Private	CONTACT:	Shane Gould 0117 9750726
	,		
OWNERSHIP: SITE NAME:	Private		
OWNERSHIP: SITE NAME:	Private Bowl barrow on Worgret Heath, 320m no	rth west of High To	or, Arne
OWNERSHIP:	Private Bowl barrow on Worgret Heath, 320m no	rth west of High To	or,Arne Extensive significant problems

PRIORITY (FOR BUILDINGS)

- A Immediate risk of further rapid deterioration or loss of fabric; no solution agreed.

 Immediate risk of further rapid deterioration or loss of fabric; solution agreed but not yet implemented.
- C Slow decay; no solution agreed.
- D Slow decay; solution agreed but not yet implemented.
- E Under repair or in fair to good repair, but no user identified; or under threat of vacancy with no obvious new user (applicable only to buildings capable of beneficial use).
- F Repair scheme in progress and (where applicable) end use or user identified; functionally redundant buildings with new use agreed but not yet implemented.

NOTE: If the priority category has changed since the 2009 register, the previous category is given in brackets.

ABBREVIATIONS CA LB/LBs NP RPG SM/SMs UA WHS

SITE NAME:	Bell barrow on Blackhill Clump 470m north of Mintern's Ferry, Bere Regis			
DESIGNATION:	Scheduled Monument (No. 29052)	CONDITION:	Generally unsatisfactory with major localised problems	
PRINCIPAL VULNERABILITY:	Forestry	TREND:	Declining	
DWNERSHIP:	Private	CONTACT:	Shane Gould 0117 9750726	
ITE NAME:	Bowl barrow 190m north west of Bere D	own Farm, Bere Re	egis	
DESIGNATION:	Scheduled Monument (No. 28345)	CONDITION:	Extensive significant problems i.e. under plough, collapse	
PRINCIPAL VULNERABILITY:	Arable ploughing	TREND:	Declining	
OWNERSHIP:	Private	CONTACT:	Shane Gould 0117 9750726	
SITE NAME:	Bowl barrow 515m south of the southern	extent of Horse C	Close Plantation, Bere Regis	
DESIGNATION:	Scheduled Monument (No. 28362)	CONDITION:	Extensive significant problems i.e. under plough, collapse	
PRINCIPAL VULNERABILITY:	Arable ploughing	TREND:	Declining	
OWNERSHIP:	Private	CONTACT:	Shane Gould 0117 9750726	
SITE NAME:	Bowl barrow 590m north east of Bere Do	own Farm, Bere Reg	gis	
DESIGNATION:	Scheduled Monument (No. 28347)	CONDITION:	Extensive significant problems i.e. under plough, collapse	
PRINCIPAL VULNERABILITY:	Arable ploughing	TREND:	Declining	
OWNERSHIP:	Private	CONTACT:	Shane Gould 0117 9750726	
SITE NAME:	Bowl barrow 610m east of Bere Heath Fa	rm, Bere Regis		
DESIGNATION:	Scheduled Monument (No. 28376)	CONDITION:	Generally unsatisfactory with major localised problems	
PRINCIPAL VULNERABILITY:	Extensive animal burrowing	TREND:	Declining	
OWNERSHIP:	Government or Agency	CONTACT:	Shane Gould 0117 9750726	
SITE NAME:	Bowl barrow 790m north east of Hayward	ds Farm, Bere Regis	5	
DESIGNATION:	Scheduled Monument (No. 28394)	CONDITION:	Extensive significant problems i.e. under plough, collapse	
PRINCIPAL VULNERABILITY:	Arable ploughing	TREND:	Declining	
OWNERSHIP:	Other	CONTACT:	Shane Gould 0117 9750726	
SITE NAME:	Bowl barrow on Warren Heath, 350m sou	th west of Warren	House, Bere Regis	
DESIGNATION:	Scheduled Monument (No. 33161)	CONDITION:	Extensive significant problems i.e. under plough, collapse	
PRINCIPAL VULNERABILITY:	Arable ploughing	TREND:	Unknown	
OWNERSHIP:	Private	CONTACT:	Shane Gould 0117 9750726	
SITE NAME:	Four bowl barrows 240m east of Oak Co	ttage, Bere Regis		
DESIGNATION:	Scheduled Monument (No. 28367)	CONDITION:	Generally unsatisfactory with major localised problems	
PRINCIPAL VULNERABILITY:	Forestry	TREND:	Declining	

- A Immediate risk of further rapid deterioration or loss of fabric; no solution agreed.

 B Immediate risk of further rapid deterioration or loss of fabric; solution agreed but not yet implemented.
- C Slow decay; no solution agreed.
- D Slow decay; solution agreed but not yet implemented.
- E Under repair or in fair to good repair, but no user identified; or under threat of vacancy with no obvious new user (applicable only to buildings capable of beneficial use).

SITE NAME:	TE NAME: Four bowl barrows 600m east and 650m north east of Haywards Farm, Bere Regis				
DESIGNATION:	Scheduled Monument (No. 28395)	CONDITION:	Extensive significant problems i.e. under plough, collapse		
PRINCIPAL VULNERABILITY:	Arable ploughing	TREND:	Declining		
DWNERSHIP:	Other	CONTACT:	Shane Gould 0117 9750726		
TITE NAME:	Group of six bowl barrows, forming a round barrow cemetery on Black Hill, Bere Regis				
DESIGNATION:	Scheduled Monument (No. 29050)	CONDITION:	Extensive significant problems i.e. under plough, collapse		
PRINCIPAL VULNERABILITY:	Arable ploughing	TREND:	Unknown		
OWNERSHIP:	Private	CONTACT:	Shane Gould 0117 9750726		
SITE NAME:	Long barrow on Bere Down, 1100m nort	h east of Roke Barr	n, Bere Regis		
DESIGNATION:	Scheduled Monument (No. 28393)	CONDITION:	Extensive significant problems i.e. under plough, collapse		
PRINCIPAL VULNERABILITY:	Arable ploughing	TREND:	Declining		
OWNERSHIP:	Private	CONTACT:	Shane Gould 0117 9750726		
SITE NAME:	The End Barrow, a bowl barrow 320m so	uth west of White I	House, Bere Regis		
DESIGNATION:	Scheduled Monument (No. 29053)	CONDITION:	Generally unsatisfactory with major localised problems		
PRINCIPAL VULNERABILITY:	Arable clipping	TREND:	Declining		
OWNERSHIP:	Private	CONTACT:	Shane Gould 0117 9750726		
SITE NAME:	Three bowl barrows 230m south west of	Haywards Farm, Be	ere Regis		
DESIGNATION:	Scheduled Monument (No. 28397)	CONDITION:	Extensive significant problems i.e. under plough, collapse		
PRINCIPAL VULNERABILITY:	Arable ploughing	TREND:	Declining		
OWNERSHIP:	Private	CONTACT:	Shane Gould 0117 9750726		
SITE NAME:	Three bowl barrows 650m south west of	Bere Down Farm,	Bere Regis		
DESIGNATION:	Scheduled Monument (No. 29082)	CONDITION:	Extensive significant problems i.e. under plough, collapse		
PRINCIPAL VULNERABILITY:	Arable ploughing	TREND:	Declining		
OWNERSHIP:	Private	CONTACT:	Shane Gould 0117 9750726		
SITE NAME:	Two bell barrows and a bowl barrow, 200	m north east of Ha	ywards Farm, Bere Regis		
DESIGNATION:	Scheduled Monument (No. 28396)	CONDITION:	Extensive significant problems i.e. under plough, collapse		
PRINCIPAL VULNERABILITY:	Arable ploughing	TREND:	Declining		
OWNERSHIP:	Other	CONTACT:	Shane Gould 0117 9750726		
SITE NAME:	Two bowl barrows on South Heath, 900m	SSE of The Bungal	ow, Bere Regis		
DESIGNATION:	Scheduled Monument (No. 28335)	CONDITION:	Generally unsatisfactory with major localised problems		
	C	TOPLID	Declining		
PRINCIPAL VULNERABILITY:	Scrub / tree growth	TREND:	Deciming		

- A Immediate risk of further rapid deterioration or loss of fabric; no solution agreed.

 B Immediate risk of further rapid deterioration or loss of fabric; solution agreed but not yet implemented.
- C Slow decay; no solution agreed.
- D Slow decay; solution agreed but not yet implemented.
- E Under repair or in fair to good repair, but no user identified; or under threat of vacancy with no obvious new user (applicable only to buildings capable of beneficial use).
- F Repair scheme in progress and (where applicable) end use or user identified; functionally redundant buildings with new use agreed but not yet implemented.

	SITE NAME: Bowl barrow 800m NNW of West Morden Farm, Bloxworth				
DESIGNATION:	Scheduled Monument (No. 28365)	CONDITION:	Extensive significant problems i.e. under plough, collapse		
PRINCIPAL VULNERABILITY:	Arable ploughing	TREND:	Declining		
DWNERSHIP:	Private	CONTACT:	Shane Gould 0117 9750726		
ITE NAME:	Bowl barrow on Bloxworth Down, 740m s	south of Marsh Far	m, Bloxworth		
designation:	Scheduled Monument (No. 29073)	CONDITION:	Extensive significant problems i.e. under plough, collapse		
PRINCIPAL VULNERABILITY:	Arable ploughing	TREND:	Declining		
DWNERSHIP:	Private	CONTACT:	Shane Gould 0117 9750726		
ITE NAME:	Round barrow cemetery on Bloxworth De	own, Bloxworth			
designation:	Scheduled Monument (No. 29071)	CONDITION:	Extensive significant problems i.e. under plough, collapse		
PRINCIPAL VULNERABILITY:	Arable ploughing	TREND:	Declining		
DWNERSHIP:	Other	CONTACT:	Shane Gould 0117 9750726		
ITE NAME:	Three bowl barrows on Bloxworth Down	, 800m west of Bot	any Bay Barn, Bloxworth		
designation:	Scheduled Monument (No. 29072)	CONDITION:	Extensive significant problems i.e. under plough, collapse		
PRINCIPAL VULNERABILITY:	Arable ploughing	TREND:	Declining		
DWNERSHIP:	Other	CONTACT:	Shane Gould 0117 9750726		
TITE NAME:	Bowl barrow 200m south east of Hill Barn	: one of a group of	f three barrows, Chaldon Herring		
DESIGNATION:	Scheduled Monument (No. 21954)	CONDITION:	Extensive significant problems		
			i.e. under plough, collapse		
PRINCIPAL VULNERABILITY:	Arable ploughing	TREND:	Declining		
DWNERSHIP:	Private	CONTACT:	Shane Gould 0117 9750726		
TITE NAME:	Bowl barrow 470m south east of Down Bar	n: an outlier of the	Chaldon Down barrow group, Chaldon He		
	Cabadulad Manussant (Na 210E1)		E		
designation:	Scheduled Monument (No. 21951)	CONDITION:	Extensive significant problems i.e. under plough, collapse		
	Arable ploughing	CONDITION: TREND:	9 ,		
DESIGNATION: PRINCIPAL VULNERABILITY: DWNERSHIP:	,		i.e. under plough, collapse		
PRINCIPAL VULNERABILITY:	Arable ploughing	TREND: CONTACT:	i.e. under plough, collapse Declining Shane Gould 0117 9750726		
PRINCIPAL VULNERABILITY: DWNERSHIP:	Arable ploughing Private Bowl barrow 550m south of Chaldon Dov	TREND: CONTACT:	i.e. under plough, collapse Declining Shane Gould 0117 9750726		
RINCIPAL VULNERABILITY: DWNERSHIP: ITE NAME: DESIGNATION:	Arable ploughing Private Bowl barrow 550m south of Chaldon Dov round barrow cemetery, Chaldon Herring	trend: contact: vn Buildings: part (i.e. under plough, collapse Declining Shane Gould 0117 9750726 of the Chaldon Down Generally unsatisfactory		
RINCIPAL VULNERABILITY: DWNERSHIP: ITE NAME: DESIGNATION: RINCIPAL VULNERABILITY:	Arable ploughing Private Bowl barrow 550m south of Chaldon Dov round barrow cemetery, Chaldon Herring Scheduled Monument (No. 21955)	TREND: CONTACT: Vn Buildings: part (CONDITION:	i.e. under plough, collapse Declining Shane Gould 0117 9750726 of the Chaldon Down Generally unsatisfactory with major localised problems		
PRINCIPAL VULNERABILITY: DWNERSHIP: ITE NAME:	Arable ploughing Private Bowl barrow 550m south of Chaldon Dov round barrow cemetery, Chaldon Herring Scheduled Monument (No. 21955) Arable ploughing	TREND: CONTACT: VN Buildings: part (CONDITION: TREND: CONTACT: VN Buildings:	i.e. under plough, collapse Declining Shane Gould 0117 9750726 of the Chaldon Down Generally unsatisfactory with major localised problems Declining Shane Gould 0117 9750726		
PRINCIPAL VULNERABILITY: DWNERSHIP: ITE NAME: DESIGNATION: PRINCIPAL VULNERABILITY: DWNERSHIP:	Arable ploughing Private Bowl barrow 550m south of Chaldon Dov round barrow cemetery, Chaldon Herring Scheduled Monument (No. 21955) Arable ploughing Private Bowl barrow 650m south of Chaldon Dov	TREND: CONTACT: VN Buildings: part (CONDITION: TREND: CONTACT: VN Buildings:	i.e. under plough, collapse Declining Shane Gould 0117 9750726 of the Chaldon Down Generally unsatisfactory with major localised problems Declining Shane Gould 0117 9750726 Herring Generally unsatisfactory		
PRINCIPAL VULNERABILITY: DWNERSHIP: ITE NAME: DESIGNATION: DWNERSHIP: DWNERSHIP: ITE NAME:	Arable ploughing Private Bowl barrow 550m south of Chaldon Dov round barrow cemetery, Chaldon Herring Scheduled Monument (No. 21955) Arable ploughing Private Bowl barrow 650m south of Chaldon Dov part of the Chaldon Down round barrow	TREND: CONTACT: Vn Buildings: part of the condition: TREND: CONTACT: vn Buildings: cemetery, Chaldon	i.e. under plough, collapse Declining Shane Gould 0117 9750726 of the Chaldon Down Generally unsatisfactory with major localised problems Declining Shane Gould 0117 9750726 Herring		

- A Immediate risk of further rapid deterioration or loss of fabric; no solution agreed.

 B Immediate risk of further rapid deterioration or loss of fabric; solution agreed but not yet implemented.
- C Slow decay; no solution agreed.
- D Slow decay; solution agreed but not yet implemented.
- E Under repair or in fair to good repair, but no user identified; or under threat of vacancy with no obvious new user (applicable only to buildings capable of beneficial use).
- F Repair scheme in progress and (where applicable) end use or user identified; functionally redundant buildings with new use agreed but not yet implemented.

SITE NAME:	Bowl barrow 660m south of Chaldon Dov part of the Chaldon Down round barrow	0	Herring
DESIGNATION:	Scheduled Monument (No. 21957)	CONDITION:	Generally unsatisfactory
			with major localised problems
PRINCIPAL VULNERABILITY:	Arable ploughing	TREND:	Declining
DWNERSHIP:	Private	CONTACT:	Shane Gould 0117 9750726
ITE NAME:	Bowl barrow to the west of Five Marys: an	outlier to the Five N	Marys round barrow cemetery, Chaldon Herri
DESIGNATION:	Scheduled Monument (No. 21907)	CONDITION:	Generally satisfactory but with significant localised problems
PRINCIPAL VULNERABILITY:	Other	TREND:	Stable
DWNERSHIP:	Private	CONTACT:	Shane Gould 0117 9750726
ITE NAME:	The Round Pound, an enclosure on Chald	on Down, Chaldon	Herring
DESIGNATION:	Scheduled Monument (No. 29084)	CONDITION:	Generally unsatisfactory with major localised problems
PRINCIPAL VULNERABILITY:	Arable clipping	TREND:	Declining
OWNERSHIP:	Private	CONTACT:	Shane Gould 0117 9750726
SITE NAME:	Two bowl barrows 200m south east of Hi	II Barn: two of a gro	oup of three barrows, Chaldon Herring
DESIGNATION:	Scheduled Monument (No. 21953)	CONDITION:	Extensive significant problems i.e. under plough, collapse
PRINCIPAL VULNERABILITY:	Arable ploughing	TREND:	Declining
	1 0 0		8
OWNERSHIP:	Wardstone Rarrow a bowl barrow on the	CONTACT:	Shane Gould 0117 9750726
SITE NAME:	Wardstone Barrow: a bowl barrow on the 300m south of Chideock Farm, Chaldon F Scheduled Monument (No. 21913)	Dorset coastal ric	lge Generally unsatisfactory
ITE NAME:	Wardstone Barrow: a bowl barrow on the 300m south of Chideock Farm, Chaldon F Scheduled Monument (No. 21913)	Dorset coastal rice	lge Generally unsatisfactory with major localised problems
ite name: Designation:	Wardstone Barrow: a bowl barrow on the 300m south of Chideock Farm, Chaldon F Scheduled Monument (No. 21913) Arable clipping	Dorset coastal rice Herring CONDITION: TREND:	ge Generally unsatisfactory with major localised problems Declining
ITE NAME: DESIGNATION: RINCIPAL VULNERABILITY:	Wardstone Barrow: a bowl barrow on the 300m south of Chideock Farm, Chaldon F Scheduled Monument (No. 21913)	Dorset coastal rice	lge Generally unsatisfactory with major localised problems
DESIGNATION: PRINCIPAL VULNERABILITY: DWNERSHIP:	Wardstone Barrow: a bowl barrow on the 300m south of Chideock Farm, Chaldon F Scheduled Monument (No. 21913) Arable clipping	e Dorset coastal rice Herring CONDITION: TREND: CONTACT:	ge Generally unsatisfactory with major localised problems Declining
ITE NAME: DESIGNATION: RINCIPAL VULNERABILITY: DWNERSHIP: ITE NAME:	Wardstone Barrow: a bowl barrow on the 300m south of Chideock Farm, Chaldon F Scheduled Monument (No. 21913) Arable clipping Private	e Dorset coastal rice Herring CONDITION: TREND: CONTACT:	Generally unsatisfactory with major localised problems Declining Shane Gould 0117 9750726 Generally unsatisfactory
DESIGNATION: PRINCIPAL VULNERABILITY: DWNERSHIP: SITE NAME: DESIGNATION:	Wardstone Barrow: a bowl barrow on the 300m south of Chideock Farm, Chaldon F Scheduled Monument (No. 21913) Arable clipping Private Bowl barrow on Creech Barrow hill, Chur Scheduled Monument (No. 28308)	e Dorset coastal rice Herring CONDITION: TREND: CONTACT:	Generally unsatisfactory with major localised problems Declining Shane Gould 0117 9750726
DESIGNATION: PRINCIPAL VULNERABILITY: DWNERSHIP: DESIGNATION: PRINCIPAL VULNERABILITY:	Wardstone Barrow: a bowl barrow on the 300m south of Chideock Farm, Chaldon H Scheduled Monument (No. 21913) Arable clipping Private Bowl barrow on Creech Barrow hill, Chur	CONDITION: CONDITION: TREND: CONTACT: CONDITION:	Generally unsatisfactory with major localised problems Declining Shane Gould 0117 9750726 Generally unsatisfactory with major localised problems
DESIGNATION: PRINCIPAL VULNERABILITY: DWNERSHIP: DESIGNATION: PRINCIPAL VULNERABILITY: DWNERSHIP:	Wardstone Barrow: a bowl barrow on the 300m south of Chideock Farm, Chaldon F Scheduled Monument (No. 21913) Arable clipping Private Bowl barrow on Creech Barrow hill, Chur Scheduled Monument (No. 28308) Plant growth	CONDITION: TREND: CONTACT: TREND: CONDITION: TREND: CONDITION: TREND: CONTACT:	Generally unsatisfactory with major localised problems Declining Shane Gould 0117 9750726 Generally unsatisfactory with major localised problems Declining Shane Gould 0117 9750726
DESIGNATION: PRINCIPAL VULNERABILITY: DWNERSHIP: DESIGNATION: PRINCIPAL VULNERABILITY: DWNERSHIP: DWNERSHIP:	Wardstone Barrow: a bowl barrow on the 300m south of Chideock Farm, Chaldon F Scheduled Monument (No. 21913) Arable clipping Private Bowl barrow on Creech Barrow hill, Chur Scheduled Monument (No. 28308) Plant growth Private	CONDITION: TREND: CONTACT: TREND: CONDITION: TREND: CONDITION: TREND: CONTACT:	Generally unsatisfactory with major localised problems Declining Shane Gould 0117 9750726 Generally unsatisfactory with major localised problems Declining Shane Gould 0117 9750726 tle Generally unsatisfactory
ITE NAME: DESIGNATION: RINCIPAL VULNERABILITY: DWNERSHIP: ITE NAME: DESIGNATION: ITE NAME: DWNERSHIP: ITE NAME: DWNERSHIP:	Wardstone Barrow: a bowl barrow on the 300m south of Chideock Farm, Chaldon F Scheduled Monument (No. 21913) Arable clipping Private Bowl barrow on Creech Barrow hill, Chur Scheduled Monument (No. 28308) Plant growth Private Bowl barrow 760m south west of Afflington Scheduled Monument (No. 33207)	CONDITION: TREND: CONDITION: TREND: CONDITION: TREND: CONTACT: TREND: CONTACT: TREND: CONTACT:	Generally unsatisfactory with major localised problems Declining Shane Gould 0117 9750726 Generally unsatisfactory with major localised problems Declining Shane Gould 0117 9750726 tle Generally unsatisfactory with major localised problems
DESIGNATION: PRINCIPAL VULNERABILITY: DOWNERSHIP: DESIGNATION: PRINCIPAL VULNERABILITY: DOWNERSHIP: DESIGNATION: PRINCIPAL VULNERABILITY: DESIGNATION:	Wardstone Barrow: a bowl barrow on the 300m south of Chideock Farm, Chaldon F Scheduled Monument (No. 21913) Arable clipping Private Bowl barrow on Creech Barrow hill, Chur Scheduled Monument (No. 28308) Plant growth Private Bowl barrow 760m south west of Afflington	CONDITION: TREND: CONTACT: TREND: CONTACT: TREND: CONTACT: TREND: CONTACT: CONTACT: CONTACT: CONDITION:	Generally unsatisfactory with major localised problems Declining Shane Gould 0117 9750726 Generally unsatisfactory with major localised problems Declining Shane Gould 0117 9750726 tle Generally unsatisfactory
DESIGNATION: PRINCIPAL VULNERABILITY: DOWNERSHIP: DESIGNATION: PRINCIPAL VULNERABILITY: DOWNERSHIP: DESIGNATION: PRINCIPAL VULNERABILITY: DESIGNATION:	Wardstone Barrow: a bowl barrow on the 300m south of Chideock Farm, Chaldon F Scheduled Monument (No. 21913) Arable clipping Private Bowl barrow on Creech Barrow hill, Chur Scheduled Monument (No. 28308) Plant growth Private Bowl barrow 760m south west of Afflington Scheduled Monument (No. 33207) Arable clipping Other	CONDITION: TREND: CONTACT: TREND: CONTACT: TREND: CONTACT: TREND: CONTACT: TREND: CONDITION: TREND: CONDITION: TREND: CONDITION:	Generally unsatisfactory with major localised problems Declining Shane Gould 0117 9750726 Generally unsatisfactory with major localised problems Declining Shane Gould 0117 9750726 tle Generally unsatisfactory with major localised problems Declining
DESIGNATION: PRINCIPAL VULNERABILITY: DWNERSHIP: DESIGNATION: PRINCIPAL VULNERABILITY: DWNERSHIP: DESIGNATION: PRINCIPAL VULNERABILITY: DWNERSHIP: DESIGNATION: PRINCIPAL VULNERABILITY: DWNERSHIP: DWNERSHIP:	Wardstone Barrow: a bowl barrow on the 300m south of Chideock Farm, Chaldon F Scheduled Monument (No. 21913) Arable clipping Private Bowl barrow on Creech Barrow hill, Chur Scheduled Monument (No. 28308) Plant growth Private Bowl barrow 760m south west of Afflington Scheduled Monument (No. 33207) Arable clipping Other Bowl barrow on Swyre Head, Corfe Castle	CONDITION: TREND: CONTACT: TREND: CONTACT: TREND: CONTACT: TREND: CONTACT: TREND: CONDITION: TREND: CONDITION: TREND: CONDITION: TREND: CONTACT:	Generally unsatisfactory with major localised problems Declining Shane Gould 0117 9750726 Generally unsatisfactory with major localised problems Declining Shane Gould 0117 9750726 tle Generally unsatisfactory with major localised problems Declining Shane Gould 0117 9750726
DESIGNATION: PRINCIPAL VULNERABILITY: DWNERSHIP: DESIGNATION: PRINCIPAL VULNERABILITY: DWNERSHIP: DESIGNATION: PRINCIPAL VULNERABILITY: DWNERSHIP: DESIGNATION: PRINCIPAL VULNERABILITY: DWNERSHIP: DWNERSHIP:	Wardstone Barrow: a bowl barrow on the 300m south of Chideock Farm, Chaldon H. Scheduled Monument (No. 21913) Arable clipping Private Bowl barrow on Creech Barrow hill, Chur Scheduled Monument (No. 28308) Plant growth Private Bowl barrow 760m south west of Afflington Scheduled Monument (No. 33207) Arable clipping Other Bowl barrow on Swyre Head, Corfe Castle Scheduled Monument (No. 33180)	CONDITION: TREND: CONTACT: TREND: CONTACT: TREND: CONTACT: TREND: CONTACT: TREND: CONDITION: TREND: CONDITION: TREND: CONDITION:	Generally unsatisfactory with major localised problems Declining Shane Gould 0117 9750726 Generally unsatisfactory with major localised problems Declining Shane Gould 0117 9750726 tle Generally unsatisfactory with major localised problems Declining Shane Gould 0117 9750726 Generally unsatisfactory with major localised problems Declining Shane Gould 0117 9750726
OWNERSHIP: DESIGNATION: PRINCIPAL VULNERABILITY: DESIGNATION: PRINCIPAL VULNERABILITY: OWNERSHIP: SITE NAME: DESIGNATION: PRINCIPAL VULNERABILITY: OWNERSHIP: DESIGNATION: PRINCIPAL VULNERABILITY: OWNERSHIP: DESIGNATION: PRINCIPAL VULNERABILITY: DESIGNATION:	Wardstone Barrow: a bowl barrow on the 300m south of Chideock Farm, Chaldon F Scheduled Monument (No. 21913) Arable clipping Private Bowl barrow on Creech Barrow hill, Chur Scheduled Monument (No. 28308) Plant growth Private Bowl barrow 760m south west of Afflington Scheduled Monument (No. 33207) Arable clipping Other Bowl barrow on Swyre Head, Corfe Castle	CONDITION: TREND: CONTACT: TREND: CONTACT: TREND: CONTACT: TREND: CONTACT: TREND: CONDITION: TREND: CONDITION: TREND: CONDITION: TREND: CONTACT:	Generally unsatisfactory with major localised problems Declining Shane Gould 0117 9750726 Generally unsatisfactory with major localised problems Declining Shane Gould 0117 9750726 tle Generally unsatisfactory with major localised problems Declining Shane Gould 0117 9750726 Generally unsatisfactory with major localised problems Declining Shane Gould 0117 9750726

- A Immediate risk of further rapid deterioration or loss of fabric; no solution agreed.

 B Immediate risk of further rapid deterioration or loss of fabric; solution agreed but not yet implemented.
- C Slow decay; no solution agreed.
- D Slow decay; solution agreed but not yet implemented.
- E Under repair or in fair to good repair, but no user identified; or under threat of vacancy with no obvious new user (applicable only to buildings capable of beneficial use).
- F Repair scheme in progress and (where applicable) end use or user identified; functionally redundant buildings with new use agreed but not yet implemented.

with major localised problems Plant growth Plant growth Private Privat	SITE NAME:	The Rings: a ringwork and bailey and a Civil War battery 400m south west of Corfe Castle, Corfe Castle					
Extensive animal burrowing coversion Declining coversion Private Private coversion Private Private Private Coversion Pri	DESIGNATION:	Scheduled Monument (No. 21968)	CONDITION:				
Private Coninci Shane Gould 0.117.9750726 Three bowl barrows in Holme Lane Plantation, 200m south west of Squirrel's Cottages, East Holme Presonance Scheduled Monument (No. 20095) Constitute Scheduled Monument (No. 20095) Constitute Private Private Constitute Private Constitute P	PRINCIPAL VULNERABILITY:	Extensive animal burrowing	TREND:				
Scheduled Monument (No. 29095) CONDITION Generally unsatisfactory with major localised problems Plant growth Private Private Private Flower's Barrow: a small multivallate hillfort and associated outwork on Rings Hill, East Lulworth Sastemations Scheduled Monument (No. 21942) CORRIGHOUS Stare Gould 0117 9750726 STREAMS CORRIGHOUS CONTROL Stare Gould 0117 9750726 STREAMS CORRIGHOUS CONTROL Stare Gould 0117 9750726 STREAMS CORRIGHOUS CONTROL Stare Gould 0117 9750726 Two barrows known as "Water Barrows" 650m WNIV of Whiteway Farm: part of a round barrow cemetery to the south east of East Lulworth, East Lulworth Scheduled Monument (No. 21939) Scheduled Monument (No. 21939) Scheduled Monument of No. 20081) Extensive animal burrowing TRAD Declining CONTROL Stare Gould 0117 9750726 STREAMS CORRIGHOUS CONTROL STARE GOULD 0117 9750726 STREAMS CONTROL STARE STARE GOULD 0117 9750726 STREAMS CONTROL STARE	OWNERSHIP:		CONTACT:	Shane Gould 0117 9750726			
with major localised problems Plant growth Plant growth Private Privat	SITE NAME:	Three bowl barrows in Holme Lane Plantation, 200m south west of Squirrel's Cottages, East Holme					
Private Contact: Shane Gould 0117 9750726 Figure's Barrow: a small multivallate hillfort and associated outwork on Rings Hill, East Lulworth Desonation Scheduled Monument (No. 21942) Condition Extensive significant problems i.e. under plough, collapse part of a round barrow cemetery to the south east of East Lulworth, East Lulworth Scheduled Monument (No. 21939) Condition Scheduled Monument (No. 21939) Scheduled Monument (No. 2939) Scheduled Monument (No. 2939) Scheduled Monument (No. 29381) Scheduled	DESIGNATION:	Scheduled Monument (No. 29095)	CONDITION:	,			
Flower's Barrow: a small multivallate hillfort and associated outwork on Rings Hill, East Lulworth Scheduled Monument (No. 21942) Condone Stensive significant problems i.e. under plough, collapse RRNGIBL VALNERMALITY: Constal erosion Defining Ownerselle Other Control Two barrows known as 'Water Barrows' 650m WNW of Whiteway Farm: part of a round barrow cemetery to the south east of East Lulworth, East Lulworth Scheduled Monument (No. 21939) Condone Extensive significant problems i.e. under plough, collapse Extensive significant problems i.e. under plough, collapse Extensive significant problems i.e. under plough, collapse Condone Extensive significant problems i.e. under plough, collapse Extensive significant problems i.e. under plough, collapse i.e. under plough, collapse i.e. under plough, collapse i.e. under ploug	PRINCIPAL VULNERABILITY:	Plant growth	TREND:	Declining			
Scheduled Monument (No. 21942) CONDITION Extensive significant problems i.e. under plough, collapse MINISTRAFF Other COastal erosion THEND: Declining Other Two barrows known as "Water Barrows' 650m WNW of Whiteway Farm: part of a round barrow cemetery to the south east of East Lulworth, East Lulworth Scheduled Monument (No. 21939) CONDITION Extensive significant problems i.e. under plough, collapse MINISTRAFF Bowlesself Extensive animal burrowing TREND: Declining OWNERSHIP Bowl barrow 60m north east of Hethfelton Farm, East Stoke Scheduled Monument (No. 29081) CONDITION Scheduled Monument (No. 29081) CONDITION Scheduled Monument (No. 29081) CONDITION Scheduled Monument (No. 29088) CONTINCT: Shane Gould 0117 9750726 STENDE SWINCRAFFULLIERABILITY: Scrub / tree growth TREND: Declining Private Bowl barrow on Farm Heath, 470m south east of Hill Cottages, East Stoke SESSIONATION: Scheduled Monument (No. 29058) CONDITION SCHEDING SCHEDUL VILLERABILITY: Scrub / tree growth TREND: Declining Private Bowl barrow on Farm Heath, 480m south east of Hill Cottages, East Stoke SCHEDUL VILLERABILITY: Scrub / tree growth TREND: Declining Private Bowl barrow on Farm Heath, 480m south east of Hill Cottages, East Stoke SCHEDUL VILLERABILITY: Scheduled Monument (No. 29057) CONDITION Generally unsatisfactory with major localised problems Private Bowl barrow on Farm Heath, 480m south east of Hill Cottages, East Stoke SCHEDUL VILLERABILITY: Scheduled Monument (No. 29057) CONDITION Generally unsatisfactory with major localised problems Private Round barrow cemetery on West Holme Heath, 850m north west of Hurst Mill, East Stoke SCHEDUL VILLERABILITY: Scheduled Monument (No. 21923) CONDITION Generally unsatisfactory with major localised problems Declining Declining	OWNERSHIP:	Private	CONTACT:	Shane Gould 0117 9750726			
i.e. under plough, collapse Declining Declinin	SITE NAME:	Flower's Barrow: a small multivallate hillfo	rt and associated o	utwork on Rings Hill, East Lulworth			
Coastal erosion TRAND Declining Other Contract: Shane Gould 0117 9750726 Two barrows known as 'Water Barrows' 650m WNW of Whiteway Farm: part of a round barrow cemetery to the south east of East Lulworth. East Lulworth Description: Extensive significant problems i.e. under plough, collapse PRINCIPLY VULNERABUM: Extensive animal burrowing TRAND Declining OWNERSHIP Bowl barrow 60m north east of Hethfelton Farm, East Stoke DESCRIPTION: Scheduled Monument (No. 29081) CONTRACT: Shane Gould 0117 9750726 STRINGE Bowl barrow 60m north east of Hethfelton Farm, East Stoke DESCRIPTION: Scheduled Monument (No. 29081) CONTRACT: Shane Gould 0117 9750726 STRINGE Bowl barrow on Farm Heath, 470m south east of Hill Cottages, East Stoke DESCRIPTION: Scheduled Monument (No. 29058) CONTRACT: Shane Gould 0117 9750726 STRINGE Bowl barrow on Farm Heath, 470m south east of Hill Cottages, East Stoke DESCRIPTION: Scheduled Monument (No. 29058) CONTRACT: Shane Gould 0117 9750726 STRINGE Bowl barrow on Farm Heath, 480m south east of Hill Cottages, East Stoke DESCRIPTION: Scheduled Monument (No. 29057) CONTRACT: Shane Gould 0117 9750726 STRINGE Bowl barrow on Farm Heath, 480m south east of Hill Cottages, East Stoke DESCRIPTION: Scheduled Monument (No. 29057) CONTRACT: Shane Gould 0117 9750726 STRINGE Bowl barrow on Farm Heath, 480m south east of Hill Cottages, East Stoke DESCRIPTION: Scheduled Monument (No. 29057) CONTRACT: Shane Gould 0117 9750726 STRINGE RANDE Bowl barrow cemetery on West Holme Heath, 850m north west of Hurst Mill, East Stoke DESCRIPTION: Scheduled Monument (No. 21923) CONTRACT: Shane Gould 0117 9750726 STRINGE RANDE Bowl barrow cemetery on West Holme Heath, 850m north west of Hurst Mill, East Stoke DESCRIPTION VALNERABUM: Other TRAND Declining	DESIGNATION:	Scheduled Monument (No. 21942)	CONDITION:	<u> </u>			
Two barrows known as 'Water Barrows' 650m WNW of Whiteway Farm: part of a round barrow cemetery to the south east of East Lulworth, East Lulworth Scheduled Monument (No. 21939) Scheduled Monument (No. 21939) Extensive significant problems i.e. under plough, collapse PRINCIPLE WILLIAM BUILTY Extensive animal burrowing TREND Declining Government or Agency CONTACT: Shane Gould 0117 9750726 Bowl barrow 60m north east of Hethfelton Farm, East Stoke Bosicionatione Scheduled Monument (No. 29081) CONDITION: Scheduled Monument (No. 29081) CONTACT: Shane Gould 0117 9750726 Bowl barrow on Farm Heath, 470m south east of Hill Cottages, East Stoke Bosicionatione Scheduled Monument (No. 29058) CONTACT: Shane Gould 0117 9750726 Bowl barrow on Farm Heath, 470m south east of Hill Cottages, East Stoke Scheduled Monument (No. 29058) CONDITION: Scheduled Monument (No. 29058) CONTACT: Shane Gould 0117 9750726 Bowl barrow on Farm Heath, 480m south east of Hill Cottages, East Stoke CONTACT: Shane Gould 0117 9750726 Bowl barrow on Farm Heath, 480m south east of Hill Cottages, East Stoke CONTACT: Shane Gould 0117 9750726 Bowl barrow on Farm Heath, 480m south east of Hill Cottages, East Stoke CONTACT: Shane Gould 0117 9750726 Bowl barrow on Farm Heath, 480m south east of Hill Cottages, East Stoke CONTACT: Shane Gould 0117 9750726 Bowl barrow on Farm Heath, 480m south east of Hill Cottages, East Stoke CONTACT: Shane Gould 0117 9750726 Bowl barrow cemetery on West Holme Heath, 850m north west of Hurst Mill, East Stoke CONTACT: Shane Gould 0117 9750726 CONTACT: Shane Gould 0117 9750726 CONTACT: Shane Gould 0117 9750726	PRINCIPAL VULNERABILITY:	Coastal erosion	TREND:				
Part of a round barrow cemetery to the south east of East Lulworth, East Lulworth DESIGNATION: Scheduled Monument (No. 21939) CONDITION: Extensive significant problems i.e. under plough, collapse RENCIPAL VULNERABUTY: Extensive animal burrowing TREND: Declining GOVERNMENT OF Agency CONTACT: Shane Gould 0117 9750726 STEENAME: BOWI barrow 60m north east of Hethfelton Farm, East Stoke DESIGNATION: Scheduled Monument (No. 29081) CONDITION: Generally unsatisfactory with major localised problems PRINCIPAL VULNERABUTY: Scrub / tree growth TREND: Declining OWNERSHIP: BOWI barrow on Farm Heath, 470m south east of Hill Cottages, East Stoke DESIGNATION: Scheduled Monument (No. 29058) SCHUB / tree growth TREND: Declining OWNERSHIP: Declining DESIGNATION: Scheduled Monument (No. 29057) SCHUB / tree growth DESIGNATION: Scheduled Monument (No. 29057) Scheduled Monument (No. 29057) SCHUB / tree growth DESIGNATION: Scheduled Monument (No. 29057) SCHUB / tree growth DESIGNATION: Scheduled Monument (No. 29057) SCHUB / tree growth DESIGNATION: Scheduled Monument (No. 29057) SCHUB / tree growth DESIGNATION: Scheduled Monument (No. 29057) SCHUB / tree growth DESIGNATION: Scheduled Monument (No. 29057) SCHUB / tree growth DESIGNATION: DESIGNATION: DECIGNING DESIGNATION: DECIGNING DESIGNATION: DECIGNING DESIGNATION: DECIGNING DESIGNATION: DE	OWNERSHIP:	Other	CONTACT:	Shane Gould 0117 9750726			
Part of a round barrow cemetery to the south east of East Lulworth, East Lulworth Designation: Scheduled Monument (No. 21939) CONDITION: Extensive significant problems i.e. under plough, collapse RINCIPAL VULNERABILITY: Extensive animal burrowing Extensive significant problems i.e. under plough, collapse Designation: Extensive significant problems i.e. under plough, collapse Declining Declining Declining Declining Designation: Scheduled Monument (No. 29081) Scrub / tree growth TREND: Declining D	SITE NAME:	Two barrows known as 'Water Barrows' 6	550m WNW of Wh	niteway Farm:			
i.e. under plough, collapse Declining Gownershie: Extensive animal burrowing Gownershie: Government or Agency Shane Gould 0117 9750726 Bowl barrow 60m north east of Hethfelton Farm, East Stoke DESIGNATION: Scheduled Monument (No. 29081) CONDITION: Generally unsatisfactory with major localised problems PRINCIPAL VULNERABILITY: Scrub / tree growth TREND: Declining Declining Devinate: Bowl barrow on Farm Heath, 470m south east of Hill Cottages, East Stoke DESIGNATION: Scheduled Monument (No. 29058) CONDITION: Generally unsatisfactory with major localised problems PRINCIPAL VULNERABILITY: Scrub / tree growth TREND: Declining Declining Devinate: Scrub / tree growth TREND: Declining Devinate: Shane Gould 0117 9750726 Bowl barrow on Farm Heath, 480m south east of Hill Cottages, East Stoke DESIGNATION: Scheduled Monument (No. 29057) CONTACT: Shane Gould 0117 9750726 Bowl barrow on Farm Heath, 480m south east of Hill Cottages, East Stoke DESIGNATION: Scheduled Monument (No. 29057) CONDITION: Generally unsatisfactory with major localised problems PRINCIPAL VULNERABILITY: Extensive animal burrowing TREND: Declining Declining Devinate: Round barrow cemetery on West Holme Heath, 850m north west of Hurst Mill, East Stoke DESIGNATION: Scheduled Monument (No. 21923) CONDITION: Generally unsatisfactory with major localised problems DESIGNATION: Scheduled Monument (No. 21923) CONDITION: Generally unsatisfactory with major localised problems DESIGNATION: Scheduled Monument (No. 21923) CONDITION: Generally unsatisfactory with major localised problems DESIGNATION: Scheduled Monument (No. 21923) Declining				•			
Extensive animal burrowing Government or Agency Bowl barrow 60m north east of Hethfelton Farm, East Stoke Strename: Bowl barrow 60m north east of Hethfelton Farm, East Stoke Scheduled Monument (No. 29081) CONDITION: Generally unsatisfactory with major localised problems Private Bowl barrow on Farm Heath, 470m south east of Hill Cottages, East Stoke Scheduled Monument (No. 29058) Scheduled Monument (No. 29058) Scheduled Monument (No. 29058) CONDITION: Generally unsatisfactory with major localised problems Private Bowl barrow on Farm Heath, 470m south east of Hill Cottages, East Stoke Scheduled Monument (No. 29058) CONDITION: Generally unsatisfactory with major localised problems Private CONTACT: Shane Gould 0117 9750726 Bowl barrow on Farm Heath, 480m south east of Hill Cottages, East Stoke Scheduled Monument (No. 29057) CONDITION: Generally unsatisfactory with major localised problems Private Bowl barrow on Farm Heath, 480m south east of Hill Cottages, East Stoke Scheduled Monument (No. 29057) CONDITION: Generally unsatisfactory with major localised problems Private CONTACT: Shane Gould 0117 9750726 CONTACT: Shane Gould 0117 9750726 Generally unsatisfactory with major localised problems Private Round barrow cemetery on West Holme Heath, 850m north west of Hurst Mill, East Stoke Scheduled Monument (No. 21923) CONDITION: Generally unsatisfactory with major localised problems CONTACT: Shane Gould 0117 9750726	DESIGNATION:	Scheduled Monument (No. 21939)	CONDITION:	Extensive significant problems			
Bowl barrow 60m north east of Hethfelton Farm, East Stoke Scheduled Monument (No. 29081) CONDITION: Generally unsatisfactory with major localised problems PRINCIPAL VULNERABLITY: Scrub / tree growth Bowl barrow on Farm Heath, 470m south east of Hill Cottages, East Stoke Scheduled Monument (No. 29058) Scheduled Monument (No. 29058) CONDITION: Generally unsatisfactory with major localised problems Private Bowl barrow on Farm Heath, 470m south east of Hill Cottages, East Stoke Scheduled Monument (No. 29058) CONDITION: Generally unsatisfactory with major localised problems Private CONTACT: Shane Gould 0117 9750726 STENAME: Bowl barrow on Farm Heath, 480m south east of Hill Cottages, East Stoke SEGONATION: Scheduled Monument (No. 29057) CONTACT: Shane Gould 0117 9750726 STENAME: Bowl barrow on Farm Heath, 480m south east of Hill Cottages, East Stoke SEGONATION: Scheduled Monument (No. 29057) CONDITION: Generally unsatisfactory with major localised problems PRINCIPAL VULNERABLITY: Extensive animal burrowing TREND: Declining Declining Private ROUND BARROWSHIP: Scheduled Monument (No. 21923) CONDITION: Generally unsatisfactory with major localised problems Scheduled Monument (No. 21923) CONDITION: Generally unsatisfactory with major localised problems				i.e. under plough, collapse			
Bowl barrow 60m north east of Hethfelton Farm, East Stoke Scheduled Monument (No. 29081) Scheduled Monument (No. 29081) Scheduled Monument (No. 29081) Scheduled Monument (No. 29081) Scheduled Monument (No. 20081) Scheduled Monument (No. 20081) Bowl barrow on Farm Heath, 470m south east of Hill Cottages, East Stoke Scheduled Monument (No. 29058) Scheduled Monument (No. 29057) Scheduled Monument (No. 29058) Scheduled Monument (No. 29058) Scheduled Monument (No. 29058) Scheduled Monument (No. 29059) Scheduled Monument (No. 29	PRINCIPAL VULNERABILITY:	Extensive animal burrowing	TREND:	9			
Scheduled Monument (No. 29081) CONDITION: Generally unsatisfactory with major localised problems Principal vulnerability: Scrub / tree growth Private CONTACT: Shane Gould 0117 9750726 STENAME: Bowl barrow on Farm Heath, 470m south east of Hill Cottages, East Stoke Designation: Generally unsatisfactory with major localised problems Private CONDITION: Generally unsatisfactory with major localised problems Private CONTACT: Shane Gould 0117 9750726 CONDITION: Generally unsatisfactory with major localised problems Private CONTACT: Shane Gould 0117 9750726 CONDITION: Generally unsatisfactory with major localised problems CONTACT: Shane Gould 0117 9750726 CONDITION: Generally unsatisfactory with major localised problems PRINCIPAL VULNERABILITY: Extensive animal burrowing TREND: Declining CONTACT: Shane Gould 0117 9750726	OWNERSHIP:	Government or Agency	CONTACT:	Shane Gould 0117 9750726			
With major localised problems PRINCIPAL VILNERABILITY: Scrub / tree growth TREND: Declining OWNERSHIP: Private CONTACT: Shane Gould 0117 9750726 SITE NAME: Bowl barrow on Farm Heath, 470m south east of Hill Cottages, East Stoke DESIGNATION: Scheduled Monument (No. 29058) CONDITION: Generally unsatisfactory with major localised problems PRINCIPAL VILNERABILITY: Scrub / tree growth TREND: Declining OWNERSHIP: Private CONTACT: Shane Gould 0117 9750726 SITE NAME: Bowl barrow on Farm Heath, 480m south east of Hill Cottages, East Stoke DESIGNATION: Scheduled Monument (No. 29057) CONDITION: Generally unsatisfactory with major localised problems PRINCIPAL VILNERABILITY: Extensive animal burrowing TREND: Declining OWNERSHIP: Private CONTACT: Shane Gould 0117 9750726 SITE NAME: Round barrow cemetery on West Holme Heath, 850m north west of Hurst Mill, East Stoke DESIGNATION: Scheduled Monument (No. 21923) CONDITION: Generally unsatisfactory with major localised problems PRINCIPAL VILNERABILITY: Other TREND: Declining Declining OWNERSHIP: Other PRINCIPAL VILNERABILITY: Other OTHER TREND: Declining	SITE NAME:	Bowl barrow 60m north east of Hethfelto	on Farm, East Stoke				
PRINCIPAL VULNERABILITY: Scrub / tree growth Private Bowl barrow on Farm Heath, 470m south east of Hill Cottages, East Stoke DESIGNATION: Scheduled Monument (No. 29058) CONDITION: Generally unsatisfactory with major localised problems Private CONTACT: Shane Gould 0117 9750726 CONDITION: Generally unsatisfactory with major localised problems Private CONTACT: Shane Gould 0117 9750726 CONDITION: Generally unsatisfactory with major localised problems Private Bowl barrow on Farm Heath, 480m south east of Hill Cottages, East Stoke DESIGNATION: Scheduled Monument (No. 29057) CONDITION: Generally unsatisfactory with major localised problems PRINCIPAL VULNERABILITY: Extensive animal burrowing TREND: Declining CONTACT: Shane Gould 0117 9750726 CONDITION: Generally unsatisfactory with major localised problems Private CONTACT: Shane Gould 0117 9750726 CONDITION: Generally unsatisfactory with major localised problems CONTACT: Shane Gould 0117 9750726 CONDITION: Generally unsatisfactory with major localised problems DESIGNATION: Scheduled Monument (No. 21923) CONDITION: Generally unsatisfactory with major localised problems PRINCIPAL VULNERABILITY: Other TREND: Declining	DESIGNATION:	Scheduled Monument (No. 29081)	CONDITION:	· · · · · · · · · · · · · · · · · · ·			
Bowl barrow on Farm Heath, 470m south east of Hill Cottages, East Stoke DESIGNATION: Scheduled Monument (No. 29058) CONDITION: Generally unsatisfactory with major localised problems PRINCIPAL VULNERABILITY: Scrub / tree growth Private Bowl barrow on Farm Heath, 480m south east of Hill Cottages, East Stoke Besignation: Scheduled Monument (No. 29057) CONDITION: Generally unsatisfactory with major localised problems PRINCIPAL VULNERABILITY: Extensive animal burrowing TREND: Declining Declining Declining TREND: Declining Declining TREND: Declining TREND: Declining Declining TREND: Declining Declining Declining Declining Declining Declining Declining Declining	DDIA ICIDAL VI II A IED A DII ITV	Scrub / trao growth	TDENID	,			
Bowl barrow on Farm Heath, 470m south east of Hill Cottages, East Stoke DESIGNATION: Scheduled Monument (No. 29058) CONDITION: Generally unsatisfactory with major localised problems PRINCIPAL VULNERABILITY: Scrub / tree growth TREND: Declining OWNERSHIP: Private CONTACT: Shane Gould 0117 9750726 SITE NAME: Bowl barrow on Farm Heath, 480m south east of Hill Cottages, East Stoke DESIGNATION: Scheduled Monument (No. 29057) CONDITION: Generally unsatisfactory with major localised problems PRINCIPAL VULNERABILITY: Extensive animal burrowing TREND: Declining OWNERSHIP: Private CONTACT: Shane Gould 0117 9750726 SITE NAME: Round barrow cemetery on West Holme Heath, 850m north west of Hurst Mill, East Stoke DESIGNATION: Scheduled Monument (No. 21923) CONDITION: Generally unsatisfactory with major localised problems PRINCIPAL VULNERABILITY: Other TREND: Declining		~		0			
DESIGNATION: Scheduled Monument (No. 29058) CONDITION: Generally unsatisfactory with major localised problems PRINCIPAL VULNERABILITY: Scrub / tree growth TREND: Declining OWNERSHIP: Private Bowl barrow on Farm Heath, 480m south east of Hill Cottages, East Stoke DESIGNATION: Scheduled Monument (No. 29057) CONDITION: Generally unsatisfactory with major localised problems PRINCIPAL VULNERABILITY: Extensive animal burrowing TREND: Declining Devinership: Round barrow cemetery on West Holme Heath, 850m north west of Hurst Mill, East Stoke DESIGNATION: Scheduled Monument (No. 21923) CONDITION: Generally unsatisfactory with major localised problems CONTACT: Shane Gould 0117 9750726	OWINERSHIP:	TTIVALE	CONTACT:	Shalle Gould 0117 7730720			
With major localised problems PRINCIPAL VULNERABILITY: Scrub / tree growth Private Bowl barrow on Farm Heath, 480m south east of Hill Cottages, East Stoke DESIGNATION: Scheduled Monument (No. 29057) CONDITION: Generally unsatisfactory with major localised problems PRINCIPAL VULNERABILITY: Extensive animal burrowing TREND: Declining Devinership: Private Round barrow cemetery on West Holme Heath, 850m north west of Hurst Mill, East Stoke DESIGNATION: Scheduled Monument (No. 21923) CONDITION: Generally unsatisfactory with major localised problems CONTACT: Shane Gould 0117 9750726 CONDITION: Generally unsatisfactory with major localised problems DESIGNATION: Other TREND: Declining	SITE NAME:	Bowl barrow on Farm Heath, 470m south	east of Hill Cottag	es, East Stoke			
Bowl barrow on Farm Heath, 480m south east of Hill Cottages, East Stoke DESIGNATION: Scheduled Monument (No. 29057) CONDITION: Generally unsatisfactory with major localised problems PRINCIPAL VULNERABILITY: Extensive animal burrowing TREND: Declining OWNERSHIP: Private CONTACT: Shane Gould 0117 9750726 Round barrow cemetery on West Holme Heath, 850m north west of Hurst Mill, East Stoke DESIGNATION: Scheduled Monument (No. 21923) CONDITION: Generally unsatisfactory with major localised problems PRINCIPAL VULNERABILITY: Other TREND: Declining	DESIGNATION:	Scheduled Monument (No. 29058)	CONDITION:	·			
Bowl barrow on Farm Heath, 480m south east of Hill Cottages, East Stoke DESIGNATION: Scheduled Monument (No. 29057) CONDITION: Generally unsatisfactory with major localised problems PRINCIPAL VULNERABILITY: Extensive animal burrowing TREND: Declining CONTACT: Shane Gould 0117 9750726 SITE NAME: Round barrow cemetery on West Holme Heath, 850m north west of Hurst Mill, East Stoke DESIGNATION: Scheduled Monument (No. 21923) CONDITION: Generally unsatisfactory with major localised problems PRINCIPAL VULNERABILITY: Other TREND: Declining	PRINCIPAL VULNERABILITY:	Scrub / tree growth	TREND:	Declining			
Designation: Scheduled Monument (No. 29057) CONDITION: Generally unsatisfactory with major localised problems PRINCIPAL VULNERABILITY: Extensive animal burrowing TREND: Declining OWNERSHIP: Private CONTACT: Shane Gould 0117 9750726 STE NAME: Round barrow cemetery on West Holme Heath, 850m north west of Hurst Mill, East Stoke DESIGNATION: Scheduled Monument (No. 21923) CONDITION: Generally unsatisfactory with major localised problems PRINCIPAL VULNERABILITY: Other TREND: Declining	OWNERSHIP:	Private	CONTACT:	Shane Gould 0117 9750726			
with major localised problems PRINCIPAL VULNERABILITY: Extensive animal burrowing TREND: Declining Declining Declining OWNERSHIP: CONTACT: Shane Gould 0117 9750726 Round barrow cemetery on West Holme Heath, 850m north west of Hurst Mill, East Stoke DESIGNATION: Scheduled Monument (No. 21923) CONDITION: Generally unsatisfactory with major localised problems PRINCIPAL VULNERABILITY: Other TREND: Declining	SITE NAME:	Bowl barrow on Farm Heath, 480m south	east of Hill Cottag	ges, East Stoke			
PRINCIPAL VULNERABILITY: Extensive animal burrowing TREND: Declining OWNERSHIP: Private CONTACT: Shane Gould 0117 9750726 Round barrow cemetery on West Holme Heath, 850m north west of Hurst Mill, East Stoke DESIGNATION: Scheduled Monument (No. 21923) CONDITION: Generally unsatisfactory with major localised problems PRINCIPAL VULNERABILITY: Other TREND: Declining	DESIGNATION:	Scheduled Monument (No. 29057)	CONDITION:	·			
Private CONTACT: Shane Gould 0117 9750726 Round barrow cemetery on West Holme Heath, 850m north west of Hurst Mill, East Stoke DESIGNATION: Scheduled Monument (No. 21923) CONDITION: Generally unsatisfactory with major localised problems PRINCIPAL VULNERABILITY: Other TREND: Declining	PRINCIPAL VULNERABILITY:	Extensive animal burrowing	TREND:	,			
DESIGNATION: Scheduled Monument (No. 21923) CONDITION: Generally unsatisfactory with major localised problems PRINCIPAL VULNERABILITY: Other TREND: Declining	OWNERSHIP:	-	CONTACT:	Shane Gould 0117 9750726			
with major localised problems PRINCIPAL VULNERABILITY: Other TREND: Declining	SITE NAME:	Round barrow cemetery on West Holme	Heath, 850m north	west of Hurst Mill, East Stoke			
PRINCIPAL VULNERABILITY: Other TREND: Declining	DESIGNATION:	Scheduled Monument (No. 21923)	CONDITION:				
•	PRINCIPAL VULNERABILITY:	Other	TREND:				
U ,	OWNERSHIP:	Government or Agency	CONTACT:				

- A Immediate risk of further rapid deterioration or loss of fabric; no solution agreed.

 Immediate risk of further rapid deterioration or loss of fabric; solution agreed but not yet implemented.
- C Slow decay; no solution agreed.
- D Slow decay; solution agreed but not yet implemented.
- E Under repair or in fair to good repair, but no user identified; or under threat of vacancy with no obvious new user (applicable only to buildings capable of beneficial use).
- F Repair scheme in progress and (where applicable) end use or user identified; functionally redundant buildings with new use agreed but not yet implemented.

ie, under plough collapse Declining Declining Private Section of Battery Bank on South Heath, East Stoke Scheduled Monument (No. 29059) CONDITION CONTROL TRANS FORESTRY TRANS COTHER TWO bowl barrows on South Heath, 290m and 370m east of Binnegar Hall, East Stoke DEGINATION Scheduled Monument (No. 29062) CONDITION CONTROL THANKE Alum works, other multi-period industrial remains and an associated group of jetties and breakwaters, Kimmerridge Bay, Kimmerridge DEGINATION Scheduled Monument (No. 29096) CONDITION Scheduled Monument (No. 29090) CONDITION Scheduled Monume	SITE NAME:	Section of Battery Bank on Binnegar Plain, 830m north east of Stokeford Farm, East Stoke				
Extensive vehicle damage/erosion Private Private Section of Battery Bank on South Heath, East Stoke Scheduled Monument (No. 29059) CONTRIBUTE Schring Private Scheduled Monument (No. 29059) CONTRIBUTE CONTRIBUTE Schring Private Two bowl barrows on South Heath, 290m and 370m east of Binnegar Hall, East Stoke Scheduled Monument (No. 29062) CONTRIBUTE	DESIGNATION:	Scheduled Monument (No. 29078)	CONDITION:	Extensive significant problems i.e. under plough, collapse		
Section of Battery Bank on South Heath, East Stoke Scheduled Monument (No. 29059) Scheduled Monument (No. 29059) Scheduled Monument (No. 29059) Scheduled Monument (No. 29062) Scheduled Monument (No. 29063) Scheduled Monument (No. 29064) Scheduled Monument (No. 29066) Scheduled Monument (No. 29066) Scheduled Monument (No. 29068) Scheduled Monument (No. 29070) Scheduled	PRINCIPAL VULNERABILITY:	Extensive vehicle damage/erosion	TREND:			
Scheduled Monument (No. 29059) CONDITION Generally unsatisfactory with major localised problems Declining TWO bowl barrows on South Heath, 290m and 370m east of Binnegar Hall, East Stoke BASCANTION Scheduled Monument (No. 29062) CONDITION Generally unsatisfactory with major localised problems Generally unsatisfactory with major local	DWNERSHIP:	Private	CONTACT:	Shane Gould 0117 9750726		
With major localised problems Declining Other Ot	ITE NAME:	Section of Battery Bank on South Heath, East Stoke				
CONTINUE Shane Gould 0117 9750726 TWO bowl barrows on South Heath, 290m and 370m east of Binnegar Hall, East Stoke DESCRAFION. Scheduled Monument (No. 29062) CONDITION. Generally unsatisfactory with major localised problems CONTINUE. Forestry TREND: Declining Other Alum works, other multi-period industrial remains and an associated group of jetties and breakwaters, Kimmeridge Bay, Kimmeridge DESCRAFION. Scheduled Monument (No. 29096) CONDITION. Generally unsatisfactory with major localised problems TREND: Declining DEVENDED ALUMENABUTY: Vandalism TREND: Declining DEVENDED ALUMENABUTY: Devented Alum works, other multi-period industrial remains and an associated group of jetties and breakwaters, Kimmeridge Bay, Kimmeridge DESCRAFION. Scheduled Monument (No. 29096) CONDITION. Generally unsatisfactory with major localised problems DESCRAFION. Scheduled Monument (No. 29068) CONDITION. Generally unsatisfactory with major localised problems Unknown DESCRAFION. Scheduled Monument (No. 29068) CONDITION. Scheduled Monument (No. 29070) CONDITION. Sch	DESIGNATION:	Scheduled Monument (No. 29059)	CONDITION:	Generally unsatisfactory with major localised problems		
Two bowl barrows on South Heath, 290m and 370m east of Binnegar Hall, East Stoke DESIGNATION Scheduled Monument (No. 29062) CONDITION Generally unsatisfactory with major localised problems PRICIPAL VALNERABUTY: Forestry Other CONTICE: Shane Gould 0117 9750726 Alum works, other multi-period industrial remains and an associated group of jetties and breakwaters, Kimmeridge DESIGNATION Scheduled Monument (No. 29096) CONDITION Generally unsatisfactory with major localised problems Private CONTICE: Shane Gould 0117 9750726 SHENDIA VALNERABUTY: Vandalism THEND Declining Private CONTICE: Shane Gould 0117 9750726 STENDIA: Bowl barrow in Morden Park 350m south west of Hunting Bridge, Morden CONTICE: Shane Gould 0117 9750726 STENDIA: CONTICE: Shane Gould 0117 9750726 STENDIA: THEND DEVINDATE WITH MAJOR INSTITUTE CONTICE: Shane Gould 0117 9750726 STENDIA: THEND DECLINING CONTICE: Shane Gould 0117 9750726 STENDIA: THEND CONTICE: Shane Gould 0117 9750726 STENDIA: THEND DECLINING CONTICE: Shane Gould 0117 9750726 STENDIA: THEND CONTICE: Shane Gould 0117 9750726 STENDIA: THEND DECLINING CONTICE: Shane Gould 0117 9750726 STENDIA: CONTICE: Shane Gould 0117 975072	PRINCIPAL VULNERABILITY:	Forestry	TREND:	Declining		
Scheduled Monument (No. 29062) Scheduled Monument (No. 29062) Generally unsatisfactory with major localised problems on the process of the	OWNERSHIP:	Other	CONTACT:	Shane Gould 0117 9750726		
with major localised problems Declining Other Ot	TITE NAME:	Two bowl barrows on South Heath, 290m a	nd 370m east of	Binnegar Hall, East Stoke		
Forestry TREND: Declining CONTRICT: Shane Gould 0117 9750726 STEINAME: Alum works, other multi-period industrial remains and an associated group of jettles and breakwaters, Kimmeridge Bay, Kimmeridge DESIGNATION: Scheduled Monument (No. 29096) CONDITION: Generally unsatisfactory with major localised problems ownership: Private CONTACT: Shane Gould 0117 9750726 STEINAME: Bowl barrow in Morden Park 350m south west of Hunting Bridge, Morden DESIGNATION: Scheduled Monument (No. 29068) CONDITION: Generally unsatisfactory with major localised problems ownership: Scheduled Monument (No. 29068) CONDITION: Generally unsatisfactory with major localised problems ownership: Unknown DESIGNATION: Scheduled Monument (No. 29070) CONDITION: Shane Gould 0117 9750726 STEINAME: Two bowl barrows 760m north east of Miller's Farm, Morden DESIGNATION: Scheduled Monument (No. 29070) CONDITION: Extensive significant problems i.e. under plough, collapse PRINCIPLA VALNERABILITY: Other SCHEDULA VALNERABILITY: Arable ploughing TREND: Declining DESIGNATION: Scheduled Monument (No. DO749) CONDITION: Generally unsatisfactory with major localised problems DESIGNATION: Scheduled Monument (No. DO749) CONDITION: Generally unsatisfactory with major localised problems DESIGNATION: Scheduled Monument (No. DO749) CONDITION: Generally unsatisfactory with major localised problems DESIGNATION: Scheduled Monument (No. 22993) CONDITION: Generally unsatisfactory with major localised problems DESIGNATION: Scheduled Monument (No. 22993) CONDITION: Generally unsatisfactory with major localised problems DESIGNATION: Scheduled Monument (No. 22993) CONDITION: Generally unsatisfactory with major localised problems DESIGNATION: Scheduled Monument (No. 22993) CONDITION: Generally unsatisfactory with major localised problems	DESIGNATION:	Scheduled Monument (No. 29062)	CONDITION:			
Alum works, other multi-period industrial remains and an associated group of jetties and breakwaters, Kimmeridge Bay, Kimmeridge DESIGNATION: Scheduled Monument (No. 29096) CONDITION: Generally unsatisfactory with major localised problems: Vandalism Private CONTACT: Shane Gould 0117 9750726 STENAME: Bowl barrow in Morden Park 350m south west of Hunting Bridge, Morden Scheduled Monument (No. 29068) CONDITION: Generally unsatisfactory with major localised problems: DESIGNATION: Scrub / tree growth TREND: Unknown Scheduled Monument (No. 29068) STENAME: Two bowl barrows 760m north east of Miller's Farm, Morden DESIGNATION: Scheduled Monument (No. 29070) CONDITION: Extensive significant problems: i.e. under plough, collapse i.e. under plough c	PRINCIPAL VULNERABILITY:	Forestry	TREND:			
of jetties and breakwaters, Kimmeridge Bay, Kimmeridge DESIGNATION Scheduled Monument (No. 29096) CONDITION Generally unsatisfactory with major localised problems With major localised problems Designation Private Bowl barrow in Morden Park 350m south west of Hunting Bridge, Morden DESIGNATION Scheduled Monument (No. 29068) CONDITION Scheduled Monument (No. 29068) CONDITION Scheduled Monument (No. 29068) CONDITION CONDITION Scheduled Monument (No. 29068) DUINNOWN Private Trend CONTACT: Shane Gould 0117 9750726 STE NAME Two bowl barrows 760m north east of Miller's Farm, Morden Scheduled Monument (No. 29070) CONDITION Extensive significant problems i.e. under plough, collapse PRIVATE CONTACT: Shane Gould 0117 9750726 TREND Declining CONTACT: Shane Gould 0117 9750726 STE NAME Obelisk on Fir Hill, Moreton DESIGNATION Scheduled Monument (No. DO749) CONDITION Generally unsatisfactory with major localised problems CONTACT: Shane Gould 0117 9750726 STE NAME Group of three bell barrows and a bowl barrow on Godlingston Heath, Studland CONTACT: Scheduled Monument (No. 22993) CONDITION CONDITION Generally unsatisfactory with major localised problems With major localised problems CONTACT: Scheduled Monument (No. 22993) CONDITION CONDITION CONTACT: CO	OWNERSHIP:	,		0		
of jetties and breakwaters, Kimmeridge Bay, Kimmeridge DESIGNATION Scheduled Monument (No. 29096) CONDITION Generally unsatisfactory with major localised problems With major localised problems Designation Private Bowl barrow in Morden Park 350m south west of Hunting Bridge, Morden DESIGNATION Scheduled Monument (No. 29068) CONDITION Scheduled Monument (No. 29068) CONDITION Scheduled Monument (No. 29068) CONDITION CONDITION Scheduled Monument (No. 29068) DUINNOWN Private Trend CONTACT: Shane Gould 0117 9750726 STE NAME Two bowl barrows 760m north east of Miller's Farm, Morden Scheduled Monument (No. 29070) CONDITION Extensive significant problems i.e. under plough, collapse PRIVATE CONTACT: Shane Gould 0117 9750726 TREND Declining CONTACT: Shane Gould 0117 9750726 STE NAME Obelisk on Fir Hill, Moreton DESIGNATION Scheduled Monument (No. DO749) CONDITION Generally unsatisfactory with major localised problems CONTACT: Shane Gould 0117 9750726 STE NAME Group of three bell barrows and a bowl barrow on Godlingston Heath, Studland CONTACT: Scheduled Monument (No. 22993) CONDITION CONDITION Generally unsatisfactory with major localised problems With major localised problems CONTACT: Scheduled Monument (No. 22993) CONDITION CONDITION CONTACT: CO		Alum made about model a soil die description	:			
With major localised problems CONNERSHIP Vandalism TREND: Declining CONNERSHIP Private CONTACT: Shane Gould 0117 9750726 SITE NAME: Bowl barrow in Morden Park 350m south west of Hunting Bridge, Morden Scheduled Monument (No. 29068) CONDITION: Generally unsatisfactory with major localised problems PRINCIPAL VULNERABILITY: Scrub / tree growth TREND: Unknown CONTACT: Shane Gould 0117 9750726 SITE NAME: Two bowl barrows 760m north east of Miller's Farm, Morden Scheduled Monument (No. 29070) CONDITION: Extensive significant problems i.e. under plough, collapse PRINCIPAL VULNERABILITY: Arable ploughing TREND: Declining CONTACT: Shane Gould 0117 9750726 SITE NAME: Obelisk on Fir Hill, Moreton Scheduled Monument (No. DO749) CONDITION: Generally unsatisfactory with major localised problems contract: Shane Gould 0117 9750726 STEENAME: Obelisk on Fir Hill, Moreton Scheduled Monument (No. DO749) CONDITION: Generally unsatisfactory with major localised problems contract: Shane Gould 0117 9750726 STEENAME: Group of three bell barrows and a bowl barrow on Godlingston Heath, Studland Designation: Scheduled Monument (No. 22993) CONDITION: Generally unsatisfactory with major localised problems contract: Shane Gould 0117 9750726 STEENAME: Group of three bell barrows and a bowl barrow on Godlingston Heath, Studland Designation: Scheduled Monument (No. 22993) CONDITION: Generally unsatisfactory with major localised problems contracts: Scheduled Monument (No. 22993) CONDITION: Generally unsatisfactory with major localised problems	SITE NAME:			ociated group		
PRINCIPAL VULNERABILITY: Vandalism TREND: Declining DOWNERSHIP Private CONTACT: Shane Gould 0117 9750726 BOWL barrow in Morden Park 350m south west of Hunting Bridge, Morden SCHEDURG MONDERSHIP CONDITION: Generally unsatisfactory with major localised problems CONDITION: Generally unsatisfactory with major localised problems CONTROL VULNERABILITY: Scrub / tree growth TREND: Unknown CONTROL CONTROL: Shane Gould 0117 9750726 STE NAME: Two bowl barrows 760m north east of Miller's Farm, Morden Scheduled Monument (No. 29070) CONDITION: Extensive significant problems i.e. under plough, collapse PRINCIPAL VULNERABILITY: Arable ploughing TREND: Declining CONTROL: Shane Gould 0117 9750726 STE NAME: Obelisk on Fir Hill, Moreton SCHEDURG MONDERSHIP CONTACT: Shane Gould 0117 9750726 STE NAME: Obelisk on Fir Hill, Moreton SCHEDURG MONDERSHIP CONTACT: Shane Gould 0117 9750726 STE NAME: Obelisk on Fir Hill, Moreton SCHEDURG MONDERSHIP CONTACT: Shane Gould 0117 9750726 STE NAME: Obelisk on Fir Hill, Moreton SCHEDURG MONDERSHIP CONTACT: Shane Gould 0117 9750726 STE NAME: Obelisk on Fir Hill, Moreton SCHEDURG MONDERSHIP CONTACT: Shane Gould 0117 9750726 STE NAME: Obelisk on Fir Hill, Moreton SCHEDURG MONDERSHIP CONTACT: Shane Gould 0117 9750726 STE NAME: Obelisk on Fir Hill, Moreton SCHEDURG MONDERSHIP CONTACT: Shane Gould 0117 9750726 STE NAME: Obelisk on Fir Hill, Moreton SCHEDURG MONDERSHIP CONTACT: Shane Gould 0117 9750726 STE NAME: Obelisk on Fir Hill, Moreton SCHEDURG MONDERSHIP CONTACT: Shane Gould 0117 9750726 STE NAME: Obelisk on Fir Hill, Moreton SCHEDURG MONDERSHIP CONTACT: Shane Gould 0117 9750726 STE NAME: Obelisk on Fir Hill, Moreton SCHEDURG MONDERSHIP CONTACT: Shane Gould 0117 9750726 STE NAME: Obelisk on Fir Hill, Moreton SCHEDURG MONDERSHIP CONTACT: Shane Gould 0117 9750726	DESIGNATION:	Scheduled Monument (No. 29096)	CONDITION:	Generally unsatisfactory		
Designation: Scheduled Monument (No. 29068) Scheduled Monument (No. 29070) Stepart Name: Two bowl barrows 760m north east of Miller's Farm, Morden Scheduled Monument (No. 29070) CONDITION: Extensive significant problems i.e. under plough, collapse PRINCIPAL VULNERABILITY: Arable ploughing TREND: Declining Other CONTACT: Shane Gould 0117 9750726 Stepart Name: Obelisk on Fir Hill, Moreton Scheduled Monument (No. DO749) CONDITION: Generally unsatisfactory with major localised problems TREND: Declining Scheduled Monument (No. 22993) CONDITION: Generally unsatisfactory with major localised problems Scheduled Monument (No. 22993) CONDITION: Generally unsatisfactory with major localised problems Scheduled Monument (No. 22993) CONDITION: Generally unsatisfactory with major localised problems TREND: Declining				with major localised problems		
Bowl barrow in Morden Park 350m south west of Hunting Bridge, Morden Scheduled Monument (No. 29068) Scheduled Monument (No. 29070) Scheduled Monument (No. DO749) Scheduled Monument (No. 29070) Scheduled Monument (No. 22993) Scheduled Monument (No.	PRINCIPAL VULNERABILITY:	Vandalism	TREND:	Declining		
Scheduled Monument (No. 29068) CONDITION: Generally unsatisfactory with major localised problems with major localised problems. Contact: Shane Gould 0117 9750726 STEENAME: Two bowl barrows 760m north east of Miller's Farm, Morden DESIGNATION: Scheduled Monument (No. 29070) CONDITION: Extensive significant problems i.e. under plough, collapse PRINCIPAL VULNERABILITY: Arable ploughing TREND: Declining DOWNERSHIP: Other CONTACT: Shane Gould 0117 9750726 STEENAME: Obelisk on Fir Hill, Moreton Scheduled Monument (No. DO749) CONDITION: Generally unsatisfactory with major localised problems in the private contact: Shane Gould 0117 9750726 STEENAME: Deterioration — in need of management TREND: Declining DOWNERSHIP: Private CONTACT: Shane Gould 0117 9750726 STEENAME: Group of three bell barrows and a bowl barrow on Godlingston Heath, Studland DESIGNATION: Scheduled Monument (No. 22993) CONDITION: Generally unsatisfactory with major localised problems DOWNERSHIP: Private CONTACT: Shane Gould 0117 9750726 STEENAME: Group of three bell barrows and a bowl barrow on Godlingston Heath, Studland DESIGNATION: Scheduled Monument (No. 22993) CONDITION: Generally unsatisfactory with major localised problems Declining PRINCIPAL VULNERABILITY: Plant growth TREND: Declining	OWNERSHIP:	Private	CONTACT:	Shane Gould 0117 9750726		
With major localised problems PRINCIPAL VULNERABILITY: Scrub / tree growth TREND: Unknown DWNERSHIP: Private CONTACT: Shane Gould 0117 9750726 SETE NAME: Two bowl barrows 760m north east of Miller's Farm, Morden DESIGNATION: Scheduled Monument (No. 29070) CONDITION: Extensive significant problems i.e. under plough, collapse PRINCIPAL VULNERABILITY: Arable ploughing TREND: Declining DWNERSHIP: Other CONTACT: Shane Gould 0117 9750726 SETE NAME: Obelisk on Fir Hill, Moreton Scheduled Monument (No. DO749) CONDITION: Generally unsatisfactory with major localised problems PRINCIPAL VULNERABILITY: Deterioration — in need of management TREND: Declining DWNERSHIP: Private CONTACT: Shane Gould 0117 9750726 SETE NAME: Group of three bell barrows and a bowl barrow on Godlingston Heath, Studland DESIGNATION: Scheduled Monument (No. 22993) CONDITION: Generally unsatisfactory with major localised problems DESIGNATION: Scheduled Monument (No. 22993) CONDITION: Generally unsatisfactory with major localised problems DESIGNATION: Scheduled Monument (No. 22993) CONDITION: Generally unsatisfactory with major localised problems DESIGNATION: Declining	SITE NAME:	Bowl barrow in Morden Park 350m south w	est of Hunting B	ridge, Morden		
PRINCIPAL VULNERABILITY: Scrub / tree growth TREND: Unknown OWNERSHIP: Private CONTACT: Shane Gould 0117 9750726 SITE NAME: Two bowl barrows 760m north east of Miller's Farm, Morden DESIGNATION: Scheduled Monument (No. 29070) CONDITION: Extensive significant problems i.e. under plough, collapse PRINCIPAL VULNERABILITY: Arable ploughing TREND: Declining OWNERSHIP: Other CONTACT: Shane Gould 0117 9750726 SITE NAME: Obelisk on Fir Hill, Moreton DESIGNATION: Scheduled Monument (No. DO749) CONDITION: Generally unsatisfactory with major localised problems PRINCIPAL VULNERABILITY: Deterioration — in need of management TREND: Declining DOWNERSHIP: ONTACT: Shane Gould 0117 9750726 SITE NAME: Group of three bell barrows and a bowl barrow on Godlingston Heath, Studland DESIGNATION: Scheduled Monument (No. 22993) CONDITION: Generally unsatisfactory with major localised problems PRINCIPAL VULNERABILITY: Declining DESIGNATION: Scheduled Monument (No. 22993) CONDITION: Generally unsatisfactory with major localised problems PRINCIPAL VULNERABILITY: Plant growth TREND: Declining	DESIGNATION:	Scheduled Monument (No. 29068)	CONDITION:	Generally unsatisfactory		
Two bowl barrows 760m north east of Miller's Farm, Morden DESIGNATION: Scheduled Monument (No. 29070) CONDITION: Extensive significant problems i.e. under plough, collapse PRINCIPAL VULNERABILITY: Arable ploughing TREND: Declining OWNERSHIP: Obelisk on Fir Hill, Moreton DESIGNATION: Scheduled Monument (No. DO749) CONDITION: Generally unsatisfactory with major localised problems i.e. under plough, collapse PRINCIPAL VULNERABILITY: Deterioration — in need of management TREND: Declining DEVINERSHIP: Declining DESIGNATION: STE NAME: Group of three bell barrows and a bowl barrow on Godlingston Heath, Studland DESIGNATION: Scheduled Monument (No. 22993) CONDITION: Generally unsatisfactory with major localised problems TREND: Declining DESIGNATION: PRINCIPAL VULNERABILITY: Plant growth TREND: Declining		,		with major localised problems		
Two bowl barrows 760m north east of Miller's Farm, Morden Scheduled Monument (No. 29070) CONDITION: Extensive significant problems i.e. under plough, collapse PRINCIPAL VULNERABILITY: Arable ploughing TREND: Declining OWNERSHIP: Other CONTACT: Shane Gould 0117 9750726 STE NAME: Obelisk on Fir Hill, Moreton Scheduled Monument (No. DO749) CONDITION: Generally unsatisfactory with major localised problems PRINCIPAL VULNERABILITY: Deterioration — in need of management TREND: Declining OWNERSHIP: Ordination: Scheduled Monument (No. 22993) CONDITION: Generally unsatisfactory with major localised problems STE NAME: Group of three bell barrows and a bowl barrow on Godlingston Heath, Studland DESIGNATION: Scheduled Monument (No. 22993) CONDITION: Generally unsatisfactory with major localised problems PRINCIPAL VULNERABILITY: Declining Plant growth TREND: Declining	PRINCIPAL VULNERABILITY:	Scrub / tree growth	TREND:	Unknown		
Scheduled Monument (No. 29070) CONDITION: Extensive significant problems i.e. under plough, collapse principal vulnerability: Arable ploughing Other CONTACT: Shane Gould 0117 9750726 STE NAME: Obelisk on Fir Hill, Moreton Scheduled Monument (No. DO749) CONDITION: Generally unsatisfactory with major localised problems with major localised problems ownership: Private CONTACT: Shane Gould 0117 9750726 STE NAME: Deterioration — in need of management TREND: Declining Declining Scheduled Monument (No. 22993) CONDITION: Generally unsatisfactory with major localised problems ownership: Group of three bell barrows and a bowl barrow on Godlingston Heath, Studland DESIGNATION: Scheduled Monument (No. 22993) CONDITION: Generally unsatisfactory with major localised problems of the plant growth TREND: Declining	OWNERSHIP:	Private	CONTACT:	Shane Gould 0117 9750726		
i.e. under plough, collapse PRINCIPAL VULNERABILITY: Arable ploughing TREND: Declining DWNERSHIP: Other CONTACT: Shane Gould 0117 9750726 Obelisk on Fir Hill, Moreton Scheduled Monument (No. DO749) CONDITION: Generally unsatisfactory with major localised problems DWNERSHIP: Private CONTACT: Shane Gould 0117 9750726 Group of three bell barrows and a bowl barrow on Godlingston Heath, Studland DESIGNATION: Generally unsatisfactory With major localised problems OBESIGNATION: Generally unsatisfactory With major localised problems DESIGNATION: Generally unsatisfactory With major localised problems PRINCIPAL VULNERABILITY: Plant growth TREND: Declining	SITE NAME:	Two bowl barrows 760m north east of Mille	er's Farm, Morder	1		
PRINCIPAL VULNERABILITY: Arable ploughing TREND: Declining OWNERSHIP: Other CONTACT: Shane Gould 0117 9750726 Obelisk on Fir Hill, Moreton Scheduled Monument (No. DO749) CONDITION: Generally unsatisfactory with major localised problems OWNERSHIP: Deterioration — in need of management TREND: Declining OWNERSHIP: Private CONTACT: Shane Gould 0117 9750726 Group of three bell barrows and a bowl barrow on Godlingston Heath, Studland DESIGNATION: Scheduled Monument (No. 22993) CONDITION: Generally unsatisfactory with major localised problems OWNERSHIP: Plant growth TREND: Declining	designation:	Scheduled Monument (No. 29070)	CONDITION:	Extensive significant problems i.e. under plough, collapse		
Other Contact: Shane Gould 0117 9750726 Site Name: Obelisk on Fir Hill, Moreton Designation: Scheduled Monument (No. DO749) PRINCIPAL VULNERABILITY: Deterioration — in need of management Trend: Declining Downership: Private Contact: Shane Gould 0117 9750726 Site Name: Group of three bell barrows and a bowl barrow on Godlingston Heath, Studland Designation: Scheduled Monument (No. 22993) CONDITION: Generally unsatisfactory with major localised problems OFFINALIZED SCHEDULTY: Plant growth TREND: Declining	PRINCIPAL VULNERABILITY:	Arable ploughing	TREND:			
Scheduled Monument (No. DO749) CONDITION: Generally unsatisfactory with major localised problems PRINCIPAL VULNERABILITY: Deterioration — in need of management TREND: Declining Declining Development Trend: Trend: Declining Shane Gould 0117 9750726 Group of three bell barrows and a bowl barrow on Godlingston Heath, Studland DESIGNATION: Generally unsatisfactory with major localised problems PRINCIPAL VULNERABILITY: Plant growth TREND: Declining			CONTACT:			
with major localised problems PRINCIPAL VULNERABILITY: Deterioration – in need of management TREND: Declining Declining Declining Declining Declining Declining Declining Declining Shane Gould 0117 9750726 SITE NAME: Group of three bell barrows and a bowl barrow on Godlingston Heath, Studland DESIGNATION: Generally unsatisfactory with major localised problems PRINCIPAL VULNERABILITY: Plant growth TREND: Declining	SITE NAME:	Obelisk on Fir Hill, Moreton				
PRINCIPAL VULNERABILITY: Deterioration — in need of management TREND: Declining OWNERSHIP: Private CONTACT: Shane Gould 0117 9750726 SITE NAME: Group of three bell barrows and a bowl barrow on Godlingston Heath, Studland DESIGNATION: Generally unsatisfactory with major localised problems PRINCIPAL VULNERABILITY: Plant growth TREND: Declining	DESIGNATION:	Scheduled Monument (No. DO749)	CONDITION:	· · · · · · · · · · · · · · · · · · ·		
OWNERSHIP: Private CONTACT: Shane Gould 0117 9750726 SITE NAME: Group of three bell barrows and a bowl barrow on Godlingston Heath, Studland DESIGNATION: Scheduled Monument (No. 22993) CONDITION: Generally unsatisfactory with major localised problems PRINCIPAL VULNERABILITY: Plant growth TREND: Declining	DDINICIDAL VILIA IEDA DIL ETV	Deterioration – in pand of management	TRENTS			
Group of three bell barrows and a bowl barrow on Godlingston Heath, Studland DESIGNATION: Scheduled Monument (No. 22993) CONDITION: Generally unsatisfactory with major localised problems PRINCIPAL VULNERABILITY: Plant growth TREND: Declining		-		*		
DESIGNATION: Scheduled Monument (No. 22993) CONDITION: Generally unsatisfactory with major localised problems PRINCIPAL VULNERABILITY: Plant growth TREND: Declining	ZVVI VENOFIIF.	riivate	CONTACT:	3.1a.1.c Godid 0117 7730720		
with major localised problems PRINCIPAL VULNERABILITY: Plant growth TREND: Declining	SITE NAME:	Group of three bell barrows and a bowl bar	row on Godlings	ton Heath, Studland		
	DESIGNATION:	Scheduled Monument (No. 22993)	CONDITION:	Generally unsatisfactory with major localised problems		
OWNERSHIP: Private CONTACT: Shane Gould 0117 9750726						
	PRINCIPAL VULNERABILITY:	Plant growth	TREND:	Declining		

- A Immediate risk of further rapid deterioration or loss of fabric; no solution agreed.

 Immediate risk of further rapid deterioration or loss of fabric; solution agreed but not yet implemented.
- C Slow decay; no solution agreed.
- D Slow decay; solution agreed but not yet implemented.
- E Under repair or in fair to good repair, but no user identified; or under threat of vacancy with no obvious new user (applicable only to buildings capable of beneficial use).
- F Repair scheme in progress and (where applicable) end use or user identified; functionally redundant buildings with new use agreed but not yet implemented.

ITE NAME:	Bowl barrow in Piddle Wood, 530m north east of Gate Barn, Turners Puddle				
designation:	Scheduled Monument (No. 29055)	CONDITION:	Extensive significant problems i.e. under plough, collapse		
RINCIPAL VULNERABILITY:	Forestry	TREND:	Declining		
DWNERSHIP:	Private	CONTACT:	Shane Gould 0117 9750726		
TE NAME:	Round barrow cemetery on Povington Hea	th 550m north ea	ast of Whiteway Farm Tyneham		
	, ,		· · ·		
designation:	Scheduled Monument (No. 21934)	CONDITION:	Generally unsatisfactory with major localised problems		
RINCIPAL VULNERABILITY:	Digging	TREND:	Declining		
OWNERSHIP:	Government or Agency	CONTACT:	Shane Gould 0117 9750726		
ITE NAME:	Thorn Barrow: a bowl barrow on East Holn	ne Range, 650m n	orth east of Whiteway Farm, Tyneham		
designation:	Scheduled Monument (No. 21936)	CONDITION:	Generally unsatisfactory with major localised problems		
RINCIPAL VULNERABILITY:	Plant growth	TREND:	Declining		
)WNERSHIP:	Government or Agency	CONTACT:	Shane Gould 0117 9750726		
ITE NAME:	Light Anti-aircraft battery on Holton Heath	, 210m west of Sa	ndford House,Wareham St Martin		
designation:	Scheduled Monument (No. 33183)	CONDITION:	Generally unsatisfactory with major localised problems		
RINCIPAL VULNERABILITY:	Deterioration – in need of management	TREND:	Declining		
WINCIPAL VOLINERABILITY:	Private	CONTACT:	Shane Gould 0117 9750726		
WINEIOI III .	Tivace	CONTACT.	Share Godia 0117 7730720		
ITE NAME:	Royal Naval Cordite Factory at Holton Hea	th,Wareham St N	1artin		
designation:	Scheduled Monument (No. 33181)	CONDITION:	Generally unsatisfactory with major localised problems		
RINCIPAL VULNERABILITY:	Vandalism	TREND:	Declining		
OWNERSHIP:	Government or Agency	CONTACT:	Shane Gould 0117 9750726		
ITE NAME:	Bindon Hill camp, West Lulworth				
DESIGNATION:	Scheduled Monument (No. DO68)	CONDITION:	Generally unsatisfactory		
			with major localised problems		
RINCIPAL VULNERABILITY:	Coastal erosion	TREND:	Declining		
WNERSHIP:	Private	CONTACT:	Shane Gould 0117 9750726		
ITE NAME:	Bowl barrow 370m east of Belhuish Farm: one of a group of barrows to the west of Burngate Wood, West Lulworth				
designation:	Scheduled Monument (No. 21948)	CONDITION:	Extensive significant problems i.e. under plough, collapse		
RINCIPAL VULNERABILITY:	Arable ploughing	TREND:	Declining		
WNERSHIP:	Private	CONTACT:	Shane Gould 0117 9750726		
ITE NAME:	Bowl barrow 400m ENE of Belhuish Farm: one of a group of barrows to the west of B	urngate Wood,W	est Lulworth		
DESIGNATION:	Scheduled Monument (No. 21947)	CONDITION:	Extensive significant problems i.e. under plough, collapse		
DESIGNATION: RINCIPAL VULNERABILITY:	Scheduled Monument (No. 21947) Arable ploughing	CONDITION: TREND:			

- A Immediate risk of further rapid deterioration or loss of fabric; no solution agreed.

 B Immediate risk of further rapid deterioration or loss of fabric; solution agreed but not yet implemented.
- C Slow decay; no solution agreed.
- D Slow decay; solution agreed but not yet implemented.
- E Under repair or in fair to good repair, but no user identified; or under threat of vacancy with no obvious new user (applicable only to buildings capable of beneficial use).
- F Repair scheme in progress and (where applicable) end use or user identified; functionally redundant buildings with new use agreed but not yet implemented.

		est Lulworth
Scheduled Monument (No. 21949)	CONDITION:	Extensive significant problems i.e. under plough, collapse
Arable ploughing	TREND:	Declining
Private	CONTACT:	Shane Gould 0117 9750726
Drove Hill round barrows, Winfrith Newbur	rgh	
Scheduled Monument (No. DO256)	CONDITION:	Generally unsatisfactory with major localised problems
Extensive animal burrowing	TREND:	Declining
Government or Agency	CONTACT:	Shane Gould 0117 9750726
Bindon Abbey (site), Wool		
Scheduled Monument (No. DO58)	CONDITION:	Generally unsatisfactory
		with major localised problems
Deterioration – in need of management	TREND:	Declining
Private	CONTACT:	Shane Gould 0117 9750726
Bowl barrow 300m south east of Hyford Co	ottage,Wool	
•	CONDITION:	Generally satisfactory
		but with significant localised problems
Extensive animal burrowing	TREND:	Improving
Private	CONTACT:	Shane Gould 0117 9750726
Bowl barrow 380m north west of Hyford C	ottage,Wool	
Scheduled Monument (No. 28340)	CONDITION:	Generally satisfactory but with significant localised problems
Extensive animal burrowing	TREND:	Improving
Private	CONTACT:	Shane Gould 0117 9750726
Two bowl barrows 85m and 130m south we	est of Cambrai H	ouse, Wool
Scheduled Monument (No. 35241)	CONDITION:	Extensive significant problems
		i.e. under plough, collapse
Scrub / tree growth	TREND:	Declining
Government or Agency	CONTACT:	Shane Gould 0117 9750726
Bowl barrow on Emmett's Hill, Worth Matra	ıvers	
Scheduled Monument (No. 33177)	CONDITION:	Extensive significant problems i.e. under plough, collapse
Coastal erosion	TREND:	Declining
Other	CONTACT:	Shane Gould 0117 9750726
Bowl barrow on St Aldhelm's Head, 470m no	orth east of St Al	dhelm's Chapel,Worth Matravers
Scheduled Monument (No. 33176)	CONDITION:	Generally satisfactory but with significant localised problems
Arable clipping	TRENID:	Stable
· · -		Shane Gould 0117 9750726
Outle	CONTACT:	311ai 16 Godia 0117 7/30/20
	one of a group of barrows to the west of Britannian Scheduled Monument (No. 21949) Arable ploughing Private Drove Hill round barrows, Winfrith Newburn Scheduled Monument (No. DO256) Extensive animal burrowing Government or Agency Bindon Abbey (site), Wool Scheduled Monument (No. DO58) Deterioration — in need of management Private Bowl barrow 300m south east of Hyford Coscheduled Monument (No. 28339) Extensive animal burrowing Private Bowl barrow 380m north west of Hyford Coscheduled Monument (No. 28340) Extensive animal burrowing Private Two bowl barrows 85m and 130m south west Scheduled Monument (No. 35241) Scrub / tree growth Government or Agency Bowl barrow on Emmett's Hill, Worth Matra Scheduled Monument (No. 33177) Coastal erosion Other Bowl barrow on St Aldhelm's Head, 470m no.	Arable ploughing Private Drove Hill round barrows, Winfrith Newburgh Scheduled Monument (No. DO256) Extensive animal burrowing Government or Agency Contact: Bindon Abbey (site), Wool Scheduled Monument (No. DO58) Deterioration — in need of management Private Bowl barrow 300m south east of Hyford Cottage, Wool Scheduled Monument (No. 28339) Extensive animal burrowing Private Contact: Bowl barrow 380m north west of Hyford Cottage, Wool Scheduled Monument (No. 28340) Extensive animal burrowing Private TREND: CONDITION Extensive animal burrowing Private Trend: Two bowl barrows 85m and 130m south west of Cambrai Heads and the scheduled Monument (No. 35241) Scheduled Monument (No. 35241) Condition TREND: Contact: Bowl barrow on Emmett's Hill, Worth Matravers Scheduled Monument (No. 33177) Coastal erosion Other Contact: Bowl barrow on St Aldhelm's Head, 470m north east of St All Scheduled Monument (No. 33176) Conditions TREND: Conditions

- A Immediate risk of further rapid deterioration or loss of fabric; no solution agreed.

 B Immediate risk of further rapid deterioration or loss of fabric; solution agreed but not yet implemented.
- C Slow decay; no solution agreed.
- D Slow decay; solution agreed but not yet implemented.
- E Under repair or in fair to good repair, but no user identified; or under threat of vacancy with no obvious new user (applicable only to buildings capable of beneficial use).
- F Repair scheme in progress and (where applicable) end use or user identified; functionally redundant buildings with new use agreed but not yet implemented.

SITE NAME:	Early Christian enclosure on St Aldhelm's Head, Worth Matravers			
DESIGNATION:	Scheduled Monument (No. 33165)	CONDITION:	Generally satisfactory but with significant localised problems	
PRINCIPAL VULNERABILITY:	Arable clipping	TREND:	Stable	
OWNERSHIP:	Private	CONTACT:	Shane Gould 0117 9750726	
SITE NAME:	Acton			
DESIGNATION:	Conservation Area	CONDITION:	At risk	
VULNERABILITY:	Unknown	TREND:	Deteriorating	
CONTACT:	Benjamin Webb (LA) 01929 556561			
SITE NAME:	Chaldon Herring			
DESIGNATION:	Conservation Area	CONDITION:	At risk	
VULNERABILITY:	Unknown	TREND:	Deteriorating	
CONTACT:	Benjamin Webb (LA) 01929 556561			
SITE NAME:	East Lulworth			
DESIGNATION:	Conservation Area	CONDITION:	At risk	
VULNERABILITY:	Unknown	TREND:	Deteriorating	
CONTACT:	Benjamin Webb (LA) 01929 556561			
SITE NAME:	Kimmeridge			
DESIGNATION:	Conservation Area	CONDITION:	At risk	
VULNERABILITY:	Unknown	TREND:	Deteriorating	
CONTACT:	Benjamin Webb (LA) 01929 556561			
SITE NAME:	Wareham and Stoborough			
DESIGNATION:	Conservation Area	CONDITION:	At risk	
VULNERABILITY:	Unknown	TREND:	Deteriorating	
CONTACT:	Benjamin Webb (LA) 01929 556561			
SITE NAME:	West Lulworth			
DESIGNATION:	Conservation Area	CONDITION:	At risk	
VULNERABILITY:	Unknown	TREND:	Deteriorating	

WEST DORSET



Literary and Scientific Institute, SITE NAME: East Street, Bridport DESIGNATION: Listed Building Grade II*, CA CONDITION: Poor Vacant OCCUPANCY: PRIORITY: C(C)

Founded in 1835 as a Mechanics Institute by Henry Warburton MP. Reconstituted in 1855 as a Literary and Scientific Institute. Dorset County Council has a long lease on the building but has instituted legal proceedings to establish whether the building can be disposed of. A court hearing has been adjourned for six months to establish the feasibility of a local trust taking the building on for community purposes.

Contact: Jenny Chesher 0117 975 0686

PRIORITY (FOR BUILDINGS)

- A Immediate risk of further rapid deterioration or loss of fabric; no solution agreed.

 Immediate risk of further rapid deterioration or loss of fabric; solution agreed but not yet implemented.
- C Slow decay; no solution agreed.
- D Slow decay; solution agreed but not yet implemented.

OWNERSHIP: Local authority

- E Under repair or in fair to good repair, but no user identified; or under threat of vacancy with no obvious new user (applicable only to buildings capable of beneficial use).
- F Repair scheme in progress and (where applicable) end use or user identified; functionally redundant buildings with new use agreed but not yet implemented.

NOTE: If the priority category has changed since the 2009 register, the previous category is given in brackets.

ABBREVIATIONS

CA LB/LBs NP RPG SM/SMs UA WHS

SITE NAME: Messrs Norman goods warehouse,

Station Road, West Bay, Bridport

DESIGNATION: Listed Building Grade II*

CONDITION: Fair
OCCUPANCY: Vacant
PRIORITY: E (New)
OWNERSHIP: Private

C18, possibly older. Former bonded stores. Vacant with no user identified.

Contact: Jenny Chesher 0117 975 0686



SITE NAME: The Riding School,
Wolfeton Manor, Wolfeton,
Charminster

DESIGNATION: Listed Building Grade II*, CA

condition: Very bad occupancy: Part occupied

PRIORITY: D (C)
OWNERSHIP: Trust

One of the oldest surviving riding schools in England, late C16. Currently used as a barn. In Trust ownership awaiting major repairs. Temporary roof repairs have been undertaken with English Heritage grant aid. Specification for repair and some alteration is being prepared with grant aid from English Heritage and Natural England. Works due to start 2010-11.

Contact: Sarah Ball 0117 975 0666

SITE NAME: Marshwood Castle,
Marshwood

DESIGNATION: Listed Building Grade I, SM

CONDITION: Poor

occupancy: Not applicable

PRIORITY: C (C)
OWNERSHIP: Private

The site comprises a rectangular earthwork enclosure with a moat (partly filled). There are substantial remains of the internal ramparts and the motte. These masonry structures require consolidation and careful ongoing management.

Contact: Shane Gould 0117 975 0671



Remains of Old Parish Church of St Mary Magdalene,
North Wootton

DESIGNATION: Listed Building Grade II*, SM

condition: Poor

occupancy: Not applicable

PRIORITY: D (D)

ownership: Private

West tower of former parish church. Early C15. The nave and chancel were demolished circa 1883 when the C19 church was built. The tower is completely encased with ivy and in a ruinous condition. In need of repairs, particularly to the roof. Negotiations are being undertaken for a schedule of works.

Contact: Shane Gould 0117 975 0671



SITE NAME: Cart shed and stables

10 metres south of Waddon House, Portesham

DESIGNATION: Listed Building Grade II*

CONDITION: Poor
OCCUPANCY: Vacant
PRIORITY: C (New)
OWNERSHIP: Private

Former stables and cart shed, dated 1702. Currently disused with thatched roof in a poor condition. Discussion about future re-use of the building currently underway with the owner.

Contact: Jenny Chesher 0117 975 0686



SITE NAME: Sherborne House,

Newland, Sherborne

DESIGNATION: Listed Building Grade I, CA

condition: Fair

occupancy: Part occupied

PRIORITY: E (E)

OWNERSHIP: Local authority

House circa 1720. Former girls' school. Low-key arts use. English Heritage and West Dorset Council are discussing future proposals with a prospective purchaser and an application for planning permission and listed building consent are expected shortly. The building has been scaffolded and provided with a temporary roof structure whilst full repairs are awaited.

Contact: Jenny Chesher 0117 975 0686

PRIORITY (FOR BUILDINGS)

- A Immediate risk of further rapid deterioration or loss of fabric; no solution agreed.
- B Immediate risk of further rapid deterioration or loss of fabric; solution agreed but not yet implemented.
- C Slow decay; no solution agreed.
- D Slow decay; solution agreed but not yet implemented.
- E Under repair or in fair to good repair, but no user identified; or under threat of vacancy with no obvious new user (applicable only to buildings capable of beneficial use).
- F Repair scheme in progress and (where applicable) end use or user identified; functionally redundant buildings with new use agreed but not yet implemented.

NOTE: If the priority category has changed since the 2009 register, the previous category is given in brackets.

ABBREVIATIONS

CA Conservation Area
LB/LBs Listed Building/s
NP National Park
RPG Registered Park and Garden
SM/SMs Scheduled Monument/s
UA Unitary Authority
WHS World Heritage Site



Former Methodist Chapel, SITE NAME:

Dorchester Road, Tolpuddle

DESIGNATION: Listed Building Grade II*, CA

condition: Poor

OCCUPANCY: Not applicable

PRIORITY: C (D) OWNERSHIP: Private Methodist church, circa 1818, and the meeting place of the Tolpuddle Martyrs. Discussions are ongoing between West Dorset District Council and the owner, who has indicated a willingness to sell the site, to find an appropriate use for the building. The possibility of re-instating a religious/community use is being investigated.

Contact: Jenny Chesher 0117 975 0686

SITE NAME:	Abbotsbury Castle (camp), Abbotsbury		
DESIGNATION:	Scheduled Monument (No. DO88)	CONDITION:	Generally unsatisfactory
			with major localised problems
PRINCIPAL VULNERABILITY:	Extensive visitor erosion	TREND:	Declining
OWNERSHIP:	Private	CONTACT:	Shane Gould 0117 9750726
SITE NAME:	Barrow east of Burnt House Bottom, Alton	n Pancras	
DESIGNATION:	Scheduled Monument (No. DO491)	CONDITION:	Generally unsatisfactory
			with major localised problems
PRINCIPAL VULNERABILITY:	Arable clipping	TREND:	Declining
OWNERSHIP:	Private	CONTACT:	Shane Gould 0117 9750726
SITE NAME:	Dyke on Haydon Down, Askerswell		
DESIGNATION:	Scheduled Monument (No. DO174)	CONDITION:	Extensive significant problems
	, ,		i.e. under plough, collapse
PRINCIPAL VULNERABILITY:	Arable ploughing	TREND:	Declining
OWNERSHIP:	Private	CONTACT:	Shane Gould 0117 9750726
SITE NAME:	Earthwork 80yds (70m) long north west o	of Coombe Bottom	ı, Askerswell
DESIGNATION:	Scheduled Monument (No. DO173)	CONDITION:	Extensive significant problems
DESIGNATION:	Scheduled Floridifierit (140. DO173)	CONDITION:	i.e. under plough, collapse
PRINCIPAL VULNERABILITY:	Arable ploughing	TREND:	Declining
OWNERSHIP:	Private	CONTACT:	Shane Gould 0117 9750726
SITE NAME:	Group of three round barrows west of Tw	o Gates, Askerswe	II
DESIGNATION:	Scheduled Monument (No. DO179)	CONDITION:	Extensive significant problems
			i.e. under plough, collapse
PRINCIPAL VULNERABILITY:	Arable ploughing	TREND:	Declining
OWNERSHIP:	Private	CONTACT:	Shane Gould 0117 9750726
SITE NAME:	Round barrow north west of Coombe Bo	ttom, Askerswell	
DESIGNATION:	Scheduled Monument (No. DO176)	CONDITION:	Generally unsatisfactory
	, ,		with major localised problems
PRINCIPAL VULNERABILITY:	Extensive vehicle damage/erosion	TREND:	Declining
OWNERSHIP:	Private	CONTACT:	Shane Gould 0117 9750726
	Poul harmour on Bassasinates Davis 520	south oast of Es-t	Avnollar Form Poominator
SITE NAME:	Bowl barrow on Beaminster Down 530m	south east of East	
DESIGNATION:	Scheduled Monument (No. 27449)	CONDITION:	Generally unsatisfactory
			with major localised problems
PRINCIPAL VULNERABILITY:	Arable clipping	TREND:	Declining
OWNERSHIP:	Private	CONTACT:	Shane Gould 0117 9750726

PRIORITY (FOR BUILDINGS)

- A Immediate risk of further rapid deterioration or loss of fabric; no solution agreed.

 Immediate risk of further rapid deterioration or loss of fabric; solution agreed but not yet implemented.
- C Slow decay; no solution agreed.
- D Slow decay; solution agreed but not yet implemented.
- E Under repair or in fair to good repair, but no user identified; or under threat of vacancy with no obvious new user (applicable only to buildings capable of beneficial use).
- F Repair scheme in progress and (where applicable) end use or user identified; functionally redundant buildings with new use agreed but not yet implemented.

NOTE:

If the priority category has changed since the 2009 register, the previous category is given in brackets.

ABBREVIATIONS

SITE NAME:	NAME: Bowl barrow on Beaminster Down 770m north east of Higher Meerhay Farm, Beaminster				
DESIGNATION:	Scheduled Monument (No. 27450)	CONDITION:	Generally unsatisfactory with major localised problems		
PRINCIPAL VULNERABILITY:	Arable clipping	TREND:	Declining		
DWNERSHIP:	Private	CONTACT:	Shane Gould 0117 9750726		
ITE NAME:	Barrow east of Red Barn, Bradford Pevere	II			
DESIGNATION:	Scheduled Monument (No. DO353)	CONDITION:	Extensive significant problems		
BESIGN WICH.	Seriedated Floridifient (Fvo. 2 0333)	CONSTITUTE.	i.e. under plough, collapse		
PRINCIPAL VULNERABILITY:	Arable ploughing	TREND:	Declining		
OWNERSHIP:	Private	CONTACT:	Shane Gould 0117 9750726		
SITE NAME:	Barrow near Higher Skippet Farm, Bradfor	d Peverell			
DESIGNATION:	Scheduled Monument (No. DO361)	CONDITION:	Extensive significant problems		
	,		i.e. under plough, collapse		
PRINCIPAL VULNERABILITY:	Arable ploughing	TREND:	Declining		
DWNERSHIP:	Other	CONTACT:	Shane Gould 0117 9750726		
SITE NAME:	Bell barrow in Highfield Plantation and two immediately north west of Forty Acre Plan		everell		
DESIGNATION:	Scheduled Monument (No. 33190)	CONDITION:	Generally unsatisfactory		
			with major localised problems		
PRINCIPAL VULNERABILITY:	Arable ploughing	TREND:	Declining		
OWNERSHIP:	Private	CONTACT:	Shane Gould 0117 9750726		
ITE NAME:	Bowl barrow 380m west of Whitfield Farm	n, Bradford Peverel	I		
DESIGNATION:	Scheduled Monument (No. 33189)	CONDITION:	Generally unsatisfactory		
			with major localised problems		
PRINCIPAL VULNERABILITY:	Arable clipping	TREND:	Declining		
OWNERSHIP:	Private	CONTACT:	Shane Gould 0117 9750726		
TITE NAME:	Discontinuous surviving sections of Roman	n aqueduct, Bradfo	rd Peverell		
DESIGNATION:	Scheduled Monument (No. DO I 66)	CONDITION:	Extensive significant problems i.e. under plough, collapse		
PRINCIPAL VULNERABILITY:	Arable clipping	TREND:	Declining		
DWNERSHIP:	Other	CONTACT:	Shane Gould 0117 9750726		
SITE NAME:	Group of barrows in Seven Barrow Planta	tion, Bradford Peve	rell		
	Scheduled Monument (No. DO349)	CONDITION:	Generally unsatisfactory		
DESIGNATION:	Scheduled Floridine II. (140. DC317)		With major localized problems		
	,	TRENID.			
PRINCIPAL VULNERABILITY:	Extensive animal burrowing Private	TREND: CONTACT:	with major localised problems Declining Shane Gould 0117 9750726		
DESIGNATION: PRINCIPAL VULNERABILITY: OWNERSHIP: SITE NAME:	Extensive animal burrowing	CONTACT:	Declining Shane Gould 0117 9750726		
PRINCIPAL VULNERABILITY: OWNERSHIP:	Extensive animal burrowing Private	CONTACT:	Declining Shane Gould 0117 9750726 hitfield Farm, Bradford Peverell Extensive significant problems		
PRINCIPAL VULNERABILITY: OWNERSHIP: SITE NAME: DESIGNATION:	Extensive animal burrowing Private Long barrow and four bowl barrows 500m Scheduled Monument (No. 33191)	contact: n north west of WI	Declining Shane Gould 0117 9750726 hitfield Farm, Bradford Peverell Extensive significant problems i.e. under plough, collapse		
PRINCIPAL VULNERABILITY: OWNERSHIP: SITE NAME:	Extensive animal burrowing Private Long barrow and four bowl barrows 500m	contact:	Declining Shane Gould 0117 9750726 hitfield Farm, Bradford Peverell Extensive significant problems		

- A Immediate risk of further rapid deterioration or loss of fabric; no solution agreed.

 Immediate risk of further rapid deterioration or loss of fabric; solution agreed but not yet implemented.
- C Slow decay; no solution agreed.
- D Slow decay; solution agreed but not yet implemented.
- E Under repair or in fair to good repair, but no user identified; or under threat of vacancy with no obvious new user (applicable only to buildings capable of beneficial use).
- F Repair scheme in progress and (where applicable) end use or user identified; functionally redundant buildings with new use agreed but not yet implemented.

SITE NAME:	Three barrows north of Penn Hill, Bradfor	d Peverell			
DESIGNATION:	Scheduled Monument (No. DO354)	CONDITION:	Extensive significant problems i.e. under plough, collapse		
PRINCIPAL VULNERABILITY:	Arable ploughing	TREND:	Declining		
DWNERSHIP:	Private	CONTACT:	Shane Gould 0117 9750726		
TE NAME:	Culliford Tree long barrow and group of round barrows, Broadmayne				
DESIGNATION:	Scheduled Monument (No. DO55)	CONDITION:	Generally unsatisfactory with major localised problems		
PRINCIPAL VULNERABILITY:	Arable ploughing	TREND:	Declining		
OWNERSHIP:	Other	CONTACT:	Shane Gould 0117 9750726		
SITE NAME:	Oval barrow and three bowl barrows 250r	m and 330m south	of Whitcombe Barn, Broadmayne		
DESIGNATION:	Scheduled Monument (No. 33188)	CONDITION:	Extensive significant problems i.e. under plough, collapse		
PRINCIPAL VULNERABILITY:	Arable ploughing	TREND:	Declining		
OWNERSHIP:	Private	CONTACT:	Shane Gould 0117 9750726		
SITE NAME:	Two bowl barrows on Lord's Down 580m	south east of Crav	wthorne Farm, Burleston		
DESIGNATION:	Scheduled Monument (No. 33533)	CONDITION:	Extensive significant problems i.e. under plough, collapse		
PRINCIPAL VULNERABILITY:	Arable ploughing	TREND:	Declining		
OWNERSHIP:	Other	CONTACT:	Shane Gould 0117 9750726		
SITE NAME:	Bowl barrow on Wood Hill 310m north ea	ıst of Cowden, Ch	arminster		
DESIGNATION:	Scheduled Monument (No. 33548)	CONDITION:	Extensive significant problems i.e. under plough, collapse		
PRINCIPAL VULNERABILITY:	Arable ploughing	TREND:	Declining		
OWNERSHIP:	Private	CONTACT:	Shane Gould 0117 9750726		
SITE NAME:	Round barrow east of Forston Farm, Charminster				
DESIGNATION:	Scheduled Monument (No. DO458)	CONDITION:	Extensive significant problems i.e. under plough, collapse		
PRINCIPAL VULNERABILITY:	Arable ploughing	TREND:	Declining		
OWNERSHIP:	Other	CONTACT:	Shane Gould 0117 9750726		
SITE NAME:	Earthwork and ancient fields south east of	Lyscombe Bottom	n, Cheselbourne		
DESIGNATION:	Scheduled Monument (No. DO670)	CONDITION:	Generally unsatisfactory with major localised problems		
	Extensive animal burrowing	TREND:	Declining		
PRINCIPAL VULNERABILITY:	extensive ariirriai burrowing				
	Other	CONTACT:	Shane Gould 0117 9750726		
PRINCIPAL VULNERABILITY: OWNERSHIP: SITE NAME:	-				
OWNERSHIP: SITE NAME:	Other		urne Extensive significant problems		
	Other Group of round barrows north east of Ho	g Leaze, Cheselbo	urne		

- A Immediate risk of further rapid deterioration or loss of fabric; no solution agreed.

 B Immediate risk of further rapid deterioration or loss of fabric; solution agreed but not yet implemented.
- C Slow decay; no solution agreed.
- D Slow decay; solution agreed but not yet implemented.
- E Under repair or in fair to good repair, but no user identified; or under threat of vacancy with no obvious new user (applicable only to buildings capable of beneficial use).
- F Repair scheme in progress and (where applicable) end use or user identified; functionally redundant buildings with new use agreed but not yet implemented.

SITE NAME:	Round barrow on Cheselbourne West Dov	wn, Cheselbourne	
DESIGNATION:	Scheduled Monument (No. DO525)	CONDITION:	Extensive significant problems i.e. under plough, collapse
PRINCIPAL VULNERABILITY:	Arable ploughing	TREND:	Declining
OWNERSHIP:	Other	CONTACT:	Shane Gould 0117 9750726
SITE NAME:	Bowl barrow 360m south of Compton Bar	n. Compton Valen	ce
DESIGNATION:	Scheduled Monument (No. 33545)	CONDITION:	Extensive significant problems
DESIGNATION.	, , , , , , , , , , , , , , , , , , ,	CONDITION.	i.e. under plough, collapse
PRINCIPAL VULNERABILITY:	Arable ploughing	TREND:	Declining
OWNERSHIP:	Private	CONTACT:	Shane Gould 0117 9750726
SITE NAME:	Settlement south east of Soaper's Hill Plant	tation, Compton V	alence
DESIGNATION:	Scheduled Monument (No. DO464)	CONDITION:	Extensive significant problems i.e. under plough, collapse
PRINCIPAL VULNERABILITY:	Arable ploughing	TREND:	Declining
OWNERSHIP:	Other	CONTACT:	Shane Gould 0117 9750726
SITE NAME:	Bowl barrow 450m east of Dennet's Botto	m Barn, Dewlish	
DESIGNATION:	Scheduled Monument (No. 27396)	CONDITION:	Extensive significant problems
	` ,		i.e. under plough, collapse
PRINCIPAL VULNERABILITY:	Arable ploughing	TREND:	Declining
OWNERSHIP:	Other	CONTACT:	Shane Gould 0117 9750726
SITE NAME:	Bowl barrow 550m WNW of West End Ba	ırn, Dewlish	
designation:	Scheduled Monument (No. 27400)	CONDITION:	Extensive significant problems i.e. under plough, collapse
PRINCIPAL VULNERABILITY:	Arable ploughing	TREND:	Declining
OWNERSHIP:	Other	CONTACT:	Shane Gould 0117 9750726
SITE NAME:	Earthwork east of Stake Farm, East Chelbo	prough	
DESIGNATION:	Scheduled Monument (No. DO450)	CONDITION:	Generally unsatisfactory
DESIGNATION.	,	CONDITION.	with major localised problems
PRINCIPAL VULNERABILITY:	Moderate animal burrowing	TREND:	Declining
OWNERSHIP:	Private	CONTACT:	Shane Gould 0117 9750726
SITE NAME:	Bell barrow and five bowl barrows 1000m part of the Black Down round barrow cerr		
DESIGNATION:	Scheduled Monument (No. 22932)	CONDITION:	Extensive significant problems i.e. under plough, collapse
PRINCIPAL VULNERABILITY:	Arable ploughing	TREND:	Declining
OWNERSHIP:	Other	CONTACT:	Shane Gould 0117 9750726
SITE NAME:	Bowl barrow 550m north east of Pitcombe	e Farm,	
	part of the Black Down round barrow cen	*	ussell
DESIGNATION:	Scheduled Monument (No. 22933)	CONDITION:	Generally unsatisfactory with major localised problems
PRINCIPAL VULNERABILITY:	Arable clipping	TREND:	Declining
OWNERSHIP:	Other	CONTACT:	Shane Gould 0117 9750726

- A Immediate risk of further rapid deterioration or loss of fabric; no solution agreed.

 B Immediate risk of further rapid deterioration or loss of fabric; solution agreed but not yet implemented.
- C Slow decay; no solution agreed.
- D Slow decay; solution agreed but not yet implemented.
- E Under repair or in fair to good repair, but no user identified; or under threat of vacancy with no obvious new user (applicable only to buildings capable of beneficial use).
- F Repair scheme in progress and (where applicable) end use or user identified; functionally redundant buildings with new use agreed but not yet implemented.

	Bowl barrow 810m NNE of Whatcombe House, forming part of the round barrow cemetery on the south western part of Black Down, Kingston Russe				
DESIGNATION:	Scheduled Monument (No. 22983)	CONDITION:	Generally unsatisfactory with major localised problems		
PRINCIPAL VULNERABILITY:	Extensive animal burrowing	TREND:	Declining		
OWNERSHIP:	Other	CONTACT:	Shane Gould 0117 9750726		
SITE NAME:	Lime kiln 800ft (245m) north west of Langton Cross, Langton Herring				
DESIGNATION:	Scheduled Monument (No. DO802)	CONDITION:	Generally satisfactory but with minor localised problems		
PRINCIPAL VULNERABILITY:	Plant growth	TREND:	Declining		
OWNERSHIP:	Private	CONTACT:	Shane Gould 0117 9750726		
SITE NAME:	Bowl barrow 165m NNW of White Hill Barn, forming part of the White Hill round barrow cemetery, Littlebredy				
DESIGNATION:	Scheduled Monument (No. 22950)	CONDITION:	Extensive significant problems i.e. under plough, collapse		
PRINCIPAL VULNERABILITY:	Arable ploughing	TREND:	Declining		
OWNERSHIP:	Other	CONTACT:	Shane Gould 0117 9750726		
site name: Designation:	Bowl barrow 200m south of Winterbourne Poor Lot forming part of the Winterbourne Poor Lot round barrow cemetery, Littlebredy Scheduled Monument (No. 22970) CONDITION: Extensive significant problems				
			i.e. under plough, collapse		
PRINCIPAL VULNERABILITY:	Arable ploughing	TREND:	Declining		
OWNERSHIP:	Other	CONTACT:	Shane Gould 0117 9750726		
SITE NAME:	Bowl barrow 265m north west of White Hill Barn, forming part of the White Hill round barrow cemetery, Littlebredy				
DESIGNATION:	Scheduled Monument (No. 22951)	CONDITION:	Extensive significant problems i.e. under plough, collapse		
PRINCIPAL VULNERABILITY:	Arable ploughing	TREND:	Declining		
OWNERSHIP:	Other	CONTACT:	Shane Gould 0117 9750726		
	Bowl barrow 300m WNW of White Hill Barn, forming part of the White Hill round barrow cemetery, Littlebredy				
SITE NAME:			ebredy		
			Extensive significant problems i.e. under plough, collapse		
DESIGNATION:	forming part of the White Hill round barro	ow cemetery, Little	Extensive significant problems		
DESIGNATION: PRINCIPAL VULNERABILITY:	forming part of the White Hill round barro Scheduled Monument (No. 22952)	ow cemetery, Little	Extensive significant problems i.e. under plough, collapse		
DESIGNATION: PRINCIPAL VULNERABILITY: OWNERSHIP:	forming part of the White Hill round barro Scheduled Monument (No. 22952) Arable ploughing	condition: TREND: CONTACT:	Extensive significant problems i.e. under plough, collapse Declining Shane Gould 0117 9750726		
DESIGNATION: PRINCIPAL VULNERABILITY: DWNERSHIP: SITE NAME:	forming part of the White Hill round barro Scheduled Monument (No. 22952) Arable ploughing Other Bowl barrow 340m north west of White H	condition: TREND: CONTACT:	Extensive significant problems i.e. under plough, collapse Declining Shane Gould 0117 9750726		
DESIGNATION: PRINCIPAL VULNERABILITY: OWNERSHIP: DESIGNATION: PRINCIPAL VULNERABILITY:	forming part of the White Hill round barro Scheduled Monument (No. 22952) Arable ploughing Other Bowl barrow 340m north west of White H forming part of the White Hill round barro	condition: TREND: CONTACT: Hill Barn, ow cemetery, Little	Extensive significant problems i.e. under plough, collapse Declining Shane Gould 0117 9750726 Ebredy Extensive significant problems		

- A Immediate risk of further rapid deterioration or loss of fabric; no solution agreed.

 B Immediate risk of further rapid deterioration or loss of fabric; solution agreed but not yet implemented.
- C Slow decay; no solution agreed.
- D Slow decay; solution agreed but not yet implemented.
- E Under repair or in fair to good repair, but no user identified; or under threat of vacancy with no obvious new user (applicable only to buildings capable of beneficial use).
- F Repair scheme in progress and (where applicable) end use or user identified; functionally redundant buildings with new use agreed but not yet implemented.

SITE NAME:	Bowl barrow 355m north west of White Hill Barn, forming part of the White Hill round barrow cemetery, Littlebredy			
DESIGNATION:	Scheduled Monument (No. 22953)	CONDITION:	Extensive significant problems i.e. under plough, collapse	
PRINCIPAL VULNERABILITY:	Arable ploughing	TREND:	Declining	
OWNERSHIP:	Other	CONTACT:	Shane Gould 0117 9750726	
SITE NAME:	Bowl barrow 500m west of Well Bottom Wood, forming part of the Pitcombe Down round barrow cemetery, Littlebredy			
DESIGNATION:	Scheduled Monument (No. 22966)	CONDITION:	Generally unsatisfactory with major localised problems	
PRINCIPAL VULNERABILITY:	Arable clipping	TREND:	Declining	
OWNERSHIP:	Other	CONTACT:	Shane Gould 0117 9750726	
ITE NAME:	Bowl barrow 600m west of Well Bottom Wood, forming part of the Pitcombe Down round barrow cemetery, Littlebredy			
DESIGNATION:	Scheduled Monument (No. 22965)	CONDITION:	Extensive significant problems i.e. under plough, collapse	
PRINCIPAL VULNERABILITY:	Arable ploughing	TREND:	Declining	
OWNERSHIP:	Other	CONTACT:	Shane Gould 0117 9750726	
SITE NAME:	Bowl barrow 600m west of Well Bottom Wood, forming part of the Pitcombe Down round barrow cemetery, Littlebredy			
designation:	Scheduled Monument (No. 22969)	CONDITION:	Extensive significant problems i.e. under plough, collapse	
PRINCIPAL VULNERABILITY:	Arable ploughing	TREND:	Declining	
OWNERSHIP:	Other	CONTACT:	Shane Gould 0117 9750726	
SITE NAME:	Bowl barrow on Black Down, 870m north	west of the Hard	/ Monument, Littlebredy	
DESIGNATION:	Scheduled Monument (No. 33209)	CONDITION:	Generally satisfactory but with significant localised problems	
PRINCIPAL VULNERABILITY:	Arable clipping	TREND:	Declining	
OWNERSHIP:	Other	CONTACT:	Shane Gould 0117 9750726	
OVVINERSHIF.	ou ici	CONTACT.	Sharie Gould 0117 7730720	
SITE NAME:	Four bowl barrows 500m west of Well Bottom Wood, forming part of the Pitcombe Down round barrow cemetery, Littlebredy			
DESIGNATION:	Scheduled Monument (No. 22968)	CONDITION:	Extensive significant problems i.e. under plough, collapse	
PRINCIPAL VULNERABILITY:	Arable ploughing	TREND:	Declining	
DWNERSHIP:	Other	CONTACT:	Shane Gould 0117 9750726	
SITE NAME:	Three bowl barrows 300m south west of Well Bottom Wood, forming part of the Pitcombe Down round barrow cemetery, Littlebredy			
DESIGNATION:	Scheduled Monument (No. 22967)	CONDITION:	Extensive significant problems i.e. under plough, collapse	
PRINCIPAL VULNERABILITY:	Arable ploughing	TREND:	Declining	
OWNERSHIP:	Other	CONTACT:	Shane Gould 0117 9750726	

- A Immediate risk of further rapid deterioration or loss of fabric; no solution agreed.

 B Immediate risk of further rapid deterioration or loss of fabric; solution agreed but not yet implemented.
- C Slow decay; no solution agreed.
- D Slow decay; solution agreed but not yet implemented.
- E Under repair or in fair to good repair, but no user identified; or under threat of vacancy with no obvious new user (applicable only to buildings capable of beneficial use).

SITE NAME:	Barrow 650yds (600m) north of North Ba	Barrow 650yds (600m) north of North Barn Farm, Long Bredy			
DESIGNATION:	Scheduled Monument (No. DO309)	CONDITION:	Generally unsatisfactory with major localised problems		
PRINCIPAL VULNERABILITY:	Arable ploughing	TREND:	Declining		
DWNERSHIP:	Private	CONTACT:	Shane Gould 0117 9750726		
ITE NAME:	Barrow 700yds (640m) south west of North Barn Farm, Long Bredy				
DESIGNATION:	Scheduled Monument (No. DO312)	CONDITION:	Extensive significant problems i.e. under plough, collapse		
PRINCIPAL VULNERABILITY:	Arable ploughing	TREND:	Declining		
OWNERSHIP:	Other	CONTACT:	Shane Gould 0117 9750726		
SITE NAME:	Bowl barrow on Farm Hill 620m west of Minterne Parva Farm, Minterne Magna				
DESIGNATION:	Scheduled Monument (No. 27445)	CONDITION:	Extensive significant problems i.e. under plough, collapse		
PRINCIPAL VULNERABILITY:	Arable ploughing	TREND:	Declining		
OWNERSHIP:	Other	CONTACT:	Shane Gould 0117 9750726		
SITE NAME:	Ancient settlement south west of Incombe	e Wood, Nether Co	erne		
DESIGNATION:	Scheduled Monument (No. DO722)	CONDITION:	Generally satisfactory but with significant localised problems		
PRINCIPAL VULNERABILITY:	Scrub / tree growth	TREND:	Declining		
OWNERSHIP:	Private	CONTACT:	Shane Gould 0117 9750726		
SITE NAME:	Bowl barrow 230m north east of Great St	rode House, Neth	erbury		
DESIGNATION:	Scheduled Monument (No. 29577)	CONDITION:	Generally unsatisfactory with major localised problems		
PRINCIPAL VULNERABILITY:	Arable clipping	TREND:	Declining		
OWNERSHIP:	Private	CONTACT:	Shane Gould 0117 9750726		
SITE NAME:	George III, chalk-cut hill side figure, Osmington				
DESIGNATION:	Scheduled Monument (No. DO746)	CONDITION:	Generally unsatisfactory with major localised problems		
PRINCIPAL VULNERABILITY:	Extensive natural erosion	TREND:	Declining		
OWNERSHIP:	Private	CONTACT:	Shane Gould 0117 9750726		
SITE NAME:	Medieval settlement at West Ringstead, Osmington				
DESIGNATION:	Scheduled Monument (No. 29091)	CONDITION:	Extensive significant problems i.e. under plough, collapse		
PRINCIPAL VULNERABILITY:	Arable ploughing	TREND:	Declining		
OWNERSHIP:	Private	CONTACT:	Shane Gould 0117 9750726		
SITE NAME:	Four barrows on Moigns Down, Owermoi	gne			
	Scheduled Monument (No. DO278)	CONDITION:	Generally unsatisfactory		
designation:	scheduled Floridificiti (146. 20270)	CONDINON.			
DESIGNATION: PRINCIPAL VULNERABILITY:	Arable clipping	TREND:	with major localised problems Declining		

- A Immediate risk of further rapid deterioration or loss of fabric; no solution agreed.

 B Immediate risk of further rapid deterioration or loss of fabric; solution agreed but not yet implemented.
- C Slow decay; no solution agreed.
- D Slow decay; solution agreed but not yet implemented.
- F Repair scheme in progress and (where applicable) end use or user identified; functionally redundant buildings with new use agreed but not yet implemented. E Under repair or in fair to good repair, but no user identified; or under threat of vacancy with no obvious new user (applicable only to buildings capable of beneficial use).

SITE NAME:	Round barrow south west of Bourne Farm	, Piddlehinton		
DESIGNATION:	Scheduled Monument (No. DO516)	CONDITION:	Extensive significant problems i.e. under plough, collapse	
PRINCIPAL VULNERABILITY:	Arable ploughing	TREND:	Declining	
OWNERSHIP:	Other	CONTACT:	Shane Gould 0117 9750726	
SITE NAME:	Two barrows on Little Puddle Hill, Piddlehi	inton		
DESIGNATION:	Scheduled Monument (No. DO340)	CONDITION:	Generally satisfactory but with significant localised problems	
PRINCIPAL VULNERABILITY:	Arable clipping	TREND:	Declining	
OWNERSHIP:	Private	CONTACT:	Shane Gould 0117 9750726	
SITE NAME:	Two barrows west of Little Piddle Down, Piddlehinton			
DESIGNATION:	Scheduled Monument (No. DO341)	CONDITION:	Extensive significant problems i.e. under plough, collapse	
PRINCIPAL VULNERABILITY:	Arable ploughing	TREND:	Declining	
OWNERSHIP:	Other	CONTACT:	Shane Gould 0117 9750726	
SITE NAME:	Barrow on College Down, Piddletrenthide			
DESIGNATION:	Scheduled Monument (No. DO437)	CONDITION:	Extensive significant problems i.e. under plough, collapse	
PRINCIPAL VULNERABILITY:	Arable ploughing	TREND:	Unknown	
OWNERSHIP:	Private	CONTACT:	Shane Gould 0117 9750726	
SITE NAME:	Bowl barrow on Plush Hill 600m ESE of Lo	ower Farm, Plush, F	Piddletrenthide	
DESIGNATION:	Scheduled Monument (No. 27437)	CONDITION:	Generally satisfactory but with significant localised problems	
PRINCIPAL VULNERABILITY:	Arable clipping	TREND:	Declining	
OWNERSHIP:	Other	CONTACT:	Shane Gould 0117 9750726	
SITE NAME:	Bowl barrow on Plush Hill 740m ESE of Lower Farm, Plush, Piddletrenthide			
DESIGNATION:	Scheduled Monument (No. 27438)	CONDITION:	Extensive significant problems i.e. under plough, collapse	
PRINCIPAL VULNERABILITY:	Arable ploughing	TREND:	Declining	
OWNERSHIP:	Other	CONTACT:	Shane Gould 0117 9750726	
SITE NAME:	Bowl barrow on Pond Eweleaze 500m north east of Dole's Ash Farm, Piddletrenthide			
DESIGNATION:	Scheduled Monument (No. 27435)	CONDITION:	Extensive significant problems i.e. under plough, collapse	
PRINCIPAL VULNERABILITY:	Arable ploughing	TREND:	Declining	
OWNERSHIP:	Other	CONTACT:	Shane Gould 0117 9750726	
SITE NAME:	Round barrow on Hog Leaze, Piddletrenthide			
DESIGNATION:	Scheduled Monument (No. DO520)	CONDITION:	Generally unsatisfactory with major localised problems	
PRINCIPAL VULNERABILITY:	Arable clipping	TREND:	Declining	

- A Immediate risk of further rapid deterioration or loss of fabric; no solution agreed.

 B Immediate risk of further rapid deterioration or loss of fabric; solution agreed but not yet implemented.
- C Slow decay; no solution agreed.
- D Slow decay; solution agreed but not yet implemented.
- E Under repair or in fair to good repair, but no user identified; or under threat of vacancy with no obvious new user (applicable only to buildings capable of beneficial use).

SITE NAME:	Bowl barrow on Black Down, 80m south e	east of the Hardy N	1onument, Portesham
DESIGNATION:	Scheduled Monument (No. 31918)	CONDITION:	Generally satisfactory but with significant localised problems
PRINCIPAL VULNERABILITY:	Extensive animal burrowing	TREND:	Declining
OWNERSHIP:	Government or Agency	CONTACT:	Shane Gould 0117 9750726
SITE NAME:	Group of round barrows on Shorn Hill and	d Bronkham Hill, P	ortesham
DESIGNATION:	Scheduled Monument (No. DO52)	CONDITION:	Generally satisfactory but with significant localised problems
PRINCIPAL VULNERABILITY:	Dumping	TREND:	Declining
OWNERSHIP:	Private	CONTACT:	Shane Gould 0117 9750726
SITE NAME:	Round barrow north east of Friar Waddon	, Portesham	
DESIGNATION:	Scheduled Monument (No. DO546)	CONDITION:	Generally unsatisfactory with major localised problems
PRINCIPAL VULNERABILITY:	Arable clipping	TREND:	Declining
OWNERSHIP:	Other	CONTACT:	Shane Gould 0117 9750726
SITE NAME:	Two bowl barrows on Black Down immed	iately east of the H	lardy Monument, Portesham
DESIGNATION:	Scheduled Monument (No. 31914)	CONDITION:	Generally unsatisfactory with major localised problems
PRINCIPAL VULNERABILITY:	Scrub / tree growth	TREND:	Declining
OWNERSHIP:	Government or Agency	CONTACT:	Shane Gould 0117 9750726
SITE NAME:	Two round barrows on Ridgeway, Portesha	ım	
DESIGNATION:	Scheduled Monument (No. DO229)	CONDITION:	Generally unsatisfactory with major localised problems
PRINCIPAL VULNERABILITY:	Arable clipping	TREND:	Declining
OWNERSHIP:	Other	CONTACT:	Shane Gould 0117 9750726
SITE NAME:	Barrow near east boundary of parish, Power	erstock	
DESIGNATION:	Scheduled Monument (No. DO346)	CONDITION:	Generally unsatisfactory with major localised problems
PRINCIPAL VULNERABILITY:	Arable clipping	TREND:	Declining
OWNERSHIP:	Private	CONTACT:	Shane Gould 0117 9750726
SITE NAME:	Group of barrows east of Northdown Bar	n, Poxwell	
DESIGNATION:	Scheduled Monument (No. DO272)	CONDITION:	Extensive significant problems i.e. under plough, collapse
PRINCIPAL VULNERABILITY:	Arable ploughing	TREND:	Declining
OWNERSHIP:	Private	CONTACT:	Shane Gould 0117 9750726
SITE NAME:	Round barrow north of Boswell's Plantatio	n, Puddletown	
DESIGNATION:	Scheduled Monument (No. DO494)	CONDITION:	Generally unsatisfactory with major localised problems
PRINCIPAL VULNERABILITY:	Arable clipping	TREND:	Declining
	Other		

- A Immediate risk of further rapid deterioration or loss of fabric; no solution agreed.

 B Immediate risk of further rapid deterioration or loss of fabric; solution agreed but not yet implemented.
- C Slow decay; no solution agreed.
- D Slow decay; solution agreed but not yet implemented.
- E Under repair or in fair to good repair, but no user identified; or under threat of vacancy with no obvious new user (applicable only to buildings capable of beneficial use).
- F Repair scheme in progress and (where applicable) end use or user identified; functionally redundant buildings with new use agreed but not yet implemented.

Conservation Area Listed Building/s National Park Registered Park and Garden Scheduled Monument/s Unitary Authority World Heritage Site CA LB/LBs NP RPG SM/SMs UA WHS

SITE NAME:	Round barrow west of Druce Higher Barn	, Puddletown	
DESIGNATION:	Scheduled Monument (No. DO518)	CONDITION:	Extensive significant problems
			i.e. under plough, collapse
PRINCIPAL VULNERABILITY:	Arable ploughing	TREND:	Declining
OWNERSHIP:	Other	CONTACT:	Shane Gould 0117 9750726
SITE NAME:	Three round barrows on Puddletown Dow	n, Puddletown	
DESIGNATION:	Scheduled Monument (No. DO655)	CONDITION:	Generally unsatisfactory with major localised problems
PRINCIPAL VULNERABILITY:	Arable ploughing	TREND:	Declining
OWNERSHIP:	Other	CONTACT:	Shane Gould 0117 9750726
SITE NAME:	Two round barrows south west of Well Ho	ouse Cottage, Pudo	dletown
DESIGNATION:	Scheduled Monument (No. DO519)	CONDITION:	Extensive significant problems i.e. under plough, collapse
PRINCIPAL VULNERABILITY:	Arable ploughing	TREND:	Declining
OWNERSHIP:	Other	CONTACT:	Shane Gould 0117 9750726
SITE NAME:	Bowl barrow 400m north east of Look Far	m, Puncknowle	
DESIGNATION:	Scheduled Monument (No. 29575)	CONDITION:	Generally unsatisfactory with major localised problems
PRINCIPAL VULNERABILITY:	Extensive animal burrowing	TREND:	Declining
OWNERSHIP:	Private	CONTACT:	Shane Gould 0117 9750726
SITE NAME:	Bell barrow 70m west of Fidler's Green, Stinsford		
DESIGNATION:	Scheduled Monument (No. 33167)	CONDITION:	Generally unsatisfactory with major localised problems
PRINCIPAL VULNERABILITY:	Extensive animal burrowing	TREND:	Declining
OWNERSHIP:	Other	CONTACT:	Shane Gould 0117 9750726
SITE NAME:	Round barrow north east of Hog Hill Barn	, Stratton	
DESIGNATION:	Scheduled Monument (No. DO513)	CONDITION:	Generally unsatisfactory with major localised problems
PRINCIPAL VULNERABILITY:	Dumping	TREND:	Declining
OWNERSHIP:	Private	CONTACT:	Shane Gould 0117 9750726
SITE NAME:	Round barrow north west of Jackman's Cr	oss, Stratton	
DESIGNATION:	Scheduled Monument (No. DO584)	CONDITION:	Extensive significant problems i.e. under plough, collapse
PRINCIPAL VULNERABILITY:	Arable ploughing	TREND:	Declining
OWNERSHIP:	Other	CONTACT:	Shane Gould 0117 9750726
SITE NAME:	Round barrow on Stratton Down, Stratton	ı	
DESIGNATION:	Scheduled Monument (No. DO514)	CONDITION:	Generally satisfactory but with significant localised problems
PRINCIPAL VULNERABILITY:	Scrub / tree growth	TREND:	Unknown
OWNERSHIP:	Private	CONTACT:	Shane Gould 0117 9750726
OVVINERSHIF.			

- A Immediate risk of further rapid deterioration or loss of fabric; no solution agreed.

 B Immediate risk of further rapid deterioration or loss of fabric; solution agreed but not yet implemented.
- C Slow decay; no solution agreed.
- D Slow decay; solution agreed but not yet implemented.
- E Under repair or in fair to good repair, but no user identified; or under threat of vacancy with no obvious new user (applicable only to buildings capable of beneficial use).

Conservation Area Listed Building/s National Park Registered Park and Garden Scheduled Monument/s Unitary Authority World Heritage Site CA LB/LBs NP RPG SM/SMs UA WHS

SITE NAME:	Tithe barn at Court Farm, Sydling St Nichol	as	
DESIGNATION:	Scheduled Monument (No. DO105)	CONDITION:	Generally satisfactory but with significant localised problems
PRINCIPAL VULNERABILITY:	Deterioration – in need of management	TREND:	Declining
OWNERSHIP:	Private	CONTACT:	Shane Gould 0117 9750726
SITE NAME:	Bowl barrow on Eype Down 275m east of F	Frogmore Farm, S	iymondsbury
DESIGNATION:	Scheduled Monument (No. 29573)	CONDITION:	Generally unsatisfactory with major localised problems
PRINCIPAL VULNERABILITY:	Plant growth	TREND:	Declining
OWNERSHIP:	Private	CONTACT:	Shane Gould 0117 9750726
SITE NAME:	Holditch Court Tower, Thorncombe		
DESIGNATION:	Scheduled Monument (No. DO426)	CONDITION:	Generally unsatisfactory with major localised problems
PRINCIPAL VULNERABILITY:	Plant growth	TREND:	Declining
OWNERSHIP:	Other	CONTACT:	Shane Gould 0117 9750726
SITE NAME:	Four bowl barrows 710m north, 750m nort	h west and 950m	north west of Clyffe House, Tolpuddle
DESIGNATION:	Scheduled Monument (No. 29583)	CONDITION:	Extensive significant problems
DESIGNATION:	Scheduled Floriditient (140, 27505)	CONDITION:	i.e. under plough, collapse
PRINCIPAL VULNERABILITY:	Arable ploughing	TREND:	Declining
OWNERSHIP:	Private	CONTACT:	Shane Gould 0117 9750726
SITE NAME:	Barrow near Eggardon, West Compton		
DESIGNATION:	Scheduled Monument (No. DO343)	CONDITION:	Generally unsatisfactory
DESIGNATION.	scheduled Floridificite (140. Des 15)	CONDITION.	with major localised problems
PRINCIPAL VULNERABILITY:	Arable clipping	TREND:	Declining
OWNERSHIP:	Private	CONTACT:	Shane Gould 0117 9750726
SITE NAME:	Dyke south east of Eggardon Hill camp, Wes	st Compton	
DESIGNATION:	Scheduled Monument (No. DO770)	CONDITION:	Extensive significant problems i.e. under plough, collapse
PRINCIPAL VULNERABILITY:	Arable ploughing	TREND:	Declining
OWNERSHIP:	Private	CONTACT:	Shane Gould 0117 9750726
SITE NAME:	Bowl barrow on Whitcombe Hill 500m north	th of Whitcombe	Farm, West Stafford
DESIGNATION:	Scheduled Monument (No. 33539)	CONDITION:	Extensive significant problems
			i.e. under plough, collapse
PRINCIPAL VULNERABILITY:	Arable ploughing	TREND:	Declining
OWNERSHIP:	Other	CONTACT:	Shane Gould 0117 9750726
SITE NAME:	Bowl barrow on Whitcombe Hill, 600m wes	t of Stafford Farr	n,West Stafford
DESIGNATION:	Scheduled Monument (No. 33538)	CONDITION:	Extensive significant problems i.e. under plough, collapse
			, , , , , , , , , , , , , , , , , , , ,
PRINCIPAL VULNERABILITY:	Arable ploughing	TREND:	Declining

- A Immediate risk of further rapid deterioration or loss of fabric; no solution agreed.

 B Immediate risk of further rapid deterioration or loss of fabric; solution agreed but not yet implemented.
- C Slow decay; no solution agreed.
- D Slow decay; solution agreed but not yet implemented.
- E Under repair or in fair to good repair, but no user identified; or under threat of vacancy with no obvious new user (applicable only to buildings capable of beneficial use).
- F Repair scheme in progress and (where applicable) end use or user identified; functionally redundant buildings with new use agreed but not yet implemented.

SITE NAME:	Enclosure on Mount Pleasant Hill, West St	afford	
DESIGNATION:	Scheduled Monument (No. DO624)	CONDITION:	Extensive significant problems i.e. under plough, collapse
PRINCIPAL VULNERABILITY:	Arable ploughing	TREND:	Declining
OWNERSHIP:	Private	CONTACT:	Shane Gould 0117 9750726
SITE NAME:	Two bowl barrows on Frome Hill 520m w	est of Frome Farm	,West Stafford
DESIGNATION:	Scheduled Monument (No. 33536)	CONDITION:	Extensive significant problems i.e. under plough, collapse
PRINCIPAL VULNERABILITY:	Arable ploughing	TREND:	Declining
OWNERSHIP:	Private	CONTACT:	Shane Gould 0117 9750726
ITE NAME:	Three bowl barrows 530m and 350m nor	th east of Whitcom	be Barn,Whitcombe
DESIGNATION:	Scheduled Monument (No. 33187)	CONDITION:	Extensive significant problems i.e. under plough, collapse
PRINCIPAL VULNERABILITY:	Arable ploughing	TREND:	Declining
OWNERSHIP:	Private	CONTACT:	Shane Gould 0117 9750726
ITE NAME:	Medieval settlement of Winterborne Farri	ngdon and associat	ed remains, Winterborne Came
DESIGNATION:	Scheduled Monument (No. 33196)	CONDITION:	Generally unsatisfactory
	(,		with major localised problems
PRINCIPAL VULNERABILITY:	Arable ploughing	TREND:	Declining
DWNERSHIP:	Private	CONTACT:	Shane Gould 0117 9750726
SITE NAME:	Two round barrows north of Came Farm,	Winterborne Cam	e
DESIGNATION:	Scheduled Monument (No. DO402)	CONDITION:	Extensive significant problems i.e. under plough, collapse
PRINCIPAL VULNERABILITY:	Arable ploughing	TREND:	Declining
DWNERSHIP:	Other	CONTACT:	Shane Gould 0117 9750726
SITE NAME:	Long barrow immediately north west of N	1aiden Castle,Wint	erborne Monkton
DESIGNATION:	Scheduled Monument (No. 28338)	CONDITION:	Extensive significant problems i.e. under plough, collapse
PRINCIPAL VULNERABILITY:	Arable ploughing	TREND:	Declining
OWNERSHIP:	Other	CONTACT:	Shane Gould 0117 9750726
SITE NAME:	Long barrow, three bell barrows, fancy barrow and a linear earthwork 800m north of Maiden Castle, Winterborne Monkton		
DESIGNATION:	Scheduled Monument (No. 28392)	CONDITION:	Extensive significant problems i.e. under plough, collapse
PRINCIPAL VULNERABILITY:	Arable ploughing	TREND:	Declining
OWNERSHIP:	Other	CONTACT:	Shane Gould 0117 9750726
	Round barrow cemetery immediately south east of Maiden Castle, Winterborne Monkton		
SITE NAME:	Round barrow cemetery immediately sour	th east of Maiden C	Castle, Winterborne Monkton
SITE NAME: DESIGNATION:	Round barrow cemetery immediately sour Scheduled Monument (No. 28337)	th east of Maiden C	Extensive significant problems i.e. under plough, collapse
designation:	· · · · ·		Extensive significant problems
	Scheduled Monument (No. 28337)	CONDITION:	Extensive significant problems i.e. under plough, collapse

- A Immediate risk of further rapid deterioration or loss of fabric; no solution agreed.

 B Immediate risk of further rapid deterioration or loss of fabric; solution agreed but not yet implemented.
- C Slow decay; no solution agreed.
- D Slow decay; solution agreed but not yet implemented.
- E Under repair or in fair to good repair, but no user identified; or under threat of vacancy with no obvious new user (applicable only to buildings capable of beneficial use).
- F Repair scheme in progress and (where applicable) end use or user identified; functionally redundant buildings with new use agreed but not yet implemented.

Conservation Area Listed Building/s National Park Registered Park and Garden Scheduled Monument/s Unitary Authority World Heritage Site CA LB/LBs NP RPG SM/SMs UA WHS

SITE NAME:	Settlement remains north of Maiden Castle	e,Winterborne Mo	onkton
DESIGNATION:	Scheduled Monument (No. DO778)	CONDITION:	Generally unsatisfactory with major localised problems
PRINCIPAL VULNERABILITY:	Arable ploughing	TREND:	Declining
OWNERSHIP:	Other	CONTACT:	Shane Gould 0117 9750726
SITE NAME:	Group of barrows south of Goldsmith's Pla	antation,Winterbo	rne St Martin
DESIGNATION:	Scheduled Monument (No. DO347)	CONDITION:	Extensive significant problems i.e. under plough, collapse
PRINCIPAL VULNERABILITY:	Arable ploughing	TREND:	Declining
OWNERSHIP:	Other	CONTACT:	Shane Gould 0117 9750726
SITE NAME:	Group of round barrows near Eweleaze Ba	arn,Winterborne S	St Martin
DESIGNATION:	Scheduled Monument (No. DO226)	CONDITION:	Generally unsatisfactory with major localised problems
PRINCIPAL VULNERABILITY:	Localised/limited animal burrowing	TREND:	Declining
OWNERSHIP:	Other	CONTACT:	Shane Gould 0117 9750726
SITE NAME:	Group of round barrows on and to east of	f Great Hill,Winte	rborne St Martin
DESIGNATION:	Scheduled Monument (No. DO228)	CONDITION:	Generally unsatisfactory with major localised problems
PRINCIPAL VULNERABILITY:	Arable clipping	TREND:	Declining
OWNERSHIP:	Other	CONTACT:	Shane Gould 0117 9750726
SITE NAME:	Round barrow north of Ballarat House, Wi	interborne St Mar	tin
DESIGNATION:	Scheduled Monument (No. DO505)	CONDITION:	Generally unsatisfactory with major localised problems
PRINCIPAL VULNERABILITY:	Extensive vehicle damage/erosion	TREND:	Declining
OWNERSHIP:	Other	CONTACT:	Shane Gould 0117 9750726
SITE NAME:	Round barrow north of Ridgeway, Winterb	orne St Martin	
DESIGNATION:	Scheduled Monument (No. DO230)	CONDITION:	Extensive significant problems i.e. under plough, collapse
PRINCIPAL VULNERABILITY:	Arable ploughing	TREND:	Declining
OWNERSHIP:	Other	CONTACT:	Shane Gould 0117 9750726
SITE NAME:	Round barrows on Four Barrow Hill, Wint	erborne St Martin	
DESIGNATION:	Scheduled Monument (No. DO225)	CONDITION:	Extensive significant problems i.e. under plough, collapse
PRINCIPAL VULNERABILITY:	Arable ploughing	TREND:	Declining
OWNERSHIP:	Other	CONTACT:	Shane Gould 0117 9750726
SITE NAME:	Round barrows on Grove Hill, Winterborn	ne St Martin	
DESIGNATION:	Scheduled Monument (No. DO227)	CONDITION:	Extensive significant problems i.e. under plough, collapse
PRINCIPAL VULNERABILITY:	Arable ploughing	TREND:	Declining
OWNERSHIP:	Other	CONTACT:	Shane Gould 0117 9750726

- A Immediate risk of further rapid deterioration or loss of fabric; no solution agreed.

 B Immediate risk of further rapid deterioration or loss of fabric; solution agreed but not yet implemented.
- C Slow decay; no solution agreed.
- D Slow decay; solution agreed but not yet implemented.
- E Under repair or in fair to good repair, but no user identified; or under threat of vacancy with no obvious new user (applicable only to buildings capable of beneficial use).

SITE NAME:	Three barrows south of Hart Hill Plantation	on,Winterborne St	: Martin
DESIGNATION:	Scheduled Monument (No. DO352)	CONDITION:	Extensive significant problems
			i.e. under plough, collapse
PRINCIPAL VULNERABILITY:	Arable ploughing	TREND:	Declining
DWNERSHIP:	Private	CONTACT:	Shane Gould 0117 9750726
ITE NAME:	Two barrows at Rew, Winterborne St Mare	tin	
DESIGNATION:	Scheduled Monument (No. DO348)	CONDITION:	Generally unsatisfactory
DESIGNATION.	Scheduled Floridificht (140. DOS 10)	CONDITION.	with major localised problems
PRINCIPAL VULNERABILITY:	Arable clipping	TREND:	Declining
DWNERSHIP:	Other	CONTACT:	Shane Gould 0117 9750726
BITE NAME:	Bell barrow 100m south of Winterbourne part of the Winterbourne Poor Lot round	,	Winterbourne Abbas
DESIGNATION:	Scheduled Monument (No. 22939)	CONDITION:	Generally unsatisfactory
			with major localised problems
PRINCIPAL VULNERABILITY:	Arable clipping	TREND:	Declining
OWNERSHIP:	Other	CONTACT:	Shane Gould 0117 9750726
SITE NAME:	Bowl barrow 400m north east of Manor For part of the Pound Hill round barrow ceme	•	e Abbas
DESIGNATION:	Scheduled Monument (No. 22931)	CONDITION:	Generally unsatisfactory
			with major localised problems
PRINCIPAL VULNERABILITY:	Arable clipping	TREND:	Declining
OWNERSHIP:	Other	CONTACT:	Shane Gould 0117 9750726
SITE NAME:	Bowl barrow 450m north east of Manor Fa	*	e Abbas
		*	Generally unsatisfactory
designation:	part of the Pound Hill round barrow ceme Scheduled Monument (No. 22930)	etery, Winterbourn	
DESIGNATION: PRINCIPAL VULNERABILITY:	part of the Pound Hill round barrow ceme	condition:	Generally unsatisfactory with major localised problems
DESIGNATION: PRINCIPAL VULNERABILITY: OWNERSHIP:	part of the Pound Hill round barrow ceme Scheduled Monument (No. 22930) Arable clipping	condition:	Generally unsatisfactory with major localised problems Declining
DESIGNATION: PRINCIPAL VULNERABILITY: DWNERSHIP: SITE NAME:	part of the Pound Hill round barrow ceme Scheduled Monument (No. 22930) Arable clipping Other Broad Stone, Winterbourne Abbas	condition:	Generally unsatisfactory with major localised problems Declining Shane Gould 0117 9750726
DESIGNATION: PRINCIPAL VULNERABILITY: DWNERSHIP: SITE NAME:	part of the Pound Hill round barrow ceme Scheduled Monument (No. 22930) Arable clipping Other	condition: TREND: CONTACT:	Generally unsatisfactory with major localised problems Declining Shane Gould 0117 9750726 Generally satisfactory
DESIGNATION: RINCIPAL VULNERABILITY: DWNERSHIP: ITE NAME: DESIGNATION:	part of the Pound Hill round barrow ceme Scheduled Monument (No. 22930) Arable clipping Other Broad Stone, Winterbourne Abbas	condition: TREND: CONTACT:	Generally unsatisfactory with major localised problems Declining Shane Gould 0117 9750726
DESIGNATION: RINCIPAL VULNERABILITY: DWNERSHIP: ITE NAME: DESIGNATION: RINCIPAL VULNERABILITY:	part of the Pound Hill round barrow ceme Scheduled Monument (No. 22930) Arable clipping Other Broad Stone, Winterbourne Abbas Scheduled Monument (No. DO34)	condition: TREND: CONTACT: CONDITION:	Generally unsatisfactory with major localised problems Declining Shane Gould 0117 9750726 Generally satisfactory but with significant localised problems
DESIGNATION: PRINCIPAL VULNERABILITY: DWINERSHIP: SITE NAME: DESIGNATION: PRINCIPAL VULNERABILITY: DWINERSHIP:	part of the Pound Hill round barrow ceme Scheduled Monument (No. 22930) Arable clipping Other Broad Stone, Winterbourne Abbas Scheduled Monument (No. DO34) Plant growth	condition: TREND: CONDITION: TREND: CONDITION: TREND: CONTACT:	Generally unsatisfactory with major localised problems Declining Shane Gould 0117 9750726 Generally satisfactory but with significant localised problems Declining
DESIGNATION: PRINCIPAL VULNERABILITY: DWNERSHIP: SITE NAME: DESIGNATION: PRINCIPAL VULNERABILITY: DWNERSHIP: SITE NAME:	part of the Pound Hill round barrow ceme Scheduled Monument (No. 22930) Arable clipping Other Broad Stone, Winterbourne Abbas Scheduled Monument (No. DO34) Plant growth Local Authority	condition: TREND: CONDITION: TREND: CONDITION: TREND: CONTACT:	Generally unsatisfactory with major localised problems Declining Shane Gould 0117 9750726 Generally satisfactory but with significant localised problems Declining Shane Gould 0117 9750726 Extensive significant problems
DESIGNATION: PRINCIPAL VULNERABILITY: DWNERSHIP: SITE NAME: DESIGNATION: PRINCIPAL VULNERABILITY: DWNERSHIP: SITE NAME: DESIGNATION:	part of the Pound Hill round barrow ceme Scheduled Monument (No. 22930) Arable clipping Other Broad Stone, Winterbourne Abbas Scheduled Monument (No. DO34) Plant growth Local Authority Group of barrows near Big Wood, Winterb	CONDITION: TREND: CONDITION: TREND: CONTACT: CONTACT: CONTACT:	Generally unsatisfactory with major localised problems Declining Shane Gould 0117 9750726 Generally satisfactory but with significant localised problems Declining Shane Gould 0117 9750726
DESIGNATION: PRINCIPAL VULNERABILITY: DOWNERSHIP: DESIGNATION: PRINCIPAL VULNERABILITY: DOWNERSHIP: DESIGNATION: PRINCIPAL VULNERABILITY: DESIGNATION:	part of the Pound Hill round barrow ceme Scheduled Monument (No. 22930) Arable clipping Other Broad Stone, Winterbourne Abbas Scheduled Monument (No. DO34) Plant growth Local Authority Group of barrows near Big Wood, Winterbourne Scheduled Monument (No. DO48)	CONDITION: TREND: CONTACT: CONTACT: CONTACT: CONTACT: CONTACT: CONTACT:	Generally unsatisfactory with major localised problems Declining Shane Gould 0117 9750726 Generally satisfactory but with significant localised problems Declining Shane Gould 0117 9750726 Extensive significant problems i.e. under plough, collapse
DESIGNATION: RINCIPAL VULNERABILITY: DWNERSHIP: ITE NAME: DESIGNATION: RINCIPAL VULNERABILITY: DWNERSHIP: ITE NAME: DESIGNATION: RINCIPAL VULNERABILITY: RINCIPAL VULNERABILITY:	part of the Pound Hill round barrow ceme Scheduled Monument (No. 22930) Arable clipping Other Broad Stone, Winterbourne Abbas Scheduled Monument (No. DO34) Plant growth Local Authority Group of barrows near Big Wood, Winterbourne Scheduled Monument (No. DO48) Arable ploughing	CONDITION: TREND: CONTACT: CONTACT: CONTACT: CONTACT: TREND: CONTACT: CONTACT: TREND: TREND: TREND: TREND: TREND:	Generally unsatisfactory with major localised problems Declining Shane Gould 0117 9750726 Generally satisfactory but with significant localised problems Declining Shane Gould 0117 9750726 Extensive significant problems i.e. under plough, collapse Declining
DESIGNATION: PRINCIPAL VULNERABILITY: DWNERSHIP:	part of the Pound Hill round barrow ceme Scheduled Monument (No. 22930) Arable clipping Other Broad Stone, Winterbourne Abbas Scheduled Monument (No. DO34) Plant growth Local Authority Group of barrows near Big Wood, Winterbourne Scheduled Monument (No. DO48) Arable ploughing	CONDITION: TREND: CONTACT: CONTACT	Generally unsatisfactory with major localised problems Declining Shane Gould 0117 9750726 Generally satisfactory but with significant localised problems Declining Shane Gould 0117 9750726 Extensive significant problems i.e. under plough, collapse Declining Shane Gould 0117 9750726
DESIGNATION: PRINCIPAL VULNERABILITY: DWNERSHIP: DESIGNATION: PRINCIPAL VULNERABILITY: DWNERSHIP: DESIGNATION: PRINCIPAL VULNERABILITY: DWNERSHIP: DESIGNATION: PRINCIPAL VULNERABILITY: DWNERSHIP:	part of the Pound Hill round barrow ceme Scheduled Monument (No. 22930) Arable clipping Other Broad Stone, Winterbourne Abbas Scheduled Monument (No. DO34) Plant growth Local Authority Group of barrows near Big Wood, Winterb Scheduled Monument (No. DO48) Arable ploughing Private Triple barrow and bowl barrow forming pa	CONDITION: TREND: CONTACT: CONTACT	Generally unsatisfactory with major localised problems Declining Shane Gould 0117 9750726 Generally satisfactory but with significant localised problems Declining Shane Gould 0117 9750726 Extensive significant problems i.e. under plough, collapse Declining Shane Gould 0117 9750726
DESIGNATION: PRINCIPAL VULNERABILITY: DWNERSHIP: DESIGNATION: PRINCIPAL VULNERABILITY: DWNERSHIP: DESIGNATION: PRINCIPAL VULNERABILITY: DWNERSHIP: DESIGNATION: PRINCIPAL VULNERABILITY: DWNERSHIP: DWNERSHIP:	part of the Pound Hill round barrow cemes Scheduled Monument (No. 22930) Arable clipping Other Broad Stone, Winterbourne Abbas Scheduled Monument (No. DO34) Plant growth Local Authority Group of barrows near Big Wood, Winterbourne Scheduled Monument (No. DO48) Arable ploughing Private Triple barrow and bowl barrow forming particles of an associated field system 250m north of	CONDITION: TREND: CONTACT:	Generally unsatisfactory with major localised problems Declining Shane Gould 0117 9750726 Generally satisfactory but with significant localised problems Declining Shane Gould 0117 9750726 Extensive significant problems i.e. under plough, collapse Declining Shane Gould 0117 9750726 metery and part rne Poor Lot, Winterbourne Abbas Generally satisfactory

- A Immediate risk of further rapid deterioration or loss of fabric; no solution agreed.

 B Immediate risk of further rapid deterioration or loss of fabric; solution agreed but not yet implemented.
- C Slow decay; no solution agreed.
- D Slow decay; solution agreed but not yet implemented.
- E Under repair or in fair to good repair, but no user identified; or under threat of vacancy with no obvious new user (applicable only to buildings capable of beneficial use).
- F Repair scheme in progress and (where applicable) end use or user identified; functionally redundant buildings with new use agreed but not yet implemented.

NOTE: NOTE: If the priority category has changed since the 2009 register, the previous category is given in brackets.

ABBREVIATIONS

Conservation Area Listed Building/s National Park Registered Park and Garden Scheduled Monument/s Unitary Authority World Heritage Site CA LB/LBs NP RPG SM/SMs UA WHS

SITE NAME:	Four round barrows north west of Blagdon	n Barn,Winterbou	rne Steepleton
DESIGNATION:	Scheduled Monument (No. DO213)	CONDITION:	Extensive significant problems i.e. under plough, collapse
PRINCIPAL VULNERABILITY:	Arable ploughing	TREND:	Declining
DWNERSHIP:	Other	CONTACT:	Shane Gould 0117 9750726
SITE NAME:	Long barrow on Pound Hill,Winterbourne	Steepleton	
DESIGNATION:	Scheduled Monument (No. DO36)	CONDITION:	Extensive significant problems i.e. under plough, collapse
PRINCIPAL VULNERABILITY:	Arable ploughing	TREND:	Declining
OWNERSHIP:	Private	CONTACT:	Shane Gould 0117 9750726
SITE NAME:	Round barrow on Pound Hill,Winterbourn	ne Steepleton	
DESIGNATION:	Scheduled Monument (No. DO512)	CONDITION:	Extensive significant problems i.e. under plough, collapse
PRINCIPAL VULNERABILITY:	Arable ploughing	TREND:	Declining
OWNERSHIP:	Other	CONTACT:	Shane Gould 0117 9750726
SITE NAME:	Round barrow south west of village, Winte	erbourne Steepleto	on
DESIGNATION:	Scheduled Monument (No. DO218)	CONDITION:	Generally unsatisfactory with major localised problems
PRINCIPAL VULNERABILITY:	Moderate animal burrowing	TREND:	Declining
OWNERSHIP:	Other	CONTACT:	Shane Gould 0117 9750726
SITE NAME:	Round barrows on Sheep Down, Winterbo	ourne Steepleton	
DESIGNATION:	Scheduled Monument (No. DO212)	CONDITION:	Extensive significant problems i.e. under plough, collapse
PRINCIPAL VULNERABILITY:	Arable ploughing	TREND:	Declining
OWNERSHIP:	Other	CONTACT:	Shane Gould 0117 9750726
SITE NAME:	Round barrows west of Blagdon Barn, Win	terbourne Steeple	ton
DESIGNATION:	Scheduled Monument (No. DO237)	CONDITION:	Extensive significant problems i.e. under plough, collapse
PRINCIPAL VULNERABILITY:	Arable ploughing	TREND:	Declining
OWNERSHIP:	Other	CONTACT:	Shane Gould 0117 9750726
SITE NAME:	Three round barrows east of Smitten Corn	ner, Winterbourne	Steepleton
DESIGNATION:	Scheduled Monument (No. DO239)	CONDITION:	Extensive significant problems i.e. under plough, collapse
PRINCIPAL VULNERABILITY:	Arable ploughing	TREND:	Declining
OWNERSHIP:	Other	CONTACT:	Shane Gould 0117 9750726
SITE NAME:	Two round barrows on North Hill, Winter	bourne Steepleton	1
DESIGNATION:	Scheduled Monument (No. DO499)	CONDITION:	Generally unsatisfactory with major localised problems
PRINCIPAL VULNERABILITY:	Arable clipping	TREND:	Declining

- A Immediate risk of further rapid deterioration or loss of fabric; no solution agreed.

 B Immediate risk of further rapid deterioration or loss of fabric; solution agreed but not yet implemented.
- C Slow decay; no solution agreed.
- D Slow decay; solution agreed but not yet implemented.
- E Under repair or in fair to good repair, but no user identified; or under threat of vacancy with no obvious new user (applicable only to buildings capable of beneficial use).
- F Repair scheme in progress and (where applicable) end use or user identified; functionally redundant buildings with new use agreed but not yet implemented.

SITE NAME:	Bowl barrow 1km south west of Manor Farm, Wraxall			
designation:	Scheduled Monument (No. 27451)	CONDITION:	Generally satisfactory but with significant localised problems	
PRINCIPAL VULNERABILITY:	Arable ploughing	TREND:	Declining	
OWNERSHIP:	Private	CONTACT:	Shane Gould 0117 9750726	
-			3.4	
	SITE NAME: Kingston Maurward, Stinsford	Lator lande	andscape surrounding early C18 house. cape phases include formal Edwardian	
	DESIGNATION: Registered Park and Garden Grade II* also part in CA, 8 LBs , I SM condition: Generally satisfactory but with minor localised problems	gardens, no of expandir	w open to the public. House forms nucleus ng college. Many post-war and more recent ith impacts on view lines and appreciation	
	VULNERABILITY: High			
	trend: Stable			
	ownership: Corporate, single owner	Contact: Kir	m Auston 0117 975 0696	
SITE NAME:	Bothenhampton			
DESIGNATION:	Conservation Area	CONDITION:	At risk	
VULNERABILITY:	Unknown	TREND:	Deteriorating	
CONTACT:	Kim Sankey (LA) 01305 251010		J	
SITE NAME:	Bradford Abbas			
DESIGNATION:	Conservation Area	CONDITION:	At risk	
VULNERABILITY:	Unknown	TREND:	Deteriorating	
CONTACT:	Kim Sankey (LA) 01305 251010			
SITE NAME:	Bradpole			
designation:	Conservation Area	CONDITION:	At risk	
VULNERABILITY:	Unknown	TREND:	Deteriorating	
CONTACT:	Kim Sankey (LA) 01305 251010			
SITE NAME:	Broadwindsor			
DESIGNATION:	Conservation Area	CONDITION:	At risk	
VULNERABILITY:	Unknown	TREND:	Deteriorating	
CONTACT:	Kim Sankey (LA) 01305 251010			
SITE NAME:	Cattistock			
DESIGNATION:	Conservation Area	CONDITION:	At risk	
VULNERABILITY:	Unknown	TREND:	Deteriorating	
CONTACT:	Kim Sankey (LA) 01305 251010			
SITE NAME:	Charminster			
designation:	Conservation Area	CONDITION:	At risk	
VULNERABILITY:	Unknown	TREND:	Deteriorating	
CONTACT:	Kim Sankey (LA) 01305 251010			
SITE NAME:	Charmouth			
	Charmouth Conservation Area	CONDITION:	At risk	
SITE NAME: DESIGNATION: VULNERABILITY:		CONDITION: TREND:	At risk Deteriorating	

- A Immediate risk of further rapid deterioration or loss of fabric; no solution agreed.

 B Immediate risk of further rapid deterioration or loss of fabric; solution agreed but not yet implemented.
- C Slow decay; no solution agreed.
- D Slow decay; solution agreed but not yet implemented.
- E Under repair or in fair to good repair, but no user identified; or under threat of vacancy with no obvious new user (applicable only to buildings capable of beneficial use).
- F Repair scheme in progress and (where applicable) end use or user identified; functionally redundant buildings with new use agreed but not yet implemented.

NOTE: NOTE: If the priority category has changed since the 2009 register, the previous category is given in brackets.

ABBREVIATIONS CA LB/LBs NP RPG SM/SMs UA WHS

Conservation Area Listed Building/s National Park Registered Park and Garden Scheduled Monument/s Unitary Authority World Heritage Site

SITE NAME:	Chickerell		
DESIGNATION:	Conservation Area	CONDITION:	At risk
/ULNERABILITY:	Unknown	TREND:	Deteriorating
CONTACT:	Kim Sankey (LA) 01305 251010		
SITE NAME:	Chideock and Seatown		
DESIGNATION:	Conservation Area	CONDITION:	At risk
VULNERABILITY:	Unknown	TREND:	Deteriorating
CONTACT:	Kim Sankey (LA) 01305 251010		
SITE NAME:	Dorchester		
DESIGNATION:	Conservation Area	CONDITION:	At risk
VULNERABILITY:	Unknown	TREND:	Deteriorating
CONTACT:	Kim Sankey (LA) 01305 251010		
SITE NAME:	Frampton		
DESIGNATION:	Conservation Area	CONDITION:	At risk
VULNERABILITY:	Unknown	TREND:	Deteriorating
CONTACT:	Kim Sankey (LA) 01305 251010		
SITE NAME:	Herrison, Charminster		
DESIGNATION:	Conservation Area	CONDITION:	At risk
VULNERABILITY:	Unknown	TREND:	Deteriorating
CONTACT:	Kim Sankey (LA) 01305 251010		
SITE NAME:	Litton Cheney		
DESIGNATION:	Conservation Area	CONDITION:	At risk
VULNERABILITY:	Unknown	TREND:	Deteriorating
CONTACT:	Kim Sankey (LA) 01305 251010		
SITE NAME:	Maiden Newton and Higher Frome Vauchurch		
DESIGNATION:	Conservation Area	CONDITION:	At risk
VULNERABILITY:	Unknown	TREND:	Deteriorating
CONTACT:	Kim Sankey (LA) 01305 251010		
SITE NAME:	Owermoigne		
DESIGNATION:	Conservation Area	CONDITION:	At risk
VULNERABILITY:	Unknown	TREND:	Deteriorating
CONTACT:	Kim Sankey (LA) 01305 251010		J.
SITE NAME:	Piddletrenthide		
DESIGNATION:	Conservation Area	CONDITION:	At risk
VULNERABILITY:	Unknown	TREND:	Deteriorating
CONTACT:	Kim Sankey (LA) 01305 251010		
SITE NAME:	Portesham		
	Conservation Area	CONDITION:	At risk
DESIGNATION:			
DESIGNATION: VULNERABILITY:	Unknown	TREND:	Deteriorating

- A Immediate risk of further rapid deterioration or loss of fabric; no solution agreed.

 B Immediate risk of further rapid deterioration or loss of fabric; solution agreed but not yet implemented.
- C Slow decay; no solution agreed.
- D Slow decay; solution agreed but not yet implemented.
- E Under repair or in fair to good repair, but no user identified; or under threat of vacancy with no obvious new user (applicable only to buildings capable of beneficial use).
- F Repair scheme in progress and (where applicable) end use or user identified; functionally redundant buildings with new use agreed but not yet implemented.

NOTE: NOTE: If the priority category has changed since the 2009 register, the previous category is given in brackets.

ABBREVIATIONS CA LB/LBs NP RPG SM/SMs UA WHS

Conservation Area Listed Building/s National Park Registered Park and Garden Scheduled Monument/s Unitary Authority World Heritage Site

SITE NAME:	Puddletown		
DESIGNATION:	Conservation Area	CONDITION:	At risk
VULNERABILITY:	Unknown	TREND:	Deteriorating
CONTACT:	Kim Sankey (LA) 01305 251010		
SITE NAME:	Shipton Gorge		
DESIGNATION:	Conservation Area	CONDITION:	At risk
VULNERABILITY:	Unknown	TREND:	Deteriorating
CONTACT:	Kim Sankey (LA) 01305 251010		
SITE NAME:	Symondsbury		
	· · ·		A (')
DESIGNATION:	Conservation Area	CONDITION:	At risk
VULNERABILITY:	Unknown	TREND:	Deteriorating
CONTACT:	Kim Sankey (LA) 01305 251010		
SITE NAME:	West Knighton		
DESIGNATION:	Conservation Area	CONDITION:	At risk
VULNERABILITY:	Unknown	TREND:	Deteriorating
CONTACT:	Kim Sankey (LA) 01305 251010		
SITE NAME:	Whitchurch Canonicorum		
DESIGNATION;	Conservation Area	CONDITION:	At risk
VULNERABILITY:	Unknown	TREND:	Deteriorating
CONTACT:	Kim Sankey (LA) 01305 251010		
SITE NAME:	Winterbourne Abbas		
DESIGNATION:	Conservation Area	CONDITION:	At risk
VULNERABILITY:	Unknown	TREND:	Deteriorating
CONTACT:	Kim Sankey (LA) 01305 251010		

WEYMOUTH AND PORTLAND



Rufus Castle, SITE NAME: Church Ope Road, Easton, Portland DESIGNATION: Listed Building Grade I, SM condition: Very bad Not applicable OCCUPANCY: PRIORITY: B (C) OWNERSHIP: Private

Present structure probably late C15, on site of earlier building captured in 1142 by Earl Robert of Gloucester. Ruinous and in need of conservative repair and consolidation. Owner has retained architects to work up a repair scheme. Emergency repairs have been completed to stabilise collapsing masonry. English Heritage grant has been offered for main repair scheme. Works are due to start 2010.

Contact: Sarah Ball 0117 975 0666



Church of St Peter, SITE NAME: Grove Road, Grove, Portland DESIGNATION: Listed Building Grade II* Poor CONDITION: occupancy: Vacant PRIORITY: C (C) OWNERSHIP: Private

Robust Romanesque church, 1872. Built by convict labour from Portland's prison and later transferred to the parish. Now redundant and in poor condition. The new owner has been in touch with the Council, English Heritage and other interested parties, regarding use of the building for functions and community activities, and these proposals are currently being developed.

Contact: Jenny Chesher 0117 975 0686

PRIORITY (FOR BUILDINGS)

- A Immediate risk of further rapid deterioration or loss of fabric; no solution agreed.
- Immediate risk of further rapid deterioration or loss of fabric; solution agreed but not yet implemented.
- C Slow decay; no solution agreed.
- D Slow decay; solution agreed but not yet implemented.
- Under repair or in fair to good repair, but no user identified; or under threat of vacancy with no obvious new user (applicable only to buildings capable of beneficial use).
- Repair scheme in progress Repair scheme in progress and (where applicable) end use or user identified; functionally redundant buildings with new use agreed but not yet implemented.

NOTE:

If the priority category has changed since the 2009 register, the previous category is given in brackets.

ABBREVIATIONS

CA LB/LBs NP Conservation Area Conservation Area Listed Building/s National Park Registered Park and Garden Scheduled Monument/s Unitary Authority World Heritage Site NP RPG SM/SMs UA WHS



Sandsfoot Castle, SITE NAME: Weymouth

DESIGNATION: Listed Building Grade I, SM

CONDITION: Poor

occupancy: Not applicable

C(C)PRIORITY

Local authority OWNERSHIP:

The castle is one of a pair built by Henry VIII to protect the Portland Anchorage, the other being Portland Castle. It is a scheduled monument and grade I listed building. The castle is built on soft clays that even with the protection of the Portland Breakwaters suffer from ongoing erosion and instability. A Stage I grant has been offered by the Heritage Lottery Fund.

Contact: Veryan Heal 0117 975 0717



Maiden Street Methodist Church, SITE NAME: Maiden Street.

Weymouth

DESIGNATION: Listed Building Grade II*, CA

Very bad CONDITION: Vacant OCCUPANCY: C(C)PRIORITY:

Religious organisation OWNERSHIP:

Fire in January 2002 left the church a gutted, roofless ruin. Subsequent health and safety works completely cleared the interior. Consent has been granted for conversion/reconstruction to a mixed residential and commercial use but works have not yet started.

Contact: Jenny Chesher 0117 975 0686

Group of round barrows on Ridgeway

Scheduled Monument (No. DO232) DESIGNATION:

PRINCIPAL VULNERABILITY Arable ploughing

Private OWNERSHIP-

Extensive significant problems CONDITION:

i.e. under plough, collapse

Declining

TREND:

CONTACT

Shane Gould 0117 9750726

OFF DORSET



Swash Channel, SITE NAME: Poole Harbour

DESIGNATION: Protected Wreck Site

Extensive significant problems CONDITION:

VULNERABILITY: High

Significant decline TREND

Private OWNERSHIP:


© Dave Parham. PHOTO:

Bournemouth University

Following archaeological assessment in 2004, this wreck is thought to represent the remains of an early C17 armed vessel. Since the site first came to attention it has proven to be unstable and subject to dramatic shifts in exposure levels. In 2006 sediment monitoring stakes were positioned on site. In 2008 these stakes have revealed up to 300mm loss in sediment across the site, resulting in new exposure. This exposure and the rapid degradation of archaeological material has resulted in the site becoming at risk.

Contact: Kate Difford 0117 975 0700

GLOUCESTERSHIRE COTSWOLD



SITE NAME:

Barrington Park, Barrington

DESIGNATION: Listed Building Grade I, CA, RPG II

Poor

occupancy: Part occupied

F (F) PRIORITY:

OWNERSHIP: Private

Country house built circa 1736-38, extended late C19. Major repairs of the fabric, starting with the roof, have commenced.

Contact: Nick Molyneux 0121 625 6857



SITE NAME:

Dovecote, Barrington Park, Barrington

DESIGNATION: Listed Building Grade II*, CA, RPG II

CONDITION: Poor

OCCUPANCY: Not applicable

F (F) PRIORITY

Private OWNERSHIP:

C18 domed dovecote with Ionic portico on east side, located approx 500 metres north west of the house in open parkland. Emergency works to arrest further decay have been undertaken and full repairs will start when the house repairs are further advanced.

Contact: Nick Molyneux 0121 625 6857

PRIORITY (FOR BUILDINGS)

- Immediate risk of further rapid deterioration or loss of fabric; no solution agreed.
- Immediate risk of further rapid deterioration or loss of fabric; solution agreed but not yet implemented.
- C Slow decay; no solution agreed.
- D Slow decay; solution agreed but not yet implemented.
- Under repair or in fair to good repair, but no user identified; or under threat of vacancy with no obvious new user (applicable only to buildings capable of beneficial use).
- Repair scheme in progress Repair scheme in progress and (where applicable) end use or user identified; functionally redundant buildings with new use agreed but not yet implemented.

NOTE:

If the priority category has changed since the 2009 register, the previous category is given in brackets.

ABBREVIATIONS

Conservation Area CA LB/LBs Conservation Area Listed Building/s National Park Registered Park and Garden Scheduled Monument/s Unitary Authority World Heritage Site NIP RPG SM/SMs UA WHS



Gothick Seat (Temple), SITE NAME:

Barrington Park, Barrington

DESIGNATION: Listed Building Grade II*, CA, RPG II

Very bad CONDITION: Not applicable OCCUPANCY:

F (F) PRIORITY Private OWNERSHIP:

Mid C18 garden temple, situated 100 metres to south west of the house in the gardens. Emergency works to arrest further decay have been undertaken and full repairs will start when the house repairs are further advanced.

Contact: Nick Molyneux 0121 625 6857



SITE NAME: Roman Doric Temple, Barrington Park,

Barrington

DESIGNATION: Listed Building Grade II*, CA, RPG II

Poor CONDITION:

occupancy: Not applicable

F (F) PRIORITY: Private OWNERSHIP:

Mid C18 garden temple located in the C18 gardens of Barrington Park. Emergency works to arrest further decay have been undertaken and full repairs will start when the house repairs are further advanced.

Contact: Nick Molyneux 0121 625 6857



Elizabeth Pengree Memorial, SITE NAME:

> The Square, Blockley

DESIGNATION: Listed Building Grade II*, CA

Poor CONDITION:

occupancy: Not applicable

C(C)PRIORITY-

Unknown OWNERSHIP:

Commemorative monument (1770s) decaying on one side and the railings are in poor condition.



SITE NAME: The Old Silk Mill, Chipping Campden

Former silk mill, C18. The mill became the workshops for CR Ashbee and the Guild of Handicrafts - one of the foremost Arts and Crafts workshops of its period.

DESIGNATION: Listed Building Grade II*, CA CONDITION: Poor OCCUPANCY: Occupied C(C)PRIORITY:

Private OWNERSHIP:

Contact: Justin Ayton 0117 975 0687

Folly, begun 1721, designed by Lord Bathurst with

Alexander Pope's advice, completed 1732. Probably the

Wood, with rides radiating from it through the wood.

earliest C18 mock Gothic castle; part former house, part banqueting house and part mock ruin. Located in Oakley

Contact: Justin Ayton 0117 975 0687



SITE NAME:

Alfreds Hall, SITE NAME: Cirencester Park,

Cirencester

DESIGNATION: Listed Building Grade II*, CA

Very bad CONDITION:

occupancy: Not applicable

C (C) PRIORITY-

OWNERSHIP: Private Contact: Business Manager 0117 975 0700



Two bowl barrows 690m and 790m north of The Manor Farm, Avening

DESIGNATION:	Scheduled Monument (No. 32350)	CONDITION:	Extensive significant problems
			i.e. under plough, collapse
PRINCIPAL VULNERABILITY:	Arable ploughing	TREND:	Declining
OWNERSHIP:	Private	CONTACT:	Melanie Barge 0117 9751300

SITE NAME:	Perrott's Brook dykes, Bagendon	

DESIGNATION:	Scheduled Monument (No. GC428)	CONDITION:	Generally unsatisfactory
			with major localised problems
PRINCIPAL VULNERABILITY:	Extensive animal burrowing	TREND:	Declining
OWNERSHIP:	Private	CONTACT:	Melanie Barge 0117 9751300

PRIORITY (FOR BUILDINGS)

- Immediate risk of further rapid deterioration or loss of fabric; no solution agreed.
- Immediate risk of further rapid deterioration or loss of fabric; solution agreed but not yet implemented.
- C Slow decay; no solution agreed.
- D Slow decay; solution agreed but not yet implemented.
- Under repair or in fair to good repair, but no user identified; or under threat of vacancy with no obvious new user (applicable only to buildings capable of beneficial use).
- Repair scheme in progress Repair scheme in progress and (where applicable) end use or user identified; functionally redundant buildings with new use agreed but not yet implemented.

NOTE:

If the priority category has changed since the 2009 register, the previous category is given in brackets.

ABBREVIATIONS

CA LB/LBs Conservation Area Conservation Area Listed Building/s National Park Registered Park and Garden Scheduled Monument/s Unitary Authority World Heritage Site NIP RPG SM/SMs UA WHS

SITE NAME:	Bowl barrow 800m north east of Beverston	Castle Farm, Bev	verstone
DESIGNATION:	Scheduled Monument (No. 22866)	CONDITION:	Extensive significant problems i.e. under plough, collapse
PRINCIPAL VULNERABILITY:	Arable ploughing	TREND:	Declining
OWNERSHIP:	Private	CONTACT:	Melanie Barge 0117 9751300
SITE NAME:	Long barrow 800m north east of Oldwalls F	arm, Bibury	
DESIGNATION:	Scheduled Monument (No. 29786)	CONDITION:	Extensive significant problems i.e. under plough, collapse
PRINCIPAL VULNERABILITY:	Arable ploughing	TREND:	Declining
OWNERSHIP:	Private	CONTACT:	Melanie Barge 0117 9751300
SITE NAME:	Wayside cross socket stone 125m NNW of Kilkenny Cottages, Bibury		es, Bibury
DESIGNATION:	Scheduled Monument (No. 22097)	CONDITION:	Generally unsatisfactory with major localised problems
PRINCIPAL VULNERABILITY:	Deterioration – in need of management	TREND:	Declining
OWNERSHIP:	Local Authority	CONTACT:	Melanie Barge 0117 9751300
SITE NAME:	West Barrow: a long barrow 200m west of l	eighterton Scho	~
DESIGNATION:	Scheduled Monument (No. 22885)	CONDITION:	Generally unsatisfactory
	1 P 1/P 2 1 2 1 1		with major localised problems
PRINCIPAL VULNERABILITY:	Localised/limited animal burrowing Private	TREND:	Declining Melanie Barge 0117 9751300
DWNERSHIP:	Tivate	CONTACT:	Therathe bange 0117 7731300
SITE NAME:	Round barrow north of Chedworth Roman	villa, Chedworth	
designation:	Scheduled Monument (No. GC201)	CONDITION:	Extensive significant problems i.e. under plough, collapse
PRINCIPAL VULNERABILITY:	Digging	TREND:	Declining
OWNERSHIP:	Private	CONTACT:	Melanie Barge 0117 9751300
SITE NAME:	Settlement south east of Chesterton Farm, 0	Cirencester	
DESIGNATION:	Scheduled Monument (No. GC464)	CONDITION:	Extensive significant problems i.e. under plough, collapse
PRINCIPAL VULNERABILITY:	Arable ploughing	TREND:	Declining
OWNERSHIP:	Private	CONTACT:	Melanie Barge 0117 9751300
SITE NAME:	Two bowl barrows, known as Crippet's Wood round barrows, 560m and 590m north east of Dryhill Farm, Coberley		5,
DESIGNATION:	Scheduled Monument (No. 32372)	CONDITION:	Extensive significant problems i.e. under plough, collapse
PRINCIPAL VULNERABILITY:	Arable ploughing	TREND:	Declining
OWNERSHIP:	Private	CONTACT:	Melanie Barge 0117 9751300
	Norbury Camp hillfort, Colesbourne		
SITE NAME:			
SITE NAME: DESIGNATION:	Scheduled Monument (No. 29790)	CONDITION:	Extensive significant problems i.e. under plough, collapse
designation:	· ,	CONDITION: TREND:	Extensive significant problems i.e. under plough, collapse Declining
	Scheduled Monument (No. 29790) Arable ploughing Private		i.e. under plough, collapse

- A Immediate risk of further rapid deterioration or loss of fabric; no solution agreed.

 B Immediate risk of further rapid deterioration or loss of fabric; solution agreed but not yet implemented.
- C Slow decay; no solution agreed.
- D Slow decay; solution agreed but not yet implemented.
- E Under repair or in fair to good repair, but no user identified; or under threat of vacancy with no obvious new user (applicable only to buildings capable of beneficial use).
- F Repair scheme in progress and (where applicable) end use or user identified; functionally redundant buildings with new use agreed but not yet implemented.

SITE NAME:	Round barrow 250yds (230m) north of Co	olnpen Barn, Coln S	St Dennis
DESIGNATION:	Scheduled Monument (No. GC442)	CONDITION:	Extensive significant problems i.e. under plough, collapse
PRINCIPAL VULNERABILITY:	Arable ploughing	TREND:	Declining
DWNERSHIP:	Private	CONTACT:	Melanie Barge 0117 9751300
SITE NAME:	Condicote bowl barrow, Condicote		
DESIGNATION:	Scheduled Monument (No. 28848)	CONDITION:	Extensive significant problems
			i.e. under plough, collapse
PRINCIPAL VULNERABILITY:	Arable ploughing	TREND:	Declining
OWNERSHIP:	Private	CONTACT:	Melanie Barge 0117 9751300
SITE NAME:	Tump Barn bowl barrow, Didmarton		
DESIGNATION:	Scheduled Monument (No. 28844)	CONDITION:	Generally unsatisfactory
			with major localised problems
PRINCIPAL VULNERABILITY:	Extensive animal burrowing	TREND:	Declining
OWNERSHIP:	Private	CONTACT:	Melanie Barge 0117 9751300
	Poul hamour lineaum as Co Davilla Faitel M.	ound Davids"	
SITE NAME:	Bowl barrow known as St Paul's Epistle Mo	ouna, Dowdeswell	
DESIGNATION:	Scheduled Monument (No. 32349)	CONDITION:	Generally satisfactory
			but with significant localised problems
PRINCIPAL VULNERABILITY:	Extensive stock erosion	TREND:	Declining
OWNERSHIP:	Private	CONTACT:	Melanie Barge 0117 9751300
SITE NAME:	Camp at Upper Dowdeswell, Dowdeswell		
DESIGNATION:	Scheduled Monument (No. GC41B)	CONDITION:	Extensive significant problems
			i.e. under plough, collapse
PRINCIPAL VULNERABILITY:	Arable ploughing	TREND:	Declining
OWNERSHIP:	Private	CONTACT:	Melanie Barge 0117 9751300
SITE NAME:	Hillfort 320m north east of Castle Barn Fa	ırm, Dowdeswell	
			E
DESIGNATION:	Scheduled Monument (No. 31183)	CONDITION:	Extensive significant problems
designation:	Scheduled Monument (No. 31183)	CONDITION:	i.e. under plough, collapse
	Scheduled Monument (No. 31183) Arable ploughing	CONDITION: TREND:	i.e. under plough, collapse Declining
PRINCIPAL VULNERABILITY:	,		i.e. under plough, collapse
PRINCIPAL VULNERABILITY: OWNERSHIP:	Arable ploughing	trend: Contact:	i.e. under plough, collapse Declining Melanie Barge 0117 9751300
PRINCIPAL VULNERABILITY: OWNERSHIP: SITE NAME:	Arable ploughing Private Lineover long barrow, 530m south west of	trend: Contact:	i.e. under plough, collapse Declining Melanie Barge 0117 9751300
PRINCIPAL VULNERABILITY: OWNERSHIP: SITE NAME:	Arable ploughing Private	TREND: CONTACT: Castle Barn Farm	i.e. under plough, collapse Declining Melanie Barge 0117 9751300 Dowdeswell
PRINCIPAL VULNERABILITY: OWNERSHIP: SITE NAME: DESIGNATION:	Arable ploughing Private Lineover long barrow, 530m south west of	TREND: CONTACT: Castle Barn Farm	i.e. under plough, collapse Declining Melanie Barge 0117 9751300 Dowdeswell Extensive significant problems
PRINCIPAL VULNERABILITY: OWNERSHIP: SITE NAME: DESIGNATION: PRINCIPAL VULNERABILITY:	Arable ploughing Private Lineover long barrow, 530m south west of Scheduled Monument (No. 29789)	TREND: CONTACT: Castle Barn Farm, CONDITION:	i.e. under plough, collapse Declining Melanie Barge 0117 9751300 Dowdeswell Extensive significant problems i.e. under plough, collapse
DESIGNATION: PRINCIPAL VULNERABILITY: OWNERSHIP: SITE NAME: DESIGNATION: PRINCIPAL VULNERABILITY: OWNERSHIP: SITE NAME:	Arable ploughing Private Lineover long barrow, 530m south west of Scheduled Monument (No. 29789) Arable ploughing	TREND: CONTACT: Castle Barn Farm, CONDITION: TREND: CONTACT:	i.e. under plough, collapse Declining Melanie Barge 0117 9751300 Dowdeswell Extensive significant problems i.e. under plough, collapse Declining Melanie Barge 0117 9751300
PRINCIPAL VULNERABILITY: OWNERSHIP: SITE NAME: DESIGNATION: PRINCIPAL VULNERABILITY: OWNERSHIP: SITE NAME:	Arable ploughing Private Lineover long barrow, 530m south west of Scheduled Monument (No. 29789) Arable ploughing Private Round barrow 750m north east of Eastlead	TREND: CONTACT: Castle Barn Farm, CONDITION: TREND: CONTACT:	i.e. under plough, collapse Declining Melanie Barge 0117 9751300 Dowdeswell Extensive significant problems i.e. under plough, collapse Declining Melanie Barge 0117 9751300 tleach
PRINCIPAL VULNERABILITY: OWNERSHIP: SITE NAME: DESIGNATION: PRINCIPAL VULNERABILITY: OWNERSHIP:	Arable ploughing Private Lineover long barrow, 530m south west of Scheduled Monument (No. 29789) Arable ploughing Private	TREND: CONTACT: Castle Barn Farm, CONDITION: TREND: CONTACT:	i.e. under plough, collapse Declining Melanie Barge 0117 9751300 Dowdeswell Extensive significant problems i.e. under plough, collapse Declining Melanie Barge 0117 9751300 tleach Generally satisfactory
PRINCIPAL VULNERABILITY: OWNERSHIP: SITE NAME: DESIGNATION: PRINCIPAL VULNERABILITY: OWNERSHIP: SITE NAME:	Arable ploughing Private Lineover long barrow, 530m south west of Scheduled Monument (No. 29789) Arable ploughing Private Round barrow 750m north east of Eastlead	TREND: CONTACT: Castle Barn Farm, CONDITION: TREND: CONTACT:	i.e. under plough, collapse Declining Melanie Barge 0117 9751300 Dowdeswell Extensive significant problems i.e. under plough, collapse Declining Melanie Barge 0117 9751300 tleach

- A Immediate risk of further rapid deterioration or loss of fabric; no solution agreed.

 B Immediate risk of further rapid deterioration or loss of fabric; solution agreed but not yet implemented.
- C Slow decay; no solution agreed.
- D Slow decay; solution agreed but not yet implemented.
- E Under repair or in fair to good repair, but no user identified; or under threat of vacancy with no obvious new user (applicable only to buildings capable of beneficial use).
- F Repair scheme in progress and (where applicable) end use or user identified; functionally redundant buildings with new use agreed but not yet implemented.

SITE NAME:	Bowl barrow in Three Ash Belt, 460m north	east of Westwoo	od Farm, Edgeworth
DESIGNATION:	Scheduled Monument (No. 32345)	CONDITION:	Generally unsatisfactory with major localised problems
PRINCIPAL VULNERABILITY:	Arable ploughing	TREND:	Declining
OWNERSHIP:	Private	CONTACT:	Melanie Barge 0117 9751300
SITE NAME:	Settlement site south of Claydon Cottages,	Fairford	
DESIGNATION:	Scheduled Monument (No. GC459)	CONDITION:	Extensive significant problems i.e. under plough, collapse
PRINCIPAL VULNERABILITY:	Mineral extraction / related subsidence	TREND:	Declining
OWNERSHIP:	Private	CONTACT:	Melanie Barge 0117 9751300
TITE NAME:	Settlement site, Great Rissington		
DESIGNATION:	Scheduled Monument (No. GC455)	CONDITION:	Extensive significant problems i.e. under plough, collapse
PRINCIPAL VULNERABILITY:	Arable ploughing	TREND:	Declining
OWNERSHIP:	Private	CONTACT:	Melanie Barge 0117 9751300
SITE NAME:	Round barrow 300m west of Church Farm,	Guiting Power	
DESIGNATION:	Scheduled Monument (No. 32354)	CONDITION:	Extensive significant problems i.e. under plough, collapse
PRINCIPAL VULNERABILITY:	Arable ploughing	TREND:	Declining
OWNERSHIP:	Private	CONTACT:	Melanie Barge 0117 9751300
SITE NAME:	Icomb camp, Icomb		
DESIGNATION:	Scheduled Monument (No. GC181)	CONDITION:	Extensive significant problems i.e. under plough, collapse
PRINCIPAL VULNERABILITY:	Arable ploughing	TREND:	Declining
OWNERSHIP:	Private	CONTACT:	Melanie Barge 0117 9751300
ITE NAME:	Sites near Manor Ham Barn, Kempsford		
DESIGNATION:	Scheduled Monument (No. GC349)	CONDITION:	Extensive significant problems i.e. under plough, collapse
PRINCIPAL VULNERABILITY:	Arable ploughing	TREND:	Declining
OWNERSHIP:	Private	CONTACT:	Melanie Barge 0117 9751300
SITE NAME:	Bowl barrow 450m west of Lasborough, Kir	ogscote	
		-	E
DESIGNATION:	Scheduled Monument (No. 22907)	CONDITION:	Extensive significant problems i.e. under plough, collapse
PRINCIPAL VULNERABILITY:	Arable ploughing	TREND:	Declining OLLZ 0751200
OWNERSHIP:	Private	CONTACT:	Melanie Barge 0117 9751300
SITE NAME:	The Chessalls Roman town, Kingscote		
DESIGNATION:	Scheduled Monument (No. 31929)	CONDITION:	Extensive significant problems i.e. under plough, collapse
PRINCIPAL VULNERABILITY:	Metal detecting	TREND:	Declining
OWNERSHIP:	Private	CONTACT:	Melanie Barge 0117 9751300
			0

- A Immediate risk of further rapid deterioration or loss of fabric; no solution agreed.

 B Immediate risk of further rapid deterioration or loss of fabric; solution agreed but not yet implemented.
- C Slow decay; no solution agreed.
- D Slow decay; solution agreed but not yet implemented.
- F Repair scheme in progress and (where applicable) end use or user identified; functionally redundant buildings with new use agreed but not yet implemented. E Under repair or in fair to good repair, but no user identified; or under threat of vacancy with no obvious new user (applicable only to buildings capable of beneficial use).

CA LB/LBs NP RPG SM/SMs UA WHS

SITE NAME:	Roman villa 600yds (550m) north east of 0	Great Lemhill Farm	n, Lechlade
DESIGNATION:	Scheduled Monument (No. GC271)	CONDITION:	Extensive significant problems i.e. under plough, collapse
PRINCIPAL VULNERABILITY:	Extensive animal burrowing	TREND:	Declining
OWNERSHIP:	Private	CONTACT:	Melanie Barge 0117 9751300
ITE NAME:	New Court Ground Roman villa (south of	new buildings), Na	aunton
DESIGNATION:	Scheduled Monument (No. GC176)	CONDITION:	Extensive significant problems i.e. under plough, collapse
PRINCIPAL VULNERABILITY:	Arable ploughing	TREND:	Declining
OWNERSHIP:	Private	CONTACT:	Melanie Barge 0117 9751300
SITE NAME:	Summerhill prehistoric site, Naunton		
DESIGNATION:	Scheduled Monument (No. GC174)	CONDITION:	Extensive significant problems i.e. under plough, collapse
PRINCIPAL VULNERABILITY:	Arable ploughing	TREND:	Declining Declining
OWNERSHIP:	Private	CONTACT:	Melanie Barge 0117 9751300
ITE NAME:	Bowl barrow in Inlands Plantation, 650m so	outh of Hazleton N	Manor Farm, Rodmarton
DESIGNATION:	Scheduled Monument (No. 22890)	CONDITION:	Extensive significant problems i.e. under plough, collapse
PRINCIPAL VULNERABILITY:	Extensive animal burrowing	TREND:	Declining
OWNERSHIP:	Private	CONTACT:	Melanie Barge 0117 9751300
ITE NAME:	Two bowl barrows 180m south east of Ha	resdown Barn, Roo	dmarton
DESIGNATION:	Scheduled Monument (No. 22897)	CONDITION:	Extensive significant problems
			i.e. under plough, collapse
PRINCIPAL VULNERABILITY:	Arable ploughing Private	TREND:	Declining Melanie Barge 0117 9751300
WNERSHIP:	rrivate	CONTACT:	Theianie barge 0117 9731300
SITE NAME:	Bowl barrow 120m north of Home Farm,	Sherborne	
DESIGNATION:	Scheduled Monument (No. 32386)	CONDITION:	Extensive significant problems i.e. under plough, collapse
PRINCIPAL VULNERABILITY:	Arable ploughing	TREND:	Declining
DWNERSHIP:	Private	CONTACT:	Melanie Barge 0117 9751300
ITE NAME:	Bowl barrow 250m west of Woeful Lake Farm, Sherborne		
DESIGNATION:	Scheduled Monument (No. 31933)	CONDITION:	Extensive significant problems i.e. under plough, collapse
	Arable ploughing	TREND:	
RINCIPAL VULNERABILITY:	Arable ploughing Private	TREND: CONTACT:	Declining
PRINCIPAL VULNERABILITY:	·		
PRINCIPAL VULNERABILITY: OWNERSHIP: SITE NAME:	·	CONTACT:	Declining
PRINCIPAL VULNERABILITY: OWNERSHIP:	Private Two bowl barrows 260m north of Chalk F	CONTACT:	Declining Melanie Barge 0117 9751300 Extensive significant problems
PRINCIPAL VULNERABILITY: OWNERSHIP: SITE NAME:	Two bowl barrows 260m north of Chalk H part of the Cow Common round barrow	CONTACT: Hill Cottage; cemetery, Swell	Declining Melanie Barge 0117 9751300
PRINCIPAL VULNERABILITY: OWNERSHIP: SITE NAME: DESIGNATION:	Two bowl barrows 260m north of Chalk F part of the Cow Common round barrow (Scheduled Monument (No. 22879)	CONTACT: Hill Cottage; cemetery, Swell CONDITION:	Declining Melanie Barge 0117 9751300 Extensive significant problems i.e. under plough, collapse

- A Immediate risk of further rapid deterioration or loss of fabric; no solution agreed.

 Immediate risk of further rapid deterioration or loss of fabric; solution agreed but not yet implemented.
- C Slow decay; no solution agreed.
- D Slow decay; solution agreed but not yet implemented.
- E Under repair or in fair to good repair, but no user identified; or under threat of vacancy with no obvious new user (applicable only to buildings capable of beneficial use).

SITE NAME:	Bowl barrow 990m south east of Bembord part of the Bemborough Farm round barro	•	le Guiting
DESIGNATION:	Scheduled Monument (No. 22905)	CONDITION:	Extensive significant problems
			i.e. under plough, collapse
PRINCIPAL VULNERABILITY:	Arable ploughing	TREND:	Declining
OWNERSHIP:	Private	CONTACT:	Melanie Barge 0117 9751300
SITE NAME:	Earthwork north of Lyne's Barn, Temple G	uiting	
DESIGNATION:	Scheduled Monument (No. GC129)	CONDITION:	Generally unsatisfactory
	,		with major localised problems
PRINCIPAL VULNERABILITY:	No known threat	TREND:	Declining
OWNERSHIP:	Private	CONTACT:	Melanie Barge 0117 9751300
SITE NAME:	Bowl barrow 335m south east of Broadfie	ld Farm,Tetbury U	pton
DESIGNATION:	Scheduled Monument (No. 32343)	CONDITION:	Generally unsatisfactory
	,		with major localised problems
PRINCIPAL VULNERABILITY:	Extensive animal burrowing	TREND:	Declining
OWNERSHIP:	Other	CONTACT:	Melanie Barge 0117 9751300
SITE NAME:	Four bowl barrows forming part of a roun and a long barrow 550m NNE of Eyford H		
DESIGNATION:	Scheduled Monument (No. 22900)	CONDITION:	Extensive significant problems
	,		i.e. under plough, collapse
PRINCIPAL VULNERABILITY:	Arable ploughing	TREND:	Declining
OWNERSHIP:	Private	CONTACT:	Melanie Barge 0117 9751300
SITE NAME:	Syreford Farm bowl barrow, 450m south v	west of Oxpens, W	hittington
	Scheduled Monument (No. 28860)	CONDITION:	Generally unsatisfactory
DESIGNATION:	Scheduled Fiorial Territ (140: 20000)		, ,
DESIGNATION:	Scheduled Fiorial Tent (140. 2000)		with major localised problems
DESIGNATION: PRINCIPAL VULNERABILITY:	Arable clipping	TREND:	with major localised problem Declining



SITE NAME:	Hatherop Castle, Hatherop
DESIGNATION:	Registered Park and Garden Grade II,
	also part in CA, 2 LBs , 1 SM
CONDITION:	Generally unsatisfactory
	with major localised problems
VULNERABILITY	Medium
TREND:	Stable
OVA/NIEDCI IID.	Mixed multiple owners

Hatherop, possibly landscaped by 'Capability' Brown's contemporary Richard Woods, and reworked extensively in the C19. The main house is occupied by a school with an adjacent area of new build. The wider parkland, in separate ownership, is neglected: many parkland trees have gone, clumps and ornamental woodland are over-mature and decaying, and sections of park wall and estate railings are in very poor condition.

Contact: Kim Auston 0117 975 0696

FOREST OF DEAN



Blakeney United Reformed Church, SITE NAME: Cinderford Road, Blakeney, Awre

DESIGNATION: Listed Building Grade II*, CA CONDITION: Fair

occupancy: Not applicable F (F) PRIORITY:

OWNERSHIP: Private

Non-conformist chapel, dated 1849. Remarkably complete and architecturally distinctive example of its type. Stonework repairs required. Owner has undertaken repairs and continues to do so in consultation with the Local Planning Authority, which has offered grant aid towards new windows and roof covering.

Contact: Justin Ayton 0117 975 0687

PRIORITY (FOR BUILDINGS)

- A Immediate risk of further rapid deterioration or loss of fabric; no solution agreed.
- Immediate risk of further rapid deterioration or loss of fabric; solution agreed but not yet implemented.
- C Slow decay; no solution agreed.
- D Slow decay; solution agreed but not yet implemented.
- Under repair or in fair to good repair, but no user identified; or under threat of vacancy with no obvious new user (applicable only to buildings capable of beneficial use).
- Repair scheme in progress Repair scheme in progress and (where applicable) end use or user identified; functionally redundant buildings with new use agreed but not yet implemented.

NOTE:

If the priority category has changed since the 2009 register, the previous category is given in brackets.

ABBREVIATIONS

CA LB/LBs NP Conservation Area Conservation Area Listed Building/s National Park Registered Park and Garden Scheduled Monument/s Unitary Authority World Heritage Site RPG SM/SMs UA WHS



Guns Mill Barn, SITE NAME: Littledean

DESIGNATION: Listed Building Grade II*, SM

CONDITION: Very bad Vacant OCCUPANCY: PRIORITY: A(A)

OWNERSHIP:

Formerly a blast furnace and later a paper mill, built 1682. Now unused and in perilous condition, despite some emergency holding repairs. There have been discussions about the site's future ownership and a comprehensive repair scheme.

Contact: Mel Barge 0117 975 1300



Lydney Docks and Harbour, SITE NAME: Naas Lane.

Lydney

Private

DESIGNATION: Scheduled Monument

Poor CONDITION:

occupancy: Not applicable

F (F) PRIORITY:

Government OWNERSHIP:

The docks and harbour date from about 1810 to 1821 and were once the main commercial port serving industry in the district. Outer basin now repaired with surrounding area used for recreation, however the Inner Basin is still in poor condition.

Contact: Mel Barge 0117 975 1300



Tithe Barn, SITE NAME: Highleadon Court, Rudford and Highleadon

DESIGNATION: Listed Building Grade II*

CONDITION: Poor

occupancy: Not applicable

Trust

OWNERSHIP:

C(C)PRIORITY: Private OWNERSHIP:

C15 or early C16 Tithe barn built for the Abbey of St Peter, Gloucester. The roof is sound, but the framing and infill panels are deteriorating. Used for agricultural storage. Some maintenance undertaken. The Local Authority is in discussion with the owner.

Contact: Justin Ayton 0117 975 0687



St James Church, Lancaut. **Tidenham** DESIGNATION: Listed Building Grade II, SM condition: Fair occupancy: Vacant F (F) PRIORITY-

Small C12 chapel with later medieval extension to west. Unroofed rubble-built structure with slow deterioration of stonework and internal plasterwork. A condition survey funded by English Heritage highlighted the works needed to halt further deterioration and with a recommendation for the wall heads to be soft-capped. Repairs to the wall are due to be completed by end of 2010.

Contact: Mel Barge 0117 975 1300

SITE NAME:	Symonds Yat promontory fort, English Bick	knor	
DESIGNATION:	Scheduled Monument (No. 28861)	CONDITION:	Generally satisfactory
			but with significant localised problems
PRINCIPAL VULNERABILITY:	Extensive visitor erosion	TREND:	Declining
OWNERSHIP:	Other	CONTACT:	Melanie Barge 0117 9751300
SITE NAME:	Soudley camp, Lower Soudley, Ruspidge an	nd Soudley	
	Soudley camp, Lower Soudley, Ruspidge an Scheduled Monument (No. GC59)	nd Soudley	Generally satisfactory
SITE NAME: DESIGNATION:	, , , , , , , , , , , , , , , , , , , ,	,	Generally satisfactory but with significant localised problems
	, , , , , , , , , , , , , , , , , , , ,	,	<i>'</i>

SITE NAME:	Offa's Dyke: section 240m north east of Buttington Farm, Tidenham		
DESIGNATION:	Scheduled Monument (No. 34859)	CONDITION:	Generally unsatisfactory
			with major localised problems
PRINCIPAL VULNERABILITY:	Extensive visitor erosion	TREND:	Declining
OWNERSHIP:	Private	CONTACT:	Melanie Barge 0117 9751300

PRIORITY (FOR BUILDINGS)

- A Immediate risk of further rapid deterioration or loss of fabric; no solution agreed.
- Immediate risk of further rapid deterioration or loss of fabric; solution agreed but not yet implemented.
- C Slow decay; no solution agreed.
- D Slow decay; solution agreed but not yet implemented.
- Under repair or in fair to good repair, but no user identified; or under threat of vacancy with no obvious new user (applicable only to buildings capable of beneficial use).
- Repair scheme in progress Repair scheme in progress and (where applicable) end use or user identified; functionally redundant buildings with new use agreed but not yet implemented.

NOTE:

If the priority category has changed since the 2009 register, the previous category is given in brackets.

ABBREVIATIONS


CA LB/LBs Conservation Area Conservation Area Listed Building/s National Park Registered Park and Garden Scheduled Monument/s Unitary Authority World Heritage Site NIP RPG SM/SMs UA WHS

SITE NAME:	Offa's Dyke: section in Boatwood Plantation,	320m south wes	st of Chase Farm,Tidenham
DESIGNATION:	Scheduled Monument (No. 34852)	CONDITION:	Generally unsatisfactory with major localised problems
PRINCIPAL VULNERABILITY:	Extensive visitor erosion	TREND:	Declining
DWNERSHIP:	Government or Agency	CONTACT:	Melanie Barge 0117 9751300
	20.0		
TITE NAME:	Offa's Dyke: section in Caswell Wood, 280m	west of Beeches	Farm, Tidenham
DESIGNATION:	Scheduled Monument (No. 33477)	CONDITION:	Generally satisfactory but with significant localised problems
PRINCIPAL VULNERABILITY:	Extensive visitor erosion	TREND:	Declining
OWNERSHIP:	Government or Agency	CONTACT:	Melanie Barge 0117 9751300
ITE NAME:	Offa's Dyke: section in Chapelhouse Wood, 240m west of the Recreation Ground, Tidenham		e Recreation Ground, Tidenham
DESIGNATION:	Scheduled Monument (No. 34854)	CONDITION:	Generally unsatisfactory with major localised problems
PRINCIPAL VULNERABILITY:	Scrub / tree growth	TREND:	Declining
DWNERSHIP:	Private	CONTACT:	Melanie Barge 0117 9751300
			-
SITE NAME:	Offa's Dyke: section in Passage Grove, 660m	west of Sheepco	ot, Tidenham
DESIGNATION:	Scheduled Monument (No. 33479)	CONDITION:	Generally satisfactory but with significant localised problems
PRINCIPAL VULNERABILITY:	Extensive animal burrowing	TREND:	Declining
DWNERSHIP:	Government or Agency	CONTACT:	Melanie Barge 0117 9751300
DWNERSHIP: SITE NAME:	Government or Agency Offa's Dyke: section in Shorncliff Wood inclu		<u> </u>
	<u> </u>		Pulpit, 790m south west of Sheepcot, Tid
SITE NAME:	Offa's Dyke: section in Shorncliff Wood inclu	ding the Devil's I	Pulpit, 790m south west of Sheepcot, Tid
SITE NAME: DESIGNATION:	Offa's Dyke: section in Shorncliff Wood inclu Scheduled Monument (No. 33480)	ding the Devil's I	Pulpit, 790m south west of Sheepcot, Tid Generally unsatisfactory with major localised problems
DESIGNATION: PRINCIPAL VULNERABILITY:	Offa's Dyke: section in Shorncliff Wood inclu Scheduled Monument (No. 33480) Extensive visitor erosion	ding the Devil's I CONDITION: TREND: CONTACT:	Pulpit, 790m south west of Sheepcot, Tide Generally unsatisfactory with major localised problems Declining Melanie Barge 0117 9751300
DESIGNATION: PRINCIPAL VULNERABILITY: DWNERSHIP:	Offa's Dyke: section in Shorncliff Wood inclu Scheduled Monument (No. 33480) Extensive visitor erosion Government or Agency	ding the Devil's I CONDITION: TREND: CONTACT:	Pulpit, 790m south west of Sheepcot, Tide Generally unsatisfactory with major localised problems Declining Melanie Barge 0117 9751300
DESIGNATION: PRINCIPAL VULNERABILITY: DWNERSHIP: SITE NAME:	Offa's Dyke: section in Shorncliff Wood inclu Scheduled Monument (No. 33480) Extensive visitor erosion Government or Agency Offa's Dyke: section in Worgan's Wood, 800n Scheduled Monument (No. 34851)	ding the Devil's I CONDITION: TREND: CONTACT: n west of Chase	Pulpit, 790m south west of Sheepcot, Tid Generally unsatisfactory with major localised problems Declining Melanie Barge 0117 9751300
DESIGNATION: PRINCIPAL VULNERABILITY: DWNERSHIP: SITE NAME:	Offa's Dyke: section in Shorncliff Wood inclu Scheduled Monument (No. 33480) Extensive visitor erosion Government or Agency Offa's Dyke: section in Worgan's Wood, 800n	ding the Devil's I CONDITION: TREND: CONTACT: n west of Chase	Pulpit, 790m south west of Sheepcot, Tide Generally unsatisfactory with major localised problems Declining Melanie Barge 0117 9751300 Farm, Tidenham Generally satisfactory but with significant localised problems Declining
DESIGNATION: PRINCIPAL VULNERABILITY: DWNIERSHIP: SITE NAME: DESIGNATION:	Offa's Dyke: section in Shorncliff Wood inclu Scheduled Monument (No. 33480) Extensive visitor erosion Government or Agency Offa's Dyke: section in Worgan's Wood, 800n Scheduled Monument (No. 34851)	ding the Devil's f CONDITION: TREND: CONTACT: n west of Chase CONDITION:	Pulpit, 790m south west of Sheepcot, Tide Generally unsatisfactory with major localised problems Declining Melanie Barge 0117 9751300 Farm, Tidenham Generally satisfactory but with significant localised problems
DESIGNATION: PRINCIPAL VULNERABILITY: DWNERSHIP: DESIGNATION: PRINCIPAL VULNERABILITY:	Offa's Dyke: section in Shorncliff Wood inclu Scheduled Monument (No. 33480) Extensive visitor erosion Government or Agency Offa's Dyke: section in Worgan's Wood, 800n Scheduled Monument (No. 34851) Moderate animal burrowing	ding the Devil's f CONDITION: TREND: CONTACT: n west of Chase CONDITION: TREND: CONTACT:	Pulpit, 790m south west of Sheepcot, Tide Generally unsatisfactory with major localised problems Declining Melanie Barge 0117 9751300 Farm, Tidenham Generally satisfactory but with significant localised problems Declining Melanie Barge 0117 9751300
DESIGNATION: PRINCIPAL VULNERABILITY: DWNERSHIP: DESIGNATION: PRINCIPAL VULNERABILITY: DWNERSHIP:	Offa's Dyke: section in Shorncliff Wood inclu Scheduled Monument (No. 33480) Extensive visitor erosion Government or Agency Offa's Dyke: section in Worgan's Wood, 800n Scheduled Monument (No. 34851) Moderate animal burrowing Government or Agency	ding the Devil's f CONDITION: TREND: CONTACT: n west of Chase CONDITION: TREND: CONTACT:	Pulpit, 790m south west of Sheepcot, Tide Generally unsatisfactory with major localised problems Declining Melanie Barge 0117 9751300 Farm, Tidenham Generally satisfactory but with significant localised problems Declining Melanie Barge 0117 9751300
DESIGNATION: PRINCIPAL VULNERABILITY: DWNERSHIP: DESIGNATION: PRINCIPAL VULNERABILITY: DWNERSHIP: DWNERSHIP:	Offa's Dyke: section in Shorncliff Wood inclu Scheduled Monument (No. 33480) Extensive visitor erosion Government or Agency Offa's Dyke: section in Worgan's Wood, 800n Scheduled Monument (No. 34851) Moderate animal burrowing Government or Agency Roman site 150yds (140m) east of Palace Co	ding the Devil's f CONDITION: TREND: CONTACT: n west of Chase CONDITION: TREND: CONTACT:	Pulpit, 790m south west of Sheepcot, Tide Generally unsatisfactory with major localised problems Declining Melanie Barge 0117 9751300 Farm, Tidenham Generally satisfactory but with significant localised problems Declining Melanie Barge 0117 9751300 Ing, Tidenham Generally unsatisfactory
DESIGNATION: PRINCIPAL VULNERABILITY: DWNERSHIP: DESIGNATION: PRINCIPAL VULNERABILITY: DWNERSHIP: DWNERSHIP: DESIGNATION: DESIGNATION:	Offa's Dyke: section in Shorncliff Wood inclu Scheduled Monument (No. 33480) Extensive visitor erosion Government or Agency Offa's Dyke: section in Worgan's Wood, 800n Scheduled Monument (No. 34851) Moderate animal burrowing Government or Agency Roman site 150yds (140m) east of Palace Co	ding the Devil's for Condition: TREND: CONTACT: n west of Chase CONDITION: TREND: CONTACT:	Pulpit, 790m south west of Sheepcot, Tide Generally unsatisfactory with major localised problems Declining Melanie Barge 0117 9751300 Farm, Tidenham Generally satisfactory but with significant localised problems Declining Melanie Barge 0117 9751300 ing, Tidenham Generally unsatisfactory with major localised problems
DESIGNATION: PRINCIPAL VULNERABILITY: DESIGNATION: PRINCIPAL VULNERABILITY: DESIGNATION: DESIGNATION: DESIGNATION: DESIGNATION:	Offa's Dyke: section in Shorncliff Wood inclu Scheduled Monument (No. 33480) Extensive visitor erosion Government or Agency Offa's Dyke: section in Worgan's Wood, 800n Scheduled Monument (No. 34851) Moderate animal burrowing Government or Agency Roman site 150yds (140m) east of Palace Co Scheduled Monument (No. GC437) Deterioration – in need of management	ding the Devil's for Condition: TREND: CONTACT: n west of Chase CONDITION: TREND: CONTACT: Ottage, Boughspri CONDITION: TREND: CONTACT:	Pulpit, 790m south west of Sheepcot, Tide Generally unsatisfactory with major localised problems Declining Melanie Barge 0117 9751300 Farm, Tidenham Generally satisfactory but with significant localised problems Declining Melanie Barge 0117 9751300 ing, Tidenham Generally unsatisfactory with major localised problems Declining Melanie Barge 0117 9751300
DESIGNATION: PRINCIPAL VULNERABILITY: DESIGNATION: PRINCIPAL VULNERABILITY: DESIGNATION: DESIGNATION:	Offa's Dyke: section in Shorncliff Wood inclu Scheduled Monument (No. 33480) Extensive visitor erosion Government or Agency Offa's Dyke: section in Worgan's Wood, 800n Scheduled Monument (No. 34851) Moderate animal burrowing Government or Agency Roman site I50yds (I40m) east of Palace Co Scheduled Monument (No. GC437) Deterioration — in need of management Private	ding the Devil's for Condition: TREND: CONTACT: n west of Chase CONDITION: TREND: CONTACT: Ottage, Boughspri CONDITION: TREND: CONTACT:	Pulpit, 790m south west of Sheepcot, Tide Generally unsatisfactory with major localised problems Declining Melanie Barge 0117 9751300 Farm, Tidenham Generally satisfactory but with significant localised problems Declining Melanie Barge 0117 9751300 Ing, Tidenham Generally unsatisfactory with major localised problems Declining Melanie Barge 0117 9751300 Woolaston Extensive significant problems
DESIGNATION: PRINCIPAL VULNERABILITY: DWNERSHIP: DESIGNATION: PRINCIPAL VULNERABILITY: DWNERSHIP: DESIGNATION: PRINCIPAL VULNERABILITY: DWNERSHIP: DESIGNATION: PRINCIPAL VULNERABILITY: DWNERSHIP: DWNERSHIP:	Offa's Dyke: section in Shorncliff Wood inclu Scheduled Monument (No. 33480) Extensive visitor erosion Government or Agency Offa's Dyke: section in Worgan's Wood, 800n Scheduled Monument (No. 34851) Moderate animal burrowing Government or Agency Roman site 150yds (140m) east of Palace Co Scheduled Monument (No. GC437) Deterioration – in need of management Private Roman villa 600yds (550m) south west of W	ding the Devil's for Condition: TREND: CONTACT: n west of Chase CONDITION: TREND: CONTACT: Ottage, Boughspri CONDITION: TREND: CONTACT:	Pulpit, 790m south west of Sheepcot, Tide Generally unsatisfactory with major localised problems Declining Melanie Barge 0117 9751300 Farm, Tidenham Generally satisfactory but with significant localised problems Declining Melanie Barge 0117 9751300 ing, Tidenham Generally unsatisfactory with major localised problems Declining Melanie Barge 0117 9751300 Melanie Barge 0117 9751300

- A Immediate risk of further rapid deterioration or loss of fabric; no solution agreed.

 B Immediate risk of further rapid deterioration or loss of fabric; solution agreed but not yet implemented.
- C Slow decay; no solution agreed.
- D Slow decay; solution agreed but not yet implemented.
- E Under repair or in fair to good repair, but no user identified; or under threat of vacancy with no obvious new user (applicable only to buildings capable of beneficial use).
- F Repair scheme in progress and (where applicable) end use or user identified; functionally redundant buildings with new use agreed but not yet implemented.

GLOUCESTER



SITE NAME: Tanner's Hall, north of city centre,

Gouda Way, Gloucester

DESIGNATION: Scheduled Monument

Very bad CONDITION: Not applicable OCCUPANCY:

A(A)PRIORITY Private OWNERSHIP-

This is a rare survival of a CI3 merchant's house, later converted to a tannery and Tanner's Hall. Surrounding buildings have been removed for the inner relief road. English Heritage has commissioned a feasibility study which is now complete. The owner has plans for the site which are under discussion.

Contact: Mel Barge 0117 975 1300



Llanthony Priory, SITE NAME:

> range between Outer and Inner Courts, Llanthony Road, Gloucester

DESIGNATION: Listed Building Grade I, SM

CONDITION: Very bad Vacant OCCUPANCY: B (B) PRIORITY:

Trust OWNERSHIP:

Remains of the range between the Outer and Inner Courts of the Augustinian Priory of Llanthony Secunda. Late C14 and early C16. Vacant buildings subject to vandalism. Timber frame decaying; brick and stonework eroded. The Llanthony Priory Trust is looking to raise funds and investigate suitable future uses for the site.

Contact: Justin Ayton 0117 975 0687



SITE NAME: Llanthony Priory,

remains of outer gatehouse, Llanthony Road, Gloucester

DESIGNATION: Listed Building Grade I, SM

CONDITION: Poor

occupancy: Not applicable

PRIORITY C (New) Trust OWNERSHIP:

front wall survives to full height. The Llanthony Priory Trust is looking to raise funds and investigate suitable future uses for the site.

Remains of the outer Gatehouse of the former Augustinian Priory of Llanthony Secunda. Only southern part of the

Contact: Justin Ayton 0117 975 0687



SITE NAME:

Llanthony Priory, remains of precinct wall north of Inner Gatehouse, Llanthony Road, Gloucester

DESIGNATION: Listed Building Grade I, SM

CONDITION:

occupancy: Not applicable

C (New) PRIORITY-

OWNERSHIP: Trust Stone and brick wall on the west and north sides of the Outer Court of the former Augustinian Priory Built in the C15, it was rebuilt or extended in the C17 and C18. The Llanthony Priory Trust is looking to raise funds and investigate suitable future uses for the site.

Contact: Justin Ayton 0117 975 0687



SITE NAME:

Llanthony Priory, remains of precinct wall south of Outer Gatehouse, Llanthony Road, Gloucester

DESIGNATION: Listed Building Grade I, SM

Very bad CONDITION:

OCCUPANCY: Not applicable

C (New)

OWNERSHIP: Trust Early C16 brick wall. Badly eroded especially at low level. Two brick piers constructed 1995 to support wall to provide support in event that condition of wall deteriorates, but these have now rotated away from back of wall. The Llanthony Priory Trust is looking to raise funds and investigate suitable future uses for

Contact: Justin Ayton 0117 975 0687



SITE NAME:

Llanthony Priory, remains of range on south side of Inner Court, Llanthony Road, Gloucester

DESIGNATION: Listed Building Grade I, SM

CONDITION: Very bad

occupancy: Not applicable

PRIORITY: B (B)

OWNERSHIP: Trust

Remains of the range on the south side of the Inner Court of the Augustinian Priory of Llanthony Secunda. Early C16. Subject to vandalism. The Llanthony Priory Trust is looking to raise funds and investigate suitable future uses for the site.

Contact: Justin Ayton 0117 975 0687

PRIORITY (FOR BUILDINGS)

- Immediate risk of further rapid deterioration or loss of fabric; no solution agreed.
- Immediate risk of further rapid deterioration or loss of fabric; solution agreed but not yet implemented.
- C Slow decay; no solution agreed.
- D Slow decay; solution agreed but not yet implemented.
- Under repair or in fair to good repair, but no user identified; or under threat of vacancy with no obvious new user (applicable only to buildings capable of beneficial use).
- Repair scheme in progress Repair scheme in progress and (where applicable) end use or user identified; functionally redundant buildings with new use agreed but not yet implemented.

NOTE:

If the priority category has changed since the 2009 register, the previous category is given in brackets.

ABBREVIATIONS

Conservation Area CA LB/LBs NIP RPG SM/SMs UA WHS

Conservation Area Listed Building/s National Park Registered Park and Garden Scheduled Monument/s Unitary Authority World Heritage Site



The Fleece Hotel, SITE NAME: 19 Westgate Street,

Gloucester

CONDITION: Poor OCCUPANCY: Vacant C (New) PRIORITY: ownership: Quango

C15 timber-framed range most recently occupied as the Fleece Hotel. The building has been vacant for sometime. It is in poor repair, with some internal decay.

Contact: Justin Ayton 0117 975 0687


Southgate Street SITE NAME

Conservation Area DESIGNATION: CONDITION: Very bad

Expected to deteriorate VUI NERABILITY TREND:

Charlotte Lewis (LA) 01452 396855 CONTACT:

STROUD



St Marys House, SITE NAME: London Road,

Chalford

DESIGNATION: Listed Building Grade II*, CA

Poor CONDITION:

Part occupied OCCUPANCY:

A(A)PRIORITY: Private OWNERSHIP

Former mill owner's house and weavers' cottages, late C16 and late C17. Roof in exceptionally poor condition and is covered with tarpaulin.

Contact: Justin Ayton 0117 975 0687



Main building at Stanley Mills, SITE NAME:

Ryeford, Kings Stanley

DESIGNATION: Listed Building Grade I, CA

Fair CONDITION:

occupancy: Part occupied

PRIORITY: E (E) ownership: Company Woollen mill, 1813. Ancillary building (grade II) is in poor condition and part occupied. Roof repaired with English Heritage grant. The owners are in discussion with English Heritage about the future of the entire complex.

Contact: Business Manager 0117 975 0700

Former Saxon and medieval chapel within core of

survey, funded by English Heritage, will inform an

application for repair under the farms Higher Level Stewardship scheme with Natural England.

former priory of St Leonard. Later converted to agricultural

use including dovecotes and forge. Threshing floor in situ.

Currently used for vehicle/equipment storage. Condition



Former Saxon church SITE NAME: to west of Priory House, Leonard Stanley

DESIGNATION: Listed Building Grade II*, SM, CA

CONDITION: Poor

Part occupied OCCUPANCY:

C(C)PRIORITY: Private OWNERSHIP:

Contact: Mel Barge 0117 975 1300



The Red House, SITE NAME:

Painswick Rococo Garden, **Painswick**

DESIGNATION: Listed Building Grade II*, RPG II

CONDITION: Poor occupancy: Vacant

F (B) OWNERSHIP: Trust

PRIORITY:

A mid C18 garden pavilion within Painswick Rococo Garden. The principle elevation is in elaborate gothic style. The main room has a flat vaulted ceiling which is in poor condition. Repairs with English Heritage grant aid are underway and are due to be completed end 2010.

Contact: Business Manager 0117 975 0700



Brownshill Court, SITE NAME:

Wick Street, **Painswick**

DESIGNATION: Listed Building Grade II*

Very bad CONDITION: OCCUPANCY: Vacant PRIORITY: C(C)OWNERSHIP: Private

Early to mid C18 country house converted into flats, which are now vacant. The house has been the subject of a closing order and parts are now in a dangerous condition. Negotiations are in progress.

Contact: Justin Ayton 0117 975 0687

PRIORITY (FOR BUILDINGS)

- Immediate risk of further rapid deterioration or loss of fabric; no solution agreed.
- Immediate risk of further rapid deterioration or loss of fabric; solution agreed but not yet implemented.
- C Slow decay; no solution agreed.
- D Slow decay; solution agreed but not yet implemented.
- Under repair or in fair to good repair, but no user identified; or under threat of vacancy with no obvious new user (applicable only to buildings capable of beneficial use).
- Repair scheme in progress Repair scheme in progress and (where applicable) end use or user identified; functionally redundant buildings with new use agreed but not yet implemented.

NOTE:

If the priority category has changed since the 2009 register, the previous category is given in brackets.

ABBREVIATIONS

CA LB/LBs Conservation Area NIP RPG SM/SMs UA WHS

Conservation Area Listed Building/s National Park Registered Park and Garden Scheduled Monument/s Unitary Authority World Heritage Site



Railway Goods Shed, SITE NAME:

Station Road, Stroud

DESIGNATION: Listed Building Grade II*, CA

CONDITION: Good OCCUPANCY: Vacant F (F) PRIORITY:

OWNERSHIP: Former utility

Railway goods shed built 1845. Shell repaired by local preservation trust with English Heritage grant aid and leased to Stroud Building Preservation Trust. Listed building consent and planning permission have been given and further discussions are ongoing

Contact: Justin Ayton 0117 975 0687

SITE NAME:	Two bowl barrows, known as Climperwell	round barrows, 31	0m south west of Climperwell Farm, Cran
DESIGNATION:	Scheduled Monument (No. 32376)	CONDITION:	Extensive significant problems
			i.e. under plough, collapse
PRINCIPAL VULNERABILITY:	Arable ploughing	TREND:	Declining
OWNERSHIP:	Private	CONTACT:	Melanie Barge 0117 9751300
SITE NAME:	The Mount moated site, Haresfield		
DESIGNATION:	Scheduled Monument (No. 32365)	CONDITION:	Generally satisfactory but with significant localised problems
PRINCIPAL VULNERABILITY:	Extensive animal burrowing	TREND:	Declining
OWNERSHIP:	Private	CONTACT:	Melanie Barge 0117 9751300
SITE NAME:	Tresham Farbarrow round barrows, Hilles	ley and Tresham	
DESIGNATION:	Scheduled Monument (No. GC295)	CONDITION:	Extensive significant problems i.e. under plough, collapse
PRINCIPAL VULNERABILITY:	Arable ploughing	TREND:	Declining
OWNERSHIP:	Private	CONTACT:	Melanie Barge 0117 9751300
SITE NAME:	Bowl barrow 450m south east of Upper H	lyde Farm, Minchin	hampton
DESIGNATION:	Scheduled Monument (No. 22888)	CONDITION:	Extensive significant problems i.e. under plough, collapse
PRINCIPAL VULNERABILITY:	Arable ploughing	TREND:	Declining
OWNERSHIP:	Other	CONTACT:	Melanie Barge 0117 9751300
SITE NAME:	Gatcombe long barrow, 400m east of Gate	combe Farm, Minch	ninhampton
DESIGNATION:	Scheduled Monument (No. 22884)	CONDITION:	Generally unsatisfactory with major localised problems
PRINCIPAL VULNERABILITY:	Extensive animal burrowing	TREND:	Declining
OWNERSHIP:	Other	CONTACT:	Melanie Barge 0117 9751300
SITE NAME:	Painswick Roman villa (west of High Fold)	, Painswick	
DESIGNATION:	Scheduled Monument (No. GC234)	CONDITION:	Extensive significant problems i.e. under plough, collapse
PRINCIPAL VULNERABILITY:	Arable ploughing	TREND:	Declining
OWNERSHIP:	Private	CONTACT:	Melanie Barge 0117 9751300
SITE NAME:	West Hill Romano-Celtic temple, Uley		
DESIGNATION:	Scheduled Monument (No. GC471)	CONDITION:	Generally satisfactory but with minor localised problems
PRINCIPAL VULNERABILITY:	Arable ploughing	TREND:	Declining
OWNERSHIP:	Private	CONTACT:	Melanie Barge 0117 9751300

- A Immediate risk of further rapid deterioration or loss of fabric; no solution agreed.

 Immediate risk of further rapid deterioration or loss of fabric; solution agreed but not yet implemented.
- C Slow decay; no solution agreed.
- D Slow decay; solution agreed but not yet implemented.
- E Under repair or in fair to good repair, but no user identified; or under threat of vacancy with no obvious new user (applicable only to buildings capable of beneficial use).
- F Repair scheme in progress and (where applicable) end use or user identified; functionally redundant buildings with new use agreed but not yet implemented.
- NOTE: If the priority category has changed since the 2009 register, the previous category is given in brackets.

SITE NAME:	Bowl barrow 720m south east of Longwood F	arm,Woodche	ster
DESIGNATION:	Scheduled Monument (No. 32388)	CONDITION:	Extensive significant problems
			i.e. under plough, collapse
PRINCIPAL VULNERABILITY:	Arable ploughing	TREND:	Declining
OWNERSHIP:	Private	CONTACT:	Melanie Barge 0117 9751300
SITE NAME:	Bowl barrow 330m north of Symonds' Hall Fa	ırm, Wotton-un	der-Edge
SITE NAME: DESIGNATION:	Bowl barrow 330m north of Symonds' Hall Fa Scheduled Monument (No. 32387)	ırm, Wotton-un	der-Edge Extensive significant problems
	,		ŭ
	,		Extensive significant problems

TEWKESBURY

SITE NAME: Dovecote approx 75 metres south east of Manor Farm, Fiddington, Ashchurch

Dovecote, I 637. Pointing eroded particularly on the north face. Occasional missing roof tiles, although some roofing works have commenced.

DESIGNATION: Listed Building Grade II*

CONDITION: Poor

OCCUPANCY: Not applicable

PRIORITY: C (C)

OWNERSHIP: Private

Contact: Justin Ayton 0117 975 0687



SITE NAME: Dovecote 3 metres north of Bridge House, Bentham, Badgeworth

DESIGNATION: Listed Building Grade II*

condition: Poor

occupancy: Not applicable

PRIORITY: C (C)

OWNERSHIP: Private

Dovecote, C17. Movement of structural timbers on south east and north east walls has caused joints to pull apart, leading to brick panels falling out. Wattle and daub panels are also fragmenting. Some timber decay on west side. Cement repairs to roof.

Contact: Justin Ayton 0117 975 0687



SITE NAME: Former gatehouse to Toddington House, Church Lane, Toddington

DESIGNATION: Listed Building Grade II*, SM, RPG II

CONDITION: Poor

occupancy: Not applicable

PRIORITY: A (A)

OWNERSHIP: Private

RSHIP: Private Contact: Mel Barge 0117 975 1300

Ancient Jacobean ruin, a remnant of the old manor house, of which the ruined fragments remain 300 metres south west of Toddington House.



SITE NAME: Toddington House, Church Lane, Toddington

DESIGNATION: Listed Building Grade I, RPG II

condition: Fair
occupancy: Vacant
priority: E (E)

OWNERSHIP: Private

Private

Manor house, 1820-35, set in C19 formal gardens, on the east side of a late C18 landscape park. The house has been mothballed for more than 15 years, but has recently been purchased by a new owner who has installed a temporary roof and is currently engaging in an extensive programme of urgent works and repairs in consultation with the Local

Planning Authority and English Heritage.

Contact: Justin Ayton 0117 975 0687

SITE NAME:	Nottingham Hill camp, Gotherington		
DESIGNATION:	Scheduled Monument (No. GC50)	CONDITION:	Extensive significant problems
			i.e. under plough, collapse
PRINCIPAL VULNERABILITY:	Arable ploughing	TREND:	Declining

PRIORITY (FOR BUILDINGS)

OWNERSHIP:

- A Immediate risk of further rapid deterioration or loss of fabric; no solution agreed.
- B Immediate risk of further rapid deterioration or loss of fabric; solution agreed but not yet implemented.
- C Slow decay; no solution agreed.
- D Slow decay; solution agreed but not yet implemented.
- E Under repair or in fair to good repair, but no user identified; or under threat of vacancy with no obvious new user (applicable only to buildings capable of beneficial use).
- Repair scheme in progress and (where applicable) end use or user identified; functionally redundant buildings with new use agreed but not yet implemented.

NOTE: If the priority category has changed since the 2009 register, the previous category is given in brackets.

CONTACT:

)9 gory

Melanie Barge 0117 9751300

ABBREVIATIONS
CA Conservation Area
LB/LBs Listed Building/s
NP National Park
RPG Registered Park and Garden
SM/SMs Scheduled Monument/s
UA Unitary Authority
WHS World Heritage Site

SITE NAME:	Great Witcombe Romano-British villa, Great	Witcombe	
DESIGNATION:	Scheduled Monument (No. 28521)	CONDITION:	Generally unsatisfactory with major localised problems
PRINCIPAL VULNERABILITY:	Deterioration – in need of management	TREND:	Declining
OWNERSHIP:	Government or Agency	CONTACT:	Melanie Barge 0117 9751300
SITE NAME:	Bowl barrow 690m south west of Roel Farm	, Hawling	
DESIGNATION:	Scheduled Monument (No. 32378)	CONDITION:	Generally satisfactory but with significant localised problems
PRINCIPAL VULNERABILITY:	Arable ploughing	TREND:	Declining
OWNERSHIP:	Private	CONTACT:	Melanie Barge 0117 9751300
SITE NAME:	Bowl barrow 760m south of Roel Farm, Haw	rling	
DESIGNATION:	Scheduled Monument (No. 32379)	CONDITION:	Extensive significant problems i.e. under plough, collapse
PRINCIPAL VULNERABILITY:	Arable ploughing	TREND:	Declining
OWNERSHIP:	Private	CONTACT:	Melanie Barge 0117 9751300
SITE NAME:	Two bowl barrows known as Hawling Down 610m north east of Slade Barn Farm, Hawlin		
DESIGNATION:	Scheduled Monument (No. 32368)	CONDITION:	Extensive significant problems i.e. under plough, collapse
PRINCIPAL VULNERABILITY:	Arable ploughing	TREND:	Declining
OWNERSHIP:	Private	CONTACT:	Melanie Barge 0117 9751300
SITE NAME:	Hailes Abbey and ringwork, Stanway		
DESIGNATION:	Scheduled Monument (No. 28850)	CONDITION:	Extensive significant problems i.e. under plough, collapse
PRINCIPAL VULNERABILITY:	Arable ploughing	TREND:	Declining
OWNERSHIP:	Private	CONTACT:	Melanie Barge 0117 9751300
SITE NAME:	Hailes Wood camp, Hailes, Stanway		
DESIGNATION:	Scheduled Monument (No. GC121)	CONDITION:	Generally unsatisfactory
			with major localised problems
PRINCIPAL VULNERABILITY:	Extensive animal burrowing	TREND:	Declining
OWNERSHIP:	Private	CONTACT:	Melanie Barge 0117 9751300
SITE NAME:	Milhampost Roman site, Stanway		
DESIGNATION:	Scheduled Monument (No. GC123)	CONDITION:	Extensive significant problems i.e. under plough, collapse
PRINCIPAL VULNERABILITY:	Arable ploughing	TREND:	Declining Declining
OWNERSHIP:	Private	CONTACT:	Melanie Barge 0117 9751300
SITE NAME:	Wadfield Roman villa, Sudeley		
DESIGNATION:	Scheduled Monument (No. GC127)	CONDITION:	Extensive significant problems i.e. under plough, collapse
PRINCIPAL VULNERABILITY:	Arable ploughing	TREND:	Declining
OWNERSHIP:	Private	CONTACT:	Melanie Barge 0117 9751300
OTTACIONIT.	Tivate	CONTACT.	s.amo bar 60 0117 7731300

- A Immediate risk of further rapid deterioration or loss of fabric; no solution agreed.

 Immediate risk of further rapid deterioration or loss of fabric; solution agreed but not yet implemented.
- C Slow decay; no solution agreed.
- D Slow decay; solution agreed but not yet implemented.
- E Under repair or in fair to good repair, but no user identified; or under threat of vacancy with no obvious new user (applicable only to buildings capable of beneficial use).

Conservation Area Listed Building/s National Park Registered Park and Garden Scheduled Monument/s Unitary Authority World Heritage Site CA LB/LBs NP RPG SM/SMs UA WHS

SITE NAME:	Moat House moated site, Uckington		
DESIGNATION:	Scheduled Monument (No. 32340)	CONDITION:	Generally satisfactory
			but with significant localised problems
PRINCIPAL VULNERABILITY:	Forestry	TREND:	Stable
OWNERSHIP:	Private	CONTACT:	Melanie Barge 0117 9751300
SITE NAME:	Deserted medieval village, Walton Cardiff		
DESIGNATION:	Scheduled Monument (No. GC460)	CONDITION:	Extensive significant problems
			i.e. under plough, collapse
PRINCIPAL VULNERABILITY:	Arable ploughing	TREND:	Declining
OWNERSHIP:	Private	CONTACT:	Melanie Barge 0117 9751300

ISLES OF SCILLY (UA)	ISLES	OF	SCIL	LY	(UA)
----------------------	-------	----	------	----	------



Post medieval cottages, SITE NAME: Samson

DESIGNATION: Scheduled Monument, CA CONDITION: Poor OCCUPANCY: Not applicable PRIORITY: C(C)ownership: Trust

Fossilised C18/C19 landscape. The remains of the buildings are at risk from natural weathering, vegetation and erosion caused by visitors. A management plan has been devised and initial phase of consolidation grant-aided by English Heritage is now complete. The result of the consolidation trials are being studied to inform a wider programme of repair.

Contact: Phil McMahon 0117 975 0699

SITE NAME:	Civil War battery on The Green, Bryher		
DESIGNATION:	Scheduled Monument (No. 15399)	CONDITION:	Generally unsatisfactory
			with major localised problems
PRINCIPAL VULNERABILITY:	Moderate vehicle damage/erosion	TREND:	Declining
OWNERSHIP:	Other	CONTACT:	Phil McMahon 0117 975 0699
SITE NAME:	Gig shed on the north coast of Great Por	th, Bryher	
DESIGNATION:	Scheduled Monument (No. 15494)	CONDITION:	Extensive significant problems
			i.e. under plough, collapse
PRINCIPAL VULNERABILITY:	Dumping	TREND:	Declining
OWNERSHIP:	Other	CONTACT:	Phil McMahon 0117 975 0699
SITE NAME:	Prehistoric enclosure south east of The Br	row, Bryher	
DESIGNATION:	Scheduled Monument (No. 15464)	CONDITION:	Generally satisfactory
	` '		but with significant localised problems
PRINCIPAL VULNERABILITY:	Other	TREND:	Declining
OWNERSHIP:	Other	CONTACT:	Phil McMahon 0117 975 0699
SITE NAME:	Prehistoric field system and post-medieval	quay in Great Por	th, Bryher
SITE NAME: DESIGNATION:	Prehistoric field system and post-medieval Scheduled Monument (No. 15461)	quay in Great Por	th, Bryher Generally satisfactory
	, ,	. ,	•
	, ,	. ,	Generally satisfactory

SITE NAME:	Prehistoric field system and Romano-Britis	sh cist in Green Bay	y, Bryher
DESIGNATION:	Scheduled Monument (No. 15463)	CONDITION:	Generally satisfactory
			but with significant localised problems
PRINCIPAL VULNERABILITY:	Collapse	TREND:	Declining
OWNERSHIP:	Other	CONTACT:	Phil McMahon 0117 975 0699

PRIORITY (FOR BUILDINGS)

- A Immediate risk of further rapid deterioration or loss of fabric; no solution agreed.

 B Immediate risk of further rapid deterioration or loss of fabric; solution agreed but not yet implemented.
- C Slow decay; no solution agreed.
- D Slow decay; solution agreed but not yet implemented.
- E Under repair or in fair to good repair, but no user identified; or under threat of vacancy with no obvious new user (applicable only to buildings capable of beneficial use).
- F Repair scheme in progress and (where applicable) end use or user identified; functionally redundant buildings with new use agreed but not yet implemented.

NOTE:

If the priority category has changed since the 2009 register, the previous category is given in brackets.

ABBREVIATIONS

CA LB/LBs NP RPG SM/SMs UA WHS

SITE NAME:	Prehistoric hut circle south of The Brow, E	Bryher	
DESIGNATION:	Scheduled Monument (No. 15465)	CONDITION:	Generally satisfactory
	OIL		but with significant localised problems
PRINCIPAL VULNERABILITY:	Other	TREND:	Declining
DWNERSHIP:	Other	CONTACT:	Phil McMahon 0117 975 0699
SITE NAME:	Prehistoric linear boundary and cairns sou	th west of The Bar	Bryher
DESIGNATION:	Scheduled Monument (No. 15491)	CONDITION:	Generally satisfactory but with significant localised problems
PRINCIPAL VULNERABILITY:	Other	TREND:	Declining
OWNERSHIP:	Other	CONTACT:	Phil McMahon 0117 975 0699
SITE NAME:	Prehistoric linear boundary SSE of The Isla	nd, Bryher	
DESIGNATION:	Scheduled Monument (No. 15466)	CONDITION:	Generally satisfactory but with significant localised problems
PRINCIPAL VULNERABILITY:	Other	TREND:	Declining
OWNERSHIP:	Other	CONTACT:	Phil McMahon 0117 975 0699
, , , , , , , , , , , , , , , , , , ,	C 4.6.	2011/1/21	
SITE NAME:	Prehistoric field system and post-medieval	breastwork and m	aze on Castella Down, St Agnes
DESIGNATION:	Scheduled Monument (No. 15453)	CONDITION:	Generally unsatisfactory
			with major localised problems
PRINCIPAL VULNERABILITY:	Extensive visitor erosion	TREND:	Declining
OWNERSHIP:	Other	CONTACT:	Phil McMahon 0117 975 0699
SITE NAME:	Platform cairn on Cruther's Neck, St Mart	in's	
DESIGNATION:	Scheduled Monument (No. 15419)	CONDITION:	Generally satisfactory
DESIGNATION:	Scheduled Monument (No. 15419)	CONDITION:	Generally satisfactory but with significant localised problems
			but with significant localised problems
PRINCIPAL VULNERABILITY:	Plant growth	CONDITION: TREND: CONTACT:	but with significant localised problems Declining
PRINCIPAL VULNERABILITY:		TREND:	but with significant localised problems
PRINCIPAL VULNERABILITY: OWNERSHIP:	Plant growth	TREND: CONTACT:	but with significant localised problems Declining Phil McMahon 0117 975 0699
PRINCIPAL VULNERABILITY: DWNERSHIP: SITE NAME:	Plant growth Other	TREND: CONTACT:	but with significant localised problems Declining Phil McMahon 0117 975 0699
PRINCIPAL VULNERABILITY: DWNERSHIP: SITE NAME:	Plant growth Other Prehistoric cairn cemetery and field system	TREND: CONTACT: n on Tinkler's Hill,	but with significant localised problems Declining Phil McMahon 0117 975 0699 St Martin's
PRINCIPAL VULNERABILITY: DWNERSHIP: SITE NAME: DESIGNATION:	Plant growth Other Prehistoric cairn cemetery and field system	TREND: CONTACT: n on Tinkler's Hill,	but with significant localised problems Declining Phil McMahon 0117 975 0699 St Martin's Generally satisfactory
PRINCIPAL VULNERABILITY: OWNERSHIP: SITE NAME: DESIGNATION: PRINCIPAL VULNERABILITY:	Plant growth Other Prehistoric cairn cemetery and field system Scheduled Monument (No. 15517)	TREND: CONTACT: n on Tinkler's Hill, CONDITION:	but with significant localised problems Declining Phil McMahon 0117 975 0699 St Martin's Generally satisfactory but with significant localised problems
PRINCIPAL VULNERABILITY: OWNERSHIP: SITE NAME: DESIGNATION: PRINCIPAL VULNERABILITY: OWNERSHIP:	Plant growth Other Prehistoric cairn cemetery and field system Scheduled Monument (No. 15517) Scrub / tree growth	TREND: CONTACT: n on Tinkler's Hill, CONDITION: TREND: CONTACT:	but with significant localised problems Declining Phil McMahon 0117 975 0699 St Martin's Generally satisfactory but with significant localised problems Declining Phil McMahon 0117 975 0699
PRINCIPAL VULNERABILITY: OWNERSHIP: SITE NAME: DESIGNATION: PRINCIPAL VULNERABILITY: OWNERSHIP: SITE NAME:	Plant growth Other Prehistoric cairn cemetery and field system Scheduled Monument (No. 15517) Scrub / tree growth Other Prehistoric house platform settlement sou	TREND: CONTACT: n on Tinkler's Hill, CONDITION: TREND: CONTACT:	but with significant localised problems Declining Phil McMahon 0117 975 0699 St Martin's Generally satisfactory but with significant localised problems Declining Phil McMahon 0117 975 0699 Island Carn, St Martin's
PRINCIPAL VULNERABILITY: DOWNERSHIP: SITE NAME: DESIGNATION: PRINCIPAL VULNERABILITY: DOWNERSHIP: SITE NAME:	Plant growth Other Prehistoric cairn cemetery and field system Scheduled Monument (No. 15517) Scrub / tree growth Other	TREND: CONTACT: n on Tinkler's Hill, CONDITION: TREND: CONTACT:	but with significant localised problems Declining Phil McMahon 0117 975 0699 St Martin's Generally satisfactory but with significant localised problems Declining Phil McMahon 0117 975 0699 Island Carn, St Martin's Generally satisfactory
PRINCIPAL VULNERABILITY: DWNERSHIP: SITE NAME: DESIGNATION: PRINCIPAL VULNERABILITY: DWNERSHIP: SITE NAME: DESIGNATION:	Plant growth Other Prehistoric cairn cemetery and field system Scheduled Monument (No. 15517) Scrub / tree growth Other Prehistoric house platform settlement sour Scheduled Monument (No. 15523)	TREND: CONTACT: n on Tinkler's Hill, CONDITION: TREND: CONTACT:	but with significant localised problems Declining Phil McMahon 0117 975 0699 St Martin's Generally satisfactory but with significant localised problems Declining Phil McMahon 0117 975 0699 Island Carn, St Martin's Generally satisfactory but with significant localised problems
PRINCIPAL VULNERABILITY: OWNERSHIP: SITE NAME: DESIGNATION: PRINCIPAL VULNERABILITY: OWNERSHIP: SITE NAME: DESIGNATION: PRINCIPAL VULNERABILITY:	Plant growth Other Prehistoric cairn cemetery and field system Scheduled Monument (No. 15517) Scrub / tree growth Other Prehistoric house platform settlement sou	TREND: CONTACT: n on Tinkler's Hill, CONDITION: TREND: CONTACT: th west of English CONDITION:	but with significant localised problems Declining Phil McMahon 0117 975 0699 St Martin's Generally satisfactory but with significant localised problems Declining Phil McMahon 0117 975 0699 Island Carn, St Martin's Generally satisfactory
DESIGNATION: PRINCIPAL VULNERABILITY: OWNERSHIP: SITE NAME: DESIGNATION: SITE NAME: DESIGNATION: PRINCIPAL VULNERABILITY: OWNERSHIP: PRINCIPAL VULNERABILITY: OWNERSHIP: SITE NAME: DESIGNATION:	Plant growth Other Prehistoric cairn cemetery and field system Scheduled Monument (No. 15517) Scrub / tree growth Other Prehistoric house platform settlement sour Scheduled Monument (No. 15523) Plant growth	TREND: CONTACT: n on Tinkler's Hill, CONDITION: TREND: CONTACT: th west of English CONDITION: TREND: CONTACT:	but with significant localised problems Declining Phil McMahon 0117 975 0699 St Martin's Generally satisfactory but with significant localised problems Declining Phil McMahon 0117 975 0699 Island Carn, St Martin's Generally satisfactory but with significant localised problems Declining Phil McMahon 0117 975 0699
PRINCIPAL VULNERABILITY: OWNERSHIP: SITE NAME: DESIGNATION: PRINCIPAL VULNERABILITY: OWNERSHIP: DESIGNATION: PRINCIPAL VULNERABILITY: OWNERSHIP: OWNERSHIP:	Plant growth Other Prehistoric cairn cemetery and field system Scheduled Monument (No. 15517) Scrub / tree growth Other Prehistoric house platform settlement sour Scheduled Monument (No. 15523) Plant growth Other Prehistoric settlement and Romano-British	TREND: CONTACT: n on Tinkler's Hill, CONDITION: TREND: CONTACT: th west of English CONDITION: TREND: CONTACT:	but with significant localised problems Declining Phil McMahon 0117 975 0699 St Martin's Generally satisfactory but with significant localised problems Declining Phil McMahon 0117 975 0699 Island Carn, St Martin's Generally satisfactory but with significant localised problems Declining Phil McMahon 0117 975 0699 Jur, St Martin's
PRINCIPAL VULNERABILITY: OWNERSHIP: SITE NAME: DESIGNATION: PRINCIPAL VULNERABILITY: OWNERSHIP: DESIGNATION: PRINCIPAL VULNERABILITY: OWNERSHIP: OWNERSHIP:	Plant growth Other Prehistoric cairn cemetery and field system Scheduled Monument (No. 15517) Scrub / tree growth Other Prehistoric house platform settlement sour Scheduled Monument (No. 15523) Plant growth Other	TREND: CONTACT: n on Tinkler's Hill, CONDITION: TREND: CONTACT: th west of English CONDITION: TREND: CONTACT:	but with significant localised problems Declining Phil McMahon 0117 975 0699 St Martin's Generally satisfactory but with significant localised problems Declining Phil McMahon 0117 975 0699 Island Carn, St Martin's Generally satisfactory but with significant localised problems Declining Phil McMahon 0117 975 0699 Jur, St Martin's Generally unsatisfactory
PRINCIPAL VULNERABILITY: OWNERSHIP: SITE NAME: DESIGNATION: PRINCIPAL VULNERABILITY: OWNERSHIP: DESIGNATION: PRINCIPAL VULNERABILITY: OWNERSHIP: OWNERSHIP:	Plant growth Other Prehistoric cairn cemetery and field system Scheduled Monument (No. 15517) Scrub / tree growth Other Prehistoric house platform settlement sour Scheduled Monument (No. 15523) Plant growth Other Prehistoric settlement and Romano-British	TREND: CONTACT: n on Tinkler's Hill, CONDITION: TREND: CONTACT: th west of English CONDITION: TREND: CONTACT:	but with significant localised problems Declining Phil McMahon 0117 975 0699 St Martin's Generally satisfactory but with significant localised problems Declining Phil McMahon 0117 975 0699 Island Carn, St Martin's Generally satisfactory but with significant localised problems Declining Phil McMahon 0117 975 0699 Jur, St Martin's

- A Immediate risk of further rapid deterioration or loss of fabric; no solution agreed.

 B Immediate risk of further rapid deterioration or loss of fabric; solution agreed but not yet implemented.
- C Slow decay; no solution agreed.
- D Slow decay; solution agreed but not yet implemented.
- E Under repair or in fair to good repair, but no user identified; or under threat of vacancy with no obvious new user (applicable only to buildings capable of beneficial use).
- F Repair scheme in progress and (where applicable) end use or user identified; functionally redundant buildings with new use agreed but not yet implemented.

SITE NAME:	Prehistoric to Romano-British ritual, funer	ary and settlement	remains on Par Beach, St Martin's
DESIGNATION:	Scheduled Monument (No. 15524)	CONDITION:	Generally satisfactory but with significant localised problems
PRINCIPAL VULNERABILITY:	Coastal erosion	TREND:	Declining
OWNERSHIP:	Other	CONTACT:	Phil McMahon 0117 975 0699
SITE NAME:	Ennor Castle, Old Town, St Mary's		
DESIGNATION:	Scheduled Monument (No. 15469)	CONDITION:	Generally unsatisfactory with major localised problems
PRINCIPAL VULNERABILITY:	Scrub / tree growth	TREND:	Declining
OWNERSHIP:	Private	CONTACT:	Phil McMahon 0117 975 0699
SITE NAME:	Hut circle settlement in Pendrathen, St Ma	ary's	
DESIGNATION:	Scheduled Monument (No. 15478)	CONDITION:	Extensive significant problems i.e. under plough, collapse
PRINCIPAL VULNERABILITY:	Coastal erosion	TREND:	Declining
OWNERSHIP:	Other	CONTACT:	Phil McMahon 0117 975 0699
SITE NAME:	Iron Age to Romano-British fogou on nor	thern Peninnis Hea	d, 170m south of Carn Gwavel Farm, St M
DESIGNATION:	Scheduled Monument (No. 15560)	CONDITION:	Generally satisfactory but with significant localised problems
PRINCIPAL VULNERABILITY:	Collapse	TREND:	Unknown
OWNERSHIP:	Other	CONTACT:	Phil McMahon 0117 975 0699
O 111 (E1 (S) III)	O ti ici	CONTACT.	11111 Tel 1411011 0117 773 0077
SITE NAME:	Kerbed platform cairn on Helvear Hill, 210		
SITE NAME:			
site name: Designation:	Kerbed platform cairn on Helvear Hill, 210	0m ENE of Helvear	Farm, St Mary's Generally unsatisfactory
	Kerbed platform cairn on Helvear Hill, 210 Scheduled Monument (No. 15377)	Om ENE of Helvear	Farm, St Mary's Generally unsatisfactory with major localised problems
SITE NAME: DESIGNATION: PRINCIPAL VULNERABILITY:	Kerbed platform cairn on Helvear Hill, 210 Scheduled Monument (No. 15377) Collapse	Om ENE of Helvear CONDITION: TREND: CONTACT: d associated defens	Farm, St Mary's Generally unsatisfactory with major localised problems Declining Phil McMahon 0117 975 0699
DESIGNATION: PRINCIPAL VULNERABILITY: OWNERSHIP: SITE NAME:	Kerbed platform cairn on Helvear Hill, 210 Scheduled Monument (No. 15377) Collapse Other Post-medieval breastwork, curtain wall and	Om ENE of Helvear CONDITION: TREND: CONTACT: d associated defens	Farm, St Mary's Generally unsatisfactory with major localised problems Declining Phil McMahon 0117 975 0699
DESIGNATION: PRINCIPAL VULNERABILITY: DWNERSHIP: SITE NAME: DESIGNATION:	Kerbed platform cairn on Helvear Hill, 210 Scheduled Monument (No. 15377) Collapse Other Post-medieval breastwork, curtain wall and on the periphery of The Garrison, St Mary	Om ENE of Helvear CONDITION: TREND: CONTACT: d associated defensey's	Farm, St Mary's Generally unsatisfactory with major localised problems Declining Phil McMahon 0117 975 0699 ive structures Generally unsatisfactory with major localised problems Declining
DESIGNATION: PRINCIPAL VULNERABILITY: DWNERSHIP: DESIGNATION: PRINCIPAL VULNERABILITY:	Kerbed platform cairn on Helvear Hill, 210 Scheduled Monument (No. 15377) Collapse Other Post-medieval breastwork, curtain wall and on the periphery of The Garrison, St Mary Scheduled Monument (No. 15434)	Om ENE of Helvear CONDITION: TREND: CONTACT: d associated defens y's CONDITION:	Farm, St Mary's Generally unsatisfactory with major localised problems Declining Phil McMahon 0117 975 0699 ive structures Generally unsatisfactory with major localised problems
DESIGNATION: PRINCIPAL VULNERABILITY: OWNERSHIP: DESIGNATION: PRINCIPAL VULNERABILITY: OWNERSHIP:	Kerbed platform cairn on Helvear Hill, 210 Scheduled Monument (No. 15377) Collapse Other Post-medieval breastwork, curtain wall and on the periphery of The Garrison, St Mary Scheduled Monument (No. 15434) Coastal erosion	Om ENE of Helvear CONDITION: TREND: CONTACT: d associated defens y's CONDITION: TREND: CONTACT:	Farm, St Mary's Generally unsatisfactory with major localised problems Declining Phil McMahon 0117 975 0699 ive structures Generally unsatisfactory with major localised problems Declining Phil McMahon 0117 975 0699
DESIGNATION: PRINCIPAL VULNERABILITY: DWNERSHIP: DESIGNATION: PRINCIPAL VULNERABILITY: DWNERSHIP: DWNERSHIP:	Kerbed platform cairn on Helvear Hill, 210 Scheduled Monument (No. 15377) Collapse Other Post-medieval breastwork, curtain wall and on the periphery of The Garrison, St Mary Scheduled Monument (No. 15434) Coastal erosion Other	Om ENE of Helvear CONDITION: TREND: CONTACT: d associated defens y's CONDITION: TREND: CONTACT:	Farm, St Mary's Generally unsatisfactory with major localised problems Declining Phil McMahon 0117 975 0699 ive structures Generally unsatisfactory with major localised problems Declining Phil McMahon 0117 975 0699
DESIGNATION: PRINCIPAL VULNERABILITY: DWNERSHIP: DESIGNATION: PRINCIPAL VULNERABILITY: DWNERSHIP: DESIGNATION: DESIGNATION:	Kerbed platform cairn on Helvear Hill, 210 Scheduled Monument (No. 15377) Collapse Other Post-medieval breastwork, curtain wall and on the periphery of The Garrison, St Mary Scheduled Monument (No. 15434) Coastal erosion Other Prehistoric settlement, Romano-British cist	Om ENE of Helvear CONDITION: TREND: CONTACT: d associated defens y's CONDITION: TREND: CONTACT:	Farm, St Mary's Generally unsatisfactory with major localised problems Declining Phil McMahon 0117 975 0699 ive structures Generally unsatisfactory with major localised problems Declining Phil McMahon 0117 975 0699 War battery in northern Toll's Porth, St Marchesive significant problems i.e. under plough, collapse Declining
DESIGNATION: PRINCIPAL VULNERABILITY: DESIGNATION: PRINCIPAL VULNERABILITY: DWNERSHIP: SITE NAME: DESIGNATION: PRINCIPAL VULNERABILITY: DESIGNATION:	Kerbed platform cairn on Helvear Hill, 210 Scheduled Monument (No. 15377) Collapse Other Post-medieval breastwork, curtain wall and on the periphery of The Garrison, St Mary Scheduled Monument (No. 15434) Coastal erosion Other Prehistoric settlement, Romano-British cist Scheduled Monument (No. 15479)	Om ENE of Helvear CONDITION: TREND: CONTACT: d associated defens y's CONDITION: TREND: CONTACT:	Farm, St Mary's Generally unsatisfactory with major localised problems Declining Phil McMahon 0117 975 0699 ive structures Generally unsatisfactory with major localised problems Declining Phil McMahon 0117 975 0699 War battery in northern Toll's Porth, St Markets Significant problems i.e. under plough, collapse
DESIGNATION: PRINCIPAL VULNERABILITY: OWNERSHIP:	Kerbed platform cairn on Helvear Hill, 210 Scheduled Monument (No. 15377) Collapse Other Post-medieval breastwork, curtain wall and on the periphery of The Garrison, St Mary Scheduled Monument (No. 15434) Coastal erosion Other Prehistoric settlement, Romano-British cist Scheduled Monument (No. 15479) Coastal erosion	Om ENE of Helvear CONDITION: TREND: CONTACT: d associated defens y's CONDITION: TREND: CONTACT: c cemetery and Civil CONDITION: TREND: CONDITION:	Farm, St Mary's Generally unsatisfactory with major localised problems Declining Phil McMahon 0117 975 0699 ive structures Generally unsatisfactory with major localised problems Declining Phil McMahon 0117 975 0699 War battery in northern Toll's Porth, St Marchesive significant problems i.e. under plough, collapse Declining
DESIGNATION: PRINCIPAL VULNERABILITY: OWNERSHIP: DESIGNATION: PRINCIPAL VULNERABILITY: OWNERSHIP: DESIGNATION: PRINCIPAL VULNERABILITY: OWNERSHIP: DESIGNATION: PRINCIPAL VULNERABILITY: OWNERSHIP:	Kerbed platform cairn on Helvear Hill, 210 Scheduled Monument (No. 15377) Collapse Other Post-medieval breastwork, curtain wall and on the periphery of The Garrison, St Mary Scheduled Monument (No. 15434) Coastal erosion Other Prehistoric settlement, Romano-British cist Scheduled Monument (No. 15479) Coastal erosion Other	Om ENE of Helvear CONDITION: TREND: CONTACT: d associated defens y's CONDITION: TREND: CONTACT: c cemetery and Civil CONDITION: TREND: CONDITION:	Farm, St Mary's Generally unsatisfactory with major localised problems Declining Phil McMahon 0117 975 0699 ive structures Generally unsatisfactory with major localised problems Declining Phil McMahon 0117 975 0699 War battery in northern Toll's Porth, St Marchesive significant problems i.e. under plough, collapse Declining
DESIGNATION: PRINCIPAL VULNERABILITY: OWNERSHIP: DESIGNATION: PRINCIPAL VULNERABILITY: OWNERSHIP: SITE NAME: DESIGNATION: PRINCIPAL VULNERABILITY: OWNERSHIP: DESIGNATION: OWNERSHIP:	Kerbed platform cairn on Helvear Hill, 210 Scheduled Monument (No. 15377) Collapse Other Post-medieval breastwork, curtain wall and on the periphery of The Garrison, St Mary Scheduled Monument (No. 15434) Coastal erosion Other Prehistoric settlement, Romano-British cist Scheduled Monument (No. 15479) Coastal erosion Other Round cairn 137m east of Helvear Farm, S	Om ENE of Helvear CONDITION: TREND: CONTACT: d associated defens y's CONDITION: TREND: CONTACT: CONDITION: TREND: CONDITION: TREND: CONTACT:	Generally unsatisfactory with major localised problems Declining Phil McMahon 0117 975 0699 ive structures Generally unsatisfactory with major localised problems Declining Phil McMahon 0117 975 0699 War battery in northern Toll's Porth, St Mail Extensive significant problems i.e. under plough, collapse Declining Phil McMahon 0117 975 0699 Generally unsatisfactory

- A Immediate risk of further rapid deterioration or loss of fabric; no solution agreed.

 Immediate risk of further rapid deterioration or loss of fabric; solution agreed but not yet implemented.
- C Slow decay; no solution agreed.
- D Slow decay; solution agreed but not yet implemented.
- E Under repair or in fair to good repair, but no user identified; or under threat of vacancy with no obvious new user (applicable only to buildings capable of beneficial use).
- F Repair scheme in progress and (where applicable) end use or user identified; functionally redundant buildings with new use agreed but not yet implemented.

Conservation Area Listed Building/s National Park Registered Park and Garden Scheduled Monument/s Unitary Authority World Heritage Site CA LB/LBs NP RPG SM/SMs UA WHS

SITE NAME:	The Giant's Castle cliff castle, St Mary's		
DESIGNATION:	Scheduled Monument (No. 15354)	CONDITION:	Generally unsatisfactory
			with major localised problems
PRINCIPAL VULNERABILITY:	Other	TREND:	Declining
OWNERSHIP:	Other	CONTACT:	Phil McMahon 0117 975 0699
SITE NAME:	The Old Quay, Old Town Bay, St Mary's		
DESIGNATION:	Scheduled Monument (No. 15470)	CONDITION:	Generally satisfactory but with significant localised problems
PRINCIPAL VULNERABILITY:	Coastal erosion	TREND:	Declining
OWNERSHIP:	Other	CONTACT:	Phil McMahon 0117 975 0699
SITE NAME:	World War II pillbox between Thomas' Po	rth and Porthaloo,	St Mary's
DESIGNATION:	Scheduled Monument (No. 15534)	CONDITION:	Generally satisfactory
			but with significant localised problems
PRINCIPAL VULNERABILITY:	Collapse	TREND:	Declining
OWNERSHIP:	Other	CONTACT:	Phil McMahon 0117 975 0699
SITE NAME:	World War II pillbox west of Porth Hellick	κ, 90m north of Dr	rum Rock, St Mary's
DESIGNATION:	Scheduled Monument (No. 15533)	CONDITION:	Extensive significant problems
			i.e. under plough, collapse
PRINCIPAL VULNERABILITY:	Plant growth	TREND:	Declining
OWNERSHIP:	Other	CONTACT:	Phil McMahon 0117 975 0699
SITE NAME:	Post-medieval animal-driven crushing mill 2	270m south west o	of Blockhouse Cottage, Tresco
DESIGNATION:	Scheduled Monument (No. 15510)	CONDITION:	Generally satisfactory
	,		but with significant localised problems
PRINCIPAL VULNERABILITY:	Scrub / tree growth	TREND:	Declining
OWNERSHIP:	Other	CONTACT:	Phil McMahon 0117 975 0699
		D. I. I. D.	
SITE NAME:	Prehistoric field system and settlement in	Bathinghouse Port	
DESIGNATION:	Scheduled Monument (No. 15502)	CONDITION:	Generally satisfactory
			but with significant localised problems
PRINCIPAL VULNERABILITY:	Coastal erosion	TREND:	Declining
OWNERSHIP:	Other	CONTACT:	Phil McMahon 0117 975 0699
SITE NAME:	Prehistoric field system and settlement no	orth of Appletree Po	oint, Tresco
DESIGNATION:	Scheduled Monument (No. 15505)	CONDITION:	Unknown
PRINCIPAL VULNERABILITY:	Coastal erosion	TREND:	Declining
OWNERSHIP:	Other	CONTACT:	Phil McMahon 0117 975 0699
SITE NAME:	Prehistoric round cairn 255m south west	of Blockhouse Cot	tages, Tresco
DESIGNATION:	Scheduled Monument (No. 15511)	CONDITION:	Generally satisfactory but with significant localised problems
PRINCIPAL VULNERABILITY:	Plant growth	TREND:	Declining
OWNERSHIP:	Other	CONTACT:	Phil McMahon 0117 975 0699

- A Immediate risk of further rapid deterioration or loss of fabric; no solution agreed.

 B Immediate risk of further rapid deterioration or loss of fabric; solution agreed but not yet implemented.
- C Slow decay; no solution agreed.
- D Slow decay; solution agreed but not yet implemented.
- E Under repair or in fair to good repair, but no user identified; or under threat of vacancy with no obvious new user (applicable only to buildings capable of beneficial use).
- F Repair scheme in progress and (where applicable) end use or user identified; functionally redundant buildings with new use agreed but not yet implemented.

SITE NAME:	St Nicholas' Priory, Tresco		
DESIGNATION:	Scheduled Monument (No. 15507)	CONDITION:	Generally satisfactory
			but with significant localised problems
PRINCIPAL VULNERABILITY:	Collapse	TREND:	Declining
OWNERSHIP:	Other	CONTACT:	Phil McMahon 0117 975 0699

NORTH SOMERSET (UA)



Elms Colliery, SITE NAME: Nailsea

DESIGNATION: Scheduled Monument CONDITION: Poor Vacant OCCUPANCY: PRIORITY: B (B) Local authority OWNERSHIP:

One of the most complete examples of a late C18 colliery remaining in England. There are three standing structures and further exposed archaeological remains. All buildings are unroofed, derelict and subject to neglect and vandalism. Discussions are taking place for the colliery to be handed over to the Nailsea Historic Monuments Trust.

Contact: Rob Iles 0117 975 0662



Birnbeck Pier, SITE NAME: Weston Super Mare

DESIGNATION: Listed Building Grade II*, CA condition: Very bad occupancy: Part occupied PRIORITY: A(A)OWNERSHIP: Company

Main pier which connects Birnbeck Island to the mainland below the Prince Consort Gardens. Dated 1862, opened 1867. Disused apart from the lifeboat station on the island. Negotiations are ongoing between local planning authority, owner, English Heritage and other interested parties about repair of pier and development of island. Trial repairs have been grant-aided by English Heritage and are pending.

Contact: Business Manager 0117 975 0700



Orangery at Tyntesfield, SITE NAME: Tyntesfield, Wraxall

DESIGNATION: Listed Building Grade II*, RPG II* condition: Very bad occupancy: Not applicable A(A)PRIORITY OWNERSHIP: Trust

Orangery (1897). Tyntesfield House and estate was acquired in 2002 by the National Trust with funding from the Heritage Lottery Fund. The Trust is in the process of drawing up a strategy for the various elements. A temporary roof has been installed. Investigation work has been undertaken and discussions regarding repair are ongoing. An application for listed building consent is to be submitted in 2010.

Contact: Justin Ayton 0117 975 0687

SITE NAME:	Beach Lawns, Weston-Super-Mare		
DESIGNATION:	Conservation Area	CONDITION:	At risk
VULNERABILITY:	Unknown	TREND:	Deteriorating
CONTACT:	Nina Paternoster (LA) 01934 426753		
SITE NAME:	Birnbeck, Weston-Super-Mare		
DESIGNATION:	Conservation Area	CONDITION:	At risk
VULNERABILITY:	Unknown	TREND:	Deteriorating
CONTACT:	Nina Paternoster (LA) 01934 426753		
SITE NAME:	Boulevard/Montpelier, Weston-Super-Mare		
SITE NAME: DESIGNATION:	Boulevard/Montpelier, Weston-Super-Mare Conservation Area	CONDITION:	At risk
	·	CONDITION: TREND:	At risk Deteriorating
DESIGNATION:	Conservation Area		
DESIGNATION: VULNERABILITY:	Conservation Area Unknown		
DESIGNATION: VULNERABILITY:	Conservation Area Unknown		
DESIGNATION: VULNERABILITY: CONTACT:	Conservation Area Unknown Nina Paternoster (LA) 01934 426753		
DESIGNATION: VULNERABILITY: CONTACT: SITE NAME:	Conservation Area Unknown Nina Paternoster (LA) 01934 426753 Clevedon Triangle, Clevedon	TREND:	Deteriorating

PRIORITY (FOR BUILDINGS)

- A Immediate risk of further rapid deterioration or loss of fabric; no solution agreed.
- Immediate risk of further rapid deterioration or loss of fabric; solution agreed but not yet implemented.
- C Slow decay; no solution agreed.
- D Slow decay; solution agreed but not yet implemented.
- Under repair or in fair to good repair, but no user identified; or under threat of vacancy with no obvious new user (applicable only to buildings capable of beneficial use).
- Repair scheme in progress Repair scheme in progress and (where applicable) end use or user identified; functionally redundant buildings with new use agreed but not yet implemented.

NOTE: If the priority category has changed since the 2009 register, the previous category is given in brackets.

ABBREVIATIONS CA LB/LBs Conservation Area Conservation Area Listed Building/s National Park Registered Park and Garden Scheduled Monument/s Unitary Authority World Heritage Site NIP RPG SM/SMs UA WHS

SITE NAME:	Melrose/Grove Park, Weston-Super-Mare		
DESIGNATION:	Conservation Area	CONDITION:	At risk
VULNERABILITY:	Unknown	TREND:	Deteriorating
CONTACT:	Nina Paternoster (LA) 01934 426753		

PLYMOUTH, CITY OF (UA)



Agaton Fort, SITE NAME Plymouth

Heavy Goods Vehicle testing centre is located within a modern building in the Fort. Some ancillary buildings are vacant but have been subject to remedial repairs.

DESIGNATION: Scheduled Monument

CONDITION: Fair

occupancy: Part occupied

PRIORITY: D (D) OWNERSHIP: Government

Contact: Phil McMahon 0117 975 0699



The coastal fortifications of Drakes Island. **Plymouth**

DESIGNATION: Listed Building Grade II, SM Poor CONDITION: Vacant C(C)PRIORITY: Private OWNERSHIP:

The Island incorporates numerous defences/military monuments dating from 1549-C20. It was held for Parliament during the Civil War and was used for defence purposes until 1958. More recently it has been used as an outdoor pursuits centre. All buildings and structures are thought to be in a poor state. The island is mainly scheduled, with four grade II listed buildings. No long-term solution has been identified.

Contact: Phil McMahon 0117 975 0699



Boringdon Arch, SITE NAME: Plymbridge Road, Plymouth

DESIGNATION: Listed Building Grade II*, SM

Poor CONDITION:

occupancy: Not applicable

D (D) PRIORITY: Private OWNERSHIP:

Designed by Robert Adam and built in 1783, it is believed the arch was built as a triumphal arch and eye-catcher to be viewed from Saltram House. Its repair was included in a Section 106 agreement associated with consent for adjacent golf course, but work is yet to start.

Contact: Simon Ramsden 0117 975 0676



Woodland Fort, SITE NAME: Crownhill Road, Crownhill, Plymouth

DESIGNATION: Scheduled Monument

condition: Very bad Part occupied

C(C)PRIORITY-

Local authority OWNERSHIP:

Palmerston Fort, built 1863-1869. Part of barrack block in use as social club, but the rest is empty. Remedial repairs have been undertaken and some of the heavy vegetation has recently been cleared. Site is prone to vandalism and rubbish dumping. On-going discussions with English Heritage to find long term solution.

Contact: Phil McMahon 0117 975 0699



Oddfellows Hall, SITE NAME: Ker Street, Devonport, Plymouth

DESIGNATION: Listed Building Grade I

CONDITION: Poor occupancy: Occupied

C(C)PRIORITY:

OWNERSHIP: Private

Hall by John Foulston, 1823, in the Egyptian style. Part of a group with the Guildhall and Devonport Column. Egyptian columns flank a central, recessed porch. Currently used as a social club and in poor repair. English Heritage has grant-aided a feasibility study and emergency repairs to the roof.

Palmerston Fort built 1863-1869. Partially occupied as

parade ground is used for storage, but all buildings are vacant. Buildings are suffering from extreme neglect and

decay and heavy vegetation growth. Extensive water

penetration and structural problems are apparent.

Contact: Simon Ramsden 0117 975 0676



Efford Fort and Emplacement, SITE NAME: Military Road, Efford, Plymouth

DESIGNATION: Scheduled Monument

condition: Very bad occupancy: Part occupied

PRIORITY: A (A) OWNERSHIP: Private

Contact: Phil McMahon 0117 975 0699

PRIORITY (FOR BUILDINGS)

- Immediate risk of further rapid deterioration or loss of fabric; no solution agreed.
- Immediate risk of further rapid deterioration or loss of fabric; solution agreed but not yet implemented.
- C Slow decay; no solution agreed.
- D Slow decay; solution agreed but not yet implemented.
- Under repair or in fair to good repair, but no user identified; or under threat of vacancy with no obvious new user (applicable only to buildings capable of beneficial use).
- Repair scheme in progress Repair scheme in progress and (where applicable) end use or user identified; functionally redundant buildings with new use agreed but not yet implemented.

NOTE:

If the priority category has changed since the 2009 register, the previous category is given in brackets.

No solution agreed at present.

ABBREVIATIONS

CA LB/LBs NIP RPG SM/SMs UA WHS

Conservation Area Conservation Area Listed Building/s National Park Registered Park and Garden Scheduled Monument/s Unitary Authority World Heritage Site



South Saw Mills, SITE NAME:

South Yard, HM Naval Base, **Plymouth**

DESIGNATION: Listed Building Grade II*

Fair CONDITION: Vacant OCCUPANCY: E(E)PRIORITY:

Government OWNERSHIP:

Sawmill of 1856-59. The saw mills ceased to be used as such in 1987 but the ground floor remained in light industrial use and for storage until 1997. It remains vacant with no identifiable use.

Contact: Michael Turner 020 7973 3808



South Smithery, SITE NAME:

South Yard, HM Naval Base. Plymouth

DESIGNATION: Listed Building Grade II*

Very bad CONDITION:

OCCUPANCY: Vacant A(A)PRIORITY:

Government OWNERSHIP:

Dockyard smithery built 1771, modified in the C19 and reconstructed circa 1897. Remained in use until 1987 when structural faults were discovered. Doors and windows were made weathertight in 2007, but much of the roof remains exposed; there is continued deterioration of masonry and internal joinery.

Contact: Michael Turner 020 7973 3808



Amphitheatre in grounds SITE NAME:

of Saltram House, Merafield Road, Plympton, Plymouth

DESIGNATION: Listed Building Grade II*, RPG II*

CONDITION:

occupancy: Not applicable C (New) PRIORITY:

Charity OWNERSHIP:

Late C18 Screen Wall fronting rock-cut grottos overlooking the River Plym. Surrounding rock faces have become unstable and are subject to collapse.



SITE NAME: Belmont House,

Belmont Place, Stoke, Plymouth

DESIGNATION: Listed Building Grade II*, CA

Poor CONDITION: Occupied D (D) PRIORITY:

OWNERSHIP-

Large detached stucco villa, circa 1820. Former Youth Hostel Association youth hostel. Owner has consent for modest conversion and is seeking permission for enabling development in the grounds.

Contact: Simon Ramsden 0117 975 0676

Contact: Simon Ramsden 0117 975 0676



Academy Theatre and SITE NAME:

Private

Great Western Hotel (Palace Theatre), Union Street, Stonehouse, Plymouth

DESIGNATION: Listed Building Grade II*, CA

Very bad CONDITION: occupancy: Vacant

A (C) PRIORITY-

Private OWNERSHIP:

Former variety theatre and hotel, I 898. Building gradually deteriorating. A significant building in a major regeneration area. English Heritage has offered grant aid in the past, which was not taken up. Temporary repairs undertaken in 1997. Currently in very bad condition with water penetration causing internal floors to become dangerous.

Contact: Simon Ramsden 0117 975 0676



SITE NAME:

Austin Fort and section of military road, Plymouth

DESIGNATION:	Scheduled Monument (No. 33067)	CONDITION:	Generally satisfactory
			but with significant localised problems
PRINCIPAL VULNERABILITY:	Scrub / tree growth	TREND:	Stable
OWNERSHIP:	Local Authority	CONTACT:	Phil McMahon 0117 975 0699

SITE NAME:	Efford Fort and Efford	Emplacement, Plymouth
------------	------------------------	-----------------------

DESIGNATION:	Scheduled Monument (No. 33066)	CONDITION:	Generally satisfactory
			but with significant localised problems
PRINCIPAL VULNERABILITY:	Deterioration – in need of management	TREND:	Declining
OWNERSHIP:	Private	CONTACT:	Phil McMahon 0117 975 0699

PRIORITY (FOR BUILDINGS)

- Immediate risk of further rapid deterioration or loss of fabric; no solution agreed.
- Immediate risk of further rapid deterioration or loss of fabric; solution agreed but not yet implemented.
- C Slow decay; no solution agreed.
- D Slow decay; solution agreed but not yet implemented.
- Under repair or in fair to good repair, but no user identified; or under threat of vacancy with no obvious new user (applicable only to buildings capable of beneficial use).
- Repair scheme in progress Repair scheme in progress and (where applicable) end use or user identified; functionally redundant buildings with new use agreed but not yet implemented.

NOTE:

If the priority category has changed since the 2009 register, the previous category is given in brackets.

ABBREVIATIONS

Conservation Area CA LB/LBs Conservation Area Listed Building/s National Park Registered Park and Garden Scheduled Monument/s Unitary Authority World Heritage Site NIP RPG SM/SMs UA WHS

SITE NAME:	Egg Buckland keep, Plymouth		
DESIGNATION:	Scheduled Monument (No. 33047)	CONDITION:	Generally satisfactory
			but with significant localised problems
PRINCIPAL VULNERABILITY:	Development requiring planning permission	TREND:	Unknown
OWNERSHIP:	Private	CONTACT:	Phil McMahon 0117 975 0699
SITE NAME:	Fort Stamford, Plymouth		
DESIGNATION:	Scheduled Monument (No. PY517)	CONDITION:	Generally unsatisfactory with major localised problems
PRINCIPAL VULNERABILITY:	Permitted development	TREND:	Declining
OWNERSHIP:	Private	CONTACT:	Phil McMahon 0117 975 0699
SITE NAME:	Knowle battery, Plymouth		
DESIGNATION:	Scheduled Monument (No. PY842)	CONDITION:	Generally satisfactory but with significant localised problems
PRINCIPAL VULNERABILITY:	Rain entry	TREND:	Unknown
OWNERSHIP:	Local Authority	CONTACT:	Phil McMahon 0117 975 0699
SITE NAME:	Laira Battery, Plymouth		
DESIGNATION:	Scheduled Monument (No. 33065)	CONDITION:	Generally satisfactory but with significant localised problems
PRINCIPAL VULNERABILITY:	Deterioration – in need of management	TREND:	Declining
OWNERSHIP:	Private	CONTACT:	Phil McMahon 0117 975 0699
SITE NAME:	Laira Emplacement, immediately south west o	f Laira Battery,	Plymouth
DESIGNATION:	Scheduled Monument (No. 33052)	CONDITION:	Generally unsatisfactory with major localised problems
PRINCIPAL VULNERABILITY:	Development requiring planning permission	TREND:	Declining
OWNERSHIP:	Private	CONTACT:	Phil McMahon 0117 975 0699
SITE NAME:	Plympton Priory, Plymouth		
DESIGNATION:	Scheduled Monument (No. 24847)	CONDITION:	Extensive significant problems i.e. under plough, collapse
PRINCIPAL VULNERABILITY:	Development requiring planning permission	TREND:	Declining
OWNERSHIP:	Private	CONTACT:	Phil McMahon 0117 975 0699
SITE NAME:	Stonehouse Manor wall, Plymouth		
DESIGNATION:	Scheduled Monument (No. PY 180)	CONDITION:	Generally unsatisfactory
	23.000.00 (10.01 1100)	CO. ADITION.	with major localised problems
PRINCIPAL VULNERABILITY:	Collapse	TREND:	Improving
OWNERSHIP:	Local Authority	CONTACT:	Phil McMahon 0117 975 0699
SITE NAME:	The coastal fortifications of Drake's Island, Ply	mouth	
DESIGNATION:	Scheduled Monument (No. 12614)	CONDITION:	Generally satisfactory
DESIGNATION.	Scheduled Floridificité (190, 12011)	CONDITION:	but with significant localised problems
PRINCIPAL VULNERABILITY:	Development requiring planning permission	TREND:	Declining
OWNERSHIP:	Private	CONTACT:	Phil McMahon 0117 975 0699
omandi.		CONTACT.	1 161 1611 0117 773 0077

- A Immediate risk of further rapid deterioration or loss of fabric; no solution agreed.

 B Immediate risk of further rapid deterioration or loss of fabric; solution agreed but not yet implemented.
- C Slow decay; no solution agreed.
- D Slow decay; solution agreed but not yet implemented.
- F Repair scheme in progress and (where applicable) end use or user identified; functionally redundant buildings with new use agreed but not yet implemented. E Under repair or in fair to good repair, but no user identified; or under threat of vacancy with no obvious new user (applicable only to buildings capable of beneficial use).

CA LB/LBs NP RPG SM/SMs UA WHS

SITE NAME:	Woodland fort, Plymouth		
DESIGNATION:	Scheduled Monument (No. PY843)	CONDITION:	Generally satisfactory
			but with minor localised problems
PRINCIPAL VULNERABILITY:	Deterioration – in need of management	TREND:	Improving
OWNERSHIP:	Local Authority	CONTACT:	Phil McMahon 0117 975 0699

POOLE (UA)			
SITE NAME:	Fern Barrow: a bowl barrow on Talbot Heath	n, Poole	
DESIGNATION:	Scheduled Monument (No. 29594)	CONDITION:	Generally unsatisfactory
			with major localised problems
PRINCIPAL VULNERABILITY:	Scrub / tree growth	TREND:	Declining
OWNERSHIP:	Local Authority	CONTACT:	Veryan Heal 0117 975 0717
SITE NAME:	Round barrow cemetery on Barrow Hill 150	m south west of	f Brookvale Farm, Poole
DESIGNATION:	Scheduled Monument (No. 29588)	CONDITION:	Generally unsatisfactory
			with major localised problems
PRINCIPAL VULNERABILITY:	Deterioration – in need of management	TREND:	Declining
OWNERSHIP:	Private	CONTACT:	Veryan Heal 0117 975 0717
SITE NAME:	Evening Hill, Canford Heath, Poole		
DESIGNATION:	Conservation Area	CONDITION:	Poor
VULNERABILITY:	Medium	TREND:	Expected to deteriorate
CONTACT:	Warren Lever (LA) 01202 633 331		
SITE NAME:	Haven Road, Canford Cliffs, Poole		
DESIGNATION:	Conservation Area	CONDITION:	Very bad
VULNERABILITY:	Medium	TREND:	No significant change expected
CONTACT:	Warren Lever (LA) 01202 633 331		
SITE NAME:	High Street, Town Centre, Poole		
DESIGNATION:	Conservation Area	CONDITION:	Very bad
VULNERABILITY:	Medium	TREND:	Expected to deteriorate
CONTACT:	Warren Lever (LA) 01202 633 331		,
SITE NAME:	Sandbanks, Canford Cliffs, Poole		
DESIGNATION:	Conservation Area	CONDITION:	Poor
VULNERABILITY:	Low	TREND:	Expected to deteriorate
CONTACT:	Warren Lever (LA) 01202 633 331		
SITE NAME:	The Quay, Town Centre, Poole		
DESIGNATION:	Conservation Area	CONDITION:	Poor
VULNERABILITY:	High	TREND:	Expected to show some improvement
	Warren Lever (LA) 01202 633 331		, p

- A Immediate risk of further rapid deterioration or loss of fabric; no solution agreed.

 Immediate risk of further rapid deterioration or loss of fabric; solution agreed but not yet implemented.
- C Slow decay; no solution agreed.
- D Slow decay; solution agreed but not yet implemented.
- E Under repair or in fair to good repair, but no user identified; or under threat of vacancy with no obvious new user (applicable only to buildings capable of beneficial use).

SOMERSET

MENDIP



Kilmersdon Lodges, SITE NAME: Kilmersdon

DESIGNATION: Listed Building Grade II*, RPG II*

Very bad CONDITION: OCCUPANCY: Vacant A (A) PRIORITY:

OWNERSHIP:

Private

Pair of lodges, gate piers and gates, associated with Ammerdown House, I788-94, and situated on the edge of late C18 to early C19 park. The lodges were ruinous when listed in the 1960s and their potential for reuse is limited by their size. A feasibility study has been undertaken but the scale of the project indicated was prohibitive. Discussions have commenced with estate owners but no solution yet agreed.

Contact: Jenny Chesher 0117 975 0686



SITE NAME: Boat House. Orchardleigh Estate, Orchardleigh Park, Lullington

DESIGNATION: Listed Building Grade II*, RPG II*

Very bad CONDITION: occupancy: Not applicable

PRIORITY A(A)Private OWNERSHIP:

Mid C18 temple boathouse located in the north-east corner of the lake, which is situated to the south of the house within the park. The principle of conversion to ancillary residential use to Orchardleigh House has been agreed but discussions are ongoing with the owner regarding the need for a more flexible use.

Contact: Jenny Chesher 0117 975 0686



Former Anglo-Bavarian Brewery, SITE NAME: Commercial Road, Shepton Mallet

DESIGNATION: Listed Building Grade II*

Poor

occupancy: Part occupied

C (C) PRIORITY: OWNERSHIP: Company Brewery, now warehouses, built 1864. Whilst partly occupied at ground floor level, most of the building has been vacant for many years. The condition of the building is deteriorating and suffering from water penetration in places. A feasibility study has been financed through the Shepton Mallet Historic Environment Record scheme and discussions about the beneficial use of the site are ongoing with the owners.

Contact: Jenny Chesher 0117 975 0686



Outbuilding about 30 metres SITE NAME: west of Higher Southtown Farm, Southtown Lane, West Pennard

DESIGNATION: Listed Building Grade II*

Very bad CONDITION: occupancy: Vacant A (New)

OWNERSHIP: Private

Originally early C17 timber framed cottage, now part calf shed/hay store. In very bad condition due to lack of maintenance and beneficial use for many years. Wattle and daub deteriorating, lime render coming away revealing daub and large gaps are appearing in walls. Vegetation causing significant problems to building structure.

Contact: Jenny Chesher 0117 975 0686

	LE L			
1	1			NAME OF
	San 1			
		MININ.		
E-525	ا الله عنه		POLYTING	

SITE NAME:

Round barrows south west of Cleeve's Plantation, Chewton Mendip

DESIGNATION:	Scheduled Monument (No. SO82)	CONDITION:	Generally satisfactory
			but with significant localised problems
PRINCIPAL VULNERABILITY:	Forestry	TREND:	Unknown
OWNERSHIP:	Private	CONTACT:	Robert Iles 0117 9750662

Bowl barrow 300m north east of Whitnell Corner, Emborough SITE NAME

DESIGNATION:	Scheduled Monument (No. 22916)	CONDITION:	Extensive significant problems
			i.e. under plough, collapse
PRINCIPAL VULNERABILITY:	Arable ploughing	TREND:	Declining
OWNERSHIP:	Private	CONTACT:	Robert Iles 0117 9750662

SITE NAME Drying house at The Coach House, Willow Vale, Frome

DESIGNATION:	Scheduled Monument (No. 29684)	CONDITION:	Extensive significant problems
			i.e. under plough, collapse
PRINCIPAL VULNERABILITY:	Deterioration – in need of management	TREND:	Declining
OWNERSHIP:	Private	CONTACT:	Robert Iles 0117 9750662

PRIORITY (FOR BUILDINGS)

- A Immediate risk of further rapid deterioration or loss of fabric; no solution agreed.
- Immediate risk of further rapid deterioration or loss of fabric; solution agreed but not yet implemented.
- C Slow decay; no solution agreed.
- D Slow decay; solution agreed but not yet implemented.
- Under repair or in fair to good repair, but no user identified; or under threat of vacancy with no obvious new user (applicable only to buildings capable of beneficial use).
- Repair scheme in progress Repair scheme in progress and (where applicable) end use or user identified; functionally redundant buildings with new use agreed but not yet implemented.

NOTE: If the priority category has changed since the 2009 register, the previous category is given in brackets.

ABBREVIATIONS CA LB/LBs Conservation Area Conservation Area Listed Building/s National Park Registered Park and Garden Scheduled Monument/s Unitary Authority World Heritage Site RPG SM/SMs UA WHS

SITE NAME:	Glastonbury lake village, Godney		
DESIGNATION:	Scheduled Monument (No. SO406)	CONDITION:	Generally satisfactory
			but with significant localised problems
PRINCIPAL VULNERABILITY:	Drainage/dewatering	TREND:	Declining
OWNERSHIP:	Private	CONTACT:	Robert lles 0117 9750662
SITE NAME:	Vobster Breach colliery, 890m ENE of Twe	ed Farm, Leigh-on-	Mendip
DESIGNATION:	Scheduled Monument (No. 21659)	CONDITION:	Generally unsatisfactory with major localised problems
PRINCIPAL VULNERABILITY:	Plant growth	TREND:	Declining
OWNERSHIP:	Private	CONTACT:	Robert Iles 0117 9750662
SITE NAME:	Lake villages north west of Oxenpill, Mear	e	
DESIGNATION:	Scheduled Monument (No. SO349)	CONDITION:	Extensive significant problems i.e. under plough, collapse
PRINCIPAL VULNERABILITY:	Drainage/dewatering	TREND:	Declining
OWNERSHIP:	Private	CONTACT:	Robert Iles 0117 9750662
SITE NAME:	Section of the Abbot's Way trackway, 500n	n WSW of Honeyg	ar Farm, Meare
DESIGNATION:	Scheduled Monument (No. 27990)	CONDITION:	Extensive significant problems
	,		i.e. under plough, collapse
PRINCIPAL VULNERABILITY:	Drainage/dewatering	TREND:	Declining
OWNERSHIP:	Local Authority	CONTACT:	Robert lles 0117 9750662
SITE NAME:	Sections of the Sweet Track and Post Track	c, 240m south west	t of Sunnyside Farm, Meare
DESIGNATION:	Scheduled Monument (No. 27981)	CONDITION:	Unknown
PRINCIPAL VULNERABILITY:	Drainage/dewatering	TREND:	Unknown
OWNERSHIP:	Private	CONTACT:	Robert lles 0117 9750662
SITE NAME:	Sections of the Sweet Track and Post Track	c, 250m ESE of Stat	tion House, Meare
DESIGNATION:	Scheduled Monument (No. 27980)	CONDITION:	Unknown
PRINCIPAL VULNERABILITY:	Drainage/dewatering	TREND:	Unknown
OWNERSHIP:	Private	CONTACT:	Robert Iles 0117 9750662
SITE NAME:	Timber trackway site, 700m west of Hone	ygar Farm, Meare	
DESIGNATION:	Scheduled Monument (No. 27992)	CONDITION:	Unknown
PRINCIPAL VULNERABILITY:	Drainage/dewatering	TREND:	Unknown
OWNERSHIP:	Private	CONTACT:	Robert Iles 0117 9750662
SITE NAME:	Fussell's Lower Works: an iron edge tool v	vorks, 210m south	east of Wadbury, Mells
DESIGNATION:	Scheduled Monument (No. 21695)	CONDITION:	Generally satisfactory but with significant localised problems
PRINCIPAL VULNERABILITY:	Scrub / tree growth	TREND:	Declining
OWNERSHIP:	Private	CONTACT:	Robert Iles 0117 9750662
SITE NAME:	Whatley Combe Roman villa, Nunney		
DESIGNATION:	Scheduled Monument (No. SO282)	CONDITION:	Extensive significant problems i.e. under plough, collapse
	Arable ploughing	TREND:	Declining
PRINCIPAL VULNERABILITY:	7 trable ploagring	TINLIND.	Decilining

- A Immediate risk of further rapid deterioration or loss of fabric; no solution agreed.

 B Immediate risk of further rapid deterioration or loss of fabric; solution agreed but not yet implemented.
- C Slow decay; no solution agreed.
- D Slow decay; solution agreed but not yet implemented.
- E Under repair or in fair to good repair, but no user identified; or under threat of vacancy with no obvious new user (applicable only to buildings capable of beneficial use).
- F Repair scheme in progress and (where applicable) end use or user identified; functionally redundant buildings with new use agreed but not yet implemented.

NOTE: NOTE: If the priority category has changed since the 2009 register, the previous category is given in brackets.

ABBREVIATIONS

CA LB/LBs NP RPG SM/SMs UA WHS

Conservation Area Listed Building/s National Park Registered Park and Garden Scheduled Monument/s Unitary Authority World Heritage Site


	Bowl barrow 180m south west of Yoxter Farm, Priddy		
DESIGNATION:	Scheduled Monument (No. 13931)	CONDITION:	Generally satisfactory but with significant localised problems
PRINCIPAL VULNERABILITY:	Arable ploughing	TREND:	Stable
OWNERSHIP:	Private	CONTACT:	Robert Iles 0117 9750662
SITE NAME:	Bowl barrow 250m north east of King Do	wn Farm, Priddy	
DESIGNATION:	Scheduled Monument (No. 13929)	CONDITION:	Generally satisfactory but with significant localised problems
PRINCIPAL VULNERABILITY:	Arable clipping	TREND:	Declining
OWNERSHIP:	Private	CONTACT:	Robert lles 0117 9750662
SITE NAME:	Bowl barrow 260m east of Templedown Fa	arm, Priddy	
DESIGNATION:	Scheduled Monument (No. 13936)	CONDITION:	Generally satisfactory but with significant localised problems
PRINCIPAL VULNERABILITY:	Arable ploughing	TREND:	Stable
OWNERSHIP:	Private	CONTACT:	Robert lles 0117 9750662
SITE NAME:	Bowl barrow 300m south west of Moor V	iew, Priddy	
DESIGNATION:	Scheduled Monument (No. 13830)	CONDITION:	Extensive significant problems i.e. under plough, collapse
PRINCIPAL VULNERABILITY:	Extensive animal burrowing	TREND:	Declining
OWNERSHIP:	Private	CONTACT:	Robert Iles 0117 9750662
SITE NAME:	Bowl barrow 70m north east of King Dow	vn Farm, Priddy	
DESIGNATION:	Scheduled Monument (No. 13930)	CONDITION:	Extensive significant problems i.e. under plough, collapse
PRINCIPAL VULNERABILITY:	Arable ploughing	TREND:	Declining
OWNERSHIP:	Private	CONTACT:	Robert Iles 0117 9750662
SITE NAME:	Bowl barrow 800m south of Townsend Farm, Priddy		
DESIGNATION:	Scheduled Monument (No. 13846)	CONDITION:	Generally satisfactory but with significant localised problems
			Declining
'RINCIPAL VULNERABILITY:	Extensive animal burrowing	TREND:	Decilining
	Extensive animal burrowing Private	TREND: CONTACT:	Robert Iles 0117 9750662
OWNERSHIP:	-	CONTACT:	Robert Iles 0117 9750662
OWNERSHIP: SITE NAME:	Private	CONTACT:	Robert Iles 0117 9750662 south west of Townsend Farm, Priddy Generally unsatisfactory
OWNERSHIP: ITE NAME: DESIGNATION:	Private Linear barrow cemetery comprising six bo	contact:	Robert lles 0117 9750662 south west of Townsend Farm, Priddy
OWNERSHIP: ITE NAME: DESIGNATION: PRINCIPAL VULNERABILITY:	Private Linear barrow cemetery comprising six books Scheduled Monument (No. 13844)	contact: owl barrows 510m condition:	Robert Iles 0117 9750662 south west of Townsend Farm, Priddy Generally unsatisfactory with major localised problems
OWNERSHIP: SITE NAME: DESIGNATION: PRINCIPAL VULNERABILITY: OWNERSHIP:	Private Linear barrow cemetery comprising six books Scheduled Monument (No. 13844) Extensive stock erosion	CONTACT: DWI barrows 510m CONDITION: TREND: CONTACT:	Robert Iles 0117 9750662 south west of Townsend Farm, Priddy Generally unsatisfactory with major localised problems Declining Robert Iles 0117 9750662
OWNERSHIP: SITE NAME: DESIGNATION: PRINCIPAL VULNERABILITY: OWNERSHIP: SITE NAME:	Private Linear barrow cemetery comprising six books Scheduled Monument (No. 13844) Extensive stock erosion Private World War II bombing decoy complex, and	CONTACT: DWI barrows 510m CONDITION: TREND: CONTACT:	Robert Iles 0117 9750662 south west of Townsend Farm, Priddy Generally unsatisfactory with major localised problems Declining Robert Iles 0117 9750662 ons and Beacon Batch Generally satisfactory
PRINCIPAL VULNERABILITY: OWNERSHIP: SITE NAME: DESIGNATION: PRINCIPAL VULNERABILITY: OWNERSHIP: DESIGNATION: PRINCIPAL VULNERABILITY: PRINCIPAL VULNERABILITY:	Private Linear barrow cemetery comprising six books Scheduled Monument (No. 13844) Extensive stock erosion Private World War II bombing decoy complex, and round barrow cemetery on Black Down, F	CONTACT: Devil barrows 510m CONDITION: TREND: CONTACT: ti-aircraft obstruction	Robert Iles 0117 9750662 south west of Townsend Farm, Priddy Generally unsatisfactory with major localised problems Declining Robert Iles 0117 9750662 ons and Beacon Batch

- A Immediate risk of further rapid deterioration or loss of fabric; no solution agreed.

 B Immediate risk of further rapid deterioration or loss of fabric; solution agreed but not yet implemented.
- C Slow decay; no solution agreed.
- D Slow decay; solution agreed but not yet implemented.
- E Under repair or in fair to good repair, but no user identified; or under threat of vacancy with no obvious new user (applicable only to buildings capable of beneficial use).
- F Repair scheme in progress and (where applicable) end use or user identified; functionally redundant buildings with new use agreed but not yet implemented.

	Bowl barrow 900m south west of Bristol Plain south and south west of Bristol Plain Farm, Ro		a group of round barrows
DESIGNATION:	Scheduled Monument (No. 22915)	CONDITION:	Extensive significant problems
			i.e. under plough, collapse
PRINCIPAL VULNERABILITY:	Arable ploughing	TREND:	Declining
OWNERSHIP:	Private	CONTACT:	Robert Iles 0117 9750662
SITE NAME:	Romano-British settlement on Stoke Moor, Ro	dney Stoke	
DESIGNATION:	Scheduled Monument (No. 22809)	CONDITION:	Generally unsatisfactory with major localised problems
PRINCIPAL VULNERABILITY:	Arable ploughing	TREND:	Declining
OWNERSHIP:	Private	CONTACT:	Robert Iles 0117 9750662
SITE NAME:	Hillfort on Roddenbury Hill, Selwood		
DESIGNATION:	Scheduled Monument (No. 24020)	CONDITION:	Generally satisfactory
	`		but with significant localised problems
PRINCIPAL VULNERABILITY:	Other	TREND:	Declining
OWNERSHIP:	Private	CONTACT:	Robert Iles 0117 9750662
SITE NAME: DESIGNATION:	Group of round barrows 750m north west of Scheduled Monument (No. 34870)	117 Cottage, 5	
	· · ·	CONDITION:	Extensive significant problems i.e. under plough, collapse
	Arable ploughing	TREND:	i.e. under plough, collapse Declining
PRINCIPAL VULNERABILITY: OWNERSHIP:	· · ·		i.e. under plough, collapse
OWNERSHIP:	Arable ploughing	TREND:	i.e. under plough, collapse Declining
OWNERSHIP: SITE NAME:	Arable ploughing Private	TREND:	i.e. under plough, collapse Declining
OWNERSHIP: SITE NAME:	Arable ploughing Private Marston Moat, Trudoxhill	TREND: CONTACT:	i.e. under plough, collapse Declining Robert Iles 0117 9750662
	Arable ploughing Private Marston Moat, Trudoxhill	TREND: CONTACT:	i.e. under plough, collapse Declining Robert Iles 0117 9750662 Generally unsatisfactory
OWNERSHIP: SITE NAME: DESIGNATION:	Arable ploughing Private Marston Moat, Trudoxhill Scheduled Monument (No. 29779)	TREND: CONTACT: CONDITION:	i.e. under plough, collapse Declining Robert Iles 0117 9750662 Generally unsatisfactory with major localised problems
OWNERSHIP: SITE NAME: DESIGNATION: PRINCIPAL VULNERABILITY:	Arable ploughing Private Marston Moat, Trudoxhill Scheduled Monument (No. 29779) Moderate animal burrowing	TREND: CONTACT: CONDITION: TREND: CONTACT: Landscape	i.e. under plough, collapse Declining Robert Iles 0117 9750662 Generally unsatisfactory with major localised problems Declining Robert Iles 0117 9750662 of lakes, gardens and parkland surrounding
OWNERSHIP: SITE NAME: DESIGNATION: PRINCIPAL VULNERABILITY:	Arable ploughing Private Marston Moat, Trudoxhill Scheduled Monument (No. 29779) Moderate animal burrowing Private	TREND: CONTACT: CONDITION: TREND: CONTACT: Landscape Regency vi use of main developme	i.e. under plough, collapse Declining Robert Iles 0117 9750662 Generally unsatisfactory with major localised problems Declining Robert Iles 0117 9750662 of lakes, gardens and parkland surrounding Ila. Much recent development in association with house as club-hotel. New build and ancillary ent including car park and conversion of kitcher
OWNERSHIP: SITE NAME: DESIGNATION: PRINCIPAL VULNERABILITY:	Arable ploughing Private Marston Moat, Trudoxhill Scheduled Monument (No. 29779) Moderate animal burrowing Private SITE NAME: Babington House, Kilmersdon DESIGNATION: Registered Park and Garden Grade I	TREND: CONTACT: CONDITION: TREND: CONTACT: Landscape Regency vi use of main developme garden ran maintenance	i.e. under plough, collapse Declining Robert Iles 0117 9750662 Generally unsatisfactory with major localised problems Declining Robert Iles 0117 9750662 of lakes, gardens and parkland surrounding Ila. Much recent development in association win house as club-hotel. New build and ancillary and including car park and conversion of kitcher ges. However, encouraging signs of good the e.g. cultivation of walled garden along
OWNERSHIP: SITE NAME: DESIGNATION: PRINCIPAL VULNERABILITY:	Arable ploughing Private Marston Moat, Trudoxhill Scheduled Monument (No. 29779) Moderate animal burrowing Private SITE NAME: Babington House, Kilmersdon DESIGNATION: Registered Park and Garden Grade I also 7 LBs CONDITION: Generally satisfactory	TREND: CONTACT: CONDITION: TREND: CONTACT: Landscape Regency vi use of mail developme garden range	i.e. under plough, collapse Declining Robert Iles 0117 9750662 Generally unsatisfactory with major localised problems Declining Robert Iles 0117 9750662 of lakes, gardens and parkland surrounding Ila. Much recent development in association win house as club-hotel. New build and ancillary and including car park and conversion of kitcher ges. However, encouraging signs of good the e.g. cultivation of walled garden along
OWNERSHIP: SITE NAME: DESIGNATION: PRINCIPAL VULNERABILITY:	Arable ploughing Private Marston Moat, Trudoxhill Scheduled Monument (No. 29779) Moderate animal burrowing Private SITE NAME: Babington House, Kilmersdon DESIGNATION: Registered Park and Garden Grade I also 7 LBs CONDITION: Generally satisfactory but with significant localised problem	TREND: CONTACT: CONDITION: TREND: CONTACT: Landscape Regency vi use of main developme garden ran maintenance	i.e. under plough, collapse Declining Robert Iles 0117 9750662 Generally unsatisfactory with major localised problems Declining Robert Iles 0117 9750662 of lakes, gardens and parkland surrounding Ila. Much recent development in association win house as club-hotel. New build and ancillary ant including car park and conversion of kitcher ges. However, encouraging signs of good the e.g. cultivation of walled garden along

SEDGEMOOR



Castle House, SITE NAME: Queen Street, Bridgwater

DESIGNATION: Listed Building Grade II*, CA condition: Very bad OCCUPANCY: Vacant A(A)PRIORITY: OWNERSHIP: Trust

House in early Tudor Revival style, built for William Ackerman in 1851. The building is in a precarious condition. Owned by SAVE Building Preservation Trust. English Heritage has grant-aided scaffolding and project development work. Further discussions regarding grant aid are underway and a potential end use for cultural purposes is under discussion.

Contact: Jenny Chesher 0117 975 0686

PRIORITY (FOR BUILDINGS)

- A Immediate risk of further rapid deterioration or loss of fabric; no solution agreed.

 B Immediate risk of further rapid deterioration or loss of fabric; solution agreed but not yet implemented.
- C Slow decay; no solution agreed.
- D Slow decay; solution agreed but not yet implemented.
- E Under repair or in fair to good repair, but no user identified; or under threat of vacancy with no obvious new user (applicable only to buildings capable of beneficial use).
- F Repair scheme in progress and (where applicable) end use or user identified; functionally redundant buildings with new use agreed but not yet implemented.

NOTE: If the priority category has changed since the 2009 register, the previous category is given in brackets.

ABBREVIATIONS

	SITE NAME:	Westonzoyland Pumping Station, Westonzoyland	the Westor	bumping station (early C19) now preserved by nzoyland Engine Trust. The first pumping station to lift floodwater from the Somerset Levels and
	DESIGNATION:	Listed Building Grade II*		I the only one to survive with the steam engine g and the buildings intact. Much work has been
	CONDITION:	Poor	done but s	ome of the buildings still require attention.
	OCCUPANCY:	Not applicable		
	PRIORITY:	C (C)		
	OWNERSHIP:	Trust	Contact: Bu	usiness Manager 0117 975 0700
SITE NAME:	Bronze Ag	ge and Iron Age trackways 600m nor	th east of Nor	thbrook Farm,Ashcott
DESIGNATION:	Scheduled	Monument (No. 27986)	CONDITION:	Extensive significant problems i.e. under plough, collapse
PRINCIPAL VULNERABILITY:	Drainage/	dewatering	TREND:	Declining
OWNERSHIP:	Private	de water in g	CONTACT:	Robert Iles 0117 9750662
OWNERSHIF.	Tivate		CONTACT.	Nobel tiles 0117 7730002
SITE NAME:	Horsey m	edieval settlement immediately nort	h of Board's Fa	rm, Bridgwater Without
DESIGNATION:	Scheduled	Monument (No. 33729)	CONDITION:	Extensive significant problems
	Scheduled	(10.33727)	CONDITION.	i.e. under plough, collapse
PRINCIPAL VULNERABILITY:	Arable plo	pughing	TREND:	Declining
OWNERSHIP:	Private		CONTACT:	Robert Iles 0117 9750662
SITE NAME:	Timber tr	rackways 850m east of Catcott Burtle	e Farm, Burtle	
DESIGNATION:	Scheduled	l Monument (No. 27991)	CONDITION:	Unknown
PRINCIPAL VULNERABILITY:	Drainage/	dewatering	TREND:	Unknown
OWNERSHIP:	Private		CONTACT:	Robert Iles 0117 9750662
SITE NAME:	Bowl barr	row 300m north east of Tyning's Farn	n, Cheddar	
DESIGNATION:	Scheduled	l Monument (No. 13876)	CONDITION:	Extensive significant problems i.e. under plough, collapse
PRINCIPAL VULNERABILITY:	Arable plo	oughing	TREND:	Declining
OWNERSHIP:	Private		CONTACT:	Robert lles 0117 9750662
SITE NAME:		ar II anti-aircraft rocket battery and I th east of Ashridge Farm, Cheddar	bombing decoy	control building
DESIGNATION:	Scheduled	Monument (No. 33063)	CONDITION:	Generally unsatisfactory with major localised problems
PRINCIPAL VULNERABILITY:	Permitted	development	TREND:	Declining
OWNERSHIP:	Private		CONTACT:	Robert lles 0117 9750662
SITE NAME:	Bronze As	ge and Iron Age timber trackways, 70	00m north west	t of Coddice Gate Farm. Shadwick
DESIGNATION:		Monument (No. 27989)	CONDITION:	Unknown
PRINCIPAL VULNERABILITY:		dewatering	TREND:	Unknown Robert Iles 0117 9750662
OWNERSHIP:	Private		CONTACT:	Nober Ciles 011/ 9/30662
SITE NAME:		of the Sweet Track, the Post Track and th east of Moorgate Farm, Shapwick		mains
DESIGNATION:	Scheduled	Monument (No. 27978)	CONDITION:	Generally satisfactory but with minor localised problems
PRINCIPAL VULNERABILITY:	Drainage/	dewatering	TREND:	Declining
OWNERSHIP:	Private		CONTACT:	Robert Iles 0117 9750662

- A Immediate risk of further rapid deterioration or loss of fabric; no solution agreed.

 B Immediate risk of further rapid deterioration or loss of fabric; solution agreed but not yet implemented.
- C Slow decay; no solution agreed.
- D Slow decay; solution agreed but not yet implemented.
- E Under repair or in fair to good repair, but no user identified; or under threat of vacancy with no obvious new user (applicable only to buildings capable of beneficial use).
- F Repair scheme in progress and (where applicable) end use or user identified; functionally redundant buildings with new use agreed but not yet implemented.

NOTE: NOTE: If the priority category has changed since the 2009 register, the previous category is given in brackets.

ABBREVIATIONS

SITE NAME:	Prehistoric timber trackways, 670m SSE of Parchey Bridge, Stawell		
DESIGNATION:	Scheduled Monument (No. 27987)	CONDITION:	Unknown
PRINCIPAL VULNERABILITY:	Drainage/dewatering	TREND:	Unknown
OWNERSHIP:	Government or Agency	CONTACT:	Robert Iles 0117 9750662
SITE NAME:	Alstone lake settlement site, West Huntspill		
SITE NAME: DESIGNATION:	Alstone lake settlement site, West Huntspill Scheduled Monument (No. 10504)	CONDITION:	Unknown
	<u>'</u>	CONDITION: TREND:	Unknown Unknown



SITE NAME: Halswell Park, Goathurst

DESIGNATION: Registered Park and Garden Grade II,

also 17 LBs

CONDITION: Extensive significant problems

VULNERABILITY: Medium
TREND: Stable

OWNERSHIP: Mixed, multiple owners

An C18 landscape park. Local preservation trusts have instigated the restoration and maintenance of two important garden buildings. Other structures are still at risk. The main house is run as a commercial venue. The majority of the park is under intensive cultivation. The centrepiece of the design, Mill Wood, is largely denuded of trees and the structures within it are in a very poor state of repair.

Contact: Kim Auston 0117 975 0696

SOUTH SOMERSET



SITE NAME: The Grotto at Jordans, NGR ST 3388 1601, Ashill

DESIGNATION: Listed Building Grade II*

CONDITION: Poor

occupancy: Not applicable

PRIORITY: C (New)

OWNERSHIP: Private

Early C19 grotto within a designed landscape whose principle house was demolished in the mid C20. The thatched roof is in a poor state of repair and the building has been subject to vandalism. The owners are currently in discussion regarding possible sources of grant aid.

Contact: Jenny Chesher 0117 975 0686



SITE NAME: Manning chest tomb, churchyard of St John the Baptist,

Charcroft Hill, Brewham
DESIGNATION: Listed Building Grade II*

CONDITION: Very bad

OCCUPANCY: Not applicable

PRIORITY: A (A)

ownership: Religious organisation

Chest tomb dated 1618 commemorating William and Margaret Manning. Partially collapsed, surface decay of Doulting Stone carving, invasive vegetation growth.





Dovecote about 370 metres south of Bruton Church, Park Wall, Bruton

DESIGNATION: Listed Building Grade II*, SM, CA

CONDITION: Poor

occupancy: Not applicable

PRIORITY: C (New)

OWNERSHIP: Charity

This three storey square tower is situated just south of Bruton, probably within precinct of Bruton Priory. It may have been a late priory structure or a prospect tower of the Berkeley family who lived at the Bruton Priory. It was later crudely converted for use as a dovecote and survives as a roofless ruin. In need of repair, consolidation and protection from vandalism.

Contact: Rob Iles 0117 975 0662



SITE NAME: The Towers, Redlynch,

Bruton

DESIGNATION: Listed Building Grade II*

condition: Poor

occupancy: Not applicable

priority: C (C)

ownership: Private

Late C18 monumental gateway in Gothic style. This gateway is now 'redundant' as the main farm access has been diverted via a new entrance. Underpinning has been carried out but comprehensive repairs to the building are still awaited.

Contact: Jenny Chesher 0117 975 0686

PRIORITY (FOR BUILDINGS)

- A Immediate risk of further rapid deterioration or loss of fabric; no solution agreed.
- B Immediate risk of further rapid deterioration or loss of fabric; solution agreed but not yet implemented.
- C Slow decay; no solution agreed.
- D Slow decay; solution agreed but not yet implemented.
- E Under repair or in fair to good repair, but no user identified; or under threat of vacancy with no obvious new user (applicable only to buildings capable of beneficial use).
- Repair scheme in progress and (where applicable) end use or user identified; functionally redundant buildings with new use agreed but not yet implemented.

NOTE:

If the priority category has changed since the 2009 register, the previous category is given in brackets.

ABBREVIATIONS

CA Conservation Area
LB/LBs Listed Building/s
NP National Park
RPG Registered Park and Garden
SM/SMs Scheduled Monument/s
UA Unitary Authority
WHS World Heritage Site



Cosenes monument, SITE NAME: Church of All Saints,

Church Street, Castle Cary

DESIGNATION: Listed Building Grade II*, CA

Very bad CONDITION: Not applicable OCCUPANCY:

PRIORITY

A (B) Religious organisation OWNERSHIP:

Late C16 monument. Rusting iron cramps have caused serious damage and threaten further loss of stone.

Contact: Jenny Chesher 0117 975 0686



SITE NAME: Top mill building, Higher Flax Mills, Torbay Road, Castle Cary

DESIGNATION: Listed Building Grade II*, CA

Poor CONDITION: Vacant B (B) PRIORITY: Private OWNERSHIP:

This mid C19 former mill has been empty for several years. Planning permission and listed building consent have been granted for two live-work units. The building has been on the market for over a year and there have been a number of prospective purchasers in discussion with the planning authority.

Contact: Jenny Chesher 0117 975 0686



Waterloo House SITE NAME:

and I3A Fore Street, Chard, Chard Town

DESIGNATION: Listed Building Grade I

CONDITION: Poor

occupancy: Part occupied C (New) PRIORITY: Company

Late C16/early C17 group of shops/offices, houses and and Manor Court House, 7A, 7B, 9, 11, 13 flats with two prominent projecting two and three storey porches. Partly occupied with consent for conversion to part of building granted but not yet implemented. No solution agreed to some other upper floor areas or first floor Courtroom. Retail premises part is un-let.

Contact: Jenny Chesher 0117 975 0686



Thorne chest tomb,

churchyard of Church of St Lawrence, overgrown by ivy.

Cucklington

DESIGNATION: Listed Building Grade II*

CONDITION: Poor

occupancy: Not applicable

C (B) PRIORITY-

Religious organisation OWNERSHIP:

Early C17 chest tomb, partially collapsed and heavily



Madey Mill, SITE NAME:

> East Street, Martock

DESIGNATION: Listed Building Grade II

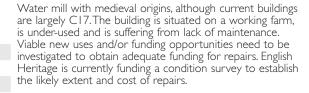
CONDITION:

occupancy: Part occupied

C(C)PRIORITY

OWNERSHIP: Private Contact: Jenny Chesher 0117 975 0686

Contact: Jenny Chesher 0117 975 0686





SITE NAME:

Prankerd chest tomb in churchyard 7m south east of south door, St John the Evangelist, Bathwell Lane, Milborne Port

DESIGNATION: Listed Building Grade II*, CA

Poor CONDITION:

Not applicable OCCUPANCY:

PRIORITY: B (B)

OWNERSHIP: Religious organisation

Early C17 chest tomb. Subsidence at the northern end is causing structural instability. Rusting iron cramps threaten further damage. Surface deterioration of the south panel threatens further loss of the inscription.

Contact: Jenny Chesher 0117 975 0686

PRIORITY (FOR BUILDINGS)

- Immediate risk of further rapid deterioration or loss of fabric; no solution agreed.
- Immediate risk of further rapid deterioration or loss of fabric; solution agreed but not yet implemented.
- C Slow decay; no solution agreed.
- D Slow decay; solution agreed but not yet implemented.
- Under repair or in fair to good repair, but no user identified; or under threat of vacancy with no obvious new user (applicable only to buildings capable of beneficial use).
- Repair scheme in progress Repair scheme in progress and (where applicable) end use or user identified; functionally redundant buildings with new use agreed but not yet implemented.

NOTE:

If the priority category has changed since the 2009 register, the previous category is given in brackets.

ABBREVIATIONS

Conservation Area CA LB/LBs Conservation Area Listed Building/s National Park Registered Park and Garden Scheduled Monument/s Unitary Authority World Heritage Site NIP RPG SM/SMs UA WHS



Secular college at Parsonage Farm, SITE NAME: Stoke Sub Hamdon

DESIGNATION: Listed Building Grade II, SM, CA

condition: Poor OCCUPANCY: Vacant PRIORITY: C (New) Charity OWNERSHIP:

Attached to this chantry college is a group of medieval and C16 farm buildings most of which are in poor condition and unroofed.

Contact: Rob Iles 0117 975 0662



Two monuments in churchyard, approx 6 and 8 metres S of S transept, St Mary the Virgin, East Stoke, Stoke Sub Hamdon

Mid C17 monument. Subsidence has resulted in rising damp threatening the inscriptions, through increased salt crystallisation in the ledger slabs.

DESIGNATION: Listed Building Grade II*, CA

Poor CONDITION:

occupancy: Not applicable

A (B) PRIORITY:

Religious organisation OWNERSHIP:

Contact: Jenny Chesher 0117 975 0686



The former Ropewalk, 75 metres SITE NAME: north east of Millbrook House, High Street, West Coker

DESIGNATION: Listed Building Grade II* Very bad CONDITION:

Vacant OCCUPANCY: PRIORITY-A(A)OWNERSHIP:

Former twine works, now store and workshop. Late C19, with C20 alterations and extensions. Following compulsory purchase of the site by the District Council a lease has been taken on the building by the Industrial Building Preservation Trust. A grant has been given by English Heritage for urgent repairs and supporting scaffolding has been erected whilst funding applications for its long-term use are prepared.

Contact: Jenny Chesher 0117 975 0686



Balsam House, SITE NAME: Common Road, Wincanton

Private

DESIGNATION: Listed Building Grade II*

CONDITION: Poor OCCUPANCY: Occupied F (C) PRIORITY

OWNERSHIP-

House dating from late C16 or early C17. Following refusal of permission for subdivision of the house at appeal, it has been sold to new owners who have commenced renovations and intend to occupy it as a family home.

Contact: Jenny Chesher 0117 975 0686

COUNTY OF THE PARTY OF

SITE NAME:

Roman house south of Fair View House, Curry Rivel

	,		
DESIGNATION:	Scheduled Monument (No. SO278)	CONDITION:	Extensive significant problems
			i.e. under plough, collapse
PRINCIPAL VULNERABILITY:	Arable ploughing	TREND:	Declining
OWNERSHIP:	Private	CONTACT:	Robert Iles 0117 9750662

SITE NAME:	Roma	n villa nor	th of Dun	nock's Lane	Fast	Coker

DESIGNATION:	Scheduled Monument (No. SO279)	CONDITION:	Generally satisfactory
			but with minor localised problems
PRINCIPAL VULNERABILITY:	Development requiring planning permission	TREND:	Declining
OWNERSHIP:	Private	CONTACT:	Robert Iles 0117 9750662

Low Ham Roman villa, High Ham SITE NAME:

DESIGNATION:	Scheduled Monument (No. SO213)	CONDITION:	Generally unsatisfactory
			with major localised problems
PRINCIPAL VULNERABILITY:	Extensive animal burrowing	TREND:	Declining
OWNERSHIP:	Private	CONTACT:	Robert Iles 0117 9750662

PRIORITY (FOR BUILDINGS)

- Immediate risk of further rapid deterioration or loss of fabric; no solution agreed.
- Immediate risk of further rapid deterioration or loss of fabric; solution agreed but not yet implemented.
- C Slow decay; no solution agreed.
- D Slow decay; solution agreed but not yet implemented.
- Under repair or in fair to good repair, but no user identified; or under threat of vacancy with no obvious new user (applicable only to buildings capable of beneficial use).
- Repair scheme in progress Repair scheme in progress and (where applicable) end use or user identified; functionally redundant buildings with new use agreed but not yet implemented.

NOTE:

If the priority category has changed since the 2009 register, the previous category is given in brackets.

ABBREVIATIONS

CA LB/LBs Conservation Area Conservation Area Listed Building/s National Park Registered Park and Garden Scheduled Monument/s Unitary Authority World Heritage Site NIP RPG SM/SMs UA WHS

ITE NAME:	Pill Bridge, Ilchester		
DESIGNATION:	Scheduled Monument (No. SO186)	CONDITION:	Generally satisfactory
			but with significant localised problems
PRINCIPAL VULNERABILITY:	Deterioration – in need of management	TREND:	Declining
OWNERSHIP:	Local Authority	CONTACT:	Robert Iles 0117 9750662
SITE NAME:	Roman villa north of Stowey Hill, Pitney		
DESIGNATION:	Scheduled Monument (No. SO275)	CONDITION:	Extensive significant problems
	,		i.e. under plough, collapse
PRINCIPAL VULNERABILITY:	Arable ploughing	TREND:	Declining
OWNERSHIP:	Private	CONTACT:	Robert Iles 0117 9750662
SITE NAME:	Melbury Roman villa, Somerton		
DESIGNATION:	Scheduled Monument (No. SO232)	CONDITION:	Extensive significant problems
	,		i.e. under plough, collapse
PRINCIPAL VULNERABILITY:	Arable clipping	TREND:	Declining
OWNERSHIP:	Private	CONTACT:	Robert Iles 0117 9750662
SITE NAME:	Large multivallate hillfort and associated ear	thworks at South	n Cadbury, South Cadbury
DESIGNATION:	Scheduled Monument (No. 22904)	CONDITION:	Generally satisfactory
	,		but with significant localised problems
PRINCIPAL VULNERABILITY:	Scrub / tree growth	TREND:	Stable
OWNERSHIP:	Private	CONTACT:	Robert Iles 0117 9750662
SITE NAME:	Chessels Roman villa, West Coker		
DESIGNATION:	Scheduled Monument (No. SO280)	CONDITION:	Extensive significant problems
	· ·		i.e. under plough, collapse
PRINCIPAL VULNERABILITY:	Arable ploughing	TREND:	Declining
OWNERSHIP:	Private	CONTACT:	Robert Iles 0117 9750662
elle.	SITE NAME: Redlynch Park	Formerly th	ne principal seat of the earls of lichester



SITE NAME: Redlynch Park, Bruton

DESIGNATION: Registered Park and Garden Grade II, also 9 LBs

Extensive significant problems

VULNERABILITY: Medium Stable TRENID:

Private, multiple owners OWNERSHIP:

Formerly the principal seat of the earls of Ilchester, Redlynch is a large landscape park near Wincanton. The main house has gone and the stables and ancillary buildings are now in multiple ownership. The majority of the parkland planting has disappeared, boundary walls and estate railings are in a poor state and there are ongoing development pressures. A surviving gatehouse is a building at risk.

Contact: Kim Auston 0117 975 0696



Cricket House, Cricket St Thomas SITE NAME: DESIGNATION: Registered Park and Garden Grade II*, also 8 LBs condition: Generally satisfactory but with significant localised problems

VULNERABILITY: High

Stable TREND:

OWNERSHIP: Mixed, multiple owners

C18 landscape park and pleasure grounds surrounding listed mansion, partly by Soane. Heavy pressure for development from safari park, large hotel and farm diversification. However, parts of the park restored through the Environmental Stewardship Scheme.

Contact: Kim Auston 0117 975 0696

PRIORITY (FOR BUILDINGS)

- A Immediate risk of further rapid deterioration or loss of fabric; no solution agreed.
- Immediate risk of further rapid deterioration or loss of fabric; solution agreed but not yet implemented.
- C Slow decay; no solution agreed.
- D Slow decay; solution agreed but not yet implemented.
- Under repair or in fair to good repair, but no user identified; or under threat of vacancy with no obvious new user (applicable only to buildings capable of beneficial use).
- Repair scheme in progress Repair scheme in progress and (where applicable) end use or user identified; functionally redundant buildings with new use agreed but not yet implemented.

If the priority category has changed since the 2009 register, the previous category is given in brackets.

ABBREVIATIONS

CA LB/LBs NP Conservation Area Conservation Area Listed Building/s National Park Registered Park and Garden Scheduled Monument/s Unitary Authority World Heritage Site NP RPG SM/SMs UA WHS



SITE NAME: Hazlegrove House, Queen Camel

DESIGNATION: Registered Park and Garden Grade II,

also 3 LBs

CONDITION: Generally satisfactory

but with minor localised problems

VULNERABILITY: Medium
TREND: Stable

OWNERSHIP: Mixed, multiple owners

C18 landscape park with formal garden in front of house. Avenues and veteran parkland trees survive, with some replanting. Area close to house subject to development for a range of school facilities. Sports pitches encroaching into parkland. Park bisected by main road in 1980s, severing lodge and drive.

Contact: Kim Auston 0117 975 0696

DESIGNATION: Conservation Area CONDITION: Very bad VULNERABILITY: Medium TREND: No significant change expected CONTACT: Adron Duckworth (LA) 01935 462595 SITE NAME: Henstridge DESIGNATION: Conservation Area CONDITION: Very bad VULNERABILITY: Medium TREND: No significant change expected CONTACT: Adron Duckworth (LA) 01935 462595 SITE NAME: Ilchester DESIGNATION: Conservation Area CONDITION: Very bad VULNERABILITY: Medium TREND: No significant change expected CONTACT: Adron Duckworth (LA) 01935 462595 SITE NAME: Medium TREND: No significant change expected CONTACT: Adron Duckworth (LA) 01935 462595 SITE NAME: Misterton DESIGNATION: Conservation Area CONDITION: At risk VULNERABILITY: Unknown TREND: Deteriorating CONTACT: Gree Venn (LA) 01935 462595				
VULNERABILITY: Medium CONTACT: Medium TREND: No significant change expected SITE NAME: Henstridge DESIGNATION: Conservation Area VULNERABILITY: Medium TREND: No significant change expected CONTACT: Adron Duckworth (LA) 01935 462595 SITE NAME: Ilchester DESIGNATION: Conservation Area VULNERABILITY: Medium TREND: No significant change expected VULNERABILITY: Medium TREND: No significant change expected VULNERABILITY: Medium TREND: No significant change expected SITE NAME: Misterton DESIGNATION: Conservation Area VULNERABILITY: Misterton DESIGNATION: Conservation Area VULNERABILITY: Unknown TREND: Deteriorating	SITE NAME:	Donyatt		
CONTACT: Adron Duckworth (LA) 01935 462595 SITE NAME: Henstridge DESIGNATION: Conservation Area CONDITION: Very bad VULNERABILITY: Medium TREND: No significant change expected CONTACT: Adron Duckworth (LA) 01935 462595 SITE NAME: Ilchester DESIGNATION: Conservation Area CONDITION: Very bad VULNERABILITY: Medium TREND: No significant change expected CONTACT: Adron Duckworth (LA) 01935 462595 SITE NAME: Misterton DESIGNATION: Conservation Area CONDITION: At risk VULNERABILITY: Unknown TREND: Deteriorating	DESIGNATION:	Conservation Area	CONDITION:	Very bad
SITE NAME: Henstridge DESIGNATION: Conservation Area condition: Very bad VULNERABILITY: Medium TREND: No significant change expected CONTACT: Adron Duckworth (LA) 01935 462595 SITE NAME: IIchester DESIGNATION: Conservation Area condition: Very bad VULNERABILITY: Medium TREND: No significant change expected CONTACT: Adron Duckworth (LA) 01935 462595 SITE NAME: Misterton DESIGNATION: Conservation Area condition: At risk VULNERABILITY: Unknown TREND: Deteriorating	VULNERABILITY:	Medium	TREND:	No significant change expected
DESIGNATION: Conservation Area condition: Very bad VULNERABILITY: Medium TREND: No significant change expected CONTACT: Adron Duckworth (LA) 01935 462595 SITE NAME: IIchester DESIGNATION: Conservation Area condition: Very bad VULNERABILITY: Medium TREND: No significant change expected CONTACT: Adron Duckworth (LA) 01935 462595 SITE NAME: Misterton DESIGNATION: Conservation Area condition: At risk VULNERABILITY: Unknown TREND: Deteriorating	CONTACT:	Adron Duckworth (LA) 01935 462595		
DESIGNATION: Conservation Area condition: Very bad VULNERABILITY: Medium TREND: No significant change expected CONTACT: Adron Duckworth (LA) 01935 462595 SITE NAME: IIchester DESIGNATION: Conservation Area condition: Very bad VULNERABILITY: Medium TREND: No significant change expected CONTACT: Adron Duckworth (LA) 01935 462595 SITE NAME: Misterton DESIGNATION: Conservation Area condition: At risk VULNERABILITY: Unknown TREND: Deteriorating				
VULNERABILITY: Medium CONTACT: Adron Duckworth (LA) 01935 462595 SITE NAME: IIchester DESIGNATION: Conservation Area CONDITION: Very bad VULNERABILITY: Medium TREND: No significant change expected CONTACT: Adron Duckworth (LA) 01935 462595 SITE NAME: Misterton DESIGNATION: Conservation Area CONDITION: At risk VULNERABILITY: Unknown TREND: Deteriorating	SITE NAME:	Henstridge		
SITE NAME: IIchester DESIGNATION: Conservation Area CONDITION: Very bad VULNERABILITY: Medium TREND: No significant change expected CONTACT: Adron Duckworth (LA) 01935 462595 SITE NAME: Misterton DESIGNATION: Conservation Area CONDITION: At risk VULNERABILITY: Unknown TREND: Deteriorating	DESIGNATION:	Conservation Area	CONDITION:	Very bad
SITE NAME: Ilchester DESIGNATION: Conservation Area CONDITION: Very bad VULNERABILITY: Medium TREND: No significant change expected CONTACT: Adron Duckworth (LA) 01935 462595 SITE NAME: Misterton DESIGNATION: Conservation Area CONDITION: At risk VULNERABILITY: Unknown TREND: Deteriorating	VULNERABILITY:	Medium	TREND:	No significant change expected
DESIGNATION: Conservation Area condition: Very bad VULNERABILITY: Medium TREND: No significant change expected CONTACT: Adron Duckworth (LA) 01935 462595 SITE NAME: Misterton DESIGNATION: Conservation Area condition: At risk VULNERABILITY: Unknown TREND: Deteriorating	CONTACT:	Adron Duckworth (LA) 01935 462595		
DESIGNATION: Conservation Area condition: Very bad VULNERABILITY: Medium TREND: No significant change expected CONTACT: Adron Duckworth (LA) 01935 462595 SITE NAME: Misterton DESIGNATION: Conservation Area condition: At risk VULNERABILITY: Unknown TREND: Deteriorating				
VULNERABILITY: Medium TREND: No significant change expected CONTACT: Adron Duckworth (LA) 01935 462595 SITE NAME: Misterton DESIGNATION: Conservation Area CONDITION: At risk VULNERABILITY: Unknown TREND: Deteriorating	SITE NAME:	llchester		
SITE NAME: Misterton DESIGNATION: Conservation Area condition: At risk vulnerability: Unknown Trend: Deteriorating	DESIGNATION:	Conservation Area	CONDITION:	Very bad
SITE NAME: Misterton DESIGNATION: Conservation Area CONDITION: At risk VULNERABILITY: Unknown TREND: Deteriorating	VULNERABILITY:	Medium	TREND:	No significant change expected
DESIGNATION: Conservation Area condition: At risk vulnerability: Unknown trend: Deteriorating	CONTACT:	Adron Duckworth (LA) 01935 462595		
DESIGNATION: Conservation Area condition: At risk vulnerability: Unknown trend: Deteriorating				
VULNERABILITY: Unknown TREND: Deteriorating	SITE NAME:	Misterton		
·	DESIGNATION:	Conservation Area	CONDITION:	At risk
CONTACT: Greg Venn (LA) 0.1935 462595	VULNERABILITY:	Unknown	TREND:	Deteriorating
5. 5g ve.iii (2. ly 01/35 1525/5	CONTACT:	Greg Venn (LA) 01935 462595		

TAUNTON DEANE



SITE NAME: Sandhill Park,
Bishops Lydeard

DESIGNATION: Listed Building Grade II*

CONDITION: Fair

OCCUPANCY: Vacant

PRIORITY: D (D)

OWNERSHIP: Private

Country house, circa 1720. Later used as a hospital, now unoccupied. A new use is required for the house and associated outbuildings. A revised application for conversion of the house to apartments and the construction of enabling development in its grounds has now been approved but work has not yet commenced. The property is now being marketed by Knight Frank.

Contact: Jenny Chesher 0117 975 0686

SITE NAME: Gatehouse at Cothelstone Manor, Cothelstone

DESIGNATION: Listed Building Grade I, CA, RPG II CONDITION: Poor

occupancy: Not applicable

ownership: Private

PRIORITY: D (D)

A mid C16 gatehouse. Part of a much larger estate. Urgent holding repairs undertaken. Consent has been granted for use as holiday let with associated repairs, but this has not yet been implemented. The owners have contacted English Heritage regarding potential grant aid.

Contact: Jenny Chesher 0117 975 0686

PRIORITY (FOR BUILDINGS)

- A Immediate risk of further rapid deterioration or loss of fabric; no solution agreed.
- B Immediate risk of further rapid deterioration or loss of fabric; solution agreed but not yet implemented.
- C Slow decay; no solution agreed.
- D Slow decay; solution agreed but not yet implemented.
- E Under repair or in fair to good repair, but no user identified; or under threat of vacancy with no obvious new user (applicable only to buildings capable of beneficial use).
- F Repair scheme in progress and (where applicable) end use or user identified; functionally redundant buildings with new use agreed but not yet implemented.

NOTE:

If the priority category has changed since the 2009 register, the previous category is given in brackets.

ABBREVIATIONS

CA Conservation Area
LB/LBs Listed Building/s
NP National Park
RPG Registered Park and Garden
SM/SMs Scheduled Monument/s
UA unitary Authority
WHS World Heritage Site



Cloth finishing works at Tone Mills, SITE NAME: north range, Langford Budville

DESIGNATION: Listed Building Grade II* Poor CONDITION:

Not applicable OCCUPANCY: A(C)

OWNERSHIP: Private

OWNERSHIP:

Private

A near-complete example of a C19 cloth dyeing and finishing works which developed between c1830 and c1920. An application for new development is being prepared for adjoining grease works site with the intention of facilitating the transfer of ownership to a dedicated building preservation trust which is currently investigating options. The LPA has recently served an UWN on part of the building with EH grant aid.

Contact: Jenny Chesher 0117 975 0686



SITE NAME:

SITE NAME:	lonedale Mills (west complex), Wellington
DESIGNATION:	Listed Building Grade II*
CONDITION:	Poor
OCCUPANCY:	Part occupied
PRIORITY:	A (C)

Western complex of an integrated multi-component wool textile factory, now in partial use as small industrial estate. Consent granted for mixed use redevelopment of the complex. Works halted on site in 2008 leaving some buildings in a very vulnerable condition. The site was taken into receivership and a meeting has been held between the Administrator, TDBC and EH to establish way forward but no solution agreed.

Contact: Jenny Chesher 0117 975 0686

Two groups of World War II pillboxes in the north eastern and north western sectors
of the former airfield of RAF Culmhead.Trickey Warren. Churchstanton

DESIGNATION:	Scheduled Monument (No. 33030)	CONDITION:	Generally satisfactory but with significant localised problems
PRINCIPAL VULNERABILITY:	Deterioration – in need of management	TREND:	Declining
OWNERSHIP:	Private	CONTACT:	Robert Iles 0117 9750662

Two World War II air traffic control buildings, 620m west and 560m WSW of Whitewall Corner, SITE NAME: on the former airfield of RAF Culmhead, Trickey Warren, Churchstanton

DESIGNATION:	Scheduled Monument (No. 33029)	CONDITION:	Generally unsatisfactory
			with major localised problems
PRINCIPAL VULNERABILITY:	Deterioration – in need of management	TREND:	Declining
OWNERSHIP:	Private	CONTACT:	Robert Iles 0117 9750662

World War II fighter pens and other airfield remains and defences of the former airfield of RAF Culmhead, SITE NAME: at Trickey Warren Farm, Churchstanton

DESIGNATION:	Scheduled Monument (No. 33028)	CONDITION:	Generally unsatisfactory
			with major localised problems
PRINCIPAL VULNERABILITY:	Deterioration – in need of management	TREND:	Declining
OWNERSHIP:	Private	CONTACT:	Robert Iles 0117 9750662

Norton Camp large univallate hillfort, Norton Fitzwarren

DESIGNATION:	Scheduled Monument (No. 24022)	CONDITION:	Extensive significant problems
			i.e. under plough, collapse
PRINCIPAL VULNERABILITY:	Arable ploughing	TREND:	Stable
OWNERSHIP:	Private	CONTACT:	Robert Iles 0117 9750662

Camp south of Manor Farm, Wiveliscombe

DESIGNATION:	Scheduled Monument (No. SO329)	CONDITION:	Extensive significant problems
			i.e. under plough, collapse
PRINCIPAL VULNERABILITY:	Arable ploughing	TREND:	Declining
OWNERSHIP:	Private	CONTACT:	Robert Iles 0117 9750662

PRIORITY (FOR BUILDINGS)

- Immediate risk of further rapid deterioration or loss of fabric; no solution agreed.
- Immediate risk of further rapid deterioration or loss of fabric; solution agreed but not yet implemented.
- C Slow decay; no solution agreed.
- D Slow decay; solution agreed but not yet implemented.
- Under repair or in fair to good repair, but no user identified; or under threat of vacancy with no obvious new user (applicable only to buildings capable of beneficial use).
- Repair scheme in progress Repair scheme in progress and (where applicable) end use or user identified; functionally redundant buildings with new use agreed but not yet implemented.

NOTE: If the priority category has changed since the 2009 register, the previous category is given in brackets.

ABBREVIATIONS

CA LB/LBs RPG SM/SMs UA WHS

WEST SOMERSET



Remains of Chantry at Kilve, SITE NAME:

Sea Lane, Kilve

DESIGNATION: Listed Building Grade II*, SM

condition: Very bad occupancy: Not applicable

A (A) PRIORITY: Private OWNERSHIP:

Early C14, with later medieval additions. Formerly believed to be the remains of collegiate dwelling of chantry priests, a recent English Heritage survey has shown that the ruins are part of an important manorial complex. Emergency repairs are still awaited.

Contact: Rob Iles 0117 975 0662

SITE NAME:	Clatworthy hillfort, Clatworthy		
DESIGNATION:	Scheduled Monument (No. SO435)	CONDITION:	Generally satisfactory
			but with significant localised problems
PRINCIPAL VULNERABILITY:	Scrub / tree growth	TREND:	Declining
OWNERSHIP:	Private	CONTACT:	Robert lles 0117 9750662
SITE NAME:	Four cairns on Hurley Beacon, Crowcomb	e	
DESIGNATION:	Scheduled Monument (No. 32184)	CONDITION:	Generally satisfactory
			but with significant localised problems
PRINCIPAL VULNERABILITY:	Other	TREND:	Declining
OWNERSHIP:	Private	CONTACT:	Robert Iles 0117 9750662
SITE NAME:	Cow Castle, Exmoor		
DESIGNATION:	Scheduled Monument (No. SO341)	CONDITION:	Generally satisfactory
DESIGNATION.	Scheduled Floridificite (140, 30311)	CONDITION:	but with significant localised problems
PRINCIPAL VULNERABILITY:	Scrub / tree growth	TREND:	Declining
OWNERSHIP:	Private	CONTACT:	Robert Iles 0117 9750662
OVVINERSHIF.	Titvate	CONTACT.	1000ct 1103 0117 7730002
SITE NAME:	Entrenchment on Heydon Hill, Huish Char	mpflower	
DESIGNATION:	Scheduled Monument (No. SO254)	CONDITION:	Generally satisfactory
			but with significant localised problems
PRINCIPAL VULNERABILITY:	Arable ploughing	TREND:	Declining
OWNERSHIP:	Private	CONTACT:	Robert Iles 0117 9750662
SITE NAME:	Iron Age defended settlement above Swee	tworthy (eastern o	of two), Luccombe
DESIGNATION:	Scheduled Monument (No. 24029)	CONDITION:	Generally unsatisfactory
	,		with major localised problems
PRINCIPAL VULNERABILITY:	Scrub / tree growth	TREND:	Declining
OWNERSHIP:	Private	CONTACT:	Robert Iles 0117 9750662
SITE NAME:	Iron Age defended settlement above Swee	tworthy (western	of two), Luccombe
DESIGNATION:	Scheduled Monument (No. 24030)	CONDITION:	Generally unsatisfactory
			with major localised problems
PRINCIPAL VULNERABILITY:	Scrub / tree growth	TREND:	Declining
OWNERSHIP:	Private	CONTACT:	Robert Iles 0117 9750662
OVVIVELOI III .	Tivace	CONTACT.	1.0001 t 1103 0117 7730002
SITE NAME:	Sweetworthy deserted medieval settlemen	nt, Luccombe	
DESIGNATION:	Scheduled Monument (No. 24027)	CONDITION:	Generally satisfactory
			but with significant localised problems
PRINCIPAL VULNERABILITY:	Moderate animal burrowing	TREND:	Declining
OWNERSHIP:	Private	CONTACT:	Robert Iles 0117 9750662

PRIORITY (FOR BUILDINGS)

- A Immediate risk of further rapid deterioration or loss of fabric; no solution agreed.

 Immediate risk of further rapid deterioration or loss of fabric; solution agreed but not yet implemented.
- C Slow decay; no solution agreed.
- D Slow decay; solution agreed but not yet implemented.
- E Under repair or in fair to good repair, but no user identified; or under threat of vacancy with no obvious new user (applicable only to buildings capable of beneficial use).
- F Repair scheme in progress and (where applicable) end use or user identified; functionally redundant buildings with new use agreed but not yet implemented.

NOTE: If the priority category has changed since the 2009 register, the previous category is given in brackets.

ABBREVIATIONS

SITE NAME:	West Luccombe packhorse bridge, Luccomb	e	
DESIGNATION:	Scheduled Monument (No. SO29)	CONDITION:	Generally unsatisfactory with major localised problems
PRINCIPAL VULNERABILITY:	Deterioration – in need of management	TREND:	Declining
OWNERSHIP:	Private	CONTACT:	Robert Iles 0117 9750662
SITE NAME:	Four medieval fish weirs 500m east of the H	arbour, Minehea	d
DESIGNATION:	Scheduled Monument (No. 33730)	CONDITION:	Generally satisfactory but with significant localised problems
PRINCIPAL VULNERABILITY:	Vandalism	TREND:	Declining
OWNERSHIP:	Private	CONTACT:	Robert lles 0117 9750662
SITE NAME:	Iron Age defended settlement, Furzebury Bra	ıke, Minehead W	ithout
DESIGNATION:	Scheduled Monument (No. 24031)	CONDITION:	Generally satisfactory but with significant localised problems
PRINCIPAL VULNERABILITY:	Moderate animal burrowing	TREND:	Declining
OWNERSHIP:	Private	CONTACT:	Robert Iles 0117 9750662
SITE NAME:	Stone circle, Porlock Common, Porlock		
DESIGNATION:	Scheduled Monument (No. SO201)	CONDITION:	Generally satisfactory but with minor localised problems
PRINCIPAL VULNERABILITY:	Vandalism	TREND:	Declining Declining
OWNERSHIP:	Private	CONTACT:	Robert lles 0117 9750662
SITE NAME:	Allerford New Bridge, Selworthy		
DESIGNATION:	Scheduled Monument (No. SO230)	CONDITION:	Generally satisfactory but with significant localised problems
PRINCIPAL VULNERABILITY:	Moderate vehicle damage/erosion	TREND:	Declining
OWNERSHIP:	Local Authority	CONTACT:	Robert Iles 0117 9750662
SITE NAME:	Stringston churchyard cross, Stringston		
DESIGNATION:	Scheduled Monument (No. SO250)	CONDITION:	Generally satisfactory but with significant localised problems
PRINCIPAL VULNERABILITY:	Deterioration – in need of management	TREND:	Declining
OWNERSHIP:	Private	CONTACT:	Robert Iles 0117 9750662
SITE NAME:	Staddon Hill camp, Winsford		
DESIGNATION:	Scheduled Monument (No. 35977)	CONDITION:	Generally satisfactory but with minor localised problems
PRINCIPAL VULNERABILITY:	Plant growth	TREND:	Stable
OWNERSHIP:	Private	CONTACT:	Robert lles 0117 9750662
SITE NAME:	Brightworthy Barrows on Withypool Commo	on,Withypool ar	nd Hawkridge
DESIGNATION:	Scheduled Monument (No. 35973)	CONDITION:	Generally unsatisfactory with major localised problems
PRINCIPAL VULNERABILITY:	Extensive visitor erosion	TREND:	Declining

- A Immediate risk of further rapid deterioration or loss of fabric; no solution agreed.

 B Immediate risk of further rapid deterioration or loss of fabric; solution agreed but not yet implemented.
- C Slow decay; no solution agreed.
- D Slow decay; solution agreed but not yet implemented.
- E Under repair or in fair to good repair, but no user identified; or under threat of vacancy with no obvious new user (applicable only to buildings capable of beneficial use).

SITE NAME: DESIGNATION: Registered Park and Garden Grade II, also 16 LBs сонытіом: Generally unsatisfactory with major localised problems VULNERABILITY: Medium Stable OWNERSHIP: Mixed, multiple owners

St Audries (House), West Quantoxhead C19 gardens and pleasure grounds, surrounding a C19 mansion, together with parkland developed from the mid C18 and improved in the mid C19. St Audries has had a succession of institutional uses and there are derelict former school buildings in the walled garden. The parkland is mostly cultivated and few parkland trees survive. Currently St Audries house and gardens are used as a wedding venue.

Contact: Kim Auston 0117 975 0696

SOUTH GLOUCESTERSHIRE (UA)



SITE NAME: Monument to Lord Robert Edward Somerset, Hawkesbury

DESIGNATION: Listed Building Grade II*, CA

Poor CONDITION:

occupancy: Not applicable

PRIORITY-C(C)OWNERSHIP: Private A tall tapering stone tower ashlar monument by Lewis Vulliamy dated 1846. Repairs needed at high-level to cast iron balcony and stonework. The council is continuing discussions with the owners to secure repairs to the monument.

Contact: Sarah Ball 0117 975 0666



Ragged Castle or Keeper's Lodge, Badminton Park. Hawkesbury

DESIGNATION: Listed Building Grade II*

Poor CONDITION: Vacant OCCUPANCY: C(C)

PRIORITY:

Private OWNERSHIP:

Folly Castle. Set on motte at end of a main drive from Badminton House. Circa 1750 by Thomas Wright of Durham. Largely hidden by trees, ruinous and dilapidated. No roof and the floors have collapsed. The council is in discussion with the owners regarding the repair and stabilisation of the walls.

Contact: Justin Ayton 0117 975 0687



Whitfields Tabernacle. SITE NAME: Park Road,

Kingswood

DESIGNATION: Listed Building Grade I, CA

Very bad CONDITION: Vacant OCCUPANCY: PRIORITY: A(A)

OWNERSHIP:

Chapel built in 1741. The building has been redundant for many years and a fire has placed the building in an even more vulnerable position. The owners have recently withdrawn their application for redevelopment of the site and a revised application is likely to be submitted mid 2010.

Contact: Justin Ayton 0117 975 0687



SITE NAME: Brandy Bottom Colliery, Pucklechurch

DESIGNATION: Scheduled Monument Very bad CONDITION:

Private

OCCUPANCY: Not applicable

C(C)PRIORITYownership: Company

A former C19 steam-powered colliery built on the site of an C18 colliery. The above-ground remains include a weighbridge, chimney, engine house, workshop, heapstead, boiler house and a Cornish beam engine house, fan house and a horizontal-winding engine house. The Avon Industrial Buildings Trust now have a licence from the owner to work on the site and a condition survey and conservation plan is underway.

Contact: Mel Barge 0117 975 1300



Coach House and stables SITE NAME: north east of Oxwick Farmhouse, Oxwick Lane, Yate, Wickwar

DESIGNATION: Listed Building Grade II*

CONDITION: Very bad

occupancy: Not applicable PRIORITY A(A)

Private OWNERSHIP:

Coach house and stables, built 1722 in a mannered provincial baroque. Roof sections/tiles are missing and the stairs in the main section have almost totally collapsed; flooring missing in parts. The farm has recently changed hands and negotiations have begun with a new owner.

Contact: Justin Ayton 0117 975 0687

PRIORITY (FOR BUILDINGS)

- Immediate risk of further rapid deterioration or loss of fabric; no solution agreed.
- Immediate risk of further rapid deterioration or loss of fabric; solution agreed but not yet implemented.
- C Slow decay; no solution agreed.
- D Slow decay; solution agreed but not yet implemented.
- Under repair or in fair to good repair, but no user identified; or under threat of vacancy with no obvious new user (applicable only to buildings capable of beneficial use).
- Repair scheme in progress Repair scheme in progress and (where applicable) end use or user identified; functionally redundant buildings with new use agreed but not yet implemented.

NOTE:

If the priority category has changed since the 2009 register, the previous category is given in brackets.

ABBREVIATIONS

Conservation Area CA LB/LBs Conservation Area Listed Building/s National Park Registered Park and Garden Scheduled Monument/s Unitary Authority World Heritage Site NIP RPG SM/SMs UA WHS



SITE NAME: Oxwick Farmhouse,
Oxwick Lane, Yate,
Wickwar

DESIGNATION: Listed Building Grade II*

condition: Poor

OCCUPANCY: Part occupied PRIORITY: C (C)

ownership: Private

Farmhouse dated I722, in flamboyant artisan mannerist/baroque style. Part Occupied. Vacant part has serious decay of floor structures and in areas is unsafe, but emergency repairs have commenced. The farm has recently changed hands and negotiations have begun with the new owner.

Contact: Justin Ayton 0117 975 0687

SITE NAME:	Round barrow on Barrow Hill, Bitton		
DESIGNATION:	Scheduled Monument (No. SG165)	CONDITION:	Extensive significant problems
			i.e. under plough, collapse
PRINCIPAL VULNERABILITY:	Moderate animal burrowing	TREND:	Declining
OWNERSHIP:	Private	CONTACT:	Melanie Barge 0117 9751300
SITE NAME:	Roman villa at Cromhall north west of Tap	owell Bridge, Croml	nall
		G	
DESIGNATION:	Scheduled Monument (No. SG178)	CONDITION:	Extensive significant problems
DESIGNATION:	Scheduled Monument (No. SG178)	CONDITION:	
DESIGNATION: PRINCIPAL VULNERABILITY:	Scheduled Monument (No. SG178) Arable ploughing	CONDITION: TREND:	Extensive significant problems
	,		Extensive significant problems i.e. under plough, collapse
PRINCIPAL VULNERABILITY:	Arable ploughing	TREND:	Extensive significant problems i.e. under plough, collapse Declining

SITE NAME:	Starveall long barrow, Hawkesbury		
DESIGNATION:	Scheduled Monument (No. SG42)	CONDITION:	Extensive significant problems
			i.e. under plough, collapse
PRINCIPAL VULNERABILITY:	Extensive stock erosion	TREND:	Declining
OWNERSHIP:	Private	CONTACT:	Melanie Barge 0117 9751300

SITE NAME:	Hillfort and associated Romano-British occupation at Little Abbey, Alveston, Thornbury		
DESIGNATION:	Scheduled Monument (No. 12007)	CONDITION:	Generally satisfactory
			but with significant localised problems
PRINCIPAL VULNERABILITY:	Other	TREND:	Declining
OWNERSHIP:	Private	CONTACT:	Melanie Barge 0117 9751300



SITE NAME: Stoke Park, Stoke Gifford

DESIGNATION: Registered Park and Garden Grade II,

also CA, I I LBs , I SM $\,$

CONDITION: Extensive significant problems

VULNERABILITY: Medium

TREND: Stable

OWNERSHIP: Mixed, multiple owners

Dramatic location on a hill on the north side of Bristol. Mid C18 park laid out around crenellated Dower House. Park embellished by monuments and eye catchers. Now bisected by the M32 motorway. Setting compromised by dense residential development. Park under pressure from heavy and occasionally anti-social use.

Contact: Kim Auston 0117 975 0696

SITE NAME:	Warmley, Siston		
DESIGNATION:	Conservation Area	CONDITION:	Very bad
VULNERABILITY:	Low	TREND:	No significant change expected
CONTACT:	Rebecca Anthony (LA) 01454 863465		
SITE NAME:	Whitfield Tabernacle, Kingswood		
SITE NAME: DESIGNATION:	Whitfield Tabernacle, Kingswood Conservation Area	CONDITION:	Very bad
	-	CONDITION: TREND:	Very bad Unknown

PRIORITY (FOR BUILDINGS)

- A Immediate risk of further rapid deterioration or loss of fabric; no solution agreed.
- B Immediate risk of further rapid deterioration or loss of fabric; solution agreed but not yet implemented.
- C Slow decay; no solution agreed.
- D Slow decay; solution agreed but not yet implemented.
- E Under repair or in fair to good repair, but no user identified; or under threat of vacancy with no obvious new user (applicable only to buildings capable of beneficial use).
- F Repair scheme in progress and (where applicable) end use or user identified; functionally redundant buildings with new use agreed but not yet implemented.

NOTE: If the priority category has changed since the 2009 register, the previous category is given in brackets.

ABBREVIATIONS

CA Conservation Area
LB/LBs Listed Building/s
NP National Park
RPG Registered Park and Garden
SM/SMs Scheduled Monument/s
UA Unitary Authority
WHS World Heritage Site

SWINDON (UA)



SITE NAME: The Mechanics Institute, Emlyn Square,

Swindon

DESIGNATION: Listed Building Grade II*, CA

Poor CONDITION: OCCUPANCY: Vacant

PRIORITY: A(A)OWNERSHIP: Company Mechanics Institute, 1853-1855; now vacant. Outstanding example at heart of railway village. End use limited by fine internal features, including a large lecture theatre. Sold in 2003 and discussions are continuing regarding the future of the building. Repairs to the southern part of the roof have been undertaken. The council served an Urgent Works Notice on the owner in 2009.

Contact: Isla Macneal 0117 975 0742



Chain Test House, SITE NAME: Rodbourne Road,

Swindon

DESIGNATION: Listed Building Grade II*, CA

CONDITION: Poor OCCUPANCY: Vacant D (C) PRIORITY:

ownership: Company

A rare example of a railway chain testing house, 1873. Building currently vacant and in poor condition. Now part of application for mixed use development.

Contact: Isla Macneal 0117 975 0742

SITE NAME:	Bowl barrow 280m north of Downs Barn,	, Bishopstone	
DESIGNATION:	Scheduled Monument (No. 12329)	CONDITION:	Generally unsatisfactory
			with major localised problems
PRINCIPAL VULNERABILITY:	Arable clipping	TREND:	Declining
OWNERSHIP:	Private	CONTACT:	Veryan Heal 0117 975 0717
SITE NAME:	Bowl barrow on Hinton Downs, Bishopsto	one	
DESIGNATION:	Scheduled Monument (No. 12318)	CONDITION:	Generally unsatisfactory with major localised problems
PRINCIPAL VULNERABILITY:	Extensive animal burrowing	TREND:	Declining
OWNERSHIP:	Private	CONTACT:	Veryan Heal 0117 975 0717
SITE NAME:	Roman villa 630m south west of Starveall	Farm, Bishopstone	
DESIGNATION:	Scheduled Monument (No. 28957)	CONDITION:	Extensive significant problems
			i.e. under plough, collapse
PRINCIPAL VULNERABILITY:	Arable ploughing	TREND:	Unknown
OWNERSHIP:	Private	CONTACT:	Veryan Heal 0117 975 0717
SITE NAME:	Site of Roman town, west of Wanborough	House, Covinghan	ı
DESIGNATION:	Scheduled Monument (No. SW888)	CONDITION:	Generally unsatisfactory
	· · · · · · · · · · · · · · · · · · ·		with major localised problems
PRINCIPAL VULNERABILITY:	Other	TREND:	Unknown
OWNERSHIP:	Private	CONTACT:	Veryan Heal 0117 975 0717
SITE NAME:	Four Highworth circles 150m north east o	of Pickett's Copse,	Highworth
DESIGNATION:	Scheduled Monument (No. 28969)	CONDITION:	Extensive significant problems
			i.e. under plough, collapse
PRINCIPAL VULNERABILITY:	Arable ploughing	TREND:	Declining
OWNERSHIP:	Private	CONTACT:	Veryan Heal 0117 975 0717
SITE NAME:	Highworth circle 520m north west of North Leaze Farm, Highworth		
DESIGNATION:	Scheduled Monument (No. 28953)	CONDITION:	Extensive significant problems
	(

PRIORITY (FOR BUILDINGS)

PRINCIPAL VUI NERABILITY:

OWNERSHIP:

- A Immediate risk of further rapid deterioration or loss of fabric; no solution agreed.
- Immediate risk of further rapid deterioration or loss of fabric; solution agreed but not yet implemented.
- C Slow decay; no solution agreed.
- D Slow decay; solution agreed but not yet implemented.

Arable ploughing

Private

- Under repair or in fair to good repair, but no user identified; or under threat of vacancy with no obvious new user (applicable only to buildings capable of beneficial use).
- Repair scheme in progress Repair scheme in progress and (where applicable) end use or user identified; functionally redundant buildings with new use agreed but not yet implemented.

TREND:

CONTACT:

NOTE: If the priority category has changed since the 2009 register, the previous category is given in brackets.

Declining

i.e. under plough, collapse

Veryan Heal 0117 975 0717

ABBREVIATIONS

SITE NAME:	Three Highworth circles 600m east of No	orth Leaze Farm, Hi	ghworth
DESIGNATION:	Scheduled Monument (No. 28973)	CONDITION:	Extensive significant problems
			i.e. under plough, collapse
PRINCIPAL VULNERABILITY:	Arable ploughing	TREND:	Stable
OWNERSHIP:	Private	CONTACT:	Veryan Heal 0117 975 0717
SITE NAME:	Liddington Castle, Liddington		
DESIGNATION:	Scheduled Monument (No. 28964)	CONDITION:	Generally satisfactory
			but with significant localised problems
PRINCIPAL VULNERABILITY:	Extensive stock erosion	TREND:	Declining
OWNERSHIP:	Private	CONTACT:	Veryan Heal 0117 975 0717
SITE NAME:	Long barrow 700m north of Liddington Warren Farm, Liddington		
DESIGNATION:	Scheduled Monument (No. 12281)	CONDITION:	Generally unsatisfactory
	,		with major localised problems
PRINCIPAL VULNERABILITY:	Arable clipping	TREND:	Declining
OWNERSHIP:	Private	CONTACT:	Veryan Heal 0117 975 0717
			,
SITE NAME:	Remains of Holy Rood Church, The Lawn	, Old Town, Swindo	n
DESIGNATION:	Scheduled Monument (No. 28952)	CONDITION:	Generally unsatisfactory
			with major localised problems
PRINCIPAL VULNERABILITY:	Vandalism	TREND:	Declining
OWNERSHIP:	Local Authority	CONTACT:	Veryan Heal 0117 975 0717
SITE NAME:	Bowl barrow 150m north of Half Moon Wood, Wanborough		
DESIGNATION:	Scheduled Monument (No. 12284)	CONDITION:	Extensive significant problems
	,		i.e. under plough, collapse
PRINCIPAL VULNERABILITY:	Arable ploughing	TREND:	Unknown
OWNERSHIP:	Private	CONTACT:	Veryan Heal 0117 975 0717
			,
SITE NAME:	Bowl barrow 850m north west of North	Farm, Wanborough	
DESIGNATION:	Scheduled Monument (No. 28947)	CONDITION:	Extensive significant problems
			i.e. under plough, collapse
PRINCIPAL VULNERABILITY:	Arable ploughing	TREND:	i.e. under plough, collapse Unknown

TORBAY (UA)



SITE NAME: Lupton House (Gramercy Hall School), Brixham DESIGNATION: Listed Building Grade II*, RPG II*

condition: Poor occupancy: Part occupied D (New) PRIORITY: OWNERSHIP: Trust

C18 and C19 country house remodelled by G Wightwick c1840, with extensive ancillary buildings and fine Italianate Garden. Altered after a fire in 1928. In use as school from mid C20 to 2004. The house was empty and its condition deteriorating until 2009 when it was acquired by a charitable trust with the aim of using it for a wide range of community activities. Much of the roof is in poor condition and leaking.

Contact: Business Manager 0117 975 0700

- A Immediate risk of further rapid deterioration or loss of fabric; no solution agreed.

 Immediate risk of further rapid deterioration or loss of fabric; solution agreed but not yet implemented.
- C Slow decay; no solution agreed.
- D Slow decay; solution agreed but not yet implemented.
- Under repair or in fair to good repair, but no user identified; or under threat of vacancy with no obvious new user (applicable only to buildings capable of beneficial use).
- F Repair scheme in progress and (where applicable) end use or user identified; functionally redundant buildings with new use agreed but not yet implemented.

If the priority category has changed since the 2009 register, the previous category is given in brackets.

ABBREVIATIONS



Torbay Cinema, SITE NAME: Torbay Road,

Paignton

DESIGNATION: Listed Building Grade II*

condition: Fair occupancy: Vacant

PRIORITY: C(C)OWNERSHIP: Company Cinema, licensed in 1912. An extremely well preserved example of an early purpose-built cinema. The building has been vacant for 10 years. Torbay Council has served a repairs notice, much of which was implemented in March 2007. Owner seeking to adapt interior for ticketing and restaurant.

Contact: Simon Ramsden 0117 975 0676



Ilsham Manor Oratory, SITE NAME: Ilsham Road.

Ilsham, Torquay DESIGNATION: Listed Building Grade II*

Poor CONDITION: OCCUPANCY: Vacant A (A) PRIORITY:

Educational Body OWNERSHIP:

Oratory, part of the demolished medieval Ilsham Manor. Neglected and in poor condition, the chapel has no current use.

Contact: Simon Ramsden 0117 975 0676

SITE NAME:	Ashhole Cavern, Torbay		
DESIGNATION:	Scheduled Monument (No. 33026)	CONDITION:	Generally satisfactory
	,		but with significant localised problems
PRINCIPAL VULNERABILITY:	Vandalism	TREND:	Declining
OWNERSHIP:	Private	CONTACT:	Phil McMahon 0117 975 0699
SITE NAME:	Prehistoric field system at Walls Hill, Torba	ay	
DESIGNATION:	Scheduled Monument (No. 33027)	CONDITION:	Generally satisfactory but with significant localised problems
PRINCIPAL VULNERABILITY:	Moderate visitor erosion	TREND:	Declining
OWNERSHIP:	Local Authority	CONTACT:	Phil McMahon 0117 975 0699
SITE NAME:	St Michael's Chapel, Chapel Hill, Torbay		
DESIGNATION:	Scheduled Monument (No. 33024)	CONDITION:	Extensive significant problems
			i.e. under plough, collapse
PRINCIPAL VULNERABILITY:	Collapse	TREND:	Stable
OWNERSHIP:	Local Authority	CONTACT:	Phil McMahon 0117 975 0699
SITE NAME:	The Bishop's Palace, Tower Road, Torbay		
DESIGNATION:	Scheduled Monument (No. 33048)	CONDITION:	Generally unsatisfactory
			with major localised problems
PRINCIPAL VULNERABILITY:	Plant growth	TREND:	Improving
OWNERSHIP:	Local Authority	CONTACT:	Phil McMahon 0117 975 0699
SITE NAME:	Brixham Town, Berry Head with Furzeham	ı, Brixham	
DESIGNATION:	Conservation Area	CONDITION:	Very bad
VULNERABILITY:	Low	TREND:	No significant change expected
CONTACT:	Hal Bishop (LA) 01803 207787		
SITE NAME:	Torquay Harbour,Torquay		
DESIGNATION:	Conservation Area	CONDITION:	Very bad
VULNERABILITY:	Low	TREND:	Expected to show some improvement
CONTACT:	Hal Bishop (LA) 01803 207787		

PRIORITY (FOR BUILDINGS)

- A Immediate risk of further rapid deterioration or loss of fabric; no solution agreed.
- B Immediate risk of further rapid deterioration or loss of fabric; solution agreed but not yet implemented.

 C Claracteristics

 C Claracteristics

 C Claracteristics

 C Claracteristics

 C Claracteristics


 C Claracteristics
- C Slow decay; no solution agreed.
- D Slow decay; solution agreed but not yet implemented.
- E Under repair or in fair to good repair, but no user identified; or under threat of vacancy with no obvious new user (applicable only to buildings capable of beneficial use).
- F Repair scheme in progress Repair scheme in progress and (where applicable) end use or user identified; functionally redundant buildings with new use agreed but not yet implemented.

NOTE:

If the priority category has changed since the 2009 register, the previous category is given in brackets.

SITE NAME:	Torre, Torquay		
DESIGNATION:	Conservation Area	CONDITION:	Very bad
VULNERABILITY:	Medium	TREND:	Expected to show some improvement
CONTACT:	Hal Bishop (LA) 01803 207787		

WILTSHIRE (UA)



SITE NAME: Gay's Cave and Diamond (Amesbury Abbey),
Amesbury

DESIGNATION: Listed Building Grade II*, WHS, CA, RPG II*

condition: Fair

occupancy: Not applicable

PRIORITY: C (C)

OWNERSHIP: Private

Gay's Cave or Seat, circa 1734-38, with gateway and wrought iron gates, attributed to Henry Flitcroft, and situated on the axis of Amesbury Abbey and tumulus beyond the River Avon. Some of the shrubbery has been cleared; however, the Diamond pattern paths are overgrown and unrecognisable. One gate has been removed from the Grotto and it is suffering from vandalism and neglect.

Late C17 manor house surrounded by ancillary buildings

including a grade II listed barn. The house was part of a

larger MOD site which was vacated in 1998. The house has remained vacant. The current owners have drawn up

a residential scheme with enabling development and the

Contact: Isla Macneal 0117 975 0742

proposals are awaiting planning approval.



SITE NAME: Rudloe Manor,

DESIGNATION: Listed Building Grade II*, CA

CONDITION: Poor

OCCUPANCY: Vacant

PRIORITY: B (New)

Company Contact: Isla Macneal 0117 975 0742



SITE NAME: Buildings to the rear of the Lansdowne Hotel, The Strand. Calne

DESIGNATION: Listed Building Grade II*, CA

condition: Poor occupancy: Vacant priority: C (C) ownership: Private

OWNERSHIP:

Former coach house, stable and brewhouse to rear of Lansdowne Arms Hotel. Buildings range from mid C17 to mid C19. Condition of roofs and coverings are continuing to degenerate leading to further internal decay. Urgent works notices have previously been complied with; however, the condition of these buildings continues to decline. The property has new owners who have indicated an intent to use the buildings.

Contact: Isla Macneal 0117 975 0742



SITE NAME: Clarendon House, Clarendon Park

DESIGNATION: Listed Building Grade I

CONDITION: Fair
OCCUPANCY: Vacant
PRIORITY: F (D)
OWNERSHIP: Private

Large house dating from 1717-37; later wings demolished. House has been vacant for some time. Work is underway to repair and convert to a single family house. It is anticipated that works will be complete by December 2010.

Contact: Isla Macneal 0117 975 0742



Former hangar at Yatesbury Airfield, Cherhill, Compton Bassett

DESIGNATION: Listed Building Grade II*, CA CONDITION: Very bad

OCCUPANCY: Vacant
PRIORITY: A (A)
OWNERSHIP: Private

Former aircraft hangar, built circa 1917 as part of a training centre. One of a group of three hangars at Yatesbury which are among the earliest surviving hangars from the first years of military flying. Repair of the hangars was progressing in association with enabling development proposals. However, work has stopped on site. This hangar has deteriorated dramatically in the last year.

Contact: Isla Macneal 0117 975 0742



SITE NAME: Two former hangars at Yatesbury Airfield, Cherhill, Compton Bassett

DESIGNATION: Listed Building Grade II*, CA

condition: Very bad occupancy: Part occupied

PRIORITY: A (A)

OWNERSHIP: Private

Two aircraft hangars, built circa 1917 as part of a training centre. Two of a group of three hangars from the first years of military flying. One hangar has been partially repaired and the owner has been served with an Urgent Works Notice to arrest further decline of the condition of the other hangar.

Contact: Isla Macneal 0117 975 0742

PRIORITY (FOR BUILDINGS)

- A Immediate risk of further rapid deterioration or loss of fabric; no solution agreed.
- B Immediate risk of further rapid deterioration or loss of fabric; solution agreed but not yet implemented.
- C Slow decay; no solution agreed.
- D Slow decay; solution agreed but not yet implemented.
- E Under repair or in fair to good repair, but no user identified; or under threat of vacancy with no obvious new user (applicable only to buildings capable of beneficial use).
- Repair scheme in progress and (where applicable) end use or user identified; functionally redundant buildings with new use agreed but not yet implemented.

NOTE:

If the priority category has changed since the 2009 register, the previous category is given in brackets.

ABBREVIATIONS

CA Co LB/LBs List NP Na RPG Reg SM/SMs Sch UA Un WHS Wo



Devizes Castle, SITE NAME: Devizes

DESIGNATION: Listed Building Grade I, SM

CONDITION: Very bad Not applicable OCCUPANCY:

A(A)PRIORITY: Private OWNERSHIP:

Grade I house, 1842, sited on top of a Norman motte and encircling moat. Site included on the register because of the precarious condition of the motte, though the Victorian house is occupied and in fair condition. Failure of the motte has resulted in cracking of the upper Victorian wall and could have a deleterious effect on the remains of the Orangery of Devizes Castle.

Contact: Shane Gould 0117 975 0671



Garden pavilion to the south east SITE NAME: of Hillworth House. Hillworth Road, Devizes

DESIGNATION: Listed Building Grade II*

Poor CONDITION: Vacant OCCUPANCY: D (D) PRIORITY:

Local authority OWNERSHIP:

Attractive brick structure located in what is now a public park. External sheeting applied to windows has reduced breathability and windows are beginning to rot. Minor stone defects are apparent and external ground conditions are poor due to absence of rainwater disposal system. The Town Council has drawn up a scheme for repair in association with works to the park and £1.2m of funding has been offered by HLF.

Contact: Isla Macneal 0117 975 0742



Former Law Courts SITE NAME: and County Police Station, Northgate Street, Devizes

DESIGNATION: Listed Building Grade II*, CA

CONDITION: Very bad Vacant OCCUPANCY: C(C)PRIORITY-

Company OWNERSHIP:

Law courts and police station, 1835. Wind and weathertight. Interior has been gutted. Several schemes have been granted consent, including residential use and a nightclub, but none have ever been implemented. Temporary repairs carried out as a consequence of Urgent Works Notice. Further Urgent Works Notice served 2003 but vandalism remains a constant threat. A feasibility study has been undertaken.

Contact: Isla Macneal 0117 975 0742



SITE NAME: Stable block to Tottenham House, Great Bedwyn

DESIGNATION: Listed Building Grade II*, ,RPG II*

Poor CONDITION: Vacant B (B) PRIORITY-Private OWNERSHIP-

Impressive stable block of 1818, by Thomas Cundy, located 150 metres north-north-west of Tottenham House. Consent for conversion to residential use granted early 1990s but not implemented. Consent has been granted for conversion into a spa, in association with a hotel in the main house. The condition of the building is declining.

Contact: Isla Macneal 0117 975 0742



Tottenham House, SITE NAME: Great Bedwyn

DESIGNATION: Listed Building Grade I, RPG II*

CONDITION: occupancy: Vacant B (D) PRIORITY:

OWNERSHIP: Private Country house, 1825, by Thomas Cundy, situated in park, developed from C15 to C17 and landscaped by Lancelot 'Capability' Brown in the 1760s. Previously used as a preparatory school (from the 1950s). The consent for conversion to a hotel has yet to be implemented but the website for the hotel states opening 2011. However, the fabric is vulnerable to the elements and continues to decline.

Contact: Isla Macneal 0117 975 0742



SITE NAME: Early wing at Brook Hall, Brokerswood, Heywood

DESIGNATION: Listed Building Grade I

Poor CONDITION: Vacant PRIORITY: A (A) Private OWNERSHIP:

An important C15 lodging range, attached to the grade Il listed house which contains some medieval remnants. Following the issuing of an Urgent Works Notice by the LPA a supporting scaffold was erected in Spring 2002. Discussions for reuse ongoing. English Heritage has grant-aided condition survey and is continuing to monitor structural movement. LPA actively considering serving a Repairs Notice.

Contact: Sarah Ball 0117 975 0666

PRIORITY (FOR BUILDINGS)

- Immediate risk of further rapid deterioration or loss of fabric; no solution agreed.
- Immediate risk of further rapid deterioration or loss of fabric; solution agreed but not yet implemented.
- C Slow decay; no solution agreed.
- D Slow decay; solution agreed but not yet implemented.
- Under repair or in fair to good repair, but no user identified; or under threat of vacancy with no obvious new user (applicable only to buildings capable of beneficial use).
- Repair scheme in progress Repair scheme in progress and (where applicable) end use or user identified; functionally redundant buildings with new use agreed but not yet implemented.

NOTE: If the priority category has changed since the 2009 register, the previous category is given in brackets.

ABBREVIATIONS CA LB/LBs NIP



Chapel at Knowle House, SITE NAME: Little Bedwyn

Early C15 chapel in curtilage of a listed house. In poor condition and needs some work and repair.

DESIGNATION: Scheduled Monument

Poor CONDITION:

occupancy: Not applicable

C(C)PRIORITY: Private OWNERSHIP:

Contact: Shane Gould 0117 975 0671



93 and 94 Bradenstoke, SITE NAME: Lyneham

Timber framed building, C15 to C16, upgraded to II* in 2002. Last known use as a private residence but is now unoccupied. The council is monitoring the condition.

C14 undercroft to priory. The building above removed

in 1920s to the United States of America by Randolph

Hearst. The undercroft has been propped with grant aid

from English Heritage, to prevent collapse. There has been

recent clearance of scrub and some survey work is being

undertaken, which will help advise a specification for long term consolidation. Some work being undertaken at a

DESIGNATION: Listed Building Grade II*, CA

CONDITION: Fair Vacant E (E) PRIORITY: Private OWNERSHIP:

Contact: Isla Macneal 0117 975 0742



Medieval undercroft SITE NAME: at Bradenstoke Priory, Bradenstoke, Lyneham

designation: Scheduled Monument

Private

CONDITION:

OCCUPANCY: Not applicable C(C)PRIORITY:

Contact: Veryan Heal 0117 975 0717

slow rate.



The Red House at Eastwell Manor, SITE NAME: Eastwell Road, Potterne

DESIGNATION: Listed Building Grade II*

CONDITION: Poor

occupancy: Not applicable

C(C)PRIORITY-Private OWNERSHIP-

Red brick garden building, built circa 1700. One of several buildings on this site that are presently disused and in a decaying condition. An Enforcement Notice has been served in respect of unauthorised alterations. An appeal was lodged by the owner but was rejected by the planning inspector.

Contact: Isla Macneal 0117 975 0742



Littlecote Roman Villa, SITE NAME: Ramsbury

DESIGNATION: Scheduled Monument

CONDITION:

occupancy: Not applicable

C(C)PRIORITY-

OWNERSHIP: Company Roman Villa, C1 to C4 AD. The owners have erected a new permanent cover over the mosaic. English Heritage is working with the owners over a long term management plan for the site including its future repair.

Contact: Shane Gould 0117 975 0671



SITE NAME: Chapel,

immediately north of Pythouse, Pythouse Park, West Tisbury

DESIGNATION: Listed Building Grade II*

Very bad CONDITION: Vacant OCCUPANCY: PRIORITY: A (A)

Private OWNERSHIP:

Private chapel to country house circa 1827. Built by John Bennett of Pythouse for his wife nee Lucy Lambert of Boyton. The chapel is derelict and overgrown and the stonework has been vandalised. The building is now scaffolded. Some of the vegetation has been removed and a repair schedule is being prepared.

Contact: Isla Macneal 0117 975 0742

PRIORITY (FOR BUILDINGS)

- Immediate risk of further rapid deterioration or loss of fabric; no solution agreed.
- Immediate risk of further rapid deterioration or loss of fabric; solution agreed but not yet implemented.
- C Slow decay; no solution agreed.
- D Slow decay; solution agreed but not yet implemented.
- Under repair or in fair to good repair, but no user identified; or under threat of vacancy with no obvious new user (applicable only to buildings capable of beneficial use).
- Repair scheme in progress Repair scheme in progress and (where applicable) end use or user identified; functionally redundant buildings with new use agreed but not yet implemented.

NOTE:

If the priority category has changed since the 2009 register, the previous category is given in brackets.

ABBREVIATIONS

Conservation Area CA LB/LBs Conservation Area Listed Building/s National Park Registered Park and Garden Scheduled Monument/s Unitary Authority World Heritage Site NIP RPG SM/SMs UA WHS



Phipps Mausoleum, SITE NAME: Westbury Cemetery,

Bratton Road, Westbury

DESIGNATION: Listed Building Grade II*

condition: Poor

OCCUPANCY: Not applicable

PRIORITY: C(C)OWNERSHIP: Private

Late C19 privately owned mausoleum, within a local authority municipal cemetery. The local authority is in discussion with English Heritage and the owners regarding a possible programme of repairs.

Contact: Isla Macneal 0117 975 0742

SITE NAME:	Banjo enclosure 480m south west of Che	ldene, Aldbourne	
DESIGNATION:	Scheduled Monument (No. 30285)	CONDITION:	Extensive significant problems i.e. under plough, collapse
PRINCIPAL VULNERABILITY:	Arable ploughing	TREND:	Unknown
OWNERSHIP:	Private	CONTACT:	Shane Gould 0117 9750726
SITE NAME:	Lewisham Castle, Aldbourne		
DESIGNATION:	Scheduled Monument (No. 30286)	CONDITION:	Generally satisfactory but with significant localised problems
PRINCIPAL VULNERABILITY:	Arable clipping	TREND:	Unknown
OWNERSHIP:	Private	CONTACT:	Shane Gould 0117 9750726
SITE NAME:	Bowl barrow 800m south east of Tanhill P	enning, All Canning	S
DESIGNATION:	Scheduled Monument (No. 12185)	CONDITION:	Generally unsatisfactory with major localised problems
PRINCIPAL VULNERABILITY:	Arable clipping	TREND:	Unknown
OWNERSHIP:	Private	CONTACT:	Shane Gould 0117 9750726
SITE NAME:	Two bowl barrows 400m south of Tanhill	Penning, All Canning	gs
DESIGNATION:	Scheduled Monument (No. 12184)	CONDITION:	Generally satisfactory but with significant localised problems
PRINCIPAL VULNERABILITY:	Arable clipping	TREND:	Unknown
OWNERSHIP:	Government or Agency	CONTACT:	Shane Gould 0117 9750726
SITE NAME:	Earth Burgh (or Eorth Burh) north west o	of New Town Farm,	Alton
DESIGNATION:	Scheduled Monument (No. WI680)	CONDITION:	Generally satisfactory but with significant localised problems
PRINCIPAL VULNERABILITY:	Extensive animal burrowing	TREND:	Declining
OWNERSHIP:	Private	CONTACT:	Shane Gould 0117 9750726
SITE NAME:	Two Saxon boundary stones 450yds (410m) west of New Town, Alton		
DESIGNATION:	Scheduled Monument (No.WI282)	CONDITION:	Unknown
PRINCIPAL VULNERABILITY:	Other	TREND:	Unknown
OWNERSHIP:	Private	CONTACT:	Shane Gould 0117 9750726
SITE NAME:	Wermere pond, Alvediston		
DESIGNATION:	Scheduled Monument (No. WI494)	CONDITION:	Generally unsatisfactory with major localised problems
PRINCIPAL VULNERABILITY:	Arable clipping	TREND:	Declining
OWNERSHIP:	Private	CONTACT:	Shane Gould 0117 9750726

PRIORITY (FOR BUILDINGS)

- A Immediate risk of further rapid deterioration or loss of fabric; no solution agreed.

 Immediate risk of further rapid deterioration or loss of fabric; solution agreed but not yet implemented.
- C Slow decay; no solution agreed.
- D Slow decay; solution agreed but not yet implemented.
- E Under repair or in fair to good repair, but no user identified; or under threat of vacancy with no obvious new user (applicable only to buildings capable of beneficial use).
- F Repair scheme in progress and (where applicable) end use or user identified; functionally redundant buildings with new use agreed but not yet implemented.

If the priority category has changed since the 2009 register, the previous category is given in brackets.

ABBREVIATIONS

Bell barrow 550m east of New Barn, Earl's Farm Down, Amesbury Scheduled Monument (No. 12197)		A bell barrow and two bowl barrows east part of a linear round barrow cemetery, A		Sourcess Furth.
Scheduled Monument (No. 12197) Bell barrow 550m east of New Barn, Earl's Farm Down, Amesbury Scheduled Monument (No. 12197) CONDITION Scheduled Monument (No. 12197) CONDITION Arable ploughing Frivate Bowl barrow 170m south east of Strangways on Countess Farm, Amesbury Scheduled Monument (No. 10424) CONDITION Scheduled Monument (No. 10425) CONDITION Scheduled Monument (No. 10435) CONDITION Scheduled Monument (No. 10418) CONDITION Scheduled Monument (No. 10419) CONDITION Scheduled Monument (No. 10419) CONDITION Scheduled Monument (No. 10434) CONDITION Scheduled Monument (No. 10444) CONDITION Sched	DESIGNATION:	Scheduled Monument (No. 10441)	CONDITION:	
Bell barrow 50m east of New Barn, Earl's Farm Down, Amesbury Scheduled Monument (No. 12197) CONDITION Scheduled Monument (No. 12197) CONDITION Scheduled Monument (No. 12197) CONDITION Scheduled Monument (No. 10124) CONDITION Scheduled Monument (No. 10424) CONDITION Scheduled Monument (No. 10425) CONDITION Scheduled Monument (No. 10418) CONDITION Scheduled Monument (No. 10434) CONDITION Scheduled	PRINCIPAL VULNERABILITY:	Scrub / tree growth	TREND:	-
Scheduled Monument (No. 12197) CONDITION Generally unsatisfactory with major localised problems Declining CONTROL VALIMANALITY. Arable ploughing Private Bowl barrow 170m south east of Strangways on Countess Farm, Amesbury Scheduled Monument (No. 10424) CONDITION Extensive significant problems i.e. under plough, collapse Unknown CONTROL Shane Gould 0117 9750726 Declaration Arable ploughing Private Bowl barrow 400m SSE of Strangways on Countess Farm, Amesbury CONDITION Scheduled Monument (No. 10425) CONDITION Scheduled Monument (No. 10418) CONTROL CONTROL Shane Gould 0117 9750726 Declaration Arable ploughing Private CONTROL Shane Gould 0117 9750726 Declaration Arable ploughing Private CONTROL Scheduled Monument (No. 10418) CONTROL Scheduled Monument (No. 10419) CONTROL Scheduled Monument (No. 10434) CONTROL Scheduled Monument (No. 10432) CONTROL Scheduled Monument (No. 10323) CONTROL Scheduled Monument (No. 10323) CONTROL Scheduled Monument (No. 10323) CONTROL Scheduled Monument (No. 10324) CONTROL Scheduled Monument (No. 10323) CO	OWNERSHIP:	-	CONTACT:	Shane Gould 0117 9750726
Scheduled Monument (No. 12197) CONDITION: Generally unsatisfactory with major localised problems Private CONTROL Declining CONTROL Declining Private CONTROL Declining CONTROL CONTROL CONTROL CONTROL CONTROL CONTROL CONTROL CON				
with major localised problems Arable ploughing TREND: Declining Private CONTACT: Shane Gould 0117 9750726 TRENDE: Bowl barrow 170m south east of Strangways on Countess Farm, Amesbury Bescharton Scheduled Monument (No. 10424) CONDITION Extensive significant problems is under plough, collapse Unknown Private CONTACT: Shane Gould 0117 9750726 TRENDE: Unknown Private Bowl barrow 400m SSE of Strangways on Countess Farm, Amesbury Bescharton Scheduled Monument (No. 10425) CONDITION Extensive significant problems is under plough, collapse RENDER AUGUSTANIAN Private CONTACT: Shane Gould 0117 9750726 TRENDE: Unknown Scheduled Monument (No. 10425) CONDITION Extensive significant problems is under plough, collapse RENDER AUGUSTANIAN Private CONTACT: Shane Gould 0117 9750726 TRENDE: Unknown Scheduled Monument (No. 10418) CONDITION Extensive significant problems is under plough, collapse RENDER AUGUSTANIAN Bowl barrow 60m west of A345 on Countess Farm, Amesbury EXCANATION Scheduled Monument (No. 10418) CONDITION Extensive significant problems is under plough, collapse RENDER AUGUSTANIAN Private CONTACT: Shane Gould 0117 9750726 TRENDER Bowl barrow 70m west of A345 on Countess Farm, Amesbury EXCANATION Scheduled Monument (No. 10434) CONDITION Extensive significant problems LEURONA VALINEMARULE. Arable ploughing TREND: Unknown Private CONTACT: Shane Gould 0117 9750726 TRENDE: Unknown Arable ploughing TREND: Unknown Scheduled Monument (No. 10323) CONDITION Extensive significant problems Lie. under plough, collapse Unknown Scheduled Monument (No. 10323) CONDITION Extensive significant problems Lie. under plough, collapse Unknown Scheduled Monument (No. 28940) CONDITION Extensive significant problems Lie. under plough, collapse Unknown Scheduled Monument (No. 28940) CONDITION Extensive significant problems Lie. under plough, collapse Unknown Dirknown	ITE NAME:	Bell barrow 550m east of New Barn, Earl?	's Farm Down, Ame	sbury
Private Bowl barrow 170m south east of Strangways on Countess Farm, Amesbury Scheduled Monument (No. 10424) conditions Scheduled Monument (No. 10424) conditions Extensive significant problems i.e. under plough, collapse Unknown Private Consider Share Gould 0117 9750726 STENAME Bowl barrow 400m SSE of Strangways on Countess Farm, Amesbury Scheduled Monument (No. 10425) conditions Extensive significant problems i.e. under plough, collapse Unknown Strename Bowl barrow 400m SSE of Strangways on Countess Farm, Amesbury Scheduled Monument (No. 10425) conditions Extensive significant problems i.e. under plough, collapse Unknown Private Consider Share Gould 0117 9750726 STENAME Bowl barrow 60m west of A345 on Countess Farm, Amesbury Scheduled Monument (No. 10418) conditions Extensive significant problems i.e. under plough, collapse Private Consider Share Gould 0117 9750726 STENAME Bowl barrow 70m west of A345 on Countess Farm, Amesbury Scheduled Monument (No. 10418) conditions Extensive significant problems i.e. under plough, collapse Private Consider Share Gould 0117 9750726 STENAME Bowl barrow 70m west of A345 on Countess Farm, Amesbury Scheduled Monument (No. 10434) conditions Extensive significant problems i.e. under plough, collapse Unknown Scheduled Monument (No. 10434) conditions Extensive significant problems i.e. under plough, collapse Unknown Scheduled Monument (No. 10323) conditions Extensive significant problems i.e. under plough, collapse Unknown Scheduled Monument (No. 10323) conditions i.e. under plough, collapse Unknown Scheduled Monument (No. 10323) conditions i.e. under plough, collapse Unknown Scheduled Monument (No. 10323) conditions i.e. under plough, collapse Unknown Scheduled Monument (No. 10323) conditions i.e. under plough, collapse Unknown Scheduled Monument (No. 10323) conditions i.e. under plough, collapse Unknown Unknown Scheduled Monument (No. 10323) conditions i.e. under plough, collapse Unknown Unknown Unknown Scheduled Monument (No. 10	DESIGNATION:	Scheduled Monument (No. 12197)	CONDITION:	,
Devicesine Private Contract: Share Gould 0.117.9750726 State NAME: Bowl barrow 170m south east of Strangways on Countess Farm, Amesbury Scheduled Monument (No. 10424) Condition: Extensive significant problems inc. under plough, collapse inc. under plou	PRINCIPAL VULNERABILITY:	Arable ploughing	TREND:	
Scheduled Monument (No. 10424) Scheduled Monument (No. 10424) Scheduled Monument (No. 10424) Scheduled Monument (No. 10424) Scheduled Monument (No. 10425) Scheduled Monument (No. 10426) Scheduled Monument (No. 10426) Scheduled Monument (No. 10426) Scheduled Monument (No. 10427) Scheduled Monument (No. 10428) Scheduled Monument (No. 10418) Scheduled Monument (No. 10418)	DWNERSHIP:		CONTACT:	
Scheduled Monument (No. 10424) Scheduled Monument (No. 10424) Scheduled Monument (No. 10424) Scheduled Monument (No. 10424) Scheduled Monument (No. 10425) Scheduled Monument (No. 10426) Scheduled Monument (No. 10426) Scheduled Monument (No. 10427) Scheduled Monument (No. 10418) Scheduled Monument (No. 10434) Scheduled Monument (No. 10434)	ITE NAME:	Bowl barrow 170m south east of Strangw	ays on Countess Fa	arm, Amesbury
i.e. under plough, collapse Private Private Bowl barrow 400m SSE of Strangways on Countess Farm, Amesbury Scheduled Monument (No. 10425) Scheduled Monument (No. 10425) Scheduled Monument (No. 10425) Scheduled Monument (No. 10425) Scheduled Monument (No. 10425) Scheduled Monument (No. 10425) Scheduled Monument (No. 10425) Scheduled Monument (No. 10425) Scheduled Monument (No. 10426) Scheduled Monument (No. 10418) Scheduled Monument (No. 10434) Scheduled Monument (DESIGNATION:		•	•
Arable ploughing TIRRLD. Unknown Shane Gould 0117 9750726		53.533.53 . IOHAMORE (140. 10 12 1)	CONDITION.	
Bowl barrow 400m SSE of Strangways on Countess Farm, Amesbury Scheduled Monument (No. 10425) Extensive significant problems i.e. under plough, collapse PRINCIPLA JULISTRABILITY: Arable ploughing TREND: Unknown OWNERSHIR Private CONTACT: Shane Gould 0117 9750726 Bowl barrow 60m west of A345 on Countess Farm, Amesbury Bosichamone Scheduled Monument (No. 10418) CONDITION: Extensive significant problems i.e. under plough, collapse PRINCIPLA JULISTRABILITY: Arable ploughing TREND: Unknown OWNERSHIR Private CONTACT: Shane Gould 0117 9750726 Bowl barrow 70m west of A345 on Countess Farm, Amesbury Desichamone Private CONTACT: Shane Gould 0117 9750726 Bowl barrow 70m west of A345 on Countess Farm, Amesbury Desichamone Scheduled Monument (No. 10434) CONDITION: Extensive significant problems i.e. under plough, collapse PRINCIPLA JULISTRABILITY: Arable ploughing TREND: Unknown OWNERSHIR Private CONTACT: Shane Gould 0117 9750726 Henge monument 400m south of Stonehenge Cottages, Amesbury DESICHAMONE Extensive significant problems i.e. under plough, collapse PRIVATION OWNERSHIR Private CONTACT: Shane Gould 0117 9750726 Henge monument 400m south of Stonehenge Cottages, Amesbury DESICHAMONE Extensive significant problems i.e. under plough, collapse PRIVATION OWNERSHIR Private CONTACT: Shane Gould 0117 9750726 Linear boundary earthwork 250m west of Stockport, Amesbury DESICHAMONE Extensive significant problems i.e. under plough, collapse Linear boundary earthwork 250m west of Stockport, Amesbury DESICHAMONE Extensive significant problems i.e. under plough, collapse TRENDE Unknown Arable ploughing TREND: Unknown Extensive significant problems i.e. under plough, collapse Linear boundary earthwork 250m west of Stockport, Amesbury DESICHAMONE UNREASHITY: Arable ploughing TREND: Unknown Extensive significant problems i.e. under plough, collapse	PRINCIPAL VULNERABILITY:	Arable ploughing	TREND:	1 0 1
Scheduled Monument (No. 10425) CONDITION: Extensive significant problems i.e. under plough, collapse i.e. under plough ing i.e. under plough ing i.e. under plough, collapse i.e. under plough, colla	OWNERSHIP:			
Scheduled Monument (No. 10425) Scheduled Monument (No. 10425) CONDITION: Extensive significant problems i.e. under plough, collapse RINCERALYULNERABUTY: Arable ploughing TREND: Unknown DESIGNATION: Scheduled Monument (No. 10418) CONDITION: Extensive significant problems i.e. under plough, collapse RINCERALYULNERABUTY: Arable ploughing TREND: Unknown Designation: Bowl barrow 70m west of A345 on Countess Farm, Amesbury DESIGNATION: Bowl barrow 70m west of A345 on Countess Farm, Amesbury DESIGNATION: Bowl barrow 70m west of A345 on Countess Farm, Amesbury DESIGNATION: Bowl barrow 70m west of A345 on Countess Farm, Amesbury DESIGNATION: Scheduled Monument (No. 10434) CONDITION: Extensive significant problems i.e. under plough, collapse Private DESIGNATION: Arable ploughing TREND: Unknown DYNNERSHIP: Private Henge monument 400m south of Stonehenge Cottages, Amesbury DESIGNATION: Scheduled Monument (No. 10323) CONDITION: Extensive significant problems i.e. under plough, collapse RINCEPALYULNERABUTY: DESIGNATION: Scheduled Monument (No. 10323) CONDITION: Extensive significant problems i.e. under plough, collapse RINCEPALYULNERABUTY: DESIGNATION: Scheduled Monument (No. 10323) CONDITION: Extensive significant problems i.e. under plough, collapse RINCEPALYULNERABUTY: DESIGNATION: Scheduled Monument (No. 28940) CONDITION: Extensive significant problems i.e. under plough, collapse Unknown DYNNERSHIP: Linear boundary earthwork 250m west of Stockport, Amesbury DESIGNATION: CONDITION: Extensive significant problems i.e. under plough, collapse Unknown DYNNERSHIP: Linear boundary earthwork 250m west of Stockport, Amesbury DESIGNATION: CONDITION: Extensive significant problems i.e. under plough, collapse Linear boundary earthwork 250m west of Stockport, Amesbury DESIGNATION: Linear boundary earthwork 250m west of Stockport, Amesbury DESIGNATION: Linear boundary earthwork 250m west of Stockport, Amesbury DESIGNATION: Linear boundary earthwork 250m west of S				
i.e. under plough, collapse Arable ploughing TREND: DWNERSHIP: Bowl barrow 60m west of A345 on Countess Farm, Amesbury SESSIMATION: Scheduled Monument (No. 10418) SESSIMATION: Arable ploughing TREND: Unknown Extensive significant problems i.e. under plough, collapse RINCIPAL VULNERABILITY: Arable ploughing TREND: Unknown DWNERSHIP: Bowl barrow 70m west of A345 on Countess Farm, Amesbury Scheduled Monument (No. 10434) SESSIMATION: Scheduled Monument (No. 10434) CONDITION: Extensive significant problems i.e. under plough, collapse RINCIPAL VULNERABILITY: Arable ploughing TREND: Unknown DWNERSHIP: Arable ploughing TREND: Unknown Extensive significant problems i.e. under plough, collapse RINCIPAL VULNERABILITY: Arable ploughing TREND: Unknown Extensive significant problems i.e. under plough, collapse TREND: Unknown DWNERSHIP: Arable ploughing TREND: Unknown Extensive significant problems i.e. under plough, collapse TREND: Unknown DWNERSHIP: Arable ploughing TREND: Unknown DWNERSHIP: Arable ploughing TREND: Unknown DWNERSHIP: Arable ploughing TREND: Unknown DWNERSHIP: Arable ploughing TREND: Unknown DWNERSHIP: Arable ploughing TREND: Unknown DWNERSHIP: Arable ploughing TREND: Unknown DWNERSHIP: Arable ploughing TREND: Unknown DWNERSHIP: Arable ploughing TREND: Unknown DWNERSHIP: Arable ploughing TREND: Unknown DWNERSHIP: Arable ploughing TREND: Unknown DWNERSHIP: Arable ploughing TREND: Unknown DWNERSHIP: Arable ploughing TREND: Unknown DWNERSHIP: Arable ploughing TREND: Unknown DWNERSHIP: Arable ploughing TREND: Unknown DWNERSHIP: Arable ploughing TREND: Unknown DWNERSHIP: Arable ploughing TREND: Unknown DWNERSHIP: Arable ploughing TREND: Unknown DWNERSHIP: Arable ploughing TREND: Unknown DWNERSHIP: Arable ploughing TREND: Unknown DWNERSHIP: Arable ploughing	SITE NAME:	Bowl barrow 400m SSE of Strangways on Countess Farm, Amesbury		
Arable ploughing TREND: Unknown Montership: Private Contract: Shane Gould 0117 9750726 STEINAME: Bowl barrow 60m west of A345 on Countess Farm, Amesbury DESIGNATION: Scheduled Monument (No. 10418) CONDITION: Extensive significant problems i.e. under plough, collapse PRINCIPAL VULNERABILITY: Arable ploughing TREND: Unknown DESIGNATION: Scheduled Monument (No. 10434) CONDITION: Extensive significant problems i.e. under plough, collapse PRINCIPAL VULNERABILITY: Scheduled Monument (No. 10434) CONDITION: Extensive significant problems i.e. under plough, collapse PRINCIPAL VULNERABILITY: Arable ploughing TREND: Unknown DESIGNATION: Scheduled Monument (No. 10434) CONDITION: Extensive significant problems i.e. under plough, collapse PRINCIPAL VULNERABILITY: Arable ploughing TREND: Unknown DESIGNATION: Scheduled Monument (No. 10323) CONDITION: Extensive significant problems i.e. under plough, collapse PRINCIPAL VULNERABILITY: Arable ploughing TREND: Unknown DESIGNATION: Scheduled Monument (No. 10323) CONDITION: Extensive significant problems i.e. under plough, collapse PRINCIPAL VULNERABILITY: Arable ploughing TREND: Unknown DESIGNATION: Scheduled Monument (No. 28940) CONDITION: Extensive significant problems i.e. under plough, collapse PRINCIPAL VULNERABILITY: Scheduled Monument (No. 28940) CONDITION: Extensive significant problems i.e. under plough, collapse PRINCIPAL VULNERABILITY: Arable ploughing TREND: Unknown Extensive significant problems i.e. under plough, collapse	DESIGNATION:	Scheduled Monument (No. 10425)	CONDITION:	
Bowl barrow 60m west of A345 on Countess Farm, Amesbury Scheduled Monument (No. 10418) CONDITION: Extensive significant problems i.e. under plough, collapse Unknown Private Bowl barrow 70m west of A345 on Countess Farm, Amesbury Strename: Bowl barrow 70m west of A345 on Countess Farm, Amesbury Scheduled Monument (No. 10434) CONDITION: Extensive significant problems i.e. under plough, collapse Unknown Scheduled Monument (No. 10434) CONDITION: Extensive significant problems i.e. under plough, collapse Unknown Designation: Arable ploughing TREND: Unknown Devinership: Private CONTACT: Shane Gould 0117 9750726 Strename: Henge monument 400m south of Stonehenge Cottages, Amesbury Designation: Scheduled Monument (No. 10323) CONDITION: Extensive significant problems i.e. under plough, collapse Unknown Designation: Scheduled Monument (No. 10323) CONDITION: Extensive significant problems i.e. under plough, collapse Unknown Designation: Scheduled Monument (No. 10323) CONDITION: Extensive significant problems i.e. under plough, collapse Unknown Designation: Scheduled Monument (No. 28940) CONTACT: Shane Gould 0117 9750726 Extensive significant problems i.e. under plough, collapse Unknown Designation: Scheduled Monument (No. 28940) CONDITION: Extensive significant problems i.e. under plough, collapse Unknown Designation: Scheduled Monument (No. 28940) CONDITION: Extensive significant problems i.e. under plough, collapse Unknown Designation: Scheduled Monument (No. 28940) CONDITION: Extensive significant problems i.e. under plough, collapse Unknown Designation: Scheduled Monument (No. 28940) CONDITION: Extensive significant problems i.e. under plough, collapse Unknown Designation: Extensive significant problems i.e. under plough, collapse Unknown Designation: Extensive significant problems i.e. under plough, collapse				, ,
Bowl barrow 60m west of A345 on Countess Farm, Amesbury DESIGNATION: Scheduled Monument (No. 10418) CONDITION: Extensive significant problems i.e. under plough, collapse PRINCIPAL VULNERABILITY: Arable ploughing TREND: Unknown DESIGNATION: Scheduled Monument (No. 10434) CONDITION: Extensive significant problems i.e. under plough, collapse PRINCIPAL VULNERABILITY: Arable ploughing TREND: Unknown DOWNERSHIP: Private CONTACT: Shane Gould 0117 9750726 BY THEND: Unknown DOWNERSHIP: Private CONTACT: Shane Gould 0117 9750726 BY THEND: Unknown DESIGNATION: Scheduled Monument (No. 10323) CONTACT: Shane Gould 0117 9750726 BY THEND: Unknown DESIGNATION: Scheduled Monument (No. 10323) CONDITION: Extensive significant problems i.e. under plough, collapse PRINCIPAL VULNERABILITY: Arable ploughing TREND: Unknown DOWNERSHIP: Drivate CONTACT: Shane Gould 0117 9750726 BY THEND: Unknown DOWNERSHIP: Drivate CONTACT: Shane Gould 0117 9750726 BY THEND: Unknown DESIGNATION: Scheduled Monument (No. 28940) CONDITION: Extensive significant problems i.e. under plough, collapse DESIGNATION: Scheduled Monument (No. 28940) CONDITION: Extensive significant problems i.e. under plough, collapse THEND: Unknown DESIGNATION: Scheduled Monument (No. 28940) CONDITION: Extensive significant problems i.e. under plough, collapse THEND: Unknown THEND: Unknown DESIGNATION: Scheduled Monument (No. 28940) CONDITION: Extensive significant problems i.e. under plough, collapse				
Scheduled Monument (No. 10418) CONDITION: Extensive significant problems i.e. under plough, collapse PRINCIPAL VULNERABILITY: Arable ploughing TREND: Unknown DWNERSHIP: Private CONTACT: Shane Gould 0117 9750726 BOWLERSHIP: Bowl barrow 70m west of A345 on Countess Farm, Amesbury DESIGNATION: Scheduled Monument (No. 10434) CONDITION: Extensive significant problems i.e. under plough, collapse PRINCIPAL VULNERABILITY: Arable ploughing TREND: Unknown DWNERSHIP: Private CONTACT: Shane Gould 0117 9750726 BETE NAME: Henge monument 400m south of Stonehenge Cottages, Amesbury DESIGNATION: Scheduled Monument (No. 10323) CONDITION: Extensive significant problems i.e. under plough, collapse PRINCIPAL VULNERABILITY: Arable ploughing TREND: Unknown DWNERSHIP: Private CONTACT: Shane Gould 0117 9750726 BETE NAME: Unknown DWNERSHIP: Private CONTACT: Shane Gould 0117 9750726 BETE NAME: Unknown DWNERSHIP: Private CONTACT: Shane Gould 0117 9750726 BETE NAME: Linear boundary earthwork 250m west of Stockport, Amesbury DESIGNATION: Scheduled Monument (No. 28940) CONDITION: Extensive significant problems i.e. under plough, collapse Linear boundary earthwork 250m west of Stockport, Amesbury DESIGNATION: Scheduled Monument (No. 28940) CONDITION: Extensive significant problems i.e. under plough, collapse Linear boundary earthwork 250m west of Stockport, Amesbury DESIGNATION: Arable ploughing TREND: Unknown	OWNERSHIP:	Private	CONTACT:	Snane Gould 011/9/50/26
i.e. under plough, collapse PRINCIPAL VULNERABILITY: Arable ploughing TREND: Unknown OWNERSHIP: Private CONTACT: Shane Gould 0117 9750726 BOWL barrow 70m west of A345 on Countess Farm, Amesbury DESIGNATION: Scheduled Monument (No. 10434) CONDITION: Extensive significant problems i.e. under plough, collapse PRINCIPAL VULNERABILITY: Arable ploughing TREND: Unknown OWNERSHIP: Private CONTACT: Shane Gould 0117 9750726 Henge monument 400m south of Stonehenge Cottages, Amesbury DESIGNATION: Scheduled Monument (No. 10323) CONDITION: Extensive significant problems i.e. under plough, collapse PRINCIPAL VULNERABILITY: Arable ploughing TREND: Unknown OWNERSHIP: Private CONTACT: Shane Gould 0117 9750726 STEE NAME: Linear boundary earthwork 250m west of Stockport, Amesbury DESIGNATION: Scheduled Monument (No. 28940) CONDITION: Extensive significant problems i.e. under plough, collapse PRINCIPAL VULNERABILITY: Scheduled Monument (No. 28940) CONDITION: Extensive significant problems i.e. under plough, collapse PRINCIPAL VULNERABILITY: Arable ploughing TREND: Unknown Scheduled Monument (No. 28940) CONDITION: Extensive significant problems i.e. under plough, collapse PRINCIPAL VULNERABILITY: Arable ploughing TREND: Unknown Unknown	SITE NAME:	Bowl barrow 60m west of A345 on Coun	tess Farm, Amesbur	γ
PRINCIPAL VULNERABILITY: Arable ploughing TREND: Unknown OWNERSHIP: Private CONTACT: Shane Gould 0117 9750726 SITE NAME: Bowl barrow 70m west of A345 on Countess Farm, Amesbury DESIGNATION: Scheduled Monument (No. 10434) CONDITION: Extensive significant problems i.e. under plough, collapse PRINCIPAL VULNERABILITY: Arable ploughing TREND: Unknown OWNERSHIP: Private CONTACT: Shane Gould 0117 9750726 SITE NAME: Henge monument 400m south of Stonehenge Cottages, Amesbury DESIGNATION: Scheduled Monument (No. 10323) CONDITION: Extensive significant problems i.e. under plough, collapse PRINCIPAL VULNERABILITY: Arable ploughing TREND: Unknown OWNERSHIP: Private CONTACT: Shane Gould 0117 9750726 SITE NAME: Linear boundary earthwork 250m west of Stockport, Amesbury DESIGNATION: Scheduled Monument (No. 28940) CONDITION: Extensive significant problems i.e. under plough, collapse PRINCIPAL VULNERABILITY: Arable ploughing TREND: Unknown DESIGNATION: Scheduled Monument (No. 28940) CONDITION: Extensive significant problems i.e. under plough, collapse PRINCIPAL VULNERABILITY: Arable ploughing TREND: Unknown	DESIGNATION:	Scheduled Monument (No. 10418)	CONDITION:	
Bowl barrow 70m west of A345 on Countess Farm, Amesbury DESIGNATION: Scheduled Monument (No. 10434) CONDITION: Extensive significant problems i.e. under plough, collapse PRINCIPAL VULNERABILITY: Arable ploughing TREND: Unknown CONTACT: Shane Gould 0117 9750726 Extensive significant problems i.e. under plough, collapse CONTACT: Shane Gould 0117 9750726 TREND: Unknown CONDITION: Extensive significant problems i.e. under plough, collapse PRINCIPAL VULNERABILITY: Arable ploughing TREND: Unknown CONTACT: Shane Gould 0117 9750726 Extensive significant problems i.e. under plough, collapse PRINCIPAL VULNERABILITY: Arable ploughing TREND: Unknown CONTACT: Shane Gould 0117 9750726 Extensive significant problems i.e. under plough, collapse PRINCIPAL VULNERABILITY: DESIGNATION: Scheduled Monument (No. 28940) CONDITION: Extensive significant problems i.e. under plough, collapse PRINCIPAL VULNERABILITY: Arable ploughing TREND: Unknown CONDITION: Extensive significant problems i.e. under plough, collapse PRINCIPAL VULNERABILITY: Arable ploughing TREND: Unknown	DDINICIDAL VILILNIED A DILITY.	Arable plaughing	TRENID:	
Bowl barrow 70m west of A345 on Countess Farm, Amesbury DESIGNATION: Scheduled Monument (No. 10434) CONDITION: Extensive significant problems i.e. under plough, collapse PRINCIPAL VULNERABILITY: Arable ploughing TREND: Unknown CONTACT: Shane Gould 0117 9750726 STE NAME: Henge monument 400m south of Stonehenge Cottages, Amesbury DESIGNATION: Scheduled Monument (No. 10323) CONDITION: Extensive significant problems i.e. under plough, collapse PRINCIPAL VULNERABILITY: Arable ploughing TREND: Unknown OWNERSHIP: Linear boundary earthwork 250m west of Stockport, Amesbury DESIGNATION: Scheduled Monument (No. 28940) CONDITION: Extensive significant problems i.e. under plough, collapse CONTACT: CONDITION: Extensive significant problems i.e. under plough, collapse PRINCIPAL VULNERABILITY: Arable ploughing TREND: Unknown				
Scheduled Monument (No. 10434) CONDITION: Extensive significant problems i.e. under plough, collapse PRINCIPAL VULNERABILITY: Arable ploughing TREND: Unknown Shane Gould 0117 9750726 TREND: Shane Gould 0117 9750726 TREND: Extensive significant problems i.e. under plough, collapse Private CONTACT: Shane Gould 0117 9750726 TREND: Extensive significant problems i.e. under plough, collapse PRINCIPAL VULNERABILITY: Arable ploughing TREND: Unknown DOWNERSHIP: Private CONTACT: Shane Gould 0117 9750726 TREND: Unknown Scheduled Monument (No. 28940) CONDITION: Extensive significant problems i.e. under plough, collapse CONTACT: Shane Gould 0117 9750726 TREND: Unknown CONDITION: Extensive significant problems i.e. under plough, collapse PRINCIPAL VULNERABILITY: Arable ploughing TREND: Unknown	OWNERSHIP:	Hivate	CONTACT:	Stratile Gould 0117 7730720
i.e. under plough, collapse PRINCIPAL VULNERABILITY: Arable ploughing TREND: Unknown DWNERSHIP: Private CONTACT: Shane Gould 0117 9750726 Henge monument 400m south of Stonehenge Cottages, Amesbury DESIGNATION: Scheduled Monument (No. 10323) CONDITION: Extensive significant problems i.e. under plough, collapse PRINCIPAL VULNERABILITY: Arable ploughing TREND: Unknown DWNERSHIP: Private CONTACT: Shane Gould 0117 9750726 STE NAME: Linear boundary earthwork 250m west of Stockport, Amesbury DESIGNATION: Scheduled Monument (No. 28940) CONDITION: Extensive significant problems i.e. under plough, collapse PRINCIPAL VULNERABILITY: Arable ploughing TREND: Unknown Unknown	SITE NAME:	Bowl barrow 70m west of A345 on Coun	tess Farm,Amesbur	-у
PRINCIPAL VULNERABILITY: Arable ploughing TREND: Unknown OWNERSHIP: Private CONTACT: Shane Gould 0117 9750726 Henge monument 400m south of Stonehenge Cottages, Amesbury DESIGNATION: Scheduled Monument (No. 10323) CONDITION: Extensive significant problems i.e. under plough, collapse PRINCIPAL VULNERABILITY: Arable ploughing TREND: Unknown OWNERSHIP: Private CONTACT: Shane Gould 0117 9750726 Linear boundary earthwork 250m west of Stockport, Amesbury DESIGNATION: Scheduled Monument (No. 28940) CONDITION: Extensive significant problems i.e. under plough, collapse PRINCIPAL VULNERABILITY: Arable ploughing TREND: Unknown	DESIGNATION:	Scheduled Monument (No. 10434)	CONDITION:	· ·
Henge monument 400m south of Stonehenge Cottages, Amesbury Scheduled Monument (No. 10323) Scheduled Monument (No. 10323) CONDITION: Extensive significant problems i.e. under plough, collapse PRINCIPAL VULNERABILITY: Arable ploughing TREND: Unknown DWNERSHIP: Private CONTACT: Shane Gould 0117 9750726 Linear boundary earthwork 250m west of Stockport, Amesbury DESIGNATION: Scheduled Monument (No. 28940) CONDITION: Extensive significant problems i.e. under plough, collapse PRINCIPAL VULNERABILITY: Arable ploughing TREND: Unknown		A 11 1 1		, ,
Henge monument 400m south of Stonehenge Cottages, Amesbury DESIGNATION: Scheduled Monument (No. 10323) CONDITION: Extensive significant problems i.e. under plough, collapse PRINCIPAL VULNERABILITY: Arable ploughing TREND: Unknown DWNERSHIP: CONTACT: Shane Gould 0117 9750726 ESTE NAME: Linear boundary earthwork 250m west of Stockport, Amesbury DESIGNATION: Scheduled Monument (No. 28940) CONDITION: Extensive significant problems i.e. under plough, collapse PRINCIPAL VULNERABILITY: Arable ploughing TREND: Unknown				
DESIGNATION: Scheduled Monument (No. 10323) CONDITION: Extensive significant problems i.e. under plough, collapse PRINCIPAL VULNERABILITY: Arable ploughing TREND: Unknown CONTACT: Shane Gould 0117 9750726 DESIGNATION: Extensive significant problems i.e. under plough, collapse CONTACT: Shane Gould 0117 9750726 DESIGNATION: Extensive significant problems i.e. under plough, collapse PRINCIPAL VULNERABILITY: Arable ploughing TREND: Unknown	DWNERSHIP:	Private	CONTACT:	Snane Gould UTT/ 9/50/26
i.e. under plough, collapse PRINCIPAL VULNERABILITY: Arable ploughing TREND: Unknown DWNERSHIP: Private CONTACT: Shane Gould 0117 9750726 Linear boundary earthwork 250m west of Stockport, Amesbury DESIGNATION: Scheduled Monument (No. 28940) CONDITION: Extensive significant problems i.e. under plough, collapse PRINCIPAL VULNERABILITY: Arable ploughing TREND: Unknown	SITE NAME:	Henge monument 400m south of Stonehe	enge Cottages,Ame	sbury
PRINCIPAL VULNERABILITY: Arable ploughing TREND: Unknown OWNERSHIP: Private CONTACT: Shane Gould 0117 9750726 SITE NAME: Linear boundary earthwork 250m west of Stockport, Amesbury DESIGNATION: Scheduled Monument (No. 28940) CONDITION: Extensive significant problems i.e. under plough, collapse PRINCIPAL VULNERABILITY: Arable ploughing TREND: Unknown	DESIGNATION:	Scheduled Monument (No. 10323)	CONDITION:	
Linear boundary earthwork 250m west of Stockport, Amesbury DESIGNATION: Scheduled Monument (No. 28940) CONDITION: Extensive significant problems i.e. under plough, collapse PRINCIPAL VULNERABILITY: Arable ploughing TREND: Unknown		Arable ploughing	TREND:	
DESIGNATION: Scheduled Monument (No. 28940) CONDITION: Extensive significant problems i.e. under plough, collapse PRINCIPAL VULNERABILITY: Arable ploughing TREND: Unknown	PRINCIPAL VULNERABILITY:	, " 4510 P10461 III 16		61 6 110117.075.070.4
i.e. under plough, collapse PRINCIPAL VULNERABILITY: Arable ploughing TREND: Unknown			CONTACT:	Shane Gould 0117 9750726
principal vulnerability: Arable ploughing trend: Unknown	OWNERSHIP:	Private		
	OWNERSHIP: SITE NAME:	Private Linear boundary earthwork 250m west of	f Stockport, Amesb	ury Extensive significant problems
	OWNERSHIP: SITE NAME: DESIGNATION:	Private Linear boundary earthwork 250m west of Scheduled Monument (No. 28940)	f Stockport, Amesbo	ury Extensive significant problems i.e. under plough, collapse
	PRINCIPAL VULNERABILITY: OWNERSHIP: SITE NAME: DESIGNATION: PRINCIPAL VULNERABILITY: OWNERSHIP:	Private Linear boundary earthwork 250m west of Scheduled Monument (No. 28940)	f Stockport, Amesbo	ury Extensive significant problems i.e. under plough, collapse

- A Immediate risk of further rapid deterioration or loss of fabric; no solution agreed.

 B Immediate risk of further rapid deterioration or loss of fabric; solution agreed but not yet implemented.
- C Slow decay; no solution agreed.
- D Slow decay; solution agreed but not yet implemented.
- E Under repair or in fair to good repair, but no user identified; or under threat of vacancy with no obvious new user (applicable only to buildings capable of beneficial use).
- F Repair scheme in progress and (where applicable) end use or user identified; functionally redundant buildings with new use agreed but not yet implemented.

NOTE:
If the priority category
has changed since the 2009
register, the previous category
is given in brackets.

ABBREVIATIONS

SITE NAME:	Linear boundary earthwork on Amesbury Down west of Stock Bottom, Amesbury			
DESIGNATION:	Scheduled Monument (No. 28935)	CONDITION:	Generally unsatisfactory with major localised problems	
PRINCIPAL VULNERABILITY:	Arable ploughing	TREND:	Unknown	
OWNERSHIP:	Private	CONTACT:	Shane Gould 0117 9750726	
SITE NAME:	Pond barrow 400m south east of Strangw	ays, Amesbury		
DESIGNATION:	Scheduled Monument (No. 10412)	CONDITION:	Extensive significant problems i.e. under plough, collapse	
PRINCIPAL VULNERABILITY:	Arable ploughing	TREND:	Unknown	
OWNERSHIP:	Private	CONTACT:	Shane Gould 0117 9750726	
SITE NAME:	Pond barrow 480m west of Olddown Bar	n on Amesbury Do	own, Amesbury	
DESIGNATION:	Scheduled Monument (No. 28934)	CONDITION:	Unknown	
PRINCIPAL VULNERABILITY:	Arable ploughing	TREND:	Unknown	
OWNERSHIP:	Private	CONTACT:	Shane Gould 0117 9750726	
SITE NAME:	Three bell barrows 300m north east of New Barn, Earl's Farm Down, Amesbury			
DESIGNATION:	Scheduled Monument (No. 12202)	CONDITION:	Generally unsatisfactory with major localised problems	
PRINCIPAL VULNERABILITY:	Arable ploughing	TREND:	Stable	
OWNERSHIP:	Private	CONTACT:	Shane Gould 0117 9750726	
SITE NAME:	Settlement east of Ashtonfield (Cotswold	Community), Ashto	on Keynes	
DESIGNATION:	Scheduled Monument (No. WI902)	CONDITION:	Extensive significant problems i.e. under plough, collapse	
PRINCIPAL VULNERABILITY:	Arable ploughing	TREND:	Unknown	
OWNERSHIP:	Local Authority	CONTACT:	Shane Gould 0117 9750726	
SITE NAME:	A henge, four Bronze Age barrows and pa	rt of a Roman road	d 500m south west of Fox Covert, Avebu	
DESIGNATION:	Scheduled Monument (No. 21765)	CONDITION:	Extensive significant problems i.e. under plough, collapse	
PRINCIPAL VULNERABILITY:	Arable ploughing	TREND:	Unknown	
OWNERSHIP:	Government or Agency	CONTACT:	Shane Gould 0117 9750726	
SITE NAME:	Beckhampton round barrow cemetery 15	0m north east of the	ne 'Waggon and Horses', Avebury	
DESIGNATION:	Scheduled Monument (No. 21751)	CONDITION:	Generally satisfactory but with significant localised problems	
PRINCIPAL VULNERABILITY:	Extensive animal burrowing	TREND:	Declining	
OWNERSHIP:	Private	CONTACT:	Shane Gould 0117 9750726	
SITE NAME:	Bell barrow forming part of a round barro 400m north east of West Kennett Farm o		ebury	
DESIGNATION:	Scheduled Monument (No. 21726)	CONDITION:	Generally satisfactory but with significant localised problems	
PRINCIPAL VULNERABILITY:	Vandalism	TREND:	Declining	
OWNERSHIP:	Private	CONTACT:	Shane Gould 0117 9750726	

- A Immediate risk of further rapid deterioration or loss of fabric; no solution agreed.

 B Immediate risk of further rapid deterioration or loss of fabric; solution agreed but not yet implemented.
- C Slow decay; no solution agreed.
- D Slow decay; solution agreed but not yet implemented.
- E Under repair or in fair to good repair, but no user identified; or under threat of vacancy with no obvious new user (applicable only to buildings capable of beneficial use).
- F Repair scheme in progress and (where applicable) end use or user identified; functionally redundant buildings with new use agreed but not yet implemented.

SITE NAME:	Bowl barrow 200m south of Green Street forming part of a round barrow cemetery			
DESIGNATION:	Scheduled Monument (No. 21743)	CONDITION:	Extensive significant problems	
			i.e. under plough, collapse	
PRINCIPAL VULNERABILITY:	Arable ploughing	TREND:	Unknown	
OWNERSHIP:	Private	CONTACT:	Shane Gould 0117 9750726	
SITE NAME:	Bowl barrow 50m south of The Sanctuary forming part of the Seven Barrow Hill rou		ry,Avebury	
DESIGNATION:	Scheduled Monument (No. 21762)	CONDITION:	Generally satisfactory but with significant localised problems	
PRINCIPAL VULNERABILITY:	Extensive animal burrowing	TREND:	Unknown	
OWNERSHIP:	Private	CONTACT:	Shane Gould 0117 9750726	
SITE NAME:	Bowl barrow 770m south west of the jund forming part of a round barrow cemetery			
DESIGNATION:	Scheduled Monument (No. 21745)	CONDITION:	Extensive significant problems i.e. under plough, collapse	
PRINCIPAL VULNERABILITY:	Arable ploughing	TREND:	Unknown	
OWNERSHIP:	Private	CONTACT:	Shane Gould 0117 9750726	
SITE NAME:	Bowl barrow 900m SSE of Green Bank, Av	ebury		
DESIGNATION:	Scheduled Monument (No. 21895)	CONDITION:	Extensive significant problems i.e. under plough, collapse	
PRINCIPAL VULNERABILITY:	Arable ploughing	TREND:	Unknown	
OWNERSHIP:	Private	CONTACT:	Shane Gould 0117 9750726	
SITE NAME:	Bowl barrow forming part of a Bronze Age cemetery 400m north east of West Kennett Farm on Overton Hill, Avebury			
DESIGNATION:	Scheduled Monument (No. 21724)	CONDITION:	Generally satisfactory but with significant localised problems	
PRINCIPAL VULNERABILITY:	Vandalism	TREND:	Declining	
OWNERSHIP:	Private	CONTACT:	Shane Gould 0117 9750726	
SITE NAME:	Bowl barrow immediately west of the Rid	geway, 400m north	east of its junction with Green Street, Ave	
DESIGNATION:	Scheduled Monument (No. 21740)	CONDITION:	Extensive significant problems i.e. under plough, collapse	
PRINCIPAL VULNERABILITY:	Arable ploughing	TREND:	Unknown	
OWNERSHIP:	Private	CONTACT:	Shane Gould 0117 9750726	
SITE NAME:	Earthwork enclosure 950m SSE of Manor	Farm, Avebury		
DESIGNATION:	Scheduled Monument (No. 21897)	CONDITION:	Extensive significant problems	
DDINICIDAL VI II NIEDADII ITV	Arable ploughing	TDENID.	i.e. under plough, collapse Unknown	
PRINCIPAL VULNERABILITY: OWNERSHIP:	Private	TREND: CONTACT:	Shane Gould 0117 9750726	
ZVVINEROPIIF.	TIVALC	CONTACT:	Sharie Godid 0117 7730720	
SITE NAME:	Group of six round barrows forming part 400m north-east of West Kennett Farm, A		emetery	
DESIGNATION:	Scheduled Monument (No. 21723)	CONDITION:	Generally satisfactory but with significant localised problems	
PRINCIPAL VULNERABILITY:	Vandalism	TREND:	Declining	
OWNERSHIP:	Private	CONTACT:	Shane Gould 0117 9750726	
			ADDDEWATIONS	
RIORITY (FOR BUILDINGS)			ABBREVIATIONS	

- PRIORITY (FOR BUILDINGS)

 A Immediate risk of further rapid deterioration or loss of fabric; no solution agreed.

 B Immediate risk of further rapid deterioration or loss of fabric; solution agreed but not yet implemented.
- C Slow decay; no solution agreed.
- D Slow decay; solution agreed but not yet implemented.
- E Under repair or in fair to good repair, but no user identified; or under threat of vacancy with no obvious new user (applicable only to buildings capable of beneficial use).
- F Repair scheme in progress and (where applicable) end use or user identified; functionally redundant buildings with new use agreed but not yet implemented.

NOTE: NOTE: If the priority category has changed since the 2009 register, the previous category is given in brackets.

ABBREVIATIONS CA LB/LBs NP RPG SM/SMs UA WHS

ITE NAME:	Pair of round barrows 400m west of the I situated on Avebury Down, Avebury	Ridgeway, forming p	art of a round barrow cemetery
DESIGNATION:	Scheduled Monument (No. 21730)	CONDITION:	Extensive significant problems i.e. under plough, collapse
PRINCIPAL VULNERABILITY:	Extensive animal burrowing	TREND:	Declining
OWNERSHIP:	Private	CONTACT:	Shane Gould 0117 9750726
SITE NAME:	Pair of round barrows forming part of the 400m north east of West Kennett Farm, A		barrow cemetery
DESIGNATION:	Scheduled Monument (No. 21725)	CONDITION:	Extensive significant problems i.e. under plough, collapse
PRINCIPAL VULNERABILITY:	Arable ploughing	TREND:	Unknown
DWNERSHIP:	Private	CONTACT:	Shane Gould 0117 9750726
ITE NAME:	Remains of 'Falkner's Circle', a Neolithic s	tone circle 180m ea	ast of the West Kennet Avenue, Avebury
DESIGNATION:	Scheduled Monument (No. 21737)	CONDITION:	Extensive significant problems i.e. under plough, collapse
PRINCIPAL VULNERABILITY:	Arable ploughing	TREND:	Declining
OWNERSHIP:	Private	CONTACT:	Shane Gould 0117 9750726
SITE NAME:	Round barrow cemetery 400m south of A	vebury henge mon	ument on Waden Hill, Avebury
DESIGNATION:	Scheduled Monument (No. 21750)	CONDITION:	Generally unsatisfactory with major localised problems
PRINCIPAL VULNERABILITY:	Arable ploughing	TREND:	Declining
OWNERSHIP:	Private	CONTACT:	Shane Gould 0117 9750726
SITE NAME:	Ten barrows forming part of Fox Covert i	round barrow ceme	etery, West Down, Avebury
DESIGNATION:	Scheduled Monument (No. 21752)	CONDITION:	Generally unsatisfactory
	(with major localised problems
PRINCIPAL VULNERABILITY:	Extensive animal burrowing	TREND:	Declining
OWNERSHIP:	Private	CONTACT:	Shane Gould 0117 9750726
SITE NAME:	West Kennet Avenue and an earthwork ba	ank east of West Ke	ennett Farm, Avebury
DESIGNATION:	Scheduled Monument (No. 28131)	CONDITION:	Generally satisfactory but with significant localised problems
PRINCIPAL VULNERABILITY:	Extensive vehicle damage/erosion	TREND:	Declining
OWNERSHIP:	Private	CONTACT:	Shane Gould 0117 9750726
TITE NAME:	West Kennett Farm palisaded enclosures,	Avebury	
DESIGNATION:	Scheduled Monument (No. 10380)	CONDITION:	Extensive significant problems i.e. under plough, collapse
PRINCIPAL VULNERABILITY:	Arable ploughing	TREND:	Unknown
OWNERSHIP:	Private	CONTACT:	Shane Gould 0117 9750726
SITE NAME:	Grovely Ditch, Barford St Martin		
DESIGNATION:	Scheduled Monument (No. WI456)	CONDITION:	Generally unsatisfactory with major localised problems
PRINCIPAL VULNERABILITY:	Arable ploughing	TREND:	Unknown

- A Immediate risk of further rapid deterioration or loss of fabric; no solution agreed.

 Immediate risk of further rapid deterioration or loss of fabric; solution agreed but not yet implemented.
- C Slow decay; no solution agreed.
- D Slow decay; solution agreed but not yet implemented.
- F Repair scheme in progress and (where applicable) end use or user identified; functionally redundant buildings with new use agreed but not yet implemented. E Under repair or in fair to good repair, but no user identified; or under threat of vacancy with no obvious new user (applicable only to buildings capable of beneficial use).

NOTE:
If the priority category
has changed since the 2009
register, the previous category
is given in brackets.

ABBREVIATIONS

SITE NAME:	Berwick Coombe ditch, Berwick St John		
DESIGNATION:	Scheduled Monument (No.WI472)	CONDITION:	Generally satisfactory but with minor localised problems
PRINCIPAL VULNERABILITY:	Arable clipping	TREND:	Declining
OWNERSHIP:	Private	CONTACT:	Shane Gould 0117 9750726
SITE NAME:	Bowl barrow west of Rotherley Wood, 750	0m WNW of Park	Cottage, Berwick St John
DESIGNATION:	Scheduled Monument (No. 33561)	CONDITION:	Extensive significant problems i.e. under plough, collapse
PRINCIPAL VULNERABILITY:	Arable ploughing	TREND:	Unknown
OWNERSHIP:	Private	CONTACT:	Shane Gould 0117 9750726
SITE NAME:	Winkelbury Hill earthworks, Berwick St Jo	ohn	
DESIGNATION:	Scheduled Monument (No. WI469)	CONDITION:	Generally unsatisfactory with major localised problems
PRINCIPAL VULNERABILITY:	Arable ploughing	TREND:	Unknown
OWNERSHIP:	Private	CONTACT:	Shane Gould 0117 9750726
TITE NAME.	Winkelbury Hill round barrows, Berwick S	St John	
SITE NAME:	,	oc joilli	
DESIGNATION:	Scheduled Monument (No. WI470)	CONDITION:	Extensive significant problems i.e. under plough, collapse
PRINCIPAL VULNERABILITY:	Arable ploughing	TREND:	Unknown
OWNERSHIP:	Private	CONTACT:	Shane Gould 0117 9750726
SITE NAME:	Bell barrow situated between Bishop's Car	nnings Down and E	aston Down, Bishops Cannings
DESIGNATION:	Scheduled Monument (No. 21866)	CONDITION:	Extensive significant problems
			i.e. under plough, collapse
'RINCIPAL VULNERABILITY:	Arable ploughing	TREND:	i.e. under plough, collapse Unknown
	Arable ploughing Government or Agency	TREND: CONTACT:	
OWNERSHIP:	Government or Agency Bowl barrow 1070m NNW of Baltic Farm	CONTACT:	Unknown Shane Gould 0117 9750726
OWNERSHIP: SITE NAME:	Government or Agency	CONTACT:	Unknown Shane Gould 0117 9750726 Cannings Extensive significant problems
OWNERSHIP: SITE NAME: DESIGNATION:	Government or Agency Bowl barrow 1070m NNW of Baltic Farm forming part of a barrow cemetery on No	contact: orth Down, Bishops	Unknown Shane Gould 0117 9750726 Cannings
OWNERSHIP: SITE NAME: DESIGNATION: PRINCIPAL VULNERABILITY:	Government or Agency Bowl barrow 1070m NNW of Baltic Farm forming part of a barrow cemetery on No Scheduled Monument (No. 21885)	CONTACT: orth Down, Bishops CONDITION:	Unknown Shane Gould 0117 9750726 Cannings Extensive significant problems i.e. under plough, collapse
OWNERSHIP: SITE NAME: DESIGNATION: PRINCIPAL VULNERABILITY: OWNERSHIP:	Bowl barrow 1070m NNW of Baltic Farm forming part of a barrow cemetery on No Scheduled Monument (No. 21885) Arable ploughing	contact: orth Down, Bishops condition: trend: contact:	Unknown Shane Gould 0117 9750726 Cannings Extensive significant problems i.e. under plough, collapse Unknown Shane Gould 0117 9750726
OWNERSHIP: SITE NAME: DESIGNATION: PRINCIPAL VULNERABILITY: OWNERSHIP: SITE NAME:	Bowl barrow 1070m NNW of Baltic Farm forming part of a barrow cemetery on No Scheduled Monument (No. 21885) Arable ploughing Government or Agency	contact: orth Down, Bishops condition: trend: contact:	Unknown Shane Gould 0117 9750726 Cannings Extensive significant problems i.e. under plough, collapse Unknown Shane Gould 0117 9750726 Hill, Bishops Cannings Extensive significant problems
OWNERSHIP: SITE NAME: DESIGNATION: PRINCIPAL VULNERABILITY: OWNERSHIP: SITE NAME: DESIGNATION:	Bowl barrow 1070m NNW of Baltic Farm forming part of a barrow cemetery on No Scheduled Monument (No. 21885) Arable ploughing Government or Agency Bowl barrow 150m east of the wireless sta	contact: orth Down, Bishops condition: trend: contact: ation on Morgan's	Unknown Shane Gould 0117 9750726 Cannings Extensive significant problems i.e. under plough, collapse Unknown Shane Gould 0117 9750726 Hill, Bishops Cannings
OWNERSHIP: SITE NAME: DESIGNATION: PRINCIPAL VULNERABILITY: SITE NAME: DESIGNATION: PRINCIPAL VULNERABILITY:	Bowl barrow 1070m NNW of Baltic Farm forming part of a barrow cemetery on No Scheduled Monument (No. 21885) Arable ploughing Government or Agency Bowl barrow 150m east of the wireless states and scheduled Monument (No. 28107)	CONTACT: Orth Down, Bishops CONDITION: TREND: CONTACT: ation on Morgan's CONDITION:	Unknown Shane Gould 0117 9750726 Cannings Extensive significant problems i.e. under plough, collapse Unknown Shane Gould 0117 9750726 Hill, Bishops Cannings Extensive significant problems i.e. under plough, collapse
PRINCIPAL VULNERABILITY: OWNERSHIP: SITE NAME: DESIGNATION: PRINCIPAL VULNERABILITY: OWNERSHIP: SITE NAME: DESIGNATION: PRINCIPAL VULNERABILITY: OWNERSHIP: SITE NAME: SITE NAME:	Bowl barrow 1070m NNW of Baltic Farm forming part of a barrow cemetery on No Scheduled Monument (No. 21885) Arable ploughing Government or Agency Bowl barrow 150m east of the wireless states and scheduled Monument (No. 28107) Arable ploughing	CONTACT: Orth Down, Bishops CONDITION: TREND: CONTACT: ation on Morgan's CONDITION: TREND: CONTACT:	Unknown Shane Gould 0117 9750726 Cannings Extensive significant problems i.e. under plough, collapse Unknown Shane Gould 0117 9750726 Hill, Bishops Cannings Extensive significant problems i.e. under plough, collapse Unknown
OWNERSHIP: SITE NAME: DESIGNATION: PRINCIPAL VULNERABILITY: OWNERSHIP: DESIGNATION: PRINCIPAL VULNERABILITY: OWNERSHIP:	Bowl barrow 1070m NNW of Baltic Farm forming part of a barrow cemetery on No Scheduled Monument (No. 21885) Arable ploughing Government or Agency Bowl barrow 150m east of the wireless states and scheduled Monument (No. 28107) Arable ploughing Government or Agency	CONTACT: Orth Down, Bishops CONDITION: TREND: CONTACT: ation on Morgan's CONDITION: TREND: CONTACT:	Unknown Shane Gould 0117 9750726 Cannings Extensive significant problems i.e. under plough, collapse Unknown Shane Gould 0117 9750726 Hill, Bishops Cannings Extensive significant problems i.e. under plough, collapse Unknown Shane Gould 0117 9750726 Extensive significant problems
OWNERSHIP: SITE NAME: DESIGNATION: PRINCIPAL VULNERABILITY: OWNERSHIP: DESIGNATION: PRINCIPAL VULNERABILITY: OWNERSHIP: SITE NAME: SITE NAME:	Bowl barrow 1070m NNW of Baltic Farm forming part of a barrow cemetery on No Scheduled Monument (No. 21885) Arable ploughing Government or Agency Bowl barrow 150m east of the wireless states and scheduled Monument (No. 28107) Arable ploughing Government or Agency Bowl barrow 300m east of Furze Knoll, Big	CONTACT: Orth Down, Bishops CONDITION: TREND: CONTACT: ation on Morgan's CONDITION: TREND: CONTACT: shops Cannings	Unknown Shane Gould 0117 9750726 Cannings Extensive significant problems i.e. under plough, collapse Unknown Shane Gould 0117 9750726 Hill, Bishops Cannings Extensive significant problems i.e. under plough, collapse Unknown Shane Gould 0117 9750726
OWNERSHIP: SITE NAME: DESIGNATION: PRINCIPAL VULNERABILITY: OWNERSHIP: SITE NAME: DESIGNATION: PRINCIPAL VULNERABILITY: OWNERSHIP: SITE NAME: DESIGNATION:	Bowl barrow 1070m NNW of Baltic Farm forming part of a barrow cemetery on No Scheduled Monument (No. 21885) Arable ploughing Government or Agency Bowl barrow 150m east of the wireless states and states are scheduled Monument (No. 28107) Arable ploughing Government or Agency Bowl barrow 300m east of Furze Knoll, Bisscheduled Monument (No. 12170)	CONTACT: Orth Down, Bishops CONDITION: TREND: CONTACT: ation on Morgan's CONDITION: TREND: CONTACT: shops Cannings CONDITION:	Unknown Shane Gould 0117 9750726 Cannings Extensive significant problems i.e. under plough, collapse Unknown Shane Gould 0117 9750726 Hill, Bishops Cannings Extensive significant problems i.e. under plough, collapse Unknown Shane Gould 0117 9750726 Extensive significant problems i.e. under plough, collapse

- A Immediate risk of further rapid deterioration or loss of fabric; no solution agreed.

 B Immediate risk of further rapid deterioration or loss of fabric; solution agreed but not yet implemented.
- C Slow decay; no solution agreed.
- D Slow decay; solution agreed but not yet implemented.
- E Under repair or in fair to good repair, but no user identified; or under threat of vacancy with no obvious new user (applicable only to buildings capable of beneficial use).

SITE NAME:	Bowl barrow 550m north east of Baltic Fa	ırm, Bishops Cannir	ngs
		·	•
DESIGNATION:	Scheduled Monument (No. 12162)	CONDITION:	Extensive significant problems i.e. under plough, collapse
PRINCIPAL VULNERABILITY:	Arable ploughing	TREND:	Unknown
OWNERSHIP:	Government or Agency	CONTACT:	Shane Gould 0117 9750726
SVVIVEI GI III .	Covernment of Agency	CONTROL.	Share Godia OTT/ 7/30/20
SITE NAME:	Bowl barrow 840m north east of Baltic Fa	ırm, Bishops Canniı	ngs
DESIGNATION:	Scheduled Monument (No. 12173)	CONDITION:	Extensive significant problems i.e. under plough, collapse
PRINCIPAL VULNERABILITY:	Arable ploughing	TREND:	Unknown
OWNERSHIP:	Government or Agency	CONTACT:	Shane Gould 0117 9750726
SITE NAME:	Bowl barrow 950m SSW of Beckhampton forming part of a round barrow cemetery		, Bishops Cannings
DESIGNATION:	Scheduled Monument (No. 21873)	CONDITION:	Extensive significant problems i.e. under plough, collapse
PRINCIPAL VULNERABILITY:	Arable ploughing	TREND:	Unknown
OWNERSHIP:	Government or Agency	CONTACT:	Shane Gould 0117 9750726
SITE NAME:	Bowl barrow at east end of Morgan's Hill,	Bishops Cannings	
DESIGNATION:	Scheduled Monument (No. 12174)	CONDITION:	Extensive significant problems i.e. under plough, collapse
PRINCIPAL VULNERABILITY:	Arable ploughing	TREND:	Unknown
OWNERSHIP:	Government or Agency	CONTACT:	Shane Gould 0117 9750726
SITE NAME:	Bowl barrow situated 500m SSW of Shepl	herds' Shore, Bisho	ps Cannings
DESIGNATION:	Scheduled Monument (No. 21883)	CONDITION:	Extensive significant problems i.e. under plough, collapse
PRINCIPAL VULNERABILITY:	Arable ploughing	TREND:	Unknown
OWNERSHIP:	Government or Agency	CONTACT:	Shane Gould 0117 9750726
SITE NAME:	Eleven round barrows 1000m north of Ba and a probable enclosed Iron Age farmste		
DESIGNATION:	Scheduled Monument (No. 21886)	CONDITION:	Generally unsatisfactory with major localised problems
PRINCIPAL VULNERABILITY:	Extensive animal burrowing	TREND:	Declining
OWNERSHIP:	Government or Agency	CONTACT:	Shane Gould 0117 9750726
SITE NAME:	Enclosed Iron Age farmstead 450m south	of Down Barn on I	Bishop's Cannings Down, Bishops Canning
designation:	Scheduled Monument (No. 21867)	CONDITION:	Extensive significant problems i.e. under plough, collapse
	Scheduled Monument (No. 21867) Arable ploughing	CONDITION: TREND:	
PRINCIPAL VULNERABILITY:	· · · · ·		i.e. under plough, collapse
DESIGNATION: PRINCIPAL VULNERABILITY: OWNERSHIP: SITE NAME:	Arable ploughing	TREND: CONTACT:	i.e. under plough, collapse Unknown Shane Gould 0117 9750726
PRINCIPAL VULNERABILITY: OWNERSHIP: SITE NAME:	Arable ploughing Government or Agency	TREND: CONTACT:	i.e. under plough, collapse Unknown Shane Gould 0117 9750726
PRINCIPAL VULNERABILITY: OWNERSHIP:	Arable ploughing Government or Agency Four bowl barrows forming part of a cement	TREND: CONTACT: cery 270m east of lo	i.e. under plough, collapse Unknown Shane Gould 0117 9750726 ong barrow on Roughridge Hill, Bishops Ca Extensive significant problems

- A Immediate risk of further rapid deterioration or loss of fabric; no solution agreed.

 Immediate risk of further rapid deterioration or loss of fabric; solution agreed but not yet implemented.
- C Slow decay; no solution agreed.
- D Slow decay; solution agreed but not yet implemented.
- E Under repair or in fair to good repair, but no user identified; or under threat of vacancy with no obvious new user (applicable only to buildings capable of beneficial use).
- F Repair scheme in progress and (where applicable) end use or user identified; functionally redundant buildings with new use agreed but not yet implemented.

ABBREVIATIONS CA LB/LBs NP RPG SM/SMs UA WHS

SITE NAME:	Group of small enclosures on Horton Down, 910m north east of Easton Down long barrow, B			
DESIGNATION:	Scheduled Monument (No. 28117)	CONDITION:	Extensive significant problems i.e. under plough, collapse	
PRINCIPAL VULNERABILITY:	Arable ploughing	TREND:	Unknown	
DWNERSHIP:	Government or Agency	CONTACT:	Shane Gould 0117 9750726	
SITE NAME:	Group of three bowl barrows 250m north	n east of Shepherds	s' Shore, Bishops Cannings	
DESIGNATION:	Scheduled Monument (No. 21869)	CONDITION:	Extensive significant problems i.e. under plough, collapse	
PRINCIPAL VULNERABILITY:	Arable ploughing	TREND:	Unknown	
DWNERSHIP:	Government or Agency	CONTACT:	Shane Gould 0117 9750726	
ITE NAME:	Linear earthworks forming part of a field	system on Bishop's	Cannings Down, Bishops Cannings	
DESIGNATION:	Scheduled Monument (No. 21870)	CONDITION:	Generally satisfactory but with significant localised problems	
PRINCIPAL VULNERABILITY:	Arable ploughing	TREND:	Unknown	
OWNERSHIP:	Government or Agency	CONTACT:	Shane Gould 0117 9750726	
SITE NAME:	Long barrow 650m WSW of Shepherds' Shore, Bishops Cannings			
DESIGNATION:	Scheduled Monument (No. 21896)	CONDITION:	Extensive significant problems i.e. under plough, collapse	
PRINCIPAL VULNERABILITY:	Arable ploughing	TREND:	Unknown	
OWNERSHIP:	Government or Agency	CONTACT:	Shane Gould 0117 9750726	
SITE NAME:	Long barrow on Easton Down, Bishops Cannings			
DESIGNATION:	Scheduled Monument (No. 12190)	CONDITION:	Generally satisfactory but with significant localised problems	
PRINCIPAL VULNERABILITY:	Extensive animal burrowing	TREND:	Declining	
OWNERSHIP:	Government or Agency	CONTACT:	Shane Gould 0117 9750726	
SITE NAME:	Long barrow on Horton Down, Bishops C	Cannings		
DESIGNATION:	Scheduled Monument (No. 12189)	CONDITION:	Extensive significant problems i.e. under plough, collapse	
PRINCIPAL VULNERABILITY:	Arable ploughing	TREND:	Unknown	
OWNERSHIP:	Government or Agency	CONTACT:	Shane Gould 0117 9750726	
ITE NAME:	Roundway Hill Farm round barrows, Bisho	ops Cannings		
DESIGNATION:	Scheduled Monument (No.WI492)	CONDITION:	Extensive significant problems i.e. under plough, collapse	
PRINCIPAL VULNERABILITY:	Arable ploughing	TREND:	Declining	
DWNERSHIP:	Private	CONTACT:	Shane Gould 0117 9750726	
ITE NAME:	Saucer barrow 600m west of Beckhampto	on Buildings, Bishop	s Cannings	
DESIGNATION:	Scheduled Monument (No. 12203)	CONDITION:	Extensive significant problems i.e. under plough, collapse	
PRINCIPAL VULNERABILITY:	Arable ploughing	TREND:	Unknown	
OWNERSHIP:	Government or Agency	CONTACT:	Shane Gould 0117 9750726	

- A Immediate risk of further rapid deterioration or loss of fabric; no solution agreed.

 B Immediate risk of further rapid deterioration or loss of fabric; solution agreed but not yet implemented.
- C Slow decay; no solution agreed.
- D Slow decay; solution agreed but not yet implemented.
- E Under repair or in fair to good repair, but no user identified; or under threat of vacancy with no obvious new user (applicable only to buildings capable of beneficial use).

SITE NAME:	Saucer barrow on North Down, Bishops (Cannings	
DESIGNATION:	Scheduled Monument (No. 12163)	CONDITION:	Extensive significant problems i.e. under plough, collapse
PRINCIPAL VULNERABILITY:	Arable ploughing	TREND:	Unknown
OWNERSHIP:	Government or Agency	CONTACT:	Shane Gould 0117 9750726
SITE NAME:	Square enclosure 350m north of Wansdyk	te on Bishop's Canr	nings Down, Bishops Cannings
DESIGNATION:	Scheduled Monument (No. 21868)	CONDITION:	Extensive significant problems i.e. under plough, collapse
PRINCIPAL VULNERABILITY:	Arable ploughing	TREND:	Unknown
OWNERSHIP:	Government or Agency	CONTACT:	Shane Gould 0117 9750726
SITE NAME:	Two saucer barrows and a pair of bowl ba forming part of a round barrow cemetery		
designation:	Scheduled Monument (No. 21872)	CONDITION:	Extensive significant problems i.e. under plough, collapse
PRINCIPAL VULNERABILITY:	Arable clipping	TREND:	Unknown
OWNERSHIP:	Government or Agency	CONTACT:	Shane Gould 0117 9750726
SITE NAME:	Croucheston Down Barn round barrow, B	Bishopstone	
designation:	Scheduled Monument (No. WI488)	CONDITION:	Extensive significant problems i.e. under plough, collapse
PRINCIPAL VULNERABILITY:	Arable ploughing	TREND:	Declining
OWNERSHIP:	Private	CONTACT:	Shane Gould 0117 9750726
SITE NAME:	Knighton Roman road (stretching from Re	eddish Gore to reso	ervoir), Bishopstone
DESIGNATION:	Scheduled Monument (No.WI480)	CONDITION:	Generally unsatisfactory
DESIGNATION.	Scheduled Floridifient (140.441100)	CONDITION.	with major localised problems
PRINCIPAL VULNERABILITY:	Arable ploughing	TREND:	Declining
OWNERSHIP:	Private	CONTACT:	Shane Gould 0117 9750726
SITE NAME:	Bowl barrow 85m north of Bishopstrow H	House, Bishopstrow	,
DESIGNATION:	Scheduled Monument (No. 34188)	CONDITION:	Generally unsatisfactory
			with major localised problems
PRINCIPAL VULNERABILITY:	Extensive animal burrowing	TREND:	Declining
OWNERSHIP:	Private	CONTACT:	Shane Gould 0117 9750726
SITE NAME:	Enclosure and linear earthworks between	Bishopstrow Dow	n and South Down Sleight, Bishopstrow
DESIGNATION:	Scheduled Monument (No. 10088)	CONDITION:	Generally unsatisfactory with major localised problems
PRINCIPAL VULNERABILITY:	Extensive vehicle damage/erosion	TREND:	Declining
OWNERSHIP:	Government or Agency	CONTACT:	Shane Gould 0117 9750726
SITE NAME:	Woodminton Down round barrow, Bowel	r Chalke	
DESIGNATION:	Scheduled Monument (No. WI482)	CONDITION:	Extensive significant problems i.e. under plough, collapse
PRINCIPAL VULNERABILITY:	Arable ploughing	TREND:	Unknown
OWNERSHIP:	Private	CONTACT:	Shane Gould 0117 9750726

- A Immediate risk of further rapid deterioration or loss of fabric; no solution agreed.

 B Immediate risk of further rapid deterioration or loss of fabric; solution agreed but not yet implemented.
- C Slow decay; no solution agreed.
- D Slow decay; solution agreed but not yet implemented.
- E Under repair or in fair to good repair, but no user identified; or under threat of vacancy with no obvious new user (applicable only to buildings capable of beneficial use).
- F Repair scheme in progress and (where applicable) end use or user identified; functionally redundant buildings with new use agreed but not yet implemented.

SITE NAME:	Corton long barrow, Boyton		
designation:	Scheduled Monument (No. 12341)	CONDITION:	Generally unsatisfactory with major localised problems
PRINCIPAL VULNERABILITY:	Scrub / tree growth	TREND:	Declining
OWNERSHIP:	Private	CONTACT:	Shane Gould 0117 9750726
SITE NAME:	Long barrow 250m east of Boyton Field B	arn Royton	
SITE INAME:	,	arri, boycon	
DESIGNATION:	Scheduled Monument (No. 12339)	CONDITION:	Extensive significant problems i.e. under plough, collapse
PRINCIPAL VULNERABILITY:	Arable clipping	TREND:	Unknown
OWNERSHIP:	Private	CONTACT:	Shane Gould 0117 9750726
SITE NAME:	Scrubbed Oak enclosure and linear bound	ary earthwork, Bo	yton
DESIGNATION:	Scheduled Monument (No. 26851)	CONDITION:	Generally unsatisfactory with major localised problems
PRINCIPAL VULNERABILITY:	Plant growth	TREND:	Declining
OWNERSHIP:	Private	CONTACT:	Shane Gould 0117 9750726
SITE NAME:	Bowl barrow on Cold Kitchen Hill, 740m	north east of Seagı	ram's Barn, Brixton Deverill
DESIGNATION:	Scheduled Monument (No. 31678)	CONDITION:	Generally unsatisfactory with major localised problems
PRINCIPAL VULNERABILITY:	Arable ploughing	TREND:	Unknown
OWNERSHIP:	Private	CONTACT:	Shane Gould 0117 9750726
SITE NAME:	Bowl barrow on Cold Kitchen Hill, 910m	north east of Seag	ram's Barn, Brixton Deverill
DESIGNATION:	Scheduled Monument (No. 31679)	CONDITION:	Extensive significant problems i.e. under plough, collapse
PRINCIPAL VULNERABILITY:	Arable ploughing	TREND:	Unknown
OWNERSHIP:	Private	CONTACT:	Shane Gould 0117 9750726
SITE NAME:	Long barrow on Pertwood Down, I400m north west of Lower Pertwood, Brixton Deverill		
DESIGNATION:	Scheduled Monument (No. 12313)	CONDITION:	Generally satisfactory but with significant localised problems
PRINCIPAL VULNERABILITY:	Extensive animal burrowing	TREND:	Declining
OWNERSHIP:	Private	CONTACT:	Shane Gould 0117 9750726
		03.17.01.	
SITE NAME:	Knowle Hill round barrow, Broad Chalke		
DESIGNATION:	Scheduled Monument (No.WI501)	CONDITION:	Extensive significant problems i.e. under plough, collapse
PRINCIPAL VULNERABILITY:	Arable ploughing	TREND:	Unknown
OWNERSHIP:	Private	CONTACT:	Shane Gould 0117 9750726
SITE NAME:	Round barrow 860yds (786m) south east of Knighton Hill Buildings, Broad Chalke		
DESIGNATION:	Scheduled Monument (No.WI481)	CONDITION:	Generally unsatisfactory with major localised problems
PRINCIPAL VULNERABILITY:	Arable clipping	TREND:	Declining
OWNERSHIP:	Private	CONTACT:	Shane Gould 0117 9750726

- A Immediate risk of further rapid deterioration or loss of fabric; no solution agreed.

 B Immediate risk of further rapid deterioration or loss of fabric; solution agreed but not yet implemented.
- C Slow decay; no solution agreed.
- D Slow decay; solution agreed but not yet implemented.
- E Under repair or in fair to good repair, but no user identified; or under threat of vacancy with no obvious new user (applicable only to buildings capable of beneficial use).
- F Repair scheme in progress and (where applicable) end use or user identified; functionally redundant buildings with new use agreed but not yet implemented.

SITE NAME:	Roman road in Spye Park, Bromham			
DESIGNATION:	Scheduled Monument (No. WI663)	CONDITION:	Generally unsatisfactory with major localised problems	
PRINCIPAL VULNERABILITY:	Arable clipping	TREND:	Improving	
OWNERSHIP:	Private	CONTACT:	Shane Gould 0117 9750726	
SITE NAME:	A group of five bowl barrows south of Bu	lford Camp, Bulfor	d	
DESIGNATION:	Scheduled Monument (No. 10257)	CONDITION:	Generally satisfactory but with significant localised problems	
PRINCIPAL VULNERABILITY:	Arable clipping	TREND:	Declining	
OWNERSHIP:	Government or Agency	CONTACT:	Shane Gould 0117 9750726	
SITE NAME:	Bell barrow 770m north west of New Bar	n, Bulford		
DESIGNATION:	Scheduled Monument (No. 28924)	CONDITION:	Generally unsatisfactory with major localised problems	
PRINCIPAL VULNERABILITY:	Arable clipping	TREND:	Unknown	
OWNERSHIP:	Private	CONTACT:	Shane Gould 0117 9750726	
SITE NAME:	Bowl barrow: one of a group of round barrows south of Bulford, Bulford			
DESIGNATION:	Scheduled Monument (No. 10249)	CONDITION:	Extensive significant problems i.e. under plough, collapse	
PRINCIPAL VULNERABILITY:	Arable ploughing	TREND:	Declining	
OWNERSHIP:	Government or Agency	CONTACT:	Shane Gould 0117 9750726	
SITE NAME:	Bowl barrow: one of a group of round bar	rows south of Bulf	ford, Bulford	
DESIGNATION:	Scheduled Monument (No. 10250)	CONDITION:	Extensive significant problems i.e. under plough, collapse	
PRINCIPAL VULNERABILITY:	Arable ploughing	TREND:	Declining	
OWNERSHIP:	Government or Agency	CONTACT:	Shane Gould 0117 9750726	
SITE NAME:	Bowl barrow: one of a group of round barrows south of Bulford, Bulford			
DESIGNATION:	Scheduled Monument (No. 10251)	CONDITION:	Extensive significant problems i.e. under plough, collapse	
PRINCIPAL VULNERABILITY:	Arable ploughing	TREND:	Declining	
OWNERSHIP:	Government or Agency	CONTACT:	Shane Gould 0117 9750726	
SITE NAME:	Bowl barrow: one of a group of round bar	rows south of Bulf	ford, Bulford	
DESIGNATION:	Scheduled Monument (No. 10252)	CONDITION:	Generally unsatisfactory with major localised problems	
PRINCIPAL VULNERABILITY:	Arable ploughing	TREND:	Declining	
OWNERSHIP:	Government or Agency	CONTACT:	Shane Gould 0117 9750726	
SITE NAME:	Bowl barrow: one of a group of round barrows south of Bulford, Bulford			
DESIGNATION:	Scheduled Monument (No. 10253)	CONDITION:	Generally unsatisfactory with major localised problems	
PRINCIPAL VULNERABILITY:	Arable ploughing	TREND:	Declining	
OWNERSHIP:	Government or Agency	CONTACT:	Shane Gould 0117 9750726	

- A Immediate risk of further rapid deterioration or loss of fabric; no solution agreed.

 B Immediate risk of further rapid deterioration or loss of fabric; solution agreed but not yet implemented.
- C Slow decay; no solution agreed.
- D Slow decay; solution agreed but not yet implemented.
- E Under repair or in fair to good repair, but no user identified; or under threat of vacancy with no obvious new user (applicable only to buildings capable of beneficial use).
- F Repair scheme in progress and (where applicable) end use or user identified; functionally redundant buildings with new use agreed but not yet implemented.

SITE NAME:	Nuthills Roman villa, Calne Without			
DESIGNATION:	Scheduled Monument (No.WI658)	CONDITION:	Extensive significant problems	
			i.e. under plough, collapse	
RINCIPAL VULNERABILITY:	Arable ploughing	TREND:	Declining	
WNERSHIP:	Private	CONTACT:	Shane Gould 0117 9750726	
TE NAME:	Long barrow 240m south west of Green Barrow Farm, Castle Combe			
DESIGNATION:	Scheduled Monument (No. 31643)	CONDITION:	Extensive significant problems i.e. under plough, collapse	
PRINCIPAL VULNERABILITY:	Arable ploughing	TREND:	Declining	
WNERSHIP:	Private	CONTACT:	Shane Gould 0117 9750726	
TE NAME:	Bowl barrow 190m north east of Nolands Farm, Yatesbury, Cherhill			
designation:	Scheduled Monument (No. 30457)	CONDITION:	Extensive significant problems i.e. under plough, collapse	
PRINCIPAL VULNERABILITY:	Arable ploughing	TREND:	Unknown	
)WNERSHIP:	Private	CONTACT:	Shane Gould 0117 9750726	
TE NAME:	Bowl barrow 350m north east of White Horse Plantation, Cherhill			
designation:	Scheduled Monument (No. 19036)	CONDITION:	Generally unsatisfactory	
	A 11 P 1		with major localised problems	
RINCIPAL VULNERABILITY:	Arable clipping Private	TREND:	Declining Shane Gould 0117 9750726	
WNERSHIP:	Tivate	CONTACT:	Sharle Godid 0117 7730720	
TE NAME:	Bowl barrow 700m south east of Field Barn	, Chicklade		
DESIGNATION:	Scheduled Monument (No. 26818)	CONDITION:	Extensive significant problems i.e. under plough, collapse	
RINCIPAL VULNERABILITY:	Arable ploughing	TREND:	Unknown	
WNERSHIP:	Private	CONTACT:	Shane Gould 0117 9750726	
TE NAME:	Bowl barrow on Berril Down, Chitterne			
DESIGNATION:	Scheduled Monument (No. 10108)	CONDITION:	Generally unsatisfactory with major localised problems	
PRINCIPAL VULNERABILITY:	Extensive animal burrowing	TREND:	Declining	
WNERSHIP:	Government or Agency	CONTACT:	Shane Gould 0117 9750726	
TE NAME:	Fussell's long barrow, Clarendon Park			
DESIGNATION:	Scheduled Monument (No.WI387)	CONDITION:	Extensive significant problems i.e. under plough, collapse	
PRINCIPAL VULNERABILITY:	Arable ploughing	TREND:	Unknown	
DWNERSHIP:	Private	CONTACT:	Shane Gould 0117 9750726	
ITE NAME:	Bowl Barrow, part of the round barrow cemetery south of Codford Down, Codford			
DESIGNATION:	Scheduled Monument (No. 31666)	CONDITION:	Extensive significant problems i.e. under plough, collapse	
PRINCIPAL VULNERABILITY:	Arable ploughing	TREND:	Unknown	
N. A. 15051 110	Private	CONTACT:	Shane Gould 0117 9750726	
DWNERSHIP:	111446			

- A Immediate risk of further rapid deterioration or loss of fabric; no solution agreed.

 B Immediate risk of further rapid deterioration or loss of fabric; solution agreed but not yet implemented.
- C Slow decay; no solution agreed.
- D Slow decay; solution agreed but not yet implemented.
- E Under repair or in fair to good repair, but no user identified; or under threat of vacancy with no obvious new user (applicable only to buildings capable of beneficial use).
- F Repair scheme in progress and (where applicable) end use or user identified; functionally redundant buildings with new use agreed but not yet implemented.

CA LB/LBs NP RPG SM/SMs UA WHS

SITE NAME:	Three bowl barrows in Colerne Park, 450	m north of Keeper	's Cottage, Colerne
DESIGNATION:	Scheduled Monument (No. 12316)	CONDITION:	Generally unsatisfactory with major localised problems
PRINCIPAL VULNERABILITY:	Arable clipping	TREND:	Unknown
OWNERSHIP:	Private	CONTACT:	Shane Gould 0117 9750726
SITE NAME:	Bowl barrow on Wick Down, Collingbour	ne Ducis	
DESIGNATION:	Scheduled Monument (No. 12164)	CONDITION:	Generally unsatisfactory with major localised problems
PRINCIPAL VULNERABILITY:	Arable clipping	TREND:	Unknown
DWNERSHIP:	Private	CONTACT:	Shane Gould 0117 9750726
SITE NAME:	Bowl barrow 650m east of Summer Down Farm, Collingbourne Kingston		
DESIGNATION:	Scheduled Monument (No. 12166)	CONDITION:	Generally unsatisfactory with major localised problems
PRINCIPAL VULNERABILITY:	Arable clipping	TREND:	Unknown
OWNERSHIP:	Private	CONTACT:	Shane Gould 0117 9750726
SITE NAME:	Crowdown Clump earthwork (Godsbury), Collingbourne Kingston		
DESIGNATION:	Scheduled Monument (No. WI532)	CONDITION:	Generally unsatisfactory with major localised problems
PRINCIPAL VULNERABILITY:	Arable clipping	TREND:	Declining
OWNERSHIP:	Private	CONTACT:	Shane Gould 0117 9750726
SITE NAME:	Two bowl barrows 400m south of Summe	er Down Farm, Col	lingbourne Kingston
	Two bowl barrows 400m south of Summe Scheduled Monument (No. 12167)	er Down Farm, Coll	lingbourne Kingston Generally satisfactory but with significant localised problems
SITE NAME: DESIGNATION: PRINCIPAL VULNERABILITY:			Generally satisfactory
DESIGNATION: PRINCIPAL VULNERABILITY:	Scheduled Monument (No. 12167)	CONDITION:	Generally satisfactory but with significant localised problems
designation:	Scheduled Monument (No. 12167) Arable clipping	CONDITION: TREND: CONTACT:	Generally satisfactory but with significant localised problems Unknown Shane Gould 0117 9750726
DESIGNATION: PRINCIPAL VULNERABILITY: DWNERSHIP: ITE NAME:	Scheduled Monument (No. 12167) Arable clipping Private	CONDITION: TREND: CONTACT:	Generally satisfactory but with significant localised problems Unknown Shane Gould 0117 9750726
DESIGNATION: PRINCIPAL VULNERABILITY: DWNERSHIP: SITE NAME: DESIGNATION:	Scheduled Monument (No. 12167) Arable clipping Private Bowl barrow 430m north west of Northdom	condition: TREND: CONTACT: lown Barn, Coombe	Generally satisfactory but with significant localised problems Unknown Shane Gould 0117 9750726 Bissett Extensive significant problems
DESIGNATION: PRINCIPAL VULNERABILITY: DWNERSHIP: SITE NAME: DESIGNATION: PRINCIPAL VULNERABILITY:	Scheduled Monument (No. 12167) Arable clipping Private Bowl barrow 430m north west of Northd Scheduled Monument (No. 26835)	CONDITION: TREND: CONTACT: Iown Barn, Coombo	Generally satisfactory but with significant localised problems Unknown Shane Gould 0117 9750726 e Bissett Extensive significant problems i.e. under plough, collapse
DESIGNATION: PRINCIPAL VULNERABILITY: OWNERSHIP:	Scheduled Monument (No. 12167) Arable clipping Private Bowl barrow 430m north west of Northd Scheduled Monument (No. 26835) Arable ploughing	CONDITION: TREND: CONTACT: CONDITION: TREND: CONTACT:	Generally satisfactory but with significant localised problems Unknown Shane Gould 0117 9750726 e Bissett Extensive significant problems i.e. under plough, collapse Unknown Shane Gould 0117 9750726
DESIGNATION: PRINCIPAL VULNERABILITY: DWNERSHIP: SITE NAME: DESIGNATION: PRINCIPAL VULNERABILITY: DWNERSHIP:	Scheduled Monument (No. 12167) Arable clipping Private Bowl barrow 430m north west of Northd Scheduled Monument (No. 26835) Arable ploughing Private	CONDITION: TREND: CONTACT: CONDITION: TREND: CONTACT:	Generally satisfactory but with significant localised problems Unknown Shane Gould 0117 9750726 Bissett Extensive significant problems i.e. under plough, collapse Unknown Shane Gould 0117 9750726 Ins Lodge Farm, Coombe Bissett Extensive significant problems
DESIGNATION: PRINCIPAL VULNERABILITY: DWNERSHIP: DESIGNATION: PRINCIPAL VULNERABILITY: DWNERSHIP: DESIGNATION: DESIGNATION:	Scheduled Monument (No. 12167) Arable clipping Private Bowl barrow 430m north west of Northd Scheduled Monument (No. 26835) Arable ploughing Private Bowl barrow on Little Toyd Down, 650m s	CONDITION: TREND: CONTACT: CONDITION: TREND: CONTACT: South west of Grim	Generally satisfactory but with significant localised problems Unknown Shane Gould 0117 9750726 Bissett Extensive significant problems i.e. under plough, collapse Unknown Shane Gould 0117 9750726 Ins Lodge Farm, Coombe Bissett
DESIGNATION: PRINCIPAL VULNERABILITY: DWNERSHIP: DESIGNATION: PRINCIPAL VULNERABILITY: DWNERSHIP: DESIGNATION: PRINCIPAL VULNERABILITY: DESIGNATION:	Scheduled Monument (No. 12167) Arable clipping Private Bowl barrow 430m north west of Northd Scheduled Monument (No. 26835) Arable ploughing Private Bowl barrow on Little Toyd Down, 650m s Scheduled Monument (No. 26816)	CONDITION: TREND: CONTACT: CONDITION: TREND: CONTACT: South west of Grim CONDITION:	Generally satisfactory but with significant localised problems Unknown Shane Gould 0117 9750726 e Bissett Extensive significant problems i.e. under plough, collapse Unknown Shane Gould 0117 9750726 as Lodge Farm, Coombe Bissett Extensive significant problems i.e. under plough, collapse
DESIGNATION: PRINCIPAL VULNERABILITY: OWNERSHIP: SITE NAME: DESIGNATION: PRINCIPAL VULNERABILITY: OWNERSHIP:	Scheduled Monument (No. 12167) Arable clipping Private Bowl barrow 430m north west of Northd Scheduled Monument (No. 26835) Arable ploughing Private Bowl barrow on Little Toyd Down, 650m s Scheduled Monument (No. 26816) Arable ploughing	CONDITION: TREND: CONTACT: lown Barn, Coombe CONDITION: TREND: CONTACT: south west of Grim CONDITION: TREND: CONTACT:	Generally satisfactory but with significant localised problems Unknown Shane Gould 0117 9750726 e Bissett Extensive significant problems i.e. under plough, collapse Unknown Shane Gould 0117 9750726 as Lodge Farm, Coombe Bissett Extensive significant problems i.e. under plough, collapse Unknown Shane Gould 0117 9750726
DESIGNATION: PRINCIPAL VULNERABILITY: DWNERSHIP: DESIGNATION: PRINCIPAL VULNERABILITY: DWNERSHIP: DESIGNATION: PRINCIPAL VULNERABILITY: DWNERSHIP: DESIGNATION: PRINCIPAL VULNERABILITY: DWNERSHIP: SITE NAME:	Scheduled Monument (No. 12167) Arable clipping Private Bowl barrow 430m north west of Northd Scheduled Monument (No. 26835) Arable ploughing Private Bowl barrow on Little Toyd Down, 650m s Scheduled Monument (No. 26816) Arable ploughing Private	CONDITION: TREND: CONTACT: lown Barn, Coombe CONDITION: TREND: CONTACT: south west of Grim CONDITION: TREND: CONTACT:	Generally satisfactory but with significant localised problems Unknown Shane Gould 0117 9750726 Bissett Extensive significant problems i.e. under plough, collapse Unknown Shane Gould 0117 9750726 Lodge Farm, Coombe Bissett Extensive significant problems i.e. under plough, collapse Unknown Shane Gould 0117 9750726 Loth of Chelworth Farm, Cricklade Generally unsatisfactory
DESIGNATION: PRINCIPAL VULNERABILITY: DESIGNATION: PRINCIPAL VULNERABILITY: DESIGNATION: SITE NAME: DESIGNATION: PRINCIPAL VULNERABILITY: DESIGNATION: PRINCIPAL VULNERABILITY: DOWNERSHIP:	Scheduled Monument (No. 12167) Arable clipping Private Bowl barrow 430m north west of Northd Scheduled Monument (No. 26835) Arable ploughing Private Bowl barrow on Little Toyd Down, 650m s Scheduled Monument (No. 26816) Arable ploughing Private Moated site and surrounding earthwork e	CONDITION: TREND: CONTACT: CONDITION: TREND: CONTACT: SOUTH WEST OF Grim CONDITION: TREND: CONTACT: TREND: CONTACT:	Generally satisfactory but with significant localised problems Unknown Shane Gould 0117 9750726 Bissett Extensive significant problems i.e. under plough, collapse Unknown Shane Gould 0117 9750726 Extensive significant problems i.e. under plough, collapse Unknown Shane Gould 0117 9750726 Lodge Farm, Coombe Bissett Extensive significant problems i.e. under plough, collapse Unknown Shane Gould 0117 9750726

- A Immediate risk of further rapid deterioration or loss of fabric; no solution agreed.

 B Immediate risk of further rapid deterioration or loss of fabric; solution agreed but not yet implemented.
- C Slow decay; no solution agreed.
- D Slow decay; solution agreed but not yet implemented.
- E Under repair or in fair to good repair, but no user identified; or under threat of vacancy with no obvious new user (applicable only to buildings capable of beneficial use).

SITE NAME:	Long barrow on Ashmore Down, 775m no	rth of Ashgrove C	ottages, Donhead St Mary
designation:	Scheduled Monument (No. 26819)	CONDITION:	Generally unsatisfactory with major localised problems
PRINCIPAL VULNERABILITY:	Arable clipping	TREND:	Declining
OWNERSHIP:	Private	CONTACT:	Shane Gould 0117 9750726
SITE NAME:	Clearbury Down round barrow, Downton		
DESIGNATION:	Scheduled Monument (No.WI499)	CONDITION:	Extensive significant problems i.e. under plough, collapse
PRINCIPAL VULNERABILITY:	Arable ploughing	TREND:	Unknown
OWNERSHIP:	Private	CONTACT:	Shane Gould 0117 9750726
SITE NAME:	Long barrow 600yds (550m) south east of	Vanity, Downton	
DESIGNATION:	Scheduled Monument (No.WI506)	CONDITION:	Generally satisfactory but with significant localised problems
PRINCIPAL VULNERABILITY:	Extensive vehicle damage/erosion	TREND:	Declining
OWNERSHIP:	Private	CONTACT:	Shane Gould 0117 9750726
SITE NAME:	Wick Down round barrow, Downton		
DESIGNATION:	Scheduled Monument (No.WI500)	CONDITION:	Extensive significant problems i.e. under plough, collapse
PRINCIPAL VULNERABILITY:	Arable ploughing	TREND:	Unknown
OWNERSHIP:	Private	CONTACT:	Shane Gould 0117 9750726
SITE NAME:	Ogbury camp, Durnford		
DESIGNATION:	Scheduled Monument (No.WI186)	CONDITION:	Generally satisfactory but with significant localised problems
PRINCIPAL VULNERABILITY:	Arable ploughing	TREND:	Improving
OWNERSHIP:	Private	CONTACT:	Shane Gould 0117 9750726
SITE NAME:	Nine round barrows forming a round barro 400m north of the eastern end of The Cur		
DESIGNATION:	Scheduled Monument (No. 10246)	CONDITION:	Generally satisfactory but with significant localised problems
PRINCIPAL VULNERABILITY:	Extensive animal burrowing	TREND:	Improving
OWNERSHIP:	Government or Agency	CONTACT:	Shane Gould 0117 9750726
SITE NAME:	Bowl barrow 120m west of East Kennett lo	ong barrow formin	g part of a cemetery, East Kennett
DESIGNATION:	Scheduled Monument (No. 28102)	CONDITION:	Extensive significant problems i.e. under plough, collapse
PRINCIPAL VULNERABILITY:	Arable ploughing	TREND:	Unknown
OWNERSHIP:	Private	CONTACT:	Shane Gould 0117 9750726
SITE NAME:	Bowl barrow 200m east of East Kennett long barrow forming part of a barrow cemetery, East Kennett		
DESIGNATION:	Scheduled Monument (No. 28103)	CONDITION:	Extensive significant problems i.e. under plough, collapse
PRINCIPAL VULNERABILITY:	Arable ploughing	TREND:	Unknown
OWNERSHIP:	Private	CONTACT:	Shane Gould 0117 9750726

- A Immediate risk of further rapid deterioration or loss of fabric; no solution agreed.

 B Immediate risk of further rapid deterioration or loss of fabric; solution agreed but not yet implemented.
- C Slow decay; no solution agreed.
- D Slow decay; solution agreed but not yet implemented.
- E Under repair or in fair to good repair, but no user identified; or under threat of vacancy with no obvious new user (applicable only to buildings capable of beneficial use).

SITE NAME:	Bowl barrow 200m north of East Kennett	long barrow formi	ng part of a cemetery, East Kennett
DESIGNATION:	Scheduled Monument (No. 28105)	CONDITION:	Extensive significant problems i.e. under plough, collapse
PRINCIPAL VULNERABILITY:	Arable ploughing	TREND:	Unknown
OWNERSHIP:	Private	CONTACT:	Shane Gould 0117 9750726
SITE NAME:	Bowl barrow 40m north west of East Ken	nett long barrow fo	orming part of a cemetery, East Kennett
DESIGNATION:	Scheduled Monument (No. 28104)	CONDITION:	Extensive significant problems i.e. under plough, collapse
PRINCIPAL VULNERABILITY:	Arable ploughing	TREND:	Unknown
DWNERSHIP:	Private	CONTACT:	Shane Gould 0117 9750726
SITE NAME:	Bowl barrow 50m north east of East Kenr	nett long barrow fo	rming part of a cemetery, East Kennett
DESIGNATION:	Scheduled Monument (No. 28106)	CONDITION:	Extensive significant problems i.e. under plough, collapse
PRINCIPAL VULNERABILITY:	Arable ploughing	TREND:	Unknown
OWNERSHIP:	Private	CONTACT:	Shane Gould 0117 9750726
SITE NAME:	Easton Clump settlement, Easton		
DESIGNATION:	Scheduled Monument (No.WI536)	CONDITION:	Extensive significant problems i.e. under plough, collapse
PRINCIPAL VULNERABILITY:	Arable ploughing	TREND:	Improving
OWNERSHIP:	Private	CONTACT:	Shane Gould 0117 9750726
SITE NAME:	Round barrow on Easton Down, Easton		
DESIGNATION:	Scheduled Monument (No.WI90)	CONDITION:	Extensive significant problems i.e. under plough, collapse
PRINCIPAL VULNERABILITY:	Arable ploughing	TREND:	Unknown
OWNERSHIP:	Private	CONTACT:	Shane Gould 0117 9750726
SITE NAME:	Medieval moated site and Romano-British settlement at White Walls Wood, Easton Grey		
DESIGNATION:	Scheduled Monument (No. 12046)	CONDITION:	Extensive significant problems i.e. under plough, collapse
PRINCIPAL VULNERABILITY:	Extensive vehicle damage/erosion	TREND:	Declining
OWNERSHIP:	Private	CONTACT:	Shane Gould 0117 9750726
SITE NAME:	Barrow on Fifield Down 700yds (640m) E	SE of North Barn, I	Ebbesborne Wake
DESIGNATION:	Scheduled Monument (No.WI222)	CONDITION:	Generally satisfactory but with significant localised problems
PRINCIPAL VULNERABILITY:	Arable clipping	TREND:	Declining
OWNERSHIP:	Private	CONTACT:	Shane Gould 0117 9750726
SITE NAME:	Edington Priory (site of), Edington		
DESIGNATION:	Scheduled Monument (No.WI828)	CONDITION:	Generally satisfactory but with significant localised problems
PRINCIPAL VULNERABILITY:	Collapse	TREND:	Stable
OWNERSHIP:	Private	CONTACT:	Shane Gould 0117 9750726
OVVINEIGI III .			

- A Immediate risk of further rapid deterioration or loss of fabric; no solution agreed.

 B Immediate risk of further rapid deterioration or loss of fabric; solution agreed but not yet implemented.
- C Slow decay; no solution agreed.
- D Slow decay; solution agreed but not yet implemented.
- E Under repair or in fair to good repair, but no user identified; or under threat of vacancy with no obvious new user (applicable only to buildings capable of beneficial use).

SITE NAME:	Long barrow, Tinhead Hill, Edington			
designation:	Scheduled Monument (No. 10016)	CONDITION:	Generally unsatisfactory with major localised problems	
PRINCIPAL VULNERABILITY:	Extensive natural erosion	TREND:	Declining	
OWNERSHIP:	Government or Agency	CONTACT:	Shane Gould 0117 9750726	
SITE NAME:	Round barrow south west of Compton Fa	ırm, Enford		
DESIGNATION:	Scheduled Monument (No. 10039)	CONDITION:	Generally unsatisfactory with major localised problems	
PRINCIPAL VULNERABILITY:	Extensive animal burrowing	TREND:	Declining	
OWNERSHIP:	Government or Agency	CONTACT:	Shane Gould 0117 9750726	
SITE NAME:	Bowl barrow north east of Everleigh Ashes, Everleigh			
DESIGNATION:	Scheduled Monument (No. 10006)	CONDITION:	Generally unsatisfactory with major localised problems	
PRINCIPAL VULNERABILITY:	Scrub / tree growth	TREND:	Declining	
OWNERSHIP:	Government or Agency	CONTACT:	Shane Gould 0117 9750726	
SITE NAME:	Barrow Clump, bowl barrow, east of Ablington, Figheldean			
DESIGNATION:	Scheduled Monument (No. 10137)	CONDITION:	Extensive significant problems i.e. under plough, collapse	
PRINCIPAL VULNERABILITY:	Extensive animal burrowing	TREND:	Declining	
OWNERSHIP:	Government or Agency	CONTACT:	Shane Gould 0117 9750726	
SITE NAME:	Three round barrows west of Netheravon Aerodrome, Fittleton			
DESIGNATION:	Scheduled Monument (No. 10133)	CONDITION:	Generally unsatisfactory with major localised problems	
PRINCIPAL VULNERABILITY:	Extensive animal burrowing	TREND:	Declining	
OWNERSHIP:	Government or Agency	CONTACT:	Shane Gould 0117 9750726	
SITE NAME:	Bowl barrow 540m north of Woodbine Barn, Fonthill Bishop			
DESIGNATION:	Scheduled Monument (No. 26830)	CONDITION:	Generally unsatisfactory with major localised problems	
PRINCIPAL VULNERABILITY:	Arable clipping	TREND:	Unknown	
OWNERSHIP:	Private	CONTACT:	Shane Gould 0117 9750726	
SITE NAME:	Bowl barrow 100m north of Great Botley Copse, Grafton			
DESIGNATION:	Scheduled Monument (No. 12219)	CONDITION:	Generally unsatisfactory with major localised problems	
PRINCIPAL VULNERABILITY:	Arable clipping	TREND:	Declining	
OWNERSHIP:	Private	CONTACT:	Shane Gould 0117 9750726	
SITE NAME:	Great Botley Copse long barrow, and disc barrow near it, Grafton			
DESIGNATION:	Scheduled Monument (No. WI88)	CONDITION:	Generally unsatisfactory with major localised problems	
PRINCIPAL VULNERABILITY:	Arable clipping	TREND:	Declining	
OWNERSHIP:	Private	CONTACT:	Shane Gould 0117 9750726	

- A Immediate risk of further rapid deterioration or loss of fabric; no solution agreed.

 B Immediate risk of further rapid deterioration or loss of fabric; solution agreed but not yet implemented.
- C Slow decay; no solution agreed.
- D Slow decay; solution agreed but not yet implemented.
- E Under repair or in fair to good repair, but no user identified; or under threat of vacancy with no obvious new user (applicable only to buildings capable of beneficial use).

SITE NAME:	North Hill round barrows, Grafton		
DESIGNATION:	Scheduled Monument (No. WI573)	CONDITION:	Extensive significant problems i.e. under plough, collapse
PRINCIPAL VULNERABILITY:	Arable ploughing	TREND:	Unknown
OWNERSHIP:	Private	CONTACT:	Shane Gould 0117 9750726
SITE NAME:	Romano-British kilns 150yds (135m) SSW of Tottenham House, Great Bedwyn		
DESIGNATION:	Scheduled Monument (No. WI869)	CONDITION:	Generally unsatisfactory with major localised problems
PRINCIPAL VULNERABILITY:	Development requiring planning permission	TREND:	Stable
DWNERSHIP:	Private	CONTACT:	Shane Gould 0117 9750726
ITE NAME:	Grovely Castle and earthworks north of Grovely Wood, Great Wishford		
DESIGNATION:	Scheduled Monument (No. WI453)	CONDITION:	Generally unsatisfactory with major localised problems
PRINCIPAL VULNERABILITY:	Arable ploughing	TREND:	Unknown
OWNERSHIP:	Private	CONTACT:	Shane Gould 0117 9750726
ITE NAME:	Bowl barrow 340m east of Holly Bush Farm, C	Grittleton	
DESIGNATION:	Scheduled Monument (No. 31642)	CONDITION:	Extensive significant problems i.e. under plough, collapse
PRINCIPAL VULNERABILITY:	Arable ploughing	TREND:	Unknown
DWNERSHIP:	Private	CONTACT:	Shane Gould 0117 9750726
SITE NAME:	Medieval settlement immediately north west o	of Upper Littled	ott Farm, Hilmarton
DESIGNATION:	Scheduled Monument (No. 31647)	CONDITION:	Generally satisfactory but with significant localised problems
	Scheduled Monument (No. 31647) Extensive stock erosion	CONDITION:	· · · · · · · · · · · · · · · · · · ·
PRINCIPAL VULNERABILITY:			but with significant localised problems
PRINCIPAL VULNERABILITY: DWNERSHIP:	Extensive stock erosion	TREND: CONTACT:	but with significant localised problems Declining Shane Gould 0117 9750726
PRINCIPAL VULNERABILITY: DWNERSHIP: SITE NAME:	Extensive stock erosion Private	TREND: CONTACT:	but with significant localised problems Declining Shane Gould 0117 9750726 NW of Long Orchard, Idmiston Generally unsatisfactory
PRINCIPAL VULNERABILITY: DWNERSHIP: JITE NAME: DESIGNATION:	Extensive stock erosion Private Bell barrow, bowl barrow and section of hollo Scheduled Monument (No. 26759)	trend: contact: w way 600m N	but with significant localised problems Declining Shane Gould 0117 9750726 NW of Long Orchard, Idmiston Generally unsatisfactory with major localised problems
PRINCIPAL VULNERABILITY: DWNERSHIP: SITE NAME: DESIGNATION: PRINCIPAL VULNERABILITY:	Extensive stock erosion Private Bell barrow, bowl barrow and section of hollo	TREND: CONTACT: w way 600m N CONDITION:	but with significant localised problems Declining Shane Gould 0117 9750726 NW of Long Orchard, Idmiston Generally unsatisfactory
PRINCIPAL VULNERABILITY: OWNERSHIP: SITE NAME: DESIGNATION: PRINCIPAL VULNERABILITY: OWNERSHIP:	Extensive stock erosion Private Bell barrow, bowl barrow and section of hollo Scheduled Monument (No. 26759) Extensive animal burrowing	TREND: CONTACT: w way 600m N CONDITION: TREND: CONTACT:	but with significant localised problems Declining Shane Gould 0117 9750726 NW of Long Orchard, Idmiston Generally unsatisfactory with major localised problems Declining Shane Gould 0117 9750726
PRINCIPAL VULNERABILITY: DWNERSHIP: SITE NAME: DESIGNATION: PRINCIPAL VULNERABILITY: DWNERSHIP: SITE NAME:	Extensive stock erosion Private Bell barrow, bowl barrow and section of hollo Scheduled Monument (No. 26759) Extensive animal burrowing Government or Agency	TREND: CONTACT: w way 600m N CONDITION: TREND: CONTACT:	but with significant localised problems Declining Shane Gould 0117 9750726 NW of Long Orchard, Idmiston Generally unsatisfactory with major localised problems Declining Shane Gould 0117 9750726 Idmiston Down, Idmiston Extensive significant problems
PRINCIPAL VULNERABILITY: DWNERSHIP: SITE NAME: DESIGNATION: DWNERSHIP: SITE NAME: DWNERSHIP: DESIGNATION:	Extensive stock erosion Private Bell barrow, bowl barrow and section of hollo Scheduled Monument (No. 26759) Extensive animal burrowing Government or Agency Bell barrow, three bowl barrows and gas testin Scheduled Monument (No. 26784)	TREND: CONTACT: w way 600m N CONDITION: TREND: CONTACT: og trenches on CONDITION:	but with significant localised problems Declining Shane Gould 0117 9750726 NW of Long Orchard, Idmiston Generally unsatisfactory with major localised problems Declining Shane Gould 0117 9750726 Idmiston Down, Idmiston Extensive significant problems i.e. under plough, collapse
PRINCIPAL VULNERABILITY: DWNERSHIP: SITE NAME: DESIGNATION: PRINCIPAL VULNERABILITY: DWNERSHIP: SITE NAME: DESIGNATION:	Extensive stock erosion Private Bell barrow, bowl barrow and section of hollor Scheduled Monument (No. 26759) Extensive animal burrowing Government or Agency Bell barrow, three bowl barrows and gas testing Scheduled Monument (No. 26784) Extensive animal burrowing	TREND: CONTACT: w way 600m N CONDITION: TREND: CONTACT:	but with significant localised problems Declining Shane Gould 0117 9750726 NW of Long Orchard, Idmiston Generally unsatisfactory with major localised problems Declining Shane Gould 0117 9750726 Idmiston Down, Idmiston Extensive significant problems
RINCIPAL VULNERABILITY: DWNERSHIP: ITE NAME: DESIGNATION: RINCIPAL VULNERABILITY: DWNERSHIP: ITE NAME: DESIGNATION: RINCIPAL VULNERABILITY:	Extensive stock erosion Private Bell barrow, bowl barrow and section of hollo Scheduled Monument (No. 26759) Extensive animal burrowing Government or Agency Bell barrow, three bowl barrows and gas testin Scheduled Monument (No. 26784)	TREND: CONTACT: w way 600m N CONDITION: TREND: CONTACT: og trenches on CONDITION: TREND:	but with significant localised problems Declining Shane Gould 0117 9750726 INW of Long Orchard, Idmiston Generally unsatisfactory with major localised problems Declining Shane Gould 0117 9750726 Idmiston Down, Idmiston Extensive significant problems i.e. under plough, collapse Declining
DESIGNATION: PRINCIPAL VULNERABILITY: OWNERSHIP: SITE NAME: DESIGNATION: PRINCIPAL VULNERABILITY: OWNERSHIP: DESIGNATION: PRINCIPAL VULNERABILITY: OWNERSHIP: SITE NAME: OWNERSHIP:	Extensive stock erosion Private Bell barrow, bowl barrow and section of hollor Scheduled Monument (No. 26759) Extensive animal burrowing Government or Agency Bell barrow, three bowl barrows and gas testing Scheduled Monument (No. 26784) Extensive animal burrowing	TREND: CONTACT: w way 600m N CONDITION: TREND: CONTACT: trend: CONDITION: TREND: CONTACT:	but with significant localised problems Declining Shane Gould 0117 9750726 INW of Long Orchard, Idmiston Generally unsatisfactory with major localised problems Declining Shane Gould 0117 9750726 Idmiston Down, Idmiston Extensive significant problems i.e. under plough, collapse Declining Shane Gould 0117 9750726
PRINCIPAL VULNERABILITY: DOWNERSHIP: SITE NAME: DESIGNATION: PRINCIPAL VULNERABILITY: DOWNERSHIP: DESIGNATION: PRINCIPAL VULNERABILITY: DOWNERSHIP: DOWNERSHIP: SITE NAME:	Extensive stock erosion Private Bell barrow, bowl barrow and section of hollor Scheduled Monument (No. 26759) Extensive animal burrowing Government or Agency Bell barrow, three bowl barrows and gas testing Scheduled Monument (No. 26784) Extensive animal burrowing Government or Agency Bowl barrow 260m SSE of the southern corner	TREND: CONTACT: w way 600m N CONDITION: TREND: CONTACT: trend: CONDITION: TREND: CONTACT:	but with significant localised problems Declining Shane Gould 0117 9750726 INW of Long Orchard, Idmiston Generally unsatisfactory with major localised problems Declining Shane Gould 0117 9750726 Idmiston Down, Idmiston Extensive significant problems i.e. under plough, collapse Declining Shane Gould 0117 9750726 is's Clump: Generally unsatisfactory
PRINCIPAL VULNERABILITY: DOWNERSHIP: SITE NAME: DESIGNATION: PRINCIPAL VULNERABILITY: DOWNERSHIP: DESIGNATION: PRINCIPAL VULNERABILITY: DOWNERSHIP: DOWNERSHIP:	Extensive stock erosion Private Bell barrow, bowl barrow and section of hollo Scheduled Monument (No. 26759) Extensive animal burrowing Government or Agency Bell barrow, three bowl barrows and gas testing Scheduled Monument (No. 26784) Extensive animal burrowing Government or Agency Bowl barrow 260m SSE of the southern corner one of a group of round barrows on Porton December 1971	TREND: CONTACT: w way 600m N CONDITION: TREND: CONTACT: og trenches on CONDITION: TREND: CONTACT:	but with significant localised problems Declining Shane Gould 0117 9750726 INW of Long Orchard, Idmiston Generally unsatisfactory with major localised problems Declining Shane Gould 0117 9750726 Idmiston Down, Idmiston Extensive significant problems i.e. under plough, collapse Declining Shane Gould 0117 9750726

- A Immediate risk of further rapid deterioration or loss of fabric; no solution agreed.

 Immediate risk of further rapid deterioration or loss of fabric; solution agreed but not yet implemented.
- C Slow decay; no solution agreed.
- D Slow decay; solution agreed but not yet implemented.
- E Under repair or in fair to good repair, but no user identified; or under threat of vacancy with no obvious new user (applicable only to buildings capable of beneficial use).
- F Repair scheme in progress and (where applicable) end use or user identified; functionally redundant buildings with new use agreed but not yet implemented.

CA LB/LBs NP RPG SM/SMs UA WHS

SITE NAME:	Bowl barrow 440m SSW of the southern corner of Moll Harris's Clump: one of a group of round barrows on Porton Down, Idmiston			
DESIGNATION:	Scheduled Monument (No. 26756)	CONDITION:	Generally unsatisfactory with major localised problems	
PRINCIPAL VULNERABILITY:	Extensive animal burrowing	TREND:	Declining	
OWNERSHIP:	Government or Agency	CONTACT:	Shane Gould 0117 9750726	
	<i>5</i> ,			
IITE NAME:	Bowl barrow 530m SSW of the southern corner of Moll Harris's Clump: one of a group of round barrows on Porton Down, Idmiston			
DESIGNATION:	Scheduled Monument (No. 26754)	CONDITION:	Generally unsatisfactory with major localised problems	
PRINCIPAL VULNERABILITY:	Extensive animal burrowing	TREND:	Declining	
OWNERSHIP:	Government or Agency	CONTACT:	Shane Gould 0117 9750726	
ITE NAME:	Bowl barrow 535m SSW of the southern corner of Moll Harris's Clump: one of a group of round barrows on Porton Down, Idmiston			
DESIGNATION:	Scheduled Monument (No. 26755)	CONDITION:	Generally unsatisfactory with major localised problems	
PRINCIPAL VULNERABILITY:	Extensive animal burrowing	TREND:	Declining	
OWNERSHIP:	Government or Agency	CONTACT:	Shane Gould 0117 9750726	
3777 E. G. III .	covernment of Pigantey	2011/1011	G. I.a. 10 Geal a C. 17, 7, 700, 20	
SITE NAME:	Bowl barrow 680m SSE of the southern corner of Moll Harris's Clump: one of a group of round barrows on Porton Down, Idmiston			
DESIGNATION:	Scheduled Monument (No. 26753)	CONDITION:	Generally unsatisfactory with major localised problems	
PRINCIPAL VULNERABILITY:	Extensive animal burrowing	TREND:	Declining	
OWNERSHIP:	Government or Agency	CONTACT:	Shane Gould 0117 9750726	
SITE NAME:	Bronze Age enclosure and two bowl barro 520m north east of Moll Harris's Clump o		ldmiston	
DESIGNATION:	Scheduled Monument (No. 26785)	CONDITION:	Generally unsatisfactory with major localised problems	
PRINCIPAL VULNERABILITY:	Extensive animal burrowing	TREND:	Declining	
OWNERSHIP:	Government or Agency	CONTACT:	Shane Gould 0117 9750726	
ITE NAME:	Long barrow 140m WSW of the Battery Hill triangulation point, Idmiston			
DESIGNATION:	Scheduled Monument (No. 26751)	CONDITION:	Generally unsatisfactory with major localised problems	
PRINCIPAL VULNERABILITY:	Extensive animal burrowing	TREND:	Declining	
DWNERSHIP:	Government or Agency	CONTACT:	Shane Gould 0117 9750726	
	3 /			
IITE NAME:	Two bowl barrows 265m south of the southern corner of Moll Harris's Clump: part of a group of round barrows on Porton Down, Idmiston			
DESIGNATION:	Scheduled Monument (No. 26757)	CONDITION:	Generally unsatisfactory with major localised problems	
PRINCIPAL VULNERABILITY:	Extensive animal burrowing	TREND:	Declining	
OWNERSHIP:	Government or Agency	CONTACT:	Shane Gould 0117 9750726	

- A Immediate risk of further rapid deterioration or loss of fabric; no solution agreed.

 B Immediate risk of further rapid deterioration or loss of fabric; solution agreed but not yet implemented.
- C Slow decay; no solution agreed.
- D Slow decay; solution agreed but not yet implemented.
- E Under repair or in fair to good repair, but no user identified; or under threat of vacancy with no obvious new user (applicable only to buildings capable of beneficial use).
- F Repair scheme in progress and (where applicable) end use or user identified; functionally redundant buildings with new use agreed but not yet implemented.

CA LB/LBs NP RPG SM/SMs UA WHS

	900m north of Moll Harris's Clump on Idr	miston Down, Idmis	ston
DESIGNATION:	Scheduled Monument (No. 26783)	CONDITION:	Generally unsatisfactory with major localised problems
PRINCIPAL VULNERABILITY:	Extensive animal burrowing	TREND:	Declining
OWNERSHIP:	Government or Agency	CONTACT:	Shane Gould 0117 9750726
SITE NAME:	Barrow north east of Mere Down Farm, K	Kingston Deverill	
DESIGNATION:	Scheduled Monument (No. WI520)	CONDITION:	Extensive significant problems i.e. under plough, collapse
PRINCIPAL VULNERABILITY:	Arable ploughing	TREND:	Unknown
OWNERSHIP:	Private	CONTACT:	Shane Gould 0117 9750726
SITE NAME:	Bowl barrow 125m south of Dairy Farm, I	Kingston Deverill	
DESIGNATION:	Scheduled Monument (No. 12296)	CONDITION:	Generally unsatisfactory
			with major localised problems
PRINCIPAL VULNERABILITY:	Extensive stock erosion	TREND:	Declining
OWNERSHIP:	Private	CONTACT:	Shane Gould 0117 9750726
SITE NAME:	Bowl barrow 140m west of Cleeve, Kingst	ton Deverill	
DESIGNATION:	Scheduled Monument (No. 30456)	CONDITION:	Extensive significant problems
			i.e. under plough, collapse
PRINCIPAL VULNERABILITY:	Arable ploughing	TREND:	Unknown
OWNERSHIP:	Private	CONTACT:	Shane Gould 0117 9750726
SITE NAME:	Bowl barrow 1480m east of Keysley Farm	, Kingston Deverill	
DESIGNATION:	Scheduled Monument (No. 34211)	CONDITION:	Extensive significant problems i.e. under plough, collapse
PRINCIPAL VULNERABILITY:	Arable ploughing	TREND:	Declining
	Private		Shane Gould 0117 9750726
OWNERSHIP:		CONTACT:	Share Godid 0117 7730720
OWNERSHIP: SITE NAME:	Bowl barrow 200m south west of Keysley		
SITE NAME:	Bowl barrow 200m south west of Keysley Scheduled Monument (No. 12301)		
site name: Designation:	, ,	Farm, Kingston De	everill Generally unsatisfactory
SITE NAME: DESIGNATION: PRINCIPAL VULNERABILITY:	Scheduled Monument (No. 12301)	Farm, Kingston De	everill Generally unsatisfactory with major localised problems
OWNERSHIP: SITE NAME: DESIGNATION: PRINCIPAL VULNERABILITY: OWNERSHIP: SITE NAME:	Scheduled Monument (No. 12301) Arable clipping	Farm, Kingston Decondition: TREND: CONTACT:	Generally unsatisfactory with major localised problems Unknown
SITE NAME: DESIGNATION: PRINCIPAL VULNERABILITY: OWNERSHIP: SITE NAME:	Scheduled Monument (No. 12301) Arable clipping Private	Farm, Kingston Decondition: TREND: CONTACT:	Generally unsatisfactory with major localised problems Unknown
DESIGNATION: PRINCIPAL VULNERABILITY: OWNERSHIP: SITE NAME: DESIGNATION:	Scheduled Monument (No. 12301) Arable clipping Private Bowl barrow 670m SSE of Kingston Dairy	Farm, Kingston Decondition: TREND: CONTACT: 4, Kingston Deverill	Generally unsatisfactory with major localised problems Unknown Shane Gould 0117 9750726 Extensive significant problems
DESIGNATION: PRINCIPAL VULNERABILITY: OWNERSHIP: SITE NAME: DESIGNATION: PRINCIPAL VULNERABILITY:	Scheduled Monument (No. 12301) Arable clipping Private Bowl barrow 670m SSE of Kingston Dairy, Scheduled Monument (No. 31684)	Farm, Kingston Decorpion: CONDITION: TREND: CONTACT: Kingston Deverill CONDITION:	everill Generally unsatisfactory with major localised problems Unknown Shane Gould 0117 9750726 Extensive significant problems i.e. under plough, collapse
SITE NAME: DESIGNATION: PRINCIPAL VULNERABILITY: OWNERSHIP:	Scheduled Monument (No. 12301) Arable clipping Private Bowl barrow 670m SSE of Kingston Dairy Scheduled Monument (No. 31684) Arable ploughing	Farm, Kingston Decorpion: CONDITION: TREND: CONTACT: CONDITION: TREND: CONTACT:	Extensive significant problems i.e. under plough, collapse Declining Shane Gould 0117 9750726
SITE NAME: DESIGNATION: PRINCIPAL VULNERABILITY: OWNERSHIP: SITE NAME: DESIGNATION: PRINCIPAL VULNERABILITY: OWNERSHIP:	Scheduled Monument (No. 12301) Arable clipping Private Bowl barrow 670m SSE of Kingston Dairy Scheduled Monument (No. 31684) Arable ploughing Private	Farm, Kingston Decorpion: CONDITION: TREND: CONTACT: CONDITION: TREND: CONTACT:	Extensive significant problems i.e. under plough, collapse Declining Shane Gould 0117 9750726
SITE NAME: DESIGNATION: PRINCIPAL VULNERABILITY: OWNERSHIP: SITE NAME: DESIGNATION: PRINCIPAL VULNERABILITY: OWNERSHIP:	Scheduled Monument (No. 12301) Arable clipping Private Bowl barrow 670m SSE of Kingston Dairy, Scheduled Monument (No. 31684) Arable ploughing Private Bowl barrow 700m south west of Keysley	Farm, Kingston Decorpion: CONDITION: TREND: CONTACT: (Kingston Deverill CONDITION: TREND: CONTACT:	Extensive significant problems i.e. under plough, collapse Declining Shane Gould 0117 9750726

- A Immediate risk of further rapid deterioration or loss of fabric; no solution agreed.

 B Immediate risk of further rapid deterioration or loss of fabric; solution agreed but not yet implemented.
- C Slow decay; no solution agreed.
- D Slow decay; solution agreed but not yet implemented.
- E Under repair or in fair to good repair, but no user identified; or under threat of vacancy with no obvious new user (applicable only to buildings capable of beneficial use).
- F Repair scheme in progress and (where applicable) end use or user identified; functionally redundant buildings with new use agreed but not yet implemented.

SITE NAME:	Bowl barrow 735m SSE of Kingston Dairy,	Kingston Deverill	
DESIGNATION:	Scheduled Monument (No. 31683)	CONDITION:	Extensive significant problems i.e. under plough, collapse
PRINCIPAL VULNERABILITY:	Arable ploughing	TREND:	Declining
OWNERSHIP:	Private	CONTACT:	Shane Gould 0117 9750726
SITE NAME:	Bowl barrow east of Court Hill Plantation,	Kingston Deverill	
DESIGNATION:	Scheduled Monument (No. 12298)	CONDITION:	Generally satisfactory but with significant localised problems
PRINCIPAL VULNERABILITY:	Extensive animal burrowing	TREND:	Declining
OWNERSHIP:	Private	CONTACT:	Shane Gould 0117 9750726
SITE NAME:	Bowl barrow on Keysley Down, 250m west of the A350 Warminster-Shaftes	sbury Road, Kings	ton Deverill
DESIGNATION:	Scheduled Monument (No. 12305)	CONDITION:	Generally unsatisfactory with major localised problems
PRINCIPAL VULNERABILITY:	Extensive animal burrowing	TREND:	Declining
OWNERSHIP:	Private	CONTACT:	Shane Gould 0117 9750726
SITE NAME:	Romano-Celtic temple 300m south west o	f Keysley Farm, Ki	ngston Deverill
DESIGNATION:	Scheduled Monument (No. 31673)	CONDITION:	Extensive significant problems i.e. under plough, collapse
PRINCIPAL VULNERABILITY:	Arable ploughing	TREND:	Unknown
OWNERSHIP:	Private	CONTACT:	Shane Gould 0117 9750726
SITE NAME:	The Park round barrow, Kingston Deverill		
DESIGNATION:	Scheduled Monument (No. WI441)	CONDITION:	Generally unsatisfactory with major localised problems
PRINCIPAL VULNERABILITY:	Arable ploughing	TREND:	Unknown
OWNERSHIP:	Private	CONTACT:	Shane Gould 0117 9750726
SITE NAME:	Moated site and fishponds south east of Ro	owden Farm, Laco	ck
DESIGNATION:	Scheduled Monument (No. 12036)	CONDITION:	Generally satisfactory
	D		but with significant localised problems
PRINCIPAL VULNERABILITY:	Plant growth	TREND:	Declining
OWNERSHIP:	Private	CONTACT:	Shane Gould 0117 9750726
SITE NAME:	Settlement south east of Latton, Latton		
DESIGNATION:	Scheduled Monument (No.WI900)	CONDITION:	Extensive significant problems i.e. under plough, collapse
PRINCIPAL VULNERABILITY:	Arable ploughing	TREND:	Unknown
OWNERSHIP:	Private	CONTACT:	Shane Gould 0117 9750726
SITE NAME:	Settlement west of Latton, Latton		
DESIGNATION:	Scheduled Monument (No.WI899)	CONDITION:	Extensive significant problems i.e. under plough, collapse
PRINCIPAL VULNERABILITY:	Mineral extraction / related subsidence	TREND:	Declining
OWNERSHIP:	Private	CONTACT:	Shane Gould 0117 9750726

- A Immediate risk of further rapid deterioration or loss of fabric; no solution agreed.

 Immediate risk of further rapid deterioration or loss of fabric; solution agreed but not yet implemented.
- C Slow decay; no solution agreed.
- D Slow decay; solution agreed but not yet implemented.
- E Under repair or in fair to good repair, but no user identified; or under threat of vacancy with no obvious new user (applicable only to buildings capable of beneficial use).

SITE NAME:	Medieval pottery kilns, Milford Farm, Laver	rstock	
DESIGNATION:	Scheduled Monument (No.WI740)	CONDITION:	Extensive significant problems
			i.e. under plough, collapse
PRINCIPAL VULNERABILITY:	Arable ploughing	TREND:	Unknown
DWNERSHIP:	Private	CONTACT:	Shane Gould 0117 9750726
ITE NAME:	Bell barrow on Rook Hill, 200m west of P	ertwood Wood, Lo	ngbridge Deverill
DESIGNATION:	Scheduled Monument (No. 12311)	CONDITION:	Generally unsatisfactory with major localised problems
PRINCIPAL VULNERABILITY:	Arable clipping	TREND:	Unknown
OWNERSHIP:	Private	CONTACT:	Shane Gould 0117 9750726
ITE NAME:	Round barrow south west of Parsonage D	own, Longbridge D	Peverill
DESIGNATION:	Scheduled Monument (No.WI421)	CONDITION:	Extensive significant problems i.e. under plough, collapse
PRINCIPAL VULNERABILITY:	Arable ploughing	TREND:	Unknown
OWNERSHIP:	Private	CONTACT:	Shane Gould 0117 9750726
SITE NAME:	Long barrow 600m north of Hebden Farm	n, Luckington	
DESIGNATION:	Scheduled Monument (No. 12287)	CONDITION:	Extensive significant problems i.e. under plough, collapse
PRINCIPAL VULNERABILITY:	Arable ploughing	TREND:	Stable
DWNERSHIP:	Private	CONTACT:	Shane Gould 0117 9750726
SITE NAME:	Enclosure on the summit of Rodmead Hill	, Maiden Bradley w	ith Yarnfield
DESIGNATION:	Scheduled Monument (No. 26832)	CONDITION:	Generally satisfactory but with significant localised problems
PRINCIPAL VULNERABILITY:	Arable clipping	TREND:	Unknown
OWNERSHIP:	Private	CONTACT:	Shane Gould 0117 9750726
ITE NAME:	Two saucer barrows 775m south east of R	Rodmead Farm, Mai	den Bradley with Yarnfield
DESIGNATION:	Scheduled Monument (No. 26823)	CONDITION:	Extensive significant problems i.e. under plough, collapse
PRINCIPAL VULNERABILITY:	Arable ploughing	TREND:	Unknown
OWNERSHIP:	Private	CONTACT:	Shane Gould 0117 9750726
ITE NAME:	Bohune Down round barrow, Manningford	i	
DESIGNATION:	Scheduled Monument (No.WI568)	CONDITION:	Extensive significant problems i.e. under plough, collapse
PRINCIPAL VULNERABILITY:	Arable ploughing	TREND:	Unknown
OWNERSHIP:	Private	CONTACT:	Shane Gould 0117 9750726
SITE NAME:	Two bowl barrows north of Rowbury Lan	e, Market Lavingtor	1
	Scheduled Monument (No. 12215)	CONDITION:	Extensive significant problems
DESIGNATION:	Scheduled Fiorialment (140, 12213)		i.e. under plough, collapse
DESIGNATION: PRINCIPAL VULNERABILITY:	Arable ploughing	TREND:	
			i.e. under plough, collapse

- A Immediate risk of further rapid deterioration or loss of fabric; no solution agreed.

 B Immediate risk of further rapid deterioration or loss of fabric; solution agreed but not yet implemented.
- C Slow decay; no solution agreed.
- D Slow decay; solution agreed but not yet implemented.
- E Under repair or in fair to good repair, but no user identified; or under threat of vacancy with no obvious new user (applicable only to buildings capable of beneficial use).

SITE NAME:	Bowl barrow 190m north east of Burton Farm, Mere			
DESIGNATION:	Scheduled Monument (No. 26866)	CONDITION:	Generally unsatisfactory with major localised problems	
PRINCIPAL VULNERABILITY:	Arable clipping	TREND:	Unknown	
OWNERSHIP:	Government or Agency	CONTACT:	Shane Gould 0117 9750726	
SITE NAME:	Bowl barrow 760m north west of The Do	wn House, Mere		
DESIGNATION:	Scheduled Monument (No. 29777)	CONDITION:	Generally unsatisfactory with major localised problems	
PRINCIPAL VULNERABILITY:	Arable clipping	TREND:	Declining	
OWNERSHIP:	Government or Agency	CONTACT:	Shane Gould 0117 9750726	
SITE NAME:	Pond Bottom round barrow, Mere			
DESIGNATION:	Scheduled Monument (No. WI413)	CONDITION:	Extensive significant problems i.e. under plough, collapse	
PRINCIPAL VULNERABILITY:	Arable ploughing	TREND:	Unknown	
OWNERSHIP:	Private	CONTACT:	Shane Gould 0117 9750726	
SITE NAME:	Two round barrows in Chaddenwick Furzo	e, Mere		
designation:	Scheduled Monument (No. 26836)	CONDITION:	Extensive significant problems i.e. under plough, collapse	
PRINCIPAL VULNERABILITY:	Arable clipping	TREND:	Improving	
OWNERSHIP:	Private	CONTACT:	Shane Gould 0117 9750726	
SITE NAME:	Black Field Roman site, Mildenhall			
DESIGNATION:	Scheduled Monument (No. WI666)	CONDITION:	Extensive significant problems i.e. under plough, collapse	
PRINCIPAL VULNERABILITY:	Arable ploughing	TREND:	Declining	
OWNERSHIP:	Private	CONTACT:	Shane Gould 0117 9750726	
SITE NAME:	Bowl barrow 800m south east of Ogbourn	ne St.Andrew Farm	n, Mildenhall	
DESIGNATION:	Scheduled Monument (No. 12224)	CONDITION:	Generally satisfactory but with significant localised problems	
PRINCIPAL VULNERABILITY:	Arable clipping	TREND:	Stable	
OWNERSHIP:	Private	CONTACT:	Shane Gould 0117 9750726	
SITE NAME:	Camp on Forest Hill, Mildenhall			
DESIGNATION:	Scheduled Monument (No.WI850)	CONDITION:	Extensive significant problems i.e. under plough, collapse	
PRINCIPAL VULNERABILITY:	Arable ploughing	TREND:	Declining	
OWNERSHIP:	Government or Agency	CONTACT:	Shane Gould 0117 9750726	
SITE NAME:	Bowl barrow: one of three round barrows	west of The Belt,	Milston	
DESIGNATION:	Scheduled Monument (No. 10195)	CONDITION:	Generally unsatisfactory with major localised problems	
PRINCIPAL VULNERABILITY:	Extensive animal burrowing	TREND:	Declining	
OWNERSHIP:	Government or Agency	CONTACT:	Shane Gould 0117 9750726	
OTT LEIGHT.	Soveriment of Agency	CONTACT.	3.1a.1c Godid 0117 7730720	

- A Immediate risk of further rapid deterioration or loss of fabric; no solution agreed.

 B Immediate risk of further rapid deterioration or loss of fabric; solution agreed but not yet implemented.
- C Slow decay; no solution agreed.
- D Slow decay; solution agreed but not yet implemented.
- F Repair scheme in progress and (where applicable) end use or user identified; functionally redundant buildings with new use agreed but not yet implemented. E Under repair or in fair to good repair, but no user identified; or under threat of vacancy with no obvious new user (applicable only to buildings capable of beneficial use).

SITE NAME:	Bowl barrow 200m north east of Everleig	n Ashes, Milton Lilb	oourne
DESIGNATION:	Scheduled Monument (No. 12195)	CONDITION:	Generally satisfactory but with significant localised problems
PRINCIPAL VULNERABILITY:	Arable clipping	TREND:	Unknown
OWNERSHIP:	Private	CONTACT:	Shane Gould 0117 9750726
SITE NAME:	Roman tile and brick kiln site 1000yds (90	0m) west of Tidling	g Corner, Minety
DESIGNATION:	Scheduled Monument (No. W1861)	CONDITION:	Extensive significant problems i.e. under plough, collapse
PRINCIPAL VULNERABILITY:	Arable ploughing	TREND:	Stable
OWNERSHIP:	Private	CONTACT:	Shane Gould 0117 9750726
SITE NAME:	Bowl barrow 900m north of Down Farm,	Nettleton	
DESIGNATION:	Scheduled Monument (No. 31655)	CONDITION:	Extensive significant problems i.e. under plough, collapse
PRINCIPAL VULNERABILITY:	Arable ploughing	TREND:	Stable
OWNERSHIP:	Private	CONTACT:	Shane Gould 0117 9750726
SITE NAME:	Long barrow 400m north west of Fox Co	vert, Nettleton	
DESIGNATION:	Scheduled Monument (No. 12288)	CONDITION:	Extensive significant problems i.e. under plough, collapse
PRINCIPAL VULNERABILITY:	Arable ploughing	TREND:	Declining
OWNERSHIP:	Private	CONTACT:	Shane Gould 0117 9750726
SITE NAME:	Long barrow 500m north of Lugbury Farm	n, Nettleton	
DESIGNATION:	Scheduled Monument (No. 12290)	CONDITION:	Extensive significant problems i.e. under plough, collapse
PRINCIPAL VULNERABILITY:	Arable ploughing	TREND:	Declining
OWNERSHIP:	Private	CONTACT:	Shane Gould 0117 9750726
SITE NAME:	Early medieval settlement, palace, church a	and Bronze Age ring	g ditches 340m east of Cowage Farm, N
DESIGNATION:	Scheduled Monument (No. 31645)	CONDITION:	Extensive significant problems i.e. under plough, collapse
PRINCIPAL VULNERABILITY:	Arable ploughing	TREND:	Unknown
OWNERSHIP:	Private	CONTACT:	Shane Gould 0117 9750726
SITE NAME:	Bowl barrow: one of a group of dispersed	barrows south eas	et of Norton Plantation, Norton Bavant
DESIGNATION:	Scheduled Monument (No. 10219)	CONDITION:	Extensive significant problems i.e. under plough, collapse
PRINCIPAL VULNERABILITY:	Arable ploughing	TREND:	Declining
ITATACITAL VOLINLIADILITI.	Government or Agency	CONTACT:	Shane Gould 0117 9750726
OWNERSHIP:	0 /		
	Round barrow on the south side of Cotle	y Hill, Norton Bava	int
OWNERSHIP:	<u> </u>	y Hill, Norton Bava	Extensive significant problems
OWNERSHIP: SITE NAME:	Round barrow on the south side of Cotle		

- A Immediate risk of further rapid deterioration or loss of fabric; no solution agreed.

 B Immediate risk of further rapid deterioration or loss of fabric; solution agreed but not yet implemented.
- C Slow decay; no solution agreed.
- D Slow decay; solution agreed but not yet implemented.
- E Under repair or in fair to good repair, but no user identified; or under threat of vacancy with no obvious new user (applicable only to buildings capable of beneficial use).
- F Repair scheme in progress and (where applicable) end use or user identified; functionally redundant buildings with new use agreed but not yet implemented.

SITE NAME:	Barrow on Coombe Down, 1070yds (980r	n) north east of U	pper Poughcombe, Ogbourne St Andrev
designation:	Scheduled Monument (No. WI224)	CONDITION:	Generally unsatisfactory with major localised problems
PRINCIPAL VULNERABILITY:	Arable clipping	TREND:	Declining
OWNERSHIP:	Private	CONTACT:	Shane Gould 0117 9750726
SITE NAME:	Barrow on Smeathe's Ridge, Ogbourne St.	Andrew	
DESIGNATION:	Scheduled Monument (No.WI194)	CONDITION:	Extensive significant problems i.e. under plough, collapse
PRINCIPAL VULNERABILITY:	Arable ploughing	TREND:	Unknown
OWNERSHIP:	Private	CONTACT:	Shane Gould 0117 9750726
SITE NAME:	Bell barrow 200m north of Rockley Planta	ition, Ogbourne St	Andrew
DESIGNATION:	Scheduled Monument (No. 12206)	CONDITION:	Extensive significant problems i.e. under plough, collapse
PRINCIPAL VULNERABILITY:	Extensive animal burrowing	TREND:	Declining
OWNERSHIP:	Private	CONTACT:	Shane Gould 0117 9750726
SITE NAME:	Bowl barrow 375m east of Wick Bottom I	Barn, Ogbourne St	Andrew
		-	
DESIGNATION:	Scheduled Monument (No. 30454)	CONDITION:	Extensive significant problems i.e. under plough, collapse
PRINCIPAL VULNERABILITY:	Arable ploughing	TREND:	Declining
OWNERSHIP:	Private	CONTACT:	Shane Gould 0117 9750726
SITE NAME:	Bowl barrow 630m north east of Wick Bo	ottom Barn, Ogbou	rne St Andrew
DESIGNATION:	Scheduled Monument (No. 30453)	CONDITION:	Extensive significant problems i.e. under plough, collapse
PRINCIPAL VULNERABILITY:	Arable ploughing	TREND:	Declining
OWNERSHIP:	Private	CONTACT:	Shane Gould 0117 9750726
SITE NAME:	Bowl barrow and a saucer barrow 200m r	north of Rockley Pl	antation, Ogbourne St Andrew
DESIGNATION:	Scheduled Monument (No. 12208)	CONDITION:	Extensive significant problems i.e. under plough, collapse
PRINCIPAL VULNERABILITY:	Extensive animal burrowing	TREND:	Declining
OWNERSHIP:	Private	CONTACT:	Shane Gould 0117 9750726
SITE NAME:	Ogbourne Maizey Down round barrow, O	gbourne St Andrev	v
	,		
DESIGNATION:	Scheduled Monument (No. WI537)	CONDITION:	Extensive significant problems i.e. under plough, collapse
PRINCIPAL VULNERABILITY:	Arable ploughing	TREND:	Unknown
OWNERSHIP:	Private	CONTACT:	Shane Gould 0117 9750726
SITE NAME:	Round barrow 750yds (690m) south east	of Smeathe's Planta	ation, Ogbourne St Andrew
DESIGNATION:	Scheduled Monument (No.WI618)	CONDITION:	Generally unsatisfactory with major localised problems
PRINCIPAL VULNERABILITY:	Arable clipping	TREND:	Improving
OWNERSHIP:	Private	CONTACT:	Shane Gould 0117 9750726

- A Immediate risk of further rapid deterioration or loss of fabric; no solution agreed.

 B Immediate risk of further rapid deterioration or loss of fabric; solution agreed but not yet implemented.
- C Slow decay; no solution agreed.
- D Slow decay; solution agreed but not yet implemented.
- E Under repair or in fair to good repair, but no user identified; or under threat of vacancy with no obvious new user (applicable only to buildings capable of beneficial use).

SITE NAME:	Round barrow SSE of Greenland Camp, O	rcheston	
designation:	Scheduled Monument (No. 10116)	CONDITION:	Generally unsatisfactory with major localised problems
PRINCIPAL VULNERABILITY:	Extensive animal burrowing	TREND:	Declining
DWNERSHIP:	Government or Agency	CONTACT:	Shane Gould 0117 9750726
SITE NAME:	Round barrow cemetery 320m south east	of Down Farm, Pe	wsey
DESIGNATION:	Scheduled Monument (No. 31192)	CONDITION:	Generally unsatisfactory with major localised problems
PRINCIPAL VULNERABILITY:	Arable clipping	TREND:	Declining
OWNERSHIP:	Private	CONTACT:	Shane Gould 0117 9750726
SITE NAME:	The Spectacles, Pewsey		
DESIGNATION:	Scheduled Monument (No. WI332)	CONDITION:	Generally unsatisfactory with major localised problems
PRINCIPAL VULNERABILITY:	Arable ploughing	TREND:	Declining
OWNERSHIP:	Private	CONTACT:	Shane Gould 0117 9750726
SITE NAME:	Long barrow, Winterbourne, Pitton and Fa	rley	
DESIGNATION:	Scheduled Monument (No. WI354)	CONDITION:	Extensive significant problems i.e. under plough, collapse
PRINCIPAL VULNERABILITY:	Arable ploughing	TREND:	Unknown
DWNERSHIP:	Private	CONTACT:	Shane Gould 0117 9750726
ITE NAME:	Bell barrow 350m south west of Barbury	Barn, Preshute	
DESIGNATION:	Scheduled Monument (No. 12213)	CONDITION:	Extensive significant problems i.e. under plough, collapse
PRINCIPAL VULNERABILITY:	Extensive animal burrowing	TREND:	Declining
OWNERSHIP:	Private	CONTACT:	Shane Gould 0117 9750726
SITE NAME:	Bowl barrow 300m east of Ivy House Farr	n, Preshute	
DESIGNATION:	Scheduled Monument (No. 12225)	CONDITION:	Extensive significant problems i.e. under plough, collapse
PRINCIPAL VULNERABILITY:	Arable ploughing	TREND:	Unknown
DWNERSHIP:	Private	CONTACT:	Shane Gould 0117 9750726
SITE NAME:	Group of round barrows on Rough Hill, Pr	reshute	
DESIGNATION:	Scheduled Monument (No.WI541)	CONDITION:	Extensive significant problems i.e. under plough, collapse
PRINCIPAL VULNERABILITY:	Arable ploughing	TREND:	Declining
OWNERSHIP:	Private	CONTACT:	Shane Gould 0117 9750726
SITE NAME:	Preshute Down field system, Preshute		
DESIGNATION:	Scheduled Monument (No. WI539)	CONDITION:	Extensive significant problems i.e. under plough, collapse
PRINCIPAL VULNERABILITY:	Arable ploughing	TREND:	Declining
OWNERSHIP:	Private	CONTACT:	Shane Gould 0117 9750726

- A Immediate risk of further rapid deterioration or loss of fabric; no solution agreed.

 B Immediate risk of further rapid deterioration or loss of fabric; solution agreed but not yet implemented.
- C Slow decay; no solution agreed.
- D Slow decay; solution agreed but not yet implemented.
- E Under repair or in fair to good repair, but no user identified; or under threat of vacancy with no obvious new user (applicable only to buildings capable of beneficial use).
- F Repair scheme in progress and (where applicable) end use or user identified; functionally redundant buildings with new use agreed but not yet implemented.

SITE NAME:	Sharpridge field system, Preshute		
DESIGNATION:	Scheduled Monument (No. WI540)	CONDITION:	Extensive significant problems
			i.e. under plough, collapse
PRINCIPAL VULNERABILITY:	Arable ploughing	TREND:	Declining
DWNERSHIP:	Private	CONTACT:	Shane Gould 0117 9750726
ITE NAME:	Membury Camp, Ramsbury (part in West I	Berkshire (UA))	
DESIGNATION:	Scheduled Monument (No. WI286)	CONDITION:	Generally unsatisfactory with major localised problems
PRINCIPAL VULNERABILITY:	Arable clipping	TREND:	Unknown
DWNERSHIP:	Private	CONTACT:	Shane Gould 0117 9750726
ITE NAME:	Barrows in Bath Hole and Bury Hill Planta	tions, Redlynch	
DESIGNATION:	Scheduled Monument (No.WI507)	CONDITION:	Generally unsatisfactory with major localised problems
PRINCIPAL VULNERABILITY:	Forestry	TREND:	Declining
OWNERSHIP:	Private	CONTACT:	Shane Gould 0117 9750726
SITE NAME:	Bowl barrow 450m north of Cross Drove	s, Shalbourne	
DESIGNATION:	Scheduled Monument (No. 12253)	CONDITION:	Extensive significant problems i.e. under plough, collapse
PRINCIPAL VULNERABILITY:	Arable ploughing	TREND:	Declining
OWNERSHIP:	Private	CONTACT:	Shane Gould 0117 9750726
SITE NAME:	Long barrow on Smay Down, 300m east o	f The Hassock, Sha	lbourne
DESIGNATION:	Scheduled Monument (No. 12308)	CONDITION:	Extensive significant problems i.e. under plough, collapse
PRINCIPAL VULNERABILITY:	Arable ploughing	TREND:	Unknown
DWNERSHIP:	Private	CONTACT:	Shane Gould 0117 9750726
SITE NAME:	Wansdyke: Daniel's Lane section, Shalbour	ne	
designation:	Scheduled Monument (No.WI433)	CONDITION:	Generally unsatisfactory with major localised problems
PRINCIPAL VULNERABILITY:	Arable clipping	TREND:	Declining
DWNERSHIP:	Private	CONTACT:	Shane Gould 0117 9750726
ITE NAME:	Newton Barrow, South Newton		
DESIGNATION:	Scheduled Monument (No.WI148)	CONDITION:	Generally satisfactory but with significant localised problems
PRINCIPAL VULNERABILITY:	Arable clipping	TREND:	Stable
OWNERSHIP:	Private	CONTACT:	Shane Gould 0117 9750726
SITE NAME:	Earthwork enclosure on Milk Hill, Stanton	St Bernard	
DESIGNATION:	Scheduled Monument (No.WI624)	CONDITION:	Generally unsatisfactory with major localised problems
PRINCIPAL VULNERABILITY:	Extensive animal burrowing	TREND:	Declining
PRINCIPAL VULNERABILITY: OWNERSHIP:	Extensive animal burrowing Government or Agency	TREND: CONTACT:	Shane Gould 0117 9750726

- A Immediate risk of further rapid deterioration or loss of fabric; no solution agreed.

 Immediate risk of further rapid deterioration or loss of fabric; solution agreed but not yet implemented.
- C Slow decay; no solution agreed.
- D Slow decay; solution agreed but not yet implemented.
- E Under repair or in fair to good repair, but no user identified; or under threat of vacancy with no obvious new user (applicable only to buildings capable of beneficial use).

SITE NAME:	Stapleford Castle, Stapleford		
DESIGNATION:	Scheduled Monument (No.WI141)	CONDITION:	Extensive significant problems i.e. under plough, collapse
PRINCIPAL VULNERABILITY:	Arable ploughing	TREND:	Declining
OWNERSHIP:	Private	CONTACT:	Shane Gould 0117 9750726
ITE NAME:	Barrow north of 'The Spectacles', Steeple La	ngford	
DESIGNATION:	Scheduled Monument (No. WI560)	CONDITION:	Extensive significant problems i.e. under plough, collapse
PRINCIPAL VULNERABILITY:	Arable ploughing	TREND:	Unknown
OWNERSHIP:	Private	CONTACT:	Shane Gould 0117 9750726
SITE NAME:	Bowl barrow 240m east of The Penning, Stee	eple Langford	
DESIGNATION:	Scheduled Monument (No. 28932)	CONDITION:	Extensive significant problems i.e. under plough, collapse
PRINCIPAL VULNERABILITY:	Arable ploughing	TREND:	Unknown
OWNERSHIP:	Private	CONTACT:	Shane Gould 0117 9750726
SITE NAME:	Deptford Down round barrow, Steeple Lang	ford	
DESIGNATION:	Scheduled Monument (No. WI397)	CONDITION:	Extensive significant problems i.e. under plough, collapse
PRINCIPAL VULNERABILITY:	Arable ploughing	TREND:	Unknown
OWNERSHIP:	Private	CONTACT:	Shane Gould 0117 9750726
SITE NAME:	East Castle, Steeple Langford		
DESIGNATION:	Scheduled Monument (No. WI446)	CONDITION:	Generally unsatisfactory with major localised problems
PRINCIPAL VULNERABILITY:	Arable clipping	TREND:	Declining
OWNERSHIP:	Private	CONTACT:	Shane Gould 0117 9750726
SITE NAME:	Little Langford round barrow, north of Uppe	er Farm Down, St	teeple Langford
DESIGNATION:	Scheduled Monument (No. WI454)	CONDITION:	Generally unsatisfactory with major localised problems
PRINCIPAL VULNERABILITY:	Arable clipping	TREND:	Improving
OWNERSHIP:	Private	CONTACT:	Shane Gould 0117 9750726
SITE NAME:	Round barrow 230yds (210m) north west o	f New Field Plant	tation, Steeple Langford
DESIGNATION:	Scheduled Monument (No. WI665)	CONDITION:	Extensive significant problems i.e. under plough, collapse
PRINCIPAL VULNERABILITY:	Arable ploughing	TREND:	Unknown
OWNERSHIP:	Private	CONTACT:	Shane Gould 0117 9750726
SITE NAME:	Orchard Castle, Stourton with Gasper		
DESIGNATION:	Scheduled Monument (No. WI333)	CONDITION:	Generally unsatisfactory with major localised problems
PRINCIPAL VULNERABILITY:	Deterioration – in need of management	TREND:	Declining
	-		

- A Immediate risk of further rapid deterioration or loss of fabric; no solution agreed.

 Immediate risk of further rapid deterioration or loss of fabric; solution agreed but not yet implemented.
- C Slow decay; no solution agreed.
- D Slow decay; solution agreed but not yet implemented.
- E Under repair or in fair to good repair, but no user identified; or under threat of vacancy with no obvious new user (applicable only to buildings capable of beneficial use).
- F Repair scheme in progress and (where applicable) end use or user identified; functionally redundant buildings with new use agreed but not yet implemented.

SITE NAME:	Bell barrow 350m north of Haydon Farm, Sutton Veny			
designation:	Scheduled Monument (No. 12347)	CONDITION:	Extensive significant problems i.e. under plough, collapse	
PRINCIPAL VULNERABILITY:	Arable ploughing	TREND:	Unknown	
OWNERSHIP:	Private	CONTACT:	Shane Gould 0117 9750726	
SITE NAME:	Bell barrow on Parsonage Down, I.3km so	uth east of Lord's	Hill Farm, Sutton Veny	
DESIGNATION:	Scheduled Monument (No. 31677)	CONDITION:	Generally satisfactory but with significant localised problems	
PRINCIPAL VULNERABILITY:	Arable clipping	TREND:	Declining	
OWNERSHIP:	Private	CONTACT:	Shane Gould 0117 9750726	
SITE NAME:	Bowl barrow on Littlecombe Down, Suttor	n Veny		
DESIGNATION:	Scheduled Monument (No.WI174B)	CONDITION:	Extensive significant problems i.e. under plough, collapse	
PRINCIPAL VULNERABILITY:	Arable ploughing	TREND:	Improving	
OWNERSHIP:	Private	CONTACT:	Shane Gould 0117 9750726	
SITE NAME:	Pair of bowl barrows 1050m NNW of Per	twood Wood, Sutt	on Veny	
DESIGNATION:	Scheduled Monument (No. 34212)	CONDITION:	Extensive significant problems i.e. under plough, collapse	
PRINCIPAL VULNERABILITY:	Arable ploughing	TREND:	Unknown	
OWNERSHIP:	Private	CONTACT:	Shane Gould 0117 9750726	
SITE NAME:	Fosbury camp, Tidcombe and Fosbury			
			C	
DESIGNATION:	Scheduled Monument (No.WI162)	CONDITION:	Generally satisfactory but with significant localised problems	
PRINCIPAL VULNERABILITY:	Localised/limited stock erosion	TREND:	Declining	
OWNERSHIP:	Private	CONTACT:	Shane Gould 0117 9750726	
SITE NAME:	Bowl barrow south east of Sidbury Hill, Tic	lworth		
DESIGNATION:	Scheduled Monument (No. 10204)	CONDITION:	Generally unsatisfactory with major localised problems	
PRINCIPAL VULNERABILITY:	Extensive animal burrowing	TREND:	Declining	
OWNERSHIP:	Government or Agency	CONTACT:	Shane Gould 0117 9750726	
SITE NAME:	Castle Ditches camp, Tisbury			
DESIGNATION:	Scheduled Monument (No.WIII)	CONDITION:	Generally satisfactory but with significant localised problems	
PRINCIPAL VULNERABILITY:	Arable ploughing	TREND:	Unknown	
OWNERSHIP:	Private	CONTACT:	Shane Gould 0117 9750726	
SITE NAME:	Romano-British villa complex 330m north	west of Oueen Co	purt Farm. Tockenham	
DESIGNATION:	Scheduled Monument (No. 31660)	CONDITION:	Extensive significant problems	
	11.1111.1111.1111.1111.1111.1111.1111.1111	20.13111014	i.e. under plough, collapse	
PRINCIPAL VULNERABILITY:	Arable ploughing	TREND:	Unknown	
OWNERSHIP:	Private	CONTACT:	Shane Gould 0117 9750726	

- A Immediate risk of further rapid deterioration or loss of fabric; no solution agreed.

 B Immediate risk of further rapid deterioration or loss of fabric; solution agreed but not yet implemented.
- C Slow decay; no solution agreed.
- D Slow decay; solution agreed but not yet implemented.
- E Under repair or in fair to good repair, but no user identified; or under threat of vacancy with no obvious new user (applicable only to buildings capable of beneficial use).
- F Repair scheme in progress and (where applicable) end use or user identified; functionally redundant buildings with new use agreed but not yet implemented.

SITE NAME:	Bowl barrow on Woodley Down 675m N	NE of Ashmore Far	m,Tollard Royal
DESIGNATION:	Scheduled Monument (No. 33562)	CONDITION:	Extensive significant problems i.e. under plough, collapse
PRINCIPAL VULNERABILITY:	Arable ploughing	TREND:	Unknown
DWNERSHIP:	Private	CONTACT:	Shane Gould 0117 9750726
ITE NAME:	Casterley Camp and associated monumen	ts, Upavon	
DESIGNATION:	Scheduled Monument (No. 10037)	CONDITION:	Extensive significant problems i.e. under plough, collapse
PRINCIPAL VULNERABILITY:	Arable ploughing	TREND:	Declining
DWNERSHIP:	Government or Agency	CONTACT:	Shane Gould 0117 9750726
SITE NAME:	Two saucer barrows 250m west of John's	Planting, Upton Lov	vell
DESIGNATION:	Scheduled Monument (No. 12303)	CONDITION:	Extensive significant problems i.e. under plough, collapse
PRINCIPAL VULNERABILITY:	Arable ploughing	TREND:	Unknown
OWNERSHIP:	Private	CONTACT:	Shane Gould 0117 9750726
SITE NAME:	Bowl barrow 500m south of Upton Scuda	more, Upton Scuda	amore
DESIGNATION:	Scheduled Monument (No. 12293)	CONDITION:	Generally satisfactory but with significant localised problems
PRINCIPAL VULNERABILITY:	Arable clipping	TREND:	Stable
OWNERSHIP:	Private	CONTACT:	Shane Gould 0117 9750726
SITE NAME:	Barrow 1/4 mile (400m) north west of W	illoughby Hedge,W	est Knoyle
DESIGNATION:	Scheduled Monument (No. WI216)	CONDITION:	Generally satisfactory but with significant localised problems
PRINCIPAL VULNERABILITY:	Arable clipping	TREND:	Declining
OWNERSHIP:	Private	CONTACT:	Shane Gould 0117 9750726
SITE NAME:	Bowl barrow in The Belt, 350m north east	t of Hill Barn,West	Overton
DESIGNATION:	Scheduled Monument (No. 33958)	CONDITION:	Generally unsatisfactory with major localised problems
PRINCIPAL VULNERABILITY:	Extensive animal burrowing	TREND:	Declining
DWNERSHIP:	Private	CONTACT:	Shane Gould 0117 9750726
SITE NAME:	Bowl barrow 100m north of Rox Hill Clu	mp,Wilsford cum L	ake
DESIGNATION:	Scheduled Monument (No. 10488)	CONDITION:	Extensive significant problems i.e. under plough, collapse
	Arable ploughing	TREND:	Unknown
PRINCIPAL VULNERABILITY:		CONTACT:	Shane Gould 0117 9750726
PRINCIPAL VULNERABILITY: OWNERSHIP:	Private	CONTACT.	
	Private Bowl barrow 250m south of Westfield Far		rd cum Lake
OWNERSHIP:			Extensive significant problems
OWNERSHIP: SITE NAME:	Bowl barrow 250m south of Westfield Far	rm buildings,Wilsfo	

- A Immediate risk of further rapid deterioration or loss of fabric; no solution agreed.

 B Immediate risk of further rapid deterioration or loss of fabric; solution agreed but not yet implemented.
- C Slow decay; no solution agreed.
- D Slow decay; solution agreed but not yet implemented.
- E Under repair or in fair to good repair, but no user identified; or under threat of vacancy with no obvious new user (applicable only to buildings capable of beneficial use).
- F Repair scheme in progress and (where applicable) end use or user identified; functionally redundant buildings with new use agreed but not yet implemented.

SITE NAME: Bowl barrow 350m south west of Normanton Gorse, Wilsford cum Lake			
DESIGNATION:	Scheduled Monument (No. 10479)	CONDITION:	Extensive significant problems i.e. under plough, collapse
PRINCIPAL VULNERABILITY:	Arable ploughing	TREND:	Unknown
OWNERSHIP:	Private	CONTACT:	Shane Gould 0117 9750726
ITE NAME:	Bowl barrow 400m west of Normanton C	Gorse, Wilsford cum	ı Lake
DESIGNATION:	Scheduled Monument (No. 10355)	CONDITION:	Extensive significant problems i.e. under plough, collapse
PRINCIPAL VULNERABILITY:	Arable ploughing	TREND:	Unknown
OWNERSHIP:	Private	CONTACT:	Shane Gould 0117 9750726
SITE NAME:	Bowl barrow 450m east of The Diamond	south of the A303,	Wilsford cum Lake
DESIGNATION:	Scheduled Monument (No. 26263)	CONDITION:	Extensive significant problems i.e. under plough, collapse
PRINCIPAL VULNERABILITY:	Arable ploughing	TREND:	Unknown
DWNERSHIP:	Private	CONTACT:	Shane Gould 0117 9750726
ITE NAME:	Bowl barrow 50m south west of Rox Hill	Clump, Wilsford cu	ım Lake
DESIGNATION:	Scheduled Monument (No. 10487)	CONDITION:	Extensive significant problems i.e. under plough, collapse
PRINCIPAL VULNERABILITY:	Arable ploughing	TREND:	Unknown
DWNERSHIP:	Private	CONTACT:	Shane Gould 0117 9750726
TE NAME:	Bowl barrow south of the A303 and north	west of Normant	on Gorse,Wilsford cum Lake
DESIGNATION:	Scheduled Monument (No. 10477)	CONDITION:	Extensive significant problems i.e. under plough, collapse
PRINCIPAL VULNERABILITY:	Arable ploughing	TREND:	Unknown
DWNERSHIP:	Private	CONTACT:	Shane Gould 0117 9750726
ITE NAME:	Pond barrow south of the A303 and 400m containing the 'Wilsford Shaft', Wilsford cu		on Gorse
DESIGNATION:	Scheduled Monument (No. 10478)	CONDITION:	Extensive significant problems i.e. under plough, collapse
PRINCIPAL VULNERABILITY:	Arable ploughing	TREND:	Unknown
OWNERSHIP:	Private	CONTACT:	Shane Gould 0117 9750726
SITE NAME:	Seven bowl barrows and a pond barrow forming a round barrow cemetery 200m north of The Diamond on Wilsford Down, Wilsford cum Lake		
DESIGNATION:	Scheduled Monument (No. 10480)	CONDITION:	Extensive significant problems i.e. under plough, collapse
PRINCIPAL VULNERABILITY:	Arable ploughing	TREND:	Unknown
	Private	CONTACT:	Shane Gould 0117 9750726
OWNERSHIP:			
OWNERSHIP: SITE NAME:	Horse Barrow, Winterbourne		
	Horse Barrow, Winterbourne Scheduled Monument (No. WI386)	CONDITION:	Generally unsatisfactory with major localised problems
SITE NAME:		CONDITION: TREND:	

- A Immediate risk of further rapid deterioration or loss of fabric; no solution agreed.

 B Immediate risk of further rapid deterioration or loss of fabric; solution agreed but not yet implemented.
- C Slow decay; no solution agreed.
- D Slow decay; solution agreed but not yet implemented.
- E Under repair or in fair to good repair, but no user identified; or under threat of vacancy with no obvious new user (applicable only to buildings capable of beneficial use).
- F Repair scheme in progress and (where applicable) end use or user identified; functionally redundant buildings with new use agreed but not yet implemented.

SITE NAME:	Bowl barrow 350m north west of Greenland Farm, Winterbourne Stoke				
DESIGNATION:	Scheduled Monument (No. 10459)	CONDITION:	Extensive significant problems		
			i.e. under plough, collapse		
PRINCIPAL VULNERABILITY:	Arable ploughing	TREND:	Unknown		
DWNERSHIP:	Private	CONTACT:	Shane Gould 0117 9750726		
ITE NAME:	Bowl barrow 830m south west of Greenlands Bungalow, east of Shrewton, Winterbourne Stoke				
DESIGNATION:	Scheduled Monument (No. 28928)	CONDITION:	Extensive significant problems i.e. under plough, collapse		
PRINCIPAL VULNERABILITY:	Arable ploughing	TREND:	Stable		
OWNERSHIP:	Private	CONTACT:	Shane Gould 0117 9750726		
ITE NAME:	Bronze Age enclosure and bowl barrow 100m west of Longbarrow Cross Roads on Winterbourne Stoke Down, Winterbourne Stoke				
DESIGNATION:	Scheduled Monument (No. 10484)	CONDITION:	Extensive significant problems i.e. under plough, collapse		
PRINCIPAL VULNERABILITY:	Arable ploughing	TREND:	Unknown		
DWNERSHIP:	Private	CONTACT:	Shane Gould 0117 9750726		
SITE NAME:	Disc barrow and pond barrow 350m NN	W of Greenland Fa	rm, Winterbourne Stoke		
DESIGNATION:	Scheduled Monument (No. 10458)	CONDITION:	Extensive significant problems i.e. under plough, collapse		
PRINCIPAL VULNERABILITY:	Arable ploughing	TREND:	Unknown		
DWNERSHIP:	Private	CONTACT:	Shane Gould 0117 9750726		
SITE NAME:	Bell barrow and bowl barrow 500m NNV	V of Long Orchard,	Winterslow		
DESIGNATION:	Scheduled Monument (No. 26760)	CONDITION:	Generally unsatisfactory		
			with major localised problems		
RINCIPAL VULNERABILITY:	Extensive animal burrowing	TREND:	Declining		
DWNERSHIP:	Government or Agency	CONTACT:	Shane Gould 0117 9750726		
ITE NAME:	Bowl barrow 375m WNW of Easton Down Farm: part of a group of round barrows south of Easton Down, Winterslow				
DESIGNATION:	Scheduled Monument (No. 26767)	CONDITION:	Generally satisfactory but with significant localised problems		
	Arable clipping	CONDITION:	but with significant localised problems Declining		
RINCIPAL VULNERABILITY:			but with significant localised problems		
PRINCIPAL VULNERABILITY: DWNERSHIP:	Arable clipping	TREND: CONTACT:	but with significant localised problems Declining		
IRINCIPAL VULNERABILITY: DWNERSHIP: ITE NAME:	Arable clipping Government or Agency	TREND: CONTACT:	but with significant localised problems Declining Shane Gould 0117 9750726 Generally unsatisfactory		
RINCIPAL VULNERABILITY: DWNERSHIP: ITE NAME: DESIGNATION:	Arable clipping Government or Agency Bowl barrow 750m NNE of Easton Down	TREND: CONTACT: Farm, Winterslow	but with significant localised problems Declining Shane Gould 0117 9750726		
PRINCIPAL VULNERABILITY: DWNERSHIP: ITE NAME: DESIGNATION: PRINCIPAL VULNERABILITY:	Arable clipping Government or Agency Bowl barrow 750m NNE of Easton Down Scheduled Monument (No. 26768)	TREND: CONTACT: Farm, Winterslow CONDITION:	but with significant localised problems Declining Shane Gould 0117 9750726 Generally unsatisfactory with major localised problems		
PRINCIPAL VULNERABILITY: DWNERSHIP: SITE NAME: DESIGNATION: PRINCIPAL VULNERABILITY: DWNERSHIP:	Arable clipping Government or Agency Bowl barrow 750m NNE of Easton Down Scheduled Monument (No. 26768) Extensive animal burrowing	TREND: CONTACT: Farm, Winterslow CONDITION: TREND:	but with significant localised problems Declining Shane Gould 0117 9750726 Generally unsatisfactory with major localised problems Declining		
PRINCIPAL VULNERABILITY: DWNERSHIP: ITE NAME: DESIGNATION: PRINCIPAL VULNERABILITY: DWNERSHIP: ITE NAME:	Arable clipping Government or Agency Bowl barrow 750m NNE of Easton Down Scheduled Monument (No. 26768) Extensive animal burrowing Government or Agency	TREND: CONTACT: Farm, Winterslow CONDITION: TREND:	but with significant localised problems Declining Shane Gould 0117 9750726 Generally unsatisfactory with major localised problems Declining Shane Gould 0117 9750726 Extensive significant problems		
PRINCIPAL VULNERABILITY: DWNERSHIP: SITE NAME: DESIGNATION: PRINCIPAL VULNERABILITY: DWNERSHIP: SITE NAME: DESIGNATION:	Arable clipping Government or Agency Bowl barrow 750m NNE of Easton Down Scheduled Monument (No. 26768) Extensive animal burrowing Government or Agency Roman earthwork, Winterslow Scheduled Monument (No. WI404)	TREND: CONTACT: Farm, Winterslow CONDITION: TREND: CONTACT:	but with significant localised problems Declining Shane Gould 0117 9750726 Generally unsatisfactory with major localised problems Declining Shane Gould 0117 9750726 Extensive significant problems i.e. under plough, collapse		
DESIGNATION: PRINCIPAL VULNERABILITY: OWNERSHIP: SITE NAME: DESIGNATION: PRINCIPAL VULNERABILITY: OWNERSHIP: DESIGNATION: PRINCIPAL VULNERABILITY: OWNERSHIP: OWNERSHIP:	Arable clipping Government or Agency Bowl barrow 750m NNE of Easton Down Scheduled Monument (No. 26768) Extensive animal burrowing Government or Agency Roman earthwork, Winterslow	TREND: CONTACT: Farm, Winterslow CONDITION: TREND: CONTACT:	but with significant localised problems Declining Shane Gould 0117 9750726 Generally unsatisfactory with major localised problems Declining Shane Gould 0117 9750726 Extensive significant problems		

- A Immediate risk of further rapid deterioration or loss of fabric; no solution agreed.

 B Immediate risk of further rapid deterioration or loss of fabric; solution agreed but not yet implemented.
- C Slow decay; no solution agreed.
- D Slow decay; solution agreed but not yet implemented.
- E Under repair or in fair to good repair, but no user identified; or under threat of vacancy with no obvious new user (applicable only to buildings capable of beneficial use).
- F Repair scheme in progress and (where applicable) end use or user identified; functionally redundant buildings with new use agreed but not yet implemented.

SITE NAME:	Two bowl barrows 400m west of Easton Down Farm: part of a group of round barrows south of Easton Down, Winterslow			
DESIGNATION:	Scheduled Monument (No. 26766)	CONDITION:	Generally satisfactory	
PRINCIPAL VULNERABILITY:	Arable clipping	TREND:	but with significant localised problems Declining	
OWNERSHIP:	Government or Agency	CONTACT:	Shane Gould 0117 9750726	
SITE NAME:	Heale Hill round barrows and earthworks	, Woodford		
DESIGNATION:	Scheduled Monument (No.WI384)	CONDITION:	Generally unsatisfactory with major localised problems	
			Stable	
PRINCIPAL VULNERABILITY:	Arable clipping	TREND:	Stable	
PRINCIPAL VULNERABILITY: OWNERSHIP:	Arable clipping Private	TREND: CONTACT:	Shane Gould 0117 9750726	
OWNERSHIP:	Private Bowl barrow 175m west of Square Copse	CONTACT:	Shane Gould 0117 9750726 e Copse barrow cemetery, Wootton Rive	
OWNERSHIP: SITE NAME:	Private	CONTACT:	Shane Gould 0117 9750726	
	Private Bowl barrow 175m west of Square Copse	CONTACT:	Shane Gould 0117 9750726 Copse barrow cemetery, Wootton Rive Extensive significant problems	
OWNERSHIP: SITE NAME: DESIGNATION: PRINCIPAL VULNERABILITY:	Bowl barrow 175m west of Square Copse Scheduled Monument (No. 12251)	contact: e: part of the Square condition:	Shane Gould 0117 9750726 Copse barrow cemetery, Wootton River Extensive significant problems i.e. under plough, collapse	
OWNERSHIP: SITE NAME: DESIGNATION:	Bowl barrow 175m west of Square Copse Scheduled Monument (No. 12251) Arable ploughing	contact: contact: condition: trend: contact:	Shane Gould 0117 9750726 Copse barrow cemetery, Wootton River Extensive significant problems i.e. under plough, collapse Declining Shane Gould 0117 9750726	
OWNERSHIP: SITE NAME: DESIGNATION: PRINCIPAL VULNERABILITY: OWNERSHIP:	Bowl barrow 175m west of Square Copse Scheduled Monument (No. 12251) Arable ploughing Government or Agency	contact: contact: condition: trend: contact:	Shane Gould 0117 9750726 Copse barrow cemetery, Wootton River Extensive significant problems i.e. under plough, collapse Declining Shane Gould 0117 9750726	
OWNERSHIP: SITE NAME: DESIGNATION: PRINCIPAL VULNERABILITY: OWNERSHIP: SITE NAME:	Bowl barrow 175m west of Square Copses Scheduled Monument (No. 12251) Arable ploughing Government or Agency Bowl barrow 275m west of Square Copses	CONTACT: E: part of the Square CONDITION: TREND: CONTACT: E: part of the Square	Shane Gould 0117 9750726 Copse barrow cemetery, Wootton River Extensive significant problems i.e. under plough, collapse Declining Shane Gould 0117 9750726 Copse barrow cemetery, Wootton River Extensive significant problems	



Tottenham House and Savernake Forest, Extensive landscape of rides linking Savernake Forest SITE NAME: Burbage and Savernake

DESIGNATION: Registered Park and Garden Grade II*, also 20 LBs , 7 SMs Extensive significant problems CONDITION: VULNERABILITY: High

Declining OWNERSHIP: Mixed, multiple owners

with ornamental parkland and pleasure grounds around the house. Exemplifies the work of Burlington, Brown, Cundy and others. Main house has planning permission for hotel development, including building over Brown's walled garden and laying out a golf course in the park. Forestry Commission manages Savenake Forest on a long lease.

Contact: Kim Auston 0117 975 0696

SITE NAME:	Atworth		
DESIGNATION:	Conservation Area	CONDITION:	At risk
VULNERABILITY:	Unknown	TREND:	Deteriorating
CONTACT:	Judy Enticknap (LA) 01225 713000		
SITE NAME:	Hilperton		
DESIGNATION:	Conservation Area	CONDITION:	At risk
VULNERABILITY:	Unknown	TREND:	Deteriorating
CONTACT:	Judy Enticknap (LA) 01225 713000		
SITE NAME:	Hilperton Road, Trowbridge		
DESIGNATION:	Conservation Area	CONDITION:	At risk
VULNERABILITY:	Unknown	TREND:	Deteriorating
CONTACT:	Judy Enticknap (LA) 01225 713000		

PRIORITY (FOR BUILDINGS)

- A Immediate risk of further rapid deterioration or loss of fabric; no solution agreed.

 B Immediate risk of further rapid deterioration or loss of fabric; solution agreed but not yet implemented.
- C Slow decay; no solution agreed.
- D Slow decay; solution agreed but not yet implemented.
- E Under repair or in fair to good repair, but no user identified; or under threat of vacancy with no obvious new user (applicable only to buildings capable of beneficial use).
- F Repair scheme in progress and (where applicable) end use or user identified; functionally redundant buildings with new use agreed but not yet implemented.

NOTE: If the priority category has changed since the 2009 register, the previous category is given in brackets.

ABBREVIATIONS

SITE NAME:	Melksham		
DESIGNATION:	Conservation Area	CONDITION:	At risk
VULNERABILITY:	Unknown	TREND:	Deteriorating
CONTACT:	Judy Enticknap (LA) 01225 713000		
	N . T III		
SITE NAME:	Newtown, Trowbridge		
DESIGNATION:	Conservation Area	CONDITION:	At risk
VULNERABILITY:	Unknown	TREND:	Deteriorating
CONTACT:	Judy Enticknap (LA) 01225 713000		
	Warminster		
SITE NAME:	vvarminster		
DESIGNATION:	Conservation Area	CONDITION:	At risk
VULNERABILITY:	Unknown	TREND:	Deteriorating
CONTACT:	Judy Enticknap (LA) 01225 713000		
SITE NAME:	Westbury		
DESIGNATION:	Conservation Area	CONDITION:	At risk
VULNERABILITY:	Unknown	TREND:	Deteriorating
CONTACT:	Judy Enticknap (LA) 01225 713000		
SITE NAME:	Wilcot Road, Pewsey		
DESIGNATION:	Conservation Area	CONDITION:	At risk
VULNERABILITY:	Unknown	TREND:	Deteriorating
CONTACT:	Judy Enticknap (LA) 01225 713000		

- A Immediate risk of further rapid deterioration or loss of fabric; no solution agreed.

 Immediate risk of further rapid deterioration or loss of fabric; solution agreed but not yet implemented.
- C Slow decay; no solution agreed.
- D Slow decay; solution agreed but not yet implemented.



This document is one in a series of publications produced as part of English Heritage's national Heritage at Risk campaign programme. More information about Heritage at Risk and other titles in the series can be found at www.english-heritage.org.uk/risk

HERITAGE AT RISK

Published July 2010 by English Heritage I Waterhouse Square, 138-142 Holborn, London ECIN 2ST