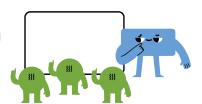


Education resources: Local History Pack Bs

Local History Pack B

Using the pack:

Thank you for downloading one of our Local History Pack B's. We hope that you find the information within it useful in creating your own local heritage teaching resources to use in the classroom.



You may find the following additional resources of interest in helping you get the most from your pack.

- Using Aerial Photographs training film.
- What can 1940s aerial photographs tell us about how the Second World War impacted our local area?

This pack is freely available to download, but we ask that you respect the following Terms of Use & Intellectual property rights. You can also <u>buy a printed copy</u> of this pack with higher resolution images and digital copies of individual files.

Terms of Use & Intellectual property rights

All content in this pack is protected by copyright. We, or our licensors, own copyright and/or database rights in the selection, coordination, arrangement and enhancement of such content, as well as in the original content. Historic England and the Historic England logo are trademarks of Historic England.

You may use material from the pack for your own private study, non-commercial research or instructional and educational purposes only. Education purposes include:

- use in preparation of hard copy teaching materials (but not textbooks, course manuals or other publications intended for commercial sale), presentations, coursework and on whiteboards;
- use as part of community history projects and resources, provided these are of a non-profit making nature and not for commercial gain;
- reproduction on publicly accessible educational and community history websites, provided that these are of a nonprofit making nature and not for commercial gain and they contain a link back to the original pack and provided you notify us of the reproduction; and
- reproduction as part of public exhibitions, provided that these are of a non-profit making nature and not for commercial gain and provided you notify us that the material is being exhibited.

Except as otherwise expressly permitted by these Terms of Use or under copyright law, no copying, redistribution, retransmission, publication or commercial exploitation of downloaded material will be permitted without our express permission and/or that of the copyright owner and for which a fee may be charged.

In the event of any permitted exploitation, copying, redistribution or publication of copyright material, you shall ensure that the appropriate copyright notice acknowledging ownership of any copyright material is, to the extent that such ownership is indicated in the pack, reproduced in relation to all uses of such copyright material. You acknowledge that you do not acquire any ownership rights by downloading copyright material. The rights granted to you under these Terms of Use shall terminate immediately, and any permission, general or express, to download or reproduce material from the pack will be withdrawn if, in our opinion, you are in breach of any of these.

High Street, Deptford, London - Modern Convoys Wharf Maconochies Wharf Beacon Dolphin Payne's Wharf Dolphin **Borthwick Wharf** Sayes Court Sayes Court Deptford Creek Viaduct Morden Moun 123456, 123456 Map Centre: Historic England Map Scale: 1:6,000 Print Date: 12.11.2021 Historic England.org.uk© Crown Copyright and database right 2018. All rights reserved. Ordnance Survey Licence number 100024900. © British Crown and SeaZone Solutions Limited 2018. All rights reserved. Licence number 102006.006







© Historic England Archive Ref:nmr_18798_001 - 27th June 2000. Supplied by Historic England Archive - archive@HistoricEngland.org.uk - 01793 414600

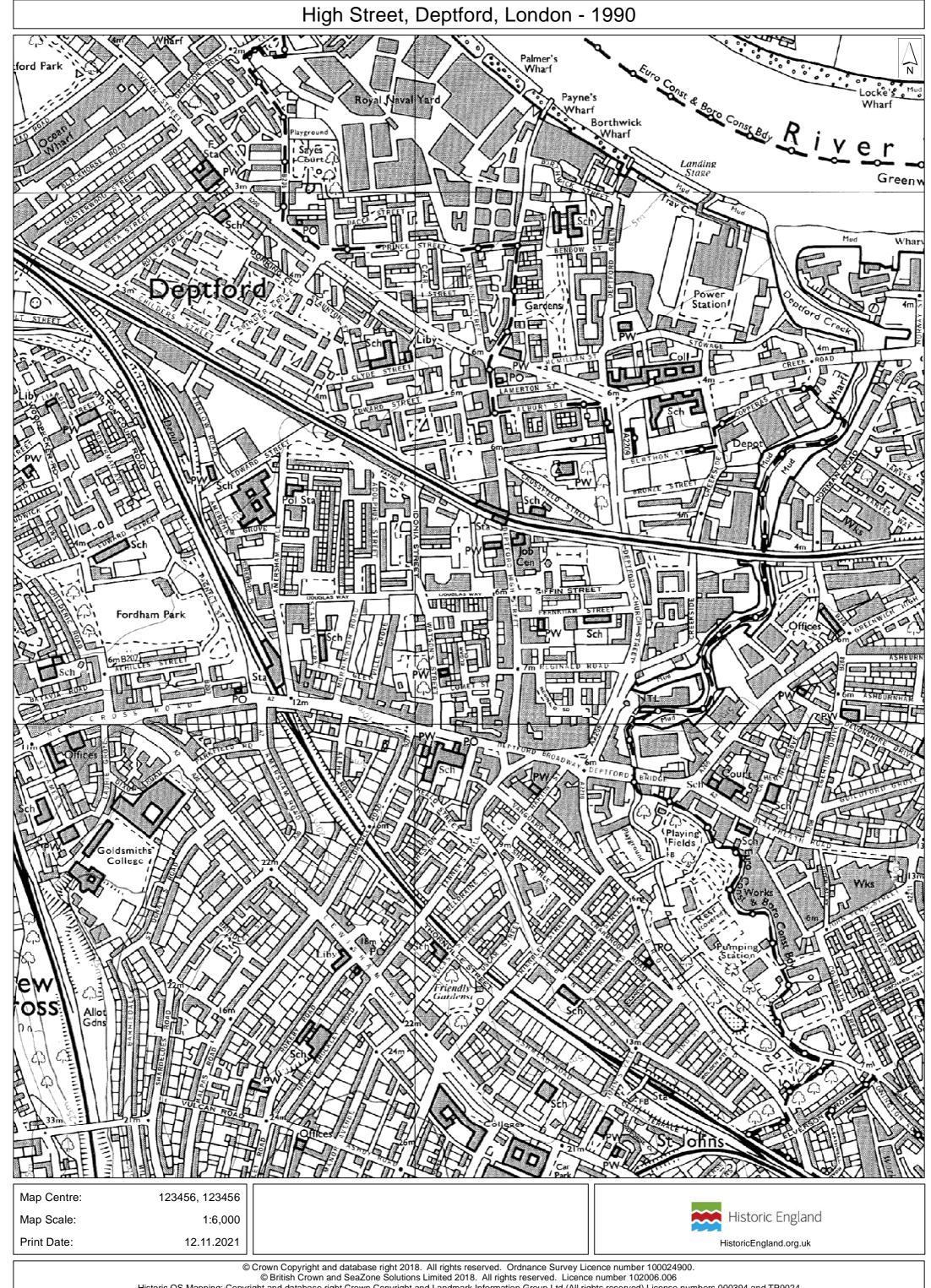


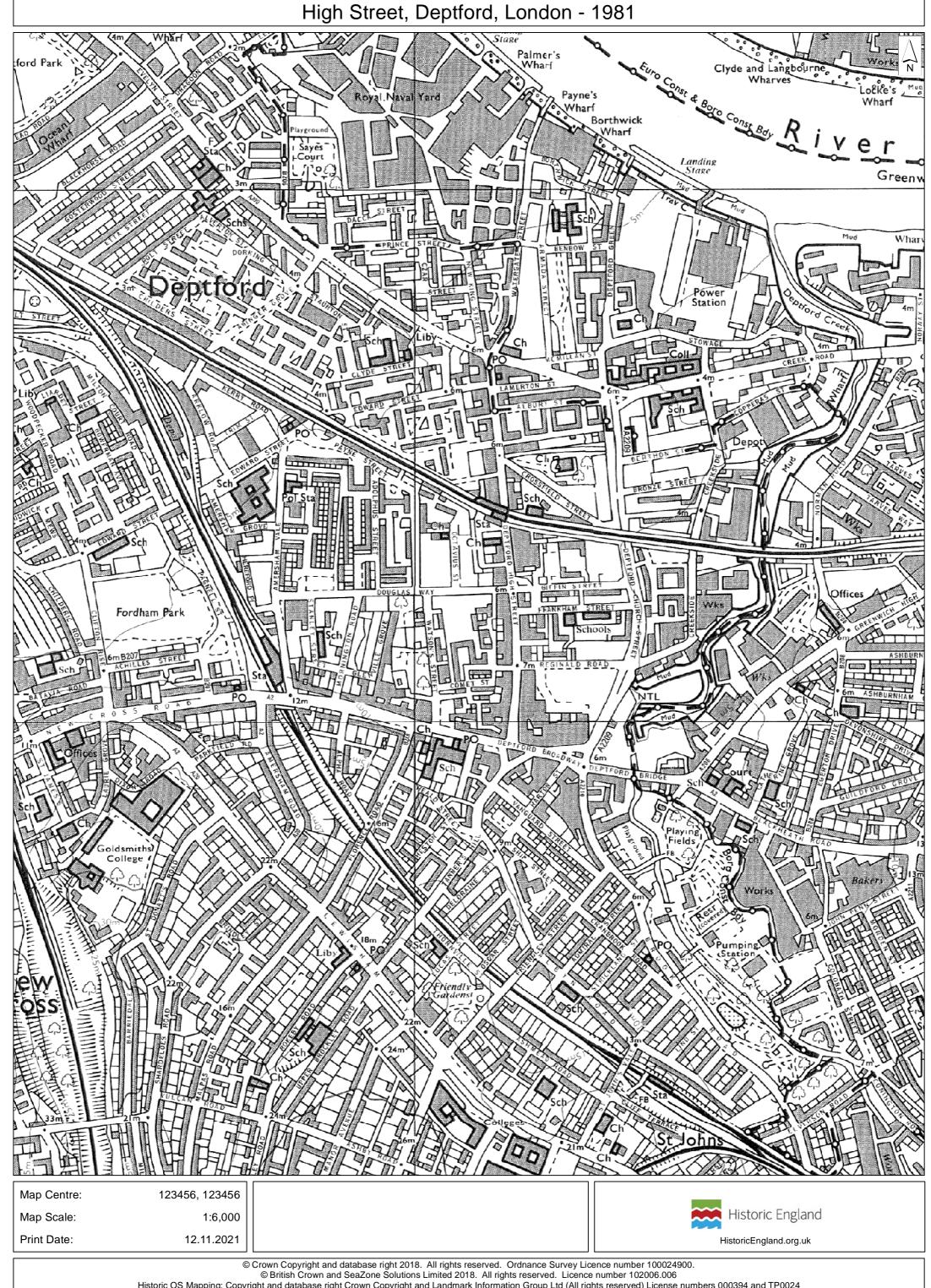






© Crown Copyright. Historic England Archive Ref:nmr_4860_019 - 10th March 1994. Supplied by Historic England Archive - archive@HistoricEngland.org.uk - 01793 414600



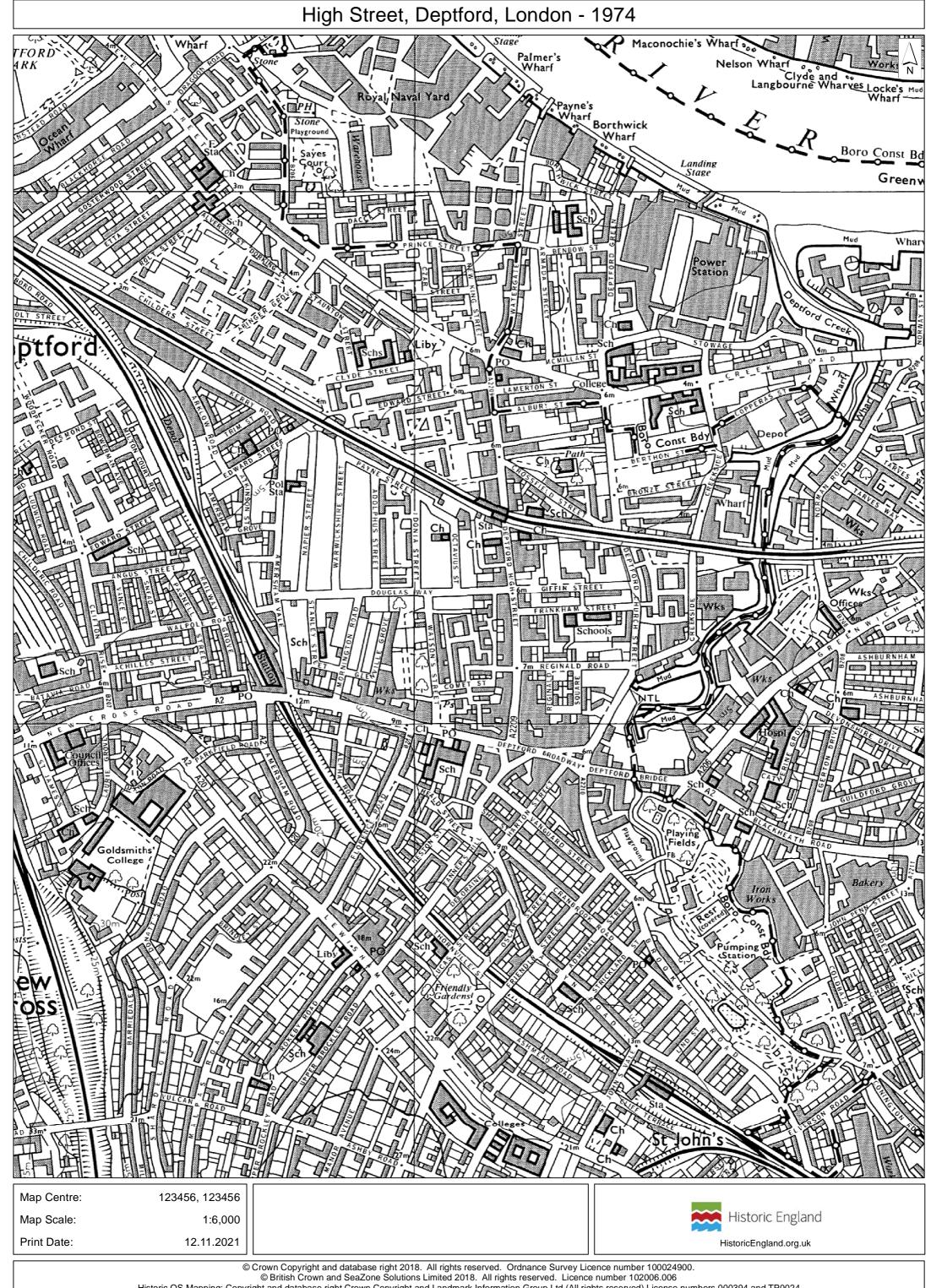




© Crown Copyright. Historic England Archive Ref:nmr_1959_406 - 2nd July 1981. Supplied by Historic England Archive - archive@HistoricEngland.org.uk - 01793 414600


















ntography) Ref:zaf_543_1059_1141_0357 - 13th September 1960. Supplied by Historic England Archive - archive@HistoricEngland.org.uk - 01793 41





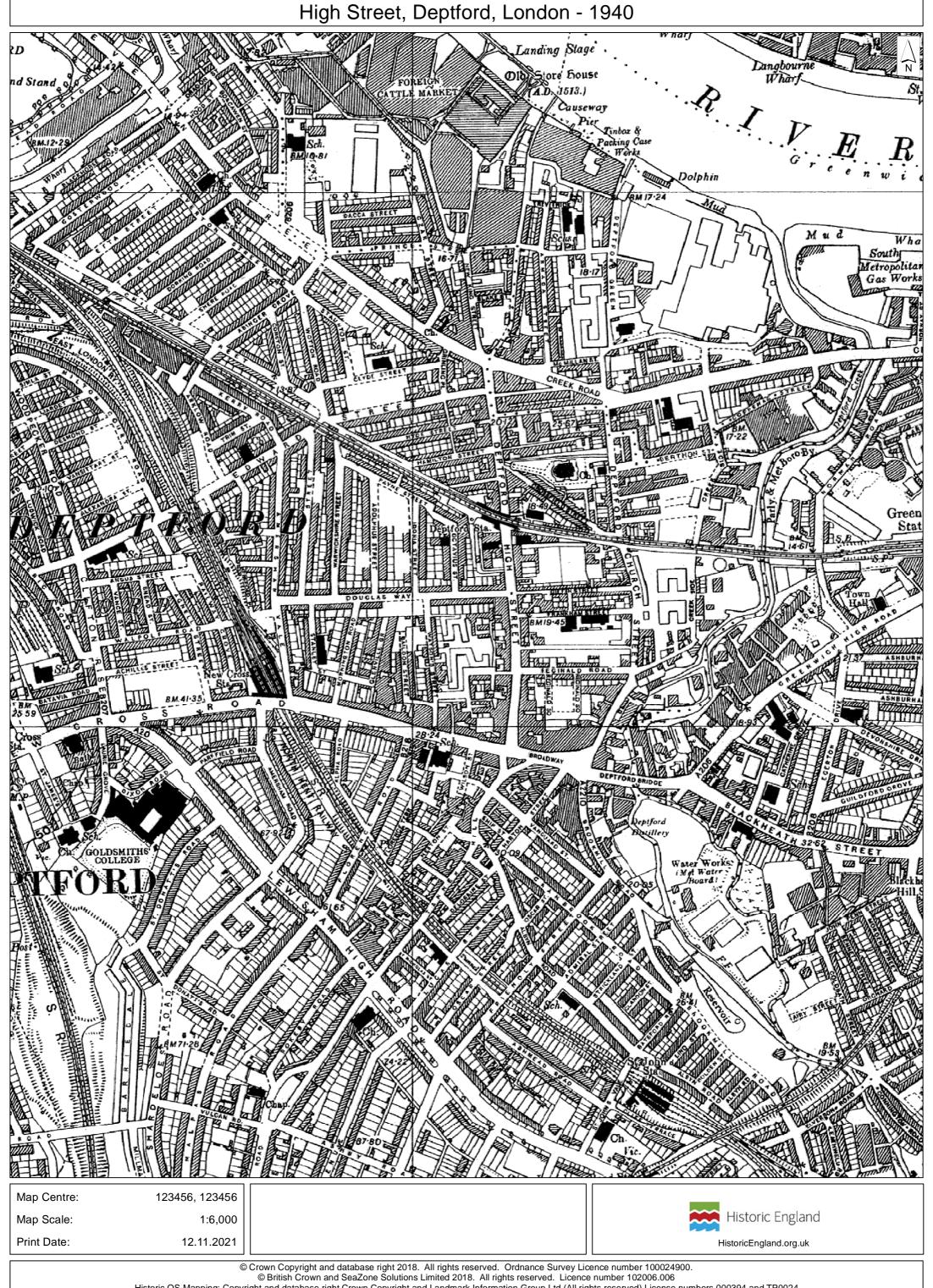












High Street, Deptford, London - 1938 COLLEGE 123456, 123456 Map Centre: Historic England Map Scale: 1:6,000 Print Date: 12.11.2021 HistoricEngland.org.uk



© Historic England Archive (Aerofilms Collection) Ref:epw055314 - September 1937, Supplied by Historic England Archive - archive@HistoricEngland.org.uk - 01793 414600

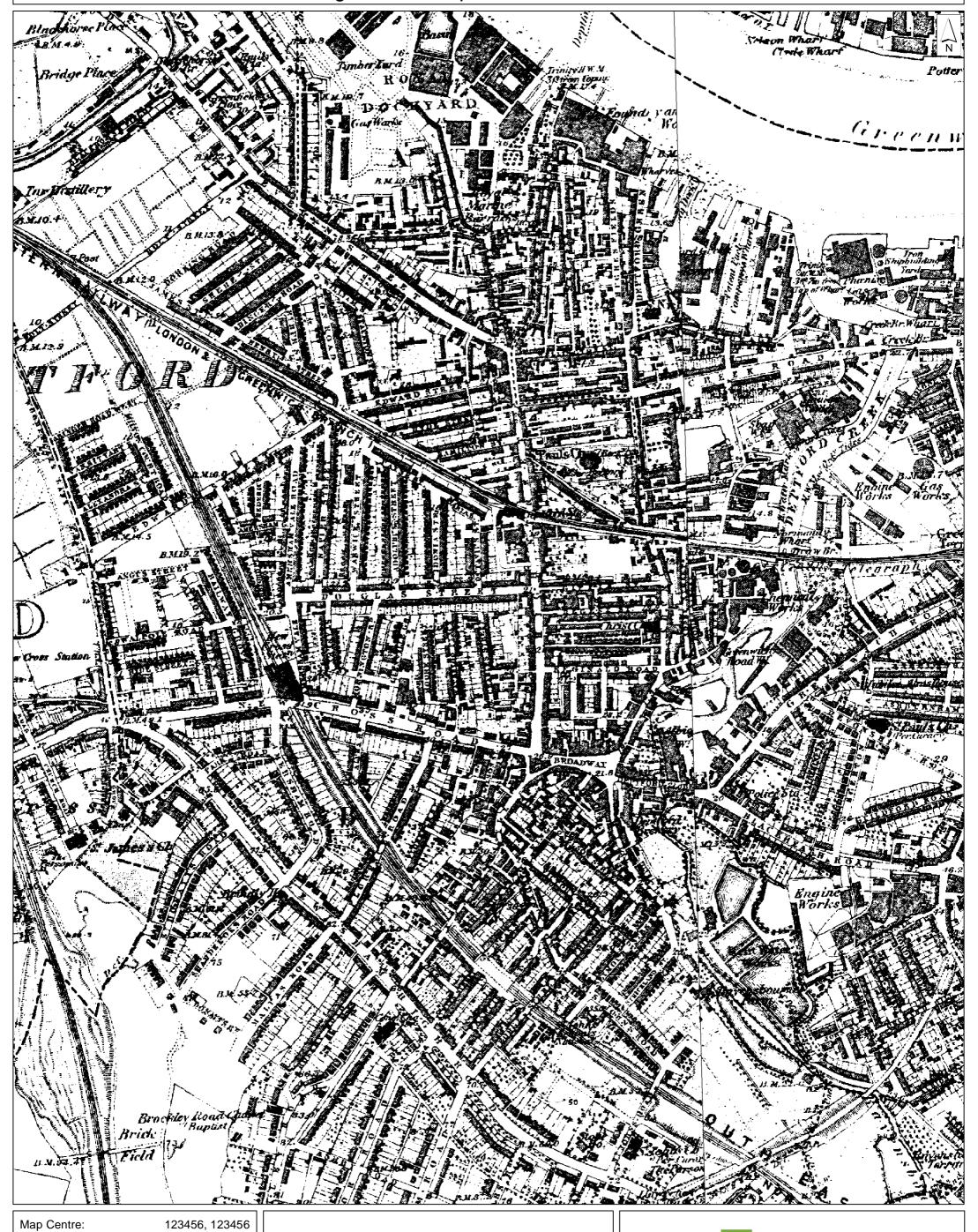
High Street, Deptford, London - 1920

Map Centre:123456, 123456Map Scale:1:6,000Print Date:12.11.2021



High Street, Deptford, London - 1896 CATTLE MARKET Vehicu 123456, 123456 Map Centre: Historic England Map Scale: 1:6,000 Print Date: 12.11.2021 HistoricEngland.org.uk © Crown Copyright and database right 2018. All rights reserved. Ordnance Survey Licence number 100024900. © British Crown and SeaZone Solutions Limited 2018. All rights reserved. Licence number 102006.006 Historic OS Mapping: Copyright and database right Crown Copyright and Landmark Information Group Ltd (All rights reserved) License numbers 000394 and TP0024

High Street, Deptford, London - 1880

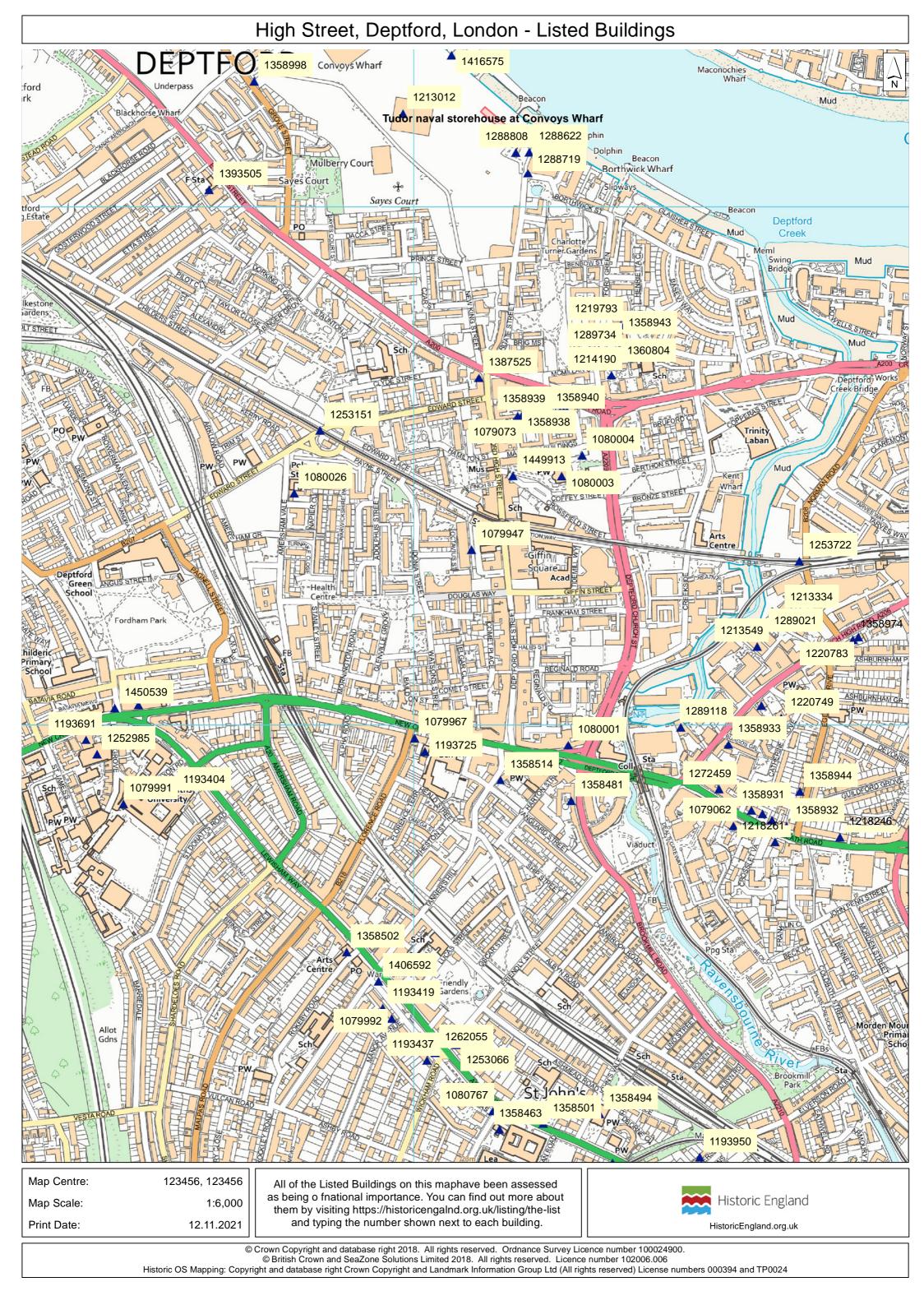


 Map Scale:
 1:6,000

 Print Date:
 12.11.2021

Historic England

HistoricEngland.org.uk



UDS.UDSADMIN.LISTEDBUILDINGPOINTS, 12/11/2021, Page 1

ListEntry	Name	Grade
1078995	MILLER GENERAL HOSPITAL ROYAL KENT DISPENSARY	II.
1079061	CATHERINE HOUSE	II II
1079062 1079072	WEST GREENWICH SECONDARY SCHOOL 17, ALBURY STREET SE8	 *
1079072	19 AND 21, ALBURY STREET	 *
1079073	29 AND 31, ALBURY STREET SE8	 *
1079074	35, ALBURY STREET SE8	*
1079075	37, ALBURY STREET SE8	 *
1079077	43, ALBURY STREET	*
1079947	RAMP AT DEPTFORD RAILWAY STATION	ii
1079991	GOLDSMITHS COLLEGE CHAPEL	ii
1079992	168, LEWISHAM WAY SE4	ii
1079993	170-184, LEWISHAM WAY SE14	ii
1080000	HOLLAND AND COMPANY'S DISTILLERY	ii
1080002	WALLS OF FORMER GRAVEYARD TO OLD BAPTIST CHAPEL (NOW DEMOLISHED) AND SOU	II
1080003	CHURCH OF ST PAUL	1
1080004	WALLS AND RAILINGS TO NORTH AND EAST OF ST PAUL'S CHURCHYARD	II
1080023	34-40, ALBURY STREET SE8	*
1080026	POLICE STATION	II
1080767	K2 TELEPHONE KIOSK CORNER OF BREAKSPEAR ROAD	II
1080768	K2 TELEPHONE KIOSK CORNER OF TYRWHITT ROAD	II
1193368	STONE HOUSE	II*
1193404	GOLDSMITHS' COLLEGE	II
1193419	160-166, LEWISHAM WAY SE4	II
1193437	186, LEWISHAM WAY SE4	II
1193691	Deptford Town Hall	II
1193725	ZION BAPTIST CHAPEL	II
1193950	4-10, SOMERSET GARDENS SE13	II
1213012	OLYMPIA CONVOY'S WHARF	II
1213334	PAIR OF BEAM ENGINE HOUSES WITH LINKING BOILER HOUSE AT DEPTFORD SEWAGE P	II
1213549	SOUTHERNMOST OF PAIR OF COAL SHEDS TO SOUTH WEST OF PAIR OF BEAM ENGINE H	
1213984	FORMER MASTER SHIPWRIGHT'S HOUSE AT ROYAL DOCKYARD, DEPTFORD	*
1214190	MEMORIAL TO MARGARET MCMILLAN AT RACHEL MCMILLAN NURSERY SCHOOL	II
1217928	45, ALBURY STREET SE8	II
1218232	33 AND 35, BLACKHEATH ROAD SE10	II
1218261	MORDEN GALLERY NORTH AND EAST WALLS TO CHURCHYARD OF ST NICHOLAS AND GATE PIERS ON WEST	 *
1219793 1220749	MILLER GENERAL HOSPITAL MILLER GENERAL WING (REHABILITATION DEPARTMENT)	II
1220749	100-104, GREENWICH HIGH ROAD SE10	II
1245553	NUMBERS 329-331 AND ATTACHED RAILINGS	II
1252985	LAURIE GROVE BATHS	ii
1253066	FORMER BARCLAY'S BANK	ii
1253151	RAILWAY VIADUCT BETWEEN DEPTFORD CREEK AND NORTH KENT JUNCTION	ii
1253722	RAILWAY VIADUCT EXTENDING FROM PLATFORMS OF GREENWICH RAILWAY STATION TO	
1262055	K2 TELEPHONE KIOSK CORNER OF WICKHAM ROAD	ii
1272459	GREENWICH MAGISTRATES COURT	ii
1288719	CAST IRON BOLLARD AT JUNCTION WITH WATERGATE STREET	II
1288808	FORMER OFFICE BUILDING OF ROYAL DOCKYARD, DEPTFORD	*
1289021	COAL SHED IMMEDIATELY TO SOUTH WEST OF PAIR OF BEAM ENGINE HOUSES WITH LINK	. II
1289118	MUMFORDS GRAIN SILO	II
1289734	CHARNEL HOUSE TO CHURCH OF ST NICHOLAS	*
1358463	NORTH ANNEXE TO SOUTHERN BLOCK OF SOUTH EAST LONDON TECHNICAL COLLEGE	II
1358481	CARRINGTON HOUSE	II
1358494	CHURCH OF ST JOHN	II
1358501	FORECOURT WALLS, PIERS AND GATES TO NUMBER 281	II
1358502	PUBLIC LIBRARY	II
1358514	19-31, TANNERS HILL SE8	II
1358922	39 AND 41, ALBURY STREET SE8	II
1358931	23-29, BLACKHEATH ROAD SE10 (See details for further address information)	II
1358932	37-45, BLACKHEATH ROAD SE10	II
1358933	2, BURGOS GROVE SE10	
1358938	13 AND 15, ALBURY STREET SE8	*
1358939	23-27, ALBURY STREET SE8	* *
1358940	33, ALBURY STREET SE8	* *
1358943 1358944	CHURCH OF ST NICHOLAS 1-6, EGERTON DRIVE SE10	*
1358974	98, GREENWICH HIGH ROAD SE10	II
1358998	GATE PIERS TO FORMER NAVAL DOCKYARD	II
1360804	RACHEL MCMILLAN NURSERY	ii
1387525	227, DEPTFORD HIGH STREET	II
1393505	DEPTFORD FIRE STATION	ii
1406592	Deptford War Memorial	ii
1416575	River Wall to former Royal Dockyard, Deptford	ii
1218246	69 - 73 Blackheath Road	ii
1080001	17-21, DEPTFORD BROADWAY SE8	ii
1067833	PAYNES WHARF	II
1079967	THE ROYAL ALBERT PUBLIC HOUSE	II

UDS.UDSADMIN.LISTEDBUILDINGPOINTS, 12/11/2021, Page 2

ListEntry	Name	Grade
1449913	Deptford (St Paul's) War Memorial	II
1450539	Ventilating Column	II
1288622	Eastern Boundary Wall to the former Royal Dockyard, Deptford	II